

FROM RECORD OF SURVEYS BOOK HOCKING COUNTY OFFICE

128

NO Samuey

75.

NW PT-

Notes to Surpers in Sec 11. TP // R 18. Washinstand

Beging at A= Stone Sadjas 12" NG9.8 7+3 ft B= Stone Work 36" N242N 25+8 pt N.oak 30 565.8 38.8 pt C= Elm N 33.8 15. ft Elm 6 N 43 W 11+10 ft D= Gum 12" 1.87.W 16 ft Ches, oak 10 \$89.9 4. ft E. Stone

	BENTON 11		
*	SECTION	11-T.11-R18.	er e e e e e e e e e e e e e e e e e e
•	Scale /"= 200'		
e. 5.86°/8	'A		AND THE RESERVE AND A SECOND S
560,80'			
	3		
and an annual state of the contract of the con			
	_		
	- V V.	(
1	or fu	1 3 ³⁰ 400 with	
	588°41'E 20	18 4 1	
		5.88° 71'E FOOM 1977 CHICLET	
9		Soc. File	of the same of the
-25		- Com	-
7			
W	•	in the second se	
30%		8	
> .		. ~	
		r w	
		δ _q	
			e i unicado alas alcomo vero deletos tratas apar
(b)	•	<u> </u>	
			Acceptance southern s
	STATE FOREST LAND SURVEYS		
	DIVISION OF FORESTA	(Y)	
	ENGINEERS OFFICE	F	

BENTON 11 PLAT OF SURVEY PROFESSIONAL LAND SURVEYORS BEING A PART OF THE EAST HAGE OF THE MORTHEAST QUARTER, SECTIONIL, T-11-N, R-18-W, BENTON TOWNSHIP, HOCKING COUNTY, STATE OF BHIO. 830 W. Hunler St. 740-385-4349 Logan, Ohio 43138 PROJ. No.: 811992 BY: C.T.S DATE: 12-8-99 PATRICK ALISON NOTE: BEARINGS DERIVED FROM EVIDENCE FOUND ON THE HORTH LING 3 CALE 1"= 100' OF THE SCHOOF NEW OF SEC. II AS MB4°02'04"W. N850 35' 54'E 1 LEGEND 2040 D 18'x 30' IRON PIN W/ ED 24'06"W CAP SEYMOUR! ASSOC. SET CLARENCE E. ALLISON 170.755 JE"X 30" IRON PIN WITO CAP SEYMOUR! ASSOC, FOUND 2,427 ACRES \$ N81035'54"W REFERENCES CURRENT TAX PLATS PREVIOUS SURVEYS DEEDS! AS MOTED PATRICK ALLISON MARTHA ALLISON NO40 24'06" W 012.91-898 0.2.91-896 3,0822 Act 2.00ACE P.O.B. 38.09 503,15, N 840 02'04"W NOTE! TRACT TO BE HELD IN NECOR OF CONTIGUOUS AND CONTINUOUS SE'140F HE'14 OWNERSHIP" WITH EXISTING SEC.11, T-11, TRACT RECORDED IN O.R. 91 R-18 AT PAGE 898, TO Which, Approved - Mathematically THIS PARCEL IS BEING Hocking County Engineer's Office ADDED. BY M fw DATE 12-15-99 ONDITIONAL APPROVAL/ TRANSFER Not to be used as separate building site or - STATE PROUTE 664 & 374 transferred as an independent parcel in the future without Planning Commission and/or Health Department approval HEREBY CERTIFY THAT THIS PLAT WAS PREPARED FROM AN ACTUAL FIELD SURVEY OF THE PREMISES IN DECEMBED OF 1999 AND FROM EXISTING PUBLIC RECORDS AND THAT SAID PLAT CORRECTLY SHOWS THE LIMITS OF THE PARCEL TO BE CONVEYED. THIS GERTIFICATION WAS MADE BY ME ON THIS 915 DAY OF DECEMBER , 1999. Yeorsel Sumorn GEORGE F. SEYMOUR OHIO PROFESSIONAL SURVEYOR NO. 6044

1999 Seymour & Associates

EXHIBIT "A"

Being a part of the tract of land that is now or formerly in the name of Clarence E. Allison as recorded in Deed Book 170 at page 755, Hocking County Recorder's Office, said tract being situated in the east half of the northeast quarter of Section 11, T11N, R18W, Benton Township, Hocking County, State of Ohio and being more particularly described as follows:

Beginning at a 5/8" X 30" iron pin with a plastic identification cap set on the north line of the southeast quarter of the northeast quarter of Section 11, from which the northeast corner of the southeast quarter of the northeast quarter of said section bears, South 84 degrees 02 minutes 04 seconds East a distance of 203.12 feet;

Thence along what is taken to be the north line of the southeast quarter of the northeast quarter and a line to the grantor, North 84 degrees 02 minutes 04 seconds West a distance of 38.09 feet to a 5/8" X 30" iron pin with a plastic identification cap previously set, as recorded in the survey in Official Record 91 at page 898;

Thence along the east line of the tract as recorded in Official Record 91 at page 898, the following three courses:

1. North 04 degrees 24 minutes 06 seconds West a distance of 116.27 feet to a 5/8" X 30" iron pin with a plastic identification cap previously set;

2. North 39 degrees 16 minutes 42 seconds West a distance of 356.47 feet to a 5/8" X 30" iron pin with a plastic identification cap previously set, and;

3. North 81 degrees 35 minutes 54 seconds West a distance of 69.23 feet to a 5/8" X 30" iron pin with a plastic identification cap previously set;

Thence with a new line through the grantor's land, North 04 degrees 24 minutes 06 seconds West a distance of 182.22 feet to a 5/8" X 30" iron pin with a plastic identification cap set;

Thence continuing with a new line through the grantor's land, North 85 degrees 35 minutes 54 seconds East a distance of 308.81 feet to a 5/8" X 30" iron pin with a plastic identification cap set;

Thence continuing with a new line through the grantor's land, South 04 degrees 24 minutes 06 seconds East a distance of 613.13 feet to the point of beginning containing 2.427 acres, more or less, and subject to all easements of record.

The above described tract is to be held in continuous and contiguous ownership with the existing tract as recorded in Official Record 91 at page 898, Hocking County Recorder's Office.

All 5/8" X 30" iron pins with plastic identification caps set are stamped "Seymour & Associates".

The bearings used in the above described tract were based on evidence found on the north line of the southeast quarter of the northeast quarter of Section 11 as bearing, North 84 degrees 02 minutes 04 seconds West and are for the determination of angles only.

The above described tract was surveyed by George F. Seymour, Ohio Professional Surveyor No. 6044, in December of 1999.

Approved - Managastically Hocking County Engineer's Office

1AN DATE 12-15-99

CONDITIONAL APPROVAL/ TRANSFER Not to be used as separate building site or transferred as an independent parcel in the future without Planning Commission and/or Health Department approval

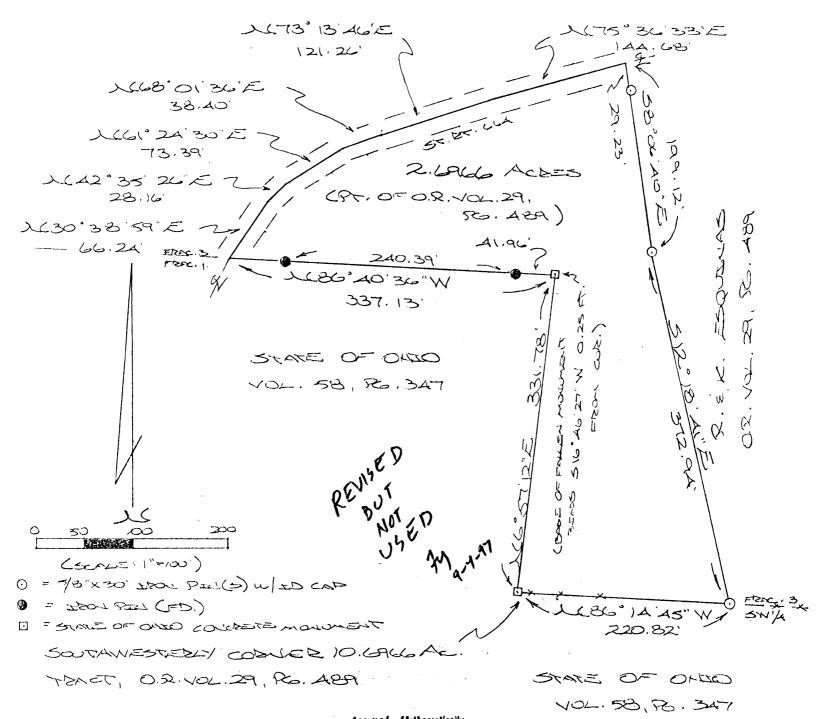
SURVEYORS
SURVEYORS
SEYHOUR & ASSOCIATES
SEYHOUR & ASSOCIATES

BENTON 11 2.6966 Ac.

BETWO A PART OF FRAC. LOT NO. 3 OF SEE. 11, BETWOOD TUP., TIN, R-18W, HOCKERG CO., ONSO

MOTE: CETED BEAKTING WERE ARBITANTLY ASSIGNED AND NOS THE DETERMINATION OF ANOMED ONLY.

STATE OF OHEO VOL. 24, 86,638



REFERENCES:

COUNTY TAX PLATS
SUBJECTS OF PRECIOSS
1883 PLAT RECORS
DEEDS (AS MONSO)

APPROVED
LOGAN-HOCKING COUNTY
HEALTH DEPT.
Date 6-3-97 mapon

PLAT TREMADED FROM SUBJECT MADE MAY IA, 1997, 1921:

OND RECURSIEND DRUEYER AD. 1803

REVISION: C-3-97



DESCRIPTION OF SURVEY FOR MR. RICHARD ESQUINAS

Being a part of the 10.6966 Ac. tract described in Vol. 29, Pg. 489, Hocking Co. Official Records, situated in Frac. Lot No. 3 of Sec. 11, Benton Twp., T-11N, R-18W, Hocking Co., Ohio, and being more particularly described as follows:

Beginning at a State of Ohio concrete monument found on the southwesterly corner of said 10.6966 Ac. parent tract;

Thence, with part of the west line of Frac. Lot No. 3, N 6 degrees 57' 12" E a

distance of 331.78 ft. to a point, said point being referenced by the base of a fallen State of Ohio concrete monument which bears S 16 degrees 46' 27" W a distance of 0.25 ft.; Thence, with part of the south line of Frac. Lot No. 3, N 86 degrees 40' 36" W,

passing iron pins found at 41.96 ft. and 282.35 ft., going a total distance of 337.13 ft. to a point in the center of St. Rt. No. 664;

Thence with the center of St. Rt. 664 the following six (6) courses:

- 1) N 30 degrees 38' 59" E a distance of 66.24 ft. to a point;
- 2) N 42 degrees 35' 26" E a distance of 28.16 ft. to a point;
- 3) N 61 degrees 24' 30" E a distance of 73.39 ft. to a point;
- 4) N 68 degrees 01' 36" E a distance of 38.40 ft. to a point; 5) N 73 degrees 13' 46" E a distance of 121.26 ft. to a point;
- 6) N 75 degrees 36' 33" E a distance of 144.68 ft. to a point;

Thence, leaving St. Rt. 664 and with a new line, S 8 degrees 06' 40" E, passing an iron pin set at 29.23 ft., going a total distance of 199.12 ft. to an iron pin set;

Thence S 12 degrees 13' 41" E a distance of 372.94 ft. to an iron pin set on the south line of Frac. Lot No. 3;

Thence, with said south line, N 86 degrees 14' 45" W a distance of 220.82 ft. to the place of beginning, containing 2.6966 acres, more or less, and being subject to the right-of-way of St. Rt. 664 and all valid easements.

Cited bearings were arbitrarily assigned and are for the determination of angles only.

All iron pins described as being set are 5/8" X 30" with an attached plastic identification cap.

The above description is the result of an actual survey made by Michael P. Berry, Ohio Registered Surveyor No. 6803, on May 14, 1997.

> Approved - Mathematically Hocking County Engineer's office
>
> By August Date 5-3-97

Michael P. Berry

46803

SUBDIVISION REGULATIONS WAIVED PENDING HEALTH DEPT. APPROVAL DATE

> LOGAN-HOCKING COUNTY HEALTH DEPT.

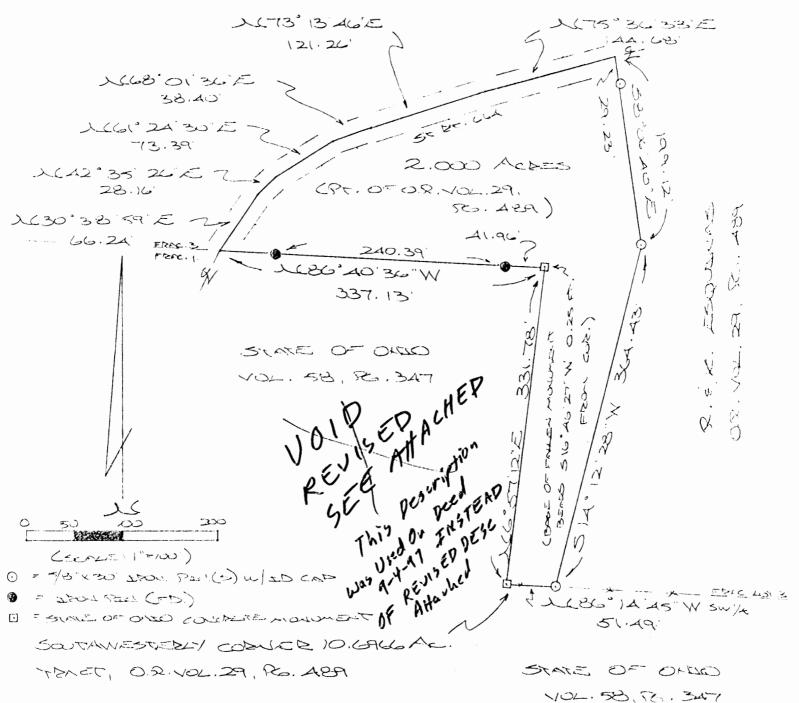
Date

BENTON 11

BESILO A PART OF FRAC. LOT NO. 3 OF SEE. M. BESILON YOUR, THIN, R-18W, HOWERS CO., OMED

MONE: CENED BEARTING WERE ARBEITANIE! ASSESSED AND ARE

STATE OF OHEO VOL. 24, PG. 638



RIFER FUCIS.

COUNTY THE PLANS
SUBJECTS OF PRECIOSS
1880 PRAT RECORS
DIFFES (AS MOUSD)

Approved - Mathematically
Rocking County Engineer's office
Et 74 Date 5-16-97

SUBDIVISION REGULATIONS WAIVED PENDING HEALTH DEPT. APPROVAL

BY Jy DATE 5-16-97

PLAT TESMASS FROM SUMU!

O'LO RECURSED SUBJECTE AO. GEUS



DESCRIPTION OF SURVEY FOR MR. RICHARD ESQUINAS

Being a part of the 10.6966 Ac. tract described in Vol. 29, Pg. 489, Hocking Co. Official Records, situated in Frac. Lot No. 3 of Sec. 11, Benton Twp., T-11N, R-18W, Hocking Co., Ohio, and being more particularly described as follows:

Beginning at a State of Ohio concrete monument found on the southwesterly corner of said 10.6966 Ac. parent tract;

Thence, with part of the west line of Frac. Lot No. 3, N 6 degrees 57' 12" E a distance of 331.78 ft. to a point, said point being referenced by the base of a fallen State of Ohio concrete monument which bears S 16 degrees 46' 27" W a distance of 0.25 ft.;

Thence, with part of the south line of Frac. Lot No. 3, N 86 degrees 40' 36" W, passing iron pins found at 41.96 ft. and 282.35 ft., going a total distance of 337.13 ft. to a point in the center of St. Rt. 664;

Thence with the center of St. Rt. 664 the following six (6) courses:

- 1) N 30 degrees 38' 59" E a distance of 66.24 ft. to a point;
- 2) N 42 degrees 35' 26" E a distance of 28.16 ft. to a point;
- 3) N 61 degrees 24' 30" E a distance of 73.39 ft. to a point;
- 4) N 68 degrees 01' 36" E a distance of 38.40 ft. to a point;
- 5) N 73 degrees 13' 46" E a distance of 121.26 ft. to a point;
- 6) N 75 degrees 36' 33" E a distance of 144.68 ft. to a point;

Thence, leaving St. Rt. 664 and with a new line, S 8 degrees 06' 40" E, passing an iron pin set at 29.23 ft., going a total distance of 199.12 ft. to an iron pin set; Thence S 14 degrees 12' 28" W a distance of 364.43 ft. to an iron pin set on the

south line of Frac. Lot No. 3;

Thence, with said south line, N 86 degrees 14' 45" W a distance of 51.49 ft. to the place of beginning, containing 2.000 acres, more or less, and being subject to the right-of-way of St. Rt. 664 and all valid easements.

Cited bearings were arbitrarily assigned and are for the determination of angles only.

All iron pins described as being set are 5/8" X 30" with an attached plastic identification cap.

The above description is the result of an actual survey made by Michael P. Berry, Ohio Registered Surveyor No. 6803, on May 14, 1997.

Approved - Mathematically Hocking County Engineer's Office M Date 5-16-97

SUBDIVISION REGULATIONS WAIVED PENDING HEALTH DEPT. APPROVAL

EXHIBIT "A"

Being a part of the tract of land that is now or formerly in the name of Clarence E. Allison as recorded in Deed Book 170 at page 755, Hocking County Recorder's Office, said tract being situated in the east half of the northeast quarter of Section 11, T11N, R18W, Benton Township, Hocking County, State of Ohio, and being more particularly described as follows:

Beginning at a 5/8" X 30" iron pin with a plastic identification cap set on the north line of the southeast quarter of the northeast quarter of Section 11 from which the northeast corner of the southeast quarter of the northeast quarter of said section bears South 84 degrees 02 minutes 04 seconds East a distance of 241.21 feet;

Thence along what is taken to be the north line of the southeast quarter of the northeast quarter and a line to the grantor, North 84 degrees 02 minutes 04 seconds West a distance of 64.04 feet to a 5/8" X 30" iron pin with a plastic identification cap set;

Thence leaving the north line of the southeast quarter of the northeast quarter, South 01 degree 18 minutes 00 seconds West, passing through an iron pipe found at 250.15 feet, going a total distance of 270.42 feet to a point in the center of State Route 374;

Thence with a new line along the center of said road, South 75 degrees 24 minutes 21 seconds West a distance of 184.39 feet to a point;

Thence leaving the center of said road and continuing with a new line through the grantor's land the following four courses:


- 1. North 04 degrees 24 minutes 06 seconds West, passing through 5/8" X 30" iron pins with plastic identification caps set at 22.96 feet and 534.19 feet, going a total distance of 714.24 feet to a 5/8" X 30" iron pin with a plastic identification cap set;
- 2. South 81 degrees 35 minutes 54 seconds East a distance of 69.23 feet to a 5/8" X 30" iron pin with a plastic identification cap set;
- 3. South 39 degrees 16 minutes 42 seconds East a distance of 356.47 feet to a 5/8" X 30" iron pin with a plastic identification cap set, and;
- 4. South 04 degrees 24 minutes 06 seconds East a distance of 116.27 feet to the place of beginning, containing 3.0822 acres, more or less, and subject to the right of way of State Route 374 and all easements of record.

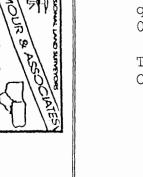
All 5/8" X 30" iron pins with plastic identification caps set are stamped "Seymour & Associates".

The bearings used in the above described tract were based on the north line of the southeast quarter of the northeast quarter of Section 11 as bearing North 84 degrees 02 minutes 04 seconds West and are for the determination of angles only.

The above described tract was surveyed by George F. Seymour, Ohio Professional Surveyor No. 6044, in November of 1996.

Y Approved - Mathematically
Hocking County Engineer's office
By July Date 1-14-97








EXHIBIT "A"

Being a part of the tract of land that is now or formerly in the name of Clarence E. Allison as recorded in Deed Book 170 at page 755, Hocking County Recorder's Office, said tract being situated in the east half of the northeast quarter of Section 11, T11N, R18W, Benton Township, Hocking County, State of Ohio, and being more particularly described as follows:

Beginning, for reference, at the northeast corner of the southeast quarter of the northeast quarter of Section 11;

Thence along what is taken to be the north line of the southeast quarter of the northeast quarter, North 84 degrees 02 minutes 04 seconds West a distance of 305.25 feet to a 5/8" X 30" iron pin with a plastic identification cap set;

Thence leaving the north line of the southeast quarter of the northeast quarter, South 01 degree 18 minutes 00 seconds West, passing through an iron pipe found at 250.15 feet, going a total distance of 270.42 feet to a point in the center of State Route 374;

Thence along the center of said road, South 75 degrees 24 minutes 21 seconds West a distance of 184.39 feet to a point being the principal place of beginning for the tract herein described;

Thence continuing along the center of said road with a new line through the grantor's land, South 76 degrees 18 minutes 56 seconds West a distance of 165.25 feet to a point;

Thence leaving the center of said road and continuing with a new line through the grantor's land the following three courses:

- 1. North 04 degrees 24 minutes 06 seconds West, passing through a 5/8" X 30" iron pin with a plastic identification cap set at 23.27 feet, going a total distance of 534.19 feet to a 5/8" X 30" iron pin with a plastic identification cap set;
- 2. North 76 degrees 18 minutes 56 seconds East a distance of 165.25 feet to a 5/8" X 30" iron pin with a plastic identification cap set, and;
- 3. South 04 degrees 24 minutes 06 seconds East, passing through a 5/8" X 30" iron pin with a plastic identification cap set at 511.23 feet, going a total distance of 534.19 feet to the principal place of beginning, containing 2.0000 acres, more or less, and subject to the right of way of State Route 374 and all easements of record.

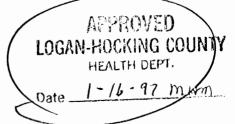
All 5/8" X 30" iron pins with plastic identification caps set are stamped "Seymour & Associates".

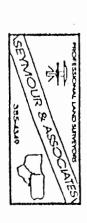
The bearings used in the above described tract were based on the north line of the southeast quarter of the northeast quarter of Section 11 as bearing North 84 degrees 02 minutes 04 seconds West and are for the determination of angles only.

The above described tract was surveyed by George F. Seymour, Ohio Professional Surveyor No. 6044, in November of 1996.

Happroved - Mathematically
Hocking County Engineer's office
By Ay W Date, 1-14-97

X 2 1-14-97.





BENTON

Seymour-Shaw & Associates, Inc. Consulting Engineers & Surveyors WILLIAM R. SHAW, P.E. P.S PHONE 615 WALHONDING AVE. GEORGE F. SEYMOUR, P.S. 614 - 385-4349 LOGAN, OHIO 43138 BEING A PART OF THE SELLA OF THE NEW OF SEC.)1, BENTON THE THIN R-BW, HOCKING CO., OHIO C.AUISON YOK. 110 PG. 765 N 86° 14 52" E 25.70' ~ J. FICKENGER YEX. 151 PE. 662 C.ALLECH 102) TO PG. 755 3.00 ACRES (PT. OF YOL. 170 PG.755) C. ALLIEON VOL 170 PG.755 MOTE: BEARINGS DERIVED FROM PREVIOUS SURVEY AND ARE FOR DETERMENTED of Andres only SCALE: 1'=100' References: O = JRON PLICE) WILDICAP COUNTY TAX BATS * IROU PEN(F) AERIAL PHOTO GRAPHS O sconc.mon.(F) PEVIOUS SURVEY · = 2/R CALLE (3) DEED DESCRIPTIONS X X X X * EXISTING PRINCE (AS NOTED ON DLAT) APPROVED. Approved - Mathematically LOGAN-HOCKING CO. HEALTH DEPT Hocking County Engineer's giffe 605 STATE RT. 664 LOGAN, OHIO 43138 SUBDIVISION REGULATIONS WAIVED PENDING HEALTH CEPT. APPROVAL

-SW COR. OF THE SRYA OF THE NEYA, SEC. 11, BEAUTON TWO supervision of the premises shown hereon on the 2014 day of the premises shown hereon on the 2014 day of the premises as determined by said survey. I further certify that there are no encroschments either way across any boundary line except as shown hereon.

Steel Sylver NO. 600

Seymour-Shaw & Associates, Inc.

Consulting Engineers & Surveyors

WILLIAM R. SHAW, P.E., P.S. GEORGE F. SEYMOUR, P.S.

PHONE 614 - 385-4349 615 WALHONDING AVE. LOGAN, OHIO 43138

Description of Survey for Clarence Allison

Being a part of the tract of land transfered to Clarence Allison as recorded in beed Book 170 at page 755, Hocking County Recorder's Office, said tract being a part of the southeast quarter of the northeast quarter of Section 11, T11N, R18W, Benton Township, Hocking County, State of Ohio, and more particularly described as follows:

Beginning for reference at a concrete monument found at the southwest corner of the southeast quarter of the northeast quarter of Section 11, T11N, R18W;

Thence with the quarter section line, North 6° 26' 00" East, passing an iron pin found at 689.41 feet, going a total distance of 723.68 feet to a point in the centerline of State Routes 664 and 374, said point being the principal place of beginning for the tract herein described;

Thence continuing with the quarter section line, North 7° 08° 12" East a distance of 97.43 feet to a 5/8" iron pin with aluminum identification cap set;

Thence continuing with the quarter section line, North 6° 25° 23" East, passing a 5/8" iron pin with aluminum identification cap set at 260x16 feet, going actoral distance of 285.86 feet to a point;

Thence leaving the quarter section line, North 86° 14' 52" East a distance of 335./3 feet to a point;

Thence South 6° 42° 29" East, passing a 5/8" iron pin with aluminum identification cap*at 25.70 feet, going a total distance of 319.62 feet to a railroad spike set in the centerline of State Routes 664 and 374:

"hence with the centerline of State Routes 664 and 374, South 78° 24' 52" West a distance of 424.48 feet to the principal place of beginning, containing 3.00 acres, more or less, and subject to all legal easements of record.

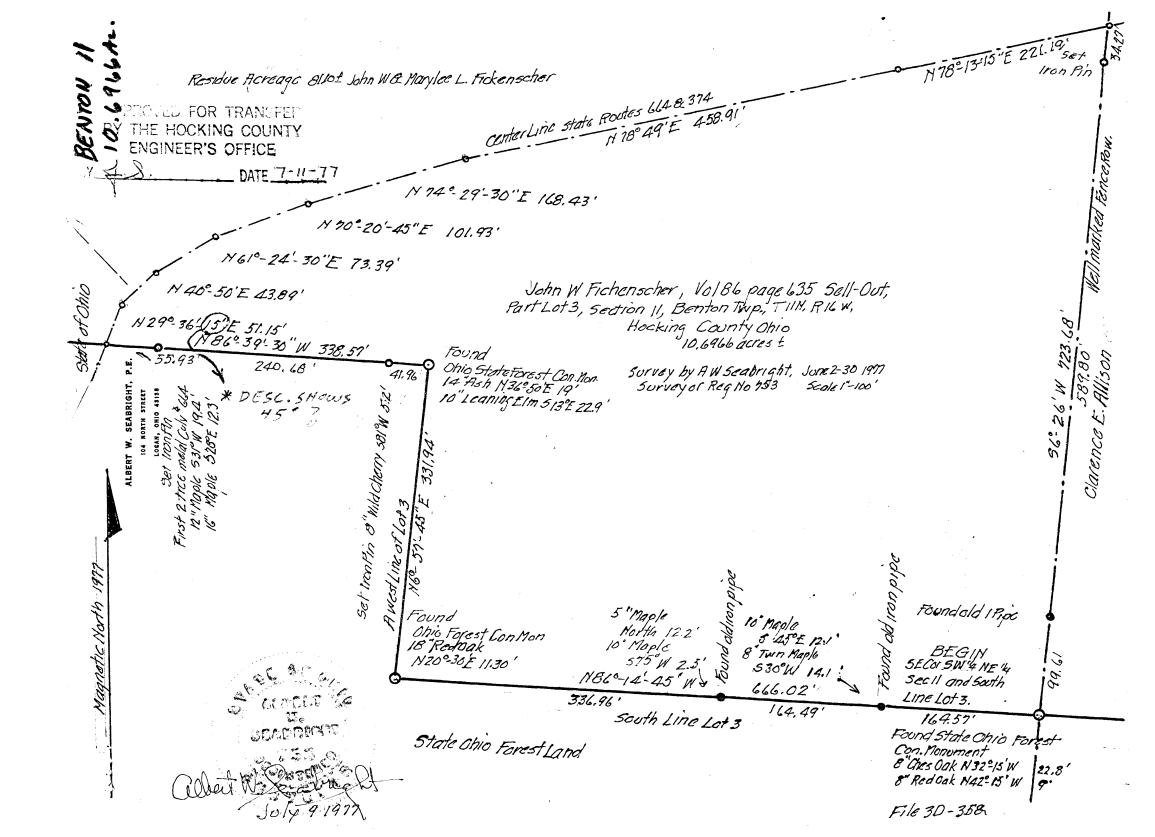
The above described tract was surveyed by George F. Seymour, Ohio Registered Surveyor No. 6044, September 28, 1981.

Approved - Mathematically
Hocking County Engineer's Office
1 4 10 20

Gleory Leymour

BY BLL

9-30-81



ALBERT W. SEABRIGHT, P.E.

104 BURN STREET

LOSAN, CHIO 43138

BENTON

JOHN W. FICHENSCHER SELL-OUT

Pt. Lot 3, Sec. 11, Benton Twp., TllN, R16W

Hocking County, Ohio

Being a part of Lot 3, Section 11, Benton Township, T11N, R16W, Hocking County and State of Ohio, and lying south of State Highways #374 and #664, and further described as beginning at the southeast corner of the Southwest Quarter of the Northeast Quarter of said Section 11, and also on a south line of said Lot 3 and marked by a concrete monument denoting a corner of the STate of Ohio Forest; thence on said south line of Lot 3 to its end, North 86 degrees - 14 minutes - 45 seconds West 666.02 feet to a second concrete monument witnessed by an 18-inch Red Oak North 20 degrees -30 minutes East 11.3 feet, and passing an old iron pipe at 164.57 feet, witnessed by a 10-inch Maple South 45 degrees East 12.1 feet and an 8-inch Twin Maple South 30 degrees West 14.1 feet, and a second old iron pipe at 329.06 feet witnessed by a 5-inch Maple North 12.2 feet; and a 10-inch Maple South 75 degrees West 2.5 feet; thence turning northward on a west line of said Lot 3 to its end, North 6 degrees - 57 minutes - 45 seconds East 331.94 feet to a third concrete monument of said State of Ohio Forest, witnessed by a 14-inch Ash North 36 degrees - 50 minutes East 19 feet, and a 10-inch Elm (leaning) South 13 degrees East 22.9 feet; thence on a second south line of Lot 3, North 86 degrees - 39 minutes - 30 seconds West 338.57 feet to the center line of said State Highways 664 and 374, and passing an iron pin at 41.96 feet, an 8-inch Wild Cherry bears South 81 degrees West 5.2 feet; and passing a second iron pin at 282.64 feet and witnessed by a 12-inch Maple South 31 degrees West 19.4 feet, and a 16-inch Maple South 28 degrees East 12.3 feet (these two Maple trees are the first two trees east of the culvert under said State Highways); thence leaving said second south line of Lot 3, and on the said center line of the State Highways, defined by seven long chor in the following order, North 29 degrees - 36 minutes - (45) seconds East 51.15 feet; North 40 degrees - 50 minutes East 43.89 feet; North 61 degrees - 24 minutes - 30 seconds East 73.39 feet; North 70 degrees - 20 minutes - 45 seconds East 101.93 feet; North 74 degrees - 29 minutes - 30 seconds East 168.43 feet; North 78 degrees - 49 minutes East 458.91 feet; and North 78 degrees - 13 minutes - 15 seconds East 221.19 feet to a point in line with a north and south line of a well marked fence row; thence leaving said center line of the highway and on said north and south fence row South 6 degrees -26 minutes West 723.68 feet to the place of beginning, the said concrete monument there is witnessed by an 8-inch Chestnut Oak North 32 degrees - 15 minutes West 22.8 feet and an 8-inch Red Oak North 42 degrees - 15 minutes West 9 feet, and passing an iron pin set in said fence row at 34.27 feet, and passing an old iron pipe at 624.07 feet, containing in part Lot 3, all south of said center line of the State Highway, 10.6966 acres, more or less.

This description was prepared by Albert W. Seabright, Surveyor 753, from survey made by him June 2-30, 1977.

TO ATTORNEY - Check for power line easements and rights of public road.

APPROVED FOR TRANSFER BY THE HOCKING COUNTY ENGINEER'S OFFICE

DY. for more and MATE

BENTORT 10.6966Ac.

Su Tracing

ALBERT W. SEABRIGHT, P.E. 104 HORTH STREET LOGAN, ONIO 43138

JOHN W. FICHENSCHER SELL-OUT
Pt. Lot 3, Sec. 11, Benton Twp., TllN, Blow
Hocking County, Ohio

Being a part of Lot 3, Section 11, Benton Towers.

#664, and further described as berinning at the start of Southwest Quarter of the Northear Quarter of Fascist as south line of Said Lot 3 and marked by store the start of Southwest Quarter of the Northear Quarter of Fascist as south line of Said Lot 3 and marked by store the start of Southwest Corner of the STate of Ohio Force; these results in a case of Southwest Concrete monument witnessed by a 1-defined by south start of South S

This description was prepared by Albert W. Seabright, Surveyor 753. from survey made by him June 2-30, 1977.

1 1964 man -

TO ATTORNEY - Check for power line easements and rights of public road.


APPROVED FOR TRANSFER BY THE HOCKING COUNTY ENGINEER'S OFFICE

WY DAYE

PLAT OF A 2.929 ACRE TRACT AND A 2.168 ACRE TRACT FOR MIKE NIHISER

2.929 Ac. 2.168 Ac.

Situated in Benton Township, Hocking County, Ohio; being part of the East half of the Northeast quarter of Section 11, Township 11, Range 18.



REFERENCE BEARING:

The south line of the East half of the Northeast quarter as South 87 degrees 16 minutes 00 seconds West. Bearings are based upon an assumed meridian and are to denote angles only.

CERTIFICATION:

I hereby certify that an actual survey was made under my supervision of the premises shown hereon on the 10th day of March , 2008 and that the plat is a correct representation of the premises as described by said survey.

Registered Surveyor No. 8127

Survey by:

S. Vince Evans Surveying — S. Vince Evans P.S. 8127 64103 Woodgeard Road, Creola, Ohio 45622 Phone (740) 380—3884 FAX (740) 596—5831

SURVEY DESCRIPTION OF A 2.929 ACRE TRACT FOR MIKE NIHISER

Situated in Benton Township, Hocking County, Ohio; being part of the East half of the Northeast quarter of Section 11, Township 11, Range 18; and being more particularly described as follows:

Being part of a 5.065 acre tract as described in deed book Volume OR350, Page 325 to Entrust Great Lakes, LLC..

Commencing at a 3/4" iron pipe found at the Southeast corner of the East half of the Northeast quarter; Thence South 87 degrees 16 minutes 00 seconds West a distance of 218.90 feet to a 5/8" iron pin set, and being the point of Beginning of the tract of land to be described;

Thence South 87 degrees 16 minutes 00 seconds West a distance of 356.04 feet to a 3/4" iron pipe found;

Thence North 27 degrees 12 minutes 54 seconds East a distance of 758.21 feet to a Point in the west edge of State Route 374, passing a 3/4" iron pipe found at a distance of 721.39 feet;

Thence along said State Route 374, South 18 degrees 01 minutes 31 seconds East a distance of 167.99 feet to a Point in the west lane of State Route 374;

Thence South 82 degrees 30 minutes 23 seconds West a distance of 23.45 feet to a 5/8" iron pin set on the westerly right of way of said State Route 374, being 100.00 feet perpendicular from the west line of 2.929 acre tract;

Thence South 02 degrees 17 minutes 56 seconds West a distance of 494.89 feet to the point of beginning and containing 2.929 acres, more or less, subject to the public easement of said State Route 374 and any public or private easements of record.

The above 2.929 acre survey was based upon information obtained from tax maps, deed descriptions, previous surveys, existing monumentation, and an existing public road. The reference bearing for this survey is the south line of the East half of the Northeast quarter as South 87 degrees 16 minutes 00 seconds West. Bearings are based upon an assumed meridian and are to denote angles only.

All iron pins set by this survey are 5/8" by 30" and are capped by a 1-1/4" plastic identification cap stamped "SVE-8127".

The above described property was surveyed by S. Vince Evans, Ohio Registered Surveyor No. 8127, on March 10, 2008.

EVANS

S. Vince Evans, P. S. 8127

Survey by: S. Vince Evans Surveying

S. Vince Evans, P. S. 8127 64103 Woodgeard Road Creola, Ohio 45622

Phone (740) 380-3884 FAX (740) 596-5831

APPROVED MATHEMATICALLY

Hocking County Engineer's Office

By: MC+Date: M. 3 D. 11 Y. 08

Pending Health Rept And

Planning Committee April

SURVEY DESCRIPTION OF A 2.168 ACRE TRACT FOR MIKE NIHISER

Situated in Benton Township, Hocking County, Ohio; being part of the East half of the Northeast quarter of Section 11, Township 11, Range 18; and being more particularly described as follows:

Being part of a 5.065 acre tract as described in deed book Volume OR350, Page 325 to Entrust Great Lakes, LLC..

Beginning at a 3/4" iron pipe found at the Southeast corner of the East half of the Northeast quarter;

Thence South 87 degrees 16 minutes 00 seconds West a distance of 218.90 feet to a 5/8" iron pin set;

Thence North 02 degrees 17 minutes 56 seconds East a distance of 494.89 feet to a 5/8" iron pin set;

Thence North 82 degrees 30 minutes 23 seconds East a distance of 23.45 feet to a Point in the west lane of State Route 374;

Thence along said State Route 374, South 61 degrees 56 minutes 13 seconds East a distance of 198.94 feet to a Point in the east lane of said State Route 374, and on the east line of the East half of the Northeast quarter;

Thence with the east line of the East half of the Northeast quarter, South 00 degrees 00 minutes 00 seconds East a distance of 393.52 feet, passing a 5/8" iron pin set at a distance of 16.90 feet, to the point of beginning and containing 2.168 acres, more or less, subject to the public easement of said State Route 374 and any public or private easements of record.

The above 2.168 acre survey was based upon information obtained from tax maps, deed descriptions, previous surveys, existing monumentation, and an existing public road. The reference bearing for this survey is the south line of the East half of the Northeast quarter as South 87 degrees 16 minutes 00 seconds West. Bearings are based upon an assumed meridian and are to denote angles only.

All iron pins set by this survey are 5/8" by 30" and are capped by a 1-1/4" plastic identification cap stamped "SVE-8127".

The above described property was surveyed by S. Vince Evans, Ohio Registered Surveyor No. 8127, on March 10, 2008.

Survey by: S. Vince Evans Surveying S. Vince Evans, P. S. 8127 64103 Woodgeard Road Creola, Ohio 45622 Phone (740) 380-3884

FAX (740) 596-5831

STATIONED MAINEMATICALLY Hocking County Engineer's Office

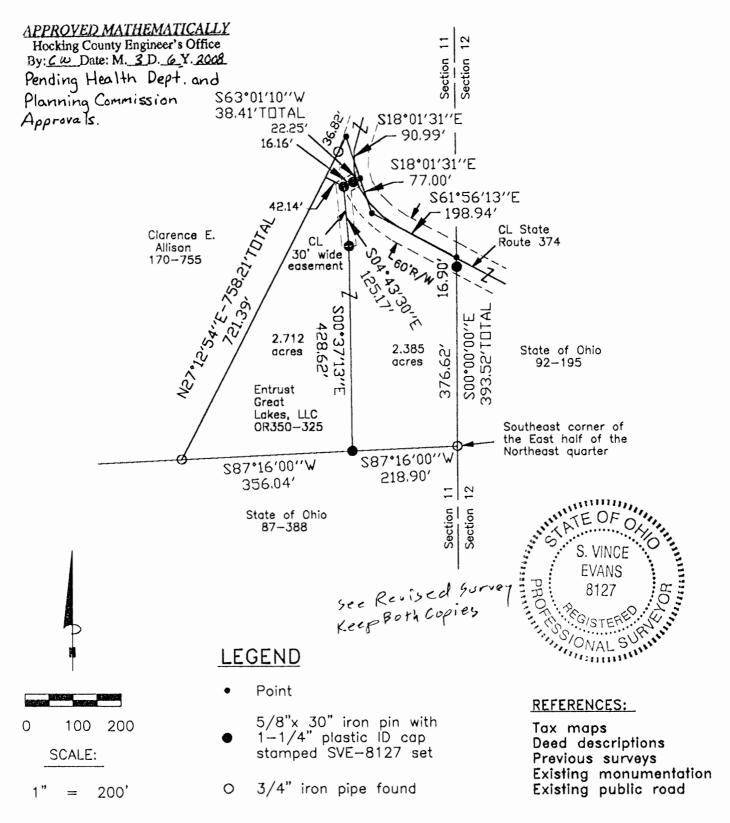
By: A16-Date: M. D. 114.08

Fending Health Dat And Planning

Commission Approvals

PLAT OF A 2.712 ACRE TRACT, A 2.385 ACRE TRACT AND A 30 FEET WIDE BY 163.582.385 Ac. FEET LONG CENTERLINE EASEMENT OF INGRESS AND EGRESS FOR MIKE NIHISER

Situated in Benton Township, Hocking County, Ohio; being part of the East half of the Northeast quarter of Section 11, Township 11, Range 18.



REFERENCE BEARING:

The south line of the East half of the Northeast quarter as South 87 degrees 16 minutes 00 seconds West. Bearings are based upon an assumed meridian and are to denote angles only.

CERTIFICATION:

I hereby certify that an actual survey was made under my supervision of the premises shown hereon on the 5th day of March , 2008 and that the plat is a correct representation of the premises as described by said survey.

Registered Surveyor No. 8127

Survey by:

S. Vince Evans Surveying — S. Vince Evans P.S. 8127 64103 Woodgeard Road, Creola, Ohio 45622

Phone (740) 380-3884 FAX (740) 596-5831

SURVEY DESCRIPTION OF A 2.712 ACRE TRACT FOR MIKE NIHISER

Situated in Benton Township, Hocking County, Ohio; being part of the East half of the Northeast quarter of Section 11, Township 11, Range 18; and being more particularly described as follows:

Being part of a 5.065 acre tract as described in deed book Volume OR350, Page 325 to Entrust Great Lakes, LLC..

Commencing at a 3/4" iron pipe found at the Southeast corner of the East half of the Northeast quarter; Thence South 87 degrees 16 minutes 00 seconds West a distance of 218.90 feet to a 5/8" iron pin set, and being the point of **Beginning** of the tract of land to be described;

Thence South 87 degrees 16 minutes 00 seconds West a distance of 356.04 feet to a 3/4" iron pipe found;

Thence North 27 degrees 12 minutes 54 seconds East a distance of 758.21 feet to a Point in the west edge of State Route 374, passing a 3/4" iron pipe found at a distance of 721.39 feet;

Thence along said State Route 374, South 18 degrees 01 minutes 31 seconds East a distance of 90.99 feet to a Point in the east lane of State Route 374;

Thence South 63 degrees 01 minutes 10 seconds West a distance of 38.41 feet to a 5/8" iron pin set on the westerly right of way of said State Route 374, being 42.14 feet perpendicular from the west line of 2.712 acre tract, and passing a 5/8" iron pin set at a distance of 22.25 feet;

Thence South 04 degrees 43 minutes 30 seconds East a distance of 125.17 feet to a 5/8" iron pin set;

Thence South 00 degrees 37 minutes 13 seconds East a distance of 428.62 feet to the point of beginning and containing 2.712 acres, more or less, subject to the public easement of said State Route 374 and any public or private easements of record.

The above 2.712 acre survey was based upon information obtained from tax maps, deed descriptions, previous surveys, existing monumentation, and an existing public road. The reference bearing for this survey is the south line of the East half of the Northeast quarter as South 87 degrees 16 minutes 00 seconds West. Bearings are based upon an assumed meridian and are to denote angles only.

All iron pins set by this survey are 5/8" by 30" and are capped by a 1-1/4" plastic identification cap stamped "SVE-8127".

The above described property was surveyed by S. Vince Evans, Ohio Registered Surveyor No. 8127, on March 5, 2008.

S. Vince Evans, P. S. 8127

Survey by: S. Vince Evans Surveying

S. Vince Evans, P. S. 8127 64103 Woodgeard Road Creola, Ohio 45622 Phone (740) 380-3884

FAX (740) 596-5831

APPROVED MATHEMATICALLY
Hocking County Engineer's Office

By: Cw Date: M. 3D. 6 Y. 2008

Pending Health Dept. and Planning Commission Approvals.

SURVEY DESCRIPTION OF A 2.385 ACRE TRACT FOR MIKE NIHISER

Situated in Benton Township, Hocking County, Ohio; being part of the East half of the Northeast quarter of Section 11, Township 11, Range 18; and being more particularly described as follows:

Being part of a 5.065 acre tract as described in deed book Volume OR350, Page 325 to Entrust Great Lakes, LLC..

Beginning at a 3/4" iron pipe found at the Southeast corner of the East half of the Northeast quarter;

Thence South 87 degrees 16 minutes 00 seconds West a distance of 218.90 feet to a 5/8" iron pin set;

Thence North 00 degrees 37 minutes 13 seconds West a distance of 428.62 feet to a 5/8" iron pin set;

Thence North 04 degrees 43 minutes 30 seconds West a distance of 125.17 feet to a 5/8" iron pin set;

Thence North 63 degrees 01 minutes 10 seconds East a distance of 38.41 feet to a Point in the east lane of State Route 374, passing a 5/8" iron pin set at a distance of 16.16 feet;

Thence along said State Route 374, South 18 degrees 01 minutes 31 seconds East a distance of 77.00 feet to a Point in the west lane of said State Route 374;

Thence South 61 degrees 56 minutes 13 seconds East a distance of 198.94 feet to a Point in the east lane of said State Route 374, and on the east line of the East half of the Northeast quarter;

Thence with the east line of the East half of the Northeast quarter, South 00 degrees 00 minutes 00 seconds East a distance of 393.52 feet, passing a 5/8" iron pin set at a distance of 16.90 feet, to the point of beginning and containing 2.385 acres, more or less, subject to the public easement of said State Route 374 and any public or private easements of record.

The above 2.385 acre survey was based upon information obtained from tax maps, deed descriptions, previous surveys, existing monumentation, and an existing public road. The reference bearing for this survey is the south line of the East half of the Northeast quarter as South 87 degrees 16 minutes 00 seconds West. Bearings are based upon an assumed meridian and are to denote angles only.

All iron pins set by this survey are 5/8" by 30" and are capped by a 1-1/4" plastic identification cap stamped "SVE-8127".

The above described property was surveyed by S. Vince Evans, Ohio Registered Surveyor No. 8127, on March 5, 2008.

Survey by: S. Vince Evans Surveying

S. Vince Evans, P. S. 8127 64103 Woodgeard Road Creola, Ohio 45622 Phone (740) 380-3884

FAX (740) 596-5831

EVANS

APPROVED MATHEMATICALLY Hocking County Engineer's Office By: Cω Date: M. 3 D. 6 Y. 2008

Pending Health Dept. and Planning Commission Approvals.

SURVEY DESCRIPTION OF A 30 FEET WIDE BY 163.58 FEET LONG CENTERLINE EASEMENT OF INGRESS AND EGRESS FOR MIKE NIHISER

Situated in Benton Township, Hocking County, Ohio; being part of the East half of the Northeast quarter of Section 11, Township 11, Range 18; and being more particularly described as follows:

Being part of a 5.065 acre tract as described in deed book Volume OR350, Page 325 to Entrust Great Lakes, LLC..

Beginning at a Point in the east lane of State Route 374, being the North corner of a 2.385 acre tract;

Thence with the centerline of said 30 feet wide centerline easement of ingress and egress, South 63 degrees 01 minutes 10 seconds West a distance of 38.41 feet to a 5/8" iron pin set, passing a 5/8" iron pin set at a distance of 22.25 feet;

Thence South 04 degrees 43 minutes 30 seconds East a distance of 125.17 feet to a 5/8" iron pin set and being the end of said 30 feet wide centerline easement of ingress and egress, subject to the public easement of said State Route 374 and any public or private easements of record.

The above easement survey was based upon information obtained from tax maps, deed descriptions, previous surveys, existing monumentation, and an existing public road. The reference bearing for this survey is the south line of the East half of the Northeast quarter as South 87 degrees 16 minutes 00 seconds West. Bearings are based upon an assumed meridian and are to denote angles only.

All iron pins set by this survey are 5/8" by 30" and are capped by a 1-1/4" plastic identification cap stamped "SVE-8127".

The above described property was surveyed by S. Vince Evans, Ohio Registered Surveyor No. 8127, on March 5, 2008.

EVANS

S. Vince Evans, P. S. 8127

Survey by: S. Vince Evans Surveying

S. Vince Evans, P. S. 8127 64103 Woodgeard Road Creola, Ohio 45622 Phone (740) 380-3884

FAX (740) 596-5831

APPROVED MATHEMATICALLY
Hocking County Engineer's Office

By: WB Date: M. 3 D. 6 Y. 2008