

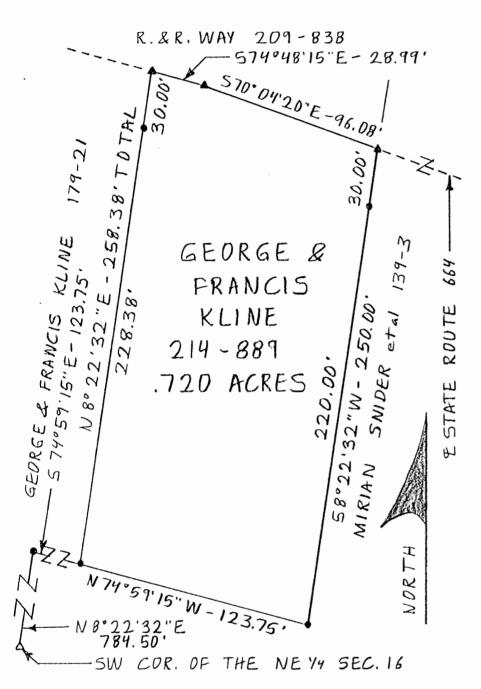
Notes to Surveys in sec 16 TP 11. R. 18. 28 Burnes Biging at C a Maple 10.583 & 9 ft A Stone Work 10 india N202 W 15 ft Sugar 5" dia 5 444 W 4 ft B. Stone Boald 18" dia 15 \$ \$77.8. 18 ft B oak 14" dia N80'2 W 8. ft D. Stone Buch 18 in dia N51 & 152 ft Buch 8" \$ 13 & 19 ft Scentify the foregoing is a true discription of the Surgery made By me Eff. Shard duft. Surgery offil 6" 1894 Hollo cherkey S. FROM RECORD OF SURVEYS BOOK #1 PAGE #20 #29 HOLKING COUNTY ENGINEERS OFFICE

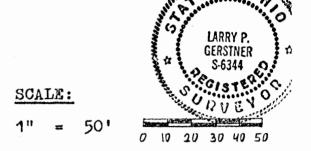
THIS PAGE LEFT BLANK INTENTIONALLY

THIS PAGE LEFT BLANK INTENTIONALLY

BENTON 16

Situated in Benton Township, Hocking County, Ohio; and being part of the West half of the Northeast quarter of Section 16, Township 11, Range 18.





LEGEND:

- \triangle 3/4" iron pin not found
- ▲ PK nail set
- 5/8" iron pin with 1-4" plastic ID cap set

REFERENCES:

Tax maps Deed descriptions Previous surveys Existing monumentation Existing public road

REFERENCE BEARING:

West line of the Northeast quarter of Section 16 as North 8 degrees 22 minutes 32 seconds East.

I hereby certify that an actual survey was made under my supervision of the premises shown hereon on the 11th day of October, 1990 and that the plat is a correct representation of the premises as described by said survey.

ann Purl 6344 Registered Surveyor No.

Survey by:

Larry P. Gerstner - Engineering and Surveying 119 West Main St., Logan, Ohio 43138 385-4260

Approved - Mathematically * Existing TRACT Hocking County Engineer's office By PLC Date 10-12-90

SURVEY DESCRIPTION OF .720 ACRE TRACT FOR GEORGE KLINE

Situated in Benton Township, Hocking County, Ohio; being part of the West half of the Northeast quarter of Section 16, Township 11, Range 18; and being more particularly described as follows:

Commencing for reference at a 3/4" iron pin not found at the Southwest corner of the Northeast quarter of Section 16; thence with the West line of said Northeast guarter North 8 degrees 22 minutes 32 seconds East a distance of 784.50 feet to a 5/8" iron pin set; thence leaving the West line of said Northeast quarter South 74 degrees 59 minutes 15 seconds East a distance of 123.75 feet to a 5/8" iron pin set and being the point of Beginning of the tract of land to be described;

thence North 8 degrees 22 minutes 32 seconds East a distance of 258.38 feet to a PK nail set in the center of State Route 664 and passing a 5/8" iron pin set at distance of 228.38 feet;

thence with the center of State Route 664 the following two bearings and distances:

1) South 74 degrees 48 minutes 15 seconds East a distance of 28.99 feet to a PK nail set;

2) South 70 degrees 04 minutes 20 seconds East a distance of 96.08 feet to a PK nail set;

thence leaving the center of State Route 664 South 8 degrees 22 minutes 32 seconds West a distance of 250.00 feet to a 5/8" iron pin set and passing a 5/8" iron pin set at a distance of 30.00 feet;

thence North 74 degrees 59 minutes 15 seconds West a distance of 123.75 feet to the point of beginning containing .720 acres more or less, subject to the public easement of said State Route 664 and any private easements of record.

The above .720 acre survey is intended to describe all of a one-half acre tract of land as deeded to George and Francis Kline, deed reference Volume 214, Page 889, Hocking County Recorder's Office. This survey was based upon information obtained from tax maps, deed descriptions, previous surveys, existing monumentation, and an existing public road. The reference bearing for this survey is the West line of the Northeast quarter of Section 16 as North 8 degrees 22 minutes 32 seconds East. All iron pins set by this survey are capped by a 1-1/4" plastic identification cap. The above described property was surveyed by Larry P. Gerstner, Ohio Registered Surveyor No. 6344, on October 11, 1990.



Jany P. Newber

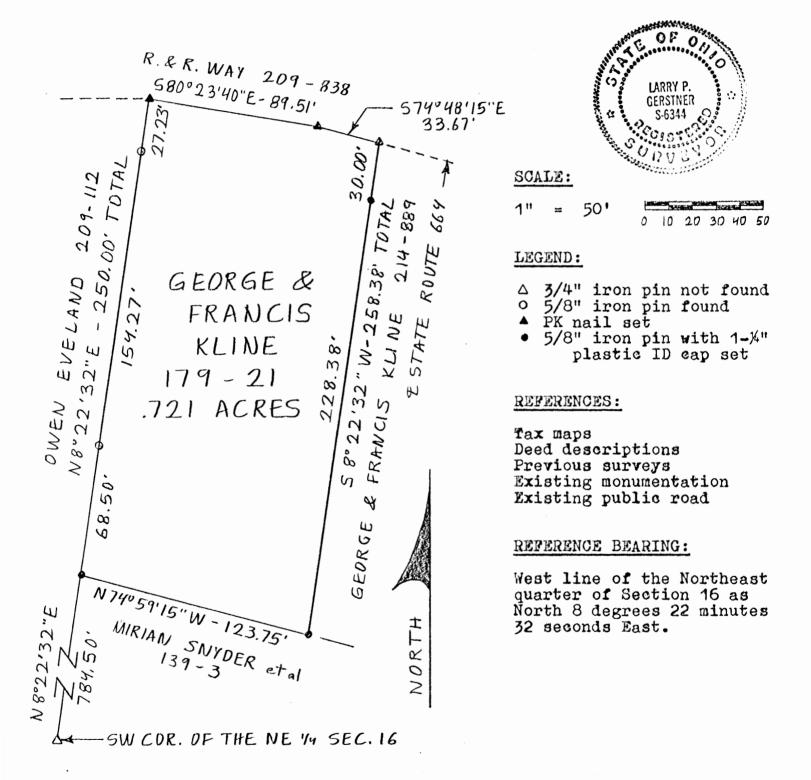
Survey by: Larry P. Gerstner - Engineering and Surveying 119 West Main Street, Logan, Ohio 43138 385-4260

Approved - Mathematically & Enisting Tran Hocking County Engineer's office By K-16 Date 10-12-00

BENTON 16

. 121AL.

Situated in Benton Township, Hocking County, Ohio; and being part of the West half of the Northeast quarter of Section 16, Township 11, Range 18.



I hereby certify that an actual survey was made under my supervision of the premises shown hereon on the 11th day of October, 1990 and that the plat is a correct representation of the premises as described by said survey.

Approved - Mathematically & Fxity Tract Hocking County Engineer's office By KLC Date 10-12-90

ann Registered Surveyor No. 6344

Survey by:

Larry P. Gerstner - Engineering and Surveying 119 West Main St., Logan, Ohio 43138 385-4260

SURVEY DESCRIPTION OF .721 ACRE TRACT FOR GEORGE KLINE

Situated in Benton Township, Hocking County, Ohio; being part of the West half of the Northeast quarter of Section 16, Township 11, Range 18; and being more particularly described as follows:

Commencing for reference at a 3/4" iron pin not found at the Southwest corner of the Northeast quarter of Section 16; thence with the West line of said Northeast quarter North 8 degrees 22 minutes 32 seconds East a distance of 784.50 feet to a 5/8" iron pin set and being the point of Beginning of the tract of land to be described;

thence continuing with the West line of said Northeast quarter North 8 degrees 22 minutes 32 seconds East a distance of 250.00 feet to a PK nail set in the center of State Route 664 and passing 5/8" iron pins found at distances of 68.50 feet and 222.77 feet;

thence leaving the West line of said Northeast quarter and with the center of State Route 664 the following two bearings and distances: 1) South 80 degrees 23 minutes 40 seconds East a distance of 89.51 feet

to a PK nail set;

2) South 74 degrees 48 minutes 15 seconds East a distance of 33.67 feet to a PK nail set;

thence leaving the center of State Route 664 South 8 degrees 22 minutes 32 seconds West a distance of 258.38 feet to a 5/8" iron pin set and passing a 5/8" iron pin set at a distance of 30.00 feet;

thence North 74 degrees 59 minutes 15 seconds West a distance of 123.75 feet to the point of beginning containing .721 acres more or less, subject to the public easement of said State Route 664 and any private easements of record.

The above .721 acre survey is intended to describe all of a one-half acre tract of land as deeded to George and Francis Kline, deed reference Volume 179, Page 21, Hocking County Recorder's Office. This survey was based upon information obtained from tax maps, deed descriptions, previous surveys, existing monumentation, and an existing public road. The reference bearing for this survey is the West line of the Northeast quarter of Section 16 as North 8 degrees 22 minutes 32 seconds East. All iron pins set by this survey are capped by a 1-1/4" plastic identification cap. The above described property was surveyed by Larry P. Gerstner, Ohio Registered Surveyor No. 6344, on October 11, 1990.



Jany P. Venter

Survey by: Larry P. Gerstner - Engineering and Surveying 119 West Main Street, Logan, Ohio 43138 385-4260

Approved - Mathematically & Enify Tear Hocking County Engineer's office By F-16 Date 10-12-90

ENTO <u> 16 /</u> BENTO Jurvey Scalo: 1 "= 100" tolde Nov: 1968 gloAc-SESWA BOOK ooi Beejn 2.80° 30%. Chappel Hill 317.00 O. a. A. 224.74 N. 74 . 05 - 40 . W. Part of the D.E. Quarter of the S. W. Quarter of Sec. No. 16, T. 11, R. 18 Benton Tup. Hocking Cousty, Ohio Situated in the State of Otio, County of Hocking, Town ship of Benton, being a part of the S.E. Quarter of the S.W. Quarter of Sec. 16, T. 11, R. 18 and bounded as Beginning at a nail in the center of Chappel Hill Rd said nail bears S! 82. 300.00 ft. From a point where the follows: Center of said Chappel Hill Rel. intersects the West line of Quarter - Puarter Destion of which this survey is a part. thence with the center of said road 5. 800-30: E. 317.00 ft. to a noil: thence S. 38° od W. 188.00 H. to an iron kin; then N. 14'0-05'-40" W. 224.74. Ft. to an iron bis; thence N. 70-53 140.20 ft. to the beginning. Containing (0.96 of on acro Decd reference: First Fract, 23 Ne. Val. 123 Pg. 152. Survey for: David Keith Lehman South Bloosing ville, Chio R.K. Histon APPROVED? HOCKING COUNTY ENGINEER'S DEEICE Tar DATE BY

BENTON 16 SEE TRALING PLAT SHOWING RE-SURVEY OF PREMISES DESCRIBED IN 2.5516A VOL. 188, 96.740, SITUATED IN THE E/2 OF THE NW/A, SEC. 16 BENTON JWP, T-JIN, R-J8W, MOCKING CO., OHIO NOTE: CETED BEARINGS ARE ROTATED TO MAGNETIC NORTH AS OBSERVED 9-7-83.

er operations and the second and the second at the second s

A. EVELAND YOL. 115 56.609 60.93 X(38"44'46"E CINALOCIAN,D VOL.)63 96.81 17.15 530.001 2.5516 ACRES へ VOL.)88 95.740 SCALE:) "=)00 27° \$ \$5° 0 200 200 VOL. 115 96.639 O = IRON PIN(S) W/I.D. CAP A. ENELAND = RIR SPIKE(S) = SPIKE NAIL(5) S RESIDENCE 20.29 58)°29'26'W 12.81 ST. RT. 664 REFERENCES: 589°42'33'W 86.03 'A9'57 COUNTY TAX PLATS 51.16 1880 RLAT RECORDS EXISTING FOLCES DEEDS (ASNOTED ON A. EVELAND SLAT) VOL.115 96.609 Approved - Mathematically Hocking County Engineer's office Date 7-133 EAISTING PARCEL I HERREY DECLARE THAT THIS SHAT IS A TRUE AND ACCURATE PRPRESENTATION OF THE PREMISES EAOWN AFREON AS DEFERMINED え BY AN ACTUAL SURVEY MADE UNDER MY DIRECT SUPERVISION ON THE 7TH DAY OF 1.1 SEPTEMBER, 1983. 1 SE COR. FRAC. LOT 1, X ATE O P SEC. 16, BENTON JWP. 10.6803 OHID REGISTERED SURVEYOR 35.0 ACHACLY. 1 A STATE OF STATE BERRY 5-6803 GISTERE URVEYOR URVET

DESCRIPTION OF SURVEY FOR

DAN CHILCOTE

Being the premises described in Volume 188, Page 740, Hocking County Recorder's Office, situated in the East half of the Northwest Quarter of Section 16, Benton Twp., T-11N, R-18W, Hocking County, Ohio and being more par= ticularly described as follows:

Beginning at a point in the center of St. Rt. 664 from which the SE corner of Frac. Lot 1, Sec. 16 Benton Twp., T-11 N, R-18 W, bears S 7° 49' 45" W 1466.70 ft.;

Thence, with the centerline of said St. Rt. 664 the following three (3) courses: S 89° 42' 33" W 86.03 ft. to a spike nail set; S 81° 29' 26" W 112.81 ft. to a spike nail set; and S 76° 49' 57" W 51.16 ft. to a R/R spike set;

Thence, leaving the centerline of St. Rt. 664, N 7° 49' 45" E 395.90 ft. to a point at the base of an existing rock cliff;

Thence, with the base of said rock cliff the following two (2) courses: N 38⁰ 44' 46" E 17.15 ft. to a spike nail set; and N 59⁰ 49' 15" E 195.96 ft. to a spike nail set;

Thence, leaving said rock cliff, N 59[°] 49' 15" E 98.96 ft. to a spike nail set;

Thence, with the West line of 9.0 ac. tract recorded in Vol. 163, Pg. 81, S 7^o 49' 45" W, passing iron pins with attached identification caps set at 60.93 ft. and 509.71 ft., going a total distance of 530.00 ft. to the place of beginning, containing 2.5516 acres, and being subject to the right-of-way of St. Rt. 664 and all easements of record.

Cited bearings are rotated to magnetic North as observed 9-7-83.

The above description is the result of an actual survey made by Michael P. Berry, Ohio Registered Surveyor Number 6803, on September 7, 1983.

Approved - Mathematically Hocking County Engineer's office W Date 7-Existing "

i de la constante la constante alla qui

3

s.

No. 6803 Michael

PLAT OF A 75.267 ACRE TRACT FOR WILLIAM WILDER SECIL

Situated in Benton Township, Hocking County, Ohio; being part of the Northeast quarter Southeast quarter of Section 17, and all of the Northwest quarter of the Southwest quarter of Section 16, both of Township 11, Range 18. TOTHL

Approved - Mathematically

Hocking County Engineer's Office

Forthe DATE 8-26-99

REFERENCES:

Tax maps Deed descriptions Previous surveys Existing monumentation Existing public road Agreed upon property lines

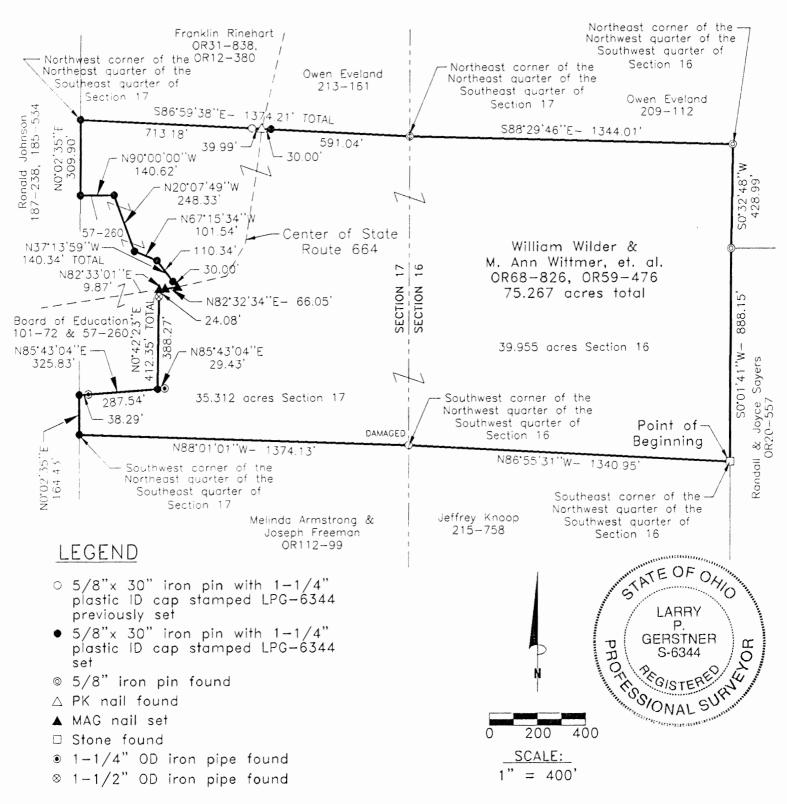
BENTON 17+16

39.955 Ac

75.267Ac.

ろグ・ろにイ

of



REFERENCE BEARING:

The East line of Section 17 as South 0 degrees 00 minutes 00 seconds East. Bearings are based upon an assumed meridian and are to denote angles only.

CERTIFICATION:

I hereby certify that an actual survey was made under my supervision of the premises shown hereon on the 23rd day of August, 1999 and that the plat is a correct representation of the premises as described by said survey.

ann Surveyor Registered No. 6344

Survey by:

Larry P. Gerstner - Engineering and Surveying 9 East Second Street, Suite A, Logan, Ohio 43138 (740) 385-4260

SURVEY DESCRIPTION OF A 75.267 ACRE TRACT FOR WILLIAM WILDER

Situated in Benton Township, Hocking County, Ohio; being part of the Northeast quarter of the Southeast quarter of Section 17, and all of the Northwest quarter of the Southwest quarter of Section 16, both of Township 11, Range 18; and being more particularly described as follows:

Beginning at a stone found at the Southeast corner of the Northwest quarter of the Southwest quarter of Section 16; thence North 86 degrees 55 minutes 31 seconds West a distance of 1340.95 feet to a damaged 5/8" iron pin previously set at the Southwest corner of the Northwest quarter of the Southwest quarter of Section 16;

thence going into Section 17 North 88 degrees 01 minutes 01 second West a distance of 1374.13 feet to a 5/8" iron pin set at the Southwest corner of the Northeast quarter of the Southeast quarter of Section 17;

thence North 0 degrees 02 minutes 35 seconds East a distance of 164.43 feet to a 5/8" iron pin set; thence North 85 degrees 43 minutes 04 seconds East a distance of 325.83 feet to a 5/8" iron pin set,

passing a 1-1/4" OD iron pipe found at a distance of 38.29 feet, and from which a 1-1/4" OD iron pipe found bears North 85 degrees 43 minutes 04 seconds East at a distance of 29.43 feet;

thence North 0 degrees 42 minutes 23 seconds East a distance of 412.35 feet to a MAG nail set in the center of State Route 664 and passing a 1-1/2" OD iron pipe found at a distance of 388.27 feet;

thence with the center of State Route 664 the following two bearings and distances:

1) North 82 degrees 33 minutes 01 second East a distance of 9.87 feet to a MAG nail set;

2) North 82 degrees 32 minutes 34 second East a distance of 66.05 feet to a MAG nail set;

thence leaving the center of State Route 664 North 37 degrees 13 minutes 59 seconds West a distance of 140.34 feet to a 5/8" iron pin set and passing a 5/8" iron pin set at a distance of 30.00 feet;

thence North 67 degrees 15 minutes 34 seconds West a distance of 101.54 feet to a 5/8" iron pin set;

thence North 20 degrees 07 minutes 49 seconds West a distance of 248.33 feet to a 5/8" iron pin set;

thence North 90 degrees 00 minutes 00 seconds West a distance of 140.62 feet to a 5/8" iron pin set;

thence North 0 degrees 02 minutes 35 seconds East a distance of 309.90 feet to a 5/8" iron pin set at the Northwest corner of the Northeast quarter of the Southeast quarter of Section 17;

thence South 86 degrees 59 minutes 38 seconds East a distance of 1374.21 feet to a 5/8" iron pin found at the Northeast corner of the Northeast quarter of the Southeast quarter of Section 17, passing a 5/8" iron pin previously set at a distance of 713.18 feet, a PK nail found in the center of State Route 664 at a distance of 753.17 feet, and a 5/8" iron pin set at a distance of 783.17 feet;

thence going back into Section 16 South 88 degrees 29 minutes 46 seconds East a distance of 1344.01 feet to a 5/8" iron pin found at the Northeast corner of the Northwest quarter of the Southwest quarter of Section 16;

thence South 0 degrees 32 minutes 48 seconds West a distance of 428.99 feet to a 5/8" iron pin found;

thence South 0 degrees 01 minutes 41 seconds West a distance of 888.15 feet to the point of beginning, containing 75.267 acres more or less with 39.955 acres more or less in Section 16 and 35.312 acres more or less in Section 17, and subject to the public easement of State Route 664 and any other public or private easements of record.

The above 75.267 acre survey is intended to describe part of the Northeast quarter of the Southeast quarter of Section 17 and all of the Northwest quarter of the Southwest quarter of Section 16 both as deeded to William Wilder and M. Ann Wittmer, et. al., deed references Volume OR68, Page 826, and Volume OR59, Page 476, all of the Hocking County Recorder's Office. This survey was based upon information obtained from tax maps, deed descriptions, previous surveys, existing monumentation, an existing public road, and agreed upon property lines. The reference bearing for this survey is the East line of Section 17 as South 0 degrees 00 minutes 00 seconds East. Bearings are based upon an assumed meridian and are to denote angles only. All iron pins set by this survey or previously are 5/8" by 30" and are capped by a 1-1/4" plastic identification cap stamped LPG-6344. The above described property was surveyed by Larry P. Gerstner, Ohio Registered Surveyor No. 6344, on August 23, 1999.

OF OHIO STATE LARRY P GERSTNER JOHC Ľ, S-6344 GISTERED IS SIONAL SUR

Approved - Mathematically Hicking County Engineer's Office

1AN DATE 8-26-99

Survey by: Larry P. Gerstner - Engineering and Surveying 9 East Second Street, Suite A, Logan, Ohio 43138, 385-4260

		BENTON E"2 NE
	SECTION 16 - T.11 -	
		Scale /= 20
•		
analogo alexandro de antica de la casa de la decada de la decada de e		
		· · · · · · · · · · · · · · · · · · ·
		5. 82° 2 2'in/
		5, 84° 4 4' W 1330, 74'
		· · · · · · · · · · · · · · · · · · ·
_		
	2	`
		· ·
	A 	
10. 	2	•
		<u>5.84° 44'E</u> 135% 03'
	•	1351.03'
· • .		
	· · · · · · · · · · · · · · · · · · ·	•
	1	
	STATE FOREST LAND SURVEYS	
	LAND SURVEYS	
	LAND SOLVETS (DIVISION OF FORESTRY) HOCKING COUNTY	
and the second	HOCKING COUNTY	a a a a an
	ENGINEERS OFFICE	

graphics

National Graphics Corp., Cols., O. Form No. L12-2 BENTON 16 What SEP+ 39.766 Ar.

Warranty Deed By A Corporation

Rev. Code \$301,.02,.04

KNOW ALL MEN BY THESE PRESENTS: That CENTRAL OHIO AREA COUNCIL BOY SCOUTS OF AMERICA, INC.

a corporation duly incorporated under the Laws of the State of Ohio . County of Franklin of Columbus of the City in consideration of the sum of Ohio and State of One Dollar (\$1.00) and other good and valuable considerations to it paid by RAY A. ANDREAS and BARBARA K. ANDREAS . County of of of the Kent City , the receipt of which is hereby acknowledged, and State of Ohio doth hereby GRANT, BARGAIN, SELL AND CONVEY to the said RAY A. ANDREAS and BARBARA K. ANDREAS heirs and assigns forever, the following REAL ESTATE, situated in the their ·, and in in the State of Ohio County of Hocking and bounded and described as follows: of the Benton Township Being a part of the west one-half of the southeast quarter of Section 16, Benton Twp. 11, R. 18, Hocking County, Ohio, and beginning for the same at the northeast corner of said west half of the southeast quarter section, thence S 4° 17' W. 1440.69 ft. to an iron pin, from which an 8" Hickory bears N 8° 30' E 37.7 ft. and a 6" black oak bears N 51° 45' É 10.5 ft.; thence continuing on said course S 4° 17' W 30.16 ft. to the center of the township road; thence with the center of the said township road, N 72° 24' W 134.83 ft. to a point; thence N 76° 15' West 383.80 ft. to a point; thence N 23° 47' E 18.07 ft. to an iron pin, thence following a fence N 66° 20' W 428.05 ft. to a stake; thence with the said fence N 73° 20' W 419.21 ft. to an iron pin, from which a 10" maple bears N 19° 00' W. 4.6 ft.; and a 36" black oak bears S 7° 00' W 19.4 ft.; thence with the west line of said quarter section N 4° 17' E 1153.87 ft. to an iron pin; thence with the north line of said quarter section, S 84° 32' E 1306.56 ft. to a concrete monument, same being a boundary marker of the Ohio Forest; thence continuing on the said course S 84° 32' E 10 ft. to the place of beginning, containing 39.766 acres.

Approved - Mathematically Hocking County Engineer's office By <u>47</u> Data <u>4-18-35</u> Existing Poscription 85 Page 406

Last Transfer: Vol.

their

TO HAVE AND TO HOLD said premises, with all the privileges and appurtenances thereunto belonging, to the said

RAY A. ANDREAS and BARBARA K. ANDREAS heirs and assigns forever.

And the said CENTRAL OHIO AREA COUNCIL BOY SCOUTS OF AMERICA, INC.

: BEING A PART OF THE SEX OF SELIG, BENTON TWP., THU, Two NOTE CATED PARTICE AND PARE OF THE DUTY LINE OF THE WILL OF THE JEYA AS RUXINERS NET '07'08"W. Approved - Mathematically Hocking County Engineer's Office B. ANDREAS SY Jul DATE 7-26-05 407 720M-1003/05CU 0.2. 240, 830 25.75 Ac., V.L. 163. CONDITIONAL APPROVAL/ 2.93 TRANSFER Not to be used as 137.50 D. ANDREAS 520°40 separate building site or 08.240,8-330 transferred as an independent 0.1323/s parcel in the future without Planning Commission and/or (9.05-579°22 44 E 4 CORD. 255 V2.163 XC26°38.54W 72.93' Ń 33.33' 0 F 570°02:28 W 63.23 545°5542 W LLE COR. 25.78 A: + 2007 32.31 VOL. 163 R.93 531 22 39 W 76.46 0 25 50 525'5123W (SCALE - 1 = NO) AA.22 OF TOKAD LOOK (DEKS), COURT THE REATS W/1/2 2DCATESTAND MOTOR TO TIME L.Masevorez ~~3B3-6203 RETURNAL ESTER VOL. 163 85.93 OR. NX. 79, R. 394 sur the most som sites that 45512. E. E 2000 22, 20th 334: 53556 1.0039 (7-26-05) OHO PICKERED JANES W. 6803

DESCRIPTION OF SURVEY FOR MS. BARBARA ANDREAS

Being a part of the 25.78 Ac. tract transferred to Larry Menchhofer in Vol. 163, Pg. 93, Hocking Co. Deed Records, situated in the SE ¼ of Sec. 16, Benton Twp., T-11N, R-18W, Hocking Co., Ohio, and being more particularly described as follows:

Beginning at a point in the center of Co. Rd. No. 255 from which the intersection of the centerline of said Co. road with the east line of the W $\frac{1}{2}$ of the SE $\frac{1}{4}$ bears S 79 degrees 29' 44" E a distance of 392.40 ft., said point being the NE corner of the present 25.78 Ac. parent tract;

Thence with the centerline of said Co. Rd. 255 the following five (5) courses:

- 1) N 86 degrees 38' 54" W a distance of 33.33 ft. to a point;
- 2) S 70 degrees 02' 28" W a distance of 63.88 ft. to a point;
- 3) S 45 degrees 55' 42" W a distance of 38.31 ft. to a point;
- 4) S 31 degrees 42' 39" W a distance of 76.46 ft. to a point;
- 5) S 25 degrees 51' 23" W a distance of 44.22 ft. to a point;

Thence with part of the west and north lines of said 25.78 Ac. tract the following two (2) courses;

- 1) N 14 degrees 23' 59" E, passing an iron pin set at 66.00 ft., going a total distance of 179.25 ft. to an iron pin set;
- 2) S 80 degrees 40' 42" E, passing an iron pin set at 76.00 ft., going a total distance of 137.56 ft. to the place of beginning, containing 0.1323 acre, more or less, and being subject to the right-of-way of Co. Rd. 255 and all valid easements.

Cited bearings are based on the south line of the W $\frac{1}{2}$ of the SE $\frac{1}{4}$ as running N 87 degrees 07' 08" W.

All iron pins described as being set are 5/8" X 30" with a 1 ¹/₄" I.D. cap stamped "M.P.B. S-6803".

The above description is the result of an actual survey made by Michael P. Berry, Ohio Registered Surveyor No. 6803, on March 22, 2005.

Approved - Mathematically Hocking County Engineer's Office DATE 7-26-05

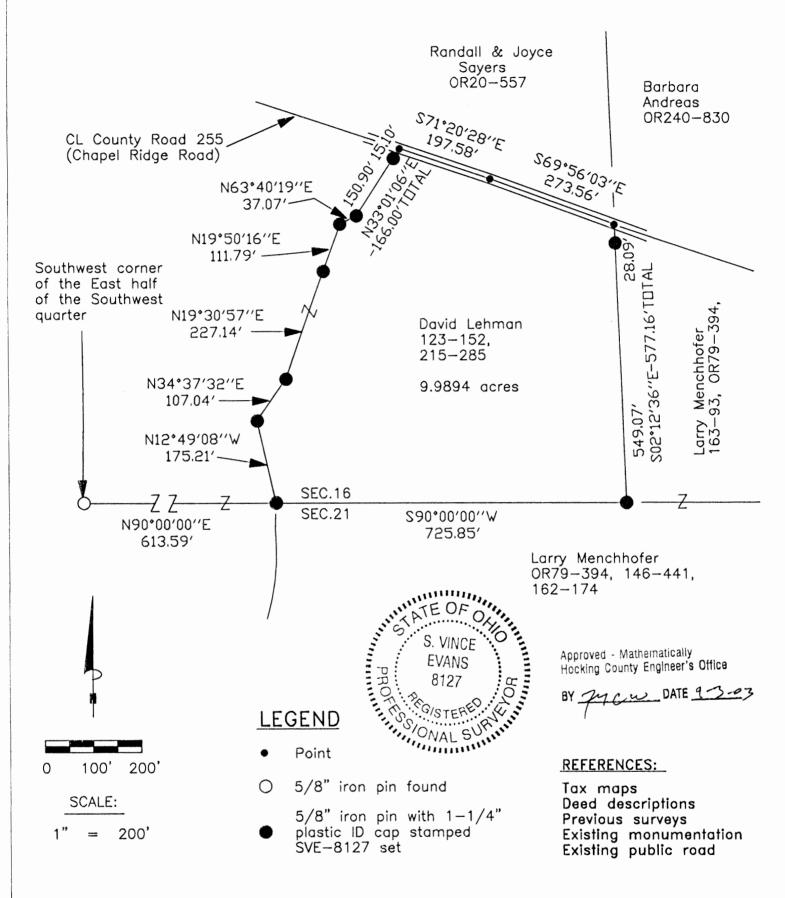
CONDITIONAL APPROVAL/ TRANSFER Not to be used as separate building site or transferred as an independent parcel in the future without Planning Commission and/or Health Department approval

Michael P. Berry

Benton Tup. Sec. 14 9,9894 Ac

PLAT OF A 9.9894 ACRE TRACT FOR DAVID LEHMAN

Situated in Benton Township, Hocking County, Ohio; being part of the East half of the Southwest quarter of Section 16, Township 11, Range 18.



REFERENCE BEARING:

The South line of Section 16 as North 90 degrees 00 minutes 00 seconds East. Bearings are based upon an assumed meridian and are to denote angles only.

CERTIFICATION:

I hereby certify that an actual survey was made under my supervision of the premises shown hereon on the 27th day of August , 2003 and that the plat is a correct representation of the premises as described by said survey.

Registered Surveyor 8127 No.

Survey by:

SVE Surveying — S. Vince Evans P.S. 8127 37381 Davis Chapel Road, Logan, Ohio 43138 Phone (740) 380—3884 FAX (740) 380—0134

SURVEY DESCRIPTION OF A 9.9894 ACRE TRACT FOR DAVID LEHMAN

Situated in Benton Township, Hocking County, Ohio; being part of the East half of the Southwest quarter of Section 16, Township 11, Range 18; and being more particularly described as follows:

Being part of a 20.90 acre tract as described in deed book Volume 123, Page 152 to David Lehman.

Commencing for reference at a 5/8" iron pin found at the Southwest corner of the East half of the Southwest quarter of Section 16;

Thence with the South line of Section 16, North 90 degrees 00 minutes 00 seconds East a distance of 613.59 feet to a 5/8" iron pin set and being the point of **Beginning** of the tract of land to be described;

Thence leaving the South line of Section 16, North 12 degrees 49 minutes 08 seconds West a distance of 175.21 feet to a 5/8" iron pin set;

Thence North 34 degrees 37 minutes 32 seconds East a distance of 107.04 feet to a 5/8" iron pin set;

Thence North 19 degrees 30 minutes 57 seconds East a distance of 227.14 feet to a 5/8" iron pin set;

Thence North 19 degrees 50 minute 16 seconds East a distance of 111.79 feet to a 5/8" iron pin set;

Thence North 63 degrees 40 minutes 19 seconds East a distance of 37.07 feet to a 5/8" iron pin set;

Thence North 33 degrees 01 minutes 06 seconds East a distance of 166.00 feet to a Point in the centerline of County Road 255 (Chapel Ridge Road), passing a 5/8" iron pin set at a distance of 150.90 feet;

Thence with the centerline of said County Road 255, South 71 degrees 20 minutes 28 seconds East a distance of 197.58 feet to a Point;

Thence with the centerline of said County Road 255, South 69 degrees 56 minutes 03 seconds East a distance of 273.56 feet to a Point;

Thence leaving the centerline of said County Road 255, South 02 degrees 12 minutes 36 seconds East a distance of 577.16 feet to a 5/8" iron pin set at the Southeast corner of the East half of the Southwest quarter, passing a 5/8" iron pin set at a distance of 28.09 feet;

Thence with the South line of Section 16, South 90 degrees 00 minutes 00 seconds West a distance of 725.85 feet to the point of beginning and containing 9.9894 acres, more or less, subject to the public easement of said County Road 255 and any public or private easements of record.

The above 9.9894 acre survey was based upon information obtained from tax maps, deed descriptions, previous surveys, existing monumentation, and an existing public road. The reference bearing for this survey is the South line of Section 16 as North 90 degrees 00 minutes 00 seconds East. Bearings are based upon an assumed meridian and are to denote angles only.

All iron pins set by this survey are 5/8" by 30" and are capped by a 1-1/4" plastic identification cap stamped "SVE-8127".

The above described property was surveyed by S. Vince Evans, Ohio Registered Surveyor No. 8127, on August 27, 2003.

S. Vien an

S. Vince Evans, P. S. 8127

Survey by: SVE Surveying S. Vince Evans, P. S. 8127 37381 Davis Chapel Road Logan, Ohio 43138 Phone (740) 380-3884 FAX (740) 380-0134



Approved - Mathematically Hocking County Engineer's Office

BY DATE <u>9-3-03</u>

BENTON 13.78 -5-77 (See tracing) Boy ronpin Maxime M. Maxton 14200 14 1422 res 16. See Other Sur This Folder Ų 3,6, 1201.80 SOMPTIMO Acres Javid 13.78 Acres 1326.39 11.200 12 Cor 5Æ Larry R. Menchinst. 0ec, 10 PLAT OF 16.45 Ac. \$ 13.78 Ac. \$ 12 Ac. 11 Tra S.E. 1/4 of Sam 16 Twp. 11, R. 13, Banton Township, Hocking County, Ohio and an an

DESCRIPTION OF A 12.00 ACRE PARCEL OF LAND SITUATED IN THE SOUTHEAST QUARTER OF SECTION 14, TOWNSHIP 11, RANGE 18, DENTON TOWNSHIP, HOCKING COUNTY, OHIC AND BEING MORE ACCURATELY DESCRIPTION AS FOLLOWS:

BEGINNING AT AN IRON PIN IN THE SOUTHEAST CORNER OF THE SOUTHEAST QUARTER OF SAID SECTION THENCE NORTH 4-17 EAST A DISTANCE OF 1201.80 FEET TO A SPIKE IN CHAPEL RIDGE ROAD; THENCE NORTH 72-26 WEST A DISTANCE OF 145.66 FEET TO A SPIKE; THENCE NORTH 76-15 VEST A DISTANCE OF 94.54 FEET TO A SPIKE IN CHAPEL RIDGE ROAD; THENCE SOUTH 20-39-30 WEST A DISTANCE OF 1318.76 FEET TO A SPIKE IN CHAPEL RIDGE ROAD; THENCE SOUTH 20-39-30 WEST A DISTANCE OF 1318.76 FEET TO AN IRON PIN; THENCE SOUTH 87-05 EAST A DISTANCE OF 606.85 FEET TO AN IRON PIN THE TRUE PLACE OF BEGINNING AND CONTAINING 12.00 ACRE OF LAND SUBJECT TO ALL EASEMENTS AND RIGHT-OF- WAYS OF HECORD.

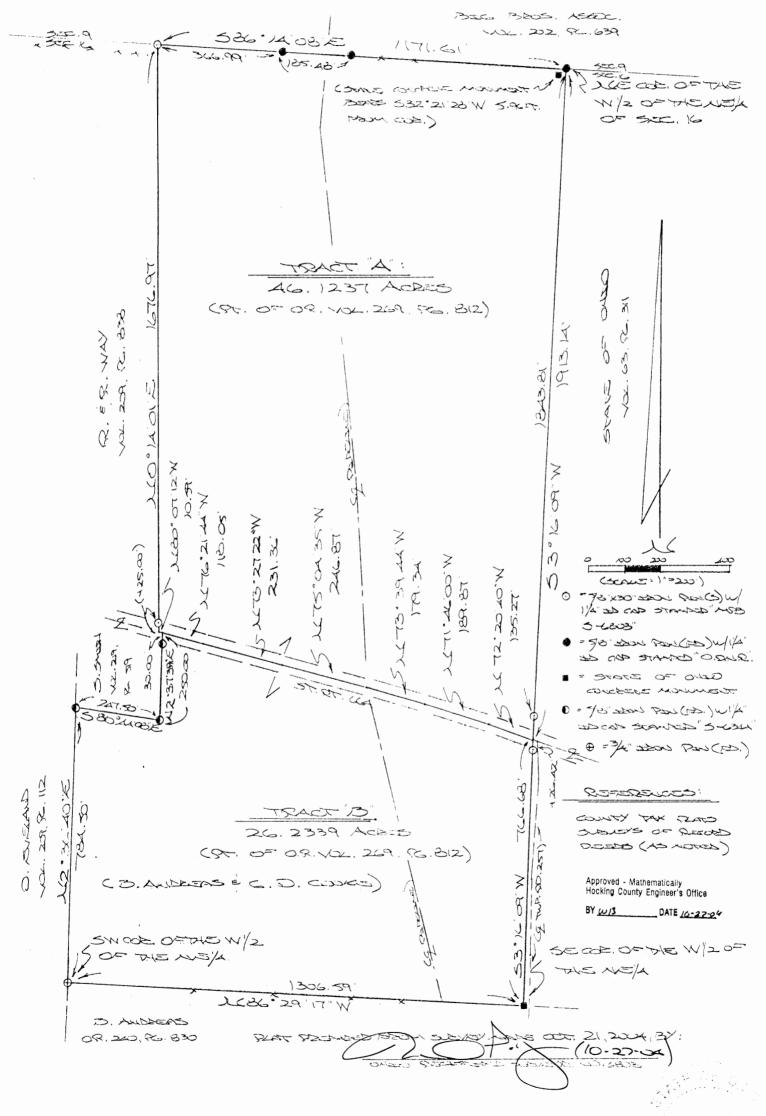
APPROVED FOR TRANSFER BY THE HOCKING COUNTY ENGINEER'S OFFICE DATE 7-5-27

JOHN V. HORST, Reg. Surveyor #4522



BESKE A SART OF THE W/2 OF THE ME'/2 OF SEC. 16 BENTON TWA, T-11, RYBW, ADCRERG CD., 0430

ALEN DIF TO IN DIF TO THE MACH BA LA CAME ELA CANSARCE LEVED I DAN. W'BOITO TO TO A LA LE DE TO



DESCRIPTION OF SURVEY FOR BARBARA ANDREAS, Et. Al.

TRACT "B":

Being a part of the tract of land described in Vol. 269, Pg. 812, Hocking Co. Official Records, situated in the W 1/2 of the NE 1/4 of Sec. 16, Benton Twp., T-11N, R-18W, Hocking Co., Ohio, and being more particularly described as follows:

Beginning at a State of Ohio concrete monument found on the SE corner of said W 1/2 of the NE 1/4;

Thence, with the south line of said W 1/2, N 86 degrees 29' 17" W a distance of 1306.59 ft. to a 3/4" iron pin found on the SW corner of the W 1/2 of the NE 1/4;

Thence, with the west line of said W 1/2, N 2 degrees 36' 40" E a distance of 784.50

ft. to an iron pin found on the SW corner of the tracts described in Vol. 219, Pg. 519;

Thence, with the south and east lines of said tracts the following two (2) courses:

S 80 degres 44' 08" E a distance of 247.50 ft. to an iron pin found;
 N 2 degrees 37' 39" E, passing an iron pin found at 220.00 ft., going a

total distance of 250.00 ft. to a point in the center of St. Rt. 664;

Thence with the centerline of said state route the following six (6) courses:

1) S 76 degrees 21' 44" E a distance of 118.05 ft. to a point;

2) S 73 degrees 27' 22" E a distance of 231.36 ft. to a point;

3) S 75 degrees 04' 35" E a distance of 246.87 ft. to a point;

4) S 73 degrees 39' 44" E a distance of 179.34 ft. to a point;

5) S 71 degrees 46' 00" E a distance of 189.87 ft. to a point;

6) S 72 degrees 20' 40" E a distance of 135.27 ft. to a point on the east line of said W 1/2 of the NE 1/4;

Thence, with said east line and partly within the right-of-way of Twp. Rd. 257, S 3 degrees 16' 09" W, passing an iron pin set at 26.42 ft., going a total distance of 766.68 ft. to the place of beginning, containing 26.2339 acres, more or less, and being subject to the rights-of-way of Twp. Rd. 257, St. Rt. 664 and all valid easments.

Cited bearings are based on the north line of the W 1/2 of the NE 1/4 of Sec. 21 as running N 87 degrees 07' 08" W.

All iron pins described as as being set are 5/8" X 30" with a 1 1/4" I.D. cap stamped "M.P.B. S-6803".

All iron pins described as being found are, unless otherwise noted, 5/8" with a 1 1/4" I.D. cap stameped "S-6344".

The above description is the result of an acutal survey made by Michael P. Berry, Ohio Registerd Surveyor No. 6803, on Oct. 21, 2004.

Approved - Mathematically Hocking County Engineer's Office

BY WB DATE 10-27-04

(0-2-val Michael P. Berry

DESCRIPTION OF SURVEY FOR BARBARA ANDREAS, Et. Al.

TRACT "A":

Being a part of the tract of land described in Vol. 269, Pg. 812, Hocking Co. Official Records, situated in the W 1/2 of the NE 1/4 of Sec. 16, Benton Twp., T-11N, R-18W, Hocking Co., Ohio, and being more particularly described as follows:

Beginning at a 5/8" iron pin with a 1 1/4" I.D. cap stamped "O.D.N.R." found on the NE 1/4 of Sec. 16, said pin being referenced by a State of Ohio concrete monument found which bears S 32 degrees 21' 28" W a distance of 5.96 ft.;

Thence, with the east line of said W 1/2, S 3 degrees 16' 09" W, passing an iron pin set at 1843.81 ft., going a total distance 1913.14 ft. to a point in the center of St. Rt. 664;

Thence with the centerline of said state route the following seven (7) courses:

1) N 72 degrees 20' 40" W a distance of 135.27 ft. to a point;

2) N 71 degrees 46' 00" W a distance of 189.87 ft. to a point;

3) N 73 degrees 39' 44" W a distance of 179.34 ft. to a point;

4) N 75 degrees 04' 35" W a distance of 246.87 ft. to a point;

5) N 73 degrees 27' 22" W a distance of 231.36 ft. to a point;

6) N 76 degrees 21' 44" W a distance of 118.05 ft. to a point;

7) N 80 degrees 07' 12" W a distance of 10.59 ft. to a point;

Thence, leaving St. Rt. 664 and with the east line of the 9.00 Ac. tract described in Vol. 209, Pg. 838, N 0 degrees 14' 01" E, passing an iron pin set at 25.00 ft., going a total distance of 1676.97 ft. to an iron pin set on the north line of Sec. 16;

Thence, with said north line, S 86 degrees 14' 08" E, passing iron pins found at 366.99 ft. and 552.47 ft., going a total distance of 1171.61 ft. to the place of beginning, containing 46.1237 acres, more or less, and being subject to the right-of-way of St. Rt. 664 and all valid easements.

Cited bearings are based on the north line of the W 1/2 of the NE 1/4 of Sec. 21 as running N 87 degrees 07' 08" W.

All iron pins described as being set are 5/8" X 30" with a 1 1/4" I.D. cap stamped "M.P.B. S-6803".

All iron pins described as being found are 5/8" with a 1 1/4" I.D. cap stamped "O.D.N.R."

The above description is the result of an actual survey made by Michael P. Berry, Ohio Registered Surveyor No. 6803, on Oct. 21, 2004.

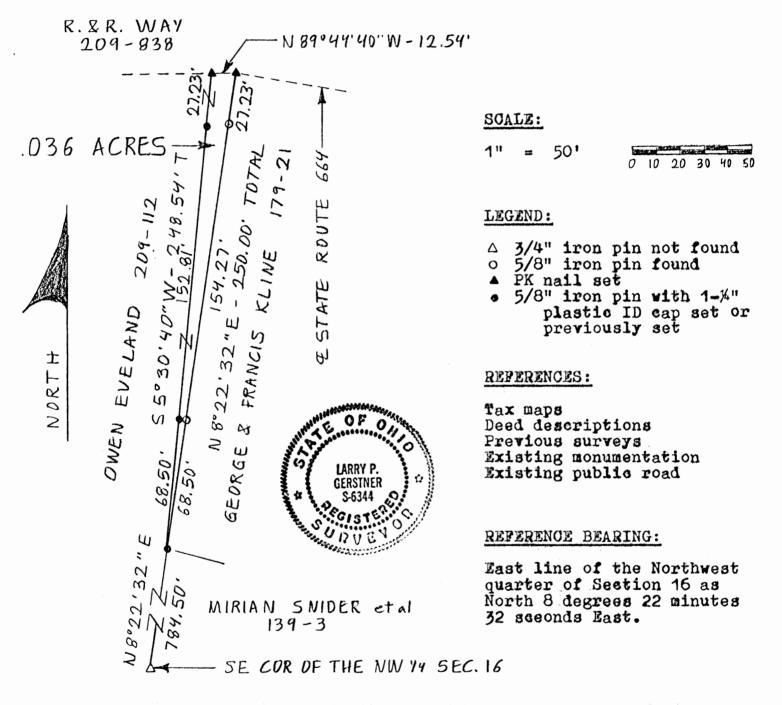
Approved - Mathematically Hocking County Engineer's Office

BY W13 DATE 10-22-04

60.27.20 Michael P. Berry 6803

BENTON 16 .036AL. PLAT OF .036 ACRE TRACT FOR GEORGE KLINE

Situated in Benton Township, Hocking County, Ohio; and being part of the Southeast quarter of the Northwest quarter of Section 16, Township 11, Range 18.



I hereby certify that an actual survey was made under my supervision of the premises shown hereon on the 26th day of October, 1990 and that the plat is a correct representation of the premises as described by said survey

Approved - Mathematically Hocking County Engineer's office Bythe Date 10-12-20 Revised 10-30-10

CONDITIONAL APPROVAL/TRANSFER-Not to be used as separate building site or transferred as an independent parcel in the future without Planning Commission and/cr health Dept. approval.

du

Registered Surveyor No. 6344

AMailed Larry P. Gerstner - Engineering And Surveying Survey by: 119 West Main St., Logan, Ohio 43138 385-4260

SURVEY DESCRIPTION OF .036 ACRE TRACT FOR GEORGE KLINE

Situated in Benton Township, Hocking County, Ohio; being part of the Southeast quarter of the Northwest quarter of Section 16, Township 11, Range 18; and being more particularly described as follows:

Commencing for reference at a 3/4" iron pin not found at the Southeast corner of the Northwest quarter of Section 16; thence with the East line of said Northwest quarter North 8 degrees 22 minutes 32 seconds East a distance of 784.50 feet to a 5/8" iron pin previously set and being the point of Beginning of the tract of land to be described; thence continuing with the East line of said Northwest quarter North

thence continuing with the East line of said Northwest quarter North 8 degrees 22 minutes 32 seconds East a distance of 250.00 feet to a PK nail set in the center of State Route 664 and passing 5/8" iron pins found at distances of 68.50 feet and 222.77 feet;

thence leaving the East line of said Northwest quarter and with the center of State Route 664 North 89 degrees 44 minutes 40 seconds West a distance of 12.54 feet to a PK nail set;

thence leaving the center of State Route 664 South 5 degrees 30 minutes 40 seconds West a distance of 248.54 feet to the point of beginning, passing 5/8" iron pins set at distances of 27.23 feet and 180.04 feet, and containing .036 acres more or less, subject to the public easement of said State Route 664 and any private easements of record.

The above .036 acre survey is intended to describe part of a 51.507 acre tract of land as deeded to Owen Eveland, deed reference Volume 209, Page 112, Hocking County Recorder's Office. This survey was based upon information obtained from tax maps, deed descriptions, previous surveys, existing monumentation, and an existing public road. The reference bearing for this survey is the East line of the Northwest quarter of Section 16 as North 8 degrees 22 minutes 32 seconds East. All iron pins set by this survey or previously set are capped by a 1-1/4" plastic identification cap. The above described property was surveyed by Larry P. Gerstner, Ohio Registered Surveyor No. 6344, on October 26, 1990.

- Jany P. Vento

Survey by: Larry P. Gerstner - Engineering and Surveying 119 West Main Street, Logan, Ohio 43138 385-4260



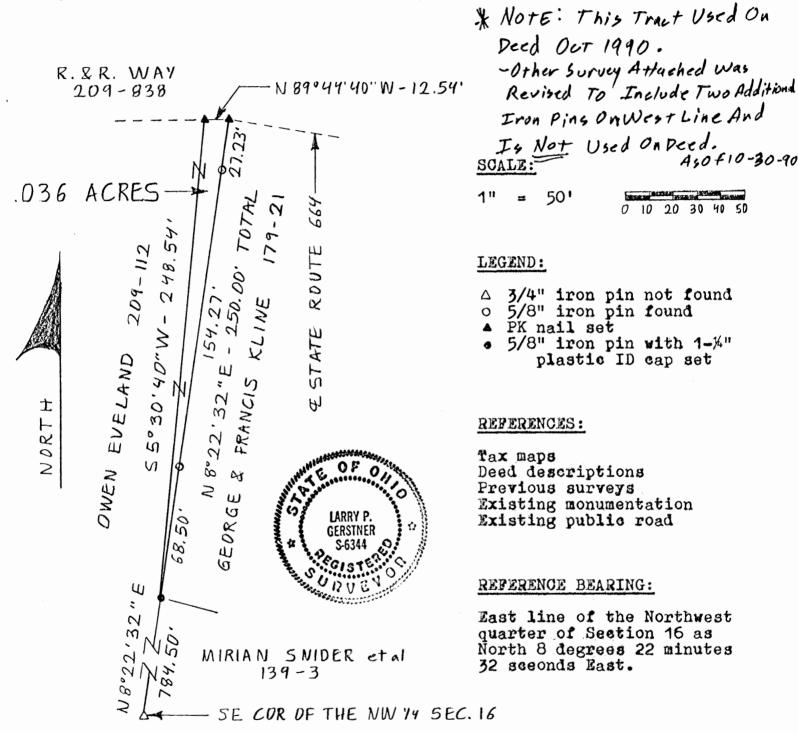
*Approved - Mathematically Hocking County Engineer's office By 7 AW Date 10-30-90

CONDITIONAL APPROVAL/TRANSFER-Not to be used as separate building site or transforred as an independent parcel in the feture without Flanning Commission and/c health Dupt copromi

ENTONESS CAR

PLAT OF .036 ACRE TRACT FOR GEORGE KLINE

Situated in Benton Township, Hocking County, Ohio; and being part of the Southeast quarter of the Northwest quarter of Section 16, Township 11, Range 18.



I hereby certify that an actual survey was made under my supervision of the premises shown hereon on the 11th day of October, 1990 and that the plat is a correct representation of the premises as described by said survey.

CONDITIONAL APPROVAL/TRANSFER-Not to be used as separate building site or transferred as an independent parcel in the future without Planning Commission and/or health Dept. approval.

tered Surveyor No. 6344

Survey by:

Larry P. Gerstner - Engineering And Surveying 119 West Main St., Logan, Ohio 43138 385-4260

SURVEY DESCRIPTION OF .036 ACRE TRACT FOR GEORGE KLINE

Situated in Benton Township, Hocking County, Ohio; being part of the Southeast quarter of the Northwest quarter of Section 16, Township 11, Range 18; and being more particularly described as follows:

Commencing for reference at a 3/4" iron pin not found at the Southeast corner of the Northwest quarter of Section 16; thence with the East line of said Northwest quarter North 8 degrees 22 minutes 32 seconds East a distance of 784.50 feet to a 5/8" iron pin set and being the point of Beginning of the tract of land to be described;

thence continuing with the East line of said Northwest quarter North 8 degrees 22 minutes 32 seconds East a distance of 250.00 feet to a PK nail set in the center of State Route 664 and passing 5/8" iron pins found at distances of 68.50 feet and 222.77 feet;

thence leaving the East line of said Northwest quarter and with the center of State Route 664 North 89 degrees 44 minutes 40 seconds West a distance of 12.54 feet to a PK nail set;

thence leaving the center of State Route 664 South 5 degrees 30 minutes 40 seconds West a distance of 248.54 feet to the point of beginning containing .036 acres more or less, subject to the public easement of said State Route 664 and any private easements of record.

The above .036 acre survey is intended to describe part of a 51.507 acre tract of land as deeded to Owen Eveland, deed reference Volume 209, Page 112, Hocking County Recorder's Office. This survey was based upon information obtained from tax maps, deed descriptions, previous surveys. existing monumentation, and an existing public road. The reference bearing for this survey is the East line of the Northwest quarter of Section 16 as North 8 degrees 22 minutes 32 seconds East. All iron pins set by this survey are capped by a 1-1/4" plastic identification cap. The above described property was surveyed by Larry P. Gerstner, Ohio Registered Surveyor No. 6344, on October 11, 1990.



Sanny P. Senter

Survey by: Larry P. Gerstner - Engineering and Surveying 119 West Main Street, Logan, Ohio 43138 385-4260

Approved - Mathematically Hocking County Engineer's office By R.L.C. Date 10-12-92

CONDITIONAL APPROVAL/TRANSFER-Not to be used as separate building site or transferred as an independent parcel in the future without Planning Commission and/or health Dept. approval.

Boy Scouts of America of pin iror SCALE 1=200 Maxine M Maxton 523°41 18.07 4025 978.53' 16.45A= Q 1201 80 25.78 A= aurence David Lehman Pin VSPOSW 1326.39 S.W. Cor. Larry R. Menchhofer SE Ofr. Sec. 16 PLAT OF ING COUNTY ENGINEER'S OFFICE 25.78 Acres \$ 16.45 Acres BY_ in the S.E. 1/4 of Sec. 16 Twp II, R. 18, Benton Township, Hocking County, Ohio

DESCRIPTION OF A 16.45 ACRE PARCEL OF LAND SITUATED IN THE SOUTHEAST QUARTER OF SECTION 16, TOWNSHIP 11, RANGE 18, BENTON TOWNSHIP, HOCKING COUNTY, OHIO AND BEING MORE ACCURATELY DESCRIBED AS FOLLOWS:

ELGINNING AT AN IRON PIN IN THE SOUTHWEST CORNER OF THE SOUTHEAST QUARTER OF SECTION 16; THENCE WITH THE WEST LINE OF SAID QUARTER SECTION NORTH 4-25 EAST A DISTANCE OF 621.82 FEET TO A SPIKE IN THE CENTERLINE OF CHAPEL RIDGE ROAD THE THUE PLACE OF BEGINNING; THENCE CONTUINING NORTH 4-25 EAST A DISTANCE OF 978.53 FEET TO AN IRON PIN; THENCE SOUTH 70-20 EAST A DISTANCE OF 419.21 FEET TO ANTIRON PIN; THENCE SOUTH 66-20 EAST A DISTANCE OF 428.05 FEET TO AN IRON PIN; THENCE SOUTH 23-47 WEST A DISTANCE OF 18.07 FEET TO A SPIKE; THENCE SOUTH 4-01 WEST A DISTANCE OF 179.25 FEET TO A SPIKE IN CHAPEL RIDGE ROAD; THENCE WITH THE CENTERLINE OF CHAPEL RIDGE ROAD THE FOLLOWING (13) COURSES AND DISTANCES:

(1) SOUTH 27-32 WEST A DISTANCE OF 310.58 FEET TO A SPIKE,

(2) SOUTH 21-35 WEST A DISTANCE OF 174.69 FEET TO A SPIKE,
(3) SOUTH 14-51 WEST A DISTANCE OF 251.05 FEET TO A SPIKE,
(4) SOUTH 21-07 WEST A DISTANCE OF 39.31 FEET TO A SPIKE,
(5) SOUTH 32-59 WEST A DISTANCE OF 22.51 FEET TO A SPIKE,
(6) SOUTH 47-05 WEST A DISTANCE OF 24:35 FEET TO A SPIKE,
(7) SOUTH 63-36 WEST A DISTANCE OF 22.69 FEET TO A SPIKE,
(8) SOUTH 81-42 WEST A DISTANCE OF 21.42 FEET TO A SPIKE,
(9) NORTH 76-03 WEST A DISTANCE OF 25.00 FEET TO A SPIKE,
(10) NORTH 59-14 WEST A DISTANCE OF 31.55 FEET TO A SPIKE,
(11) NORTH 47-36 WEST A DISTANCE OF 173.00 FEET TO A SPIKE,
(12) NORTH 58-26 WEST A DISTANCE OF 125.77 FEET TO A SPIKE,
(13) NORTH 64-35 WEST A DISTANCE OF 218.97 FEET TO A SPIKE; THE TRUE PLACE OF BEGINNING

AND CONTAINING 16.45 ACRES OF LAND SUBJECT TO ALL EASEMENTS AND RIGHT-OF -WAYS OF RECORD.

APPROVED HOCKING COUNTY ENGINEER'S OFFICE


JOHN V. HORS'F, Reg. Surveyor #4522

DESCRIPTION OF A 25.78 AURE PARCEL OF LAND SITUATED IN THE SOUTHEAST QUARTER OF SECTION 16, WNSHIP 11, RANGE 18, BENTON TOWNSHIP, HOUKING COUNTY, OHIO AND BEING MORE ACCURATELY DESCRIBED AS FOLLOWS:

BEGINNING AT AN IRON PIN IN THE SOUTHWEST CORNER OF THE SOUTHEAST QUARTER OF SECTION 16; THENCL WITH THE WEST LINE OF SAID QUARTER SECTION NORTH 4-25 EAST A DISTANCE OF 621.82 FEET TO A SPIKE IN THE CENTERLINE OF CHAPEL RIDGE ROAD; THENCE WITH SAID ROAD THE FOLLOWING (13) COURSES AND DISTANCES:

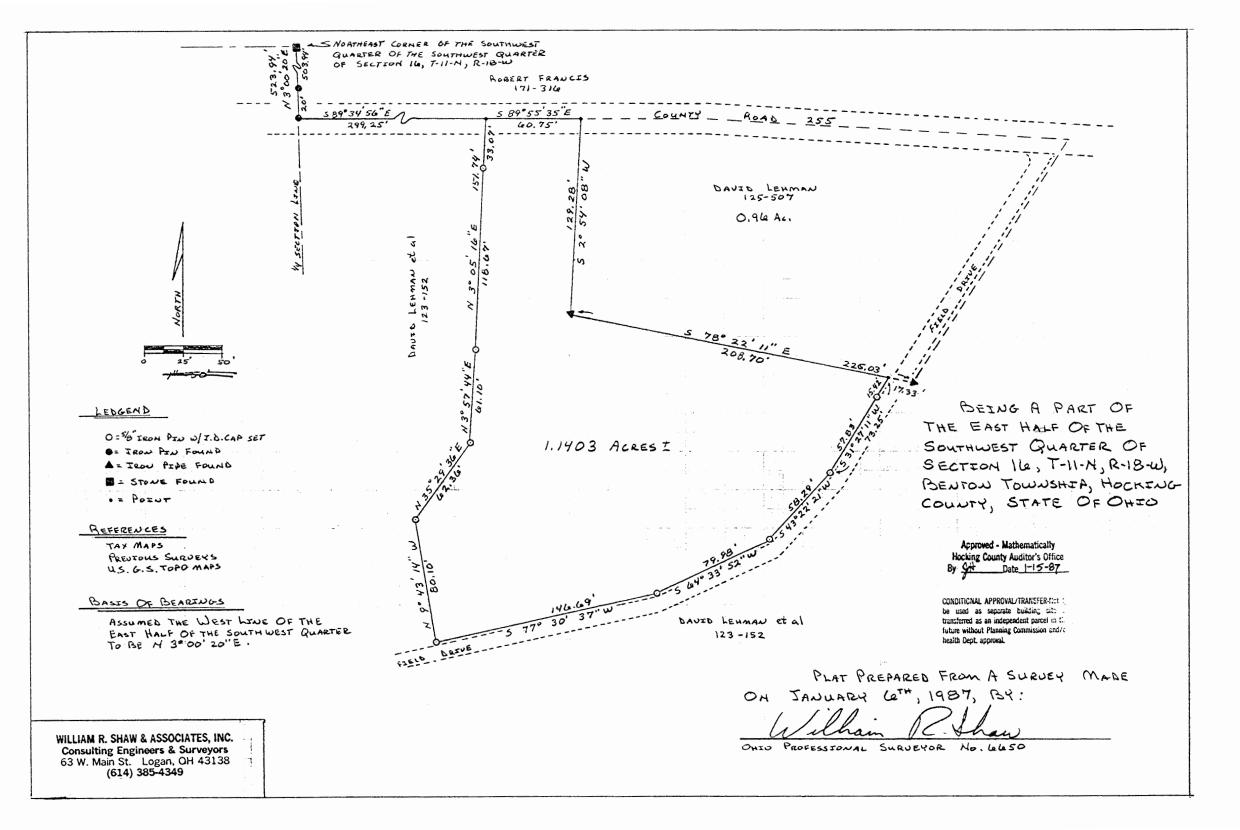
(1) SOUTH 64-35 EAST A DISTANCE OF 218.97 FEET TO A SPIKE. (2) SOUTH 58-26 EAST A DISTANCE OF 125.77 FEET TO A SPIKE. SOUTH 47-36 EAST A DISTANCE OF 173.10 FEET TO A SPIKE, (3) (4) SOUTH 59-14 EAST A DISTANCE OF 31.55 FEET TO A SPIKE, SOUTH 76-03 EAST A DISTANCE OF 25.00 FEEL TO A SPIKE. (5) NORTH 81-42 EAST A DISTANCE OF 21.42 FEET TO A SPIKE, (6) (7) NORTH 63-36 EAST A DISTANCE OF 22.89 FEET TO A SPIKE. (8) NORTH 47-05 EAST A DISTANCE OF 24.35 FEET TO A SPIKE, NORTH 32-59 EAST A DISTANCE OF 22.51 FLET TO A SPIKE, (9)NORTH 21-07 EAST A DISTANCE OF 39.31 FEET TO A SPIKE, (10)NORTH 14-51 HAST A DISTANCE OF 251.05 FEET TO A SPIKE, (11)(12) NORTH 21-35 EAST A DISTANCE OF 174.89 FEET TO A SPIKE,

(13) NORTH 27-32 EAST A DISTANCE OF 310.58 FEET TO A SPIKE; THENCE NORTH 4-01 EAST A DISTANCE OF 179.25 FEET TO A SPIKE; THENCE SOUTH 76-15 EAST A DISTANCE OF 383.80 FEET TO A SPIKE IN THE CENTERLINE OF CHAPEL RIDGE ROAD; THENCE SOUTH 72-26 EAST A DISTANCE OF 145.66 FEET TO A SPIKE; THENCE SOUTH 4-17 WEST A DISTANCE OF 1201.80 FEET TO AN IRON PIN; THENCE NORTH 87-05 WEST A DISTANCE OF 1326.39 FEET TO A SPIKE THE TRUE PLACE OF BEGINNING AND CONTAINING 25.78 AURE OF LAND SUBJECT TO ALL EASEMENTS AND RIGHT-OF-WAYS OF RECORD.



JOHN V. HORST

JOIIN V. HORST, Reg. Surveyor #4322



5

 $\overline{\mathcal{A}}$

William R. Shaw & Associates, Inc.

CONSULTING ENGINEERS & SURVEYORS WILLIAM R. SHAW, P.E., P.S.

63 WEST MAIN STREET LOGAN OHIO 43138 (614) 385-4349

Description of Survey for David Lehman

Being a part of the tract of land last transferred to David Lehman et. al. as recorded in Deed Book 123 at page 152, Hocking County Recorder's Office, said tract being a part of the East Half of the Southwest Quarter of Section 16, T11N, R18W, Benton Township, Hocking County, State of Ohio, and being more particularly described as follows:

Beginning for reference at a stone found at the northeast corner of the southwest quarter of the southwest quarter of Section 16, T11N, R18W;

Thence South 3° 00' 20" West, passing an iron pin found at 503.94 feet, going a total distance of 523.94 feet to an iron pin found in the centerline of County Road 255, said iron pin also being on the quarter section line;

Thence leaving the quarter section line and with the centerline of said road, South 89° 34' 56" East a distance of 299.25 feet to a point, said point being the principal place of beginning for the tract herein described;

Thence continuing with the centerline of said road, South 89° 55' 35" East a distance of 60.75 feet to a point at the northwest corner of a 0.96 acre tract recorded in Deed Book 125 at page 507;

Thence with the west and south lines of said 0.96 acre tract, South 2° 54' 08" West a distance of 129.28 feet to an iron pipe found, and South 78° 22' 11" East a distance of 208.70 feet to a point, an iron pipe found at the southeast corner of said 0.96 acre tract bears South 78° 22' 11" East a distance of 17.33 feet;

Thence along the north line of an existing private field drive, the following four courses: 1) South 31° 27' 11" West, passing a 5/8" iron pin with I.D. cap

- South 31° 27' 11" West, passing a 5/8" iron pin with I.D. cap set at 15.42 feet, going a total distance of 73.25 feet to a 5/8" iron pin with I.D. cap set,
- 2) South 43° 22' 21" West a distance of 58.29 feet to a 5/8" iron pin with I.D. cap set,
- 3) South 64° 33' 52" West a distance of 79.98 feet to a 5/8" iron pin with I.D. cap set, and
- 4) South 77° 30' 37" West a distance of 146.69 feet to a 5/8" iron pin with I.D. cap set;

Thence leaving the north line of said field drive, North 9° 43' 14" West a distance of 80.10 feet to a 5/8" iron pin with I.D. cap set;

(continued)

Thence North 35° 29' 36" East a distance of 62.36 feet to a 5/8" iron pin with I.D. cap set;

Thence North 3° 57' 44" East a distance of 61.10 feet to a 5/8" iron pin with I.D. cap set;

Thence North 3° 05' 16" East, passing a 5/8" iron pin with I.D. cap set at 118.67 feet, going a total distance of 151.74 feet to the principal place of beginning, containing 1.1403 acres, more or less, subject to the right of way of County Road 255 and all easements of record.

The bearings used assumed the west line of the east half of the southwest quarter to be North 3° 00' 20" East, and are to be used for the determination of angles only.

The above description was prepared from a survey made on January 6th, 1987, by William R. Shaw, Ohio Professional Surveyor No. 6650.

Approved - Mathematically Hocking County Auditor's Office By _______ Date 1-15-87____

William Phan

CONDITIONAL APPROVAL/TRANSFER-Not to be used as separate building site cr transferred as an independent parcel in the future without Planning Commission and/or health Dept approval.

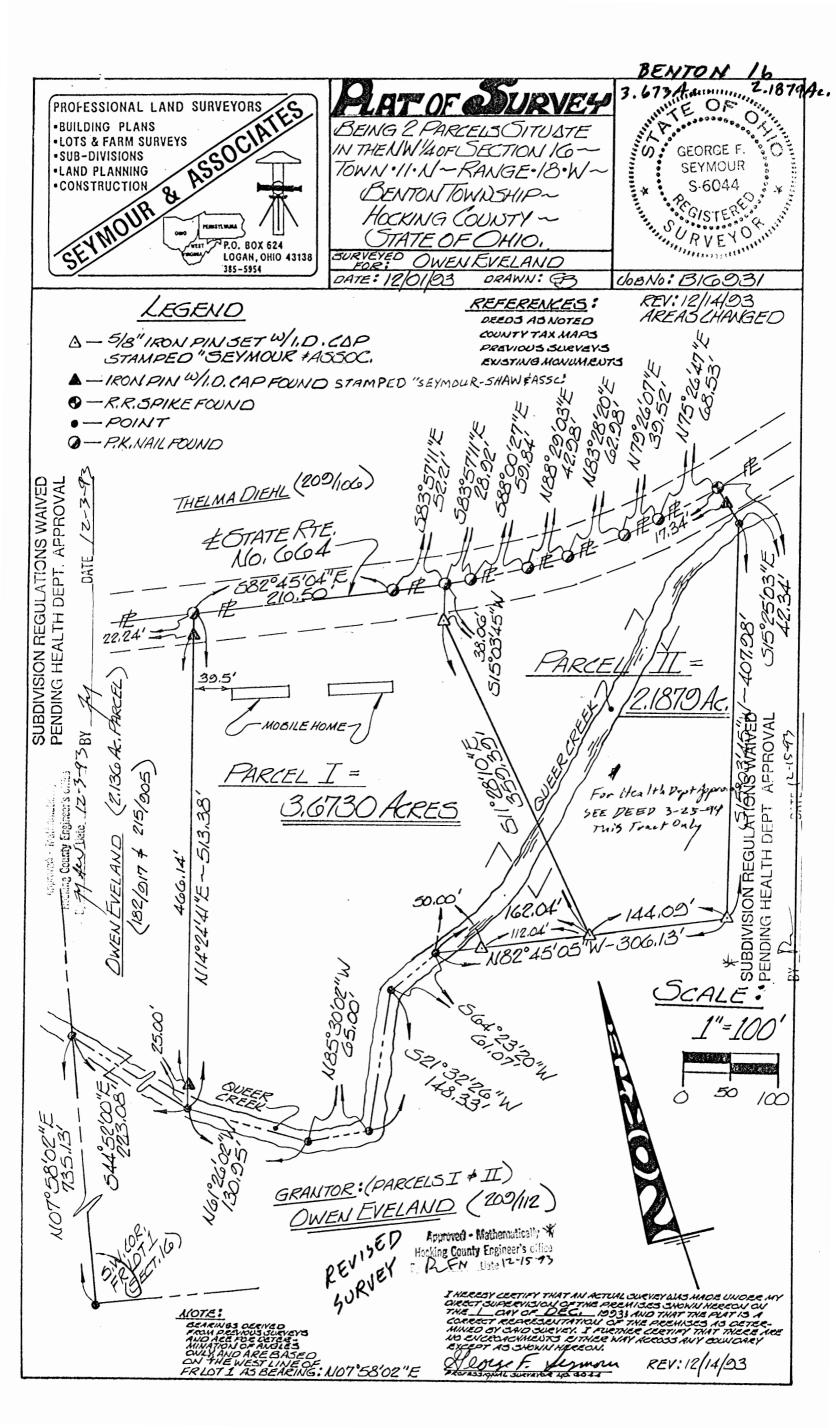


EXHIBIT "A"

Being a part of the tract of land that is now or formerly in the name of Owen Eveland as recorded in Deed Book 209 at page 112, Hocking County Recorder's Office, said tract being situated in the northwest quarter of Section 16, T11N, R18W, Benton Township, Hocking County, State of Ohio and being more particularly described as follows:

Beginning, for reference, at the southwest corner of Fractional Lot 1;

Thence along the west line of said fractional lot, North 07 degrees 58 minutes 02 seconds East a distance of 735.13 feet to a point in the center of Queer Creek and on the west line of the east half of the northwest quarter of Section 16;

Thence leaving the west line of the east half of the northwest quarter and along the center of said creek South 44 degrees 52 minutes 00 seconds East a distance of 223.08 feet to a point;

Thence leaving the center of said creek, North 14 degrees 24 minutes 41 seconds East, passing through iron pins with identification caps found at 25.00 feet and 491.14 feet, going a total distance of 513.38 feet to a P.K. nail found in the center of State Route No. 664 and on the grantor's north line;

Thence along the center of said road and the grantor's north line the following two courses:

- South 82 degrees 45 minutes 04 seconds East a distance of 210.50 feet to a P.K. nail found, and;
- [2] South 83 degrees 57 minutes 11 seconds East a distance of 52.21 feet to a P.K. nail found and the principal place of beginning for the tract herein described;

Thence continuing along the grantor's north line and the center of said road the following six courses:

- South 83 degrees 57 minutes 11 seconds East a distance of 28.92 feet to a P.K. nail found;
- [2] South 88 degrees 00 minutes 27 seconds East a distance of 59.84 feet to a P.K. nail found;
- [3] North 88 degrees 29 minutes 03 seconds East a distance of 42.98 feet to a P.K. nail found;
- [4] North 83 degrees 28 minutes 20 seconds East a distance of 62.98 feet to a P.K. nail found;
- [5] North 79 degrees 26 minutes 07 seconds East a distance of 39.52 feet to a P.K. nail found, and;
- [6] North 75 degrees 26 minutes 47 seconds East a distance of 68.53 feet to a railroad spike found;

Thence leaving the center of said road and the grantor's north line, South 15 degrees 25 minutes 03 seconds East, passing through an iron pin with an identification cap found at 17.34 feet, going a total distance of 42.34 feet to a point in Queer Creek;

Thence leaving said creek, South 15 degrees 03 minutes 45 seconds West a distance of 407.98 feet to a 5/8" iron pin with a plastic identification cap set;

Thence North 82 degrees 45 minutes 05 seconds West a distance of 144.09 feet to a 5/8" iron pin with a plastic identification cap set;

Thence North 11 degrees 28 minutes 10 seconds West a distance of 359.39 feet to a 5/8" iron pin with a plastic identification cap set;

Thence North 15 degrees 03 minutes 45 seconds East a distance of 38.06 to the principal place of beginning, containing 2.1879 acres, more or less, and subject to the right of way of State Route No. 664 and all easements of record.

All 5/8" iron pins with plastic identification caps set are stamped "Seymour & Associates".

All iron pins with an identification cap found are stamped "Seymour-Shaw & Associates".

The bearings used in the above described tract were based on the west line of Fractional Lot 1 as bearing North 07 degrees 58 minutes 02 seconds East and are for the determination of angles only.

The above described tract was surveyed by George F. Seymour, Ohio Professional Surveyor No. 6044, December 1, 1993.

Approved - Mathematically Hocking County Engineer's office FX Uate 12-12-72 SUBDIVISION REGULATIONS WAIVED PENDING HEALTH DEPT. APPROVAL BY ______ DATE (2-15-93 SEE DEED 3-25-94

Being a part of the tract of land that is now or formerly in the name of Owen Eveland as recorded in Deed Book 209 at page 112, Hocking County Recorder's Office, said tract being situated in the northwest quarter of Section 16, T11N, R18W, Benton Township, Hocking County, State of Ohio and being more particularly described as follows:

Beginning, for reference, at the southwest corner of Fractional Lot 1;

Thence along the west line of said fractional lot, North 07 degrees 58 minutes 02 seconds East a distance of 735.13 feet to a point in the center of Queer Creek and on the west line of the east half of the northwest quarter of Section 16;

Thence leaving the west line of east half of the northwest quarter and along the center of said creek South 44 degrees 52 minutes 00 seconds East a distance of 223.08 feet to a point being the principal place of beginning for the tract herein described;

Thence leaving the center of said creek, North 14 degrees 24 minutes 41 seconds East, passing through iron pins with identification caps found at 25.00 feet and 491.14 feet, going a total distance of 513.38 feet to a P.K. nail found in the center of State Route No. 664 and on the grantor's north line;

Thence along the center of said road and the grantor's north line the following two courses:

- [1] South 82 degrees 45 minutes 04 seconds East a distance of 210.50 feet to a P.K. nail found, and;
- [2] South 83 degrees 57 minutes 11 seconds East a distance of 52.21 feet to a P.K. nail found;

Thence leaving the center of said road and the grantor's north line, South 15 degrees 03 minutes 45 seconds West a distance of 38.06 feet to a 5/8" iron pin with a plastic identification cap set;

Thence South 11 degrees 28 minutes 01 second East a distance of 359.39 feet to a 5/8" iron pin with a plastic identification cap set;

Thence North 82 degrees 45 minutes 05 seconds West, passing through a 5/8" iron pin with a plastic identification cap set at 112.04 feet, going a total distance of and 162.04 feet to a point in the center of Queer Creek;

[continued on page 2]

Thence along the center of said creek the following four courses:

- [1] South 64 degrees 23 minutes 20 seconds West a distance of 61.07 feet to a point;
- [2] South 21 degrees 32 minutes 26 seconds West a distance of 148.33 feet to a point;
- [3] North 85 degrees 30 minutes 02 seconds West a distance of 65.00 feet to a point, and;
- [4] North 61 degrees 26 minutes 02 seconds West a distance of 130.95 feet to the principal place of beginning, containing 3.6730 acres, more or less, and subject to the right of way of State Route No. 664 and all easements of record.

All 5/8" iron pins with plastic identification caps set are stamped "Seymour & Associates".

All iron pins with an identification cap found are stamped "Seymour-Shaw & Associates".

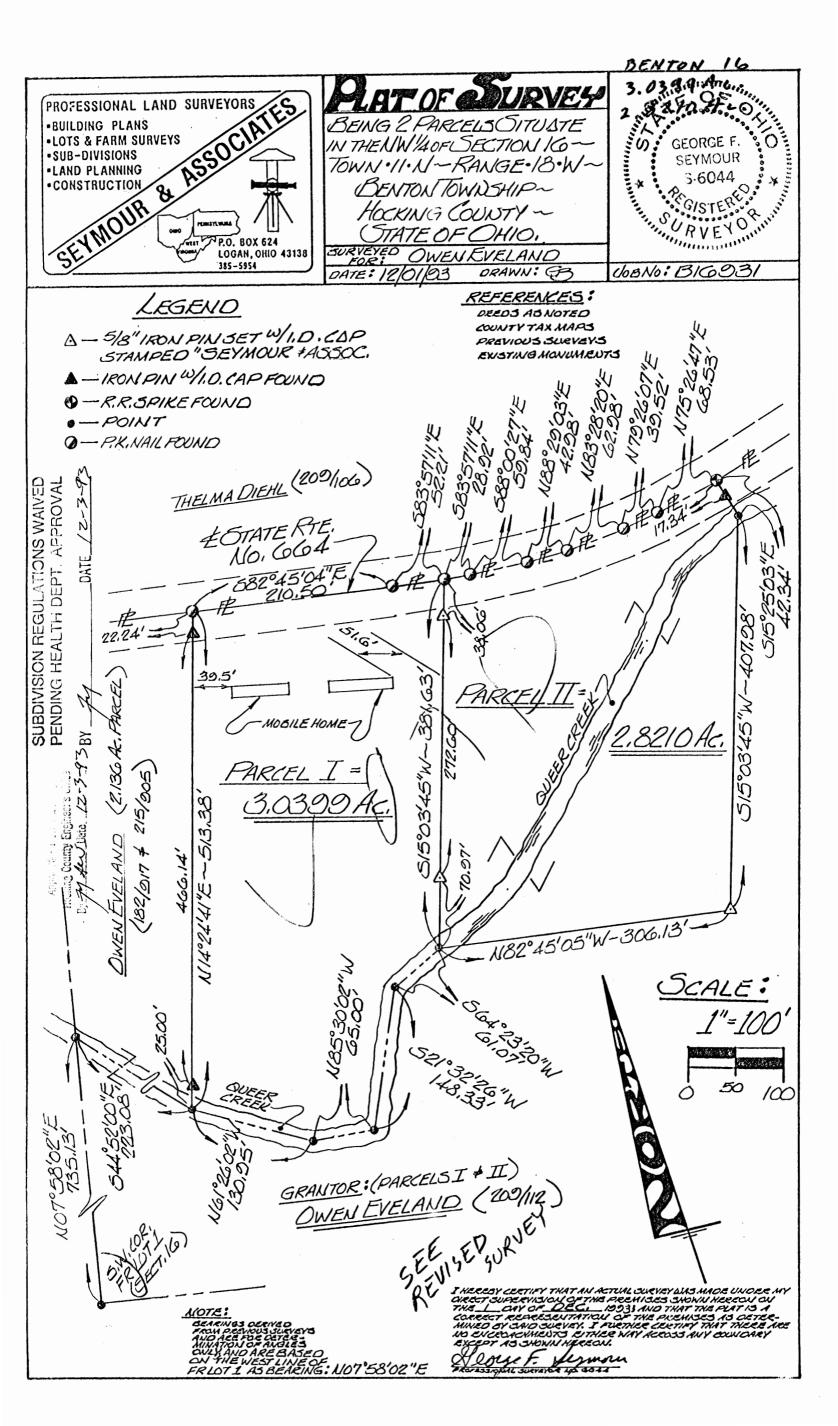
The bearings used in the above described tract were based on the west line of Fractional Lot 1 as bearing North 07 degrees 58 minutes 02 seconds East and are for the determination of angles only.

The above described tract was surveyed by George F. Seymour, Ohio Professional Surveyor No. 6044, December 1, 1993.

Approved - Mathematically Hocking County Engineer's office RFN Date 12-17-73

SUBDIVISION REGULATIONS WAIVED PENDING HEALTH DEPT. APPROVAL

2 DATE 12-15-93 BY



Approved - Mathematically Hocking County Engineer's office M Audate 12-3-97 SUBDIVISION REGULATIONS WAIVED PENDING HEALTH DEPT. APPROVAL

EXHIBIT "A"

BY _ FJ_

DATE 12-3-93

Being a part of the tract of land that is now or formerly in the name of Owen Eveland as recorded in Deed Book 209 at page 112, Hocking County Recorder's Office, said tract being situated in the northwest quarter of Section 16, T11N, R18W, Benton Township, Hocking County, State of Ohio and being more particularly described as follows:

Beginning, for reference, at the southwest corner of Fractional Lot 1;

Thence along the west line of said fractional lot, North 07 degrees 58 minutes 02 seconds East a distance of 735.13 feet to a point in the center of Queer Creek and on the west line of the east half of the northwest quarter of Section 16;

Thence leaving the west line of east half of the northwest quarter and along the center of said creek South 44 degrees 52 minutes 00 seconds East a distance of 223.08 feet to a point being the principal place of beginning for the tract herein described;

Thence leaving the center of said creek, North 14 degrees 24 minutes 41 seconds East, passing through iron pins with identification caps found at 25.00 feet and 491.14 feet, going a total distance of 513.38 feet to a P.K. nail found in the center of State Route No. 664 and on the grantor's north line;

Thence along the center of said road and the grantor's north line the following two courses:

- [1] South 82 degrees 45 minutes 04 seconds East a distance of 210.50 feet to a P.K. nail found, and;
- [2] South 83 degrees 57 minutes 11 seconds East a distance of 52.21 feet to a P.K. nail found;

Thence leaving the center of said road and the grantor's north line, South 15 degrees 03 minutes 45 seconds West, passing through 5/8" iron pins with plastic identification caps set at 38.06 feet and 310.66 feet, going a total distance of 381.63 feet to a point in the center of Queer Creek;

Thence along the center of said creek the following four courses:

- [1] South 64 degrees 23 minutes 20 seconds West a distance of 61.07 feet to a point;
- [2] South 21 degrees 32 minutes 26 seconds West a distance of 148.33 feet to a point;
- [3] North 85 degrees 30 minutes 02 seconds West a distance of 65.00 feet to a point, and;
- [4] North 61 degrees 26 minutes 02 seconds West a distance of 130.95 feet to the principal place of beginning, containing 3.0399 acres, more or less, and subject to the right of way of State Route No. 664 and all easements of record.

All 5/8" iron pins with plastic identification caps set are stamped "Seymour & Associates".

The bearings used in the above described tract were based on the west line of Fractional Lot 1 as bearing North 07 degrees 58 minutes 02 seconds East and are for the determination of angles only.

The above described tract was surveyed by Gorge F. Seymour, Ohio Professional Surveyor No. 6044, December 1, 1993.

Being a part of the tract of land that is now or formerly in the name of Owen Eveland as recorded in Deed Book 209 at page 112, Hocking County Recorder's Office, said tract being situated in the northwest quarter of Section 16, T11N, R18W, Benton Township, Hocking County, State of Ohio and being more particularly described as follows:

Beginning, for reference, at the southwest corner of Fractional Lot 1;

Thence along the west line of said fractional lot, North 07 degrees 58 minutes 02 seconds East a distance of 735.13 feet to a point in the center of Queer Creek and on the west line of the east half of the northwest quarter of Section 16;

Thence leaving the west line of the east half of the northwest quarter and along the center of said creek South 44 degrees 52 minutes 00 seconds East a distance of 223.08 feet to a point;

Thence leaving the center of said creek, North 14 degrees 24 minutes 41 seconds East, passing through iron pins with identification caps found at 25.00 feet and 491.14 feet, going a total distance of 513.38 feet to a P.K. nail found in the center of State Route No. 664 and on the grantor's north line;

Thence along the center of said road and the grantor's north line the following two courses:

- [1] South 82 degrees 45 minutes 04 seconds East a distance of 210.50 feet to a P.K. nail found, and;
- [2] South 83 degrees 57 minutes 11 seconds East a distance of 52.21 feet to a P.K. nail found and the principal place of beginning for the tract herein described;

Thence continuing along the grantor's north line and the center of said road the following six courses:

- [1] South 83 degrees 57 minutes 11 seconds East a distance of 28.92 feet to a P.K. nail found;
- [2] South 88 degrees 00 minutes 27 seconds East a distance of 59.84 feet to a P.K. nail found;
- [3] North 88 degrees 29 minutes 03 seconds East a distance of 42.98 feet to a P.K. nail found;
- [4] North 83 degrees 28 minutes 20 seconds East a distance of 62.98 feet to a P.K. nail found;
- [5] North 79 degrees 26 minutes 07 seconds East a distance of 39.52 feet to a P.K. nail found, and;
- [6] North 75 degrees 26 minutes 47 seconds East a distance of 68.53 feet to a railroad spike found;

Thence leaving the center of said road and the grantor's north line, South 15 degrees 25 minutes 03 seconds East, passing through an iron pin with an identification cap found at 17.34 feet, going a total distance of 42.34 feet to a point in Queer Creek;

[continued on page 2]

Page 1 of 2

Thence leaving said creek, South 15 degrees 03 minutes 45 seconds West a distance of 407.98 feet to a 5/8" iron pin with a plastic identification cap set;

Thence North 82 degrees 45 minutes 05 seconds West a distance of 306.13 feet to a point in the center of Queer Creek;

Thence leaving said creek, North 15 degrees 03 minutes 45 seconds East, passing through 5/8" iron pins with plastic identification caps set at 70.97 feet and 343.57 feet, going a total distance of 381.63 feet to the principal place of beginning, containing 2.8210 acres, more or less, and subject to the right of way of State Route No. 664 and all easements of record.

All 5/8" iron pins with plastic identification caps set are stamped "Seymour & Associates".

The bearings used in the above described tract were based on the west line of Fractional Lot 1 as bearing North 07 degrees 58 minutes 02 seconds East and are for the determination of angles only.

The above described tract was surveyed by George F. Seymour, Ohio Professional Surveyor No. 6044, December 1, 1993.

Approved - Mathematically Hocking County Engineer's office By <u>M. Assel</u>ate <u>12-3-93</u> SUBDIVISION REGULATIONS WAIVED PENDING HEALTH DEPT. APPROVAL

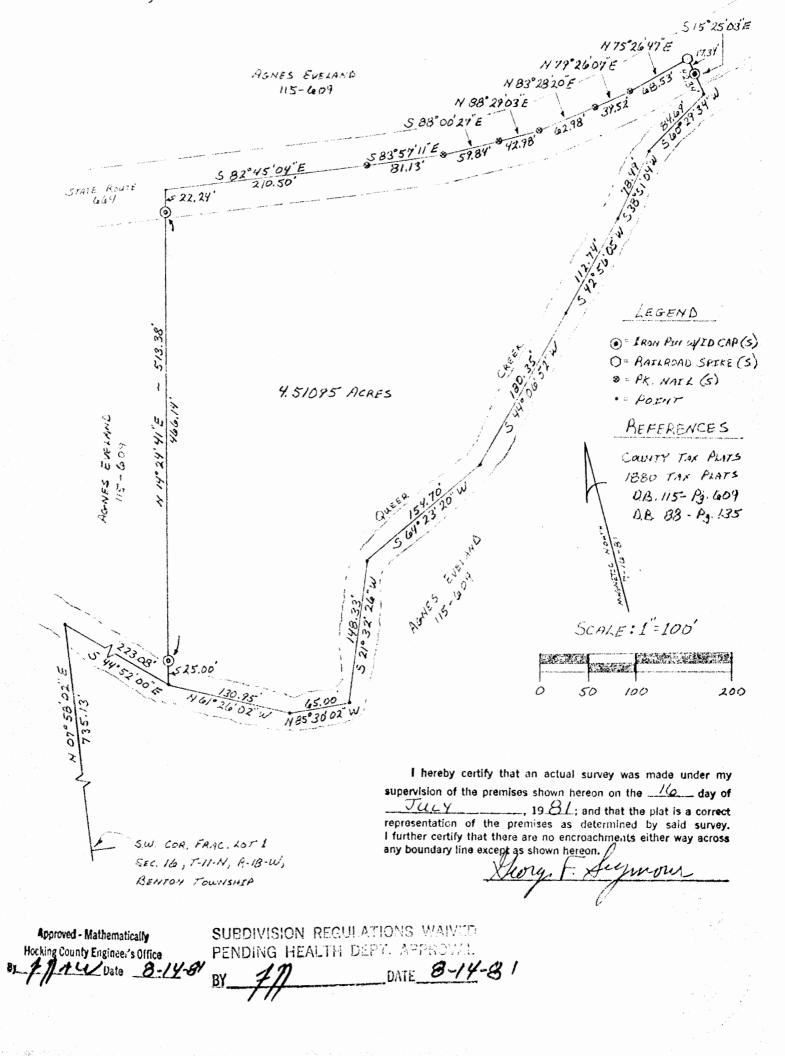
DATE 123-93

BEN ton Twp. Sie.16 4.51095A

Consulting Engineers & Surveyors

WELLIAM R. SHAW, P.E., P.S. GEORGE F. SEYMOUR, P.S. PHONE 614 - 385-4349 615 WALHONDING AVE. LOGAN, OHIO 43138

BEING A PART OF THE EAST MALF OF THE NORTHWEST QUARTER OF SECTION 16, T-11-N, R-18-W, BENTON TOWNSHIP, HOCKING COUNTY, STATE OF DHIO.



Consulting Engineers & Surveyors

WILLIAM R. SHAW, P.E., P.S. GEORGE F. SEYMOUR, P.S.

PHONE 614 - 385-4349 615 WALHONDING AVE. LOGAN, OHIO 43138

Pescription of Survey for Agnes Eveland

Being a part of the 91 acre tract transferred to Agnes Eveland as recorded in Deed Book 115 at page 609, Hocking County Decorder's Office, said tract being situated in the east half of the northwest quarter of Section 16, ~11N, R18W, Benton Township, Hocking County, State of Ohio, and more particularly described as follows:

Beginning, for reference, at the southwest corner of Fractional Lot 1 situated in the northwest quarter of Section 16, 11N, R18W;

Thence with the west line of the east half of the northwest quarter, North 7° 58' 02" East a distance of 735.13 feet to a point in the center of Queer Creek;

Thence leaving said west line and with the center of Queer Creek, South 44° 52' East a distance of 223.08 feet to a point said point being the principal place of beginning of the tract herein described;

Thence leaving the center of said creek, North 14° 24' 41" East, passing through a 5/8" iron pin with a 2" aluminum identification cap set at 25.00 feet and another 5/8" iron pin with a 2" aluminum identification cap set at 491.14 feet, going a total distance of 513.38 feet to a point in the center of State Route 664;

Thence with the center of said road the following seven courses: (1)South 82° 45' 04" East a distance of 210.50 feet to a ".K. nail set, (2)South 83° 57' 11" East a distance of 81.13 feet to a ".K. nail set, (3)South 88° 00' 27" East a distance of 59.84 feet to a ".K. nail, set, (4)North 88° 29' 03" East a distance of 42.98 feet to a ".K. nail set, (5)North 83° 28' 20" East a distance of 62.98 feet to a ".K. nail set, (6)North 79° 26' 07" East a distance of 39.52 feet to a ".K. nail set, (7)North 75° 26' 47" East a distance of 68.53 feet to a railroad spike; set;

Thence leaving the center of said road, South 15° 25' 03" East, passing through a 5/8" iron pin with a 2" aluminum identification capset at 17.34 feet, going a total distance of 42.34 feet to a point in the center of Queer Creek;

Thence with the center of queer creek the following eight courses: (1)South 60° 29' 34" West a distance of 84.69 feet to a point, (2)South 38° 51' 04" West a distance of 78.49 feet to a point, (3)South 42° 56' 05" West a distance of 112.74 feet to a point, (4)South 44° 06' 52" West a distance of 180.35 feet to a point, (5)South 64° 23' 20" West a distance of 154.70 feet to a point, (6)South 21° 32' 26" West a distance of 148.33 feet to a point, (7)North 85° 30' 02" West a distance of 65.00 feet to a point, and (8)North 61° 26' 02" West a distance of 130.95 feet to the principal place of beginning, containing 4.51095 acres, more or less, subject to the right of way of state route 664.

(continued)

Consulting Engineers & Surveyors

WILLIAM R. SHAW, P.E., P.S. GEORGE F. SEYMOUR, P.S.

PHONE 614 - 385-4349 615 WALHONDING AVE. LOGAN, OHIO 43138

Pescription of Survey for Agnes Eveland

(continued)

The bearings used in the above described tract were taken from magnetic north July 16, 1981.

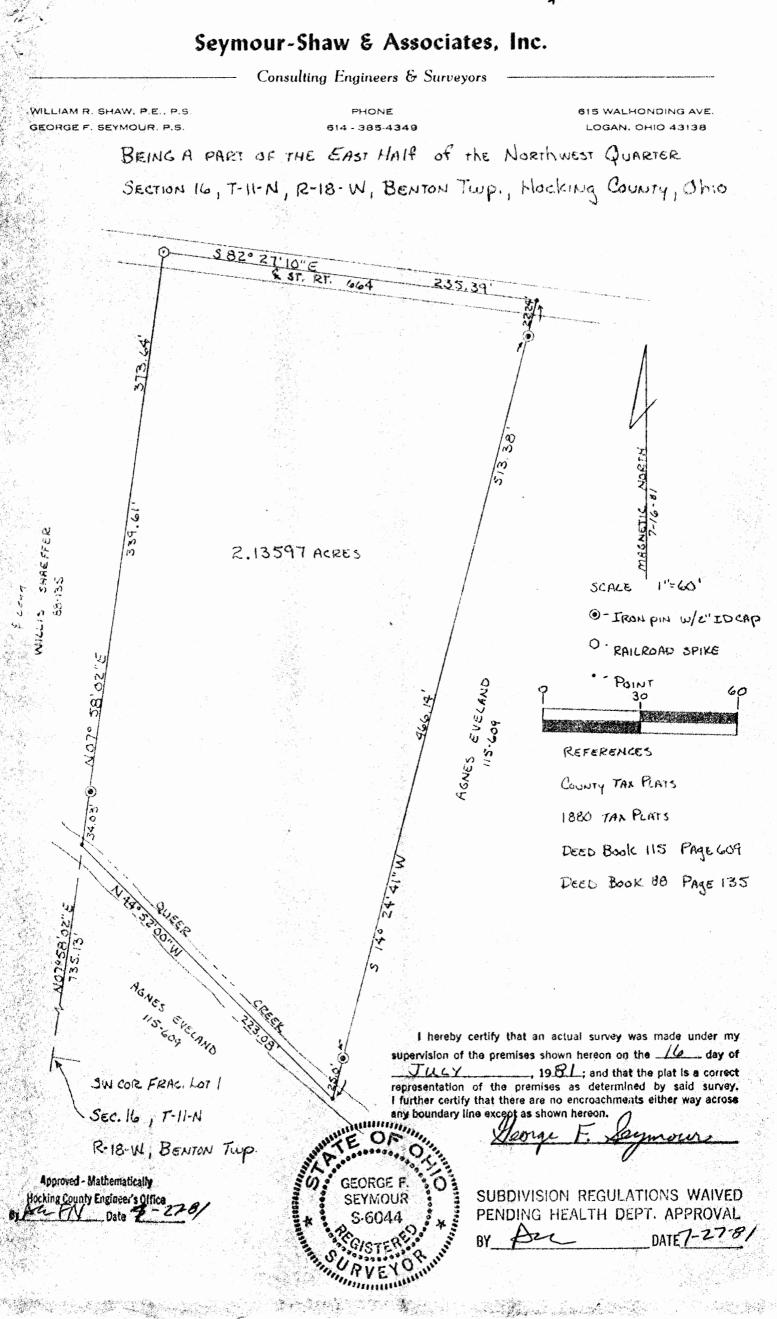
The above described tract was surveyed by George F. Seymour, Ohio Registered Surveyor No. 6044, July 16, 1981.

Approved - Mathematically Hocking County Engineer's Office

oup F. Seymour

SUBDIVISION REGULATIONS WAIVED PENDING HEALTH DEPT. APPROVAL BY _______ DATE 8-14-81

Benton 16



Consulting Engineers & Surveyors

WILLIAM R. SHAW, P.E., P.S. GEORGE F. SEYMOUR, P.S.

PHONE 614 - 385-4349

615 WALHONDING AVE. LOGAN, OHIO 43138

Description of Survey for Agnes Eveland

Being a part of the 78 acre tract transferred to Agnes Eveland as recorded in Deed Book 115 at page 609, Hocking County Recorder's Office, said tract being situated in the east half of the northwest quarter of Section 16, T11N, R18W, Benton Township, Hocking County, State of Ohio, and more particularly described as follows:

Beginning at a point on the west line of the east half of the northwest guarter of Section 16, T11N, R18W, from which the southwest corner of Fractional Lot 1 bears South 7º 58' 02" West a distance of 735.13 feet;

Thence with the west line of said east half, North 7º 58' 02" East, passing through a 5/8" iron pin with a 2" aluminum identification cap set at 34.03 feet, going a total distance of 373.64 feet to a railroad spike set in the center of State Route 664;

Thence leaving said west line and with the center of said road, South 82° 27' 10" East a distance of 235.39 feet to a point;

"hence leaving the center of said road, South 14° 24' 41" West, passing through 5/8" iron pins with 2" aluminum identification caps set at 22.24 feet and 488.38 feet, going a total distance of 513.38 feet to a point in the center of Queer@Creek;

"hence with the center of said creek, North 44° 52' West a distance of 223.08 feet to the place of beginning, containing 2.13597 acres, more or less, subject to the right of way of State Route 664.

The bearings used in the above described tract were taken from magnetic north July 16, 1981.

The above described tract was surveyed by George F. Seymour, Ohio Registered Surveyor No. 6044, July 16, 1981.

· We want to March

Symou

Approved - Mathematically locking County Engineer's Office Eser FN Date Z-27-01

SUBDIVISION REGULATIONS WAIVED PENDING HEALTH DEPT. APPROVAL BY AZ

DATE 7-27-8

Consulting Engineers & Surveyors

WILLIAM R. SHAW, P.E. P.S. GEORGE F. SEYMOUR, P.S.

PHONE 614 - 385-4349 615 WALHONDING AVE LOGAN. OHIO 43138

Description of Survey for Agnes Eveland

Being a part of the 26 acre tract transferred to Agnes Eveland as recorded in Deed Book 115 at page 609, Hocking County Recorder's Office, said tract being situated in the east half of the northwest quarter of Section 16, T11N, R18W, Benton Township, Hocking County, State of Ohio, and more particularly described as follows:

Beginning at a point on the west line of the east half of the northwest quarter of Section 16, T11N, R18W, from which the southwest corner of Fractional Lot 1 bears South 7º 58' 02" West a distance of 735.13 feet;

Thence with the west line of said east half, North 7º 58' 02" East, passing through a 5/8" iron pin with a 2" aluminum identification cap set at 34.03 feet, going a total distance of 373.64 feet to a railroad spike set in the center of State Route 664;

Thence leaving said west line and with the center of said road, South 82° 27' 10" East a distance of 235.39 feet to a point;

Thence leaving the center of said road, South 14° 24' 41" West, passing through 5/8" iron pins with 2" aluminum identification caps set at 22.24 feet and 488.38 feet, going a total distance of 513.38 feet to a point in the center of QueerCCreek; San Star A. M. S. S.

Thence with the center of said creek, North 44° 52' West a distance of 223.08 feet to the place of beginning, containing 2.13597 acres, more or less, subject to the right of way of State Route 664.

The bearings used in the above described tract were taken from magnetic north July 16, 1981.

The above described tract was surveyed by George F. Seymour, Ohio Registered Surveyor No. 6044, July 16, 1981.

Approved - Mathematically locking County Engineer's Office SELFN Data

SUBDIVISION REGULATIONS WAIVED PENDING HEALTH DEPT. APPROVAL BY DATE 7-27-8

APPROVED

LOGAN-HOCKING CO. HEAUTH GRPh 6055STATE RT 664 4998AN, 91119 43138

the second states

BENTON 16 7.4934Ac. **GEORGE F. SEYMOUR & ASSOCIATES** Phone: 614/385-4349 P. O. Box 26 Engineering, Surveying & Mapping Service Logan, Ohio 43138 PART OF THE SOUTHEAST QUARTER OF THE SOUTHWEST QUARTER OF SECTION 16, TIIN, RIBN, BENTON TOWNSHIP, HOCKING COUNTY, OHIO "=100' THOMAS KRUSE VOL. 160 Pg. 523 56" IRON PIN <u>5 89° 29'04" E</u> 615.47' 10.00 TRON STONE FOUND ON THE PIN N.W. CORNER OF THE S.E. QHARTER OF THE S.W. QUARTER OF SECTION 16 7,4934 ACRES 7740 F. K. V.O.K. 20 N 35°52'52"} - '2,92' COUN - SPIKE ROAD 255 78 N 87º I HEREBY CERTIFY THAT AN ACTUAL SURVEY WAS MADE UNDER SUPERVISION OF THE PREMISES SHOWN HERECH ON THE 24TH DAY OFFEBRUARY, 1979; AND THAT THE PLAT IS A CORRECT REPRESENTATION OF THE PREMISES AS DETERMINED BY SAID SURVEY

SURVEYOR Approved - Mathematically Hocking County Engineer's Office By RA 771 Date 2-27-79

NO.

6077

REGISTERED

-Benton #16

P. O. Box 26

" the speed

GEORGE F. SEYMOUR & ASSOCIATES Engineering, Surveying & Mapping Service Logan, Ohio 43138

Phone: 614/385-4349

うち ありをやいしい

Description of Survey for Robert Francis

Being a part of the southeast quarter of the southwest quarter of Section 16, T11N, R18W, Benton Township, Hocking County, State of Ohio, and more particularly described as follows:

Beginning at a 5/8" iron pin set on the west line of the southeast quarter of the southwest guarter of Section 16, T11N, R18W, from which a stone found on the northwest corner of said guarter guarter section bears North 10.00 feet;

Thence leaving the west line of said quarter guarter section, South 89° 29' 04" East a distance of 615.47 feet to a 5/8" iron pin;

Thence South a distance of 550.17 feet to a 5/8" iron pin set in the center of County Road 255;

Thence with the center of said road the following four courses: (1) North 79° 05' 09" West a distance of 40.38 feet to a nail, (2) North 86° 26' 53" West a distance of 140.71 feet to a nail, (3) North 87° 03' 40" West a distance of 395.78 feet to a nail, and (4) North 82° 48' 33" West a distance of 40.41 feet to a 5/8" iron pin set on the west line of the southeast quarter of the southwest quarter;

Thence leaving the center of said road and with said west line, North a distance of 514.00 feet to the place of beginning, containing 7.4934 acres, more or less, subject to the right of way of County Poad 225 and all easements of record.

Included with the above described tract is an easement for ingress and egress and more particularly described as follows:

Beginning at a point on the east line of the above described 7.4934 acre tract from which the southeast corner bears South a distance of 41.23 feet;

Thence leaving said east line, South 72° 58' 48" East a distance of 65.67 feet to a point;

Thence South 10° 54' 51" West a distance of 33.50 feet to a point in the center of County Poad 255.

The above described tract was surveyed by George F. Seymour, Ohio Registered Surveyor No. 6044, February 24, 1979.

Description of Easement reserved by Grantor

Beginning at a point on the east line of the above described 7.4934 acre tract from which the southeast corner bears South a distance of 41.23 feet;

Thence leaving said east line, North 72° 58' 48" West a distance of 40.38 feet to a point;

Thence North 54° 58' 50" West a distance of 87.57 feet to a point; Thence North 35° 52' 52" West a distance of 7.92 feet to a point; Thence North 38° 40' 11" East a distance of 184.01 feet to a point on the east line of the above described 7.4934 acre tract.

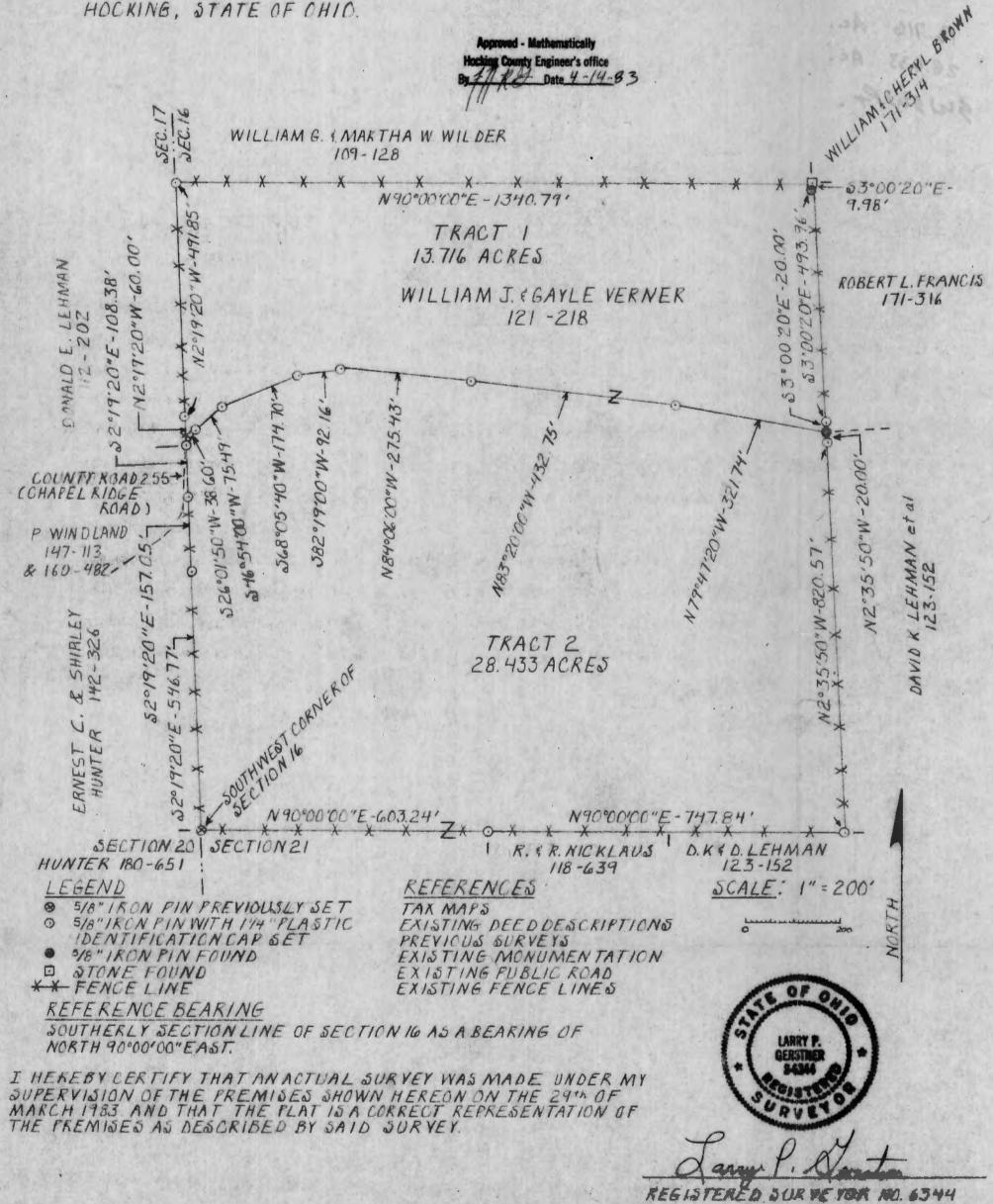
Approved - Mathematically Hocking County Engineer's Office By DY Date 2-22-79

119W. MAINST. LOGAN.OHIO

SURVEY FOR JIM VERNER

385-4260 APRIL 7, 1983

BEING ALL OF THE SOUTHWEST QUARTER OF THE SOUTHWEST QUARTER OF SECTION 16, TOWNSHIP II, RANGE 18: TOWNSHIP OF BENTON, COUNTY OF. HOCKING, STATE OF OHIO.



EARTH WORKS

119 W. Main St. Logan, Ohio 385-4260 April 7, 1983

DESCRIPTION OF A 13.716 ACRE TRACT 1 SURVEY FOR JIM VERNER

Situated in Benton Township, Hocking County, Ohio; being part of Section 16, Township 11, Range 18; being all of the Southwest quarter of the Southwest quarter of said Section 16 lying North of County Road 255, Chapel Ridge Road; and being more particularly described as follows:

Commencing for reference at a 5/8" iron pin with $1\frac{1}{4}$ " plastic identification cap No. 6344 previously set at the Southwest corner of said Section 16; thence North 2°19'20" West a distance of 812.20 feet to a 5/8" iron pin set in the center of said County Road 255 and the point of Beginning of the tract of land to be described; thence continuing North 2019'20" West a distance of 551.85 feet to a 5/8" iron pin set and passing a 5/8" iron pin set at a distance of 60.00 feet: thence North 90°00'00" East a distance of 1340.79 feet to a stone found; thence South 3°00'20" East a distance of 523.94 feet to a 5/8" iron pin found in the center of said County Road 255 and passing a 5/8" iron pin found at a distance of 9.98 feet and a 5/8" iron pin set at a distance of 503.94 feet; thence continuing along the center of said County Road 255 the following seven bearings and distances, North 79°47'20" West a distance of 321.74 feet to a 5/8" iron pin set; thence North 83°20'00" West a distance of 432.75 feet to a 5/8" iron pin set; thence North 84006'00" West a distance of 275.43 feet to a 5/8" iron pin set; thence South 82°19'00" West a distance of 92.16 feet to a 5/8" iron pin set; thence -- Page 2, survey for Jim Verner, Tract 1 --

South 68°05'40" West a distance of 174.70 feet to a 5/8" iron pin set; thence South 46°54'00" West a distance of 75.49 feet to a 5/8" iron pin set; thence South 26°01'50" West a distance of 38.60 feet to the point of beginning containing 13.716 acres more or less subject to the public easement of said County Road 255 and any private easements of record.

The above 13.716 acre Tract 1 survey is intended to describe that part of a 40 acre tract of land belonging to William J. and Gayle Verner deed reference Volume 121, Page 218, Hocking County Recorder's office lying North of said County Road 255. This survey was based upon information obtained from tax maps; existing deed descriptions; previous surveys; existing monumentation; an existing public road; and existing fence lines. Existing fence lines along the boundaries of this survey are approximate and do not necessarily follow the exact property line as surveyed. The reference bearing for this survey is the southerly section line of said Section 16 as a bearing of North 90°00'00" East. All iron pins set by this survey are capped by a $1\frac{1}{4}$ " plastic identification cap. The above described property was surveyed by Larry P. Gerstner, Ohio Registered Surveyor No. 6344 on March 29, 1983.

Approved - Mathematically Hocking County Engineer's office 24 Date 4-14-83 .

Registered Surveyor No. 6344



EARTH WORKS

119 W. Main St. Logan, Ohio 385-4260 April 7, 1983

DESCRIPTION OF A 28.433 ACRE TRACT 2 SURVEY FOR JIM VERNER

Situated in Benton Township, Hocking County, Ohio; being part of Section 16, Township 11, Range 18; being all of the Southwest quarter of the Southwest quarter of said Section 16 lying South of County Road 255, Chapel Ridge Road; and being more particularly described as follows:

Beginning at a 5/8" iron pin with $1\frac{1}{4}$ " plastic identification cap No. 6344 previously set at the Southwest corner of said Section 16: thence North 90°00'00" East a distance of 1351.08 feet to a 5/8" iron pin set and passing a 5/8" iron pin set at a distance of 603.24 feet; thence North 2°35'50" West a distance of 840.57 feet to a 5/8" iron pin found in the center of said County Road 255 and passing a 5/8" iron pin set at a distance of 820.57 feet; thence continuing along the center of said County Road 255 the following seven bearings and distances. North 79°47'20" West a distance of 321.74 feet to a 5/8" iron pin set; thence North 83°20'00" West a distance of 432.75 feet to a 5/8" iron pin set; thence North 84006'00" West a distance of 275.43 feet to a 5/8" iron pin set; thence South 82°19'00" West a distance of 92.16 feet to a 5/8" iron pin set; thence South 68°05'40" West a distance of 174.70 feet to a 5/8" iron pin set; thence South 46°54'00" West a distance of 75.49 feet to a 5/8" iron pin set; thence South 26°01'50" West a distance of 38.60 feet to a 5/8" iron pin set; thence leaving said County Road 255 South 2019'20" East a distance

-- Page 2, survey for Jim Verner. Tract 2 --

of 812.20 feet to the point of beginning and passing 5/8" iron pins set at distances of 108.38 feet and 265.43 feet, containing 28.433 acres more or less subject to the public easement of said County Road 255 and any private easements of record.

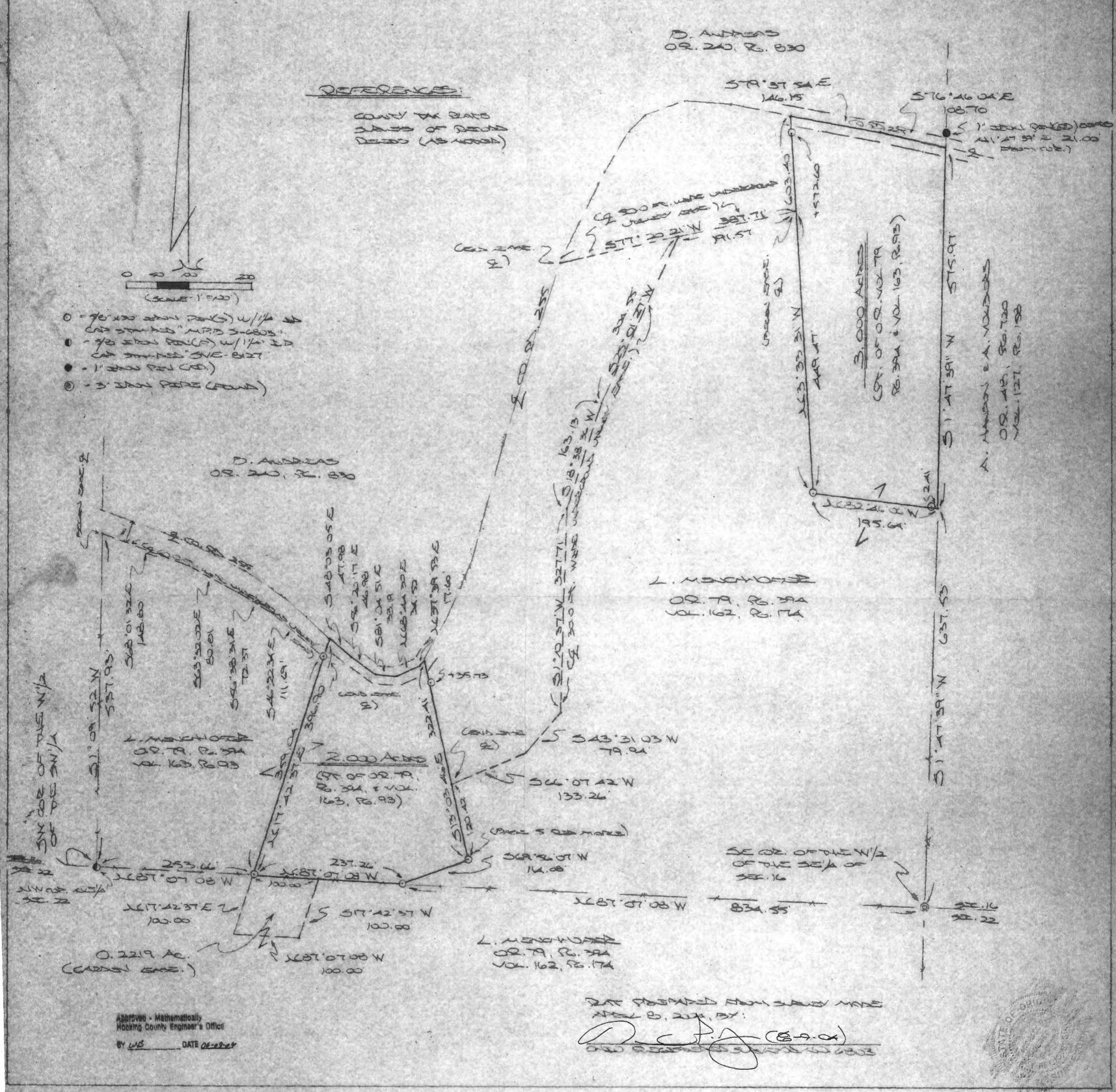
The above 28.433 acre Tract 2 survey is intended to describe that part of a 40 acre tract of land belonging to William J. and Gayle Verner deed reference Volume 121, Page 218, Hocking County Recorder's office lying South of said County Road 255. This survey was based upon information obtained from tax maps; existing deed descriptions; previous surveys; existing monumentation; an existing public road; and existing fence lines. Existing fence lines along the boundaries of this survey are approximate and do not necessarily follow the exact property line as surveyed. The reference bearing for this survey is the southerly section line of said Section 16 as a bearing of North 90°00'00" East. All iron pins set by this survey are capped by a $1\frac{1}{4}$ " plastic identification cap. The above described property was surveyed by Larry P. Gerstner, Ohio Registered Surveyor No. 6344 on March 29, 1983.

Approved - Mathematically Hocking County Engineer's office $\Lambda \mathcal{J}$ _____ Date _____ 4-14-83



BERGA PART OF THE W/2 OF THE SELA OF SEC.K. BENTON TUP, THIN. R-RW. HOCKELS (D., ONSD

NOTE: CERED DE DE DE DE DE DE DE DE M'A OF DE DE'A AD RANDAG NET OT DE W.



DESCRIPTION OF 3.000 ACRE TRACT

Being a part of the tract of land described in Vol. 163, Pg. 93, Hocking Co. Deed Records, and Vol. 79, Pg. 394, Hocking Co. Official Records, situated in the W 1/2 of the SE 1/4 of Sec. 16, Benton Twp., T-11N, R-18W, Hocking Co., Ohio and being more particularly described as follows:

Beginning at a point on the east line of the W 1/2 of the SE 1/4 from which a 3" iron pipe found on the SE corner of said W 1/2 bears S 1 degree 47' 59" W a distance of 637.53 ft.;

Thence with new lines the following two (2) coures:

1) N 82 degrees 46' 06" W, passing an iron pin set at 2.41 ft., going a total distance of 195.64 ft. to an iron pin set;

2) N 3 degrees 33' 31" W, passing an iron pin set at 572.60 ft., going a total distance of 603.40 ft. to a point in the center of Co. Rd. 255;

Thence with the centerline of said Twp. road the following two (2) courses:

1) S 79 degrees 37' 54" E a distance of 146.15 ft. to a point;

2) S 76 degrees 46' 04" E a distance of 108.70 ft. to a point on the east line of the W 1/2 of the SE 1/4, said point being referenced by a 1" iron pin found which bears N 1 degree 47' 39" E a distance of 21.00 ft.;

Thence, with said east line, S 1 degree 47' 39" W a distance of 575.97 ft. to the place of beginning, containing 3.000 acres, more or less, and being subject to the right-of-way of Co. Rd. 255 and all valid easements.

Cited bearings are based on the south line of the W 1/2 of the SE 1/4 as running N 87 degrees 07' 08" W.

All iron pins described as being set are 5/8" X 30" with an attached 1 1/4" I.D. cap stamped "M.P.B. S-6803".

The above description is the result of an actual survey made by Michael P. Berry, Ohio Registered Surveyor No. 6803, on April 8, 2004.

Approved - Mathematically Hocking County Engineer's Office

BY W13 DATE 06-09-04

Michael P. Berry #680

DESCRIPTION OF 2.000 ACRE TRACT

Being a part of the tract of land described in Vol. 163, Pg. 93, Hocking Co. Deed Records, and Vol. 79, Pg. 394, Hocking Co. Official Records, situated in the W 1/2 of the SE 1/4 of Sec. 16, Benton Twp., T-11N, R-18W. Hocking Co., Ohio and being more particularly described as follows:

Beginning at an iron pin set on the south line of Sec. 16, said pin being referenced by a 5/8" iron pin with a 1 1/4 I.D. cap stamped "S.V.E.-8127" found on the SW corner of said W 1/2 of the SE 1/4 which bears N 87 degrees 07' 08" W a distance of 253.66 ft.;

Thence, with a new line N 17 degrees 42' 37" E, passing an iron pin set at 359.04 ft., going a total distance of 396.90 ft. to a point in the center of Co. Rd. 255;

Thence with the centerline of said county road the following five (5) courses:

1) S 48 degrees 03' 05" E a distance of 47.98 ft. to a point;

2) S 56 degrees 20' 17" E a distance of 46.98 ft. to a point;

3) S 81 degrees 04' 51" E a distance of 33.19 ft. to a point;

4) N 68 degrees 44' 30" E a distance of 34.52 ft. to a point;

5) N 37 degrees 39' 53" E a distance of 17.60 ft. to a point;

Thence leaving Co. Rd. 255 and with new lines the following two (2) coures: 1) S 13 degrees 03' 46" E, passing an iron pin set at 35.73 ft., going a total

distance of 322.41 ft. to an iron pin set at the base of a 5" Red Maple Tree;

2) S 69 degrees 56' 07" W a distance of 114.08 ft. to an iron pin set on the south line of Sec. 16;

Thence, with said south line, N 87 degrees 07' 08" W a distance of 237.26 ft. to the place of beginning, containing 2.000 acres, more or less, and being subject to the right-of-way of Co. Rd. 255 and all valid easements.

Cited bearings are based on the south line of the W 1/2 of the SE 1/4 as running N 87 degrees 07' 08" W.

All iron pins described as being set are 5/8" X 30" with an attached 1 1/4" I.D. cap stamped "M.P.B. S-6803".

The above description is the result of an actual survey made by Michael P. Berry, Ohio Registered Surveyor No. 6803, on April 8, 2004.

Approved - Mathematically Hocking County Engineer's Office

BY W13 DATE 06-09-14

Michael P. Berry #6803

DESCRIPTION OF 50.0 FT. WIDE UNDERGROUND UTILITY EASEMENT

Being a 50.0 ft. wide easement for underground utilities across part of the tract of land described in Vol. 79, Pg. 394, Hocking Co. Official Records, and Vol. 162, Pg. 174, Hocking Co. Deed Records, situated in the W 1/2 of the SE 1/4 of Sec. 16, Benton Twp., T-11N, R-18W, Hocking Co., Ohio. The centerline of said easement is described as follows:

Beginning at a point in the approximate centerline of an existing utility right-of-way from which the intersection of the centerline of Co. Rd. No. 255 with the east line of the W 1/2 of the SE 1/4 which bears N 3 degrees 33' 31" W a distance of 108.93 ft., S 79 degrees 37' 54" E a distance of 146.15 ft. and S 76 degrees 46' 04" E a distance of 108.70 ft.;

Thence, with the approximate centerline of said existing utility right-of-way S 77 degrees 20' 21" W a distance of 387.71 ft. to a point of termination in the center of Co. Rd. 255.

The above description is the result of an actual survey made by Michael P. Berry, Ohio Registered Surveyor No. 6803, on April 8, 2004

Easement Only Approved - Mathomatically Hocking County Engineer's Office

BY DATE 06-09-04

Michael P. Berry #6803 NO d

DESCRIPTION OF 30.0 FT. WIDE UNDERGROUND UTILITY EASEMENT

Being 30.0 ft. wide easement for underground utilities across part of the tract of land described in Vol. 79, Pg. 394, Hocking Co. Official Records, and Vol. 162, Pg. 174, Hocking Co. Deed Records, situated in the W 1/2 of the SE 1/4 of Sec. 16, Benton Twp., T-11N, R-18W, Hocking Co., Ohio. The centerline of said easement is described as follows:

Beginning at a point in the approximate centerline of an existing utility right-of-way from which the intersection of the centerline of Co. Rd. 255 with the east line of the W 1/2 of the SE 1/4 bears N 77 degrees 20' 21" E a distance of 191.57 ft., N 3 degrees 33' 31" W a distance of 108.93 ft., S 79 degrees 37' 54" E a distance of 146.15 ft. and S 76 degrees 46' 04" E a distance of 108.70 ft,;

Thence with said easement centerline the following five (5) courses:

1) S 25 degrees 01' 27" W a distance of 304.55 ft. to a point;

2) S 18 degrees 38' 36" W a distance of 163.13 ft. to a point;

3) S 1 degree 10' 37" W a distance of 327.71 ft. to a point;

4) S 43 degrees 31' 03" W a distance of 79.94 ft. to a point;

5) S 66 degrees 07' 42" W a distance of 133.26 ft. to a point of termination on the east line of teh previously described 2.000 Ac. tract.

The above description is the result of an actual survey made by Michael P. Berry, Ohio Registered Surveyor No. 6803, on April 8, 2004.

Easement Only Approved - <u>Mathematically</u> Hocking County Engineer's Office

BY WB DATE 06-09-04

6-9-04 Michael P. Berry #6803

DESCRIPTION OF 60.0 FT. WIDE UNDERGROUND UTILITY EASEMENT

Being a 60.0 ft. wide easement for underground utilities, across part of the tract of land described in Vol. 79, Pg. 394, Hocking Co. Official Records, and Vol. 163, Pg. 93, Hocking Co. Deed Records, situated in the W 1/2 of the SE 1/4 of Sec. 16, Benton Twp., T-11N, R-18W, Hocking Co., Ohio. The centerline of said easement is described as follows:

Beginning at a point on the west line of the W 1/2 of the SE 1/4 from which the SW corner of said W 1/2 bears S 1 degree 09' 52" W a distance of 537.93 ft.;

Thence with lines 30.0 ft. southerly of and generally parallel to the centerline of Co. Rd. 255 the following four (4) courses:

1) S 68 degrees 01' 32" E a distance of 148.80 ft. to a point;

2) S 63 degrees 32' 02" E a distance of 80.81 ft. to a point;

3) S 56 degrees 38' 31" E a distance of 72.37 ft. to a point;

4) S 46 degrees 22' 34" E a distance of 111.69 ft. to a 5/8" X 30" iron pin

with a l 1/4" I.D. cap stamped "M.P.B. S-6803" set at a point of termination.

The above description is the result of an actual survey made by Michael P. Berry, Ohio Registered Surveyor No. 6803, on April 8, 2004.

Easement Only Approved - Mathematicativ Hocking County Engineer's Office

BY w/3 DATE 06-09-09

69 Michael P. Berry #680

DESCRIPTION OF 0.2219 ACRE GARDEN EASEMENT

Being an easement for the purpose of gardening activity and part of the tract of land described in Vol. 79, Pg. 394, Hocking Co. Official Records, and Vol. 162, Pg. 174, Hocking Co. Deed Records, situated in the NE 1/4 of Sec. 22, Benton Twp., T-11N, R-18W, Hocking Co., Ohio, and being more particularly described as follows:

Beginning at a 5/8" X 30" iron pin with a 1 1/4" I.D. cap stamped "M.P.B. S-6803" set from which a 5/8" iron pin with a 1 1/4" I.D. cap stamped "S.V.E.-8127" found on the NW corner of the NE 1/4 of Sec. 22 bears N 87 degrees 07' 08" W a distance of 253.66 ft.;

Thence, with the north line of Sec. 22, S 87 degrees 07' 08" E a distance of 100.00 ft. to a point;

Thence with new lines the following three (3) courses:

1) S 17 degrees 42' 37" W a distance of 100.00 ft. to a point;

2) N 87 degrees 07' 08" W a distance of 100.00 ft. to a point;

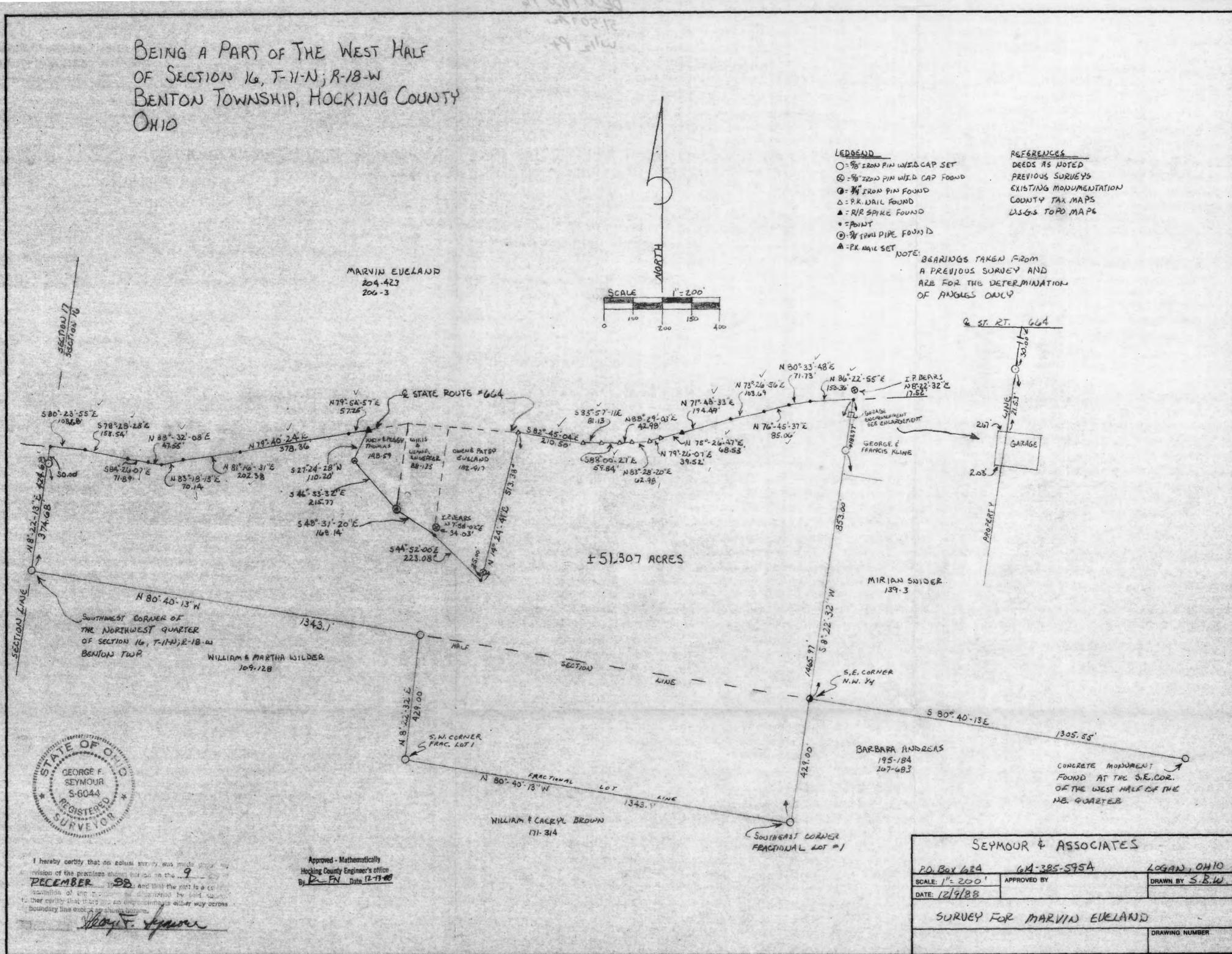
3) N 17 degrees 42' 37" E a distance of 100.00 ft. to the place of beginning, containing 0.2219 acre, more or less.

The above description is the result of an actual survey made by Michael P. Berry, Ohio Registered Surveyor No. 6803, on April 8, 2004.

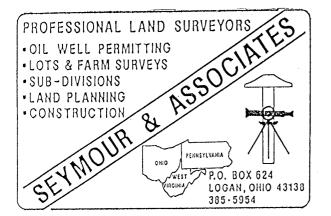
Approved - Mathematically Hocking County Engineer's Office

BY WB DATE 04-09-09

(6-9-04) Michael P. Berry #6803



Description of Survey for Marvin Eveland



Being a part of the tract of land in the name of Marvin Eveland as recorded in Deed Book 204 at page 423 and Deed Book 206 at page 3, Hocking County Recorder's Office, said tract being a part of the west half of Section 16, TIIN, RI8W, Benton Township, Hocking County, State of Ohio, and more particularly described as follows:

Beginning at a 5/8" iron pin with a plastic identification cap set on the southwest corner of the northwest quarter of Section 16, TllN, R18W;

Thence with the west line of Section 16, North 8° 22' 13" East, passing through a 5/8" iron pin with a plastic identification cap set at 374.68 feet, going a total distance of 424.68 feet to a point in the center of State Route 664;

Thence leaving said section line and with the center of said road the following eight courses: [1]South 80° 23' 55" East a distance of 108.68 feet to a point, [2]South 78° 28' 28" East a distance of 153.54 feet to a point, [3]South 84° 26' 07" East a distance of 71.89 feet to a point, [4]NoATH 88° 32' 08" East a distance of 47.55 feet to a point, [5]North 83° 18' 13" East a distance of 70.14 feet to a point, [6]North 81° 16' 31" East a distance of 202.38 feet to a point, [7]North 79° 40' 24" East a distance of 378.36 feet to a point, and [8]North 79° 54' 57" East a distance of 57.25 feet to a P.K. nail set;

Thence leaving the center of said road and with the west line of the tract recorded in Deed Book 148 at page 59, South 27° 24' 28" West a distance of 110.20 feet to a 5/8" iron pipe found;

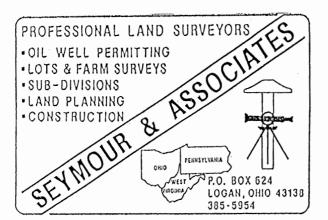
Thence with the south line of said tract, South 46° 33' 32" East a distance of 215.77 feet to a 5/8" iron pipe found at the southwest corner of a tract as recorded in Deed Book 88 at page 135;

Thence with the south line of said tract, South 48° 31' 20" East a distance of 168.14 feet to the southwest corner of a tract as recorded in Deed Book 182 at page 917 from which a 5/8" iron pin with an aluminum identification cap found bears North 7° 58' 02" East a distance of 34.03 feet from said corner;

Thence with the south line of said tract, South 44° 52' East a distance of 223.08 feet to the southeast corner of said tract;

Thence with the east line of said tract, North 14° 24' 41" East, passing through a 5/8" iron pin with an aluminum identification cap found at 25.00 feet, going a total distance of 513.38 feet to a P.K. nail found in the center of State Route 664;

Thence with the center of said road the following twelve courses: [1]South 82° 45' 04" East a distance of 210.50 feet to a P.K. nail found, [2]South 83° 57' 11" East a distance of 81.13 feet to a P.K. nail found, [3]South 88° 00' 27" East a distance of 59.84 feet to a P.K. nail found, [4]North 88° 29' 03" East a distance of 42.98 feet to a P.K. nail found, [5]North 83° 28' 20" East a distance of 62.98 feet to a P.K. nail found, [6]North 79° 26' 07" East a distance of 39.52 feet to a P.K. nail found, [7]North 75° 26' 47" East a distance of 68.53 feet to a railroad spike found, [8]North 71° 48' 33" East a distance of 194.49 feet to a point, [9]North 73° 26' 56" East a distance of 103.69 feet to a point, [10]North 76° 45' 37' East a distance of 85.06 feet to a point, [11]North 80° 33' 48" East a distance of 71.73 feet to a point, and [12]North 86° 22' 55" East a distance of 150.36 feet to a point on the east line of the northwest quarter of Section 16, f**ro**m which a 5/8"



Description of Survey for Marvin Eveland

[continued from page 1]

iron pin with a plastic identification cap found bears North 8° 22' 32" East a distance of 17.52 feet;

Thence leaving the center of said road and with the east line of said northwest quarter, South 8° 22' 32" West, passing through a 5/8" iron pin with a plastic identification cap set at 30.00 feet and another 5/8" iron pin with a plastic identification cap set at 183.97 feet and a 3/4" iron pin found on the southeast corner of the northwest quarter at 1036.97 feet, going a total distance of 1464.97 feet to a 5/8" iron pin with a plastic identification cap set on the southeast corner of Fractional Lot 1;

Thence with the south line of Fractional Lot 1, North 80° 40' 13" West a distance of 1343.10 feet to a 5/8" iron pin with a plastic identification cap set on the southwest corner of Fractional Lot 1;

Thence with the west line of said lot, North 8° 22' 32" East a distance of 429.00 feet to a 5/8" iron pin with a plastic identification cap set on the south line of the northwest quarter of Section 16;

Thence with said south line, North 80° 40' 13" West a distance of 1343.10 feet to the place of beginning, containing 51,507 acres, more or less, subject to the right of way of State Route 664 and all easements of record.


The bearings used in the above described tract were derived from a previous survey and are for the determination of angles only.


The above described tract was surveyed by George F. Seymour, Ohio Registered Surveyor No. 6044, December 9, 1988.

Approved - Methometically Realize Com uteer's office AV Data 12-13-88

legnon

BEING A PART OF THE W/2 OF THE SEX OF SEC. K. BENTON TUR, T-IM, Q-18W, MOCKING CO., OHIO NOTE CITED BELLENCE ARE BREED ON THE SOUND LIEVE OF DE W/2 OF THE SEL AS RUNDUE AUBT'07'02'W. D. ANDREAS 0.R.VOL. 200, R.B30 D. ANDREAS OR. VOL. 240, R. B30 3.0411 ACRES (97. OF OR. VOL. 240, LE 66 . 32'30" W 56.830) D. ANDREAS 57 02. WL. 240, 56.330 520.A31E +61.5.5 21.29 L(WLY CODE, 0.1323 Ac. YEACT 08. VOL 344, REFERENCES: 392.20 56.853 (0R.344, S.353) ~(COUNTY TAX PLATES Stores of Records L.MENCHOPER (LETUR EL) ELETO VOL. 163, SE.93 08.79, B. 39A Approved - Mathematically Hocking County Engineer's Office DATE 12-02-2005 EYWB Sec. 21 PLAT SCON Seven Jose Jose Colored Tall 22,2005,32 CESEDELER OUTO





DESCRIPTION OF 3.0411 ACRE TRACT

Being a part of the 39.77 Ac. and 16.45 Ac, tracts transferred to Barbara Andreas in Vol. 240, Pg. 830, Hocking Co. Official Records, situated in the W 1/2 of the SE 1/4 of Sec. 16, Benton Twp., T-11N, R-18W, Hocking Co., Ohio, and being more particularly described as follows:

Beginning at a point in the center of Co. Rd. 255 from which a 3" iron pipe found on the SE corner of said W 1/2 bears S 79 degrees 29' 44" E a distance of 392.40 ft. and S 1 degrees 47' 39" W a distance of 1213.50 ft.;

Thence, with the north line of the 0.1323 Ac. tract described in O.R. Vol. 344, Pg. 853, N 80 degrees 40' 42" W, passing an iron pin set at 61.56 ft., going a total distance of 137.56 ft. to an iron pin set on the northwesterly corner of said 0.1323 Ac. tract;

Thence with new lines the following four (4) courses:

- 1) N 66 degrees 52' 30" W a distance of 571.52 ft. to an iron pin set;
- 2) N 55 degrees 30' 54" E a distance of 421.37 ft. to an iron pin set;
- 3) S 33 degrees 23' 08" E a distance of 557.09 ft. to an iron pin set;
- 4) S 20 degrees 19' 31" E a distance of 21.49 ft. to the place of beginning, containing 3.0411 acres, more or less, and being subject to the right-of-way of Co. Rd. 255 and all valid easements.

Cited bearings are based on the south line of the W 1/2 of the SE 1/4 as running N 87 degrees 07' 08" W.

All iron pins described as being set are 5/8" X 30" with an attached 1 1/4" I.D. cap stamped "M.P.B. S-6803".

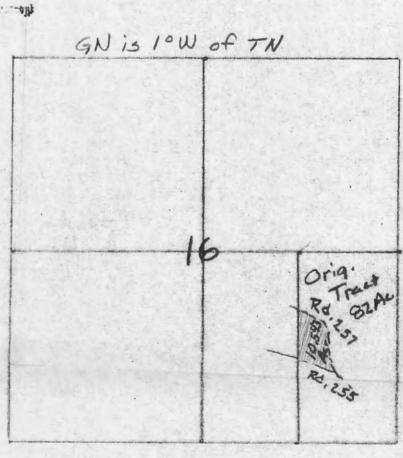
The above description is the result of an actual survey made by Michael P. Berry, Ohio Registered Surveyor No. 6803, on March 22, 2005.

Approved - Mathematically Hocking County Engineer's Office

EY <u>WB</u> DATE <u>12-02-2005</u>

12.2-Michael P. Berr

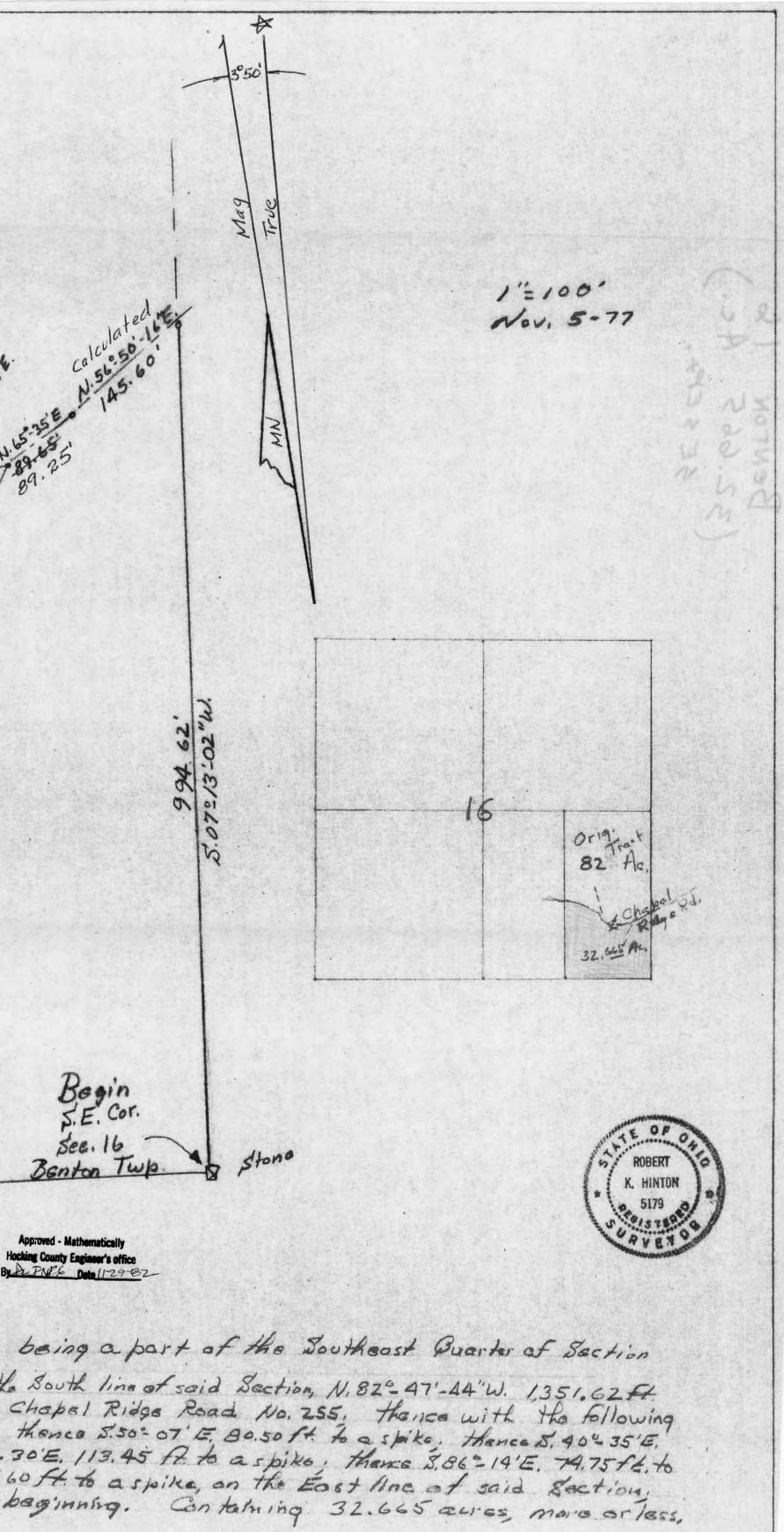
Conc. Marker State of Ohio Elle 5EPr. N.W. Corner, East Half of the S.E. Quarter of OK as corrected SEC. 16, Benton Tup. N DESCRIPTION: DESCRIPTION: Situated in the State of Obio, County of Hocking, Township of Benton, being a part of the Boutheast Quarter of Section No. 16, T.11, R. 18, and 00 5 bounded as follows: (All bearings magnetic) Beginning at aniron pin in the West line of the treet of which this is a part, said pin bears, 5.07=23-41"W. 548.24 ft. From the North west corner, of the East Italf of the 13050 Southeast Quarter, of said Section No. 16, thence with the center line of the Stoels Read 40.625 Ac. Begin No. 257 the following eight (8) courses, 3.67207'E. 124.63 Ft. to a spike, thence S.53:04'E 244.20 Ft. to a spike: thence S.19-41'E. 89.59 Ft. to a spike, thence S.30-29'E. 100.00 ft. to 3.67:07'A 124,63 to a spike thence S. 17-11'E. 144.55 ft. to a spike; thence S. 00° 33'E. 281.85 ft. to a spike; thence S. 10° 55'E. 100,00 ft. to a spike; thence S. 19° 55'E. 298,00 ft. to a spike, where the conter of said road intersects the center line of Chapel Ridge Road No. 255; thence with center of Chapel Ridge Road No. 255, N.70º06 W. 719.12 ft. to a spike. Hence with the OK West line of the tract of which this is a part; N. 07-23-41'E. 926.98 ft. to the beginning, 5.19°41 E. Containing 10.543 acres, more or less. Survey for : Lowrence B. Cimin Vol. 137-504 OK 3.30-29'E. OK 1=100' 3. 17:11'E. Ac. 11-5-77 547 E. 41 11 23 ok 5,00° 33'E. 281,85 926. GN is 1°W of TN 10 2 0 No.25 ROP 100:00; Orig. RTTERT RTTERT 198351E. 253 rest point N. 70° OG'LU. & CHAPEL RIDGE RO. et CHAPEL RIDGE RO. 32. 665 Ac.



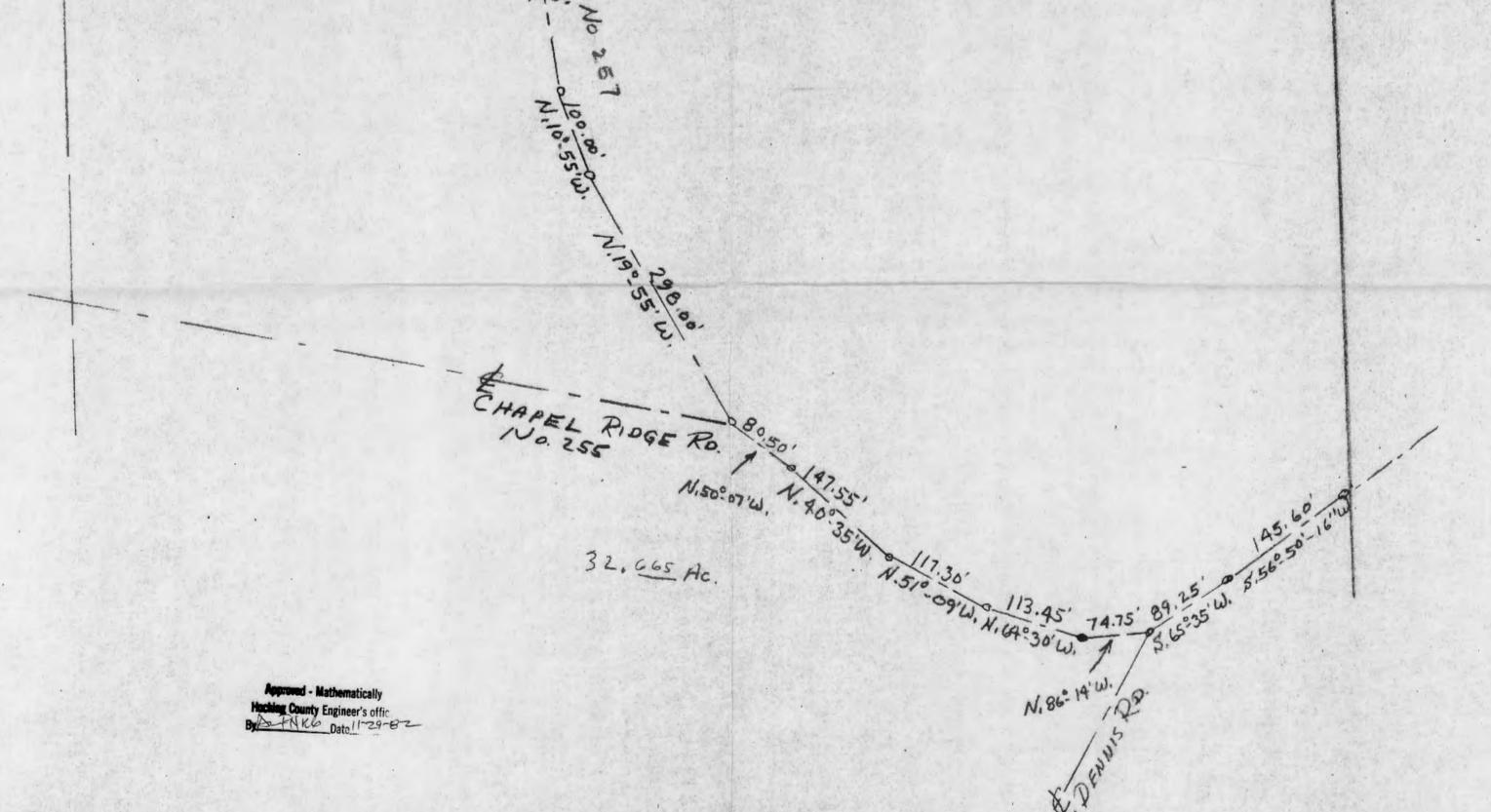


ocking County Eng By RH au Date

restimated point 5,70° 06'E ECHAPEL RIDGE ROAD 255 5.50 : OT E. 5.50 Boison S' TO: 197.55: 5: 5: 5: 000: 5: 64: 30'E 117.30: 5: 64: 30'E 113.45: 74.75' 7 32.665 Ac. Q. DENNIS 1,351.62 N.82°-47-44"W. DESCRIPTION: -Situated in the State of Ohio, County of Hocking Township of Benton, being a part of the Southeast Quarter of Section No. 16, T. 11, R. 18, and bounded as follows: (All bearings magnetic) No. 16, T. 11, R. 18, and bounded as tollows: (All bearings magnetic) Beginning at a store, at the Southeast corner of soid Section No.16; thence with the South line of soid Section, N. 82°-47'-44'W. 1.351.62.Ft. to a corner post. Thence N. 07°-23'-41"E. 1246.85 ft. to a spike in the center of Chapel Ridge Road No. 255. Thence with the following eight (B) courses along the center of said road 5.70° 06'E. 719.12 ft to a spike, thence 5.50° of E. 80.50 ft. to a spike. Thence S. 40°-35'E. 147.55 ft. to a spike. Thence 5.51° 09'E. 117.30 ft. to a spike. Thence 5.69° of E. 80.50 ft. to a spike. Thence 5.40°-35'E. a spike: thence N. 65° 35'E. 59'E ft. to a spike. Thence S. 64°-30'E. 113.45 ft. to a spike. Thence 5.86°-14'E. 74.75 ft. to thence with the East line of said Section, S. 07°-13'02'W, 994.62 ft. to the beginning. Containing 32.665 acres, more or less, Survey for: Lawrence B. Cimin, Vol. 137-504 Corrections by William J. Verner, P.E.



5.81°-47'-38'E. 1343.40' Begin N.E. Corner S.E. Quarter of Sec. 16 Benton Tup. U. 07:23:41"E 548.24' X 40. 626 Ac. Mag 124.63' N. 67:07'W. N. 44.20' N. 67:07'W. N. 530 09'W. N19: 412 1000:00 10. 11. 11. 11. 0 1 03-95 02 2/32 THER RE Q. 2 5.07 4 to the M 10.523 Pr. TER N.00°-33'W. 1'=100' 11-5-77 Rp.



DESCRIPTION:

Situated in the State of Ohio, County of Hocking, Township of Benko, being a part of the Southeast Querter of Section No. 16, T. 11, R. 18, and bounded as fillows: (All bearings magnetic) Beginning at on iron bin at the Northeast corner, of the Southeast Querter of said Section No. 16; thence with the East lips of said Section, S. 07°-13'02' W. 1703.95 the aspike in the canker I ne of Chepel Ridge Read No. 255; thence with the following seven (7) courses along the egnler line of said Chople Ridge Read, Sice 50'-16'W. 145.60 ft. to a spike. Thence N. 51° 09'W. 147.30 ft. to a spike thence N. 86°-14'W. 74.75 ft. to a spike, thence N. 64°-30'W. 145.60 ft. 80:50 ft. to a spike. Thence N. 51° 09'W. 117.30 ft. to a spike thence N. 40°-35'W. 147.55 ft. to a spike, thence N. 64°-30'W. 1345 ft. to a spike. Thence N. 51° 09'W. 117.30 ft. to a spike thence S. 40°-35'W. 147.55 ft. to a spike, thence N. 51° 50'W. 28.00 ft. to a spike. Thence N. 51° 09'W. 117.30 ft. to a spike thence of State Read No. 257; thence with the conter line of said State Road, the word the following cight (8) courses along the conter line of State Read No. 257; thence M. 14° 55'W. 298.00 ft. to a spike: thence N. 10° 55'W. 100.00 ft. to a spike, thence N. 00° 33'W. 281.85 ft. to a spike: Thence N. 17° 11'W. 144.55 ft. to a spike. Thence N. 30°-29'W. 100.00 ft. to a spike; thence N. 19° 41'W. 89,59' ft. to a spike thence N. 50°-27'W. 128.00 N. 53° 04'W. 244.20 ft to a spike, thence N. 67° 07'W. 124.63 ft. to an Iron pins there N. 07°-23'41'E. 548.24 ft. to a concrete monument; thence With the Half Section Line, S. 81° 41° - 38''E. 1343.40 ft. to habe giving the conter the defining. A concrete monument; thence with the Half Section Line, S. 81° 41° - 38''E. 1343.40 ft. the degining. Which this is a parts

SurveyFori Lawrence B. Cimin Vol. 137-504

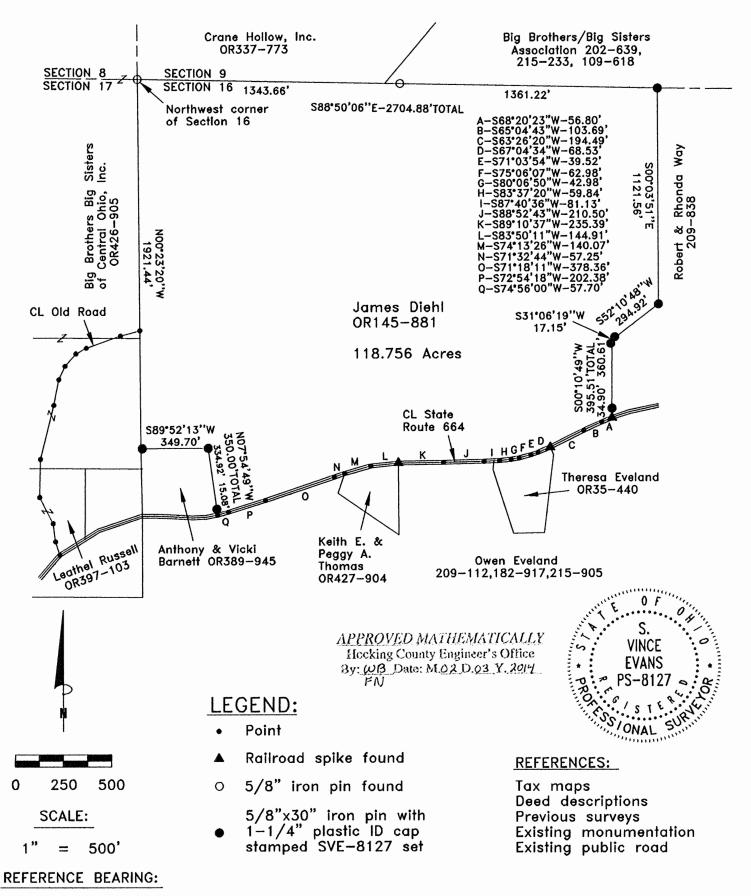
Corrections by William J. Verner, P.

40.624 SA



PLAT OF A 118.756 ACRE TRACT FOR STEVE MULLINS

Situated in Benton Township, Hocking County, Ohio; being part of the Northwest quarter of Section 16, Township 11, Range 18.



The north line of Section 16 as South 88 degrees 50 minutes 06 seconds East. Bearings are based upon an assumed meridian and are to denote angles only.

CERTIFICATION:

I hereby certify that an actual survey was made under my supervision of the premises shown hereon on the 31st day of January, 2014 and that the plat is a correct representation of the premises as described by said survey.

S. W MP Registered Surveyor No. 8127

Survey by:

S. Vince Evans Surveying — S. Vince Evans P.S. 8127 64103 Woodgeard Road, Creola, Ohio 45622 Phone (740) 380–3884 FAX (740) 596–5831

SURVEY DESCRIPTION OF A 118.756 ACRE TRACT FOR STEVE MULLINS

Situated in Benton Township, Hocking County, Ohio; being part of the Northwest quarter of Section 16, Township 11, Range 18; and being more particularly described as follows:

Being all of a 112.867 acre tract (by deed) as described in Volume OR145, Page 881, to James Diehl. Beginning at a 5/8" iron pin found at the Northwest corner of Section 16;

Thence with the north line of Section 16, South 88 degrees 50 minutes 06 seconds East a distance of 2704.88 feet to a 5/8" iron pin set, passing a 5/8" iron pin found at a distance of 1343.66 feet; Thence with the east line of the Northwest quarter, South 00 degrees 03 minutes 51 seconds East a distance of 1121.56 feet to a 5/8" iron pin set;

Thence leaving the east line of the Northwest quarter, South 52 degrees 10 minutes 48 seconds West a distance of 294.92 feet to a 5/8" iron pin set;

Thence South 31 degrees 06 minutes 19 seconds West a distance of 17.15 feet to a 5/8" iron pin set; Thence South 00 degrees 10 minutes 49 seconds West a distance of 395.51 feet to a Railroad spike found in the centerline of State Route 664, passing a 5/8" iron pin set at a distance of 360.61 feet;

Thence with the centerline of State Route 664, the following bearings and distances:

A) South 68 degrees 20 minutes 23 seconds West a distance of 56.80 feet to a Point;

B) South 65 degrees 04 minutes 43 seconds West a distance of 103.69 feet to a Point;

C) South 63 degrees 26 minutes 20 seconds West a distance of 194.49 feet to a Point;

D) South 67 degrees 04 minutes 34 seconds West a distance of 68.53 feet to a Railroad spike found;

E) South 71 degrees 03 minutes 54 seconds West a distance of 39.52 feet to a Point;

F) South 75 degrees 06 minutes 07 seconds West a distance of 62.98 feet to a Point;

G) South 80 degrees 06 minutes 50 seconds West a distance of 42.98 feet to a Point;

H) South 83 degrees 37 minutes 20 seconds West a distance of 59.84 feet to a Point; I) South 87 degrees 40 minutes 36 seconds West a distance of 81.13 feet to a Point;

J) South 88 degrees 52 minutes 43 seconds West a distance of 210.50 feet to a Point;

K) South 89 degrees 10 minutes 37 seconds West a distance of 235.39 feet to a Railroad spike found;

L) South 83 degrees 50 minutes 11 seconds West a distance of 144.91 feet to a Point;

M) South 74 degrees 13 minutes 26 seconds West a distance of 140.07 feet to a Point;

N) South 71 degrees 32 minutes 44 seconds West a distance of 57.25 feet to a Point;

O) South 71 degrees 18 minutes 11 seconds West a distance of 378.36 feet to a Point;

P) South 72 degrees 54 minutes 18 seconds West a distance of 202.38 feet to a Point;

Q) South 74 degrees 56 minutes 00 seconds West a distance of 57.70 feet to a Point;

Thence leaving the centerline of State Route 664, North 07 degrees 54 minutes 49 seconds West a distance of 350.00 feet to a 5/8" iron pin set, passing a 5/8" iron pin set at a distance of 15.08 feet; Thence South 89 degrees 52 minutes 13 seconds West a distance of 349.70 feet to a 5/8" iron pin set on the west line of Section 16;

Thence with the west line of Section 16, North 00 degrees 23 minutes 20 seconds West a distance of 1921.44 feet to the point of beginning and containing 118.756 acres, more or less, subject to any public or private easements of record.

The above 118.756 acre survey was based upon information obtained from tax maps, deed descriptions, previous surveys, existing monumentation, and an existing public road. The reference bearing for this survey is the north line of Section 16 as South 88 degrees 50 minutes 06 seconds East. Bearings are based upon an assumed meridian and are to denote angles only. All iron pins set by this survey are 5/8" by 30" and are capped by a 1-1/4" plastic identification cap

stamped "SVE-8127". The above described property was surveyed by S. Vince Evans, Ohio Registered Surveyor No.

8127, on January 31, 2014.

5. W lin

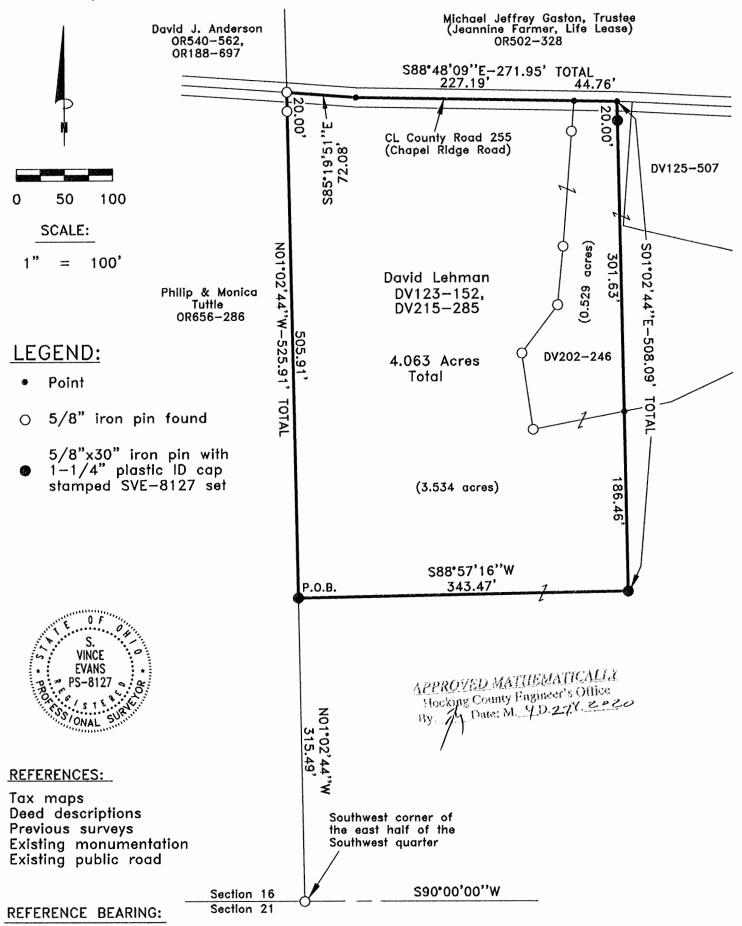
S. Vince Evans, P. S. 8127 Survey by: S. Vince Evans Surveying S. Vince Evans, P. S. 8127 64103 Woodgeard Road Creola, Ohio 45622 Phone (740) 380-3884 FAX (740) 596-5831

> APPROVED MATHEMATICALLY Hocking County Engineer's Office By: WB Date: M.O. D. 03 Y. 2014 FN



PLAT OF A 4.063 ACRE TRACT

Situated in Benton Township, Hocking County, Ohio; being part of the east half of the Southwest quarter of Section 16, Township 11, Range 18.



The south line of Section 16 as South 00 degrees 00 minutes 00 seconds West. Bearings are based upon an assumed meridian and are to denote angles only.

CERTIFICATION:

I hereby certify that an actual survey was made under my supervision of the premises shown hereon on the 15th day of April, 2020 and that the plat is a correct representation of the premises as described by said survey.

Registered Surveyor No. 8127

Survey by:

S. Vince Evans Surveying — S. Vince Evans P.S. 8127 64103 Woodgeard Road, Creola, Ohio 45622 Phone (740) 380—3884 FAX (740) 596—5831

SURVEY DESCRIPTION OF A 4.063 ACRE TRACT

Situated in Benton Township, Hocking County, Ohio; being part of the east half of the Southwest quarter of Section 16, Township 11, Range 18; and being more particularly described as follows:

Being part of a 1.1403 acre tract as described in Deed Volume 202, Page 246 and part of a 10.9103 acre tract as described in Deed Volume 123, Page 152 and Deed Volume 215, Page 285 to David Lehman.

Commencing at a 5/8" iron pin found at the Southwest corner of the east half of the Southwest quarter;

Thence with the west line of the east half of the Southwest quarter, North 01 degrees 02 minutes 44 seconds West a distance of 315.49 feet to a 5/8" iron pin set, and being the point of **Beginning** of the tract of land to be described;

Thence with the west line of the east half of the Southwest quarter, North 01 degrees 02 minutes 44 seconds West a distance of 525.91 feet to a 5/8" iron pin found in the centerline of County Road 255 (Chapel Ridge Road), passing a 5/8" iron pin found at a distance of 505.91 feet;

Thence with the centerline of County Road 255 (Chapel Ridge Road), South 85 degrees 19 minutes 51 seconds East a distance of 72.08 feet to a Point;

Thence with the centerline of County Road 255 (Chapel Ridge Road), South 88 degrees 48 minutes 09 seconds East a distance of 271.95 feet to a Point, passing a Point at the Northwest corner of said 1.1403 acre tract at a distance of 227.19 feet;

Thence leaving the centerline of County Road 255 (Chapel Ridge Road), South 01 degrees 02 minutes 44 seconds East a distance of 508.09 feet to a 5/8" iron pin set, passing a 5/8" iron pin set at a distance of 20.00 feet and passing a Point on the south line of said 1.1403 acre tract at a distance of 321.63 feet;

Thence South 88 degrees 57 minutes 16 seconds West a distance of 343.47 feet to the point of beginning and containing 4.063 acres (0.529 acre out of said 1.1403 acre tract)(3.534 acres out of said 10.9103 acre tract), more or less, subject to any public or private easements of record.

The above 4.063 acre survey was based upon information obtained from tax maps, deed descriptions, previous surveys, existing monumentation, and existing public roads. The reference bearing for this survey is the south line of Section 16 as South 90 degrees 00 minutes 00 seconds West. Bearings are based upon an assumed meridian and are to denote angles only.

All iron pins set and previously set by this survey are 5/8" by 30" and are capped by a 1-1/4" plastic identification cap stamped "SVE-8127".

The above described property was surveyed by S. Vince Evans, Ohio Registered Surveyor No. 8127, on April 15, 2020.

5. Crav

S. Vince Evans, P. S. 8127

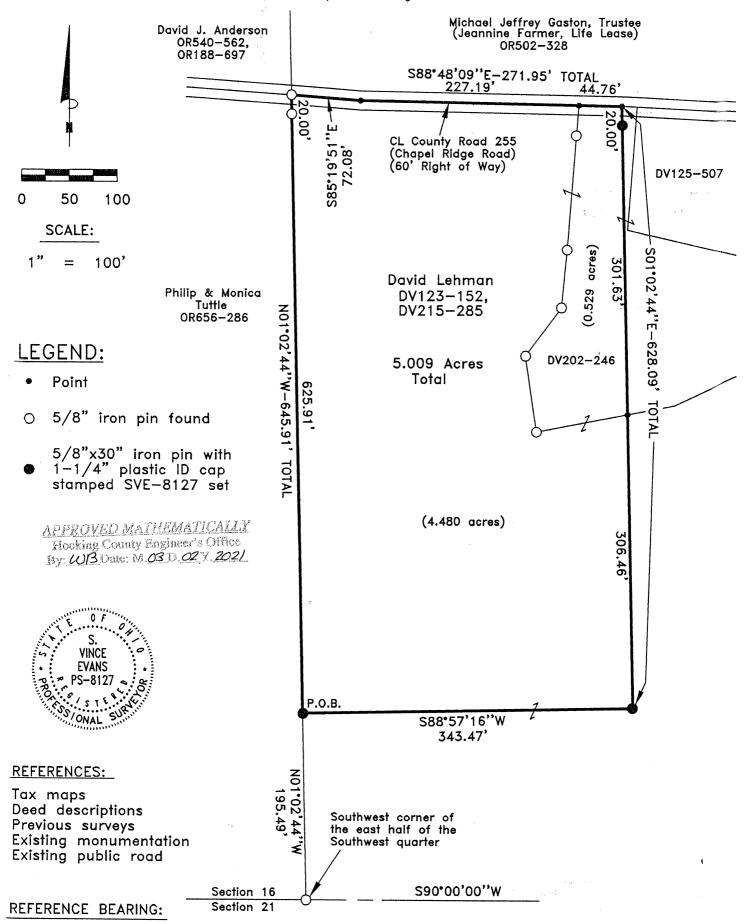
Survey by: S. Vince Evans Surveying

S. Vince Evans, P. S. 8127 64103 Woodgeard Road Creola, Ohio 45622 Phone (740) 380-3884 FAX (740) 596-5831



CONSUMATMEMATICAUA Tocking County Engineer's Office ly: 74 Date: M. 4D. 2.71.2020 PLAT OF A 5.009 ACRE TRACT

Situated in Benton Township, Hocking County, Ohio; being part of the east half of the Southwest quarter of Section 16, Township 11, Range 18.



The south line of Section 16 as South 00 degrees 00 minutes 00 seconds West. Bearings are based upon an assumed meridian and are to denote angles only.

CERTIFICATION:

I hereby certify that an actual survey was made under my supervision of the premises shown hereon on the 22nd day of February, 2021 and that the plat is a correct representation of the premises as described by said survey.

Registered Surveyor No. 8127

Survey by:

S. Vince Evans Surveying — S. Vince Evans P.S. 8127 64103 Woodgeard Road, Creola, Ohio 45622 Phone (740) 380—3884 FAX (740) 596—5831

SURVEY DESCRIPTION OF A 5.009 ACRE TRACT

Situated in Benton Township, Hocking County, Ohio; being part of the east half of the Southwest quarter of Section 16, Township 11, Range 18; and being more particularly described as follows:

Being part of a 1.1403 acre tract as described in Deed Volume 202, Page 246 and part of a 10.9103 acre tract as described in Deed Volume 123, Page 152 and Deed Volume 215, Page 285 to David Lehman.

Commencing at a 5/8" iron pin found at the Southwest corner of the east half of the Southwest quarter;

Thence with the west line of the east half of the Southwest quarter, North 01 degrees 02 minutes 44 seconds West a distance of 195.49 feet to a 5/8" iron pin set, and being the point of **Beginning** of the tract of land to be described;

Thence with the west line of the east half of the Southwest quarter, North 01 degrees 02 minutes 44 seconds West a distance of 645.91 feet to a 5/8" iron pin found in the centerline of County Road 255 (Chapel Ridge Road), passing a 5/8" iron pin found at a distance of 625.91 feet;

Thence with the centerline of County Road 255 (Chapel Ridge Road)(60' Right of Way), South 85 degrees 19 minutes 51 seconds East a distance of 72.08 feet to a Point;

Thence with the centerline of County Road 255 (Chapel Ridge Road), South 88 degrees 48 minutes 09 seconds East a distance of 271.95 feet to a Point, passing a Point at the Northwest corner of said 1.1403 acre tract at a distance of 227.19 feet;

Thence leaving the centerline of County Road 255 (Chapel Ridge Road), South 01 degrees 02 minutes 44 seconds East a distance of 628.09 feet to a 5/8" iron pin set, passing a 5/8" iron pin set at a distance of 20.00 feet and passing a Point on the south line of said 1.1403 acre tract at a distance of 321.63 feet;

Thence South 88 degrees 57 minutes 16 seconds West a distance of 343.47 feet to the point of beginning and containing 5.009 acres (0.529 acre out of said 1.1403 acre tract)(4.480 acres out of said 10.9103 acre tract), more or less, subject to any public or private easements of record.

The above 5.009 acre survey was based upon information obtained from tax maps, deed descriptions, previous surveys, existing monumentation, and existing public roads. The reference bearing for this survey is the south line of Section 16 as South 90 degrees 00 minutes 00 seconds West. Bearings are based upon an assumed meridian and are to denote angles only.

All iron pins set and previously set by this survey are 5/8" by 30" and are capped by a 1-1/4" plastic identification cap stamped "SVE-8127".

The above described property was surveyed by S. Vince Evans, Ohio Registered Surveyor No. 8127, on February 22, 2021.

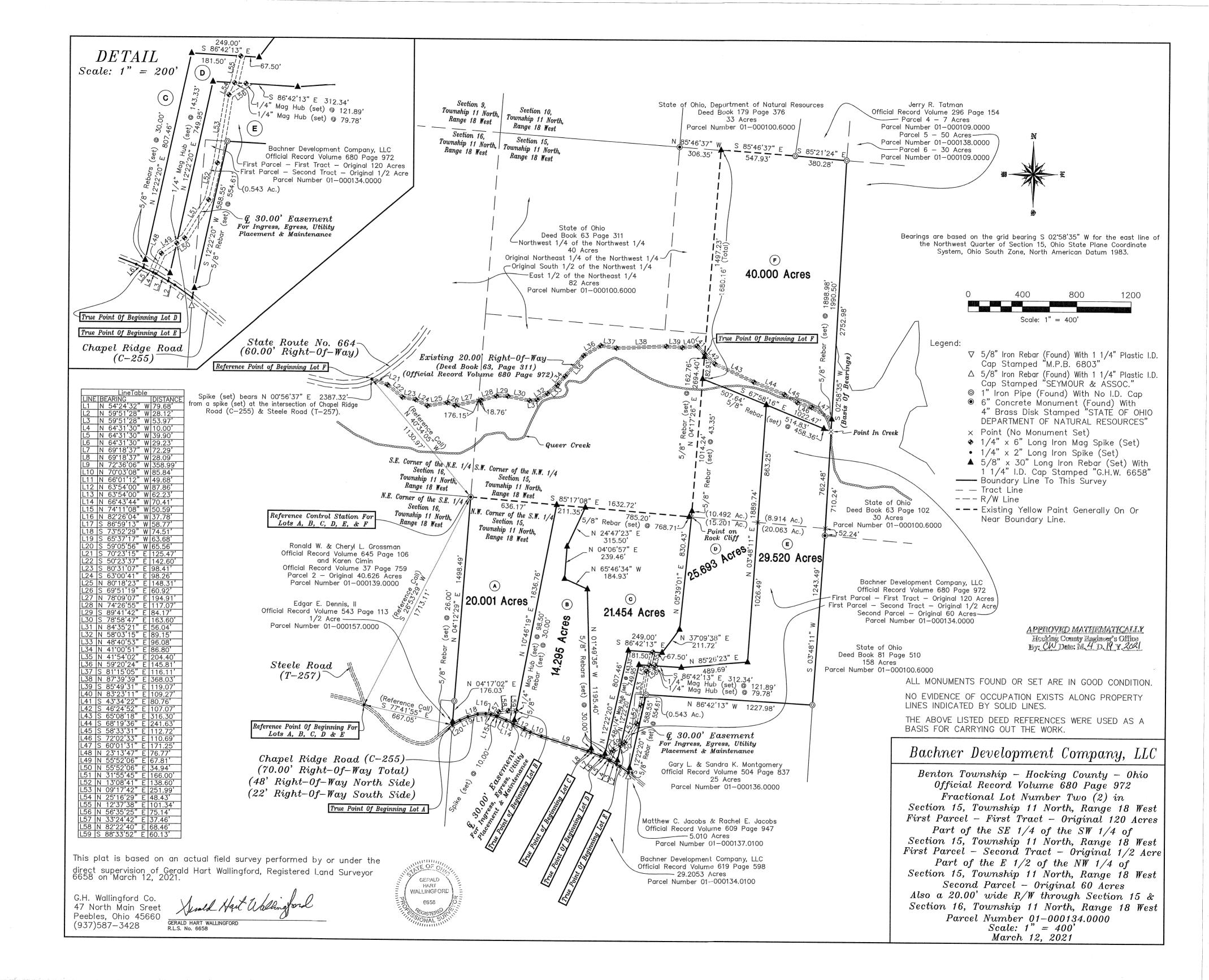
5. hsho

S. Vince Evans, P. S. 8127

Survey by: S. Vince Evans Surveying S. Vince Evans, P. S. 8127 64103 Woodgeard Road Creola, Ohio 45622 Phone (740) 380-3884 FAX (740) 596-5831

<u>APPROVED MATHEMATICALLY</u> Nocking County Engineer's Office By:<u>WB</u> Date: M.03 D.02 Y.2021





BACHNER DEVELOPMENT COMPANY, LLC (GRANTOR) LOT A - 20.001 ACRES

Situate in the Township of Benton, County of Hocking, State of Ohio, being part of Fractional Lot Number Two (2) of the Southwest Quarter of Section 15, Township 11 North, Range 18 West, and also being part of an original 120 acre tract conveyed to Bachner Development Company, LLC as recorded in O. R. Volume 680, Page 972, First Parcel, First Tract, Hocking County Official Records, part of Parcel Number 01-000134.0000, and being bounded and described as follows:

Beginning at a reference ¼ inch diameter by 2 inch long iron spike (set) at the intersection of the centerlines of Chapel Ridge Road (C-255) and Steele Road (T-257), said spike bears S.26Deg.53'29"W. 1713.11 feet from a 6 inch diameter concrete monument with 4 inch brass disk (found) stamped "STATE OF OHIO DEPARTMENT OF NATURAL RESOURCES" said monument being the southeast corner of the Northeast Quarter of Section 16, Township 11 North, Range 18 West, the southwest corner of the Southwest Quarter of Section 15, Township 11 North, Range 18 West, and the northwest corner of the Southeast Quarter of Section 16, Township 11 North, Range 18 West, and the northeast corner of the Southeast Quarter of Section 16, Township 11 North, Range 18 West, and the northeast corner of the Southeast Quarter of Section 16, Township 11 North, Range 18 West, and the northeast corner of the Southeast Quarter of Section 16, Township 11 North, Range 18 West, and the northeast corner of the Southeast Quarter of Section 16, Township 11 North, Range 18 West, and the northeast corner of the Southeast Quarter of Section 16, Township 11 North, Range 18 West, and the northeast corner of the Southeast Quarter of Section 16, Township 11 North, Range 18 West;

thence leaving the centerline of said Chapel Ridge Road and the centerline of said Steele Road and with a reference call, S.77Deg.41'55"E. 667.05 feet to a ¼ inch diameter by 2 inch long iron spike (set) in the centerline of said Chapel Ridge Road, said spike being the southeast corner of a ½ acre tract conveyed to Edgar E. Dennis, II (O. R. Volume 543, Page 113, H.C.O.R., Parcel Number 01-000157.0000), said spike also being in the common line between said Section 15, Township 11 North, Range 18 West and Section 16, Township 11 North, Range 18 West, said spike also being the True Point of Beginning of the tract hereby conveyed;

thence leaving the centerline of said Chapel Ridge Road and with said ½ acre tract conveyed to said Edgar E. Dennis, II and also being with the common line between said Section 15, Township 11 North, Range 18 West and said Section 16, Township 11 North, Range 18 West, N.04Deg.17'02"E., passing a 5/8 inch diameter by 30 inch long iron rebar (set) at 26.00 feet, a total distance of 176.03 feet to a 1 inch diameter iron pipe (found with no identification cap), said iron pipe being a corner of an original 40.626 acre tract conveyed to Ronald W. and Cheryl L. Grossman (O. R. Volume 645, Page 106, Parcel 2, H.C.O.R., Parcel Number 01-000139.0000) and Karen L. Cimin (O. R. Volume 37, Page 759, Parcel 2, H.C.O.R., Parcel Number 01-000139.0000);

thence continuing with the common line between said Section 15, Township 11 North, Range 18 West and said Section 16, Township 11 North, Range 18 West and also being with said original 40.626

acre tract conveyed to said Ronald W. and Cheryl L. Grossman and Karen L. Cimin, N.04Deg.12'29"E. 1498.49 feet to a 6 inch diameter concrete monument with 4 inch brass disk (found) stamped "STATE OF OHIO DEPARTMENT OF NATURAL RESOUCES", said concrete monument being the southeast corner of an 82 acre tract conveyed to and the southwest corner of the original south half of the Northwest Quarter conveyed to the State of Ohio (Deed Book 63, Page 311, Hocking County Deed Records, Parcel Number 01-000100.6000);

thence leaving the common line between said Section 15, Township 11 North, Range 18 West and said Section 16, Township 11 North, Range 18 West and with said original south half of the Northwest Quarter conveyed to said State of Ohio, S.85Deg.17'08"E. 636.17 feet to a 5/8 inch diameter by 30 inch long iron rebar (set);

thence with a new division line through the original 120 acre tract of which this is a part, S.10Deg.46'19"W., passing a ¼ inch diameter by 6 inch long iron mag spike (set) at 1538.26 feet and also passing a 5/8 inch diameter by 30 inch long iron rebar (set) at 1606.76 feet, a total distance of 1636.76 feet to ¼ inch diameter by 2 inch long iron spike (set) in the centerline of said Chapel Ridge Road;

thence with the centerline of said Chapel Ridge Road for the next eight (8) calls, N.63Deg.54'00"W. 62.23 feet to a ¼ inch diameter by 2 inch long iron spike (set);

thence N.66Deg.43'44"W. 70.41 feet to a ¼ inch diameter by 2 inch long iron spike (set);

thence N.74Deg.11'08"W., passing a ¼ inch diameter by 2 inch long iron spike (set) at 10.00 feet, a total distance of 50.59 feet to a ¼ inch diameter by 2 inch long iron spike (set);

thence N.82Deg.26'04"W. 37.78 feet to a ¼ inch diameter by 2 inch long iron spike (set);

thence S.86Deg.59'13"W. 58.77 feet to a ¼ inch diameter by 2 inch long iron spike (set);

thence S.73Deg.52'29"W. 74.51 feet to a ¼ inch diameter by 2 inch long iron spike (set);

thence S.65Deg.37'17"W. 63.68 feet to a ¼ inch diameter by 2 inch long iron spike (set);

thence S.59Deg.05'56"W. 65.56 feet to the True Point of Beginning containing 20.001 acres and being part of Parcel Number 01-000134.0000, and being subject to all legal rights-of-way and easements of record including the existing 48.00 foot wide right-of-way on the north side of said Chapel Ridge Road.

Grantor, their heirs and assigns, hereby retain a 30.00 foot wide easement for ingress, egress, and utility placement and maintenance through the above described 20.001 acre tract, the centerline of said 30.00 foot wide easement being bounded and described as follows:

Beginning at a reference ¼ inch diameter by 2 inch long iron spike (set) in the centerline of Chapel Ridge Road, said reference spike being the southeast corner of the above described 20.001 acre tract;

thence with the centerline of said Chapel Ridge Road for the next three (3) reference calls, N.63Deg.54'00"W. 62.23 feet to a ¼ inch diameter by 2 inch long iron spike (set);

thence N.66Deg.43'44"W. 70.41 feet to a ¼ inch diameter by 2 inch long iron spike (set);

thence N.74Deg.11'08"W. 10.00 feet to a ¼ inch diameter by 2 inch long iron spike (set), said spike being the point of beginning of the centerline of said 30.00 foot wide easement hereby retained by grantor;

thence leaving the centerline of said Chapel Ridge Road and with the centerline of said 30.00 foot wide easement hereby retained by grantor and being division lines through the above described 20.001 acre tract for the next three (3) calls, N.33Deg.24'42"E. 37.46 feet to a ¼ inch diameter by 6 inch long iron mag spike (set);

thence N.82Deg.22'40"E. 68.46 feet to a ¼ inch diameter by 6 inch long iron mag spike (set);

thence S.88Deg.33'52"E. 60.13 feet to a ¼ inch diameter by 6 inch long iron mag spike (set) in the east line of the above described 20.001 acre tract, and being subject to all legal rights-of-way and easements of record including the existing 48.00 foot wide right-of-way on the north side of said Chapel Ridge Road.

All 5/8 inch diameter by 30 inch long iron rebars (set) with 1 ¼ inch diameter plastic identification cap stamped "G.H.W. 6658".

Bearings are based on the grid bearing S.02Deg.58'35"W., for the east line of the Northwest Quarter of Section 15, Ohio State Plane Coordinate System, Ohio South Zone, North American Datum 1983. The above legal description is based on an actual field survey performed by or under the direct supervision of Gerald Hart Wallingford, Registered Land Surveyor Number 6658 on March 12, 2021.

APPROVED MATHEMATICALLY Hocking County Engineer's Office By: C/V Date: M. 4 D. 19 y. 2021

Gerald Hart Wallingford

Registered Land Surveyor Number 6658



BACHNER DEVELOPMENT COMPANY, LLC (GRANTOR) LOT B – 14.295 ACRES

Situate in the Township of Benton, County of Hocking, State of Ohio, being part of Fractional Lot Number Two (2) of the Southwest Quarter of Section 15, Township 11 North, Range 18 West, and also being part of an original 120 acre tract conveyed to Bachner Development Company, LLC as recorded in O. R. Volume 680, Page 972, First Parcel, First Tract, Hocking County Official Records, part of Parcel Number 01-000134.0000, and being bounded and described as follows:

Beginning at a reference ¼ inch diameter by 2 inch long iron spike (set) at the intersection of the centerlines of Chapel Ridge Road (C-255) and Steele Road (T-257), said spike bears S.26Deg.53'29"W. 1713.11 feet from a 6 inch diameter concrete monument with 4 inch brass disk (found) stamped "STATE OF OHIO DEPARTMENT OF NATURAL RESOURCES" said monument being the southeast corner of the Northeast Quarter of Section 16, Township 11 North, Range 18 West, the southwest corner of the Southwest Quarter of Section 15, Township 11 North, Range 18 West, the northwest corner of the Southwest Quarter of Section 15, Township 11 North, Range 18 West, the northwest corner of the Southeast Quarter of Section 16, Township 11 North, Range 18 West, the northeast corner of the Southeast Quarter of Section 16, Township 11 North, Range 18 West, the northeast corner of the Southeast Quarter of Section 16, Township 11 North, Range 18 West, the northeast corner of the Southeast Quarter of Section 16, Township 11 North, Range 18 West, the northeast corner of the Southeast Quarter of Section 16, Township 11 North, Range 18 West, the northeast corner of the Southeast Quarter of Section 16, Township 11 North, Range 18 West, the northeast corner of the Southeast Quarter of Section 16, Township 11 North, Range 18 West, the northeast corner of the Southeast Quarter of Section 16, Township 11 North, Range 18 West, the northeast corner of the Southeast Quarter of Section 16, Township 11 North, Range 18 West;

thence leaving the centerline of said Chapel Ridge Road and the centerline of said Steele Road and with a reference call, S.77Deg.41'55"E. 667.05 feet to a ¼ inch diameter by 2 inch long iron spike (set) in the centerline of said Chapel Ridge Road, said spike being the southeast corner of a ½ acre tract conveyed to Edgar E. Dennis, II (O. R. Volume 543, Page 113, H.C.O.R., Parcel Number 01-000157.0000), said spike also being in the common line between said Section 15, Township 11 North, Range 18 West and Section 16, Township 11 North, Range 18 West, said spike also being on the west line of the original 120 acre tract of which this is a part;

thence with the centerline of said Chapel Ridge Road for the next six (6) reference calls, N.59Deg.05'56"E. 65.56 feet to a ¼ inch diameter by 2 inch long iron spike (set);

thence N.65Deg.37'17"E. 63.68 feet to a ¼ inch diameter by 2 inch long iron spike (set);

thence N.73Deg.52'29"E. 74.51 feet to a ¼ inch diameter by 2 inch long iron spike (set);

thence N.86Deg.59'13"E. 58.77 feet to a ¼ inch diameter by 2 inch long iron spike (set);

thence S.82Deg.26'04"E. 37.78 feet to a ¼ inch diameter by 2 inch long iron spike (set);

thence S.74Deg.11'08"E. 40.59 feet to a ¼ inch diameter by 2 inch long iron spike (set), said spike being the point of beginning of the centerline of a 30.00 foot wide easement for ingress, egress, utility placement and maintenance also hereby conveyed;

thence leaving the centerline of said Chapel Ridge Road and with the centerline of said 30.00 foot wide easement also hereby conveyed and being division lines through the original 120 acre tract of which this is a part for the next three (3) calls, N.33Deg.24'42"E. 37.46 feet to a ¼ inch diameter by 6 inch long iron mag spike (set);

thence N.82Deg.22'40"E. 68.46 feet to a ¼ inch diameter by 6 inch long iron mag spike (set);

thence S.88Deg.33'52"E. 60.13 feet to a ¼ inch diameter by 6 inch long iron mag spike (set), said spike being the True Point of Beginning of the tract hereby conveyed;

thence leaving the centerline of said 30.00 foot wide easement also hereby conveyed and with a new division line through the original 120 acre tract of which this is a part, N.10Deg.46'19"E. 1538.26 feet to a 5/8 inch diameter by 30 inch long iron rebar (set) in the south line of the original south half of the Northwest Quarter conveyed to the State of Ohio (Deed Book 63, Page 311, Hocking County Deed Records, Parcel Number 01-000100.6000);

thence with said original south half of the Northwest Quarter conveyed to said State of Ohio, S.85Deg.17'08"E. 211.35 feet to a 5/8 inch diameter by 30 inch long iron rebar (set);

thence with four (4) additional new division lines through the original 120 acre tract of which this is a part, S.24Deg.47'23"W. 315.50 feet to a 5/8 inch diameter by 30 inch long iron rebar (set);

thence S.04Deg.06'57"W. 239.46 feet to a 5/8 inch diameter by 30 inch long iron rebar (set);

thence S.65Deg.46'34"E. 184.93 feet to a 5/8 inch diameter by 30 inch long iron rebar (set);

thence S.01Deg.49'36"E., passing a 5/8 inch diameter by 30 inch long iron rebar (set) at 1165.40 feet, a total distance of 1195.40 feet to a ¼ inch diameter by 2 inch long iron spike (set) in the centerline of said Chapel Ridge Road;

thence with the centerline of said Chapel Ridge Road for the next five (5) calls, N.69Deg.18'37"W. 28.09 feet to a ¼ inch diameter by 2 inch long iron spike (set);

thence N.72Deg.36'06"W. 358.99 feet to a ¼ inch diameter by 2 inch long iron spike (set);

thence N.70Deg.03'08"W. 85.84 feet to a ¼ inch diameter by 2 inch long iron spike (set);

thence N.66Deg.01'12"W. 49.68 feet to a ¼ inch diameter by 2 inch long iron spike (set);

thence N.63Deg.54'00"W. 87.86 feet to a ¼ inch diameter by 2 inch long iron spike (set);

thence leaving the centerline of said Chapel Ridge Road and with another new division line through the original 120 acre tract of which this is a part, N.10Deg.46'19"E., passing a 5/8 inch diameter by 30 inch long iron rebar (set) at 30.00 feet, a total distance of 98.50 feet to the True Point of Beginning containing 14.295 acres and being part of Parcel Number 01-000134.0000, and being subject to all legal rights-of-way and easements of record including the existing 48.00 foot wide right-of-way on the north side of said Chapel Ridge Road.

Also hereby conveyed is the above described 30.00 foot wide easement for ingress, egress, utility placement and maintenance from said Chapel Ridge Road to the above described 14.295 acre tract, said 30 foot wide easement being subject to all legal rights-of-way and easements of record including the existing 48.00 foot wide right-of-way on the north side of said Chapel Ridge Road.


All 5/8 inch diameter by 30 inch long iron rebars (set) with 1 ¼ inch diameter plastic identification cap stamped "G.H.W. 6658."

Bearings are based on the grid bearing S.02Deg.58'35"W., for the east line of the Northwest Quarter of Section 15, Ohio State Plane Coordinate System, Ohio South Zone, North American Datum 1983. The above legal description is based on an actual field survey performed by or under the direct supervision of Gerald Hart Wallingford, Registered Land Surveyor Number 6658 on March 12, 2021.

APPROVED MATHEMATICALLY Hocking County Engineer's Office By: CW Date: M. 4 D. 19 Y. 2021

Gerald Hart Wallingford

Registered Land Surveyor Number 6658



BACHNER DEVELOPMENT COMPANY, LLC (GRANTOR) LOT C- 21.454 ACRES

Situate in the Township of Benton, County of Hocking, State of Ohio, being part of Fractional Lot Number Two (2) of the Southwest Quarter of Section 15, Township 11 North, Range 18 West, and also being part of an original 120 acre tract conveyed to Bachner Development Company, LLC as recorded in O. R. Volume 680, Page 972, First Parcel, First Tract, Hocking County Official Records, part of Parcel Number 01-000134.0000, and being bounded and described as follows:

Beginning at a reference ¼ inch diameter by 2 inch long iron spike (set) at the intersection of the centerlines of Chapel Ridge Road (C-255) and Steele Road (T-257) said spike bears S.26Deg.53'29"W. 1713.11 feet from a 6 inch diameter concrete monument with 4 inch brass disk (found) stamped "STATE OF OHIO DEPARTMENT OF NATURAL RESOURCES" said monument being the southeast corner of the Northeast Quarter of Section 16, Township 11 North, Range 18 West, the southwest corner of the Southwest Quarter of Section 15, Township 11 North, Range 18 West, and the northeast corner of the Southwest Quarter of Section 16, Township 11 North, Range 18 West, and the northeast corner of the Southeast Quarter of Section 16, Township 11 North, Range 18 West, and the northeast corner of the Southeast Quarter of Section 16, Township 11 North, Range 18 West, and the northeast corner of the Southeast Quarter of Section 16, Township 11 North, Range 18 West, and the northeast corner of the Southeast Quarter of Section 16, Township 11 North, Range 18 West, and the northeast corner of the Southeast Quarter of Section 16, Township 11 North, Range 18 West, and the northeast corner of the Southeast Quarter of Section 16, Township 11 North, Range 18 West;

thence leaving the centerline of said Chapel Ridge Road and the centerline of said Steele Road and with a reference call, S.77Deg.41'55"E. 667.05 feet to a ¼ inch diameter by 2 inch long iron spike (set) in the centerline of said Chapel Ridge Road, said spike being the southeast corner of a ½ acre tract conveyed to Edgar E. Dennis, II (O. R. Volume 543, Page 113, H.C.O.R., Parcel Number 01-000157.0000), said spike also being in the common line between said Section 15, Township 11 North, Range 18 West and Section 16, Township 11 North, Range 18 West, said spike also being on the west line of the original 120 acre tract of which this is a part;

thence with the centerline of said Chapel Ridge Road for the next twelve (12) reference calls, N.59Deg.05'56"E. 65.56 feet to a ¼ inch diameter by 2 inch long iron spike (set);

thence N.65Deg.37'17"E. 63.68 feet to a ¼ inch diameter by 2 inch long iron spike (set);

thence N.73Deg.52'29"E. 74.51 feet to a ¼ inch diameter by 2 inch long iron spike (set);

thence N.86Deg.59'13"E. 58.77 feet to a ¼ inch diameter by 2 inch long iron spike (set);

thence S.82Deg.26'04"E. 37.78 feet to a ¼ inch diameter by 2 inch long iron spike (set);

thence S.74Deg.11'08"E., passing a ¼ inch diameter by 2 inch long iron spike (set) at 40.59 feet, a total distance of 50.59 to a ¼ inch diameter by 2 inch long iron spike (set);

thence S.66Deg.43'44"E. 70.41 feet to a ¼ inch diameter by 2 inch long iron spike (set);

thence S.63Deg.54'00"E., passing a ¼ inch diameter by 2 inch long iron spike (set) at 62.23 feet, a total distance of 150.09 feet to a ¼ inch diameter by 2 inch long iron spike (set);

thence S.66Deg.01'12"E. 49.68 feet to a ¼ inch diameter by 2 inch long iron spike (set);

thence S.70Deg.03'08"E. 85.84 feet to a ¼ inch diameter by 2 inch long iron spike (set);

thence S.72Deg.36'06"E. 358.99 feet to a ¼ inch diameter by 2 inch long iron spike (set);

thence S.69Deg.18'37"E. 28.09 feet to a ¼ inch diameter by 2 inch long iron spike (set), said spike being the True Point of Beginning of the tract hereby conveyed;

thence leaving the centerline of said Chapel Ridge Road and with four new division lines through the original 120 acre tract of which this is a part, N.01Deg.49'36"W., passing a 5/8 inch diameter by 30 inch long iron rebar (set) at 30.00 feet, a total distance of 1195.40 feet to a 5/8 inch diameter by 30 inch long iron rebar (set);

thence N.65Deg.46'34"W. 184.93 feet to a 5/8 inch diameter by 30 inch long iron rebar (set);

thence N.04Deg.06'57"E. 239.46 feet to a 5/8 inch diameter by 30 inch long iron rebar (set);

thence N.24Deg.47'23"E. 315.50 feet to a 5/8 inch diameter by 30 inch long iron rebar (set) in the south line of the original south half of the Northwest Quarter conveyed to the State of Ohio (Deed Book 63, Page 311, Hocking County Deed Record, Parcel Number 01-000100.6000);

thence with the south line of said original south half of the Northwest Quarter conveyed to said State of Ohio, S.85Deg.17'08"E., passing a 5/8 inch diameter by 30 inch long iron rebar (set) at 768.71 feet, a total distance of 785.20 feet to a point on a rock cliff;

thence with four (4) additional new division lines through the original 120 acre tract of which this is a part, S.05Deg.39'01"W. 830.43 feet to a 5/8 inch diameter by 30 inch long iron rebar (set);

thence S.37Deg.09'38"W. 211.72 feet to a 5/8 inch diameter by 30 inch long iron rebar (set);

thence N.86Deg.42'13"W., passing a ¼ inch diameter by 6 inch long iron mag spike (set) at 67.50 feet, a total distance of 249.00 feet to a 5/8 inch diameter by 30 inch long iron rebar (set);

thence S.12Deg.22'20"W., passing a 5/8 inch diameter by 30 inch long iron rebar (set) at 777.46 feet, a total distance of 807.46 feet to a ¼ inch diameter by 2 inch long iron spike (set) in the centerline of said Chapel Ridge Road;

thence with the centerline of said Chapel Ridge Road for the next two (2) calls, N.64Deg.31'30"W. 29.23 feet to a ¼ inch diameter by 2 inch long iron spike (set);

thence N.69Deg.18'37"W. 72.29 feet to the True Point of Beginning containing 21.454 acres and being part of Parcel Number 01-000134.0000, and being subject to all legal rights-of-way and easements of record including the existing 48.00 foot wide right-of-way on the north side of said Chapel Ridge Road.

Also hereby conveyed is a 30.00 foot wide easement for ingress, egress, utility placement, and maintenance from said Chapel Ridge Road to the above described 21.454 acre tract, the centerline of said 30.00 foot wide easement being bounded and described as follows:

Beginning at a reference ¼ inch diameter by 2 inch long iron spike (set) in the centerline of said Chapel Ridge Road, said reference spike being the southeast corner of the above described 21.454 acre tract;

thence with the centerline of said Chapel Ridge Road and being a reference call, S.64Deg.31'30"E. 39.90 feet to a ¼ inch diameter by 2 inch long iron spike (set), said spike being the point of beginning of the centerline of said 30.00 foot wide easement also hereby conveyed;

thence leaving the centerline of said Chapel Ridge Road and with the centerline of said 30.00 food wide easement also hereby conveyed for the next seven (7) calls, N.23Deg.13'47"E. 76.77 feet to a ¼ inch diameter by 6 inch long iron mag spike (set);

thence N.55Deg.52'06"E., passing a ¼ inch diameter by 6 inch long iron mag spike (set) at 67.81 feet, a total distance of 102.75 feet to a ¼ inch diameter by 6 inch long iron mag spike (set);

thence N.31Deg.55'45"E. 166.00 feet to a ¼ inch diameter by 6 inch long iron mag spike (set);

thence N.13Deg.08'41"E. 138.60 fee to a ¼ inch diameter by 6 inch long iron mag spike (set);

thence N.09Deg.17'42"E. 251.99 feet to a ¼ inch diameter by 6 inch long iron mag spike (set);

thence N.25Deg.16'29"E. 48.43 feet to a ¼ inch diameter by 6 inch long iron mag spike (set);

thence N.12Deg.37'38"E. 101.34 feet to a ¼ inch diameter by 6 inch long iron mag spike (set) in the line of the above described 21.454 acre tract, and being subject to all legal rights-of-way and easements of record including the existing 48.00 foot wide right-of-way on the north side of said Chapel Ridge Road.

Grantor, their heirs and assigns, hereby retain the right to use the above described 30.00 foot wide easement for ingress, egress, utility placement, and maintenance to the remainder of grantors property.

All 5/8 inch diameter by 30 inch long iron rebars (set) with 1 ¼ inch diameter plastic identification cap stamped "G.H.W. 6658."

3

Bearings are based on the grid bearing S.02Deg.58'35"W., for the east line of the Northwest Quarter of Section 15, Ohio State Plane Coordinate System, Ohio South Zone, North American Datum 1983. The above legal description is based on an actual field survey performed by or under the direct supervision of Gerald Hart Wallingford, Registered Land Surveyor Number 6658 on March 12, 2021.

APPROVED MATHEMATICALLY Hocking County Engineer's Office By: CN_Date: M. 4_D. 19. y. 2021

Gerald Hart Wallingford V Registered Land Surveyor Number 6658



BACHNER DEVELOPMENT COMPANY, LLC (GRANTOR) LOT D – 25.693 ACRES

Situate in the Township of Benton, County of Hocking, State of Ohio, being part of Fractional Lot Number Two (2) of the Southwest Quarter and also part of the east half of the Northwest Quarter of Section 15, Township 11 North, Range 18 West, and also being part of an original 120 acre tract (First Parcel, First Tract) and part of an original 60 acre tract (Second Parcel) conveyed to Bachner Development Company, LLC as recorded in O. R. Volume 680, Page 972, Hocking County Official Records, part of Parcel Number 01-000134.0000, and being bounded and described as follows:

Beginning at a reference ¼ inch diameter by 2 inch long iron spike (set) at the intersection of the centerlines of Chapel Ridge Road (C-255) and Steele Road (T-257) said spike bears S.26Deg.53'29"W. 1713.11 feet from a 6 inch diameter concrete monument with 4 inch brass disk (found) stamped "STATE OF OHIO DEPARTMENT OF NATURAL RESOURCES" said monument being the southeast corner of the Northeast Quarter of Section 16, Township 11 North, Range 18 West, the southwest corner of the Southwest Quarter of Section 15, Township 11 North, Range 18 West, and the northwest corner of the Southwest Quarter of Section 16, Township 11 North, Range 18 West, and the northeast corner of the Southeast Quarter of Section 16, Township 11 North, Range 18 West, and the northeast corner of the Southeast Quarter of Section 16, Township 11 North, Range 18 West, and the northeast corner of the Southeast Quarter of Section 16, Township 11 North, Range 18 West, and the northeast corner of the Southeast Quarter of Section 16, Township 11 North, Range 18 West, and the northeast corner of the Southeast Quarter of Section 16, Township 11 North, Range 18 West, and the northeast corner of the Southeast Quarter of Section 16, Township 11 North, Range 18 West;

thence leaving the centerline of said Chapel Ridge Road and the centerline of said Steele Road and with a reference call, S.77Deg.41'55"E. 667.05 feet to a ¼ inch diameter by 2 inch long iron spike (set) in the centerline of said Chapel Ridge Road, said spike being the southeast corner of a ½ acre tract conveyed to Edgar E. Dennis, II (O. R. Volume 543, Page 113, H.C.O.R., Parcel Number 01-000157.0000), said spike also being in the common line between said Section 15, Township 11 North, Range 18 West and Section 16, Township 11 North, Range 18 West, said spike also being on the west line of the original 120 acre tract of which this is a part;

thence with the centerline of said Chapel Ridge Road for the next thirteen (13) reference calls, N.59Deg.05'56"E. 65.56 feet to a ¼ inch diameter by 2 inch long iron spike (set);

thence N.65Deg.37'17"E. 63.68 feet to a ¼ inch diameter by 2 inch long iron spike (set);

thence N.73Deg.52'29"E. 74.51 feet to a ¼ inch diameter by 2 inch long iron spike (set);

thence N.86Deg.59'13"E. 58.77 feet to a ¼ inch diameter by 2 inch long iron spike (set);

thence S.82Deg.26'04"E. 37.78 feet to a ¼ inch diameter by 2 inch long iron spike (set);

thence S.74Deg.11'08"E., passing a ¼ inch diameter by 2 inch long iron spike (set) at 40.59 feet, a total distance of 50.59 to a ¼ inch diameter by 2 inch long iron spike (set);

thence S.66Deg.43'44"E. 70.41 feet to a ¼ inch diameter by 2 inch long iron spike (set);

thence S.63Deg.54'00"E., passing a ¼ inch diameter by 2 inch long iron spike (set) at 62.23 feet, a total distance of 150.09 feet to a ¼ inch diameter by 2 inch long iron spike (set);

thence S.66Deg.01'12"E. 49.68 feet to a ¼ inch diameter by 2 inch long iron spike (set);

thence S.70Deg.03'08"E. 85.84 feet to a ¼ inch diameter by 2 inch long iron spike (set);

thence S.72Deg.36'06"E. 358.99 feet to a ¼ inch diameter by 2 inch long iron spike (set);

thence S.69Deg.18'37"E., passing a ¼ inch diameter by 2 inch long iron spike (set) at 28.09 feet, a total distance of 100.38 feet to a ¼ inch diameter by 2 inch long iron spike (set);

thence S.64Deg.31'30"E. 29.23 feet to a ¼ inch diameter by 2 inch long iron spike (set), said spike being the True Point of Beginning of the tract hereby conveyed;

thence leaving the centerline of said Chapel Ridge Road and with four (4) new division lines through the original 120 acre tract of which this is a part, N.12Deg.22'20"E., passing a 5/8 inch diameter by 30 inch long iron rebar (set) at 30.00 feet, a total distance of 807.46 feet to a 5/8 inch diameter by 30 inch long iron rebar (set);

thence S.86Deg.42'13"E., passing a ¼ inch diameter by 6 inch long iron mag spike (set) at 181.50, a total distance of 249.00 feet to a 5/8 inch diameter by 30 inch long iron rebar (set);

thence N.37Deg.09'38"E. 211.72 feet to a 5/8 inch diameter by 30 inch long iron rebar (set);

thence N.05Deg.39'01"E. 830.43 feet to a point on a rock cliff from which a reference 5/8 inch diameter by 30 inch long iron rebar (set) bears N.85Deg.17'08"W. 16.49 feet, said point being the southeast corner of the remainder of an original south half of the Northwest Quarter conveyed to the State of Ohio (Deed Book 63, Page 311, Hocking County Deed Record, Parcel Number 01-000100.6000);

thence with the east line of said remainder of the original south half of the Northwest Quarter conveyed to said State of Ohio, N.04Deg.17'26"E., passing a 5/8 inch diameter by 30 inch long iron rebar (set) at 43.35 feet, a total distance of 1014.24 feet to a 5/8 inch diameter by 30 inch long iron rebar (set);

thence with a new division line through the original 60 acre tract of which this is a part, S.67Deg.58'16"E. 507.64 feet to a 5/8 inch diameter by 30 inch long iron rebar (set);

thence with another new division line through the original 60 acre tract of which this is a part and also being a new division line through the original 120 acre tract of which this is a part, S.03Deg.48'11"W., passing the common line between the Northwest Quarter of said Section 15, Township 11 North, Range 18 West and the Southwest Quarter of said Section 15, Township 11 North, Range 18 West at 863.25 feet, a total distance of 1889.74 feet to a 5/8 inch diameter by 30 inch long iron rebar (set);

thence with three (3) additional new division lines through the original 120 acre tract of which this is a part, S.85Deg.26'23"W. 489.69 feet to a 5/8 inch diameter by 30 inch long iron rebar (set);

thence N.86Deg.42'13"W., passing ¼ inch diameter by 6 inch long iron mag spikes (set) at 190.45 feet and 232.56 feet, a total distance of 312.34 feet to a 5/8 inch diameter by 30 inch long iron rebar (set);

thence S.12Deg.22'20"W., passing a ¼ inch diameter by 6 inch long iron mag spike (set) at 606.62 feet and also passing a 5/8 inch diameter by 30 inch long iron rebar (set) at 719.95 feet, a total distance of 749.95 feet to a ¼ inch diameter by 2 inch long iron spike (set) in the centerline of said Chapel Ridge Road;

thence with the centerline of said Chapel Ridge Road for the next two (2) calls, N.59Deg.51'28"W. 53.97 feet to a ¼ inch diameter by 2 inch long iron spike (set);

thence N.64Deg.31'30"W., passing a ¼ inch diameter by 2 inch long iron spike (set) at 10.00 feet, a total distance of 49.90 feet to the True Point of Beginning containing 15.201 acres from, and being part of, said original 120 acre tract and 10.492 acres from, and being part of said original 60 acre tract, thereby conveying a total of 25.693 acres and being part of Parcel Number 01-000134.0000, and being subject to all legal rights-of-way and easements of record including the existing 48.00 foot wide right-of-way on the north side of said Chapel Ridge Road.

Grantor, their heirs and assigns, hereby retain two (2) 30.00 foot wide easements for ingress, egress, utility placement, and maintenance through the above described 25.693 acre tract, the centerline of the first 30.00 foot wide easement being bounded and described as follows:

Beginning at a reference ¼ inch diameter by 2 inch long iron spike (set) in the centerline of said Chapel Ridge Road, said reference spike being the southwest corner of the above described 25.693 acre tract;

thence with the centerline of said Chapel Ridge Road and being a reference call, S.64Deg.31'30"E. 39.90 feet to a ¼ inch diameter by 2 inch long iron spike (set), said spike being the point of beginning of the centerline of the first 30.00 foot wide easement hereby retained by said grantor;

thence leaving the centerline of said Chapel Ridge Road and with the centerline of the first 30.00 foot wide easement hereby retained by said grantor and being division lines through the above described 25.693 acre tract for the next two (2) calls, N.23Deg.13'47"E. 76.77 feet to a ¼ inch diameter by 6 inch long iron mag spike (set);

thence N.55Deg.52'06"E. 67.81 feet to a ¼ inch diameter by 6 inch long iron mag spike (set) in the east line of the above described 25.693 acre tract, and being subject to all legal rights-of-way and easements of record including the existing 48.00 foot wide right-of-way on the north side of said Chapel Ridge Road.

Grantor, their heirs and assigns, hereby retain a second 30.00 foot wide easement for ingress, egress, utility placement, and maintenance through the above described 25.693 acre tract, the centerline of the second 30.00 foot wide easement being bounded and described as follows:

Beginning at a reference ¼ inch diameter by 2 inch long iron spike (set) in the centerline of said Chapel Ridge Road, said reference spike being the southeast corner of the above described 25.693 acre tract;

thence leaving the centerline of said Chapel Ridge Road and with the east line of the above described 25.693 acre tract for the next two (2) reference calls, N.12Deg.22'20"E., passing a 5/8 inch diameter by 30 inch long iron rebar (set) at 30.00 feet and also passing a ¼ inch diameter by 6 inch long iron mag spike (set) at 143.33 feet, a total distance of 749.95 feet to a 5/8 inch diameter by 30 inch long iron rebar (set);

thence S.86Deg.42'13"E. 79.78 feet to a ¼ inch diameter by 6 inch long iron mag spike (set), said mag spike being the point of beginning of the centerline of the second 30.00 foot wide easement retained by grantor;

thence with the centerline of the second 30.00 foot wide easement retained by grantor and being a division line through the above described 25.693 acre tract, N.12Deg.37'38"E. 101.34 feet to a ¼ inch diameter by 6 inch long iron mag spike (set) in the line of the above described 25.693 acre tract, and being subject to all legal rights-of-way and easements of record including the existing 48.00 foot wide right-of-way on the north side of said Chapel Ridge Road.

Also hereby conveyed is a 30.00 foot wide easement for ingress, egress, utility placement, and maintenance from said Chapel Ridge Road to the above described 25.693 acre tract the centerline of said 30.00 foot wide easement being bounded and described as follows:

Beginning at a reference ¼ inch diameter by 2 inch long iron spike (set) in the centerline of said Chapel Ridge Road, said spike being the southeast corner of the above described 25.693 acre tract:

thence leaving the centerline of said Chapel Ridge Road and with the east line of the above described 25.693 acre tract and being a reference call, N.12Deg.22'20"E., passing a 5/8 inch diameter by 30 inch long iron rebar (set) at 30.00 feet, a total distance of 143.33 feet to a ¼ inch diameter by 6 inch long iron mag spike (set), said mag spike being the point of beginning of the centerline of said 30.00 foot wide easement also hereby conveyed;

thence with the centerline of said 30.00 foot wide easement also hereby conveyed and being division lines through the original 120 acre tract of which this is a part and also being division lines through a ½ acre tract conveyed to Bachner Development Company, LLC (O. R. Volume 680, Page 972,

First Parcel, Second Tract, H.C.O.R., Parcel Number 01-000134.0000) for the next five (5) calls, N.55Deg.52'06"E. 34.94 feet to a ¼ inch diameter by 6 inch long iron mag spike (set);

thence N.31Deg.55'45"E. 166.00 feet to a ¼ inch diameter by 6 inch long iron mag spike (set);

thence N.13Deg.08'41"E. 138.60 feet to a ¼ inch diameter by 6 inch long iron mag spike (set);

thence N.09Deg.17'42"E. 251.99 feet to a ¼ inch diameter by 6 inch long iron mag spike (set);

thence N.56Deg.35'25"E. 75.14 feet to a ¼ inch diameter by 6 inch long iron mag spike (set) in the line of the above described 25.693 acre tract, and being subject to all legal rights-of-way and easements of record including the existing 48.00 foot wide right-of-way on the north side of said Chapel Ridge Road.

Grantor, their heirs and assigns, hereby retain the right to use the three (3) above described 30.00 foot wide easements for ingress, egress, utility placement, and maintenance to the remainder of grantors property.

All 5/8 inch diameter by 30 inch long iron rebars (set) with 1 ¼ inch diameter plastic identification cap stamped "G.H.W 6658."

Bearings are based on the grid bearing S.02Deg.58'35"W., for the east line of the Northwest Quarter of Section 15 Ohio State Plane Coordinate System, Ohio South Zone, North American Datum 1983. The above legal description is based on an actual field survey performed by or under the direct supervision of Gerald Hart Wallingford, Registered Land Surveyor Number 6658 on March 12, 2021.

APPROVED MATHEMATICALLY Hocking County Engineer's Office By: <u>CW</u> Date: M. <u>4</u> D, <u>19</u> Y. <u>2021</u>

Gerald Hart Wallingford

Registered Land Surveyor Number 6658



BACHNER DEVELOPMENT COMPANY, LLC (GRANTOR) LOT E – 29.520 ACRES

Situate in the Township of Benton, County of Hocking, State of Ohio, being part of Fractional Lot Number Two (2) of the Southwest Quarter and also part of the east half of the Northwest Quarter of Section 15, Township 11 North, Range 18 West, and also being part of an original 120 acre tract (First Parcel, First Tract), part of an original 60 acre tract (Second Parcel), and all of an original ½ acre tract (First Parcel, Second Tract) conveyed to Bachner Development Company, LLC as recorded in O. R. Volume 680, Page 972, Hocking County Official Records, part of Parcel Number 01-000134.0000, and being bounded and described as follows:

Beginning at a reference ¼ inch diameter by 2 inch long iron spike (set) at the intersection of the centerlines of Chapel Ridge Road (C-255) and Steele Road (T-257) said spike bears S.26Deg.53'29"W. 1713.11 feet from a 6 inch diameter concrete monument with 4 inch brass disk (found) stamped "STATE OF OHIO DEPARTMENT OF NATURAL RESOURCES" said monument being the southeast corner of the Northeast Quarter of Section 16, Township 11 North, Range 18 West, the southwest corner of the Southwest Quarter of Section 15, Township 11 North, Range 18 West, and the northeast corner of the Southwest Quarter of Section 16, Township 11 North, Range 18 West, and the northeast corner of the Southeast Quarter of Section 16, Township 11 North, Range 18 West, and the northeast corner of the Southeast Quarter of Section 16, Township 11 North, Range 18 West, and the northeast corner of the Southeast Quarter of Section 16, Township 11 North, Range 18 West, and the northeast corner of the Southeast Quarter of Section 16, Township 11 North, Range 18 West, and the northeast corner of the Southeast Quarter of Section 16, Township 11 North, Range 18 West, and the northeast corner of the Southeast Quarter of Section 16, Township 11 North, Range 18 West;

thence leaving the centerline of said Chapel Ridge Road and the centerline of said Steele Road and with a reference call, S.77Deg.41'55"E. 667.05 feet to a ¼ inch diameter by 2 inch long iron spike (set) in the centerline of said Chapel Ridge Road, said spike being the southeast corner of a ½ acre tract conveyed to Edgar E. Dennis, II (O. R. Volume 543, Page 113, H.C.O.R., Parcel Number 01-000157.0000), said spike also being in the common line between said Section 15, Township 11 North, Range 18 West and Section 16, Township 11 North, Range 18 West, said spike also being on the west line of the original 120 acre tract of which this is a part;

thence with the centerline of said Chapel Ridge Road for the next thirteen (13) reference calls, N.59Deg.05'56"E. 65.56 feet to a ¼ inch diameter by 2 inch long iron spike (set);

thence N.65Deg.37'17"E. 63.68 feet to a ¼ inch diameter by 2 inch long iron spike (set);

thence N.73Deg.52'29"E. 74.51 feet to a ¼ inch diameter by 2 inch long iron spike (set);

thence N.86Deg.59'13"E. 58.77 feet to a ¼ inch diameter by 2 inch long iron spike (set);

thence S.82Deg.26'04"E. 37.78 feet to a ¼ inch diameter by 2 inch long iron spike (set);

thence S.74Deg.11'08"E., passing a ¼ inch diameter by 2 inch long iron spike (set) at 40.59 feet, a total distance of 50.59 to a ¼ inch diameter by 2 inch long iron spike (set);

thence S.66Deg.43'44"E. 70.41 feet to a ¼ inch diameter by 2 inch long iron spike (set);

thence S.63Deg.54'00"E., passing a ¼ inch diameter by 2 inch long iron spike (set) at 62.23 feet, a total distance of 150.09 feet to a ¼ inch diameter by 2 inch long iron spike (set);

thence S.66Deg.01'12"E. 49.68 feet to a ¼ inch diameter by 2 inch long iron spike (set);

thence S.70Deg.03'08"E. 85.84 feet to a ¼ inch diameter by 2 inch long iron spike (set);

thence S.72Deg.36'06"E. 358.99 feet to a ¼ inch diameter by 2 inch long iron spike (set);

thence S.69Deg.18'37"E., passing a ¼ inch diameter by 2 inch long iron spike (set) at 28.09 feet, a total distance of 100.38 feet to a ¼ inch diameter by 2 inch long iron spike (set);

thence S.64Deg.31'30"E., passing a ¼ inch diameter by 2 inch long iron spike (set) at 29.23 feet, a total distance of 69.13 feet to a ¼ inch diameter by 2 inch long iron spike (set), said spike being the point of beginning of the centerline of a 30.00 foot wide easement also hereby conveyed for ingress, egress, utility placement, and maintenance;

thence leaving the centerline of said Chapel Ridge Road and with the centerline of said 30.00 foot wide easement also hereby conveyed and being division lines through the original 120 acre tract of which this is a part for the next two (2) reference calls, N.23Deg.13'47"E. 76.77 feet to a ¼ inch diameter by 6 inch long iron mag spike (set);

thence N.55Deg.52'06"E. 67.81 feet to a ¼ inch diameter by 6 inch long iron mag spike (set), said mag spike being the True Point of Beginning of the tract hereby conveyed;

thence leaving the centerline of said 30.00 foot wide easement also hereby conveyed and with three (3) new division lines through the original 120 acre tract of which this is a part, N.12Deg.22'20"E. 606.62 feet to a 5/8 inch diameter by 30 inch long iron rebar (set);

thence S.86Deg.42'13"E., passing ¼ inch diameter by 6 inch long iron mag spikes (set) at 79.78 feet and 121.89 feet, a total distance of 312.34 feet to a 5/8 inch diameter by 30 inch long iron rebar (set);

thence N.85Deg.26'23"E. 489.69 feet to a 5/8 inch diameter by 30 inch long iron rebar (set);

thence with another new division line through the original 120 acre tract of which this is a part and also being a new division line through the original 60 acre tract of which this is a part, N.03Deg.48'11"E., passing the common line between the Northwest Quarter of said Section 15, Township 11 North Range 18 West and the Southwest Quarter of said Section 15, Township 11 North, Range 18 West at 1026.49 feet, a total distance of 1889.74 feet to a 5/8 inch diameter by 30 inch long iron rebar (set);

thence with another new division line through the original 60 acre tract of which this is a part, S.67Deg.58'16"E., passing a 5/8 inch diameter by 30 inch long iron rebar (set) at 458.36 feet, a total distance of 514.83 feet to a point in Queer Creek, said point being in the west line of a 30 acre tract conveyed to the State of Ohio (Deed Book 63, Page 102, Hocking County Deed Records, Parcel Number 01-000100.6000);

thence leaving said Queer Creek and with said 30 acre tract conveyed to said State of Ohio, S.02Deg.58'35"W., passing the common line between said Northwest Quarter of said Section 15, Township 11 North, Range 18 West and said Southwest Quarter of said Section 15, Township 11 North, Range 18 West at 710.24, a total distance of 762.48 feet to a 6 inch diameter concrete monument with 4 inch brass disk (found) stamped "STATE OF OHIO DEPARTMENT OF NATURAL RESOURCES", said concrete monument being the northwest corner of a 158 acre tract conveyed to the State of Ohio (Deed Book 81, Page 510, H.C.D.R., Parcel Number 01-000100.6000);

thence with said 158 acre tract conveyed to said State of Ohio, S.03Deg.48'11"W. 1243.49 feet to a 1 inch diameter iron pipe (found with no identification cap), said iron pipe being the northeast corner of a 25 acre tract conveyed to Gary L. and Sandra K. Montgomery (O. R. Volume 504, Page 837, H.C.O.R., Parcel Number 01-000136.0000);

thence with said 25 acre tract conveyed to said Gary L. and Sandra K. Montgomery for the next two (2) calls, N.86Deg.42'13"W. 1227.98 feet to a 1 inch diameter iron pipe (found with no identification cap);

thence S.12Deg.22'20"W., passing a 5/8 inch diameter by 30 inch long iron rebar (set) at 554.61 feet, a total distance of 588.55 feet to a ¼ inch diameter by 2 inch long iron spike (set) in the centerline of said Chapel Ridge Road;

thence with the centerline of said Chapel Ridge Road for the next two (2) calls, N.54Deg.24'32"W. 79.68 feet to a ¼ inch diameter by 2 inch long iron spike (set);

thence N.59Deg.51'28"W. 28.12 feet to a ¼ inch diameter by 2 inch long iron spike (set);

thence leaving the centerline of said Chapel Ridge Road and with another new division line through the original 120 acre tract of which this is a part, N.12Deg.22'20"E., passing a 5/8 inch diameter by 30 inch long iron rebar (set) at 30.00 feet, a total distance 143.33 feet to the True Point of Beginning containing 20.063 acres from, and being part of, said original 120 acre tract, 8.914 acres from, and being part of, said original 60 acre tract, and 0.543 acres from, and being all of, said original ½ acre tract, thereby conveying a total of 29.520 acres and being part of Parcel Number 01-000134.0000 and being subject to all legal rights-of-way and easements of record including the existing 48.00 foot wide right-ofway on the north side of said Chapel Ridge Road. Also hereby conveyed is the above described 30.00 foot wide easement for ingress, egress, utility placement, and maintenance from said Chapel Ridge Road to the above described 29.520 acre tract.

Grantor, their heirs and assigns, hereby retain two (2) 30.00 foot wide easements for ingress, egress, utility placement, and maintenance to the remainder of grantors property, through the above described 29.520 acre tract, the centerline of the first 30.00 foot wide easement hereby retained being bounded and described as follows:

Beginning at a ¼ inch diameter by 6 inch long iron mag spike (set), said mag spike also being the True Point of Beginning of the above described 29.520 acre tract;

thence with the centerline of the first 30.00 foot wide easement hereby retained and being division lines through the above described 29.520 acre tract for the next five (5) calls, N.55Deg.52'06"E. 34.94 feet to a ¼ inch diameter by 6 inch long iron mag spike (set);

thence N.31Deg.55'45"E. 166.00 feet to a ¼ inch diameter by 6 inch long iron mag spike (set);

thence N.13Deg.08'41"E. 138.60 feet to a ¼ inch diameter by 6 inch long iron mag spike (set);

thence N.09Deg.17'42"E. 251.99 feet to a ¼ inch diameter by 6 inch long iron mag spike (set);

thence N.25Deg.16'29"E. 48.43 feet to a ¼ inch diameter by 6 inch long iron mag spike (set), said mag spike being the northernmost point of termination of the centerline of said first 30.00 foot wide easement hereby retained by grantor, and being subject to all legal rights-of-way and easements of record including the existing 48.00 foot right-of-way on the north side of said Chapel Ridge Road.

Grantor, their heirs and assigns, hereby retain a second 30.00 foot wide easement for ingress, egress, utility placement, and maintenance to the remainder of grantors property, through the above described 29.520 acre tract, the centerline of said 30.00 foot wide easement hereby retained being bounded and described as follows:

Beginning at a reference ¼ diameter by 6 inch long iron mag spike (set), said mag spike being the northernmost point of termination of the centerline of the above described first 30.00 foot wide easement retained by grantor;

thence with a reference call, S.86Deg.42'13"E. 42.11 feet to a ¼ inch diameter by 6 inch long iron mag spike (set), said mag spike the point of beginning of the centerline of the second 30.00 foot wide easement retained by grantor;

thence with the centerline of the second 30.00 foot wide easement retained by grantor and being a division line through the 29.520 acre tract described above, S.56Deg.35'25"W. 75.14 to a ¼ inch diameter by 6 inch long iron mag spike (set) in the centerline of the first 30.00 foot wide easement

retained by grantor, being subject to all legal rights-of-way and easements of record including the existing 48.00 foot right-of-way on the north side of said Chapel Ridge Road.

Grantor, their heirs and assigns, hereby retain the right to use the two (2) above described 30.00 foot wide easements for ingress, egress, utility placement, and maintenance to the remainder of grantors property.

All 5/8 inch diameter by 30 inch long iron rebars (set) with 1 ¼ inch diameter plastic identification cap stamped "G.H.W. 6658."

Bearings are based on the grid bearing S.02Deg.58'35"W., for the east line of the Northwest Quarter of Section 15, Ohio State Plane Coordinate System, Ohio South Zone, North American Datum 1983. The above legal description is based on an actual field survey performed by or under the direct supervision of Gerald Hart Wallingford, Registered Land Surveyor Number 6658 on March 12, 2021.

> APPROVED MATHEMATICALLY Hocking County Engineer's Office By: <u>CIJ</u> Date: M. <u>4</u> D. <u>19</u> Y. <u>2021</u>

And that way

Gerald Hart Wallingford Registered Land Surveyor Number 6658



BACHNER DEVELOPMENT COMPANY, LLC. (GRANTOR) LOT F – 40.000 ACRES

Situate in the Township of Benton, County of Hocking, State of Ohio, being part of the east half of the Northwest Quarter of Section 15, Township 11 North, Range 18 West, and also being part of an original 60 acre tract conveyed to Bachner Development Company, LLC as recorded in O. R. Volume 680, Page 972, Second Parcel, Hocking County Official Records, part of Parcel Number 01-000134.0000, and also an existing 20 foot wide easement through Section 15 and Section 16, Township 11 North, Range 18 West and being bounded and described as follows:

Beginning at a reference ¼ inch diameter by 2 inch long iron spike (set) in the centerline of State Route Number 664 (60.00 foot wide right-of-way), said reference spike bears N.00Deg.56'37"E. 2387.32 feet from another reference ¼ inch diameter by 2 inch long iron spike (set) at the intersection of the centerlines of Chapel Ridge Road (C-255) and Steele Road (T-257), said first mentioned reference spike bears N.40Deg.34'05"W. 1130.97 feet from a 6 inch diameter concrete monument with 4 inch brass disk (found) stamped "STATE OF OHIO DEPARTMENT OF NATURAL RESOURCES" said monument being the southeast corner of the Northeast Quarter of Section 16, Township 11 North, Range 18 West, the northwest corner of the Southwest Quarter of Section 15, Township 11 North, Range 18 West, and the northeast corner of the Southeast Quarter of Section 16, Township 11 North, Range 18 West, said first mentioned reference spike being the point of beginning of an existing 20.00 foot wide right-of-way also hereby conveyed as recorded in Deed Book 63, Page 311, Hocking County Deed Records and O. R. Volume 680, Page 972, H.C.O.R.;

thence leaving the centerline of said State Route Number 664 and with the centerline of said existing 20.00 foot wide easement and being through an 82 acre tract and an original south half of the Northwest Quarter conveyed to the State of Ohio (Deed Book 63, Page 311, H.C.D.R., Parcel Number 01-000100.6000) for the next twenty one (21) calls, S.70Deg.23'15"E. 125.47 feet to a ¼ inch diameter by 6 inch long iron mag spike (set);

thence S.50Deg.23'37"E. 142.60 feet to a ¼ inch diameter by 6 inch long iron mag spike (set);

thence S.80Deg.31'07"E. 98.41 feet to a ¼ inch diameter by 6 inch long iron mag spike (set);

thence S.63Deg.00'41"E. 98.26 feet to a ¼ inch diameter by 6 inch long iron mag spike (set);

thence N.80Deg.18'23"E. 148.31 feet to a ¼ inch diameter by 6 inch long iron mag spike (set);

thence S.69Deg.51'19"E. 60.92 feet to a ¼ inch diameter by 6 inch long iron mag spike (set);

thence N.78Deg.09'07"E., passing the common line between said Section 16, Township 11 North, Range 16 West and said Section 15, Township 11 North, Range 16 West at 176.15 feet a total distance of 194.91 feet to a ¼ inch diameter by 6 inch long iron mag spike (set);

thence N.74Deg.26'55"E. 117.07 feet to a ¼ inch diameter by 6 inch long iron mag spike (set); thence S.89Deg.41'42"E. 84.17 feet to a ¼ inch diameter by 6 inch long iron mag spike (set); thence S.78Deg.58'47"E. 163.60 feet to a ¼ inch diameter by 6 inch long iron mag spike (set); thence N.84Deg.35'21"E. 56.04 feet to a ¼ inch diameter by 6 inch long iron mag spike (set); thence N.84Deg.03'15"E. 89.15 feet to a ¼ inch diameter by 6 inch long iron mag spike (set); thence N.58Deg.03'15"E. 89.15 feet to a ¼ inch diameter by 6 inch long iron mag spike (set); thence N.48Deg.40'53"E. 96.08 feet to a ¼ inch diameter by 6 inch long iron mag spike (set); thence N.41Deg.00'51"E. 86.80 feet to a ¼ inch diameter by 6 inch long iron mag spike (set); thence N.41Deg.54'02"E. 204.40 feet to a ¼ inch diameter by 6 inch long iron mag spike (set); thence N.59Deg.20'24"E. 145.81 feet to a ¼ inch diameter by 6 inch long iron mag spike (set); thence N.59Deg.20'24"E. 145.81 feet to a ¼ inch diameter by 6 inch long iron mag spike (set); thence S.81Deg.15'05"E. 116.11 feet to a ¼ inch diameter by 6 inch long iron mag spike (set); thence S.81Deg.39'39"E. 368.03 feet to a ¼ inch diameter by 6 inch long iron mag spike (set); thence S.85Deg.49'31"E. 119.07 feet to a ¼ inch diameter by 6 inch long iron mag spike (set);

thence S.43Deg.34'22"E. 80.76 feet to a ¼ inch diameter by 6 inch long iron mag spike (set) in the east line of the remainder of said original south half of the Northwest Quarter conveyed to said State of Ohio, said mag spike being the easternmost point of termination of the centerline of said existing 20.00 foot wide right-of-way also hereby conveyed, said existing 20.00 foot wide right-of-way being subject to all other legal rights-of-way and easements of record including the existing 30.00 foot wide right-of-way on the south side of State Route Number 664, said mag spike also being the True Point of Beginning of the tract hereby conveyed;

thence leaving the centerline of said existing 20.00 foot wide right-of-way and with the east line of the remainder of said original south half of the Northwest Quarter conveyed to said State of Ohio and also being the remainder of the original Northeast Quarter of the Northwest Quarter conveyed to the State of Ohio (Deed Book 63, Page 311, H.C.D.R., Parcel Number 01-000100.6000), N.04Deg.17'26"E. 1497.23 feet to a 5/8 inch diameter by 30 inch long iron rebar (set) in the south line of a 33 acre tract conveyed to the State of Ohio, Department of Natural Resources (Deed Book 179, Page 376, H.C.D.R., Parcel Number 01-000100.6000), said rebar being in the common line between said Section 15, Township 11 North, Range 18 West and Section 10, Township 11 North, Range 18 West;

thence with said 33 acre tract conveyed to said State of Ohio, and with the common line between said Section 15, Township 11 North, Range 18 West and said Section 10, Township 11 North, Range 18 West, S.85Deg.46'37"E. 547.93 feet to a 1 inch diameter iron pipe (found with no identification cap), said iron pipe being the southwest corner of a 7 acre tract conveyed to Jerry R. Tatman (O. R. Volume 296, Page 154, Parcel 4, H.C.O.R., Parcel Number 01-000109.0000);

thence with said 7 acre tract conveyed to said Jerry R. Tatman and also continuing with the common line between said Section 15, Township 11 North, Range 18 West and said Section 10, Township 11 North, Range 18 West, S.85Deg.21'24"E. 380.28 feet to a 1 inch diameter iron pipe (found with no identification cap), said iron pipe being the southwest corner of a 30 acre tract conveyed to Jerry R. Tatman, (O. R. Volume 296, Page 154, Parcel 6, H.C.O.R., Parcel Number 01-000109.0000), said iron pipe also being the northwest corner of a 50 acre tract conveyed to Jerry R. Tatman (O. R. Volume 296, Page 154, Parcel Number 01-000138.0000);

thence with said 50 acre tract conveyed to said Jerry R. Tatman, and also being with a 30 acre tract conveyed to the State of Ohio (Deed Book 63, Page 102, H.C.D.R., Parcel Number 01-000100.6000), S.02Deg.58'35"W. passing a 5/8 inch diameter by 30 inch long iron rebar (set) at 1898.98 feet, a total distance of 1990.50 feet to a point in Queer Creek;

thence leaving said Queer Creek and with a new division line through the original 60 acre tract of which this is a part, N.67Deg.58'16"W., passing 5/8 inch diameter by 30 inch long iron rebars (set) at 56.47 feet and 514.83 feet, a total distance of 1022.47 feet to a 5/8 inch diameter by 30 inch long iron rebar (set) in the east line of the remainder of said original south half of the Northwest Quarter conveyed to said State of Ohio;

thence with the east line of the remainder of said original south half of the Northwest Quarter conveyed to said State of Ohio, N.04Deg.17'26"E., passing a 5/8 inch diameter by 30 inch long iron rebar (set) at 162.76 feet, a total distance of 182.93 feet to the True Point of Beginning containing 40.000 acres and being part of Parcel Number 01-000134.0000, and being subject to all legal rights-of-way and easements of record.

Also hereby conveyed is the above described existing 20.00 foot wide right-of-way from said State Route Number 664 to the above described 40.000 acre tract. The above described 40.000 acre tract is subject to an existing 20.00 foot wide right-of-way through the above described 40.000 acre tract (see O. R. Volume 680, Page 972, Second Parcel, H.C.O.R.), the centerline being bounded and described as follows:

Beginning at a ¼ inch diameter by 6 inch long iron mag spike (set) at the easternmost point of termination of the above described existing 20.00 foot wide right-of-way also hereby conveyed, said mag spike also being the point of beginning of the centerline of said existing 20.00 foot wide right-of-way through the above described 40.000 acre tract;

thence with the centerline of said existing 20.00 foot wide right-of-way through the above described 40.000 acre tract for the next six (6) calls, S.46Deg.24'52"E. 107.07 feet to a ¼ inch diameter by 6 inch long iron mag spike (set);

thence S.65Deg.08'18"E. 316.30 feet to a ¼ inch diameter by 6 inch long iron mag spike (set);

thence S.68Deg.19'36"E. 241.63 feet to a ¼ inch diameter by 6 inch long iron mag spike (set);

thence S.58Deg.33'31"E. 112.72 feet to a ¼ inch diameter by 6 inch long iron mag spike (set);

thence S.72Deg.02'33"E. 110.69 feet to a ¼ inch diameter by 6 inch long iron mag spike (set);

thence S.60Deg.01'31"E. 171.25 feet to a 5/8 inch diameter by 30 inch long iron rebar (set) in the east line of the above described 40.000 acre tract.

All 5/8 inch diameter by 30 inch long iron rebars (set) with 1 ¼ inch diameter plastic identification cap stamped "G.H.W. 6658."

Bearings are based on the grid bearing S.02Deg.58'35"W., the east line of the Northwest Quarter of Section 15, Ohio State Plane Coordinate System, Ohio South Zone, North American Datum 1983. The above legal description is based on an actual field survey performed by or under the direct supervision of Gerald Hart Wallingford, Registered Land Surveyor Number 6658 on March 12, 2021.

<u>APPROVED MATHEMATICALLY</u> Hocking County Engineer's Office By: CW Date: M. 4 D. 19 Y. 2021

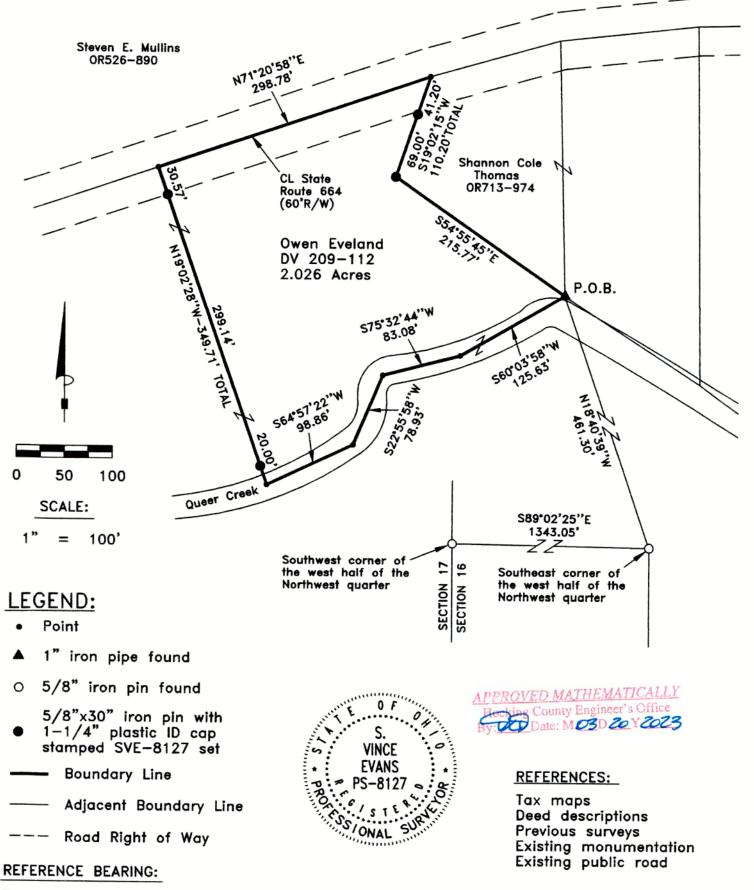
Gerald Hart Wallingford

Registered Land Surveyor Number 6658



PLAT OF A 2.026 ACRE TRACT

Situated in Benton Township, Hocking County, Ohio; being part of the west half of the Northwest quarter of Section 16, Township 11, Range 18.



The south line of the Southwest quarter of the Northwest quarter as South 89 degrees 02 minutes 25 seconds East.

Bearings are based upon an assumed meridian and are to denote angles only.

CERTIFICATION:

I hereby certify that an actual survey was made under my supervision of the premises shown hereon on the 6th day of March, 2023 and that the plat is a correct representation of the premises as described by said survey.

2 Les hom

Registered Surveyor No. 8127

Survey by:

S. Vince Evans Surveying — S. Vince Evans P.S. 8127 64103 Woodgeard Road, Creola, Ohio 45622 Phone (740) 380—3884 FAX (740) 596—5831

RECEIVED March 21, 2023 Hocking County Auditor's Office

SURVEY DESCRIPTION OF A 2.026 ACRE TRACT

Situated in Benton Township, Hocking County, Ohio; being part of the west half of the Northwest quarter of Section 16, Township 11, Range 18; and being more particularly described as follows:

Being part of a 49.2831 acre tract as described in Deed Volume 209, Page 112, to Owen Eveland;

Commencing at a 5/8" iron pin found at the Southwest corner of the west half of the Northwest quarter;

Thence with the south line of the west half of the Northwest quarter, South 89 degrees 02 minutes 25 seconds East a distance of 1343.05 feet to a 5/8" iron pin found at the Southeast corner of the west half of the Northwest quarter;

Thence with a random line, North 18 degrees 40 minutes 39 seconds West a distance of 461.30 feet to a 1" iron pipe found on the north bank of Queer Creek, and being the point of **Beginning** of the tract of land to be described;

Thence with the centerline of Queer Creek, the following 4 bearings and distances:

1) South 60 degrees 03 minutes 58 seconds West a distance of 125.63 feet to a Point;

2) South 75 degrees 32 minutes 44 seconds West a distance of 83.08 feet to a Point;

3) South 22 degrees 55 minutes 58 seconds West a distance of 78.93 feet to a Point;

4) South 64 degrees 57 minutes 22 seconds West a distance of 98.86 feet to a Point;

Thence leaving the centerline of Queer Creek, North 19 degrees 02 minutes 28 seconds West a distance of 349.71 feet to a Point in the centerline of State Route 664 (60'R/W), passing 5/8" iron pins set at distances of 20.00 feet and 319.14 feet;

Thence with the centerline of State Route 664 (60'R/W), North 71 degrees 20 minutes 58 seconds East a distance of 298.78 feet to a Point;

Thence leaving the centerline of State Route 664 (60'R/W), South 19 degrees 02 minutes 15 seconds West a distance of 110.20 feet to a 5/8" iron pin set, passing a 5/8" iron pin set at a distance of 41.20 feet;

Thence South 54 degrees 55 minutes 45 seconds East a distance of 215.77 feet to the point of beginning and containing 2.026 acres, more or less, subject to any public or private easements of record.

The above 2.026 acre survey was based upon information obtained from tax maps, deed descriptions, previous surveys, existing monumentation, and an existing public road. The reference bearing for this survey is the south line of the west half of the Northwest quarter as South 89 degrees 02 minutes 25 seconds East. Bearings are based upon an assumed meridian and are to denote angles only.

All iron pins set by this survey are 5/8" by 30" and are capped by a 1-1/4" plastic identification cap stamped "SVE-8127".

The above described property was surveyed by S. Vince Evans, Ohio Registered Surveyor No. 8127, on March 6, 2023.

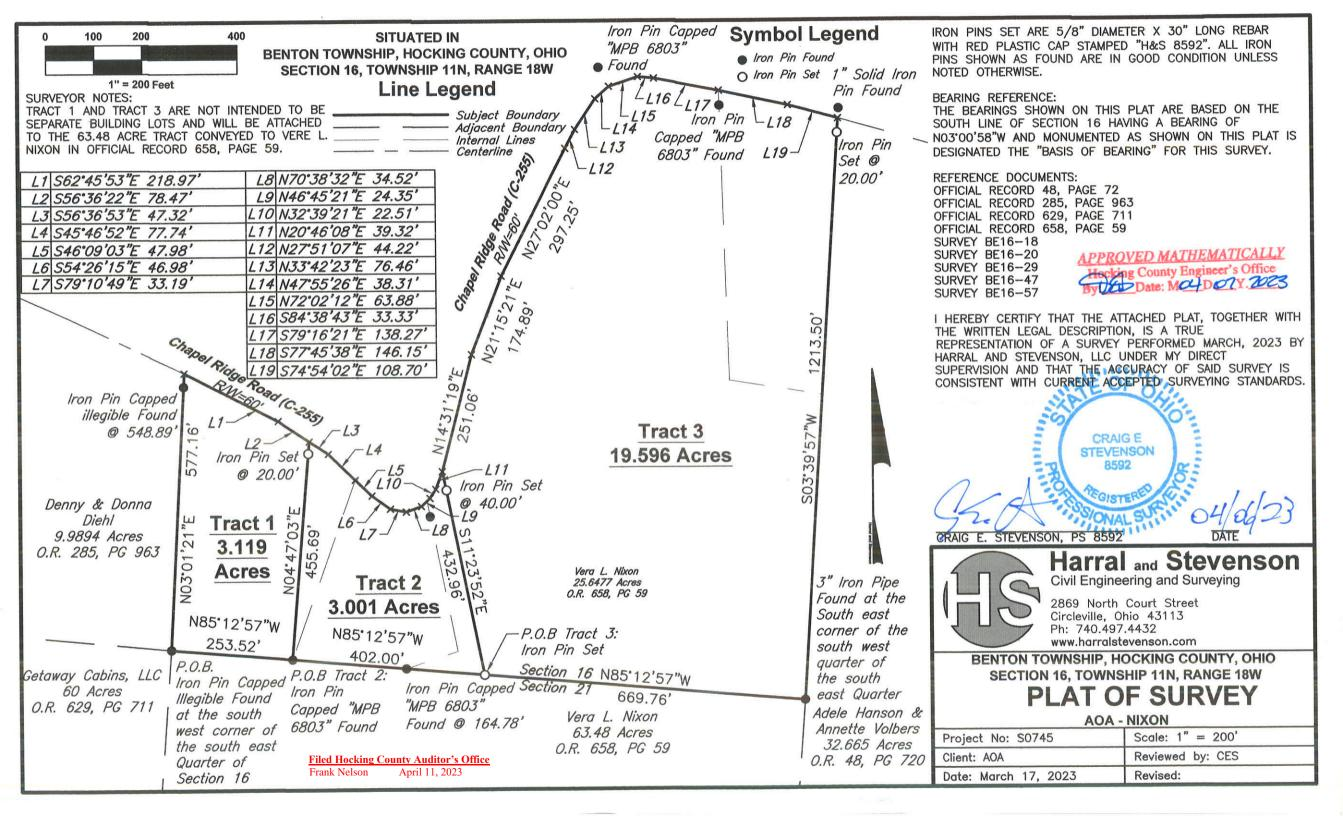
Ela his

S. Vince Evans, P. S. 8127 Survey by: S. Vince Evans Surveying S. Vince Evans, P. S. 8127 64103 Woodgeard Road Creola, Ohio 45622 Phone (740) 380-3884 FAX (740) 596-5831





RECEIVED March 21, 2023 Hocking County Auditor's Office



Legal Description Benton Township, Hocking County, Ohio Section 16, Township 11N, Range 18W Tract 1 - 3.119 Acre

Situated in the Township of Benton, County of Hocking, and State of Ohio and in the Congress Lands East of the Scioto River Section 16, Township 11N, Range 18W being more particularly bounded and described as follows:

Being a part of a 25.6477 acre tract conveyed to Vera L. Nixon in Official Record 658, page 59 in the Hocking County Recorder's Office;

Beginning at an **Iron Pin Capped illegible Found** at the south west corner of the south east Quarter of Section 16, at the south west corner of said 25.6477 acre tract, at the north west corner of a 63.48 acre tract conveyed to Vere L. Nixon in Official Record 658, page 59, at the north east corner of a 60 acre tract conveyed to Getaway cabins in Official Record 629, page 711, and at the south east corner of a 9.9894 acre tract conveyed to Denny and Donna Diehl in Official Record 285, page 963. Said **Iron Pin Capped illegible Found** also being the **TRUE POINT OF BEGINNING**;

Thence with the west line of said 25.6477 acre tract and the east line of said 9.9894 acre tract **N03°01'21"E** (passing an Iron Pin Capped illegible Found at 548.89 feet) **577.16 feet** to a **Point** at the north west corner of said 25.6477 acre tract, at the north ease corner of said 9.9894 acre tract, and in the centerline of Chapel Ridge Road;

Thence with the north lines of said 25.6477 acre tract and with the centerline of said Chapel Ridge Road **S62°45'53"E 218.97 feet** to a **Point**;

Thence on a new line through said 25.6477 acre tract **N04°47'03"E** (passing an Iron Pin Set at 20.00 feet) **455.69 feet** to an **Iron Pin Set** in the south line of said 25.6477 acre tract, in the north line of said 63.48 acre tract, and in the south line of Section 16;

Thence with the south line of said 25.6477 acre tract, with the north line of said 63.48 acre tract, and with the south line of Section 16 N85°12'57"W 253.52 feet to the TRUE POINT OF BEGINNING;

Containing 3.119 Acres, more or less;

Subject to all existing rights-of-way and easements of record.

Bearings are based on the south line of Section 16, being N85°12'57"E.

Iron Pins Set are 5/8" diameter x 30" long rebar with 11/4" diameter red plastic cap stamped "H&S 8592"

I, Craig E. Stevenson P.S. 8592, hereby certify that the foregoing legal description is a true representation of the conditions as they existed on March 22, 2023 and that the accuracy of same is consistent with accepted surveying standards.

ZAIG E Craig E. Stevenson P.S. 8 Harral and Stevenson

Heoking County Engineer's Office

Filed Hocking County Auditor's OfficeFrank NelsonApril 11, 2023

Legal Description Benton Township, Hocking County, Ohio Section 16, Township 11N, Range 18W Tract 2 - 3.001 Acres

Situated in the Township of Benton, County of Hocking, and State of Ohio and in the Congress Lands East of the Scioto River Section 16, Township 11N, Range 18W being more particularly bounded and described as follows:

Being a part of a 25.6477 acre tract conveyed to Vera L. Nixon in Official Record 658, page 59 in the Hocking County Recorder's Office;

Beginning for reference at an **Iron Pin Capped illegible Found** at the south west corner of the south east Quarter of Section 16, at the south west corner of said 25.6477 acre tract, at the north west corner of a 63.48 acre tract conveyed to Vere L. Nixon in Official Record 658, page 59, at the north east corner of a 60 acre tract conveyed to Getaway cabins in Official Record 629, page 711, and at the south east corner of a 9.9894 acre tract conveyed to Denny and Donna Diehl in Official Record 285, page 963;

Thence with the south line of said 25.6477 acre tract, the north line of said 63.48 acre tract, and the south line of Section 16 S85°12'57"E 253.52 feet to an Iron Pin Called "MPB 6803" being the TRUE POINT OF BEGINNING;

Thence on a new line through said 25.6477 acre tract **N04°47'03"E** (passing an Iron Pin Set at 435.69 feet) **455.69 feet** to a **Point** in the north line of said 25.6477 acre tract, and in the centerline of Chapel Ridge Road;

Thence with the north line of said 25.6477 acre tract and with the centerline of said Chapel Ridge Road the following nine (9) calls;

S56°36'53"E 47.32 feet to a Point (L-3); S45°46'52"E 77.74 feet to a Point (L-4); S46°09'03"E 47.98 feet to a Point (L-5); S54°26'15"E 46.98 feet to a Point (L-6); S79°10'49"E 33.19 feet to a Point (L-7); N70°38'32"E 34.52 feet to a Point (L-8); N46°45'21"E 24.35 feet to a Point (L-9); N32°39'21"E 22.51 feet to a Point (L-10); N20°46'08"E 39.32 feet to a Point (L-11);

Thence on a new line through said 25.6477 acre tract S11°23'52"E (passing an Iron Pin Set at 40.00 feet) 432.96 feet to an Iron Pin Set in the south line of said 25.6477 acre tract, the north line of said 63.48 acre tract and the south line of Section 16;

Thence with the south line of said 25.6477 acre tract, with the north line of said 63.48 acre tract, and with the south line of Section 16 N85°12'57"W (passing an Iron Pin Capped " MPB 6803" Found at 164.78 feet) 402.00 feet to the TRUE POINT OF BEGINNING;

Containing 3.001 Acres, more or less;

Subject to all existing rights-of-way and easements of record.

Bearings are based on the south line of Section 16, being N85°12'57"W.

Iron Pins Set are 5/8" diameter x 30" long rebar with 11/4" diameter red plastic cap stamped "H&S 8592"

I, Craig E. Stevenson P.S. 8592, hereby certify that the foregoing legal description is a true representation of the conditions as they existed on March 22, 2023 and that the accuracy of same is consistent with accepted surveying standards.

RAIGE

APPROVED MATHEMATICALLY Hocking County Engineer's Office Ref. Dote: MOLDOTY.2023

Craig E. Stevenson P.S. 8592 Harral and Stevenson

Legal Description Benton Township, Hocking County, Ohio Section 16, Township 11N, Range 18W Tract 3 – 19.596 Acres

Situated in the Township of Benton, County of Hocking, and State of Ohio and in the Congress Lands East of the Scioto River Section 16, Township 11N, Range 18W being more particularly bounded and described as follows:

Being a part of a 25.6477 acre tract conveyed to Vera L. Nixon in Official Record 658, page 59 in the Hocking County Recorder's Office;

Beginning for reference at an **Iron Pin Capped illegible Found** at the south west corner of the south east Quarter of Section 16, at the south west corner of said 25.6477 acre tract, at the north west corner of a 63.48 acre tract conveyed to Vere L. Nixon in Official Record 658, page 59, at the north east corner of a 60 acre tract conveyed to Getaway cabins in Official Record 629, page 711, and at the south east corner of a 9.9894 acre tract conveyed to Denny and Donna Diehl in Official Record 285, page 963;

Thence with the south line of said 25.6477 acre tract, the north line of said 63.48 acre tract, and the south line of Section 16 **S85°12'57"E** (passing an Iron Pin Capped "MPB 6803" Found at 490.72 feet) **655.52 feet** to an **Iron Pin Set** being the **TRUE POINT OF BEGINNING**;

Thence on a new line through said 25.6477 acre tract N11°23'52"W (passing an Iron Pin Set at 392.96 feet) 432.96 feet to a Point in the north line of said 25.6477 acre tract, and in the centerline of Chapel Ridge Road;

Thence with the north line of said 25.6477 acre tract and with the centerline of said Chapel Ridge Road the following eleven (11) calls;

N14°31'19"E 251.06 feet to a Point;

N21°15'21"E 174.89 feet to a Point;

N27°02'00"E 297.25 feet to a Point;

N27°51'07"E 44.22 feet to a Point (L-12);

N33°42'23"E 76.46 feet to a Point (L-13);

N47°55'26"E 38.31 feet to a Point (L-14);

N72°02'12"E 63.88 feet to a Point (L-15);

S84°38'43"E 33.33 feet to a Point (L-16);

S79°16'21"E 138.27 feet to a Point (L-17);

S77°45'38"E 146.15 feet to a Point (L-18);

S74°54'02"E 108.70 feet to a **Point** (L-19) at the north east corner of said 25.6477 acre tract and in the west line of a 32.665 acre tract conveyed to Adele Hanson and Annete Volbers in Official Record 48, page 720;

Thence with the east line of said 25.6477 acre tract and the west line of said 32.665 acre tract **S03°39'57"W** (passing an Iron Pin Set at 20.00 feet) **1213.50 feet** to a **3" Iron Pipe Found** at the south east corner of said 25.6477 acre tract, at the north east corner of said 63.48 acre tract, and at the south west corner of said 32.665 acre tract, also being the south east corner of the south east corner of Section 16;

Thence with the south line of said 25.6477 acre tract, with the north line of said 63.48 acre tract, and with the south line of Section 16 N85°12'57"W 669.76 feet to the TRUE POINT OF BEGINNING;

Containing 19.596 Acres, more or less;

Subject to all existing rights-of-way and easements of record.

Bearings are based on the south line of Section 16, being N85°12'57"W.

Iron Pins Set are 5/8" diameter x 30" long rebar with 11/4" diameter red plastic cap stamped "H&S 8592"

I, Craig E. Stevenson P.S. 8592, hereby certify that the foregoing legal description is a true representation of the conditions as they existed on March 22, 2023 and that the accuracy of same is consistent with accepted surveying standards.

Craig E. Stevenson P.S. 8592 Harral and Stevenson



APPROVED MATHEMATICALLY Hecking County Engineer's Office By DDD Date: MOL DO? Y. 2023

Filed Hocking County Auditor's OfficeFrank NelsonApril 11, 2023