Know all Men by these Dresents

Chart <u>Bents</u> Peorres

GLENN M. JOHNSON and MAE JOHNSON, hysband and wife, of Rouse 1, South Bloomingville, Ohio,

Orantors in consideration of the summer of one Dollar and other good and valuable considerations them walk on

LEONARD O. JOHNSON and BELIZABETH JOHNSON. of Boute Te Spoch Blazaday tille, Ohto, Grandes the Second Schereby Renutse, Release and fareher Onit-Claim,

To the sally Grandes,

ntion and include and described as follows

Neshig a part of the president quarter of the nonthwest quarter of Section 34 hounded and described as follows:

Statistics at a rente plan to the mortheast correct of the forthweat matrix at 04 section is infinge with the east line of the northweat data of 4 10 % sectors for a similar in the center of foundhip to a formable to a similar in the center of foundhip to a formable to a similar to a simil

There is the interval of a set of the set of the outer and the matching of the set of th

BEILIG A PART OF THE SW/A OF THE SW/A OF SEC. 34, BENTON TWP. J-1M, R-18W, HOCKING CO., OHIO NOTE ESTED BENETIKE ARE ONSED ON THE WEST AIME OF SEC. 34 AS RUMITING DUE NORTH & SOUTH. Rin 170N M, NOW COR. OF THE SW/A OF M.E. AMERTINE VOL. 124, PG, 614 THE SWIA OF SEC. 34, BENTON TWO. BE 588°33'50'E 898 40 7.3315 Acees (PT. OF VOL. 207, 95. 409) 0 50 700 O = /2 - Jean Ptu (s) W/ = 0 cap A = wooden coente soste 2187° 04.07 W 300.88 T. ET. AMEDENE VOL. 207, 26. 209 FREAKES COUNTY TAX PLATS SURVEYS OF RECORD MICHAEL P FLAT SECONDED FROM SURVEY MADE APRIL 8 DEEDS (AS MODED) 1988 BY: BERRY Approved - Mathematically > BZA Hocking County Engineer's offic By A 14 014 9-23-68 ERED SURVEYOR MON

DESCRIPTION OF SURVEY FOR TOM AMERINE

Being a part of a tract of land last transferred in Vol. 207, Pg. 409 , Hocking Co. Deed Records, situated in the SW½ of the SW½ of Sec. 34, Benton Twp., T-11N, R-18W, Hocking Co., Ohio, and being more particularly described as follows:

Beginning at a wooden corner post found on the NW corner of said SW½ of the SW½; Thence, with the north line of said quarter-quarter section, S 88° 33' 50" E a distance of 898.42 ft. to an iron pin set;

Thence, with the westerly line of a tract transferred to L. & M. Minton in Vol. 120, Pg. 257, and Vol. 180, Pg. 325, S 2⁰ 54' 26" W, passing an iron pin set at 345.30 ft., going a total distance of 362.44 ft. to a point in the center of Twp. Rd. No. 265;

Thence with the center of said township road the following two (2) courses: 1) N 88⁰ 58' 17" W a distance of 300.88 ft. to a point;

2) N 87^o 04' 07" W a distance of 579.69 ft. to a point on the west line of Sec. 34, said point being referenced by an iron pin set in an existing fence which bears N 24^o 37' 48" W a distance of 14.99 ft.;

Thence, with said west line, North a distance of 349.44 ft. to the place of beginning, containing 7.3315 acres, more or less, and being subject to the right-of-way of Twp. Rd. No. 265 and all valid easements.

Cited bearings are based on the west line of Sec. 34 as running due North & South.

All iron pins described as being set are 1/2" X 30" with an attached plastic identification cap.

The above description is the result of an actual survey made by Michael P. Berry, Ohio Registered Surveyor No. 6803, on April 8, 1988.

Approved - Mathematically Hocking County Engineer's office By P-____D ta____7-23-08

Michael P. Berry #6803

SenTon 3 Tracing

DESCRIPTION OF A 6.00 ACRE TRACT OF LAND SITUATED IN THE . EAST ONE HALF OF THE SOUTHEAST QUARTER OF SECTION 34. TOWNSHIP 11, HANGE 18, SENTON TOWNSHIP, HOCKING COUNTY, OHIO AND BEING MORE ACCURATELY DESCRIBED AS FOLLOWS:

BEGINNING AT A SPIKE IN THE CENTERLINE OF THE AMERINE ROAD NO. 265, SAID SPIKE BEARS NORTH BEGINNING AT A SPIKE IN THE CENTERLINE OF THE AMERINE ROAD NO. 265, SAID SPIKE BEARS NORTH 840.00 FEET AND SOUTH 80-00 EAST A DISTANCE OF 261.10 FEET FROM THE SOUTHWEST CORNER OF THE EAST HALF OF THE SOUTHEAST QUARTER OF SAID SECTION; THENCE CONTUINING ALONG SAID ROAD SOUTH 80-00 EAST A DISTANCE OF 520.00 FEET TO A SPIKE; THENCE SOUTH 15-00 WEST A DISTANCE OF 504.85 FEET TO AN IRON PIN; THENCE NORTH 80-00 WEST A DISTANCE OF 520.00 FEET TO AN TRON PIN; THENCE NORTH 15-00 EAST A DISTANCE OF 504.85 FEET TO A SPIKE THE TRUE PLACE OF BEGINNING AND CONTAINING 6.00 EAST A DISTANCE OF 504.85 FEET TO A SPIKE THE TRUE PLACE OF BEGINNING AND CONTAINING 6.00 ACRES OF LAND SUBJECT TO ALL EASEMENTS AND RIGHT-OF-WAYS OF RECORD.

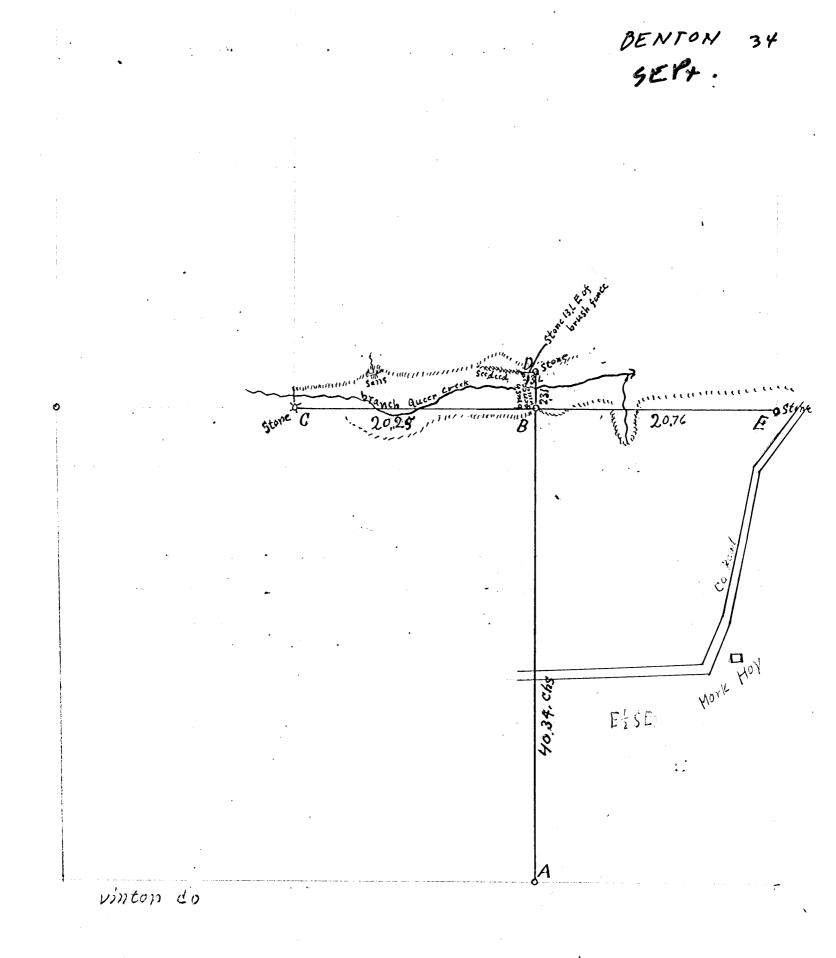
APPROVED HOCKING	COUNT	ENG	SINEER'S	OFFICE
DATE BY	- 7	do,		

Lange Constant States and States

SAMERICAN CONSTRUCTION OF STREET

Surveyor - Gaines = maybe ,

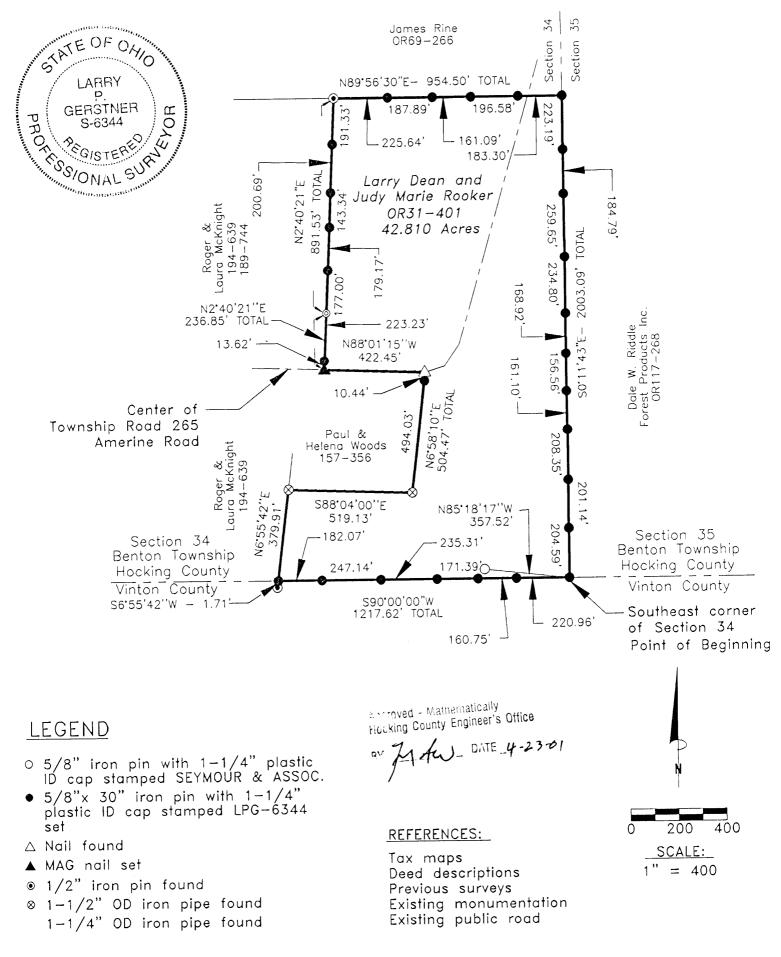
See Tracing Benton -5:80°-0015 1.55Ac 260.00'. Survey 0 1.55 Ac. folder Amerine Rd. #. 2.65 260.00' N. 80-00'W. -Begin 5,80°-00'E SW. Cor. of the East Half of the S.E. 14 of Sec. 34, T. 11, R. 18 1'=200' 2-9-73 Benton Tup. DESCRIPTION; Situated in the State of Ohio, County of Hocking. Township of Benden being apart of the East Half of the Southeast Quarter of Section No. 34, T. II, R. 18, and bounded as feillows: Beginning at a nail in the center line of the Amerine Road No. 265, said nail bears North 840.00 ft. and 5.800-00'E. 98.50 Ft. From the Southwest corner of the East Half of the South east Quarter of said Section, thence N.10°-00' E. 260.00 Ft to aniion pin; thence S. 80°-00'E. 260.00 Ft. to an iron pin; therea S.10°-00 W. 260.00 Ft. to anail in the center line of said Amerine Road, thence with the center line of said Road N.800-00'W. 260.00 ft. to the beginning. Containing 1.55 acres, more or less. Cautos ; 101.119-50 Grantor (Sa or AEL 142-59 2/13-13



42 Notes to survers in Benton T.P. Sec 34 O.J. Begining at A thence N42E 40.34 Chs to B a maple 19 N 26 W. 33.L C. Stone NW. Cor W' SELY thence 20. chs to B. B. being at the Producting Puint of Rocks thence from B to E 20.76 Chs a stone Boak 30 \$ 25. W 2.4.L From B to D, 2.31 chs at D, a Sugar 24 54: W 291 Gum 18 N 49 W.81 Eth Shaw co surveyor June 9-1916 for Mark Hoy FROM RECORD OF SURVEYS BOOK #1 PAGE 142+143 HOCKING COUNTY ENGINEERS OFFICE

BENTON 34 PLAT OF A 42.810 ACRE TRACT FOR LARRY AND JUDY ROOKER 42-814-1.

Situated in Benton Township, Hocking County, Ohio; being part of the East half of the Southeast quarter of Section 34, Township 11, Range 18.



REFERENCE BEARING:

South line of Section 34 as South 90 degrees 00 minutes 00 seconds West. Bearings are based upon an assumed meridian and are to denote angles only.

CERTIFICATION:

I hereby certify that an actual survey was made under my supervision of the premises shown hereon on the 17th day of April, 2001 and that the plat is a correct representation of the premises as described by said survey.

he · Ne <u>A</u>awy Registered 6344 Surveyor No.

Survey by:

Larry P. Gerstner - Engineering and Surveying 9 East Second Street, Suite A, Logan, Ohio 43138 (740) 385-4260

SURVEY DESCRIPTION OF A 42.810 ACRE TRACT FOR LARRY AND JUDY ROOKER

Situated in Benton Township, Hocking County, Ohio; being part of the East half of the Southeast quarter of Section 34, Township 11, Range 18; and being more particularly described as follows:

Beginning at a 5/8" iron pin set at the Southeast corner of Section 34 from which a 5/8" iron pin with 1-1/4" plastic ID cap stamped SEYMOUR & ASSOC found bears North 85 degrees 18 minutes 17 seconds West at a distance of 357.52 feet; thence with the South line of Section 34 which is the South line of Hocking County South 90 degrees 00 minutes 00 seconds West a distance of 1217.62 feet to a 5/8" iron pin set, passing iron pins set at distances of 220.96 feet, 381.71 feet, 553.10 feet, 788.41 feet, and 1035.55 feet, and from which a $\frac{1}{2}$ " iron pin found bears South 6 degrees 55 minutes 42 seconds West at a distance of 1.71 feet;

thence leaving the South line of Section 34 North 6 degrees 55 minutes 42 seconds East a distance of 379.91 feet to a 1-1/2" OD iron pipe found;

thence South 88 degrees 04 minutes 00 seconds East a distance of 519.13 feet to a 1-1/2" OD iron pipe found;

thence North 6 degrees 58 minutes 10 seconds East a distance of 504.47 feet to a nail found in the center of Township Road 265, Amerine Road, and passing a 5/8" iron pin set at a distance of 494.03 feet;

thence with the center of said Township Road 265 North 88 degrees 01 minutes 15 seconds West a distance of 422.45 feet to a MAG nail set;

thence leaving the center of said Township Road 265 North 2 degrees 40 minutes 21 seconds East a distance of 236.85 feet to a 1-1/4" OD iron pipe found and passing a 5/8" iron pin set at a distance of 13.62 feet;

thence continuing North 2 degrees 40 minutes 21 seconds East a distance of 891.53 feet to a $\frac{1}{2}$ " iron pin found and passing 5/8" iron pins set at distances of 177.00 feet, 356.17 feet, 499.51 feet, and 700.20 feet;

thence North 89 degrees 56 minutes 30 seconds East a distance of 954.50 feet to a 5/8" iron pin set on the East line of Section 34 and passing 5/8" iron pins set at distances of 225.64 feet, 413.53 feet, 574.62 feet, and 771.20 feet;

thence with the East line of Section 34 South 0 degrees 11 minutes 43 seconds East a distance of 2003.09 feet to the point of beginning, passing 5/8" iron pins set at distances of 223.19 feet, 407.98 feet, 667.63 feet, 902.43 feet, 1071.35 feet, 1227.91 feet, 1389.01 feet, 1597.36 feet, and 1798.50 feet, containing 42.810 acres more or less, and subject to the public easement of said Township Road 265 and any other public or private easements of record.

The above 42.810 acre survey is intended to describe all of the property as deeded to Larry Dean and Judy Marie Rooker, deed reference Volume OR31, Page 401, Hocking County Recorder's Office. This survey was based upon information obtained from tax maps, deed descriptions, previous surveys, existing monumentation, and an existing public road. The reference bearing for this survey is the South line of Section 34 as South 90 degrees 00 minutes 00 seconds West. Bearings are based upon an assumed meridian and are to denote angles only. All iron pins set by this survey are 5/8" by 30" and are capped by a 1-1/4" plastic identification cap stamped LPG-6344. The above described property was surveyed by Larry P. Gerstner, Ohio Registered Surveyor No. 6344, on April 17, 2001.

Approved - Mathematically Hocking County Engineer's Office

AU _ DATE _ 4-23-01

STATE OF 0/4/0 STNP ŘO 6344 260

Survey by: Larry P. Gerstner - Engineering and Survey 9 East Second Street, Suite A, Logan, Ohio 43138

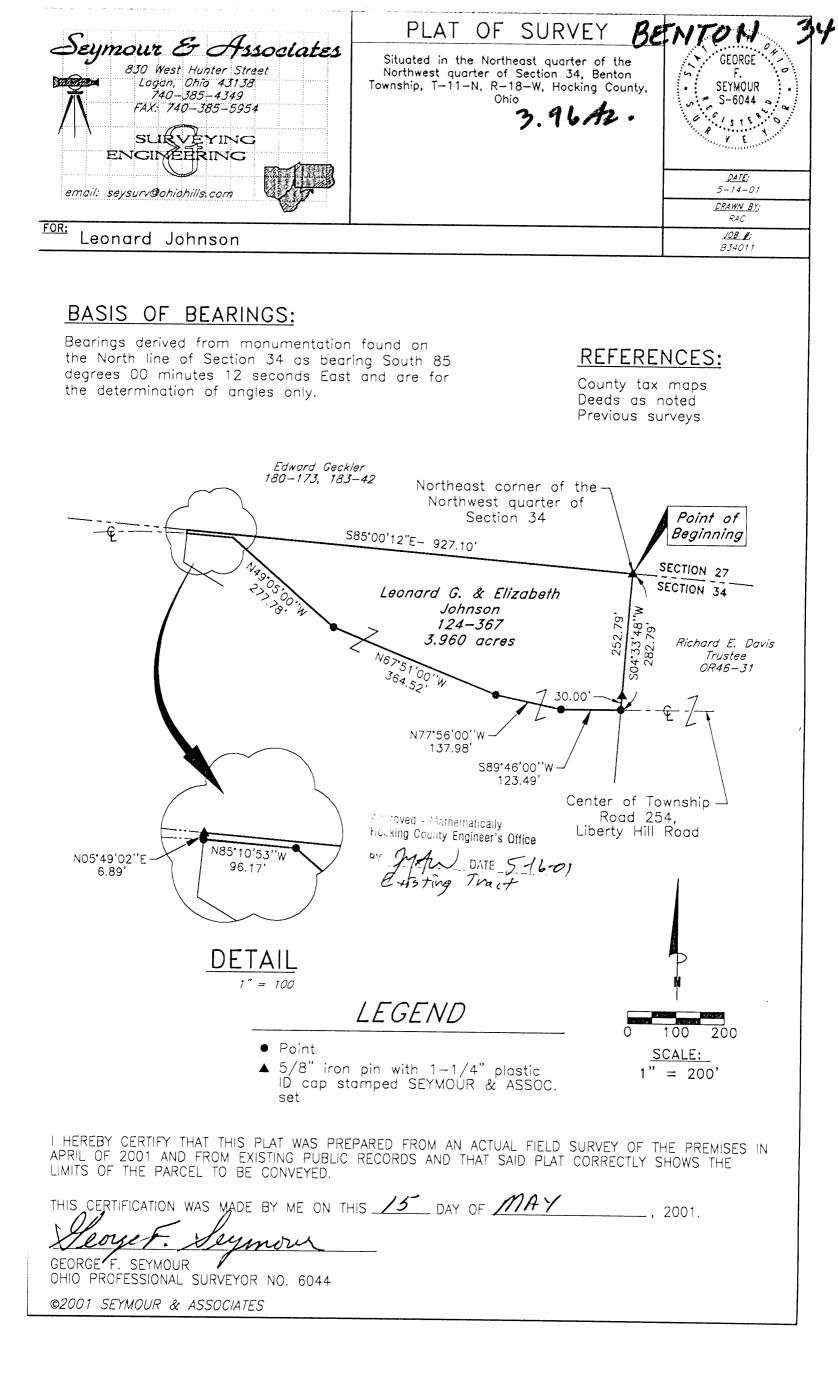


EXHIBIT "A"

Being a part of the tract of land that is now or formerly in the name of Leonard G. and Elizabeth Johnson, as recorded in Deed Book 124 at page 367, Hocking County Recorder's Office, said tract being situated in the Northeast quarter of the Northwest quarter of Section 34, T11N, R18W, Benton Township, Hocking County, State of Ohio, and being more particularly described as follows:

Beginning at a 5/8" X 30" iron pin with a plastic identification cap set on the Northeast corner of the Northwest quarter of Section 34;

Thence along the grantor's East line, and the East line of Northwest quarter, South 04 degrees 33 minutes 48 seconds West, passing through a 5/8" X 30" iron pin with a plastic identification cap set at 252.79 feet, going a total distance of 282.79 feet to a point in the center of Liberty Hill Road, Township Road 254;

Thence along the center of Township Road 254, the following five courses:

- 1. South 89 degrees 46 minutes 00 seconds West a distance of 123.49 feet to a point;
- 2. North 77 degrees 56 minutes 00 seconds West a distance of 137.98 feet to a point;
- 3. North 67 degrees 51 minutes 00 seconds West a distance of 364.52 feet to a point;
- 4. North 49 degrees 05 minutes 00 seconds West a distance of 277.78 feet to a point, and;
- 5. North 85 degrees 10 minutes 53 seconds West a distance of 96.17 feet to a point;

Thence leaving the center of Township Road 254, North 05 degrees 49 minutes 02 seconds East a distance of 6.89 feet to a 5/8" X 30" iron pin with a plastic identification cap set on the North line of Section 34;

Thence along the North line of Section 34, South 85 degrees 00 minutes 12 seconds East a distance of 927.10 feet to the point of beginning containing 3.960 acres, more or less, and subject to the right-of-way of Township Road 254 and all easements of record.

All 5/8" X 30" iron pins with plastic identification caps set are stamped "Seymour & Associates".

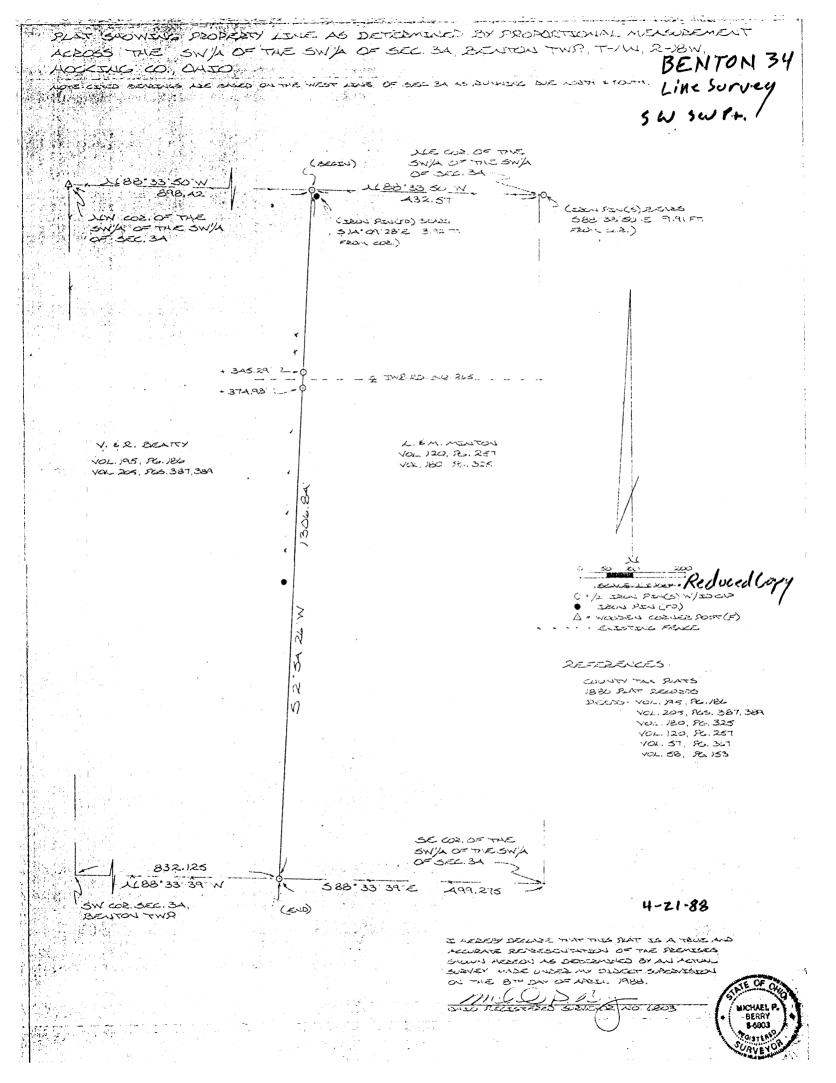
The bearings used in the above described tract were based on monumentation found on the North line of Section 34 as bearing, South 85 degrees 00 minutes 12 seconds East and are for the determination of angles only.

The above described tract was surveyed by George F. Seymour, Ohio Professional Surveyor No. 6044, in April of 2001.

Approved - Mathematically Hocking County Engineer's Office

Exighing Tract





Being the line dividing the SW½ of the SW½ of Sec. 34, Benton Twp., T-11N, R-18W, Hocking Co., Ohio, said line being the easterly boundary of a tract last transferred to V. & R. Beatty in Vol. 205, Pgs. 387 & 389, and Vol. 195, Pg. 186, Hocking Co. Deed Records (originally described in Vol. 58, Pg. 153) and being the westerly boundary of a tract last transferred to L. & M. Minton in Vol. 120, Pg. 257, and Vol. 180, Pg. 325, (originally described in Vol. 57, Pg. 367). The above cited boundary line as determined through proportional measurement, is described as follows:

Beginning, for reference, at the NE corner of said SW4 of the SW4 of Sec. 34, said corner being referenced by an iron pin set which bears S 88° 33' 50" E a distance of 9.91 ft.;

Thence, with the north line of said quarter-quarter section N 88° 33' 50" W a distance of 432.57 ft. to an iron pin set, said pin being the principal place of beginning for the line herein described and being referenced by wooden corner post found on the NW corner of said SW4 of the SW4 which bears N 88° 33' 50" W a distance of 898.42 ft. and further referenced by an iron pin found which bears S 14° 09' 28" E a distance of 3.92 ft.;

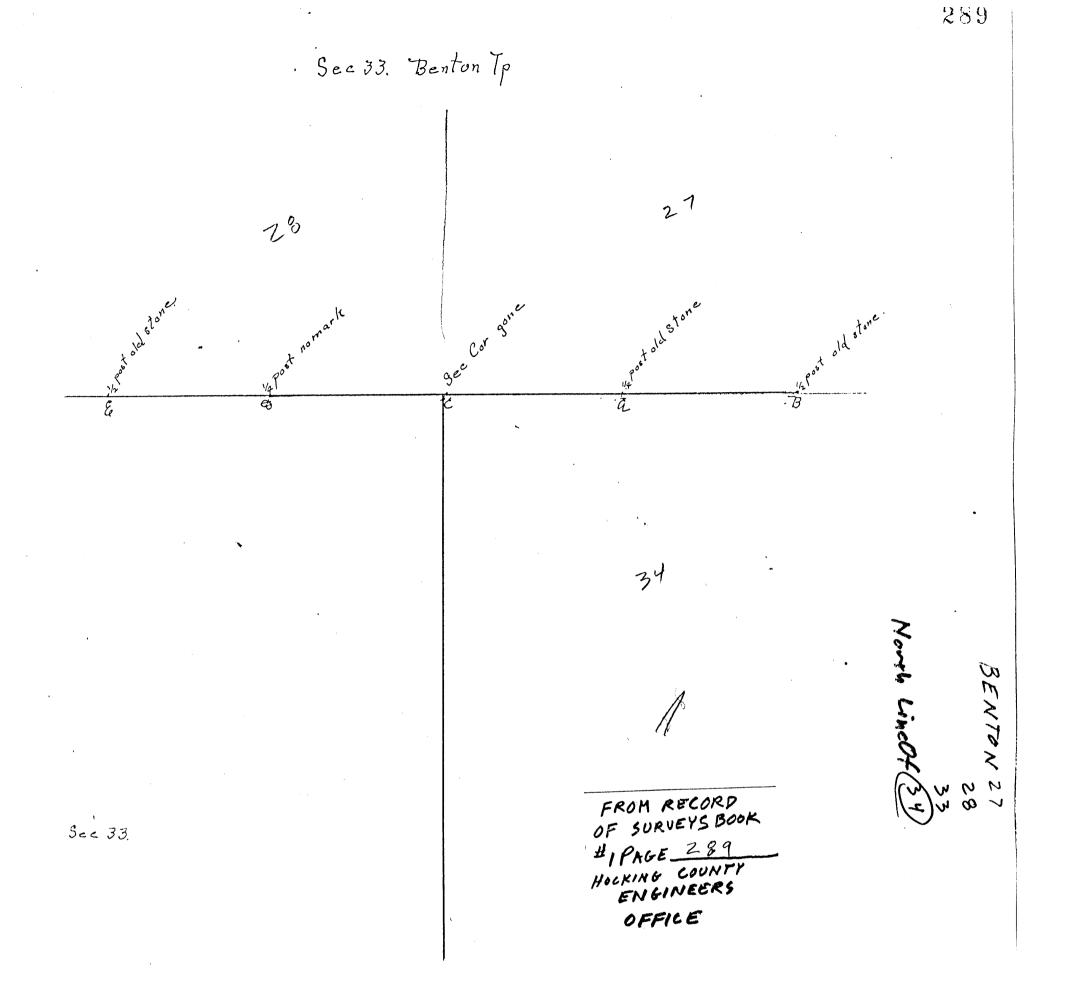
Thence, with said boundary line, S 2° 54' 26" W, passing iron pins set at 345.29 ft. and 374.98 ft., going a total distance of 1306.84 ft. to an iron pin set on the south line of Sec. 34, said pin being the termination of the boundary line described herein and being referenced by the SE corner of said SW4 of the SW4 which bears S 88° 33' 39" E a distance of 499.275 ft. and further referenced by the SW corner of Sec. 34 which bears N 88° 33' 39" W a distance of 832.125 ft.

Cited bearings are based on the west line of Sec. 34 as running due North & South.

All iron pins described as being set are 1/2" X 30" with an attached plastic identification cap.

The above description is the result of an actual survey made by Michael P. Berry, Ohio Registered Surveyor No. 6803, on April 8, 1988.

#0803



At request of Wilber Turner made survey to mark the Sec hine Between Secs 28+33 coto the Ezd NE & of Sec 33. Found old stones at A&B. Ran Line to E. Mised E. & feet. Corrected line. Placed Cat's way between B&E. Placed Dat 's way between G&E.

Surveyed Apr 13-1911

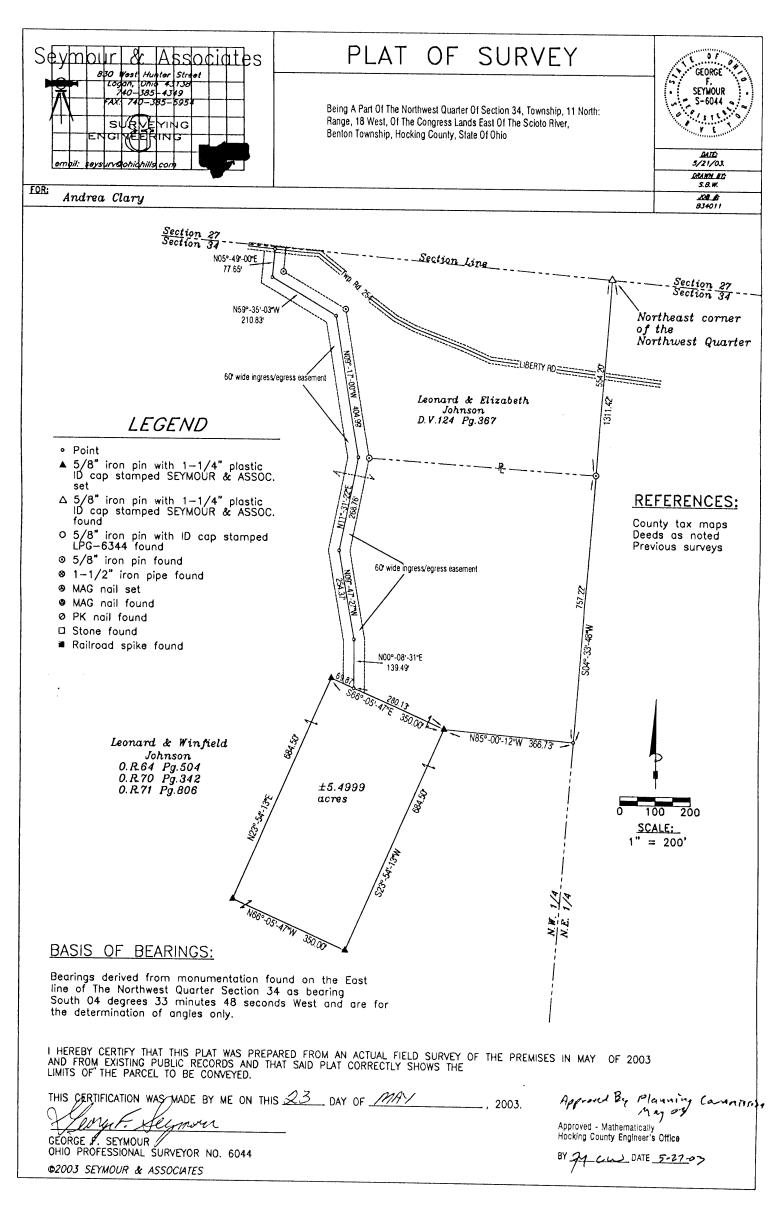


EXHIBIT "A" 5.4999 ACRE TRACT

Being a part of the tract of land that is now or formerly in the name of Leonard and Winfield Johnson, as recorded in Official Record 64 at page 504, Official Record 70 at page 342 and Official Record 71 at page 806, Hocking County Recorder's Office, said tract being part of the Northwest quarter of Section 34, T11N, R18W, of The Congress Lands East of the Scioto River, Benton Township, Hocking County, State of Ohio, and being more particularly described as follows:

Beginning for reference at a 5/8" X 30" iron pin with a plastic identification cap stamped "Seymour & Associates" found on the Northeast corner of the Northwest quarter of Section 34, T11N, R18W;

Thence along the East line of the Northwest quarter, South 04 degrees 33 minutes 48 seconds West, passing through a 5/8" iron pin found at 554.20 feet, going a total distance of 1,311.42 feet to a point on the East line of the Northwest quarter;

Thence leaving the East line of the Northwest quarter, North 85 degrees 00 minutes 12 seconds West a distance of 366.73 feet to a $5/8" \times 30"$ iron pin with a plastic identification cap set, said pin being the principle place of beginning of the tract herein described;

Thence South 23 degrees 54 minutes 13 seconds West a distance of 684.50 feet to a 5/8" X 30" iron pin with a plastic identification cap set;

Thence North 66 degrees 05 minutes 47 seconds West a distance of 350.00 feet to a 5/8" X 30" iron pin with a plastic identification cap set;

Thence North 23 degrees 54 minutes 13 seconds East a distance of 684.50 feet to a 5/8" X 30" iron pin with a plastic identification cap set;

Thence South 66 degrees 05 minutes 47 seconds East, passing through a point in the centerline of a 60.00 foot wide, ingress-egress easement at 69.87 feet, going a total distance of 350.00 feet to the principle place of beginning containing 5.4999 acres, more or less, and subject to all easements of record.

The above described tract is subject to the right of use of a 60.00 foot wide, ingress-egress easement being more particularly described as follows:

Beginning for reference at the Northwest corner of the above described 5.4999 acre tract;

EXHIBIT "A" 5.4999 ACRE TRACT (Con't)

Thence along the Northerly line of said tract, South 66 degrees 05 minutes 47 seconds East a distance of 69.87 feet to a point, said point being the beginning of said easement;

Thence along the centerline of said 60.00 foot wide, ingress-egress easement, the following six courses:

- 1. North 00 degrees 08 minutes 31 seconds East a distance of 139.49 feet to a point;
- 2. North 09 degrees 47 minutes 27 seconds West a distance of 254.37 feet to a point;
- 3. North 11 degrees 31 minutes 22 seconds East a distance of 268.76 feet to a point;
- 4. North 09 degrees 17 minutes 00 seconds West a distance of 404.99 feet to a point;
- 5. North 59 degrees 35 minutes 03 seconds West a distance of 210.83 feet to a point;
- 6. North 05 degrees 49 minutes 00 seconds East a distance of 77.65 feet to a point in the centerline of Liberty Road (Township Road 254), said point being the termination of said easement.

All 5/8" X 30" iron pins with plastic identification caps set are stamped "Seymour & Associates".

The bearings used in the above described tract were based on monumentation found on the East line of the Northwest quarter of Section 34 as bearing, South 04 degrees 33 minutes 48 seconds West and are for the determination of angles only.

The above described tract was surveyed by George F. Seymour, Ohio Professional Surveyor No. 6044, in May of 2003.

George F. Seymour, P.S. 6044

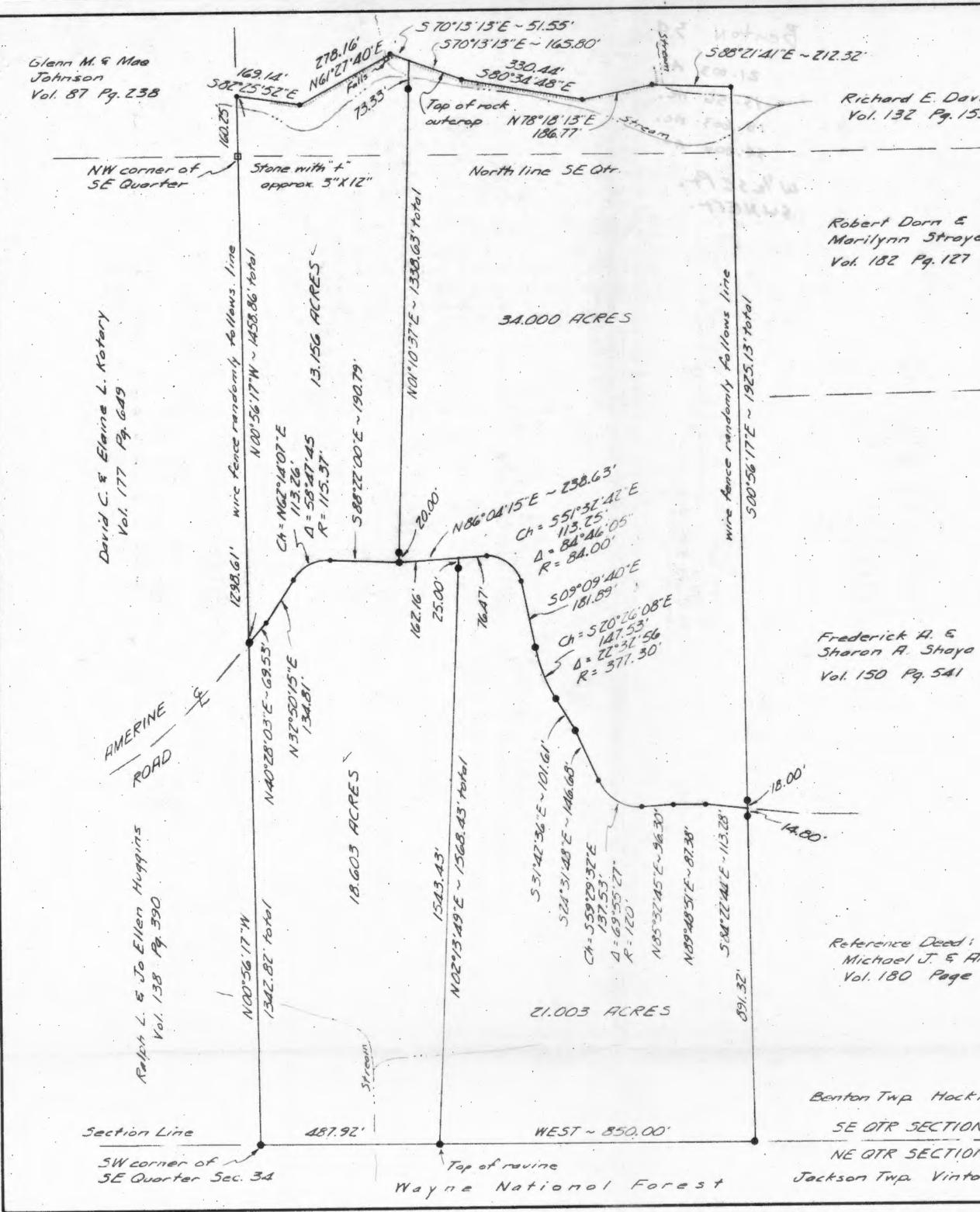
MAY 23 03 Date

Approved - Matnematically Hocking County Engineer's Office

CU DATE 5-27-03



Seymour & Associates 830 W. Hunter St. Logan, Ohio 43138



Richard E. Davis Vol. 132 Pg. 155 Marilynn Strayer ADA 200 Scale 1" = 200 STATE OF OHIO HOCKING COUNTY BENTON TOWNSHIP T-11 R-18 SECTION 34 SE SNE QUARTERS 3/4" X 30" Iron Pipe set with # 6216 Plug - I" X 30" Iron Pipe set with # GAIG Plug Existing deeds, section mops, topo map, aerial photo and old survey in book I page 143 were used as reference for survey. RODNEY Michael J. & Antoinette E. Selsley MOPARLAND Vol. 180 Page 426 Approved - Mathematically 6416 Hocking County Engineer's Office Lodney Me Lasland By: PS. 6416 Benton Twp Hocking Co. SCALE: 1"= 200' APPROVED BY DRAWN BY RAM DATE: 4-5-82 SE OTR SECTION 34 TOBIN - MEFARLAND & ASSOCIATES NE OTR SECTION 3 401 East Main St., Lancaster, Ohio 687-1710 DRAWING NUMBER Jackson Twp Vinton Co. For: Antoinette Selsley

DESCRIPTION OF 21.003 ACRES FOR ANTOINETTE SELSEY

...

Situated in the State of Ohio, Hocking County, Benton Township, Township 11, Range 18, Section 34.

Being a part of an 86 acre tract in a deed to Michael J. and Antoinette E. Selsley and recorded in Volume 180, page 426, of the deed records in the Office of the Recorder of Hocking County, Ohio, and being more fully described as follows:

Beginning at a one inch iron pipe set on the south line of Section 34 on the top of the east side of a large ravine, said point being East a distance of 487.92 feet from a one inch iron pipe set at the southwest corner of the southeast quarter of section 34;

Thence North 02° 13' 49" East, passing a one inch iron pipe set at 1543.43 feet, a distance of 1568.43 feet to the center of Amerine Road;

Thence with the center of Amerine Road the following ten (10) courses;

(1) North 86° 04' 15" East a distance of 76.47 feet to a 3/4 inch iron pipe set;

(2) with a curve to the right having a radius of 84.00 feet, a central angle of 84° 46' 05" and a chord bearing South 51° 32' 42" East a distance of 113.25 feet to a 3/4 inch iron pipe set;

(3) South 09° 09' 40" East a distance of 181.89 feet to a one inch iron pipe set;

(4) with a curve to the left having a radius of 377.30 feet, central angle of 22° 32' 56" and a chord bearing South 20° 26' 08" East a distance of 147.53 feet to a one inch iron pipe set;

(5) South 31° 42' 36" East a distance of 101.61 feet to a one inch iron pipe set;

(6) South 24° 31' 48" East a distance of 146.68 feet to a 3/4 inch iron pipe set;

(7) with a curve to the left having a radius of 120.00 feet,
central angle of 69° 55' 27" and a chord bearing South 59° 29'
32" East a distance of 137.53 feet to a 3/4 inch iron pipe set;

(8) North 85° 32' 45" East a distance of 96.30 feet to a 3/4 inch iron pipe set;

(9) North 89° 48' 51' East a distance of 87.38 feet to a 3/4 inch iron pipe set;

(10) South 84° 22' 44" East a distance of 113.28 feet;

Thence with the east line of said 86 acre tract and the west line of the property described in a deed to Frederick A. and Sharon A. Shayo and recorded in Volume 150, page 541 South 00° 56' 17" East, passing a one inch iron pipe set at 14.80 feet, a distance of 891.32 feet to a one inch iron pipe set;

Thence with the south line of section 34 WEST a distance of 850.00 feet to the point of beginning, containing 21.003 acres.

Bearings are based on the South line of Section 34 being WEST (assumed) and all iron pipes set have a yellow plastic identification cap with the number 6416; for further information see the plat of survey made in conjunction with and considered an integral part of the description.

Description for this parcel is based on a survey made in April, 1982 by Tobin-McFarland and Associates and is certified by Rodney McFarland, Registered Surveyor No. 6416.

······ 0 F 0 RODNEY McFARLAND 6416 0 ISTER. ø 0 VEY

-

. !

arlant

Rodney McFarland Registered Surveyor #6416

Approved - Mathematically Hocking County Engineer's Office

DESCRIPTION OF 34.000 ACRES FOR ANIOINEITE SELSLEY

的第三人称单数形式 的复数形式 化乙基基化合金 素 生成 化合物 化合成合金 化合成合金

Situated in the State of Ohio, Hocking County, Benton Township, Township 11, Range 18, Section 34.

Being a part of an 86 acre tract in a deed to Michael J. and Antoinette E. Selsley and recorded in Volume 180, page 426 of the deed records in the Office of the Recorder of Hocking County, Ohio and being more fully described as follows:

Beginning at a point in Amerine Road on the east line of said 86 acre tract, said point being East 1337.92 feet and North 00° 56' 17" West a distance of 891.32 feet from a one inch iron pipe set at the southwest corner of the southeast quarter of Section 34;

Thence with the center of Amerine Road the following ten (10) courses: (1) North 84° 22' 44" West a distance of 113.28 feet to a 3/4 inch iron pipe set;

(2) South 89° 48' 51" West a distance of 87.38 feet to a 3/4 inch iron pipe set;

(3) South 85° 32' 45" West a distance of 96.30 feet to a 3/4 inch iron pipe set;

(4) With a curve to the right having a radius of 120.00 feet, central angle of $69^{\circ}55^{\circ}27''$ and a chord bearing North $59^{\circ}29'' 32''$ West a distance of 137.53 feet to a 3/4 inch iron pipe set;

(5) North 249 31'48° West a distance of 146.68 feet to a one inch iron pipe set;

(6) North 319 42' 36" West a distance of 101.61 feet to a one inch iron pipe set;

(7) With a curve to the right having a radius of 377.30 feet, central angle of 22° 32' 56" and a chord bearing North 20° 26' 08" West a distance of 147.53 feet to a one inch iron pipe set;

(8) North 099 09' 40" West a distance of 181.89 feet to a 3/4 inch iron pipe set;

(9) with a curve to the left having a radius of 84.00 feet, central angle of 849 46' 05" and a chord bearing North 51° 32' 42" West a distance of 113.25 feet to a 3/4 inch iron pipe set;

(10) South 86° 04' 15" West a distance of 238.63 feet to a one inch iron pipe set;

thence North 01° 10' 37" East, passing one inch iron pipes set at 20.00 feet and 1265.30 feet, a distance of 1338.63 feet;

Thence with the top of a rock outcrop the following three (3) courses: (1) South 70° 13' 13" East a distance of 165.80 feet to a 3/4 inch iron pipe set;

(2) South 80° 34' 48" East a distance of 330.44 feet to a 3/4 inch iron pipe set;

(3) North 78° 18' 13" East a distance of 186.77 feet to a 3/4 inch iron pipe set at the corner of the rock outcrop and on the west side of the mouth of a ravine running north;

ne de la companya de

Thence South 88° 21' 41" East a distance of 212.32 feet to a 3/4 inch iron pipe set in the bottom and on the north side of a stream;

Thence South 60? 56! 17" East, passing a one inch iron pipe set at 1907.13 feet, a distance of 1925.13 feet to the point of beginning, containing 34.000 acres.

Bearings are based on the South line of section 34 being WEST (assumed) and all iron pipes set have a yellow plastic identification cap with the number 6416; for further information see the plat of survey made in conjunction with and considered an integral part of the description.

Description for this parcel is based on a survey made in April, 1982 by Tobin-McFarland and Associates and is certified by Rodney McFarland, Registered Surveyor No. 6416.



Approved - Mathematically

19425

Figure

tale (n. . Nga k

(1)

Hocking County Engineer's Office

Jarland drun',

Rodney McFarland Registered Surveyor #6416

DESCRIPTION OF 13.156 ACRES

FOR

ANIOINETTE SELSLEY

Situated in the State of Ohio, Hocking County, Benton Township, Township 11, Range 18, Section 34.

Being a part of an 86 acre tract in a deed to Michael J. and Antoinette E. Selsley and recorded in Volume 180, page 426 of the deed records in the Office of the Record of Hocking County, Ohio and being more fully described as follows:

Beginning at a one inch iron pipe in the center of Amerine Road on the West line of the southeast quarter of Section 34, said point being North 00° 56' 17" West a distance of 1342.82 feet from a one inch iron pipe set at the southwest corner of the southeast quarter of Section 34;

Thence North 00° 56' 17" West, passing a stone found at the northwest corner of the southeast quarter at 1298.61 feet, a distance of 1458.86 feet to a 3/4 inch iron pipe set;

Thence South 82° 25' 52" East a distance of 169.14 feet to a 3/4 inch iron pipe set;

Thence along the top of a rock outcrop North 61° 27' 40" East a distance of 278.16 feet to a 3/4 inch iron pipe set, said point being on the Northeast side of a small water fall;

Thence along the top of the rock outcrop South 70° 13' 13" East a distance of 51.55 feet;

Thence South 01° 10' 37" West, passing a one inch iron pipe set on the south side of a stream at 73.33 feet and a one inch iron pipe set at 1318.63 feet, a distance of 1338.63 feet to a one inch iron pipe set;

Thence with the center of Amerine Road the following four (4) courses:

- (1) North 88° 22' 00" West a distance of 190.79 feet to a 3/4 inch iron pipe set;
- (2) With a curve to the left having a radius of 115.37 feet, central angle of 58° 47' 45" and a chord bearing South 62° 14' 07' West a distance of 113.26 feet to a 3/4 inch iron pipe set;
- (3) South 32° 50' 15" West a distance of 134.81 feet to a 3/4 inch iron pipe set;
- (4) South 40° 28' 03" West a distance of 69.53 feet to the point of beginning, containing 13.156 acres.

Bearings are based on the South line of Section 34 being West (assumed) and all iron pipes set have a yellow plastic identification cap with the number 6416; for further information see the plat of survey made in conjunction with and considered and integral part of the description.

Description for this parcel is based on a survey made in April, 1982 by Tobin-McFarland and Associates and is certified by Rodney McFarland, Registered Surveyor No. 6416.

. 1 L.P RODNEY S. MCFARLAND Approved - Mathematically Hocking County Engineer's Office 1) Kurac Date 4-13-182 6416 0 ISTE" ጵ The R VEY 1

Rodning Mr Jarland

Rodney McFarland Registered Surveyor No. 6416

DESCRIPTION OF 18.603 ACRES FOR ANTOINETTE SELSLEY

Situated in the State of Ohio, Hocking County, Benton Township, Township 11, Range 18, Section 34.

Being a part of an 86 acre tract in a deed to Michael J. and Antoinette E. Selsley and recorded in Volume 180, page 426 of the deed record in the Office of the Recorder of Hocking County, Ohio and being more fully described as follows:

Beginning at a one inch iron pipe set at the southwest corner of the Southeast quarter of Section 34;

Thence with the west line of the southeast quarter North 00° 56' 17" West, a distance of 1342.82 feet to a one inch iron pipe set in the center of Amerine Road;

Thence with the center of Amerine Road the following five (5) courses: (1) North 40° 28' 03" East a distance of 69.53 feet to a 3/4 inch iron pipe set;

(2) North 32° 50' 15" East a distance of 134.81 feet to a 3/4 inch iron pipe set;

(3) with a curve to the right having a radius of 115.37 feet, central angle of 58° 47' 45" and a chord bearing North 62° 14' 07" East a distance of 113.26 feet to a 3/4 inch iron pipe set;

(4) South 88° 22' 00" East a distance of 190.79 feet to a one inch iron pipe set;

(5) North 86° 04' 15" East a distance of 162.16 feet;

Thence South 02° 13' 49" West, passing a one inch iron pipe set at 25.00 feet, a distance of 1568.43 feet to a one inch iron pipe set on the top of the east side of a large ravine;

Thence with the South line of Section 34 WEST a distance of 487.92 feet to the point of beginning, containing 18.603 acres.

Bearings are based on the south line of Section 34 being WEST (assumed) and all iron pipes set have a yellow plastic identification cap with the number 6416; for further information see the plat of survey made in conjunction with and considered an integral part of this description;

Description for this parcel is based on a survey made in April 1982 by Tobin-McFarland and Associates and is certified by Rodney McFarland, Registered Surveyor No. 6416.

Approved - Mathematically Hocking County Engineer's Office Spectrum Date 413-82



Codney Me Larland

Rodney McFarland Registered Surveyor #6416

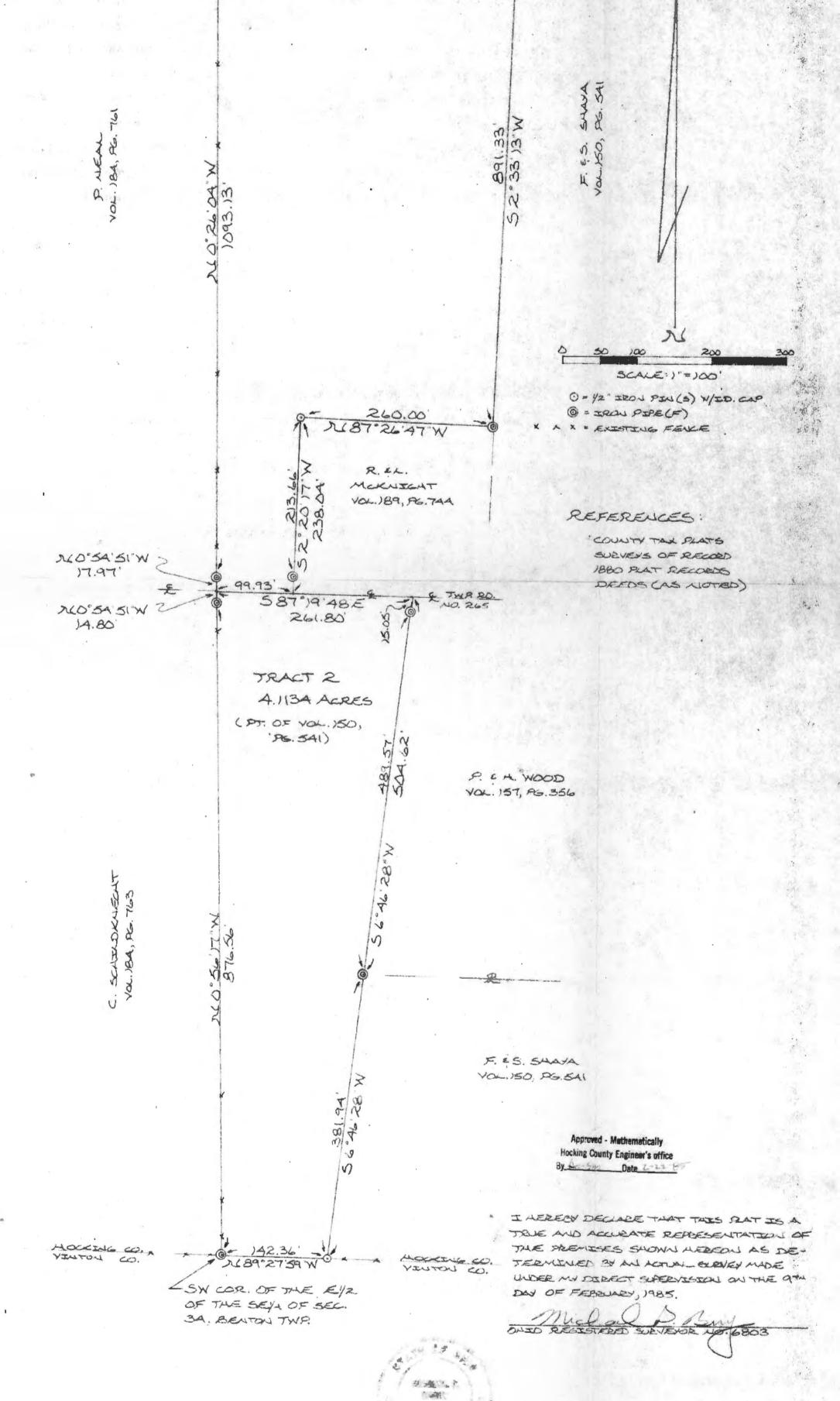
BEING A PART OF THE E/2 OF THE SE/A OF SEC. 34, BENTON TWP, T-IW, R-IBW, HOCKING CO., OHIO

NOTE: CITED BEARINGS ARE ROTATED TO A PREVIOUS SURVEY AND ARE FOR THE DETERMINIATION OF ANGLES ONLY.

> R. DORU & M. STRAVER VOL. 182, PG. 127

TRACT 1 8.5637 ACRES (PT. OF VOL. 150, PG. 541)

417.56





TRACT 1:

Being a part of a tract of land last transferred in Vol. 150, Pg. 541, Hocking Co. Deed Records, situated in the E¹/₂ of the SE¹/₄ of Sec. 34, Benton Twp., T-11N, R-18W, Hocking Co., Ohio, and being more particularly described as follows:

Beginning at a point in the center of Twp. Rd. No. 265 (Amerine Rd.) from which the SW corner of said E_{2}^{1} of the SE $_{3}^{1}$ bears S 0° 54' 51" E a distance of 14.80 ft. and S 0° 56' 17" E a distance of 876.56 Ft.;

Thence, leaving said Twp. Rd. and with the west line of the E_{2}^{l} of the SEL the following two (2) courses:

1) N 0° 54' 51" W a distance of 17.97 ft. to an iron pipe found;

N 0° 26' 04" W a distance of 1093.13 ft. to an iron pin set on the SW corner of a 20.0 acre tract described in Vol. 182, Pg. 127;

Thence, with the south line of said 20.0 acre tract, N 89° 51' 52" E a distance of 417.56 ft. to an iron pin set;

Thence, leaving said south line, S 2° 33' 13" W a distance of 891.33 ft. to an iron pipe found on the NE corner of a 1.55 acre tract described in Vol. 189, Pg. 744;

Thence, with the north and west lines of said 1.55 acre tract the following Two

(2) courses:

1) N 87° 26' 47" W a distance of 260.00 ft. to an iron pin set;

S 2° 20' 17" W, passing an iron pipe found at 213.66 ft., going a total distance of
 238.04 ft. to a point in the center of Twp. Rd. No. 265;

Thence, with the center of said Twp. Rd. N 87° 19' 48" W a distance of 99.93 ft. to the place of beginning, containing 8.5637 acres, and being subject to the right-ofway of Twp. Rd. No. 265 and all valid easements.

Cited bearings are rotated to a previous survey and are for the determination of angles only.

All iron pins described as being set are $1/2" \ge 30"$ with an attached plastic identification cap.

The above description is the result of an actual survey made by Michael P. Berry, Ohio Registered Surveyor No. 6803, on February 9, 1985.

Approved - Methematically Hocking County Engineer's offic. By D-SMI Date 2-22-85

#6803 Michael P. Berry

TRACT 2:

Being a part of a tract of land last transferred in Vol. 150, Pg. 541, Hocking Co. Deed Records, situated in the $E_2^{1/2}$ of the SE $\frac{1}{2}$ of Sec. 34, Benton Twp., T-11N, R-18W, Hocking Co., Ohio, and being more particularly described as follows:

Beginning at an iron pipe found on the SW corner of said E_2^1 of the SE¹₄ of Sec. 34; Thence, with the west line of said E_2^1 the following two (2) courses:

1) N 0^o 56' 17" W a distance of 876.56 ft. to an iron pipe found;

2) N 0° 54' 51" W a distance of 14.80 ft. to a point in the center of Twp. Rd. No. 265 (Amerine Rd.)

Thence, with the center of said Twp. Rd., S 87⁰ 19' 48" E a distance of 261.80 ft. to a point, said point being the NW corner of a 6.0 acre tract described in Vol. 157, Pg. 356;

Thence, leaving said Twp. Rd. No. 265 and with the west line of said 6.0 acre tract, S 6⁰ 46' 28" W, passing an iron pipe found at 15.05 ft., going a total distance of 504.62 ft. to an iron pipe found on the SW corner of said 6.0 acre tract;

Thence, with a prolongation of the west line of said 6.0 acre tract, S 6° 46' 28" W a distance of 381.94 ft. to an iron pin set on the south line of said Sec. 34;

Thence, with said south section line, N 89° 27' 59" W a distance of 142.36 ft. to the place of beginning, containing 4.1134 acres and being subject to the right-of-way of Twp. Rd. No. 265 and all valid easements.

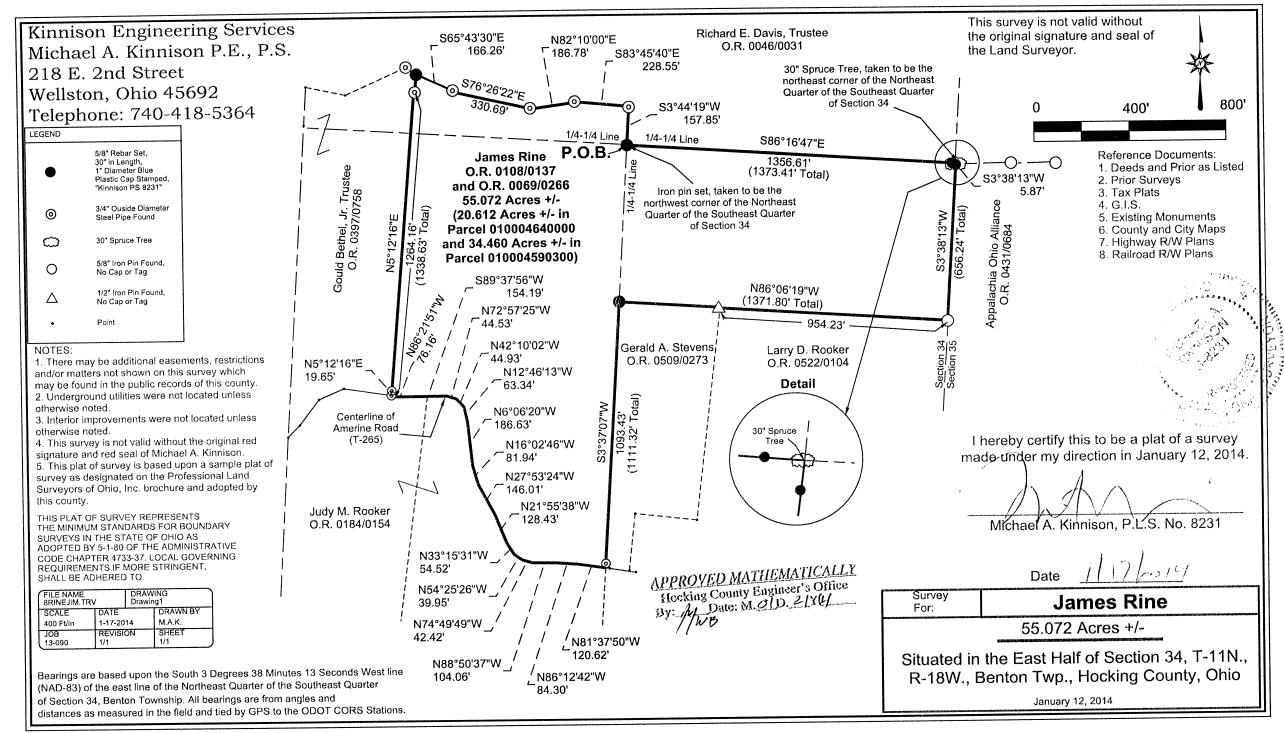
Cited bearings are rotated to a previous survey and are for the determination of angles only.

All iron pins described as being set are 1/2" X 30" with an attached plastic identification cap.

The above description is the result of an actual survey made by Michael P. Berry, Ohio Registered Surveyor No. 6803, on February 9, 1985.

211 #6803

Approved - Mathematically Hocking County Engineer's office By Def Date 2-22 85



Survey for James Rine 55.072 Acres more or less

Situated in the State of Ohio, County of Hocking, Township of Benton, being in the East Half of Section 34, Township 11N., Range 18W. and being all of the original tracts as transferred to James Rine and recorded in Official Record Book 69, Page 266 (Parcel 010004640000) and Official Record Book 108, Page 137 (Parcel 010004590300) and being bounded and described as follows:

Beginning at an iron pin set, taken to be the northwest corner of the Northeast Quarter of the Southeast Quarter of said Section 34, taken to be a southerly corner of a tract as conveyed to Richard E. Davis, Trustee and recorded in Official Record Book 46, Page 31 and being the principle **Point of Beginning** of this survey;

thence with a line taken to be the north line of said Northeast Quarter of the Southeast Quarter, taken to be the southerly line of said tract as conveyed to Richard E. Davis, Trustee, South 86 degrees 16 minutes 47 seconds East a distance of 1373.41 feet to a 30" spruce tree, taken to be the northeast corner of said Northeast Quarter of the Southeast Quarter, taken to be the southeasterly corner of said tract as conveyed to Richard E. Davis, Trustee, taken to be the northwesterly corner of a tract as conveyed to Richard E. Davis, Trustee, taken to be the northwesterly corner of a tract as conveyed to the Appalachia Ohio Alliance and recorded in Official Record Book 431, Page 684, passing an iron pin set at a distance of 1356.61 feet;

thence with a line taken to be the east line of said Northeast Quarter of the Southeast Quarter, taken to be the westerly line of said tract as conveyed to the Appalachia Ohio Alliance, South 3 degrees 38 minutes 13 seconds West a distance of 656.24 feet to a 5/8" iron pin found (no cap or tag), taken to be the northeasterly corner of a tract as conveyed to Larry D. Rooker and recorded in Official Record Book 522, Page 104, passing an iron pin set at a distance of 5.87 feet;

thence leaving the east line of said Northeast Quarter of the Southeast Quarter and with a line taken to be the northerly line of said tract as conveyed to Larry D. Rooker and continuing with a line taken to be the northerly line of a tract as conveyed to Gerald A. Stevens and recorded in Official Record Book 509, Page 273, North 86 degrees 6 minutes 19 seconds West a distance of 1371.80 feet to an iron pin set, taken to be the northwesterly corner of said tract as conveyed to Gerald A. Stevens, passing a $\frac{1}{2}$ " iron pin found (no cap or tag) at a distance of 954.23 feet;

thence with a line taken to be the westerly line of said tract as conveyed to Gerald A. Stevens, South 3 degrees 37 minutes 7 seconds West a distance of 1111.32 feet to a point in the centerline of Amerine Road (T-265), taken to be the southwesterly corner of said tract as conveyed to Gerald A. Stevens, taken to be the northeasterly corner of a tract as conveyed to Judy M. Rooker and recorded in Official Record Book 184, Page 154, passing a 3/4" outside diameter steel pipe found at a distance of 1093.43 feet;

thence with the centerline of said Amerine Road, taken to be the northerly line of said tract as conveyed to Judy M. Rooker for the next 15 calls:

1. North 81 degrees 37 minutes 50 seconds West a distance of 120.62 feet to a point; thence

- 2. North 86 degrees 12 minutes 42 seconds West a distance of 84.30 feet to a point; thence
- 3. North 88 degrees 50 minutes 37 seconds West a distance of 104.06 feet to a point; thence
- 4. North 74 degrees 49 minutes 49 seconds West a distance of 42.42 feet to a point; thence

5. North 54 degrees 25 minutes 26 seconds West a distance of 39.95 feet to a point; thence

6. North 33 degrees 15 minutes 31 seconds West a distance of 54.52 feet to a point; thence

7. North 21 degrees 55 minutes 38 seconds West a distance of 128.43 feet to a point; thence

8. North 27 degrees 53 minutes 24 seconds West a distance of 146.01 feet to a point; thence

9. North 16 degrees 2 minutes 46 seconds West a distance of 81.94 feet to a point; thence

10. North 6 degrees 6 minutes 20 seconds West a distance of 186.63 feet to a point; thence

11. North 12 degrees 46 minutes 13 seconds West a distance of 63.34 feet to a point; thence

12. North 42 degrees 10 minutes 2 seconds West a distance of 44.93 feet to a point; thence

13. North 72 degrees 57 minutes 25 seconds West a distance of 44.53 feet to a point; thence

14. South 89 degrees 37 minutes 56 seconds West a distance of 154.19 feet to a point; thence

15. North 86 degrees 21 minutes 51 seconds West a distance of 76.16 feet to a 3/4" outside diameter steel pipe found, taken to be the southeasterly corner of a tract as conveyed to Gould Bethel, Jr. Trustee and recorded in Official Record Book 397, Page 758;

thence leaving the centerline of said Amerine Road and with a line taken to be the easterly line of said tract as conveyed to Gould Bethel, Jr. Trustee, North 5 degrees 12 minutes 16 seconds East a distance of 1338.63 feet to an iron pin set, taken to be the northeasterly corner of said tract as conveyed to Gould Bethel, Jr. Trustee, taken to be in the southerly line of said tract as conveyed to Richard E. Davis, Trustee, passing a 3/4" outside diameter steel pipes found at a distances of 19.65 feet and 1264.16 feet;

thence with a line taken to be the southerly line of said tract as conveyed to Richard E. Davis, Trustee for the next 5 calls:

1. South 65 degrees 43 minutes 30 seconds East a distance of 166.26 feet to a 3/4" outside diameter steel pipe found; thence

2. South 76 degrees 26 minutes 22 seconds East a distance of 330.69 feet to a 3/4" outside diameter steel pipe found; thence

3. North 82 degrees 10 minutes 0 seconds East a distance of 186.78 feet to a 3/4" outside diameter steel pipe found; thence

4. South 83 degrees 45 minutes 40 seconds East a distance of 228.55 feet to a 3/4" outside diameter steel pipe found; thence

5. South 3 degrees 44 minutes 19 seconds West a distance of 157.85 feet to the **Point of Beginning** and containing 55.072 acres more or less, being 20.612 acres more or less in Parcel 010004640000 and being 34.460 acres more or less in Parcel 010004590300 and subject to all legal rights-of way, restrictions, reservations, zoning and easements of record.

All iron pins set are 5/8" steel rebar, 30 inches in length with a 1" diameter blue plastic cap stamped "Kinnison PS 8231".

All Deed Volumes and Official Record Books are referenced to the Hocking County Recorder's Office.

Bearings are based upon the South 3 degrees 38 minutes 13 seconds West line (NAD-83) of the east line of the Northeast Quarter of the Southeast Quarter of Section 34, Benton Township. All other bearings are from angles and distances as measured in the field and tied by GPS to the ODOT CORS stations.

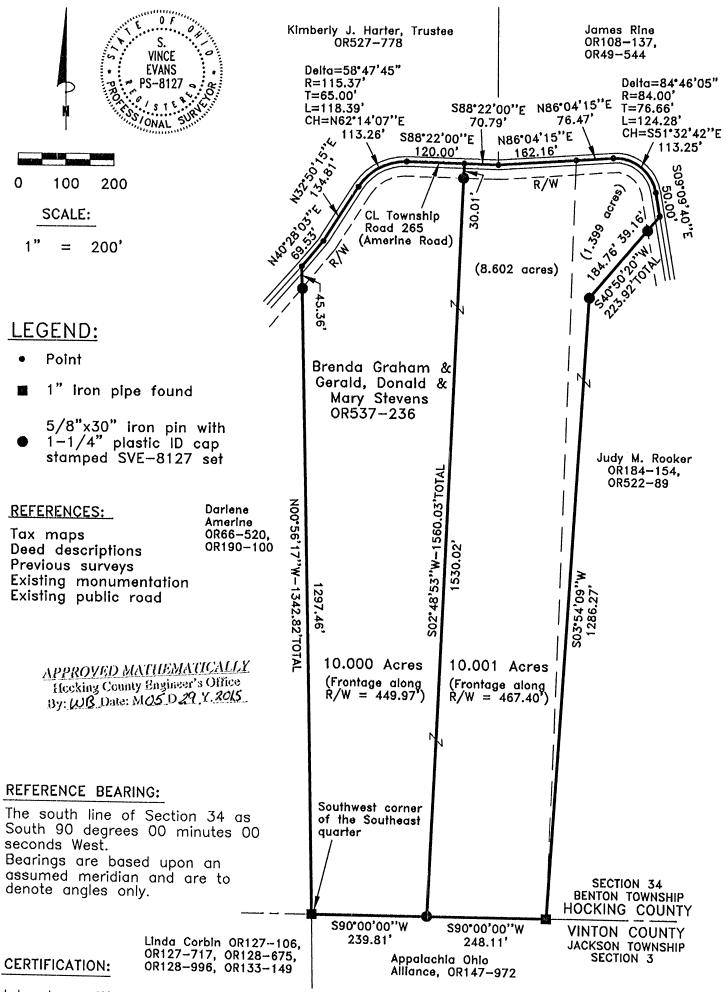
A survey of this property was completed on January 12, 2014 under the supervision of Michael A. Kinnison, Engineer and Surveyor, 218 E. 2nd Street, Wellston, Ohio. Registered Surveyor Number 8231.

APPROVED MATHEMATICALLY Hocking County Engineer's Office By: _/___ Date: M.C.LD.Z.LY.J.Y____ W B

(INNISON S-82 17/2014 Michael A. Kinnison, P.L.S. No. 8231 Dat

********************************** End of Description ***************************

Situated in Benton Township, Hocking County, Ohio; being part the Southeast quarter of Section 34, Township 11, Range 18.



I hereby certify that an actual survey was made under my supervision of the premises shown hereon on the 19th day of May, 2015 and that the plat is a correct representation of the premises as described by said survey.

5. Us hur Registered Surveyor No. 8127

Survey by:

S. Vince Evans Surveying - S. Vince Evans P.S. 8127 64103 Woodgeard Road, Creola, Ohio 45622 Phone (740) 380-3884 FAX (740) 596-5831

SURVEY DESCRIPTION OF A 10.000 ACRE TRACT

Situated in Benton Township, Hocking County, Ohio; being part of the Southeast quarter of Section 34, Township 11, Range 18; and being more particularly described as follows: Being part of a 18.603 acre tract as described in Volume OR537, Page 236, to Brenda Graham & Gerald, Donald & Mary Stevens.

Beginning at a 1" iron pipe found at the Southwest corner of the Southeast quarter;

Thence North 00 degrees 56 minutes 17 seconds West a distance of 1342.82 feet to a Point in the centerline of Township Road 265 (Amerine Road), passing a 5/8" iron pin set at a distance of 1297.46 feet;

Thence with the centerline of Township Road 265 (Amerine Road), the following bearings and distances:

1) North 40 degrees 28 minutes 03 seconds East a distance of 69.53 feet to a Point;

2) North 32 degrees 50 minutes 15 seconds East a distance of 134.81 feet to a Point;

3) Thence with a curve to the right, the following curve data: Delta = 58 degrees 47 minutes 45 seconds, Radius = 115.37', Tangent = 65.00', Length = 118.39', Chord = North 62 degrees 14 minutes 07 seconds East a distance of 113.26 feet to a Point;

4) South 88 degrees 22 minutes 00 seconds East a distance of 120.00 feet to a Point;

Thence leaving the centerline of Township Road 265 (Amerine Road), South 02 degrees 48 minutes 53 seconds West a distance of 1560.03 feet to a 5/8" iron pin set on the south line of Section 34, passing a 5/8" iron pin set at a distance of 30.01 feet;

Thence with the south line of Section 34, South 90 degrees 00 minutes 00 seconds West a distance of 239.81 feet, to the point of beginning and containing 10.000 acres, more or less, subject to any public or private easements of record.

The above 10.000 acre survey was based upon information obtained from tax maps, deed descriptions, previous surveys, existing monumentation, and an existing public road. The reference bearing for this survey is the south line of Section 34 as South 90 degrees 00 minutes 00 seconds West. Bearings are based upon an assumed meridian and are to denote angles only.

All iron pins set by this survey are 5/8" by 30" and are capped by a 1-1/4" plastic identification cap stamped "SVE-8127".

The above described property was surveyed by S. Vince Evans, Ohio Registered Surveyor No. 8127, on May 19, 2015.

5. hs his

S. Vince Evans, P. S. 8127

Survey by: S. Vince Evans Surveying S. Vince Evans, P. S. 8127 64103 Woodgeard Road Creola, Ohio 43138 Phone (740) 380-3884 FAX (740) 596-5831 S. VINCE EVANS PS-8127 S/ONAL SURF

APPROVED MATHEMATICALLY Hecking County Engineer's Office By: WB Date: M.O5 D.29 Y.2015

SURVEY DESCRIPTION OF A 10.001 ACRE TRACT

Situated in Benton Township, Hocking County, Ohio; being part of the Southeast quarter of Section 34, Township 11, Range 18; and being more particularly described as follows: Being part of a 18.603 acre tract as described in Volume OR537, Page 236, to Brenda Graham & Gerald, Donald & Mary Stevens; being part of a 21.003 acre tract as described in Volume OR184, Page 154 and Volume OR522, Page 89, to Judy M. Rooker.

Commencing at a 1" iron pipe found at the Southwest corner of the Southeast quarter;

Thence with the south line of Section 34, North 90 degrees 00 minutes 00 seconds East a distance of 239.81 feet to a 5/8" iron pin set and being the point of **Beginning** of the tract of land to be described;

Thence North 02 degrees 48 minutes 53 seconds East a distance of 1560.03 feet to a Point in the centerline of Township Road 265 (Amerine Road), passing a 5/8" iron pin set a distance of 1530.02 feet;

Thence with the centerline of Township Road 265 (Amerine Road), the following bearings and distances:

1) South 88 degrees 22 minutes 00 seconds East a distance of 70.79 feet to a Point;

2) North 86 degrees 04 minutes 15 seconds East a distance of 162.16 feet to a Point;

3) North 86 degrees 04 minutes 15 seconds East a distance of 76.47 feet to a Point;

4) Thence with a curve to the right, the following curve data: Delta = 84 degrees 46 minutes 05 seconds, Radius = 84.00', Tangent = 76.66', Length = 124.28', Chord = South 51 degrees 32 minutes 42 seconds East a distance of 113.25 feet to a Point;

5) South 09 degrees 09 minutes 04 seconds East a distance of 50.00 feet to a Point;

Thence leaving the centerline of Township Road 265 (Amerine Road), South 40 degrees 50 minutes 20 seconds West a distance of 223.92 feet to a 5/8" iron pin set, passing a 5/8" iron pin set at a distance of 39.16 feet;

Thence South 03 degrees 54 minutes 09 seconds West a distance of 1286.27 feet to a 1" iron pipe found on the south line of Section 34;

Thence with the south line of Section 34, South 90 degrees 00 minutes 00 seconds West a distance of 248.11 feet, to the point of beginning and containing 10.001 acres, more or less, subject to any public or private easements of record.

The above 10.001 acre survey was based upon information obtained from tax maps, deed descriptions, previous surveys, existing monumentation, and an existing public road. The reference bearing for this survey is the south line of Section 34 as South 90 degrees 00 minutes 00 seconds West. Bearings are based upon an assumed meridian and are to denote angles only.

All iron pins set by this survey are 5/8" by 30" and are capped by a 1-1/4" plastic identification cap stamped "SVE-8127".

The above described property was surveyed by S. Vince Evans, Ohio Registered Surveyor No. 8127, on May 19, 2015.

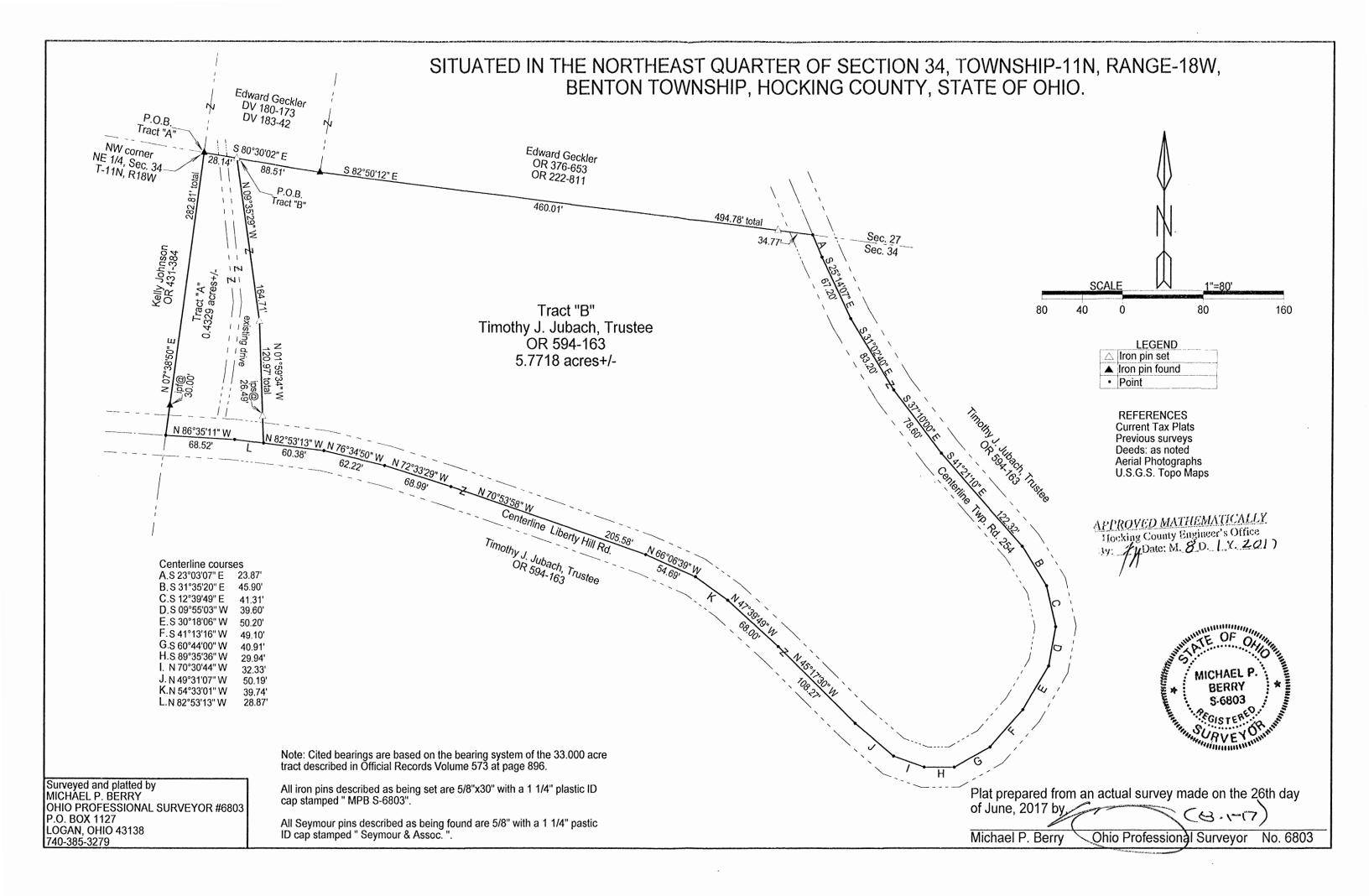
12 hus

Survey by: S. Vince Evans Surveying S. Vince Evans, P. S. 8127 64103 Woodgeard Road Creola, Ohio 43138 Phone (740) 380-3884 FAX (740) 596-5831

<u>APPROVED MATHEMATICALLY</u> Hocking County Engineer's Office By: WB Date: M.05 D.29 Y.2015



S. Vince Evans, P. S. 8127



DESCRIPTION OF 5.7718 ACRE TRACT

[•] Being a part of the tract of land described in Vol. 594, Pg. 163, Hocking County Official Records, situated in the NE ¼ of Sec. 34, Benton Twp., T-11N, R-18W, Hocking County, Ohio, and being more particularly described as follows;

Beginning at an iron pin set on the north line of Sec. 34 from which a Seymour pin found on the NW corner of the NE ¼ of Sec. 34 bears S 80 degrees 30' 02" E a distance of 28.14 ft.; Thence with said north section line the following two (2) courses:

- 1) S 80 degrees 30' 02" E a distance of 83.67 ft. to a Seymour pin found;
- S 82 degrees 50' 12" E, passing an iron pin set at 460.01 ft., going a total distance of 494.78 ft. to a point in the center of Twp. Rd. No 254 (Liberty Hill Rd.);

Thence with the centerline of said Twp. road the following twenty-two (22) courses:

- 1) S 23 degrees 03' 07" E a distance of 23.87 ft. to a point;
- 2) S 25 degrees 14' 07" E a distance of 67.20 ft. to a point;
- 3) S 31 degrees 02' 40" E a distance of 83.20 ft. to a point;
- 4) S 37 degrees 10' 00" E a distance of 78.60 ft. to a point;
- 5) S 41 degrees 21' 10" E a distance of 122.32 ft. to a point;
- 6) S 31 degrees 35' 20" E a distance of 45.90 ft. to a point;
- 7) S 12 degrees 49' 39" E a distance of 41.31 ft. to a point;
- 8) S 9 degrees 55' 03" W a distance of 39.60 ft. to a point;
- 9) S 30 degrees 18' 06" W a distance of 50.20 ft. to a point;
- 10) S 41 degrees 13' 16" W a distance of 49.10 ft. to a point;
- 11) S 60 degrees 44' 00" W a distance of 40.91 ft. to a point;
- 12) S 89 degrees 35' 36" W a distance of 29.94 ft. to a point;
- 13) N 70 degrees 30' 44" W a distance of 32.33 ft. to a point;
- 14) N 49 degrees 31' 07" W a distance of 50.19 ft. to a point;
- 15) N 45 degrees 17' 30" W a distance of 108.27 ft. to a point;
- 16) N 47 degrees 39' 49" W a distance of 68.00 ft. to a point;
- 17) N 54 degrees 33' 01" W a distance of 39.74 ft. to a point;
- 18) N 66 degrees 06' 39" W a distance of 54.69 ft. to a point;
- 19) N 70 degrees 53' 58" W a distance of 205.58 ft. to a point;
- 20) N 72 degrees 33' 29" W a distance of 68.99 ft. to a point;
- 21) N 76 degrees 34' 50" W a distance of 62.22 ft. to a point;
- 22) N 82 degrees 53' 13" W a distance of 60.38 ft. to a point;
- Thence leaving Twp. Rd. 254 and with new lines the following two (2) courses:
 - 1) N 1 degrees 59' 34" W, passing an iron pin set at 26.49 ft., going a total distance of 120.97 ft. to an iron pin set;
 - N 9 degrees 35' 29" W a distance of 164.71 ft. to the place of beginning, containing 5.7718 acres, more or less, and being subject to the right-of-way of Twp. Rd. 254 and all valid easements.

Cited bearings are based on the bearing system of the 33.000 Ac. tract described in O.R. Vol. 575, Pg. 896.

All iron pin s described as being set are 5/8" X 30" with a 1 ¹/₄" plastic I.D. cap stamped "M.P.B. S-6803".

All Seymour pins described as being found are 5/8" with a 1 ¼" plastic I.D. cap stamped "Seymour & Assoc.".

The above description is the result of an actual survey made by Michael P. Berry, Ohio Registered Surveyor No. 6803, on June 26, 2017.

APPROVED MATHEMATICALLY Hocking County Engineer's Office By: 4 Date: M. 2 D. 1 Y. 2011	ATE OF ON ON
sy: pp. Jac. M. 2	MICHAEL P. BERRY S.6803

(3-1-17) #6803 Michael P. Berry MURVENOR

DESCRIPTION OF 0.4329 ACRE TRACT

Being a part of the tract of land described in Vol. 594, Pg. 163, Hocking County Official Records, situated in the NE ¼ of Sec. 34, Benton Twp., T-11N, R-18W, Hocking County, Ohio, and being more particularly described as follows:

Beginning at a Seymour pin found on the NW corner of said NE ¼ of Sec. 34;

Thence, with the north line of said section, S 80 degrees 30' 02" E a distance of 28.14 ft. to an iron pin set;

Thence leaving said section line and with new lines the following two (2) courses:

- 1) S 9 degrees 35' 29" E a distance of 164.71 ft. to an iron pin set;
- 2) S 1 degrees 59' 34" E, passing an iron pin set at 94.48 ft., going a total distance of 120.97 ft. to a point in the center of Twp. Rd. No. 254 (Liberty Hill Rd.);

Thence with the centerline of said Twp. road the following two (2) courses:

- 1) N 82 degrees 53' 13" W a distance of 28.87 ft. to a point;
- 2) N 86 degrees 35' 11" W a distance of 68.52 ft. to a point on the west line of the NE ¼ of Sec. 34;

Thence, leaving Twp. Rd. No. 254 and with said west line, N 7 degrees 38' 50" E, passing a Seymour pin found at 30.00 ft., going a total distance of 282.81 ft. to the place of beginning, containing 0.4329 acres, more or less, and being subject to the right-of-way of Twp. Rd. 254 and all valid easements.

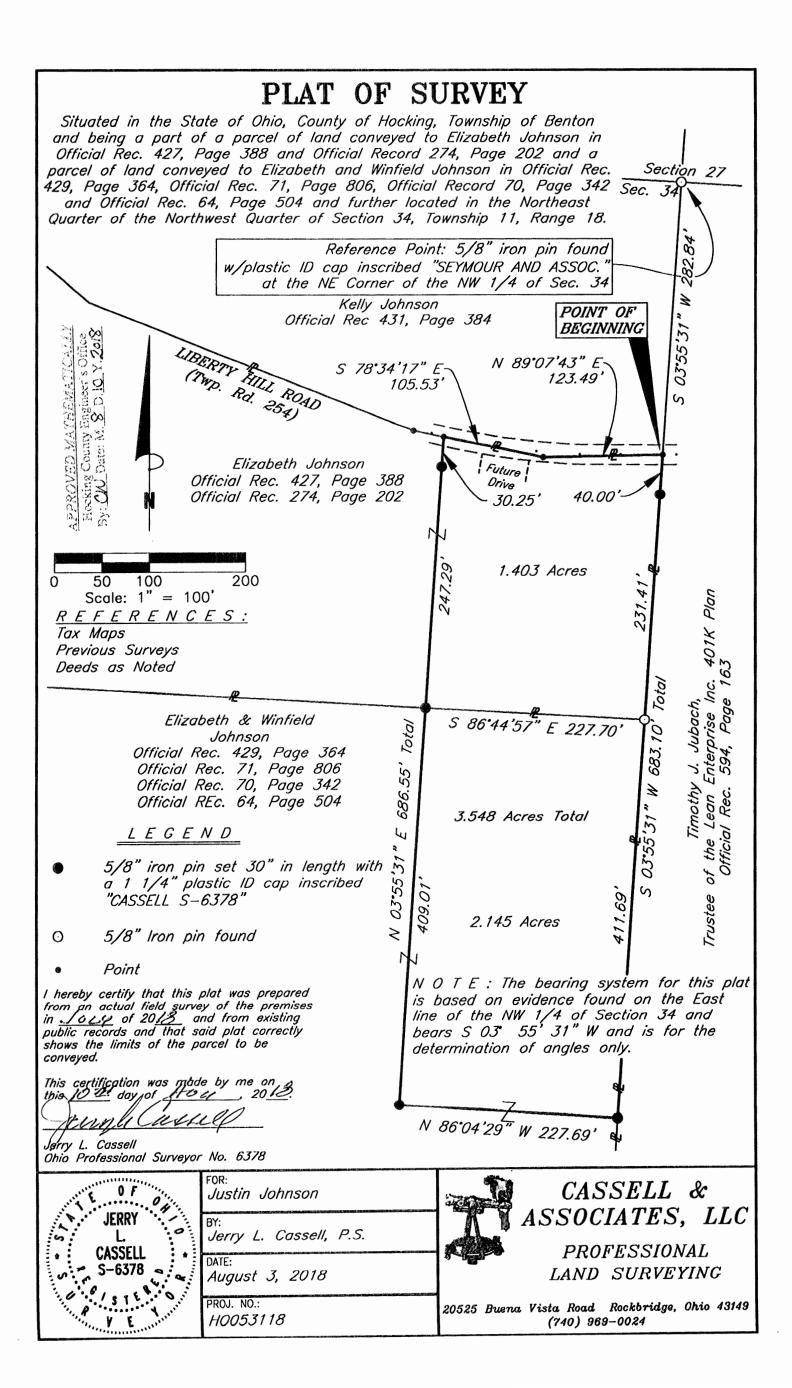
Cited bearings are based on the bearing system of the 33.000 Ac. tract described in O.R. Vol. 573, Pg. 896.

All iron pins described as being set are 5/8" X 30" with a 1 ¹/₄" plastic I.D. cap stamped "M.P.B. S-6803".

All Seymour pins described as being found are 5/8" with 1 ¼" plastic I.D. cap stamped "Seymour & Assoc.".

The above description is the result of an actual survey made by Michael P. Berry, Ohio Registered Surveyor No. 6803, On June 26, 2017.

APPROVED MATHEMATICALLY Hocking County Engineer's Office by: hDate: M. & D. L.Y. 2017 (3.1-17)#6803 Michael P. Berry mmmmmm OF "Humannunun MICHAEL I BERRY S-6803 URVE



DESCRIPTION OF A 1.403 ACRE PARCEL

Situated in the State of Ohio, County of Hocking, Township of Benton and being a part of a parcel of land conveyed to Elizabeth Johnson (hereinafter referred to as "Grantor") in Official Record 427, Page 388 and Official Record 274, Page 202 and located in the Northeast Quarter of the Northwest Quarter of Section 34, Township 11, Range 18 and being more particularly described as follows:

Commencing for reference at a 5/8 inch iron pin found with a plastic identification cap inscribed "SEYMOUR AND ASSOC.", said iron pin being Northeast corner of the Northwest Quarter of Section 34, Township 11, Range 18:

Thence S 03° 55' 31" W along the East line of the Northwest Quarter of Section 34 a distance of 282.84 feet to a point in the center of Liberty Hill Road (Township Road 254), said point being the Southeasterly property corner of a parcel of land conveyed to Kelly Johnson in Official Record 431, Page 384, the Northwesterly property corner of a parcel of land conveyed to Timothy J. Jubach, Trustee of the Lean Enterprise Inc. 401K Plan in Official Record 594, Page 163, the Northeasterly property corner of the Grantor and the **TRUE POINT OF BEGINNING** for the parcel described herein;

Thence continuing S 03° 55' 31" W along the East line of the Northwest Quarter of Section 34, the Grantor's Easterly property line and the Westerly property line of the aforementioned Jubach parcel a distance of 271.41 feet to a 5/8 inch iron pin found (passing an iron pin set at 40.00 feet), said iron pin being the Grantor's Southeasterly property corner and the Northeasterly property corner of a parcel of land conveyed to Elizabeth and Winfield Johnson in Official Record 429, Page 364, Official Record 71, Page 806, Official Record 70, Page 342, and Official Record 64, Page 504;

Thence N 86° 44' 57" W along the Grantor's Southerly property line and the Northerly property line of the aforementioned Elizabeth and Winfield Johnson a distance of 227.70 feet to an iron pin set;

Thence N 03° 55' 31" E through the Grantor's lands a distance of 277.54 feet to a point in the center of Liberty Hill Road (passing an iron pin set at 247.29 feet), said point being on the Southerly property line of the aforementioned Kelly Johnson parcel;

Thence along the Grantor's Northerly property line and the Southerly property line of the aforementioned Kelly Johnson parcel the following two (2) courses:


1) S 78° 34' 17" E a distance of 105.53 feet to a point;

2) N 89°07' 43" E a distance of 123.49 feet to the point of beginning, containing 1.403 acres, more or less, and subject to all legal easements and rights of way of record.

All iron pins set are 5/8-inch iron pins 30" in length with a 1 ¼" plastic identification cap inscribed "CASSELL S-6378."

The bearing system for this description is based on evidence found on the East line of the Northwest Quarter of Section 34 and bears S 03° 55' 31" W and is for the determination of angles only.

This description was prepared on August 3, 2018 by Jerry L. Cassell, Ohio Professional Surveyor No. 6378 and is based on an actual field survey of the premises in July of 2018 and existing public records.



DESCRIPTION OF A 2.145 ACRE PARCEL

Situated in the State of Ohio, County of Hocking, Township of Benton and being a part of a parcel of land conveyed to Elizabeth and Winfield Johnson (hereinafter referred to as "Grantor") in Official Record 429, Page 364, Official Record 71, Page 806, Official Record 70, Page 342, and Official Record 64, Page 504 and located in the Northeast Quarter of the Northwest Quarter of Section 34, Township 11, Range 18 and being more particularly described as follows:

Commencing for reference at a 5/8 inch iron pin found with a plastic identification cap inscribed "SEYMOUR AND ASSOC.", said iron pin being Northeast corner of the Northwest Quarter of Section 34, Township 11, Range 18:

Thence S 03° 55' 31" W along the East line of the Northwest Quarter of Section 34 a distance of 554.25 feet to a 5/8 inch iron found, said iron pin being the Southeasterly property corner of a parcel of land conveyed to Elizabeth Johnson in Official Record 427, Page 388 and Official Record 274, Page 202, the Westerly property line of a parcel of land conveyed to Timothy J. Jubach, Trustee of the Lean Enterprise Inc. 401K Plan in Official Record 594, Page 163, the Northeasterly property corner of the Grantor and the **TRUE POINT OF BEGINNING** for the parcel described herein;

Thence continuing S 03°55'31" W along the East line of the Northwest Quarter of Section 34, the Grantor's Easterly property line and the Westerly property line of the aforementioned Jubach parcel a distance of 411.69 feet to an iron pin set;

Thence through the Grantor's lands the following two (2) courses:


- 1) N 86°04' 29" W a distance of 227.69 feet to an iron pin set;
- N 03° 55' 31" E a distance of 409.01 feet to an iron pin set, said iron pin being on the Grantor's Northerly property line and the Southerly property line of the aforementioned Elizabeth Johnson parcel;

Thence S 86° 44' 57" E along the Grantor's Northerly property line and the Southerly property line of the aforementioned Elizabeth Johnson parcel a distance of 227.70 feet to the point of beginning, containing 2.145 acres, more or less, and subject to all legal easements and rights of way of record.

All iron pins set are 5/8-inch iron pins 30" in length with a 1 ¼" plastic identification cap inscribed "CASSELL S-6378."

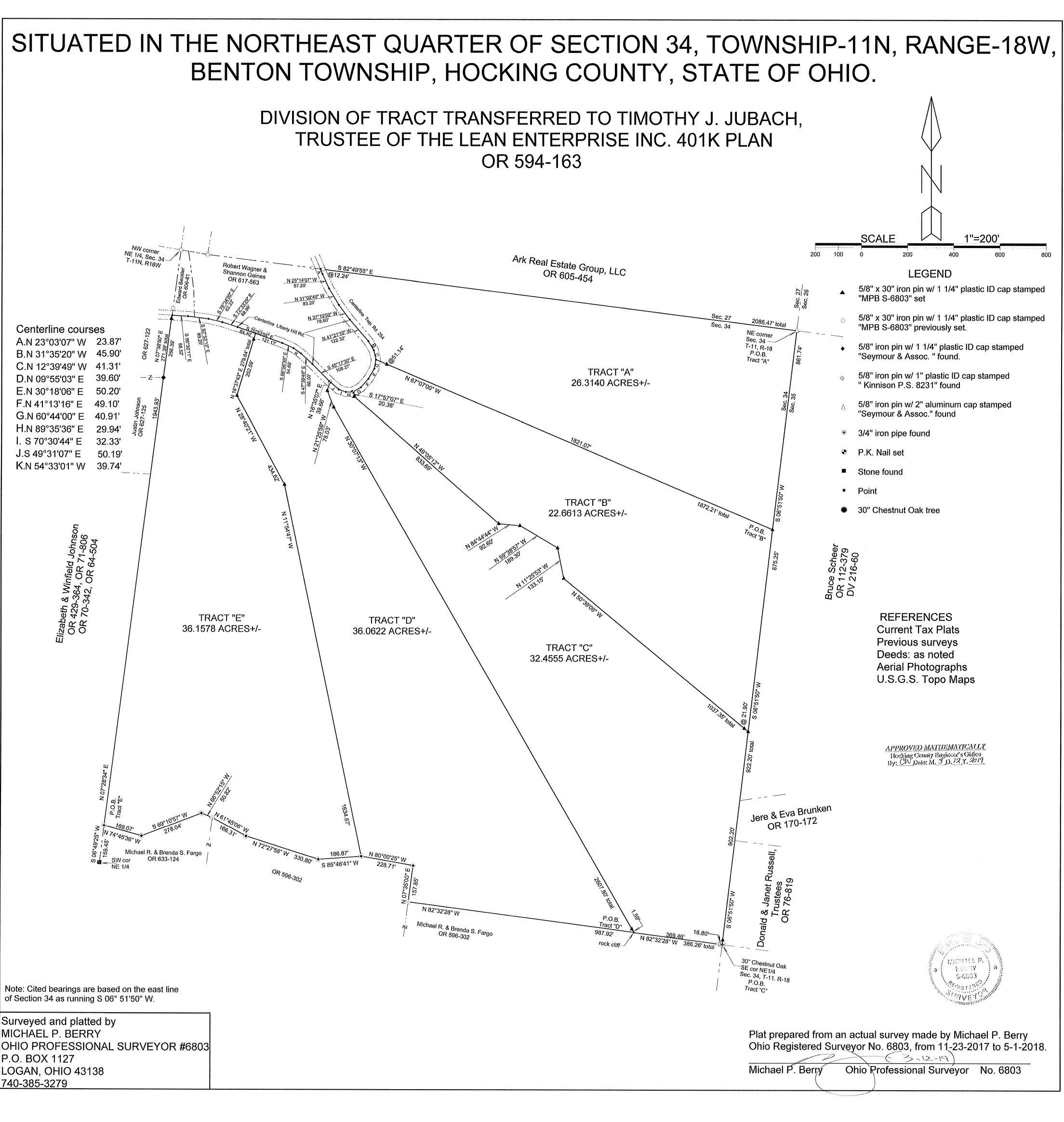
The bearing system for this description is based on evidence found on the East line of the Northwest Quarter of Section 34 and bears S 03° 55' 31" W and is for the determination of angles only.

This description was prepared on August 3, 2018 by Jerry L. Cassell, Ohio Professional Surveyor No. 6378 and is based on an actual field survey of the premises in July of 2018 and existing public records.



APPROVED MATHEMATICALLY Hocking County Engineer's Office By: CW Date: M. & D. 10 Y. 2018

Cassell, P.S. llerry



DESCRIPTION OF 26.3140 ACRE TRACT

TRACT "A":

Being a part of the tract of land described in Vol. 594, Pg. 163, Hocking County Official Records, situated in the NE ¼ of Sec. 34, Benton Twp., T-11N, R-18W, Hocking County, Ohio, and being more particularly described as follows:

Beginning at a 5/8" iron pin with a 2" aluminum I.D. cap stamped "Seymour & Assoc." found on the NE corner of Sec. 34;

Thence, with the east line of said section, S 6 degrees 51' 50" W a distance of 861.74 ft. to an iron pin set;

Thence leaving said section line and with a new line, N 67 degrees 07' 00" W, passing an iron pin set at 1821.07 ft., going a total distance of 1872.21 ft. to a point in the center of Twp. Rd. No 254 (Liberty Hill Rd.);

Thence with the centerline of said Twp. road the following seven (7) courses:

1) N 12 degrees 39' 49" W a distance of 41.31 ft. to a point;

2) N 31 degrees 35' 20" W a distance of 45.90 ft. to a point;

3) N 41 degrees 21' 10" W a distance of 122.32 ft. to a point;

4) N 37 degrees 10' 00" W a distance of 78.60 ft. to a point;

5) N 31 degrees 02' 40" W a distance of 83.20 ft. to a point;


6) N 25 degrees 14' 07" W a distance of 67.20 ft. to a point;

7) N 23 degrees 03' 07" W a distance of 23.87 ft. to a point on the north line of Sec. 34; Thence, leaving Twp. Rd. 254 and with said north section line, S 82 degrees 49' 55" E, passing an iron pin previously set at 12.24 ft., going a total distance of 2086.47 ft. to the place of beginning, containing 26.3140 acres, more or less, being subject to the right-of-way of Twp. Rd. 254 and all valid easements.

Cited bearings are based on the east line of Sec. 34 as running S 6 degrees 51' 50" W. All iron pins described as being set or previously set are 5/8" X 30" with a 1 ¹/₄" plastic I.D. cap stamped "M.P.B. S-6803".

The above description is the result of an actual survey made by Michael P. Berry, Ohio Registered Surveyor No. 6803, from 11-23-2017 to 5-1-2018.

APPROVED MATHEMATICALLY Hocking County Engineer's Office By: <u>CW</u> Date: M. <u>3</u> D.12 Y. 2011



DESCRIPTION OF 22.6613 ACRE TRACT

TRACT "B":

Being a part of the tract of land described in Vol. 594, Pg. 163, Hocking County, Official Records, situated in the NE ¼ of Sec. 34, Benton Twp., T-11N, R-18W, Hocking County, Ohio, and being more particularly described as follows:

Beginning at an iron pin set on the east line of Sec. 34 from which a 5/8" iron pin with a 2" aluminum I.D. cap stamped "Seymour & Assoc." found on the NE corner of said section bears N 6 degrees 51' 50" E a distance of 861.74 ft.;

Thence, with said east line section line, S 6 degrees 51' 50" W a distance of 875.25 ft. to an iron pin set;

Thence leaving said section line and with new lines the following six (6) courses:

- N 50 degrees 39' 09" W, passing an iron pin set at 21.90 ft., going a total distance of 1037.35 ft. to an iron pin set;
 N 11 1
- 2) N 11 degrees 25' 53" W a distance of 133.15 ft. to an iron pin set;
- 3) N 59 degrees 38' 57" W a distance of 189.30 ft. to an iron pin set;
- 4) N 84 degrees 44' 44" W a distance of 92.60 ft. to an iron pin set;
- 5) N 49 degrees 05' 12" W a distance of 833.69 ft. to an iron pin set;
- 6) N 17 degrees 57' 07" W a distance of 20.38 ft. to a P.K. nail set in the center of Twp. Rd. No.254 (Liberty Hill Rd.);

Thence with the centerline of said Twp. road the following four (4) courses:


- 1) N 60 degrees 44' 00" E a distance of 40.91 ft. to a point;
- 2) N 41 degrees 13' 16" E a distance of 49.10 ft. to a point;
- 3) N 30 degrees 18' 06" E a distance of 50.20 ft. to a point;
- 4) N 9 degrees 55' 03" E a distance of 39.60 ft. to a point;

Thence, leaving Twp. Rd. 254 and with a new line, S 67 degrees 07' 00" E, passing an iron pin set at 51.14 ft., going a total distance of 1872.21 ft. to the place of beginning, containing 22.6613 acres, more or less, and being subject to the right-of-way of Twp. Rd. 254 and all valid easements.

Cited bearings are based on the east line of Sec. 34 as running S 6 degrees 51' 50" W. All iron pins described as being set are 5/8" X 30" with a 1 ¼" plastic I.D. cap stamped "M.P.B. S-6803".

The above description is the result of an actual survey made by Michael P. Berry, Ohio Registered Surveyor No. 6803, from 11-23-2017 to 5-1-2018.

APPROVED MATHEMATICALLY Hocking County Engineer's Office By: CW Date: M. 3 D. 12, Y. 2019



DESCRIPTION OF 32.4555 ACRE TRACT

TRACT "C":

Being a part of the tract of land described in Vol. 594, Pg. 163, Hocking County Official Records, situated in the NE ¼ of Sec. 34, Benton Twp., T-11N, R-18W, Hocking County, Ohio, and being more particularly described as follows:

Beginning at a 30" Chestnut Oak tree found on the SE corner of said NE 1/4;

Thence, with the south line of said NE ¹/₄, N 82 degrees 32' 28" W, passing a 5/8" iron pin found with a 1" plastic I.D. cap stamped "Kinnison P.S. 8231" at 16.80 ft., going a total distance of 386.26 ft. to a point on a rock cliff;

- Thence leaving the south line of the NE $\frac{1}{4}$ and with new lines the following three (3) courses:
 - 1) N 30 degrees 07' 13" W, passing an iron pin set at 1.59 ft., going total distance of 2607.80 ft. to iron pin set;
 - 2) N 21 degrees 25' 58" W a distance of 78.03 ft. to an iron pin set;
 - 3) N 16 degrees 35' 07" E a distance of 39.66 ft. to a P.K. nail set in the center of Twp. Rd. No. 254 (Liberty Hill Rd.);

Thence with the centerline of said Twp. road the following three (3) courses:

- 1) S 49 degrees 31' 07" E a distance of 50.19 ft. to a point;
- 2) S 70 degrees 30' 44" E a distance of 32.33 ft. to a point;

3) N 89 degrees 35' 36" E a distance of 29.94 ft. to a P.K. nail set;

Thence leaving Twp. Rd. 254 and with new lines the following six (6) courses:

- 1) S 17 degrees 57' 07" E a distance of 20.38 ft. to an iron pin set;
- 2) S 49 degrees 05' 12" E a distance of 833.69 ft. to an iron pin set;
- 3) S 84 degrees 44' 44" E a distance of 92.60 ft. to an iron pin set;
- 4) S 59 degrees 38' 57" E a distance of 189.30 ft. to an iron pin set;
- 5) S 11 degrees 25' 53" E a distance of 133.15 ft. to an iron pin set;
- 6) S 50 degrees 39' 09" E, passing an iron pin set at 1015.45 ft., going a total distance of 1037.35 ft. to an iron pin set on the east line of the NE ¼ of Sec. 34;


Thence, with said east line S 6 degrees 51' 50" W, passing an iron pin set at 902.20 ft., going a total distance of 922.20 ft. to the place of beginning, containing 32.4555 acres, more or less, and being subject to the right-of-way of Twp. Rd. 254 and all valid easements.

Cited bearings are based on the east line of Sec. 34 as running S 6 degrees 51' 50" W.

All iron pins described as being set are 5/8" X 30" with a 1 ¹/₄" plastic I.D. cap stamped "M.P.B. S-6803".

The above description is the result of an actual survey made by Michael P. Berry, Ohio Registered Surveyor No. 6803, from 11-23-17 to 5-1-18.

APPROYED MATHEMATICALLY Hocking County Engineer's Office By: <u>CHU</u>Date: M. <u>3</u> D. <u>12</u> Y.2019



DESCRIPTION OF 36.0622 ACRE TRACT

TRACT "D":

Being a part of the tract of land described in Vol. 594, Pg. 163, Hocking County Official Records, situated in the NE ¼ of Sec. 34, Benton Twp., T-11N, R-18W, Hocking County, Ohio, and being more particularly described as follows:

Beginning at a point on a rock cliff on the south line of said NE ¹/₄ from which the SE corner of said quarter section bears S 82 degrees 32' 28" E a distance of 386.26 ft.;

Thence, with the south line of NE $\frac{1}{4}$, N 82 degrees 32' 28" W a distance of 987.92 ft. to Kinnison pin found on the SE corner of the SW $\frac{1}{4}$ of the NE $\frac{1}{4}$ of Sec. 34;

Thence leaving the south line of the NE ¹/₄ and with part of the northerly boundary of the 55.072 Ac. tract described in O.R. Vol. 596, Pg. 302, the following two (2) courses:

1) N 7 degrees 35' 00" E a distance of 157.85 ft. to a ³/₄" iron pipe found;

2) N 80 degrees 00' 25" W a distance of 228.71 ft. to a ³/₄" iron pipe found;

Thence, with new lines the following three (3) courses:

- 1) N 11 degrees 54' 47" W a distance of 1634.67 ft. to an iron pin set;
- 2) N 28 degrees 40' 21" W a distance of 434.62 ft. to an iron pin set;
- N 16 degrees 37' 43" E, passing an iron pin set at 252.59 ft., going a total distance of 279.64 ft. to a point in the center of Twp. Rd. 254 (Liberty Hill Rd.);

Thence with the centerline of said Twp. road the following five (5) courses:

- 1) S 70 degrees 53'58" E a distance of 121.17 ft. to a point;
- 2) S 66 degrees 06' 39" E a distance of 54.69 ft. to a point;
- 3) S 54 degrees 33' 01" E a distance of 39.74 ft. to a point;
- 4) S 47 degrees 39' 49" E a distance of 68.00 ft. to a point;

5) S 45 degrees 17' 30" E a distance of 108.27 ft. to a P.K. nail set;

Thence leaving Twp. Rd. 254 and with new lines the following three (3) courses:

- 1) S 16 degrees 35' 07" W a distance of 39.66 ft. to an iron pin set;
- 2) S 21 degrees 25' 58" E a distance of 78.03 ft. to an iron pin set;
- 3) S 30 degrees 07' 13" E, passing an iron pin set at 2606.21 ft., going a total distance of 2607.80 ft. to the place of beginning, containing 36.0622 acres, more or less, and being subject to the right-of-way of Twp. Rd. 254 and all valid easements.


Cited bearings are based on the east line of the NE $\frac{1}{4}$ of Sec. 34 as running S 6 degrees 51' 50" W.

All iron pins described as being set are 5/8" X 30" with a 1 ¹/₄" plastic I.D. cap stamped "M.P.B. S-6803".

All Kinnison pins described as being found are 5/8" with a 1" plastic I.D. cap stamped "Kinnison P.S. 8231".

The above description is the result of an actual survey made by Michael P. Berry, Ohio Registered Surveyor No. 6803, from Nov. 23, 2017, to May 1, 2018.

APPROVED MATHEMATICALLY flocking County Bagiceer's Office By: CW Date: M. 3 D.12 Y. 2019



DESCRIPTION OF 36.1578 ACRE TRACT

TRACT "E":

Being a part of the tract of land described in Vol. 594, Pg. 163, Hocking County Official Records, situated in the NE 1/4 of Sec. 34, Benton Twp., T-11N, R-18W, Hocking County, Ohio, and being more particularly described as follows:

Beginning at a ³/₄" iron pipe found on the west line of said NE ¹/₄ from which a stone monument found on the SW corner of said NE 1/4 bears S 6 degrees 49' 25" W a distance of 159.45 ft.

Thence with the west line of the NE ¹/₄ the following two (2) courses:

- 1) N 7 degrees 28' 34" E a distance of 1943.93 ft. to a Seymour pin found;
- 2) N 7 degrees 38' 50" E, passing an iron pin set at 256.39 ft., going a total distance of 271.39 ft. to a point in the center of Twp Rd. No 254 (Liberty Hill Rd.);
- Thence with the centerline of said Twp. road the following five (5) courses:
 - 1) S 86 degrees 35' 11" E a distance of 68.52 ft. to a point;
 - 2) S 82 degrees 53' 13" E a distance of 89.25 ft. to a point;
 - 3) S 76 degrees 34' 50" E a distance of 62.22 ft. to a point;
 - 4) S 72 degrees 33' 29" E a distance of 68.99 ft. to a point;

5) S 70 degrees 53' 58" E a distance of 84.40 ft. to a point;

Thence leaving Twp. Rd. 254 and with new lines the following three (3) courses:

- 1) S 16 degrees 37' 43" W, passing an iron pin set at 27.05 ft., going a total distance of 279.64 ft. to an iron pin set;
- 2) S 28 degrees 40' 21" E a distance of 434.62 ft. to an iron pin set;
 3) S 11 degrees 54' 47" E a distance of 1634.67 ft. to a ³/₄" iron pipe found on the north boundary of the 55.072 Ac. tract described in O.R. Vol. 596, Pg. 302;

Thence with the north line of said tract the following three (3) courses:

- 1) S 85 degrees 46' 41" W a distance of 186.87 ft. to a ³/₄" iron pipe found;
- 2) N 72 degrees 27' 58" W a distance of 330.80 ft. to a ³/₄" iron pipe found;
- 3) N 61 degrees 45' 06" W a distance of 166.31 ft. to a 5/8" iron pin with a 1" plastic I.D. cap stamped "Kinnison P.S. 8231" found on the NW corner of said 55.072 Ac. tract:

Thence with the north boundary of the 13.156 Ac. tract described in O.R. 633, Pg. 124, the following three (3) courses:

- 1) N 66 degrees 52' 15" W a distance of 50.82 ft. to a ³/₄" iron pipe found;
- 2) S 69 degrees 10' 57" W a distance of 278.04 ft. to a ³/₄" iron pipe found;
- 3) N 74 degrees 45' 36" W a distance of 169.07 ft. to the place of beginning, containing 36.1578 acres, more or less, and being subject to the right-of-way of Twp. Rd. 254 and all valid easements.

Cited bearings are based on the east line of the NE ¼ of Sec. 34 as running S 6 degrees 51' 50" W.

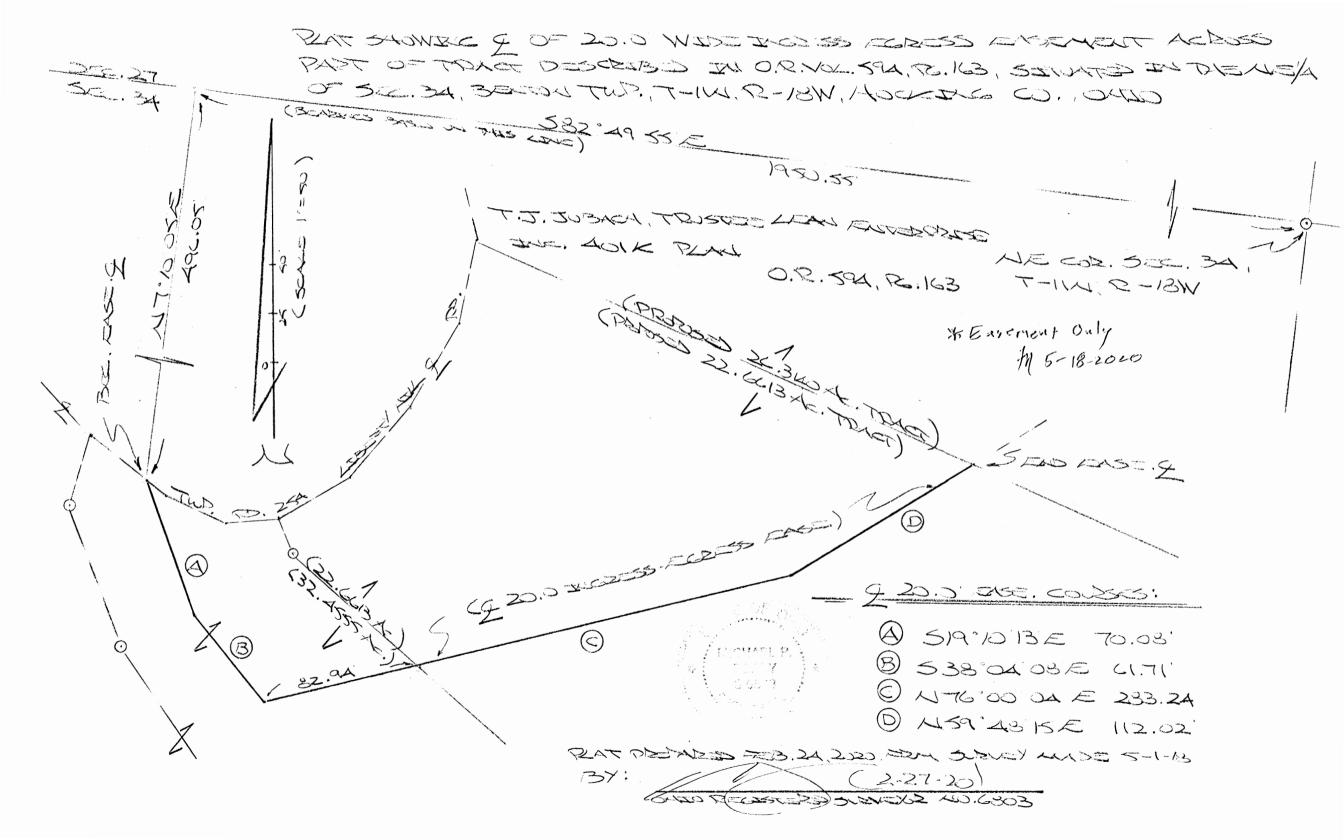
All iron pins described as being set are 5/8" X 30" with a 1 1/4" plastic I.D. cap stamped "M.P.B. S-6803".

All Seymour pins described as being found are 5/8" with a 1 ¹/₄" plastic I.D. cap stamped "Seymour & Assoc.".

The above description is the result of an actual survey made by Michael P. Berry, Ohio Registered Surveyor No. 6803, from Nov. 23, 2017 to May 1, 2018.

> APPROVED MATHEMATICALLY Hocking County Engineer's Office By: CM Date: M. 3 D. R.Y. 2019

MICHAEL P. BERRY * S-6803)
Michael P. Berry #6803	-



DESCRIPTION OF EASEMENT CENTERLINE

Being a 20.0 ft. wide easement for the purpose of ingress and egress across part of a tract of land described in Vol. 594, Pg. 163, Hocking County Official Records, situated in the NE ¼ of Sec. 34, Benton Twp., T-11N, R-18W, Hocking County, Ohio. The centerline of said easement is described as follows:

Beginning at a point in the centerline of Twp. Rd. 254 (Liberty Hill Rd.) from which the NE corner of Sec. 34 bears N 7 degrees 10' 05" E a distance of 496.05 ft. and S 82 degrees 49' 55" E a distance of 1950.55 ft.;

Thence with the centerline of an existing private roadway the following four (4) courses:

- 1) S 19 degrees 10' 13" E a distance of 70.08 ft. to a point;
- 2) S 38 degrees 04' 08" E a distance of 61.71 ft. to a point;
- 3) N 76 degrees 00' 04" E, passing a point on the southerly line of a proposed 22.6613 Ac. tract at 82.94 ft., going a total distance of 283.24 ft. to a point;
- 4) N 59 degrees 48' 15" E a distance of 112.02 ft. to a point of termination on the south line of a proposed 26.3140 Ac. tract;

Cited bearings are based on the north line of Sec. 34 as running S 82 degrees 49' 55" E.

The above description was prepared on Feb. 24, 2020, from a survey made May 1, 2018, by Michael P. Berry, Ohio Registered Surveyor No. 6803.

Easement Only . 11 5-13-2.020

2-27-#6803 Michael P. Berry