SURVEY PLAT OF 3.295 ACRE TRACT FOR ROD SCOTT BENTON 35

Situated in Benton Township, Hocking County, Ohio; being part of the South half of the Southeast quarter of Section 35, Township 11, Range 18, COUNTY ROAD 263 (POTTER RIDGE ROAD)

N89°30'40"E-144.78'3

N89°30'40"E-144.78'3

SOUTHEAST CORNER OF A 92-ALRE TRACT
OWNED BY MARILYN
STRAYER

N89°30'40"E-2376.81'

N89°30'40"E-2376.81'

SOUTHEAST CORNER OF THE
SOUTHEAST QUARTER OF THE
SOUTHEAST QUARTER OF SECTION 35.

WAYNE A.

SHAR ON I.

985.

`, ≯

3.20

5

(n

S

OCKER

185-714

3.295 AC.

5

2.

4

:

4.03.00

0

RALPH & PAUL SMITH

SOUTHWEST COR-NER OF A 22.0276 ACRE TRACT OWNED BY ALICESMITH

SCALE 1" = 100'

LEGEND

- $\Theta$  5/8" Iron pin previously set
- Iron pin found
- o 5/8" Iron pin with 1¼" plastic I.D. cap set

\* \* \* Fence line

REFERENCES

Tax maps
Deed descriptions
Previous surveys
Existing monumentation
Existing fence lines
Existing public road

REFERENCE BEARING

North line of the Southeast quarter of the Southeast quarter of Section 35 as North 89°30'40" East.

I hereby certify that an actual survey was made under my supervision of the premises shown hereon on the 10th day of March, 1986 and that the plat is a correct representation of the premises as described by said survey.

Registered Surveyor No. 6344

CONDITIONAL APPROVAL/TRANSFER-Not to be used as separate building sita or transferred as an independent parcel in the future without Planning Commission and/orheaith Dept. approval.

LARRY P.
GERSTINER
S-6344
GOVENNMENT

Survey by:

EARTH WCRKS - Surveying, Engineering & Construction 119 West Main Street, Logan, Ohio 43138 385-4260

Situated in Benton Township, Hocking County, Ohio; being part of the South half of the Southeast quarter of Section 35, Township 11, Range 18; and being more particularly described as follows:

Commencing for reference at a 5/8" iron pin previously set at the Northwest corner of the Southeast quarter of the Southeast quarter of said Section 35, from which a 5/8" iron pin found in the center of County Road 263, Potter Ridge Road, and located at the Southwest corner of a 22.0276 acre tract owned by Alice Smith bears North 89 degrees 30 minutes 40 seconds. East at a distance of 2376.81 feet and a 1/2" iron pin found at the Southeast corner of a 92 acre tract owned by Marilyn Strayer bears South 89 degrees 09 minutes 40 seconds West at a distance of 1935.51 feet; thence South 0 degrees 46 minutes 40 seconds East a distance of 410.00 feet to a 5/8" iron pin previously set and being the point of Beginning of the tract of land to be described; thence South 3 degrees 53 minutes 20 seconds West a distance of 385.21 feet to a 5/8" iron pin set on a fence line at the Hocking-Vinton line; thence with said fence line and county line South 89 degrees 52 minutes 00 seconds West a distance of 147.48 feet to a 5/8" iron pin set; thence leaving said fence line and county line North 4 degree 03 minutes 00 seconds East a distance of 984.52 feet to a 5/8" iron pin set; thence North 89 degrees 30 minutes 40 seconds East a distance of 144.78 feet to the point of beginning containing 3.295 acres more or less, subject to any private easements of record.

The above 3.295 acre survey is intended to describe part of the fourth tract of land as deeded to Wayne A. and Sharon I. Ocker, deed reference Volume 185, Page 714, Hocking County Recorder's Office. This survey was based upon information obtained from tax maps, deed descriptions, previous surveys, existing monumentation, existing fence lines, and an existing public road. The reference bearing for this survey is the North line of the Southeast quarter of Section 35 as North 89 degrees 30 minutes 40 seconds East. All iron pin set by this survey or previously set by a December 23, 1985 survey are capped by a 1-1/4" plastic identification cap. The above described property was surveyed by Larry P. Gerstner, Ohio Registered Surveyor No. 6344, on March 10, 1986.



Survey by:
EARTH WORKS - Surveying, Engineering, and Construction
119 West Main Street, Logan, Ohio 43138 385-4260

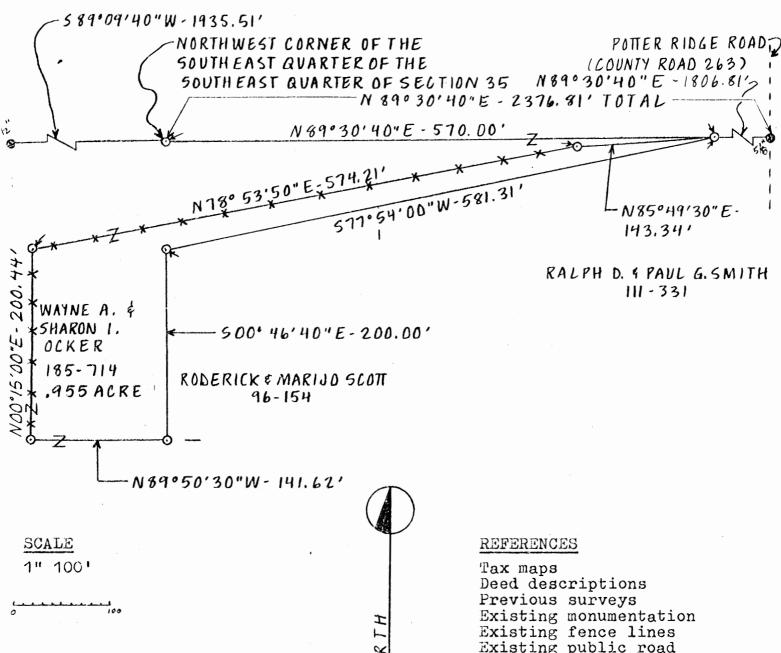
Approved - Mathematically
Hocking County Engineer's office
By 77 Autoto 3-11-86

CONDITIONAL APPROVAL/TRANSFER-Not to be used as separate building site or transferred as an independent parcel in the future without Planning Commission and/cr health Dept. approval.

ACRE TRACT FOR ROD SCOTT BENTON 35 SURVEY PLAT

Situated in Benton Township, ng County, Ohio; being part of the South Section 35, Township 11, Range 18. half of the Southeast quarter c

1955Az



### LEGEND

- ⊙ 5/8" Iron pin with 1½" plastic I.D. cap set
- Iron pin found

-X-X-Fence line

Existing public road

### REFERENCE BEARING

North line of the Southeast quarter of the Southeast quarter of Section 35 as North 89°30'40" East.

I hereby certify that an actual survey was made under my supervision of the premises shown hereon on the 23d day of December 1985 and that the plat is a correct representation of the premises as described by said survey.



Approved - Mathematically \* Hocking County Engineer's office By PV Date 12-13-85

Y CONDITIONAL APPROVAL/TRANSFER-Not to be used as separate building site cr transferred as an independent parcel in the future without Planning Commission and/ci health Dept. approval.

Registered Surveyor No. 6344

Survey by:

EARTH WORKS - Surveying, Engineering & Construction 119 West Main Street, Logan, Ohio 43138 385-4260 Situated in Benton Township, Hocking County, Ohio; being part of the South half of the Southeast quarter of Section 35, Township 11, Range 18; and being more particularly described as follows:

Commencing for reference at a 5/8" iron pin set at the Northwest corner of the Southeast quarter of the Southeast quarter of said Section 35, from which a 5/8" iron pin found in the center of County Road 263, Potter Ridge Road, and located at the Southwest corner of a 22.0276 acre tract owned by Alice Smith bears North 89 degrees 30 minutes 40 seconds East at a distance of 2376.81 feet and a 1/2" iron pin found at the Southeast corner of a 92 acre tract owned by Marilyn Strayer bears South 89 degrees 09 minutes seconds West at a distance of 1935.51 feet; thence North 89 degrees 40 30 minutes 40 seconds East a distance of 570.00 feet to a 5/8" iron pin set and being the point of Beginning of the tract of land to be described; thence South 77 degrees 54 minutes 00 seconds West a distance of 581.31 feet to a 5/8" iron pin set; thence South Ø degrees 46 minutes 40 seconds East a distance of 200.00 feet to a 5/8" iron pin set; thence North 89 degrees 50 minutes 30 seconds West a distance of 141.62 feet to a 5/8" iron pin set 15 an existing fence line; thence with said fence line North 0 degrees minutes 00 seconds East a distance of 200.44 feet to a 5/8" iron pin set at a fence corner; thence with an existing fence North 78 degrees 53 minutes 50 seconds East a distance of 574.21 feet to a 5/8" iron pin set; thence leaving said fence North 85 degrees 49 minutes 30 seconds East a distance of 143.34 feet to the point of beginning containing 0.955 acres more or less, subject to any private easements of record.

The above 0.355 acre survey is intended to describe part of the fourth and fifth tracts of land as deeded to Wayne A. and Sharon I. Ocker, deed reference Volume 185, Page 714, Hocking County Recorder's Office. This survey was based upon information obtained from tax maps, deed descriptions, previous surveys, existing monumentation, existing fence lines, and an existing public road. The reference bearing for this survey is the North line of the Southeast quarter of the Southeast quarter of Section 35 as North 89 degrees 30 minutes 40 seconds East. All iron pin set by this survey are capped by a 1-1/4" plastic identification cap. The above described property was surveyed by Larry P. Gerstner, Ohio Registered Surveyor No. 6344, on December 23, 1985.



Survey by:

EARTH WORKS - Surveying, Engineering, and Construction 119 West Main Street, Logan, Ohio 43138 385-4260

Approved - Mathematically \*
Hocking County Engineer's effic.
By FN Date 12-27 6

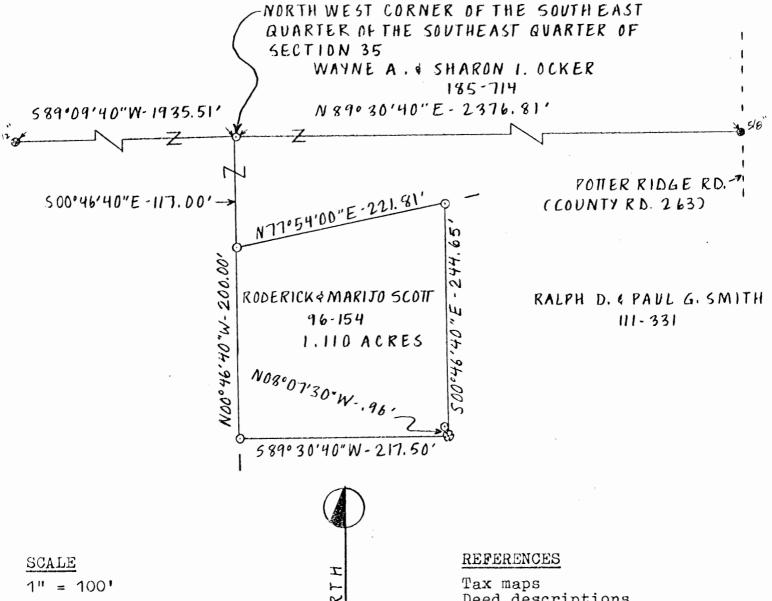
The second of th

CONDITIONAL APPROVAL/TRANSFER-Not to be used as separate building site or transferred as an independent parcel in the future without Planning Commission and/or health Dept. approval.

### SURVEY PLAT OF 1.110 ACRE TRACT FOR ROD SCOTT BENTON 35

Situated in Benton Township, Hocking County, Ohio; being part of the Southeast quarter of Section 35, Township 11, Range 18.

1,11042-



### LEGEND

- 5/8" Iron pin with 1¼" plastic I.D. cap set
- Iron pin found
- 34" Diameter Oak tree

Deed descriptions Previous surveys Existing monumentation Existing fencelines Existing public road

### REFERENCE BEARING

North line of the Southeast quarter of the Southeast quarter of Section 35 as North 89030'40" East.

I hereby certify that an actual survey was made under my supervision of the premises shown hereon on the 23d day of December 1985 and that the plat is a correct representation of the premises as described by said survey.



Approved - Mathematically \* Hocking County Engineer's office By PA Date 12-27 85 Existing Tract

Registered Surveyor No.

Survey by:

EARTH WORKS - Surveying, Engineering & Construction 119 West Main Street, Logan, Ohio 43138 385-4260

Situated in Benton Township, Hocking County, Ohio; being part of the Southeast quarter of Section 35, Township 11, Range 18; and being more particularly described as follows:

Commencing for reference at a 5/8" iron pin set at the Northwest corner of the Southeast quarter of the Southeast quarter of said Section 35, from which a 5/8" iron pin found in the center of County Road 263, Potter Ridge Road, and located at the Southwest corner of a 22.0276 acre tract owned by Alice Smith bears North 89 degrees 30 minutes 40 seconds East at a distance of 2376.81 feet and a 1/2" iron pin found at the Southeast corner of a 32 acre tract owned by Marilyn Strayer bears South 33 degrees 03 minutes 40 seconds West at a distance of 1935.51 feet; thence South 0 degrees 46 minutes 40 seconds East a distance of 117.00 feat to a 5/8" iron pin set and being the point of Beginning of the tract of land to be described; thence North 77 degrees 54 minutes 00 seconds East a distance of 221.81 feet to a 5/8" iron pin set; thence South 0 degrees 46 minutes 40 seconds. East a distance of 244.65 feet to a 34" diameter oak tree, from which a 5/8" iron pin set bears North 8 degrees 07 minutes 30 seconds West at a distance of 0.36 feet; thence bouth 88 degrees 30 minutes 40 seconds West a distance of 217.50 feet to a 5/8" iron pin set; thence North 0 degrees 46 minutes 40 seconds West a distance of 200.00 feet to the point of beginning containing 1.110 acres more or less, subject to any private easements of record.

The above 1.110 acre survey is intended to describe all of a 1 acre tract of land deeded to Roderick and Marijo Scott, deed reference Volume 96, Page 154. Hocking County Recorder's Office. This survey was based upon information obtained from tax maps, deed descriptions, previous surveys, existing monumentation, existing fence lines, and an existing public road. The reference bearing for this survey is the North line of the Southeast quarter of the Southeast quarter of Section 35 as North 89 degrees 30 minutes 40 seconds East. All iron pin set by this survey are capped by a 1-1/4" plastic identification cap. The above described property was surveyed by Larry P. Gerstner, Ohio Registered Surveyor No. 8344, on December 23, 1985.



Survey by:

Jany P. Verster

EARTH WORKS - Surveying, Engineering, and Construction 118 West Main Street, Logan, Ohio 43138 385-4260

Approved - Mathematically #

Hocking County Engineer's office

By Date 12-27-85

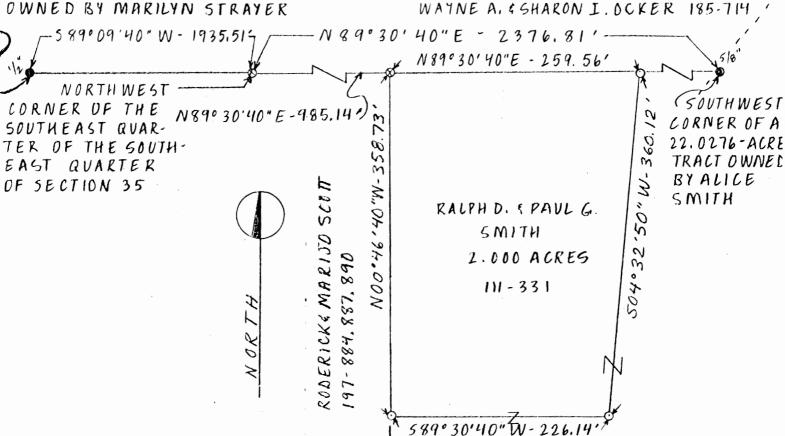
# Existing Trace

SURVEY PLAT OF 2.000 ACRE TRACT FOR HOD SCOTT BENTON 35

Situated in Benton Township, Hocking County, Ohio; being part of the Southeast quarter of the Southeast quarter of Section 35, Township 11, Range 18.

SOUTHEAST CORNER OF
A 92-ACKE TRACT
OWNED BY MARILYN STRAYER

COUNTY ROAD 263 (POTTER RIDGE RO)



SCALE

1" = 100

0 100

#### LEGEND

- ⊗ 5/8" Iron pin previously set
- Iron pin found
- ⊙ 5/8" Iron pin with 1¼" plastic I.D. cap set

Approved - Mathematically

Hocking County Engineer's office
By 11/40/ Coto 3-11-86

### REFERENCE BEARING

North line of the Southeast quarter of the Southeast quarter of Section 35 as North 89°30' 40" East.

### REFERENCES

Tax maps
Deed descriptions
Previous surveys
Existing monumentation
Existing fence lines
Existing public road

CONDITIONAL APPROVAL/TRANSFER-Not to be used as separate building site or transferred as an independent parcel in the future without Planning Commission and/or hoeith Dept. approval.

I hereby certify that an actual survey was made under my supervision of the premises shown hereon on the 6th day of March, 1986 and that the plat is a correct representation of the premises as described by said survey.

LARRY P.
GERSTNER
S-6344

Registered Surveyor No. 6344

Survey by:

EARTH WORKS - Surveying, Engineering & Construction 119 West Main Street, Logan, Ohio 43138 385-4260

Situated in Benton Township, Hocking County, Ohio; being part of the Southeast quarter of Section 35, Township 11, Range 18; and being more particularly described as follows:

Commencing for reference at a 5/8" iron pin previously set at the Northwest corner of the Southeast quarter of the Southeast quarter of said Section 35, from which a 5/8" iron pin found in the center of County Road 263, Potter Ridge Road, and located at the Southwest corner of a 22.0276 acre tract owned by Alice Smith bears North 89 degrees 30 minutes 40 seconds East at a distance of 2376.81 feet and a 1/2" iron pin found at the Southeast corner of a 92 acre tract owned by Marilyn Strayer bears South 89 degrees 09 minutes 40 seconds West at a distance of 1935.51 feet; thence North 89 degrees 30 minutes 40 seconds East a distance of 985.14 feet to a 5/8" iron pin previously set and being the point of Beginning of the tract of land to be described; thence continuing North 89 degrees 30 minutes 40 seconds East a distance of 259.56 feet to a 5/8" iron pin set; thence South 4 degrees 32 minutes 50 seconds West a distance of 360.12 feet to a 5/8" iron pin set; thence South 89 degrees 30 minutes 40 seconds West a distance of 358.73 feet to the point of beginning containing 2.000 acres more or less, subject to any private easements of record.

The above 2.000 acre survey is intended to describe part of the 38.25 acre Southeast quarter of the Southeast quarter of Section 35 as deeded to Ralph D. and Paul G. Smith, deed reference Volume 111, Page 331, Hocking County Recorder's Office. This survey was based upon information obtained from tax maps, deed descriptions, previous surveys, existing monumentation, existing fence lines, and an existing public road. The reference bearing for this survey is the North line of the Southeast quarter of the Southeast quarter of Section 35 as North 83 degrees 30 minutes 40 seconds East. All iron pins set by this survey or previously set by a December 23, 1985 survey are capped by a 1-1/4" plastic identification cap. The above described property was surveyed by Larry P. Gerstner, Ohio Registered Surveyor No. 6344, on March 6, 1986.



Survey by:

EARTH WORKS - Surveying, Engineering, and Construction 119 West Main Street, Logan, Ohio 43138 385-4260

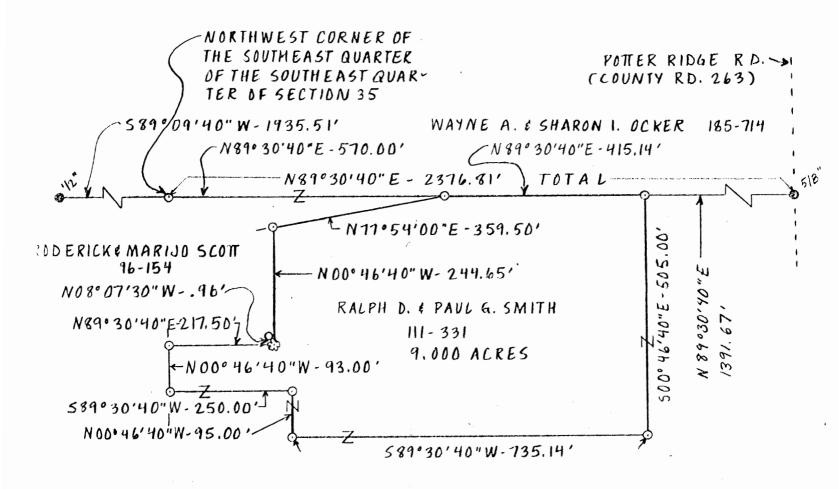
Approved - Mathematically
Hocking County Engineer's office
By FA ALL Day 3-11-86

CONDITIONAL APPROVAL/TRANSFER-Not to be used as separate building site or transferred as an independent parcel in the future without Planning Commission and/cheaith Dept. approval.

SURVEY PLAT OF 9.000 ACRE TRACT FOR ROD SCOTT Benton 35

Situated in Benton Township, Hocking County, Ohio; being part of the Southeast quarter of Section 35, Township 11, Range 18.

9.00Ac-



SCALE

1" = 200'

200

### LEGEND

- o 5/8" Iron pin with 1%" plastic I.D. cap set
- Iron pin found
- & 34" Diameter Oak tree

### REFERENCES

Tax maps Deed descriptions Previous surveys Existing monumentation Existing fencelines Existing public road

### REFERENCE BEARING

North line of the Southeast quarter of the Southeast quarter of Section 35 as North 89°30'40" East.

I hereby certify that an actual survey was made under my supervision of the premises shown hereon on the 23d day of Dec. 1985 and that the plat is a correct representation of the premises as described by said survey.

ersper Register & Surveyor No.

6344

Approved - Mathematica': Hocking County Engineer a con-By Date 12-27-85

Survey by:

EARTH WORKS - Surveying, Engineering & Construction 119 West Main Street, Logan, Chio 43138 385-4260 Situated in Benton Township, Hocking County, Ohio; being part of the Southeast quarter of the Southeast quarter of Section 35, Township 11, Range 18; and being more particularly described as follows:

Commencing for reference at a 5/8" iron pin set at the Northwest corner of the Southeast quarter of the Southeast quarter of said Section 35, from which a 5/8" iron pin found in the center of County Road 263, Potter Ridge Road, and located at the Southwest corner of a 22.0276 acre tract owned by Alice Smith bears North 89 degrees 30 minutes 40 seconds East at a distance of 2376.31 feet and a 1/2" iron pin found at the Southeast corner of a 92 acre tract owned by Marilyn Strayer bears South 89 degrees 09 minutes 40 seconds West at a distance of 1935.51 feet; thence North 89 degrees minutes 40 seconds East a distance of 570.00 feet to a 5/8" iron pin set and being the point of Beginning of the tract of land to be described; thence continuing North 89 degrees 30 minutes 40 seconds East a distance of 415.14 feet to a 5/8" iron pin set; thence South Ø degrees 46 minutes 40 seconds East a distance of 505.00 feet to a 5/8" iron pin set; thence South 83 degrees 30 minutes 40 seconds West a distance of 735.14 feet to a 5/8" iron pin set; thence North 0 degrees 46 minutes 40 seconds. West a distance of 95.00 feet to a 5/8" iron pin set; thence South 89 degrees 30 minutes 40 seconds West a distance of 250.00 feet to a 5/8" iron pin set; thence North 0 degrees 46 minutes 40 seconds West a distance of 93.00 feet to a 5/8" iron pin set; thence North 89 degrees 30 minutes 40 seconds. East a distance of 217.50 feet to a 34" diameter oak tree, from which a 5/8" iron pin set bears North 8 degrees 07 minutes 30 seconds West at a distance of 0.36 feet; thence 244.65 feet to a North Ø degrees 46 minutes 40 seconds West a distance of 5/8° iron pin set; thence North 77 degrees 54 minutes 00 seconds East distance of 359.50 feet to the point of beginning containing 9.000 acres more or less, subject to any private easements of record.

The above 9.000 acre survey is intended to describe part of the 38.25 acre Southeast quarter of the Southeast quarter of Section 35 as deeded to Ralph D. and Paul G. Smith, deed reference Volume 111, Page 331, Hocking County Recorder's Office. This survey was based upon information obtained from tax maps, deed descriptions, previous surveys, existing monumentation, existing fence lines, and an existing public road. The reference bearing for this survey is the North line of the Southeast quarter of the Southeast quarter of Section 35 as North 89 degrees 30 minutes 40 seconds East. All iron pin set by this survey are capped by a 1-1/4" plastic identification cap. The above described property was surveyed by Larry P. Gerstner, Ohio Registered Surveyor No. 6344, on December 23, 1985.

LARRY P.
GERSTNER
S-6344
ORVE

Approved - Mathematically
Hocking County Engineer's office
By Date 12-21-85

Survey by:

Jany P. Verster

EARTH WORKS - Surveying, Engineering, and Construction 118 West Main Street, Logan, Ohio 43138 385-4260

BENTON 35

### SURVEY PLAT OF 0.308 ACRE TRACT FOR ROD SCOTT

Situated in Benton Township, Hocking County, Ohio; being part of the South half of the Southeast quarter of Section 35, Township 11, Range 18.

CSOUTHEAST CORNER OF A NORTHWEST CORNER SOUTHWEST CORNER OF A OF THE SOUTHEAST 92-ACRE TRACT OWNED 22.0276 ACRETRACTOWN QUARTER OF THE BY MARILYN STRAYER SOUTH EAST QUARTER ED BY ALICE SMITH, OF SECTION 35. 589°09'40"W-1935.51' -N 89° 30' 40"E - 2376,81'-COUNTY ROAD 263-(POTIER RIDGE ROAD) 60096'40"E - 317,00' RODERICK & MARIJO SCOTT 197-884, 887, 890 SCALE 589°50'30"E-141.62' 1" = 50' 64 NO1.00.00.10N LEGEND WAYNE A. & SHARON I OCKER Iron pin found 185-714 ⊙ 5/8" Iron pin with 1¼" plastic D. 308 A CRE I.D. cap set REFERENCES 589°30'40"W-144.78 Tax maps REFERENCE BEARING Deed descriptions North line of the Southeast Previous surveys quarter of the Southeast quarter of Section 35 as Existing monumentation North 89°30'40" East. Existing fence lines Existing public road

I hereby certify that an actual survey was made under my supervision of the premises shown hereon on the 6th day of March, 1986 and that the plat is a correct representation of the premises as described by said survey.



Registered Surveyor No. 6344

Approved - Methematically
Hecking County Engineer's office
By 11 Au Dote 3-11-86

CONDITIONAL APPROVAL/TRANSFER-Not to be used as separate building site or transferred as an independent parcel in the future without Planning Commission and/or health Dept. approval.

Survey by:

EARTH WORKS - Surveying, Engineering & Construction 119 West Main Street, Logan, Ohio 43138 385-4260

Situated in Benton Township, Hocking County, Ohio; being part of the South half of the Southeast quarter of Section 35, Township 11, Range 18; and being more particularly described as follows:

Commencing for reference at a 5/8" iron pin previously set at the Northwest corner of the Southeast quarter of the Southeast quarter of said Section 35, from which a 5/8" iron pin found in the center of County 263, Potter Ridge Road, and located at the Southwest corner of a 22.0276 acre tract owned by Alice Smith bears North 89 degrees 30 minutes 40 seconds East at a distance of 2376.81 feet and a 1/2" iron pin found at the Southeast corner of a 92 acre tract owned by Marilyn Strayer bears South 89 degrees 09 minutes 40 seconds West at a distance of 1935.51 feet; thence South 0 degrees 46 minutes 40 seconds East a distance of 317.00 feet to a 5/8" iron pin previously set and being the point of Beginning of the tract of land to be described; thence South Ø degrees 46 minutes 40 seconds East a distance of 93.00 feet to a 5/8" iron pin previously set; thence South 89 degrees 30 minutes 40 seconds West a distance of 144.78 feet to a 5/8" iron pin set; minutes 40 seconds West a distance of 144.78 feet to a 5/8" thence North 1 degree 09 minutes 00 seconds East a distance of 94.64 feet to a 5/8" iron pin previously set; thence South 89 degrees 50 minutes 30 seconds East a distance of 141.62 feet to the point of beginning containing 0.308 acres more or less, subject to any private easements of record.

The above 0.308 acre survey is intended to describe part of the fourth tract of land as deeded to Wayne A. and Sharon I. Ocker, deed reference Volume 185, Page 714, Hocking County Recorder's Office. This survey was based upon information obtained from tax maps, deed descriptions, previous surveys, existing monumentation, existing fence lines, and an existing public road. The reference bearing for this survey is the North line of the Southeast quarter of the Southeast quarter of Section 35 as North 89 degrees 30 minutes 40 seconds East. All iron pin set by this survey or previously set by a December 23, 1985 survey are capped by a 1-1/4" plastic identification cap. The above described property was surveyed by Larry P. Gerstner, Ohio Registered Surveyor No. 6344, on March 6, 1986.



Survey by:

EARTH WORKS - Surveying, Engineering, and Construction 118 West Main Street, Logan, Ohio 43138 385-4260

Approved - Mathematically
Hocking County Engineer's 3-11-86

CONDITIONAL APPROVAL/TRANSFER-Not to be used as separate building site or transferred as an independent parcel in the future without Planning Commission and/or health Dept. approval. PLAT OF 1.000 ACRE TRACT FOR ROD SCOTT

Situated in Benton Township, Hocking County, Ohio; being part of the Southeast quarter of the Southeast quarter of Section 35 and part of the South half of the Southwest quarter of Section 36, both of Township 11, Range 18.

WAYNE A 589°09'40"W-1935.51' N89°30'40"E-124	. & SHARON I. OCKER 14.70' N89°30'40"E - 151.08	185 -714 ' TOTAL	N87°30'40'E 5/8'
NW CORNER OF THE SE YH OF THE SE 1/4 OF SECTION 35.  SCALE:	97.60' 97.60' 97.60'	53.48' 53.48'	181.03'
SCALE:	SE	SE	
LEGEND:  O Iron pin found  O 5/8" iron pin with  O 6/8%  REFERENCES:  Tax maps  Deed descriptions  Previous surveys  Existing monumentation  Existing fence lines  Existing public road  REFERENCE BEARING:  North line of the Southeast quarter of the Southeast quarter of Section  O 5 as North 89 degrees  O minutes 40 seconds  East.	RALPH & PAUL 111 - 331 1.000 ACRES  LARRY P. GERSTNER	328 ACRES 23.48, 2	50°29'20" E - 267.46' NORTH
1			

I hereby certify that an actual survey was made under my supervision of the premises shown hereon on the 15th day of November, 1988 and that the plat is a correct representation of the premises as described by said survey.

ADDITIONAL APPROVAL/TRANSFER-Not to

Approved - Mathematically
Hocking County Engineer's effic
By Data II-17-88

be used as separate building site or transferred as an independent parcel in the future without Planning Commission and/or health Dept. approval.

Registered Surveyor No. 6344

Survey by:

Larry P. Gerstner - Engineering and Surveying 119 West Main St., Logan, Ohio 43138 385-4260

Situated in Benton Township, Hocking County, Ohio; being part of the Southeast quarter of the Southeast quarter of Section 35 and part of the South half of the Southwest quarter of Section 36, both of Township 11, Range 18; and being more particularly described as follows:

Commencing for reference at a 5/8" iron pin previously set at the Northwest corner of the Southeast quarter of the Southeast quarter of Section 35, from which a 5/8" iron pin found in the center of County Road 263, Potter Ridge Road, and located at the Southwest corner of a 22.0276 acre tract previously owned by Alice Smith bears North 89 degrees 30 minutes 40 seconds East at a distance of 2376.81 feet and a 1/2" iron pin found at the Southeast corner of a 32 acre tract owned by Marilyn Strayer bears South 83 degrees minutes 40 seconds West at a distance of 1935.51 feet; thence North degrees 30 minutes 40 seconds East a distance of 1244.70 to a 5/8" iron pin previously set and being the point of Beginning of the tract of land to be described; thence continuing North 89 degrees 30 minutes 40 seconds. East, a distance of 151.08 feet to a 5/8" iron pin set and passing into Section 36 at a distance of 97.60 feet; thence South 0 degrees 29 minutes 20 seconds East a distance of 267.46 feet to a 5/8" iron pin set; thence South 88 degrees 30 minutes 40 seconds West a distance of 174.65 feet to a 5/8" iron pin set and passing back into Section 35 at a distance of 53.48 feet; thence North 4 degrees 32 minutes 50 seconds East a distance of 268.50 feet to the point of beginning containing 1.000 acres more or less, with .672 acres being in Section 35 and .328 acres being in Section 36, and subject to any private easements of record.

The above 1.000 acre survey is intended to describe part of the 38.25 acre part of the Southeast quarter of the Southeast quarter of Section 35 and part of the 80.0 acre South half of the Southwest quarter of Section 36, both as deeded to Ralph B. and Paul G. Smith, deed reference Volume 111, Page 331, Hocking County Recorder's Office. This survey was based upon information obtained from tax maps, deed descriptions, previous surveys, existing monumentation, existing fence lines, and an existing public road. The reference bearing for this survey is the North line of the Southeast quarter of



Survey by:

Lany P. Verston

Larry P. Gerstner - Engineering and Surveying 118 West Main Street, Logan, Ohio 43138 335-4268

Approved - Mathematically & Hocking County Engineer's office By Date II-1788

E. Lou 101.78 Ac. +

4.78 AG 1, OUT 27/26 OVERLAP. SEA LINE SURVEYNIALES AGREEMENT ATTHCHED CLIEN FRA Benton 35 5É17LÉS OVERLAP 1 = 400 STRAYER NOTE SEA OVERLAP OF VININGS SURVEY ONTO FRA. LOTAL AFTER 9.78 AC SELL-OFF TO OLSEN SETTLES + OLSEN EST. LINE ACREE MET (SURVEY IN SURVEY FOLDER) OVERLAP BETWEEN SETTLES & STRAKER STILL EXISTS (9-17-80) VININGS SURVEY & STRAYER DEED INCOMPLETE

Below

### OUIT-CLAIM DEED

KNOW ALL MEN BY THESE PRESENTS; that EVELYN W. OLSEN, Trusted, in consideration of the conveyance to her, and in performance of her undertaking to reconvey to her Grantor and the nominee of said Grantor as joint tenants with rights of Survivorship, does hereby REMISE, RELEASE AND FOREVER QUIT-CLAIM to RUTH STREITZ and DIAN OLSEN; whose tax mailing address is 1533A Lafayette Drive Columbus, Ohio 43220, jointly, their heirs and assigns, and to the survivor of them, her separate heirs and assigns, as joint tenants; with rights or survivor ship, the following REAL ESTATE:

Being Fractional Lots Two Part (2Pt.) and Three (3) in Section 35, Township II Range 18, in Benton Township, Hocking County, Ohid, containing 82 agree, more of lessy as described in Volume 84, Page 105, Deed Records, Recorder's Office Hocking County, Ohio, and being more particularly described as follows: [The following description was prepared by Eugene G. Vinings, Professional Surveyor Reg. No. 4164 (State of Ohio) County of Hocking, Township of Benton and Described in the State of Ohio, County of Hocking, Township of Benton and Described as follows:

The above pains a corrected beacription of a tract of land conveyed to the Ruth Strait pay Shearff Floyd Daffy and Shear following contact the part of the land recorded in your suites. If you have the land recorded in your wife. By vage 105 hocking County Ohio beed Records.

Eugene G. Vinings BENTON

registered surveyor

• MAPPING • SUBDIVIDING SURVEYING OFFICE: 275 SOUTH-HICKORY STREET

WILLE

Phone 773-1935

and 15417 North Paint Streen

Chillicothe, onio hall

May 13, 1974

Description of a 101.78 Acre Fract for: DR. RUTH STREET

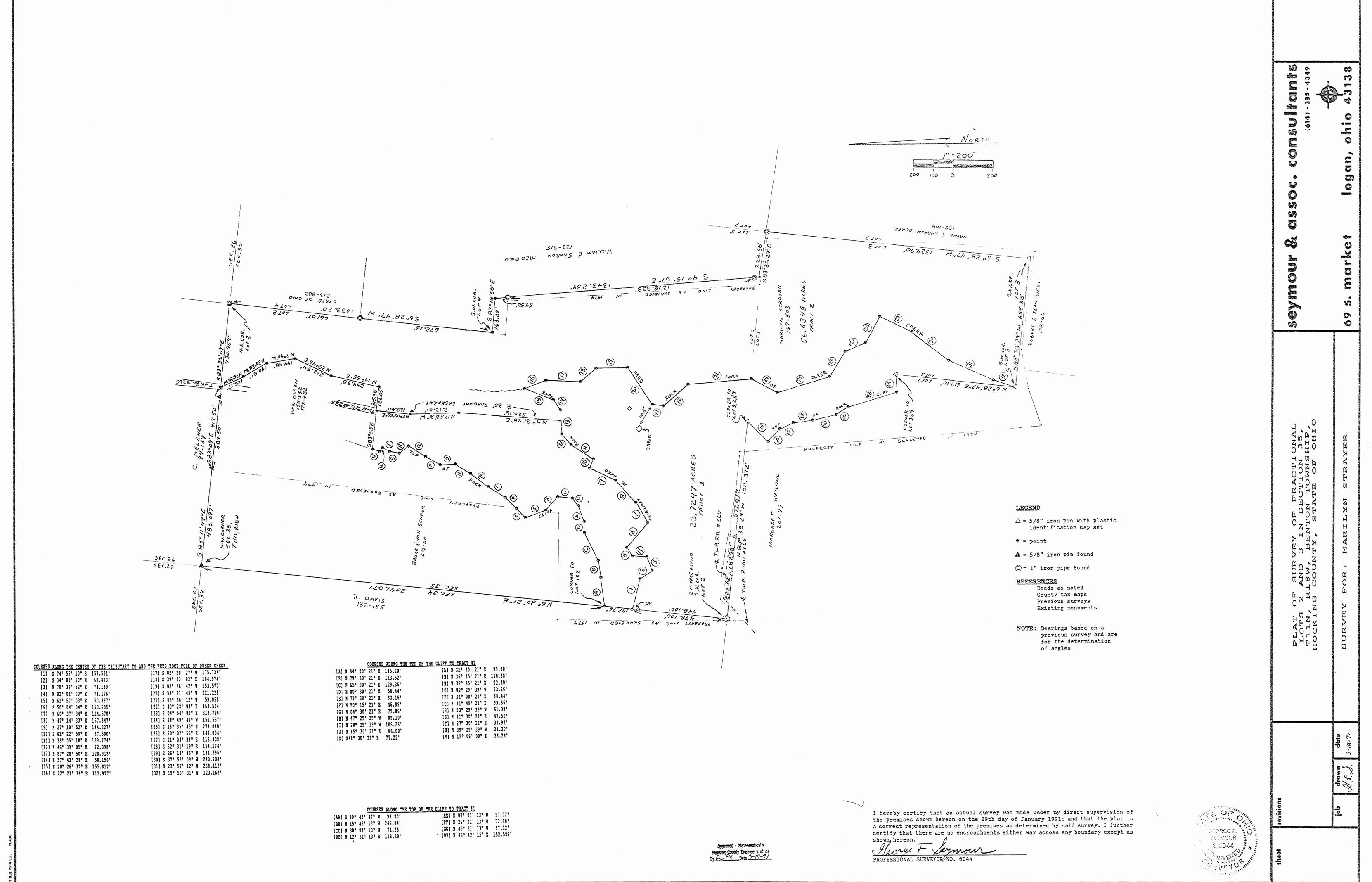
Structe in the State of Ohio, County of Hocking, Township of Benton and Fi ing, a part of the Northwest Quarter of the Southwest Quarter, Section 1 11 N. R 18 W. bounded and described as follows:

Beginning at an iron pin in the centerline of Amerine Road (Township Row

	w ki	ibo	Ve '	be	lne	Κ.	<b>1</b> (	Ò	e e	io:	ke	đ	17	Ú:	(c)		-	i o	'n	oi		•	t r	au		ာ် ကန			'nd		1				1	d	, 1
	th.										18		į.			TAN Sales			riu Z		20.4		₹ an		ζ,			1					,		n de koroj		<i>2</i>
įψi	r,h	e i			ν.		da	Y	oi						A.						1	ا ا او الا عاد	1	G i	7	7	-		e de	À	***	ð		Ť	d		
din															ó	1	'n.		e.	1117	. 6. 9				ָ ס								Ÿ				
		J 19	7 300	393			多级					1				A Y	7 7	7 E	14	136	, T		<b>13.</b>	***	<b>1</b>	~ •			2.10	7	W. 3	逐步	17.1				Š

Purific V. Vinings; Prof. Surveyo

& COUNTY ENGINEER'S OFFICE



Being a part of the tract of land that is now or formerly in the name of Marilyn Strayer as recorded in Deed Book 167 at page 503, Hocking County Recorder's Office, said tract being part of Fraction Lots 2 and 3 situated in Section 35, T11N, R18W, Benton Township, Hocking County, State of Ohio and being more particularly described as follows:

Beginning at a 1° iron pipe found on the northeast corner of Fractional Lot 2, the north line of Section 35 and the grantor's northeast corner;

Thence leaving the north line of Section 35 and along the grantor's east line and the east line of Fractional Lot 2, South 06 degrees 28 minutes 47 seconds West, passing through a 1" iron pipe found at 661.07 feet, going a total distance of 1333.20 feet to a point being the southwest corner of Fractional Lot 4;

Thence leaving the east line of Fractional Lot 2 and continuing along the grantor's east line and along the south line of Fractional Lot 4, South 83 degrees 18 minutes 50 seconds East a distance of 163.02 feet to a point;

Thence leaving the south line of Fractional Lot 4 and continuing along the grantor's east line the following two courses:

- South 04 degrees 15 minutes 57 seconds East, passing through 1 iron pipes found at 54.50 feet and 1332.84 feet, going a total distance of 1343.239 feet to a point, and;
- South 83 degrees 38 minutes 29 seconds East a distance of 228.66 feet to a 1" iron pipe found on the northeast [2] corner of Fractional Lot 3;

Thence continuing along the grantor's east line and along the east line of Fractional Lot 3, South 06 degrees 28 minutes 47 seconds West a distance of 1329.90 feet to a 5/8" iron pin with a plastic identification cap set on the grantor's southeast corner and the southeast corner of Fractional Lot 3;

Thence along the south line of Fractional Lot 3 and the grantor's south line, North 83 degrees 38 minutes 29 seconds West a distance of 655.38 feet to a 5/8" iron pin with a plastic identification cap set on the grantor's southwest corner, the southwest corner of Fractional Lot 3 and in the center of Feed Rock Fork of Queer Creek;

Thence with a new line through the grantor's land and along the center of said creek the following thirty two courses:

- North 19 degrees 56 minutes 31 seconds East a distance of 123.168 feet to a point;
- North 23 degrees 57 minutes 12 seconds East a distance of 238.113 feet to a point; [2]
- [3] North 37 degrees 53 minutes 09 seconds East a distance of 240.708 feet to a point;
- North 26 degrees 18 minutes 46 seconds East a distance of 181.396 feet to a point; [4]
- North 62 degrees 31 minutes 19 seconds West a distance of 154.174 feet to a point; [5]
- North 21 degrees 03 minutes 34 seconds West a distance of 113.808 feet to a point; [6]
- [7] North 60 degrees 02 minutes 56 seconds West a distance of 147.034 feet to a point;
- North 16 degrees 35 minutes 45 seconds West a distance of 274.040 feet to a point; [8]
- North 28 degrees 49 minutes 47 seconds East a distance of 151.557 feet to a point;
- [9]
- [10] North 04 degrees 54 minutes 03 seconds West a distance of 318.726 feet to a point; North 40 degrees 28 minutes 08 seconds West a distance of 163.504 feet to a point;
- [11] North 05 degrees 36 minutes 12 seconds East a distance of 59.058 feet to a point; [12]
- North 54 degrees 21 minutes 45 seconds East a distance of 221.228 feet to a point; [13]
- North 03 degrees 26 minutes 42 seconds East a distance of 153.577 feet to a point; [14]
- [15] North 39 degrees 23 minutes 02 seconds West a distance of 104.974 feet to a point;
- [16] North 02 degrees 20 minutes 27 seconds East a distance of 175.734 feet to a point;
- North 22 degrees 21 minutes 34 seconds West a distance of 112.977 feet to a point; [17]

[continued on page 2]

```
South 20 degrees 26 minutes 37 seconds West a distance of 155.812 feet to a point;
[18]
        South 57 degrees 43 minutes 28 seconds West a distance of 58.156 feet to a point;
[19]
        South 87 degrees 20 minutes 50 seconds West a distance of 128.918 feet to a point;
[20]
        South 46 degrees 39 minutes 05 seconds West a distance of 72.098 feet to a point;
[21]
        South 38 degrees 05 minutes 10 seconds West a distance of 139.774 feet to a point;
[22]
        North 61 degrees 22 minutes 58 seconds West a distance of 37.500 feet to a point;
[23]
        South 27 degrees 10 minutes 52 seconds West a distance of 144.327 feet to a point;
[24]
        South 47 degrees 14 minutes 33 seconds West a distance of 157.847 feet to a point;
[25]
        South 60 degrees 37 minutes 34 seconds West a distance of 114.570 feet to a point;
[26]
        North 50 degrees 04 minutes 04 seconds West a distance of 163.685 feet to a point;
[27]
        South 62 degrees 57 minutes 03 seconds West a distance of 50.397 feet to a point;
[85]
[29]
        South 02 degrees 01 minute 00 seconds West a distance of 74.176 feet to a point;
        South 70 degrees 39 minutes 52 seconds West a distance of 74.189 feet to a point;
[30]
        North 34 degrees 01 minute 10 seconds West a distance of 69.873 feet to a point, and;
[31]
        North 75 degrees 56 minutes 10 seconds West a distance of 157.521 feet to a point on the grantor's west line
[32]
        and on the west line of Section 35, said point being referenced by a 5/8" iron pin with a plastic identification
```

cap set which bears South 06 degrees 30 minutes 21 seconds West a distance of 30.00 feet;

Thence leaving the center of said creek and along the grantor's west line and the west line of Section 35, North 06 degrees 30 minutes 21 seconds East a distance of 142.76 feet to a point being a corner to Fractional Lots 1 and 2 and on the top of the rock cliff;

Thence continuing along the grantor's west line and along the top of the rock cliff the following twenty two courses:

```
North 84 degrees 00 minutes 21 seconds East a distance of 145.20 feet to a point;
        North 79 degrees 30 minutes 21 seconds East a distance of 113.52 feet to a point;
[2]
        North 65 degrees 30 minutes 21 seconds East a distance of 129.36 feet to a point;
[3]
        North 80 degrees 30 minutes 21 seconds East a distance of 58.44 feet to a point;
[4]
        North 71 degrees 30 minutes 21 seconds East a distance of 83.16 feet to a point;
[5]
[6]
        North 50 degrees 15 minutes 21 seconds East a distance of 46.86 feet to a point;
        North 04 degrees 30 minutes 21 seconds East a distance of 79.86 feet to a point;
[7]
[8]
        North 47 degrees 29 minutes 39 seconds West a distance of 89.10 feet to a point;
        North 20 degrees 29 minutes 39 seconds West a distance of 106.26 feet to a point;
[9]
        North 45 degrees 30 minutes 21 seconds East a distance of 66.00 feet to a point;
[10]
[11]
        North 48 degrees 30 minutes 21 seconds East a distance of 77.22 feet to a point;
        North 31 degrees 30 minutes 21 seconds East a distance of 99.00 feet to a point;
[12]
        North 36 degrees 45 minutes 21 seconds East a distance of 110.88 feet to a point;
[13]
        North 32 degrees 45 minutes 21 seconds East a distance of 92.40 feet to a point;
[14]
[15]
        North 02 degrees 29 minutes 39 seconds West a distance of 73.26 feet to a point;
        North 31 degrees 00 minutes 21 seconds East a distance of 88.44 feet to a point;
[16]
        North 31 degrees 45 minutes 21 seconds East a distance of 99.66 feet to a point;
[17]
        North 33 degrees 29 minutes 39 seconds West a distance of 61.38 feet to a point;
[18]
        North 11 degrees 30 minutes 21 seconds East a distance of 47.52 feet to a point;
[19]
[20]
        North 27 degrees 30 minutes 21 seconds East a distance of 34.98 feet to a point;
        North 39 degrees 29 minutes 39 seconds West a distance of 21.20 feet to a point, and;
[21]
        North 15 degrees 06 minutes 00 seconds East a distance of 38.24 feet to a point;
[22]
```

[continued on page 3]

#### EXHIBIT "A"

Thence leaving the top of said rock cliff and continuing along the grantor's west line the following six courses:

- [1] South 83 degrees 53 minutes 00 seconds East, crossing the center of Township Road No. 265 at 192.53 feet, going a total distance of 315.38 feet to a point;
- [2] North 14 degrees 35 minutes 00 seconds East a distance of 244.38 feet to a point;
- [3] North 25 degrees 43 minutes 00 seconds East a distance of 202.84 feet to a point;
- [4] North 07 degrees 40 minutes 00 seconds West a distance of 144.48 feet to a point;
- [5] North 30 degrees 28 minutes 00 seconds West a distance of 140.81 feet to a point, and;
- North 26 degrees 25 minutes 00 seconds West a distance of 125.17 feet to a 5/8" iron pin found on the grantor's northwest corner, the north line of Section 35 and the center of Township Road No. 265;

Thence leaving the center of said road and along the grantor's north line and the north line of Section 35, South 83 degrees 36 minutes 09 seconds East a distance of 430.954 feet to the place of beginning, containing 56.6348 acres, more or less, and subject to all easements of record

All 5/8" iron pins with plastic identification caps set are stamped "Seymour-6044".

The bearings used in the above described tract were derived from a previous survey and are for the determination of angles only.

The above described tract was surveyed by George F. Seymour, Ohio Professional Surveyor No. 6044, January 29, 1991.

Approved - Mathematically
Hostang County Engineer's office
Mathematically
Hostang County Engineer's office

#### EXHIBIT "A"

Being a part of the tract of land now or formerly in the name of Marilyn Strayer as recorded in Deed Book 167 at page 503, Hocking County Recorder's Office, said tract being a part of Fractional Lots 2 and 3 in Section 35, 711N, R18W, Benton Township, Hocking County, State of Ohio, and more particularly described as follows:

Beginning at a 24" tree found to be on the southwest corner of Fractional Lot 2 in Section 35, 711N, R18W;

Thence along the west line of Section 35, North 6° 30' 21" East, passing through 5/8" iron pin with a plastic identification cap set at 448.106 feet, going a total distance of 478.106 feet to a point in the creek being a tributary to the Feed Rock Fork of Queer Creek;

Thence leaving said section line and along the center of the tributary to and continuing along the center of the Feed Rock Fork of Queer Creek the following thirty two courses:

```
[1] South 74° 56' 10" Bast 157.521 feet to a point,
[2] South 34° 01' 10" Bast 69.873 feet to a point,
[3] North 70° 39' 52" East 74,189 feet to a point,
[4] North 02° 01' 00" Bast 74.176 feet to a point,
[5] North 62° 57' 03" Bast 50.397 feet to a point,
[6] South 50° 04' 04" Bast 163.685 feet to a point,
[7] North 60° 37' 34" Bast 114.570 feet to a point,
[8] North 47° 14' 33" Bast 157.847 feet to a point,
[9] North 27° 10' 52" Bast 144.327 feet to a point,
[10] South 61° 22' 58" East 37.500 feet to a point,
[11] North 38° 05' 10" Bast 139.774 feet to a point,
[12] North 46° 39' 05" Bast 72.098 feet to a point,
[13] North 87° 20' 50" Bast 128.918 feet to a point,
[14] North 57° 43' 28" Bast 58.156 feet to a point,
[15] North 20° 26' 37" Bast 155.812 feet to a point,
[16] South 22° 21' 34" East 112.977 feet to a point,
[17] South 02° 20' 27" West 175.734 feet to a point,
[18] South 39° 23' 02" East 104.974 feet to a point,
[19] South 03° 26' 42" West 153.577 feet to a point,
[20] South 54° 21' 45" West 221.228 feet to a point,
[21] South 05° 36' 12" West 59.058 feet to a point,
[22] South 40° 28' 08" Bast 163.504 feet to a point,
[23] South 04° 54' 03" Bast 318.726 feet to a point,
[24] South 28° 49' 47" West 151.557 feet to a point,
[25] South 16° 35' 45" Bast 274.040 feet to a point,
[26] South 60° 02' 56" Bast 147.034 feet to a point,
[27] South 21° 03' 34" Bast 113.808 feet to a point,
[28] South 62° 31' 19" Bast 154.174 feet to a point,
[29] South 26° 18' 46" West 181.396 feet to a point,
[30] South 37° 53' 09" West 240.708 feet to a point,
[31] South 23° 57' 12" West 238.113 feet to a point, and
[32] South 19° 56' 31" West 123.168 feet to a 5/8" iron pin with a plastic identification cap set on the southwest
corner of Fractional Lot 3;
```

Thence along the line between Fractional Lots 3 and 9, North 6° 28' 47" Bast a distance of 617.10 feet to a 5/8" iron pin with a plastic identification cap set on the corner of Fractional Lots 3 and 9;

Thence continuing along the fractional lot line between Lots 3 and 9 this also being the top of the rock cliff the following eight courses:

[continued on page 2]

#### EXHIBIT A

#### [continued from page 1]

```
[1] South 89° 43° 47° West 99.00 feet to a point,
[2] North 15° 46' 13" West 246.84 feet to a point,
[3] North 30° 01' 13" West 71.28 feet to a point,
[4] North 12° 31' 13" West 118.80 feet to a point
[5] North 07° 01' 13" West 97.02 feet to a point,
[6] North 26° 01' 13" West 72.60 feet to a point,
[7] North 45° 31' 13" West 87.12 feet to a point, and
[8] North 46° 42' 15" Bast 152.586 feet to a 5/8" iron pin with a plastic identification cap set on the corner to Fractional Lots 2, 3, and 9;
```

Thence along the fractional lot line between Lots 2 and 9, North 83° 38' 29" West, passing through 5/8" iron pins with plastic identification caps set at 597.872 feet and at 785.852 feet, going a total distance of 1011.872 feet to the place of beginning, containing 23.7247 acres, more or less, subject to the right of way of Township Road No. 265 and all easements of record.

Included with the above described tract is a 20 foot wide easement for ingress and egress which extends from the center of Township Road No. 265 in a southerly direction to the northerly line of the above described tract as shown on the survey plat on file in the Hocking County Engineer's Office.

The bearings used in the above described tract were derived from a previous survey and are for the determination of angles only.

The above described tract was surveyed by George P. Seymour, Ohio Professional Surveyor No. 6044, January 29, 1991.

Hocking County Engineer's office

By P-FN Date 3-19-91

BEING A PART OF FRACTIONAL LOTS #1 # 2, SECTION 35, T-11-N, R-18-W, BENTON TOWNSHIP, HOCKING COUNTY, OHIO 583°09'E NW COR FRAC LAT I AND SECTION LINE ALSO NIW COR SEC. 85 T-II-N, 2-18-W, BENTON TWP. HOCKING CO. SCALE 1"= 40" O - IRON PIN SET BY W. ROYCE HORTON . IRON PIN SET BY GEORGE F. SEYMOUR O - WOODEN HUB SET BY GEORGE F. SEYMOUR TERRY SETTLES DIAN OLSEN 5.12976 Ac. 4.64767 AC. I, HEREBY CERTIFY THAT AN ACTUAL SURVEY WAS MADE UNDER MY SUPERVISION OF THE PREMISES SHOWN HEREON ON THE 124 DAY OF OCTOBER 1978; AND THAT THE PLAT IS A CORRECT REPRESENTATION OF THE PREMISES AS DETERMINED BY SAID SURVEY. N 83° 53' W GEORGE F. SEYMOUR & ASSOCIATES P.O. Box 26 LOGAN, OHIO 614-385-4349 506.29 SURVEY FOR

9.78 Ac, SELL-OFF MEREEMENT 172-482 172-482 Benton 35 FRA LOTA OVERLAP N 4 1=400

### Know All Men by These Presents

Survey folder

øķ

That

RUTH STREITZ, single,

in consideration of One Dollar (\$1.00) and other good and valuable considerations, to her in hand paid by DIAN OLSEN,

whose address is 1533 A Lafayette Drive, Columbus, Ohio 43220

does hereby Remise, Release and Forever Quit Claim

to the said DIAN OLSEN, her

heirs and assigns forever, the following described Real Estate situate in the Township of

Benton in the County of Hocking and State of Ohio:

Northwest further of the Southwest quarter of Section 35, Township 11, Range 18, Benton Township, Hocking County, Ohio and being more accurately described as follows:

Beginning at an iron pin at the intersection of the North line of Section 35 and the centerline of Township Road No. 265 known as Amerine Road; thence South 83-09 East a distance of 30.00 feet to an iron pin at the base of a cliff; thence with the base of said cliff the following five (5) courses and distances:

- (1) South 26-25 East a distance of 125.17 feet to an iron pin,
- (2) South 30-28 East a distance of 140.81 feet to an iron pin,
- (3) South 7-40 East a distance of 144.48 feet to an iron pin,
- (4) South 25-43 West a distance of 202.84 feet to an iron pin, (5) South 14-35 West a distance of 244.38 feet to an iron pin,

thence North 83-53 West a distance of 506.29 feet to an iron pin; thence North 6-51 east a distance of 797.11 feet to an iron pin; thence South 83-09 East a distance of 384.50 feet to an iron pin the true place of beginning and containing 9.78 acres of land subject to all easements and right-of-ways of record.

A survey was made of this property on July 28, 1976 by W. Royce Horton of Mt. Zion Road, Jackson, Ohio 45640, professional surveyor Reg. No. 5465, State of Ohio.

Last Transfer: D.B. 148, page 459

and all the Estate, Right, Title and Interest of the said grantor in and to said premises;

To Have and to hold the same, with all the privileges and appurtenances thereunto belonging,
to said grantee her heirs and assigns forever.

in Witness Whereof, the said RUTH STREITZ, single,

APPROVED HUJKING COUNTY ENGINEER'S OFFICE BATE BY AGREEMENT BETWEEN AJOINING LAND OWNERS - ORC 5301.21

This agreement made this 6 day of April , 1979, by and between DIAN OLSEN, single, hereinafter referred to as OLSEN, and TERRY G. SETTLES and PAULA SETTLES, husband and wife, hereinafter referred to as SETTLES, witnesseth:

Whereas the parties hereto are the owners of ajoining tracts of land situated in Section II, Benton Township, Hocking County, Ohio; and

Whereas SETTLES is the owner of Fractional Lot 1, by Warranty Deed wated October 11, 1976, from Chester A. Blue, and recorded in Volume 159, Page 618, Mocking County deed records; and

Whereas OLSEN is the owner of part of Fractional Lot 2, by Quit Claim deed from Ruth Streitz, dated August 4, 1976, and recorded in Volume 158, Page 532, Hocking County deed records, and by Quit Claim deed recorded in Volume 148, Page 459, Hocking County deed records; and

Whereas said Fractional Lot 1 and 2 are described in Plat Book 3, Page 36, Record of Plats, Hocking County, Ohio; and

Whereas part of the land described on OLSEN'S deed is an encroachment of part of Fractional Lot 1; and

Whereas the parties want to resolve the matter of their common boundary; NOW, THEREFORE, the parties do hereby agree upon and fix; as the site of the line, common to their respective tracts, the following to wit:

Being a part of Fractional Lot 1 situate in Section 35, T11N, R18W, Benton Township, Hocking County, State of Ohio, and more particularly described as follows:

Beginning at an iron pin in the center of Township Road 265 on the north line of Section 35 from which the northwest corner of Section 35 bears North 83° 09' West a distance of 867.90 feet and also from which an iron pin found on the northeast corner of a 9.78 acre tract as recorded in Deed Book 158 at page 532, Hocking County Recorder's Office, bears South 83° 09' East a distance of 30.00 feet [Said point being the North most point of the beginning of the common line between SETTLES and OLSEN],

Thence leaving the north line of Section 35 and with the center of said road, South 10° 12' 01" East a distance of 24.97 feet to a point;

Thence leaving the center of said road, North 83° 09' West a

distance of 24.91 feet to a 5/8" iron pin; Thence South 76° 16' 24" West a distance of 269.82 feet to a wood

hub;

Thence South 34° 13' 30" East a distance of 76.55 feet to a wood

hub;

hub;

Thence South 33° 43' 30" East a distance of 53,29 feet to a wood

Thence South 45° 09' 02" East a distance of 125.73 feet to a point on the east line of Fractional Lot 1; Thence continuing along the east line of Fractional Lot 1, the

following five courses, along the clift base:

- 1) South 05°54' East 87.12 feet; 2) South 09° 21' West 139.26 feet; 3) South 32° 51'West 120.12 feet;
- 4) South 67° 51' West 54.12 feet; and
- 5) South 15° 06' West 143.54 feet, to a point at the base of the clift, said point being the south most point of the common line between

RICIA J. NANGLE TORNEY AT LAW STIES DING ,MAE

SETTLES and OLSEN.

[A plat showing the change in the line between the properties, where the new line is indicated by the heavy solid line, and the part of the line to be changed is shown by the heavy dashed line, is hereto annexed and marked EXHIBIT A and made a part hereof.]

And, Whereas there are clifts along most of the common line, the parties agree that OLSEN shall own the face of the clift and the natural recesses into the side of the clift, while SETTLES shall own to the edge of the top of the clift.

Said line is hereby fixed and established as between the parties hereto and all persons subsequently deriving title from them.

The legal description of the real estate now owned by OLSEN is described in EXHIBIT B, annexed to this agreement.

In Witness whereof the parties have hereunto set their hands the day and year
first above written.
Signed in the presence of  Serm Sulls  Terry 6. Settles  Paula Settles  2 Paula Settles
Julin Herning 3 Dian Olsen
STATE OF OHIO, HOCKING COUNTY, SS:
Be it remembered, that on the 3/5t day of May, 1979, before me,
the subscribed, a notary public, in and for said County and State, personally
came TENRY C. SETTLES & Prolin Stayles
know to me to be the parties in the foregoing agreement, and acknowledged the
signing thereof to be their voluntary act and deed.
In testimony Whereof, I have hereunto subscribed my name and affixed my
official seal on the day and year last aforesaid.  Samul finity rubbs
ct in a Communication of the C
State of Florida, County of <u>Collier</u> SS:
Be it remembered, that on the GTH day of APRIL, 1979, before me
the subscribed, a notary public, in and for said County and State, personally
came DIAN OLSEN, not married, know to me to be a party in the foregoing agree
ment, and acknowledged the signing thereof to be her voluntary act and deed.  In testimony Whereof, I have hereoficultubscribed my name and affixed my
official seal on the day and year dash aforesaid.  AT 3. 48 O'CLOCK P M.
AT 3 48 0 CLOCK P M.

RECORDED June 7 1922 IN RECORD OF Deed.

OF HOCKERS COUNTY, OHIO

VOL. 172. PAGE 481 \_\_

repared by: TRICIA & NANGLE ATTORNEY AT LAW 00AH, SHIO 43138

AGREEMENT BETWEEN AJOINING LAND OWNERS - ORC 5301.21

This agreement made this & day of April , 1979, by and between DIAN OLSEN, single, hereinafter referred to as OLSEN, and TERRY G. SETTLES and PAULA SETTLES, husband and wife, hereinafter referred to as SETTLES, witnesseth:

Whereas the parties hereto are the owners of ajoining tracts of land situated in Section 11, Benton Township, Hocking County, Ohio; and

Whereas SETTLES is the owner of Fractional Lot 1, by Warranty Deed uated October 11, 1976, from Chester A. Blue, and recorded in Volume 159, Page 618, Hocking County deed records; and

Whereas OLSEN is the owner of part of Fractional Lot 2, by Quit Claim deed from Ruth Streitz, dated August 4, 1976, and recorded in Volume 158, Page 532, Hocking County deed records, and by Quit Claim deed recorded in Volume 148, Page 459, Hocking County deed records; and

Whereas said Fractional Lot 1 and 2 are described in Plat Book 3, Page 36, Record of Plats, Hocking County, Ohio; and

Whereas part of the land described on OLSEN'S deed is an encroachment of part of Fractional Lot 1; and

Whereas the parties want to resolve the matter of their common boundary; NOW, THEREFORE, the parties do hereby agree upon and fix; as the site of the line, common to their respective tracts, the following to wit:

Being a part of Fractional Lot 1 situate in Section 35, T11N, R18W, Benton Township, Hocking County, State of Ohio, and more particularly described as follows:

Beginning at an iron pin in the center of Township Road 265 on the north line of Section 35 from which the northwest corner of Section 35 bears North 83° 09' West a distance of 867.90 feet and also from which an iron pin found on the northeast corner of a 9.78 acre tract as recorded in Deed Book 158 at page 532, Hocking County Recorder's Office, bears South 83° 09' East a distance of 30.00 feet [Said point being the North most point of the beginning of the common line between SETTLES and OLSEN],

Thence leaving the north line of Section 35 and with the center of said road, South 10° 12' 01" East a distance of 24.97 feet to a point;

Thence leaving the center of said road, North 82° 00' North

Thence leaving the center of said road, North 83° 09' West a

distance of 24.91 feet to a 5/8" iron pin; Thence South 76° 16' 24" West a distance of 269.82 feet to a wood

hub;

Thence South 34° 13' 30" East a distance of 76.55 feet to a wood

hub;

Thence South 33° 43' 30" East a distance of 53,29 feet to a wood

hub;

Thence South 45° 09' 02" East a distance of 125.73 feet to a point on the east line of Fractional Lot 1; Thence continuing along the east line of Fractional Lot 1, the

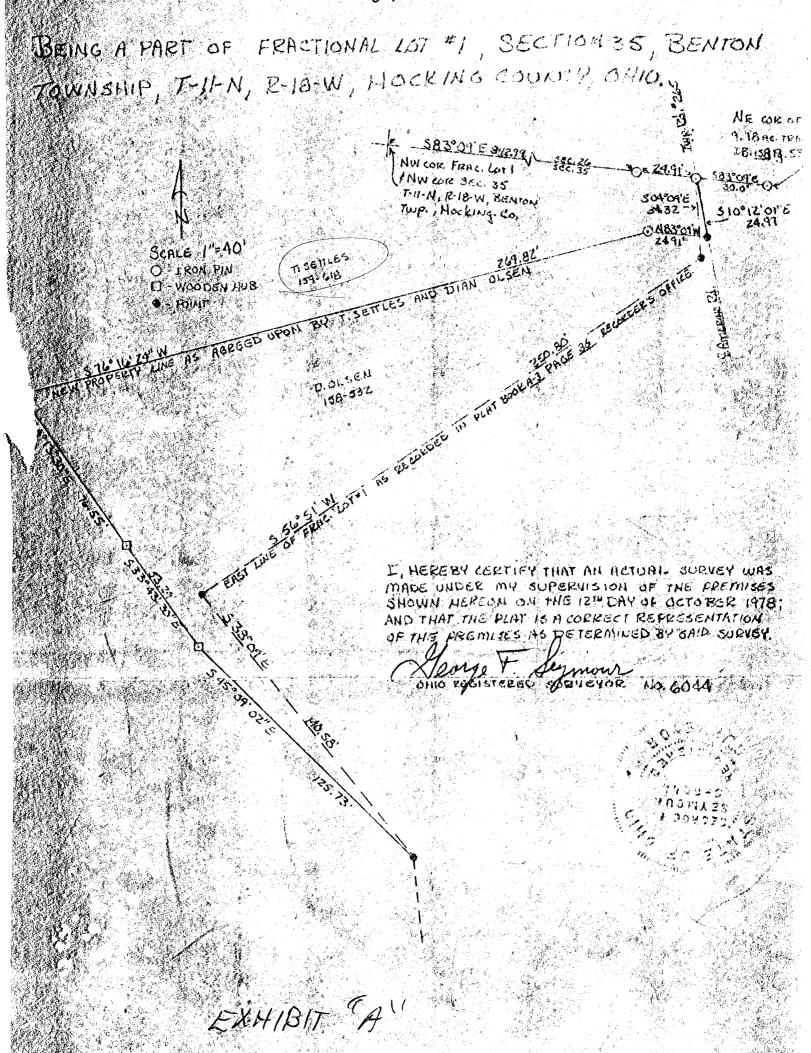
following five courses, along the clift base:

1) South 05°54' East 87.12 feet; 2) South 09° 21' West 139.26 feet; 3) South 32° 51'West 120.12 feet;

South 67° 51' West 54.12 feet; and

5) South 15° 06' West 143.54 feet, to a point at the base of the clift, said point being the south most point of the common line between

RICIA J. NANGLE FORHEY AT LAW



#### GEORGE F. SEYMOUR & ASSOCIATES Engineering, Surveying & Mapping Service Logan, Ohio 43138

Phone: 614/385-4349

Description of Survey for Dian Olson

Being a part of Fractional Lot 1 and Fractional Lot 2 situate in Section 35, T11N, R18W, Benton Township, Hocking County, State of Ohio, and more particularly described as follows:

Beginning at an iron pin found on the north line of Section 35, T11N, R18W, from which the northwest corner of said section bears
North 83° 09' West a distance of 897.90 feet;

Thence leaving the north line of said section and with the base of a cliff the following five courses:

- (1) South 26° 25' East a distance of 125.17 feet to an iron pin,
- (2) South 30° 28' East a distance of 140.81 feet to an iron pin,
- (3) South 7° 40' East a distance of 144.48 feet to an iron pin,
- (4) South 25° 43' West a distance of 202.84 feet to an iron pin, and
- (5) South 14° 35' West a distance of 244.38 feet to an iron pin;

Thence leaving the base of said cliff, North 83° 53' West a distance of 315.38 feet to a point on the east line of Fractional Lot 1, gaid east line being the top of another cliff line;

Thence with the east line of Fractional Lot 1 following the top of said cliff the following five courses:

- (1) North 15° 06 East a distance of 143.54 feet to a point,
- (2) North 67° 51' East a distance of 54.12 feet to a point,
- (3) North 32° 51' East a distance of 120.12 feet to a point,
- (4) North 9° 21' East a distance of 139.26 feet to a point, and
- (5) North 5° 54' West a distance of 87.12 feet to a point;

Thence leaving the east line of Fractional Lot 1, North 45° 09' 02" West a distance of 125.73 feet to a wood hub set on top of the cliff;

Thence North 33° 43' 30" West a distance of 53.29 feet to a wood hub set on top of the cliff;

Thence North 34° 13' 30" West a distance of 76.55 feet to a wood hub;

Thence North 76° 16' 24" East a distance of 269.82 feet to a 5/8" iron pin;

Thence South 83° 09' East a distance of 24.91 feet to a point in the center of Township Poad 265;

Thence with the center of said road, North 10° 12' 01" West a distance of 24.97 feet to an iron pin on the north line of Section 35;

Thence leaving the center of said road and with the north line of Section 35, South 83° 09' East a distance of 30.00 feet to the place of beginning, containing 5.1297 acres, more or less, subject to the right of way of Township Foad 265 and all easements of record.

The above described tract was surveyed by George F. Seymour, Ohio Registered Surveyor No. 6044, October 12, 1978.

EXHIBIT BII

#### GEORGE F. SEYMOUR & ASSOCIATES Engineering, Surveying & Mapping Service Logan, Ohio 43138

Phone: 614/385-4349

Description of survey of line agreement between Terry Settles and Dian Olson.

Being a part of Fractional Lot 1 situate in Section 35, T11N, R18W, Benton Township, Hocking County, State of Ohio, and more particularly described as follows:

Beginning at an iron pin in the center of Township Road 265 on the north line of Section 35 from which the northwest corner of Section 35 bears North 83° 09' West a distance of 367.90 feetand also from which an iron pin found on the northeast corner of a 9.78 acre tract as recorded in Deed Book 158 at page 532, Hocking County Recorder's Office, bears South 83° 09' East a distance of 30.00 feet;

Thence leaving the north line of Section 35 and with the center of said road, South 10° 12' 01" East a distance of 24.97 feet to a point;

Thence leaving the center of said road, North 83° 09' West a distance of 24.91 feet to a 5/8" iron pin;

Thence South 76° 16' 24" West a distance of 269.82 feet to a wood hub;

Thence South 34° 13' 30" East a distance of 76.55 feet to a wood hub;

Thence South 33° 43' 30" East a distance of 53.29 feet to a wood hub;

Thence south 45° 09' 02" East a distance of 125.73 feet to a point on the east line of Fractional Lot 1;

The above described line was surveyed by George F. Seymour, Ohio Registered Surveyor No. 6044, October 12, 1978,

Storget. Seymour

### AGREEMENT BETWEEN AJOINING LAND OWNERS - ORC 5301.21 -

This agreement made this 6 day of April , 1979, by and between DIAN OLSEN, single, hereinafter referred to as OLSEN, and TERRY G. SETTLES and PAULA SETTLES, husband and wife, hereinafter referred to as SETTLES, witnesseth:

Whereas the parties hereto are the owners of ajoining tracts of land situated in Section 11, Benton Township, Hocking County, Ohio; and

Whereas SETTLES is the owner of Fractional Lot 1, by Warranty Deed dated October 11, 1976, from Chester A. Blue, and recorded in Volume 159, Page 618, Hocking County deed records; and

Whereas OLSEN is the owner of part of Fractional Lot 2, by Quit Claim deed from Ruth Streitz, dated August 4, 1976, and recorded in Volume 158, Page 532, Hocking County deed records, and by Quit Claim deed recorded in Volume 148, Page 459, Hocking County deed records; and

Whereas said Fractional Lot 1 and 2 are described in Plat Book 3, Page 36, Record of Plats, Hocking County, Ohio; and

Whereas part of the land described on OLSEN'S deed is an encroachment of part of Fractional Lot 1; and

Whereas the parties want to resolve the matter of their common boundary; NOW, THEREFORE, the parties do hereby agree upon and fix; as the site of the line, common to their respective tracts, the following to wit:

Being a part of Fractional Lot 1 situate in Section 35, T11N, R18W, Benton Township, Hocking County, State of Ohio, and more particularly described as follows:

Beginning at an iron pin in the center of Township Road 265 on the north line of Section 35 from which the northwest corner of Section 35 bears North 83° 09' West a distance of 867.90 feet and also from which an iron pin found on the northeast corner of a 9.78 acre tract as recorded in Deed Book 158 at page 532, Hocking County Recorder's Office, bears South 83° 09' East a distance of 30.00 feet [Said point being the North most point of the beginning of the common line between SETTLES and OLSEN],

Thence leaving the north line of Section 35 and with the center of said road, South 10° 12' 01" East a distance of 24.97 feet to a point; Thence leaving the center of said road, North 83° 09' West a

distance of 24.91 feet to a 5/8" iron pin; Thence South 76° 16' 24" West a distance of 269.82 feet to a wood

Thence South 34° 13' 30" East a distance of 76.55 feet to a wood

hub;

hub;

Thence South 33° 43' 30" East a distance of 53,29 feet to a wood

hub; Thence South 45° 09' 02" East a distance of 125.73 feet to a point on the east line of Fractional Lot 1;

Thence continuing along the east line of Fractional Lot 1, the following five courses, along the clift base:

- 1) South 05°54' East 87.12 feet; 2) South 09° 21' West 139.26 feet;
- South 32° 51'West 120.12 feet;
- 4) South 67° 51' West 54.12 feet; and
- 5) South 15° 06' West 143.54 feet, to a point at the base of the clift, said point being the south most point of the common line between

TRANSFER COUNTY S OFFICE DAT BY HOCKING OF ENGINEESTS

ATRICIA J. NANGLE ATTORNEY AT LAW P. Q. BOX 104 LOGAN, OHIO 431ES

SETTLES and OLSEN.

[A plat showing the change in the line between the properties, where the new line is indicated by the heavy solid line, and the part of the line to be changed is shown by the heavy dashed line, is hereto annexed and marked EXHIBIT A and made a part hereof.]

And, Whereas there are clifts along most of the common line, the parties agree that OLSEN shall own the face of the clift and the natural recesses into the side of the clift, while SETTLES shall own to the edge of the top of the clift.

Said line is hereby fixed and established as between the parties hereto and all persons subsequently deriving title from them.

The legal description of the real estate now owned by OLSEN is described in EXHIBIT B, annexed to this agreement.

In Witness whereof the parties have hereunto set their hands the day and year first above written.

first above written.	
Signed in the presence of  Normal Serry Statutos  Terry & Settles  Paula Settles  Paula Settles  Faula Settles  Faula Settles  Faula Settles  Faula Settles  Faula Settles  Faula Settles	and the state of t
STATE OF OHIO, HOCKING COUNTY, SS:	
Be it remembered, that on the $3/5$ day of $May$ , 1979, before	me,
the subscribed, a notary public, in and for said County and State, personal	
came TENRY C. SETTLES & POULA SITTLES	
know to me to be the parties in the foregoing agreement, and acknowledged t	:he
signing thereof to be their voluntary act and deed.	,
In testimony Whereof, I have hereunto subscribed my name and affixed my	
official seal on the day and year last aforesaid.  [January J. Alaka]	
Echel, Il states that by that	lic.
State of Florida, County of Collier SS: My Commission and Control of the State of t	date
Be it remembered, that on theGTH day ofAPRIL, 1979, before	me
the subscribed, a notary public, in and for said County and State, persona	
came DIAN OLSEN, not married, know to me to be a party in the foregoing ag	
ment and acknowledged the signing thereof to be her voluntary act and deep	d .

In testimony Whereof, I have hereword subscribed my name and affixed my

Prepared by:
PATRICIA J. NANGLE
ATTORNEY AT LAW
P. O. BOX 104
LOGAN, OHIO 43130

RECORDED June 7 1922 IN RECORD OF Weed. OF HOCKETO COUNTY, OHIO VOL. 172. PAGE 481

official seal on the day and year dast aforesaid.

AT 3.48 0'CLOCK P M.

PLAT OF A 3,974.81 FOOT LONG BY 15 FOOT WIDE EASEMENT BENTON OF INGRESS AND EGRESS FOR PAUL AND ARNIE STAMBAUGH & SURVINION Situated in Benton Township, Hocking County, Ohio; being a 3,974.81 foot long by 15 foot wide centerline easement description of ingress and egress through part of the Northwest quarter of Section 36 and part of the Northeast quarter of Section 35, both of Township 11, Range 18.

WILLIAM & SHAROW MEDIORN 123-915 = 552° 48'50" W - 41.37' NWY+. - 561' 33' 10"W - 92.13" NORTH S 66°14' 10"W - 139.71' SCALE: PAUL & ARNIE 1" 300° STRAM BAUGH S69' 15' 30"W - 198.01' 203-390 200 300 100 LEGEND: 569°37'30"W - 319.22' • 5/8" iron pin with 1%" plastic ID cap set • Damaged 5/8" iron pin 589°43'20'W- 52.25' found in the center - N81° 28'00"W - 40.21' N14 "13'50"W - 51.47' of County Road 263 · Point - N68. 17,00.M - 83.04, - N 39° 06' 50"W - 103.92' N 51'55' 00"W - 59.65' REFERENCES: N65°45'10"W-174.23' Tax maps Deed descriptions Previous surveys N75°38'40"W-92.24' -Existing monumentation Existing public road Existing private roadway 5 89°45'30" W-90,85' -570° 34' 30" W - 45.08' 553° 24' 20"W - 44.22' 54x 51'40"W -55,40' -- 530°07'10"W - 65.43' 519° 33' 10" W - 112. 98' -5 50° 18' 50" W - 30. 01' 534°00'00"W-30.45' N78º38'30"W-35.84' N52°39'00"W-34.32, GERSTNER

N 40.25.301W. 38.59. N53°15'50'W. 83.86. N59033'50"W. 62.26' N 26° 44' 20"W. 38.30. N 70. 29.30"W. 50.78. - N1603.10.M-55.43 SURVEY. N7° 46' 40" W-154.62 Z Z N 85°10'10"W - 46.50' يرا 씽 N..01. F 1 584° 39'20"W ~ 68.63' 2 N88°13'30"W 36.94' ١ 7 • N77° 35'50"W- 29.81' يچ 71.47,00,M

NORTH EAST CORNER OF THE N81°33'00"W- 44.67' MRTHEAST QUARTER OF THE SOUTHWEST QUARTER > OF SELTION 36 N 90.00000 N 648.30'

E COUNTY ROAD 263 I hereby certify that an actual survey was made under my supervision of the premises shown hereon on the 11th day of November, 1991 and that the plat is a correct representation of the premises as described by said survey.

N12° 38' 20" E

Approved - Mathematically Hocking County Engineer's office By H Date 11-18-97

<u>,</u> aur Registered Surveyor 6344

EDWARD L. THIES

180 - 306

6

17°39'30"W 21

N 82° 49' 30"W - 43.11' -N 73° 19' 50"W - 39.45' N 61° 09' 10"W - 64.61'

Survey by:

Larry P. Gerstner - Engineering and Surveying 119 West Main St., Logan, Ohio 43138 385-4260

Situated in Benton Township, Hocking County, Ohio; being a 3,974.81 foot long by 15 foot wide centerline easement description of ingress and egress through part of the Northwest quarter of Section 36 and part of the Northeast quarter of Section 35, both of Township 11, Range 18; and being more particularly described as follows:

Commencing for reference at the Northeast corner of the West half of the Northeast quarter of the Southwest quarter of said Section 36; thence North 90 degrees 00 minutes 00 seconds West a distance of 648.30 feet to a damaged 5/8" iron pin found in the center of County Road 263, Potter Ridge Road; thence not following the center of said County Road 263 North 12 degrees 38 minutes 20 seconds East a distance of 469.39 feet to a 5/8" iron pin set in the center of said County Road 263 and being the point of Beginning of the centerline surveyed easement to be described;

the centerline surveyed easement to be described;
thence leaving the center of said Courty Road 263 and with the center of an existing private roadway the following 49 bearings and distances:

ter of an existing private roadway	che lollow	1119	49	bear ings	and
tances: 1) North 61 degrees 09 minutes 2	0 seconds	West	a	distance	of
64.61 feet to a 5/8" iron pin set 2) North 73 degrees 19 minutes 5	0 seconds	West	a	distance	of
39.45 feet to a 5/8" iron pin set 3) North 82 degrees 49 minutes 30		West	a	distance	of
43.11 feet to a 5/8" iron pin set 4) North 87 degrees 39 minutes 2		West	a	distance	of
63.19 feet to a 5/8" iron pin set 5) North 81 degrees 33 minutes 0		West	a	distance	of
44.67 feet to a 5/8" iron pin set 6) North 71 degrees 47 minutes 00		West	a	distance	of
61.80 feet to a 5/8" iron pin set 7) North 77 degrees 35 minutes 50		West	a	distance	of
29.81 feet to a 5/8" iron pin set 8) North 88 degrees 13 minutes 30		West	a	distance	of
36.94 feet to a 5/8" iron pin set 9) South 84 degrees 39 minutes 20		West	a	distance	of
68.63 feet to a 5/8" iron pin set; 10) North 85 degrees 10 minutes 10	;	West	a	distance	of
46.50 feet to a 5/8" iron pin set; 11) North 70 degrees 29 minutes 30	;	West	a	distance	of
50.78 feet to a 5/8" iron pin set; 12) North 59 degrees 33 minutes 50	;	West	a	distance	of
62.26 feet to a 5/8" iron pin set; 13) North 53 degrees 15 minutes 50		West	a	distance	of
83.86 feet tó a 5/8" iron pin set: 14) North 40 degrees 25 minutes 30		West	a	distance	of
98.59 feet to a 5/8" iron pin set; 15) North 45 degrees 01 minutes 50	;	West	a	distance	of
88.74 feet to a 5/8" iron pin set; 16) North 19 degrees 09 minutes 50	;	West	a	distance	of
25.51 feet to a 5/8" iron pin set; 17) North 1 degree 30 minutes 40	;	West	a	distance	of
88.25 feet to a 5/8" iron pin set; 18) North 3 degrees 03 minutes 10	;	West	a	distance	of
72.66 feet to a 5/8" iron pin set; 19) North 7 degrees 59 minutes 50	;	West	a	distance	of
76.86 feet to a 5/8" iron pin set; 20) North 7 degrees 46 minutes 40	;	West	a	distance	οť
154.62 feet to a 5/8" iron pin set 21) North 11 degrees 03 minutes 10	t;	West	a.	distance	of
55.43 feet to a 5/8" iron pin set; 22) North 26 degrees 44 minutes 20	:	West	ā	distance	of
38.30 feet to a 5/8" iron pin set; 23) North 52 degrees 39 minutes 00	;	West	a	distance	of
34.32 feet to a 5/8" iron pin set; 24) North 78 degrees 38 minutes 30	:	West	a	distance	of
35.84 feet to a 5/8" iron pin set; 25) South 86 degrees 16 minutes 00	;	West	a	distance	of
257.97 feet to a 5/8" iron pin set 26) South 86 degrees 52 minutes 00	Ξ;	West	a	distance	of
218.29 feet to a 5/8" iron pin set 27) South 81 degrees 11 minutes 30	<b>:</b> ;	West	a	distance	of
51) Doddi of dodiges if mindees of	, nocotima	11000	a	arbeance	~ L

78.55 feet to a 5/8" iron pin set; 28) South 75 degrees 27 minutes 20 seconds West οf distance 33.35 feet to a 5/8" iron pin set; 29) South 50 degrees 28 minutes 50 seconds 30.01 feet to a 5/8" iron pin set; West of distance 30) South 34 degrees 00 minutes 00 seconds West distance of 30.45 feet to a 5/8" iron pin set; 31) South 19 degrees 33 minutes 10 seconds 112.98 feet to a 5/8" iron pin set; West distance of 32) South 30 degrees 07 minutes 10 seconds West distance of 65.43 feet to a 5/8" iron pin set; 33) South 42 degrees 51 minutes 40 seconds 55.40 feet to a 5/8" iron pin set; West distance of 34) South 53 degrees 24 minutes 20 seconds 44.22 feet to a 5/8" iron pin set; West distance of 35) South 70 degrees 34 minutes 30 seconds 45.08 feet to a 5/8" iron pin set; West distance of 36) South 89 degrees 45 minutes 30 seconds West a distance οf 90.85 feet to a 5/8" iron pin set; 37) North 75 degrees 38 minutes 40 seconds of West distance 92.24 feet to a 5/8" iron pin set; 38) North 65 degrees 45 minutes 10 seconds 174.23 feet to a 5/8" iron pin set; West distance of 39) North 51 degrees 55 minutes 00 seconds 59.65 feet to a 5/8" iron pin set; West distance οf 40) North 39 degrees 06 minutes 50 seconds West of a distance 103.92 feet to a 5/8" iron pin set; 41) North 68 degrees 12 minutes 00 seconds 83.09 feet to a 5/8" iron pin set; West distance of 42) North 74 degrees 23 minutes 50 seconds 51.47 feet to a 5/8" iron pin set; West distance of 43) North 81 degrees 28 minutes 00 seconds 40.21 feet to a 5/8" iron pin set; West distance of 44) South 89 degrees 43 minutes 20 seconds West οť а distance 52.25 feet to a 5/8" iron pin set; 45) South 69 degrees 37 minutes 30 seconds 319.22 feet to a 5/8" iron pin set; West of a distance 46) South 69 degrees 15 minutes 30 seconds 198.01 feet to a 5/8" iron pin set; West of distance 47) South 66 degrees 14 minutes 10 seconds 139.71 feet to a 5/8" iron pin set; West distance a οf 48) South 61 degrees 33 minutes 10 seconds West distance 92.13 feet to a 5/8" iron pin set;
49) South 52 degrees 48 minutes 50 seconds. West a distance of 41.37 feet to a 5/8" iron pin set and being the end of the 3,974.81 foot long centerline surveyed easement.

The above 3.974.81 foot long by 15 foot wide easement of ingress and egress is intended to describe an existing private roadway running westward from County Road 263 through the lands of Edward L. Thies, deed reference Volume 180, Page 306, and E. Paul and Arnie Stambaugh, deed reference Volume 203, Page 390, to the lands of William and Sharoh Medford, deed reference Volume 123, Page 915, all of the Hocking County Recorder's Office. This easement survey was based upon information obtained from tax maps, deed descriptions, previous surveys, existing monumentation, an existing public road, and an existing private roadway. The reference bearing for this survey is that set by registered surveyor no. 6044 making the North line of the West half of the Northeast quarter of the Southwest quarter of Section 36 as North 90 degrees 00 minutes 00 seconds West. All iron pins set by this survey are capped by a 1-1/4" plastic identification cap. The above described property was surveyed by Larry P. Gerstner, Ohio Registered Surveyor No. 6344, on November 11, 1991.

LARRY P.
GERSTNER
S-6344

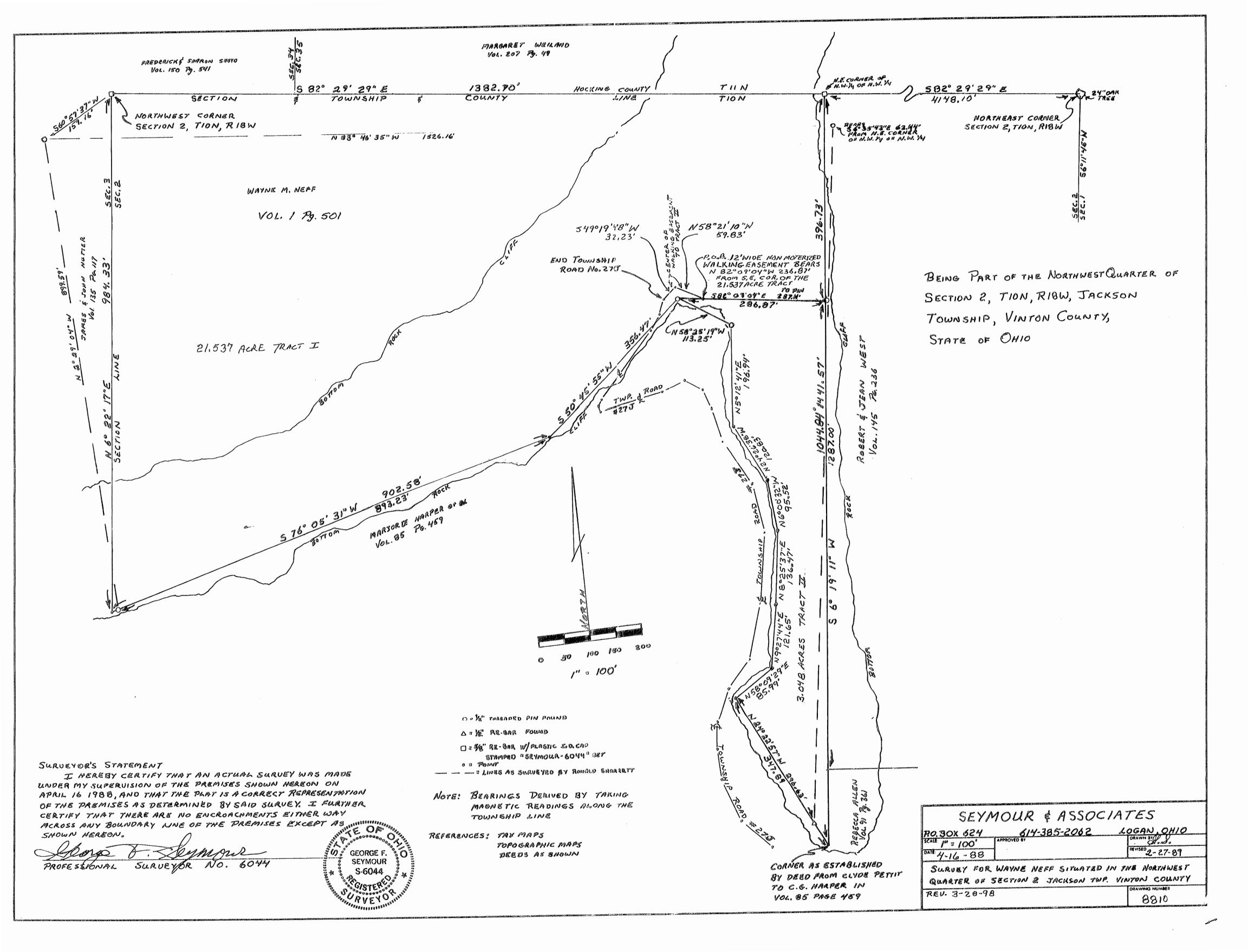
DVE

Approved • Mathematically
Hocking County Engineer's office
By Date 1F18-91

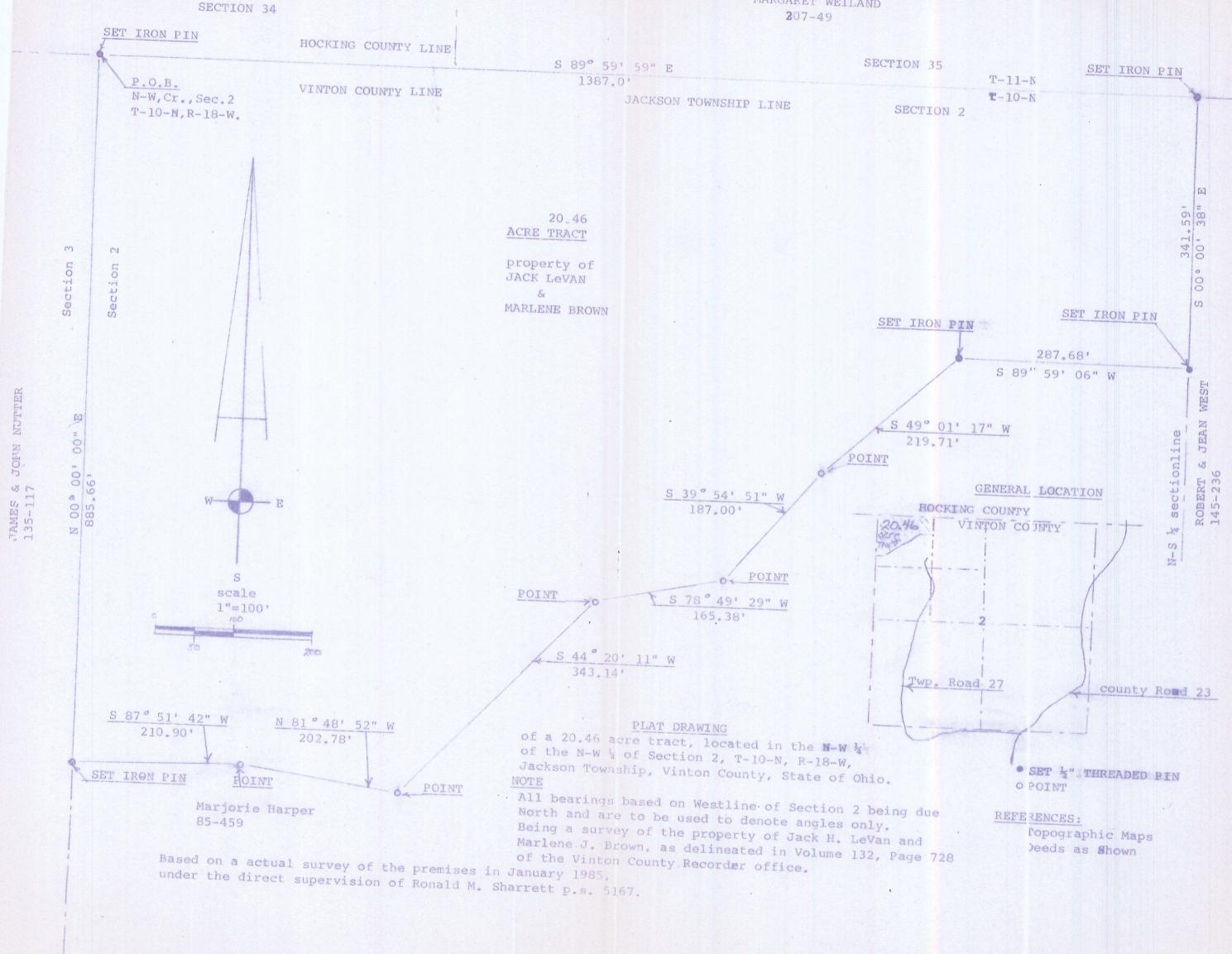
Survey by:

Vary P. Verster

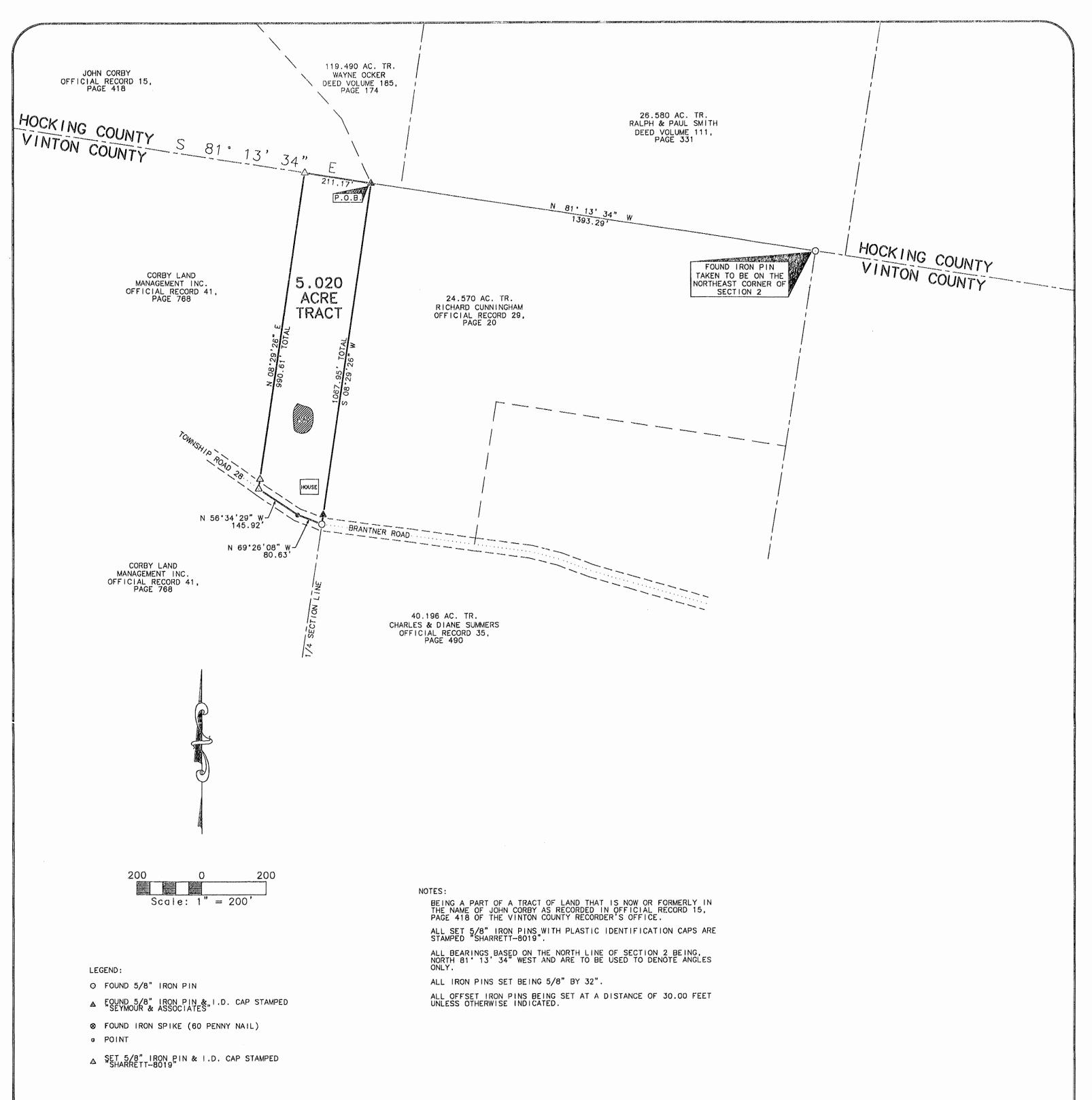
Larry P. Gerstner - Engineering and Surveying 119 West Main Street, Logan, Ohio 43138 385-4260



MARGARET WEILAND 207-49



DATE



REFERENCES:

DEEDS AS NOTED
COUNTY MAPS
PREVIOUS SURVEYS
EXISTING MONUMENTS

REVISIONS

DATE

P.R.S. 9-26-02

FILENAME:

I HEREBY CERTIFY THAT AN ACTUAL SURVEY WAS MADE UNDER MY DIRECT SUPERVISION OF THE PREMISES SHOWN HEREON ON THE 26th DAY OF SEPTEMBER, 2002 AND THAT THE PLAT IS A CORRECT REPRESENTATION OF THE PREMISES AS DETERNIMED BY SAID SURVEY. I FURTHER CERTIFY THAT THERE ARE NO ENCROACHMENTS EITHER WAY ACROSS ANY BOUNDARY EXCEPT AS SHOWN.

PAUL SHARRETT PROFESSIONAL SURVEYOR NO. 8019

SHEET

FOR: JOHN CORBY

EGPT

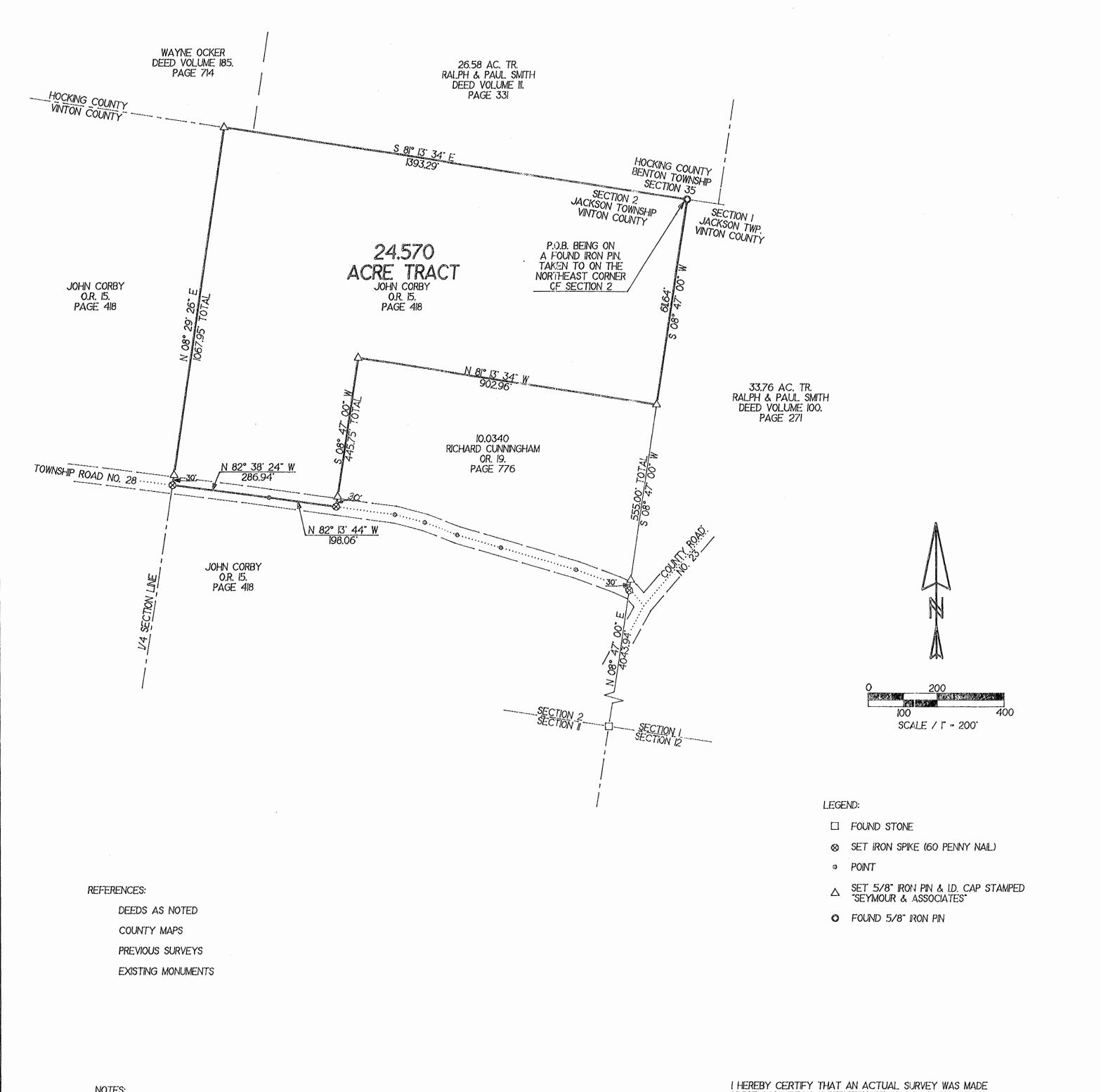
SITUATED IN THE NORTHEAST QUARTER OF SECTION 2, T-10-N, R-18-W, JACKSON TOWNSHIP, VINTON COUNTY, STATE OF OHIO

V10209.DWG

ECTION 2, SHARRETT S-8019



24 SOUTH PAINT ST. SUITE 24 CHILLICOTHE, OHIO 45601



NOTES:

REVISIONS

SHEET

BEING A PART OF A TRACT OF LAND THAT IS NOW OR FORMERLY IN THE NAME OF JOHN CORBY AS RECORDED IN OFFICAL RECORD IS. PAGE 418 OF THE VINTON COUNTY RECORDER'S OFFICE.

ALL 5/8" IRON PIN WITH PLASTIC IDENTIFICATION CAP STAMPED "SEYMOUR & ASSOCIATES"

ALL BEARINGS BASED ON THE EAST LINE OF SECTION 2 BEING. NORTH 08° 47' OO" EAST AND ARE TO BE USED TO DENOTE ANGLES ONLY.

ALL IRON PINS SET BEING 5/8" BY 36".

I HEREBY CERTIFY THAT AN ACTUAL SURVEY WAS MADE UNDER MY DIRECT SUPERVISION OF THE PREMISES SHOWN HEREON ON THE 21 OF AUGUST. 1996 AND THAT THE PLAT IS A CORRECT REPRESENTATION OF THE PREMISES AS DETERMINED BY SAID SURVEY, I FURTHER CERTIFY THAT THERE ARE NO ENCROACHMENTS EITHER WAY ACROSS ANY BOUNDARY EXCEPT AS SHOWN HEREON.

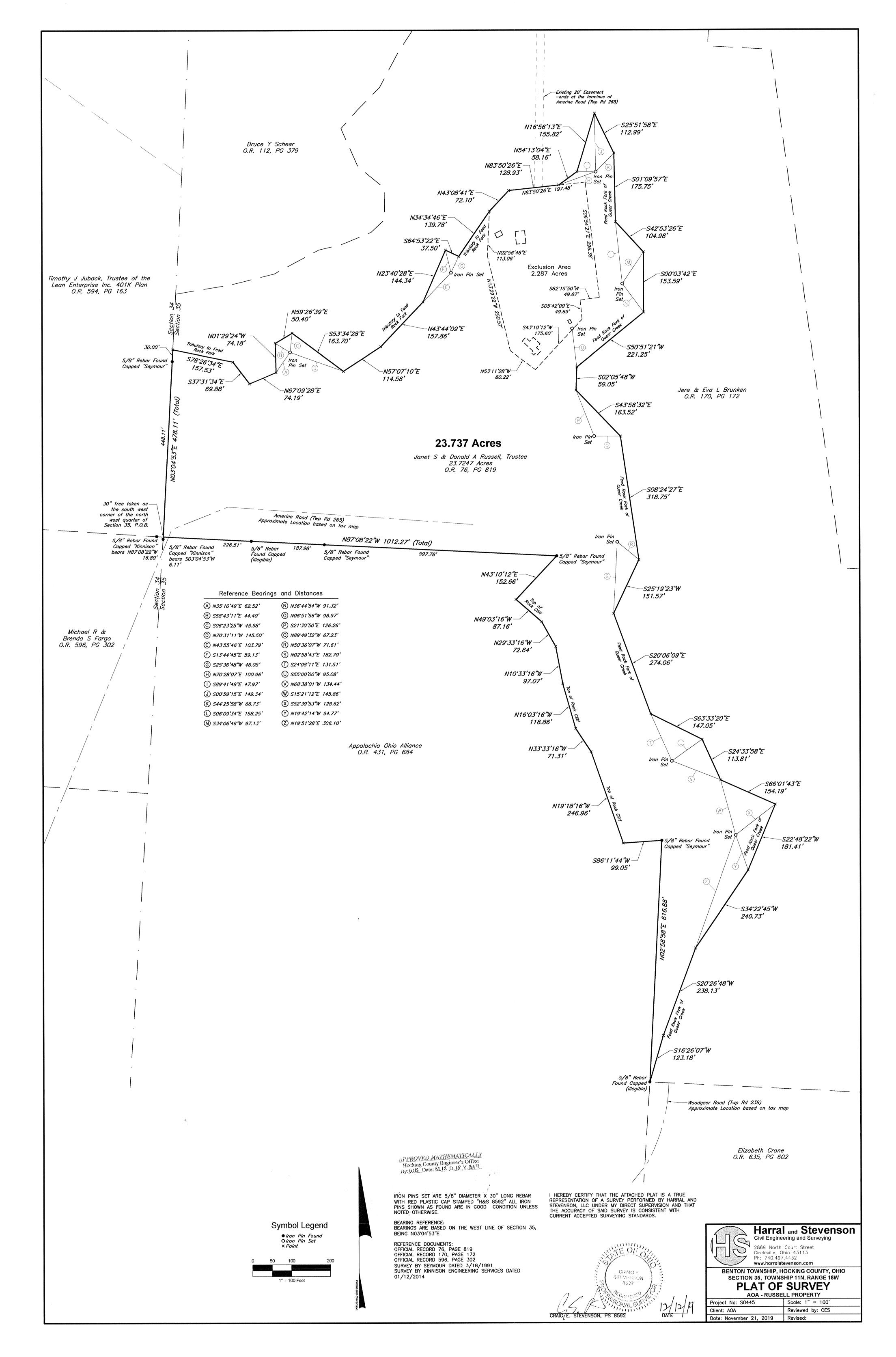
PROFESSIONAL SURVEYOR NO. 6044

BEING SITUATED IN THE NORTHEAST
QUARTER OF SECTION 2. T-IO-N. R-I8-W.
JACKSON TOWNSHIP. VINTON COUNTY. STATE OF OHIO.

P.R.S. 8/21/96 FILENAME: SURVEY3 / VI95008 CADD6 / VI95008.GCD

GEORGE SEYMOUR \*





## Legal Description Benton Township, Hocking County, Ohio Section 35, Township 11N, Range 18W AOA Russell – 23.737 Acres

Situated in the Township of Benton, County of Hocking, and State of Ohio and in the Congress Lands East of the Scioto River Section 35, Township 11N, Range 18W being more particularly bounded and described as follows:

Being all of a 23.7247 acre tract described in Official Record 76, Page 819, in the Hocking County Recorder's Office;

Beginning at a 30" Tree taken as the south west corner of the north west quarter of Section 35 (from which a 5/8" Rebar Found Capped "Kinnison" bears S03°04'53"W 6.11 feet, a second 5/8" Rebar Found Capped "Kinnison" bears N87°08'22"W 16.80 feet), being the **TRUE POINT OF BEGINNING**;

Thence with the west line of Section 35 and the west line of said 23.7247 acre tract N03°04'53"E (passing a 5/8" Rebar Found Capped "Seymour" at 448.11 feet) 478.11 feet to a point in a tributary creek to Feed Rock Fork;

Thence with the north line of said 23.7247 acre tract and with the center of a tributary creek to Feed Rock Fork the following fifteen calls:

- 1. S78°26'34"E 157.53 feet to a point;
- 2. S37°31'34"E 69.88 feet to a point;
- 3. N67°09'28"E 74.19 feet to a point (from which an Iron Pin Set bears N35°10'49"E 62.52 feet);
- 4. N01°29'24"W 74.18 feet to a point (from which an Iron Pin Set bears S58°43'11"E 44.40 feet);
- 5. N59°26'39"E 50.40 feet to a point (from which an Iron Pin Set bears S06°23'25"W 48.98 feet);
- 6. S53°34'28"E 163.70 feet to a point (from which an Iron Pin Set bears N70°31'11"W 145.50 feet):
- 7. N57°07'10"E 114.58 feet to a point;
- 8. N43°44'09"E 157.86 feet to a point (from which an Iron Pin Set bears N43°55'46"E 103.79 feet);
- 9. N23°40'28"E 144.34 feet to a point (from which an Iron Pin Set bears S13°44'45"E 59.13 feet):
- 10. S64°53'22"E 37.50 feet to a point (from which an Iron Pin Set bears S25°36'48"W 46.05 feet);
- 11. N34°34'46"E 139.78 feet to a point;
- 12. N43°08'41"E 72.10 feet to a point;

- 13. N83°50'26"E 128.93 feet to a point (from which an Iron Pin Set bears N70°28'07"E 100.96 feet);
- 14. N54°13'04"E 58.16 feet to a point (from which an Iron Pin Set bears S89°41'49"E 47.97 feet);
- 15. N16°56'13"E 155.82 feet to a point in the Feed Rock Fork of Queer Creek (from which an Iron Pin Set bears S00°59'15"E 149.34 feet);

Thence with the east line of said 23.7247 acre tract and with the Feed Rock Fork of Queer Creek the following seventeen calls:

- 1. S25°51'58"E 112.99 feet to a point (from which an Iron Pin Set bears S44°25'58"W 66.73 feet);
- 2. S01°09'57"E 175.75 feet to a point (from which an Iron Pin Set bears S06°09'34"E 158.25 feet);
- 3. S42°53'26"E 104.98 feet to a point (from which an Iron Pin Set bears S34°06'46"W 97.13 feet);
- 4. S00°03'42"E 153.59 feet to a point (from which an Iron Pin Set bears N36°44'54"W 91.32 feet);
- 5. S50°51'21"W 221.25 feet to a point (from which an Iron Pin Set bears N06°51'56"W 98.97 feet);
- 6. S02°05'48"W 59.05 feet to a point (from which an Iron Pin Set bears S21°30'50"E 126.26 feet);
- 7. S43°58'32"E 163.52 feet to a point (from which an Iron Pin Set bears N89°49'32"W 67.23 feet);
- 8. S08°24'27"E 318.75 feet to a point (from which an Iron Pin Set bears N50°36'07"W 71.61 feet);
- 9. S25°19'23"W 151.57 feet to a point (from which an Iron Pin Set bears N02°58'43"E 182.70 feet);
- 10. S20°06'09"E 274.06 feet to a point (from which an Iron Pin Set bears S24°08'11"E 131.51 feet);
- 11. S63°33'20"E 147.05 feet to a point (from which an Iron Pin Set bears S55°00'00"W 95.08 feet);
- 12. S24°33'58"E 113.81 feet to a point (from which an Iron Pin Set bears N68°38'01"W 134.44 feet, a second Iron Pin Set also bears S15°21'12"E 145.86 feet);
- 13. S66°01'43"E 154.19 feet to a point (from which an Iron Pin Set bears S52°39'53"W 128.62 feet);
- 14. S22°48'22"W 181.41 feet to a point (from which an Iron Pin Set bears N19°42'14"W 94.77 feet);

- 15. S34°22'45"W 240.73 feet to a point (from which an Iron Pin Set bears N19°51'28"E 306.10 feet);
- 16. S20°26'48"W 238.13 feet to a point;
- 17. S16°26'07"W 123.18 feet to a 5/8" Rebar Found Capped (illegible) at the southernmost corner of said 23.7247 acre tract, also being the southwest corner of Fractional Lot 3;

Thence with the west line of said 23.7247 acre tract and with the line common to Fractional Lots 3 and 9 N02°58'58"E 616.88 feet to a 5/8" Rebar Found Capped "Seymour";

Thence continuing with the west line of said 23.7247 acre tract and the line common to Fractional Lots 3 and 9, and following the top of the rock cliff the following eight calls:

- 1. S86°11'44"W 99.05 feet to a point;
- 2. N19°18'16"W 246.96 feet to a point;
- 3. N33°33'16"W 71.31 feet to a point;
- 4. N16°03'16"W 118.86 feet to a point;
- 5. N10°33'16"W 97.07 feet to a point;
- 6. N29°33'16"W 72.64 feet to a point;
- 7. N49°03'16"W 87.16 feet to a point;
- 8. N43°10'12"E 152.66 feet to a 5/8" Rebar Found Capped "Seymour" at the bottom of the Rock Cliff, also being a corner common to Fractional Lots 2, 3 and 9;

Thence with a south line of said 23.7247 acre tract and with the line common to Fractional Lots 2 and 9 N87°08'22"W (passing a 5/8" Rebar Found Capped at 597.78 feet, also passing a 5/8" Rebar Found Capped (illegible) at 785.76 feet) 1012.27 feet to the **TRUE POINT OF BEGINNING**;

Containing 23.737 Acres, more or less;

Subject to all existing rights-of-way and easements of record.

Bearings are based on the west line of Section 35, being N03°04'53"E.

Iron Pins Set are 5/8" diameter x 30" long rebar with 11/4" diameter red plastic cap stamped "H&S 8592"

I, Craig E. Stevenson P.S. 8592, hereby certify that the foregoing legal description is a true representation of the conditions as they existed on November 14, 2019 and that the accuracy of same is consistent with accepted surveying standards.

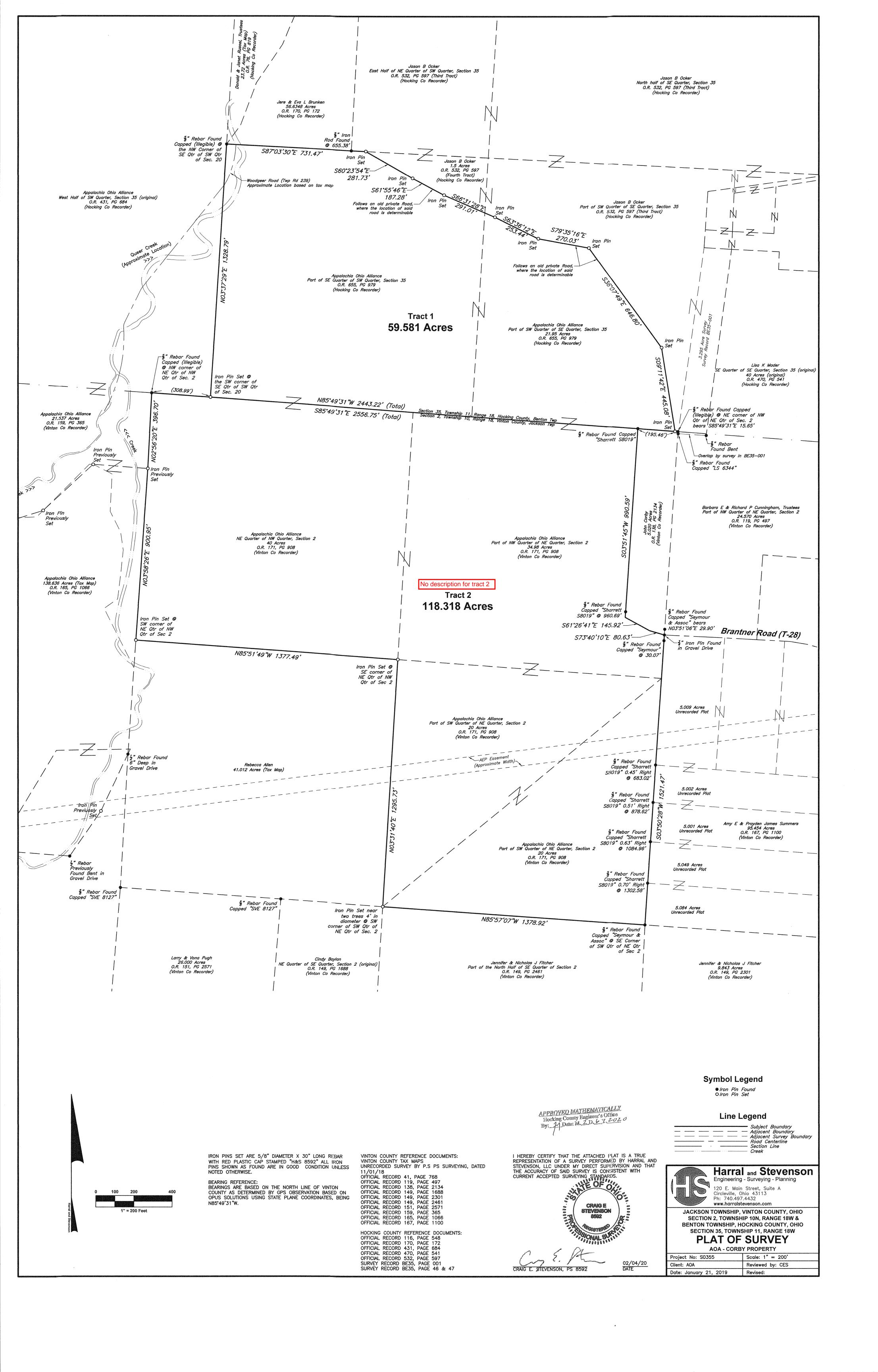
Craig E. Stevenson P.S. 8592/11 SUR

Harral and Stevenson

Date (

APPROVED MATHEMATICALL'A Hocking County Engineer's Office By: WB Date: M.12 D.18 Y.2019

EVENSON 8592



## Legal Description Benton Township, Hocking County, Ohio Section 35, Township 11N, Range 18W AOA – Corby Property Tract 1 – 59.581 Acres

Situated in Benton Township, Hocking County, Ohio and in the Congress Lands East of the Scioto River Section 35, Township 11N, Range 18W, being more particularly bounded and described as follows:

Being a part of the south east quarter of the south west quarter of said Section 35, and all of a 21.95 acre tract (part of the south west quarter of the south east quarter of said Section 35), being all of the lands described in Official Record 655, Page 979, in the Hocking County Recorder's Office;

Beginning for reference at a 5/8" Rebar Found Capped (Illegible) at the north west corner of the north east quarter of the north west quarter of Section 2, also being on the line between Section 2, Township 10 and Section 35, Township 11, and the line between Hocking County and Vinton County;

Thence with said Section, Township and County line S85°49'31"E 308.99 feet to an Iron Pin Set at the south west corner of the south east quarter of the south west quarter of Section 35, being the **TRUE POINT OF BEGINNING**;

Thence with the west line of the south east quarter of the south west quarter of Section 35, and also crossing Queer Creek and Woodgeer Road N03°37'29"E 1328.79 feet to a 5/8" Rebar Found Capped (Illegible) at the north west corner of the south east quarter of the south west quarter of Section 35, also being the south west corner of a 56.6348 acre tract described in Official Record 170, Page 172;

Thence with the north line of the south east quarter of the south west quarter of Section 35 S87°03'30"E (passing a 5/8" Iron Rod Found at the south east corner of said 56.6348 acre tract at 655.38 feet) 731.47 feet to an Iron Pin Set;

Thence following what remains of an old private road, taken to be the south line of a 1.5 acre tract described in Official Record 532, Page 597, through the south east quarter of the south west quarter of Section 35 S60°23'54"E 281.73 feet to an Iron Pin Set;

Thence continuing with said road, the south line of said 1.5 acre tract and through the south east quarter of the south west quarter of Section 35 S61°55'46"E 187.28 feet to an Iron Pin Set;

Thence continuing with said road, partly with the south line of said 1.5 acre tract, partly with the north line of said 21.95 acre tract, partly through the south east quarter of the south west quarter of Section 35, and partly through the south west quarter of the south east quarter of Section 35 S66°31'28"E 291.01 feet to an Iron Pin Set;

Thence following evidence of occupation using the combination of said road and a fence and the description of the north line of said 21.95 acre tract and through the south west quarter of the south east quarter of Section 35 the following four calls:

S63°36'12"E 253.44 feet to an Iron Pin Set:

S79°35'16"E 270.03 feet to an Iron Pin Set:

S36°07'49"E 646.80 feet to an Iron Pin Set;

S09°11'42"E 445.08 feet to an Iron Pin Set in at the south east corner of said 21.95 acre tract, also being in said Section, Township and County Line and in the north line of a 5.020 acre tract described in Official Record 138, Page 2134 in the Vinton County Recorder's Office (a 5/8" Rebar Found Capped (Illegible) Found at the north east corner of said 5.020 acre tract bears S85°49'31"E 15.65 feet);

Thence with said Section, Township and County Line, partly with the north line of said 5.020 acre tract and partly with the south line of said 21.95 acre tract N85°49'31"W (passing a 5/8" Rebar Found Capped "Sharrett S8019" at 195.46 feet) 2443.22 feet to the **TRUE POINT OF BEGINNING**;

Containing 59.581 Acres, more or less.

Subject to all existing rights-of-way and easements of record.

Bearings are based on the north line of Vinton County as determined by GPS observation based on OPUS solutions using State Plane Coordinates, being N85°49'31"W.

Iron Pins Set are 5/8" diameter x 30" long rebar with red plastic cap stamped "H&S 8592"

I hereby certify that the foregoing legal description and the attached plat are a true representation of the conditions as they existed on the date of the survey and that the accuracy of same is consistent with accepted surveying standards.

CRAIG E STEVENSON 8592

Craig É. Stevenson P.S. 8592

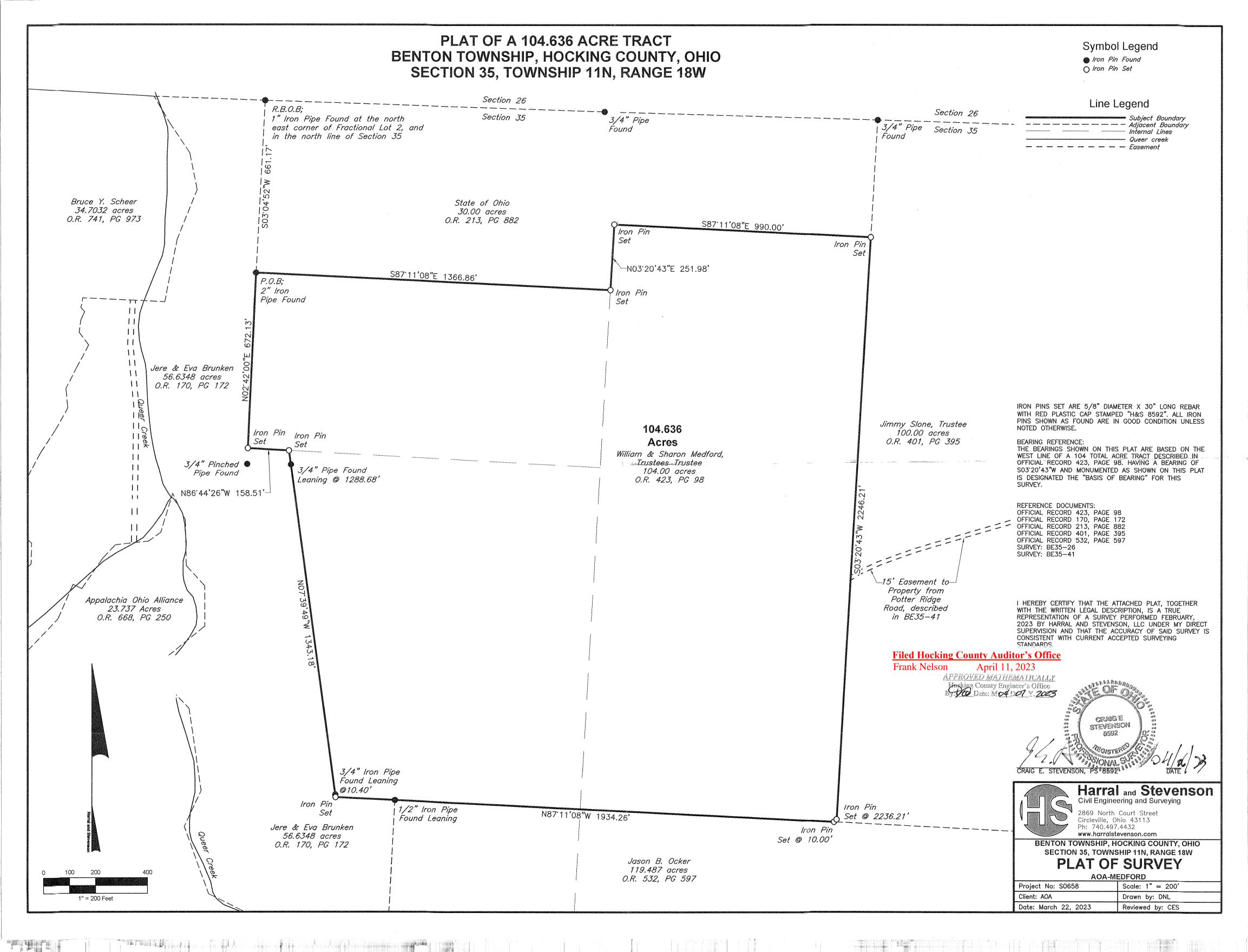
APPROVED MATHEMATICALLY
Hocking County Engineer's Office

21 Dam: M. 2 D. 6 7. 2020

Harral and Stevenson

February 4, 2020

Date



## Legal Description Benton Township, Hocking County, Ohio Section 35, Township 11N, Range 18W AOA Medford – 104.636 Acres

Situated in the Township of Benton, County of Hocking, and State of Ohio and in the Congress Lands East of the Scioto River Section 35, Township 11N, Range 18W being more particularly bounded and described as follows:

Being all of a 50 acre tract (Tract 1), all of a 20 acre tract (Tract 2), all of a 14 acre tract (Tract 3), and all of a 20 acre tract (Tract 4), (104 acres in total) being Parcel Number 010004660000, all conveyed to William and Sharon Medford, trustees in Official Record 423, Page 98, in the Hocking County Recorder's Office;

Beginning at a 1" Pipe Found at the north east corner of Fractional Lot 2, in the north line of Section 35, at the north east corner of a 56.6348 acre tract conveyed to Jere and Eva Brunkin in Official Record 170, page 172, and at the north west corner of a 30.00 acre tract conveyed to the State of Ohio in official Record 213, page 882;

Thence with an east line of said 56.6348 acre tract, and the west line of said 30.00 acre tract \$03°04'52"W 661.17 feet to a 2" Iron Pipe Found at the south west corner of said 30.00 acre tract and at a north west corner of said 104 acre tract, said 2" Pipe being the TRUE POINT OF BEGINNING;

Thence with the common lines of said 30.00 acre tract and said 104 acre tract the following three (3) calls;

\$87°11'08"E 1366.86 feet to an Iron Pin Set;

N03°20'43"E 251.98 feet to an Iron Pin Set:

S87°11'08"E 990.00 feet to an Iron Pin Set at a north east corner of said 104 acre tract, at a south east corner of said 30.00 acre tract, and in the west line of a 100.00 acre tract conveyed to Jimmy Slone, Trustee in Official Record 401, page 395;

Thence with the east line of said 104 acre tract, and the west line of said 100.00 acre tract \$03°20'43"E (passing an Iron Pin Set at 2236.21 feet) 2246.21 feet to a Point in a tree, at the south east to said 104 acre tract, the south west corner of said 100.00 acre tract, and in the north line of a 119.487 Total acre tract conveyed to Jason B. Ocker in Official Record 532, page 597;

Thence with the south line of side 104 acre tract and the north line of said 119.487 acre tract N87°11'08"W (passing an Iron Pin Set at 10.00 feet, and a 3/4" Iron Pipe Found Leaning at 1705.60 feet) 1934.26 feet to an Iron Pin Set at the south west corner of said 104 acre tract, and a common corner to said 54.6348 acre tract;

Thence with the common lines between said 104 acre tract and said 56.56.6348 acre tract the following three (3) calls;

N07°39'49"W (passing a 3/4" Iron Pipe Found Leaning at 10.40 feet and at 1288.68 feet) 1343.18 feet to an Iron Pin Set;

N86°44'26"W 158.51 feet to an Iron Pin Set;

N02°42'00"E 672.13 feet to the TRUE POINT OF BEGINNING;

Containing 104.636 Acres, more or less;

Subject to all existing rights-of-way and easements of record.

Bearings are based on the west line of said 104 acre tract, being S03°20'43"W.

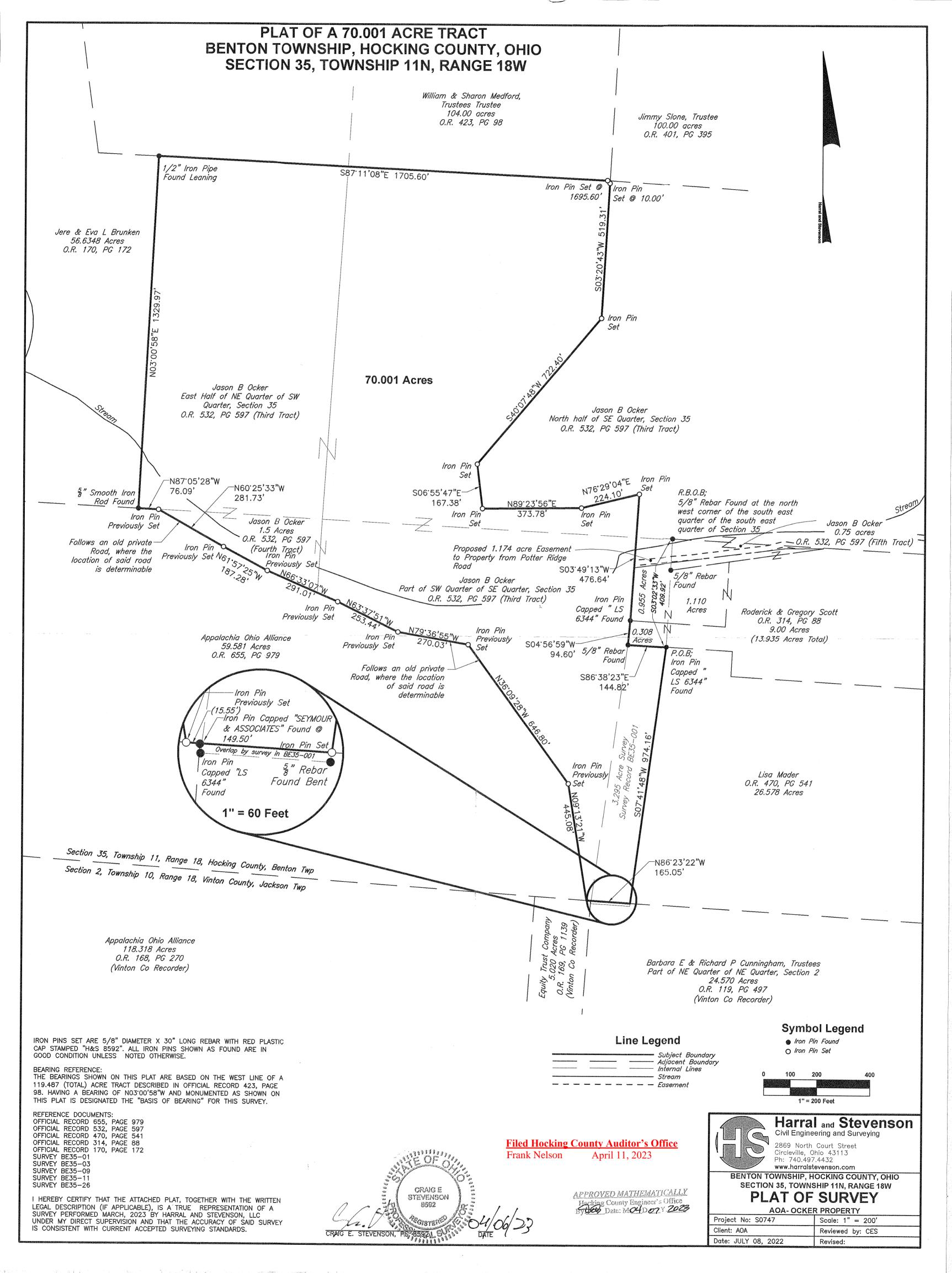
Iron Pins Set are 5/8" diameter x 30" long rebar with  $1\frac{1}{4}$ " diameter red plastic cap stamped "H&S 8592". All Iron Pins Shown as Found are in good Condition unless noted otherwise.

I, Craig E. Stevenson P.S. 8592, hereby certify that the foregoing legal description is a true representation of the conditions as they existed in February 2023 and that the accuracy of same is consistent with accepted surveying standards.

APPROVED MATHEMATICALLY
Hocking County Engineer's Office
By DB Date: Mo4 Do1 y 2023

Craig E. Stevenson P.S. 8592 Harral and Stevenson CRAIG E STEVENSON 8592 OF GISTERED

04/04/23 Date



## Legal Description Benton Township, Hocking County, Ohio Section 35, Township 11N, Range 18W AOA Ocker – 70.001 Acres

Situated in the Township of Benton, County of Hocking, and State of Ohio and in the Congress Lands East of the Scioto River Section 35, Township 11N, Range 18W being more particularly bounded and described as follows:

Being part of a 100 acre tract (Third Tract), part of the forth tract, part of a 0.75 acre tract (fifth tract) (119.487 Total Acres) all conveyed to Jason B. Ocker in Official Record 76, Page 819, in the Hocking County Recorder's Office;

Beginning for reference at a 5/8" Rebar Found at the north west corner of the south east quarter of the south east quarter of Section 35;

Thence \$03°02'33"W 409.92 feet to an Iron Pin Capped "LS 6433" at the south east corner of a 0.308 acre tract, and a common corner of a 9.00 acre tract both conveyed to Roderick & Gregory Scott in Official Record 314, page 88, and at the north west corner of a 26.578 acre tract conveyed to Lisa Mader in Official Record 470, page 541. Said Iron Pin Capped "LS 6433" being the TRUE POINT OF BEGINNING;

Thence with the west line of said 26.578 acre tract and the east line of said 119.487 acre tract **\$07°41'48"W 974.16 feet** to an **Iron Pin Set** t the pouth west corner of said 26.578 acre tract, in the south line of Section 35, and in the Hocking County;

Thence with the south line of said 119.487 acre tract, the south line Section 35, and the south of Hocking County N86°23'22"W (passing an Iron Pin Capped "SEYMOUR & ASSOCIATES" at 149.40') 165.05 feet to an Iron Pin Previously Set at the south east corner of a 59.581 acre tract conveyed to Appalachia Ohio Alliance in Official Record 655, page 979;

Thence with the common lines of said 119.487 acre tract and a 59.581 acre tract conveyed to Appalachia Ohio Alliance in Official Record 655, page 979, and with an old private road where the location of said road is determined the following seven (7) calls;

N09°13'21"W 445.08 feet to an Iron Pin Previously Set;

N36°09'28"W 646.80 feet to an Iron Pin Previously Set;

N79°36'55"W 270.03 feet to an Iron Pin Previously Set;

N63°37'51"W 253.44 feet to an Iron Pin Previously Set;

N66°33'07"W 291.01 feet to an Iron Pin Previously Set;

N61°57'25"W 187.28 feet to an Iron Pin Previously Set;

N60°25'33"W 281.73 feet to an Iron Pin Previously Set;

Thence with a south line of said 119.487 acre tract, and the north line of said 59.581 acre tract N87°05'28"W 76.09 feet to a 5/8" Smooth Iron Rod Found at a south west corner of said 119.487 acre tract and the south east corner of a 56.6348 acre tract conveyed to Jere & Eva Brunken in Official Record 170, page 172;

Thence with the west line of said 119.487 acre tract, and an east line of said 56.6348 acre tract N03°00 68"E 1329.97 feet to a 1/2" Iron Pipe Found Leaning at the north west corner of said 119.487 acre tract, a common corner of said 56.6348 acre tract, and in the north line of a 104 acre tract (Total) conveyed to William & Sharon Medford, Trustee in Official Record 423, page 98.

Thence with the north line of said 119.487 acre tract, and the south line of said 104 acre tract **S87°11'08"W** (passing an Iron Pin Set at 1695.60 feet) **1705.60 feet** to a **Point** in a tree, at the south east corner of said 104 acre tract, at the south west corner of a 100 acre tract conveyed to Jimmy Slone, Truste in Official Record 401, page 395, and in the north line of said 119.487 acre tract;

Thence on five (5) new lines through said 119.487 acre tract;

S03°20'43"W (passing an Iron Pin Set at 10.00 feet) 519.31 feet to an Iron Pin Set;

\$40°07'48"W 722.40 feet o an Iron Pin Set;

S06°55'47"E 167.38 feet to an Iron Pin Set;

N89°23'56"E 373.78 feet to an Iron Pin Set:

N76°29'04"E 224.10 feet to an Iron Rin Set;

Thence partly on a new line through said restract, partly with the west line of a 0.955 acre tract conveyed to Roderick & Gregory Scott in Official Record 314, page 88, S03°49'13"W 476.64 feet to an Iron Pin Capped "LS 6344" Found at the south west corner of said 0.955 acre tract, and at the north west corner of said 0.308 acre tract;

Thence with the west line of said 0.308 acre tract **S04°56'59"W 94.60 feet** to a **5/8" Rebar Found** at the south west corner of said 0.308 acre tract;

Thence with the south line of said 0.308 acre tract S86°38'23' E 144.82 feet to the TRUE POINT OF BEGINNING:

Containing 70.001 Acres, more or less;

Subject to all existing rights-of-way and easements of record.

Bearings are based on the west line of said 119.487 (Total) acre tract, being N03°00'58"E.

Iron Pins Set are 58" diameter x 30" long rebar with 11/4" diameter red plastic cap stamped "H&S 8592"

I, Craig E. Stevenson P.S. 8592, hereby certify that the foregoing legal description is a true representation of the conditions as they existed on March 22, 2023 and that the accuracy of same is consistent with accepted surveying standards.

see revised

Craig E. Stevenson P.S. 859

Harral and Stevenson

AS REVISED

## Legal Description Benton Township, Hocking County, Ohio Section 35, Township 11N, Range 18W AOA Ocker – 70.001 Acres

Situated in the Township of Benton, County of Hocking, and State of Ohio and in the Congress Lands East of the Scioto River Section 35, Township 11N, Range 18W being more particularly bounded and described as follows:

Being part of a 100 acre tract (Third Tract), part of the forth tract, part of a 0.75 acre tract (fifth tract) (119.487 Total Acres) all conveyed to Jason B. Ocker in Official Record 532, Page 597, in the Hocking County Recorder's Office;

Beginning for reference at a 5/8" Rebar Found at the north west corner of the south east quarter of the south east quarter of Section 35;

Thence S03°02'33"W 409.92 feet to an Iron Pin Capped "LS 6433" at the south east corner of a 0.308 acre tract, and a common corner of a 9.00 acre tract both conveyed to Roderick & Gregory Scott in Official Record 314, page 88, and at the north west corner of a 26.578 acre tract conveyed to Lisa Mader in Official Record 470, page 541. Said Iron Pin Capped "LS 6433" being the TRUE POINT OF BEGINNING;

Thence with the west line of said 26.578 acre tract and the east line of said 119.487 acre tract **S07°41'48"W 974.16 feet** to an **Iron Pin Set** at the south west corner of said 26.578 acre tract, in the south line of Section 35, and in the south line of the Hocking County;

Thence with the south line of said 119.487 acre tract, the south line Section 35, and the south of Hocking County N86°23'22"W (passing an Iron Pin Capped "SEYMOUR & ASSOCIATES" at 149.40') 165.05 feet to an Iron Pin Previously Set at the south east corner of a 59.581 acre tract conveyed to Appalachia Ohio Alliance in Official Record 655, page 979;

Thence with the common lines of said 119.487 acre tract and a 59.581 acre tract conveyed to Appalachia Ohio Alliance in Official Record 655, page 979, and with an old private road where the location of said road is determined the following seven (7) calls;

N09°13'21"W 445.08 feet to an Iron Pin Previously Set;

N36°09'28"W 646.80 feet to an Iron Pin Previously Set;

N79°36'55"W 270.03 feet to an Iron Pin Previously Set;

N63°37'51"W 253.44 feet to an Iron Pin Previously Set;

N66°33'07"W 291.01 feet to an Iron Pin Previously Set;

N61°57'25"W 187.28 feet to an Iron Pin Previously Set;

N60°25'33"W 281.73 feet to an Iron Pin Previously Set;

Thence with a south line of said 119.487 acre tract, and the north line of said 59.581 acre tract N87°05'28"W 76.09 feet to a 5/8" Smooth Iron Rod Found at a south west corner of said 119.487 acre tract and the south east corner of a 56.6348 acre tract conveyed to Jere & Eva Brunken in Official Record 170, page 172;

Thence with the west line of said 119.487 acre tract, and an east line of said 56.6348 acre tract N03°00'58"E 1329.97 feet to a 1/2" Iron Pipe Found Leaning at the north west corner of said 119.487 acre tract, a common corner of said 56.6348 acre tract, and in the north line of a 104 acre tract (Total) conveyed to William & Sharon Medford, Trustee in Official Record 423, page 98;

Thence with the north line of said 119.487 acre tract, and the south line of said 104 acre tract **S87°11'08"W** (passing an Iron Pin Set at 1695.60 feet) **1705.60 feet** to a **Point** in a tree, at the south east corner of said 104 acre tract, at the south west corner of a 100 acre tract conveyed to Jimmy Slone, Trustee in Official Record 401, page 395, and in the north line of said 119.487 acre tract;

Thence on five (5) new lines through said 119.487 acre tract;

S03°20'43"W (passing an Iron Pin Set at 10.00 feet) 519.31 feet to an Iron Pin Set;

S40°07'48"W 722.40 feet to an Iron Pin Set:

S06°55'47"E 167.38 feet to an Iron Pin Set:

N89°23'56"E 373.78 feet to an Iron Pin Set:

N76°29'04"E 224.10 feet to an Iron Pin Set;

Thence partly on a new line through said 119.487 acre tract, partly with the west line of a 0.955 acre tract conveyed to Roderick & Gregory Scott in Official Record 314, page 88, S03°49'13"W 476.64 feet to an Iron Pin Capped "LS 6344" Found at the south west corner of said 0.955 acre tract, and at the north west corner of said 0.308 acre tract;

Thence with the west line of said 0.308 acre tract **S04°56'59"W 94.60 feet** to a **5/8" Rebar Found** at the south west corner of said 0.308 acre tract;

Thence with the south line of said 0.308 acre tract S86°38'23"E 144.82 feet to the TRUE POINT OF BEGINNING:

Containing 70.001 Acres, more or less;

Subject to all existing rights-of-way and easements of record.

Bearings are based on the west line of said 119.487 (Total) acre tract, being N03°00'58"E.

Iron Pins Set are 5/8" diameter x 30" long rebar with 11/4" diameter red plastic cap stamped "H&S 8592"

I, Craig E. Stevenson P.S. 8592, hereby certify that the foregoing legal description is a true representation of the conditions as they existed on March 22, 2023 and that the accuracy of same is consistent with accepted surveying standards.

> APPROVED MATHEMATICALLY sking County Engineer's Office
> Date: MO4D.264.2023

Craig E. Stevenson P.S. 8592

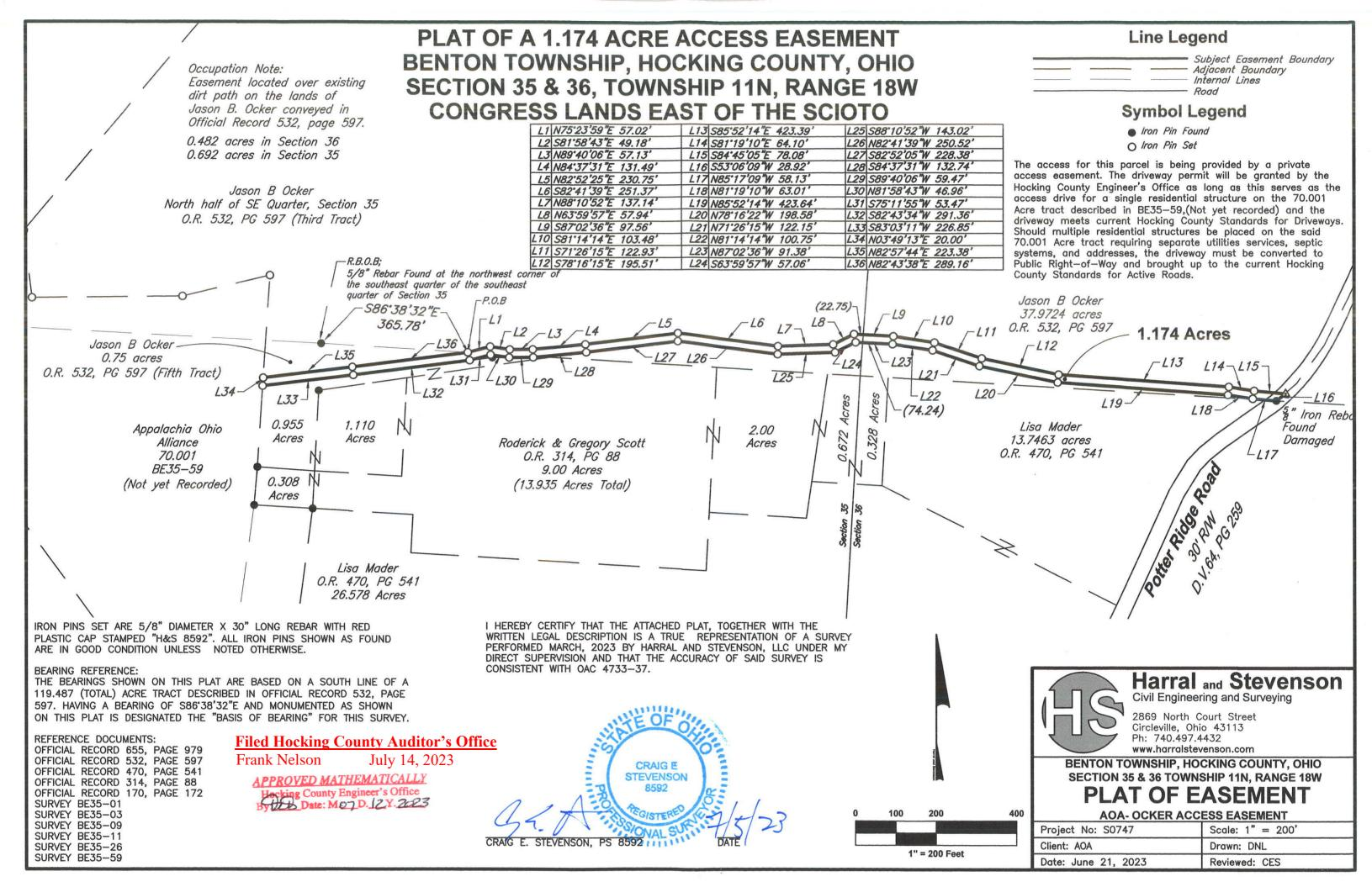
Harral and Stevenson

**Filed Hocking County Auditor's Office** 

Frank Nelson

April 27, 2023

THIS DESCRIPTION IS AS REVISED



# Legal Description Benton Township, Hocking County, Ohio Section 35 & 36 Township 11N, Range 18W Congress Lands East of the Scioto River AOA Ocker – 1.174 Acre Access Easement

Situated in the Township of Benton, County of Hocking, and State of Ohio and in Section 35 & 36 Town 11N, Range 18W, Congress Lands East of the Scioto River being more particularly bounded and described as follows:

Being part of a 100 acre tract (Third Tract), part of the forth tract, part of a 0.75 acre tract (fifth tract) (119.487 Total Acres) and part of a 37.9724 acre tract (Second Tract) all conveyed to Jason B. Ocker in Official Record 532, Page 597, in the Hocking County Recorder's Office;

Beginning for reference at a 5/8" Rebar Found at the northwest corner of the southeast quarter of the southeast quarter of Section 35;

Thence S86°38'32"E 365.78 feet to Iron Pin Set being the TRUE POINT OF BEGINNING;

Thence on new lines through said 119.487 acre tract and said 37.9724 acre tract the following fifteen (15) calls;

```
N75°23′59″E 57.02 feet to an Iron Pin Set (L1);

S81°58′43″E 49.18 feet to an Iron Pin Set (L2);

N89°40′06″E 57.13 feet to an Iron Pin Set (L3);

N84°37′31″E 131.49 feet to an Iron Pin Set (L4);

N82°52′25″E 230.75 feet to an Iron Pin Set (L5);

S82°41′39″E 251.37 feet to an Iron Pin Set (L6);

N88°10′52″E 137.14 feet to an Iron Pin Set (L7);

N63°59′57″E 57.94 feet to an Iron Pin Set (L8);

S87°02′36″E ( passing into Section36 at 22.75 feet) 97.56 feet to an Iron Pin Set (L9);

S81°14′14″E 103.48 feet to an Iron Pin Set (L10);

S71°26′15″E 122.93 feet to an Iron Pin Set (L11);

S78°16′15″E 195.51 feet to an Iron Pin Set (L12);

S85°52′14″E 423.39 feet to an Iron Pin Set (L13);

S81°19′10″E 64.10 feet to an Iron Pin Set (L14);
```

\$84°45'05"E 78.08 feet to a Mag Nail Set (L15) in the east line of said 37.9724 acre tract and in the centerline of Potter Ridge Road;

Thence with the east line of said 37.9724 acre tract and the centerline of said Potter Ridge Road \$53°06'09"W 28.92 feet to a 5/8" Iron Rebar Found Damaged (L16) at a common corner to said 37.9724 acre tract and a 26.578 acre tract conveyed to Lisa Mader in Official Record 470, page 54;

Thence on new lines through said 37.9724 acre tract the following seventeen (17) calls;

```
N85°17'09"W 58.13 feet to an Iron Pin Set (L17);
      N81°19'10"W 63.01 feet to an Iron Pin Set (L18);
      N85°52'14"W 423.64 feet to an Iron Pin Set (L19);
      N78°16'22"W 198.58 feet to an Iron Pin Set (L20);
      N71°26'15"W 122.15 feet to an Iron Pin Set (L21);
      N81°14'14"W 100.75 feet to an Iron Pin Set (L22);
      N87°02'36"W (passing into Section 35 at 74.24 feet) 91.38 feet to an Iron Pin Set
(L23);
      S63°59'57"W 57.06 feet to an Iron Pin Set (L24);
```

\$88°10'52"W 143.02 feet to an Iron Pin Set (L25);

N82°41'39"W 250.52 feet to an Iron Pin Set (L26);

**S82°52'05"W 228.38 feet** to an **Iron Pin Set** (L27);

S84°37'31"W 132.74 feet to an Iron Pin Set (L28);

\$89°40'06"W 59.47 feet to an Iron Pin Set (L29);

N81°58'43"W 46.96 feet to an Iron Pin Set (L30);

\$75°11'55"W 53.47 feet to an Iron Pin Set (L31);

\$82°43'34"W 291.36 feet to an Iron Pin Set (L32);

\$83°03'11"W 226.85 feet to an Iron Pin Set (L33) in the east line of a 70.001 acre tract Survey BE35-59 not yet recorded;

Thence with a common line of said 70.001 acre tract and said 119.487 acre tract N03°49'13"E 20.00 feet to an Iron Pin Set (L34);

Thence on new lines through said 119.487 acre tract the following two (2) calls;

N82°57'44"E 223.38 feet to an Iron Pin Set (L35);

N82°43'38"E 289.16 feet to an Iron Pin Set (L36) back to the TRUE POINT OF **BEGINNING:** 

Containing 1.174 Acres, 0.482 acres in Section 36, 0.692 acres in Section 35, more or less;

Subject to all existing rights-of-way and easements of record.

The access for this parcel is being provided by a private access easement. The driveway permit will be granted by the Hocking County Engineer's Office as long as this serves as the access drive for a single residential structure on the 70.001 Acre tract described in BE35-59, (Not yet recorded) and the driveway meets current Hocking County Standards for Driveways. Should multiple residential structures be placed on the said 70.001 Acre tract requiring separate utilities services, septic systems, and addresses, the driveway must be converted to Public Right-of-Way and brought up to the current Hocking County Standards for Active Roads.

Bearings are based on a south line of said 119.487 (Total) acre tract, being S86°38'32"E.

Iron Pins Set are 5/8" diameter x 30" long rebar with 11/4" diameter red plastic cap stamped "H&S 8592"

I, Craig E. Stevenson P.S. 8592, hereby certify that the foregoing legal description is a true representation of the conditions as they existed on March 22, 2023 and that the accuracy of same is consistent with OAC 4733-37.

Craig E. Stevenson P.S. 8592 Harral and Stevenson

**Filed Hocking County Auditor's Office** 

Frank Nelson

July 14, 2023

Hocking County Engineer's Office
By Dete: MO2 D 12 Y 2023