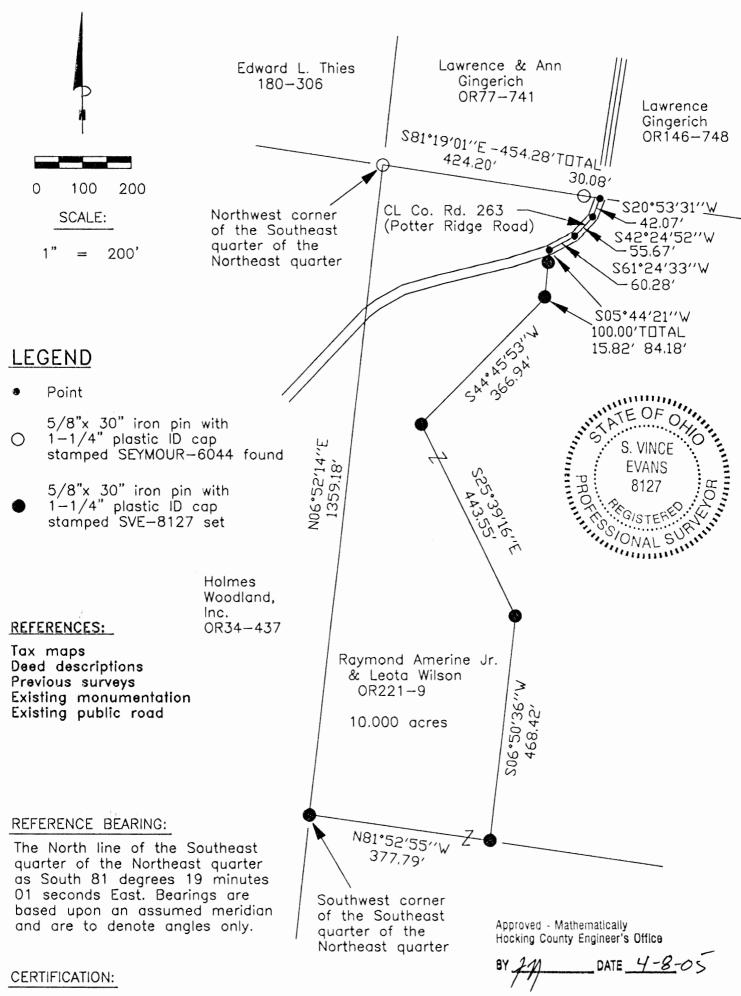
PLAT OF A 10.000 ACRE TRACT FOR JR. AMERINE

Situated in Benton Township, Hocking County, Ohio; being part of the Southeast quarter of the Northeast quarter of Section 36, Township 11, Range 18.



I hereby certify that an actual survey was made under my supervision of the premises shown hereon on the 6th day of April , 2005 and that the plat is a correct representation of the premises as described by said survey.

S. Cin Cons Registered Surveyor No. 8127

Survey by:

SVE Surveying — S. Vince Evans P.S. 8127 37381 Davis Chapel Road, Logan, Ohio 43138 Phone (740) 380—3884 FAX (740) 380—0134

SURVEY DESCRIPTION OF A 10.000 ACRE TRACT FOR JR. AMERINE

Situated in Benton Township, Hocking County, Ohio; being part of the Southeast quarter of the Northeast quarter of Section 36, Township 11, Range 18; and being more particularly described as follows:

Being part of a 40 acre tract as described in deed book Volume OR221, Page 9, to Raymond Amerine Jr. and Leota Wilson.

Beginning at a 5/8" iron pin with 1-1/4" plastic ID cap stamped SEYMOUR-6044 found at the Northwest corner of the Southeast quarter of the Northeast quarter;

Thence with the North line of the Southeast quarter of the Northeast quarter, South 81 degrees 19 minutes 01 seconds East a distance of 454.28 feet to a Point in the centerline of County Road 263 (Potter Ridge Road), passing a 5/8" iron pin with 1-1/4" plastic ID cap stamped SEYMOUR-6044 found at a distance of 424.20 feet;

Thence leaving the North line of the Southeast quarter of the Northeast quarter and with the centerline of said County Road 263 (Potter Ridge Road), South 20 degrees 53 minutes 31 seconds West a distance of 42.07 feet to a Point;

Thence with the centerline of said County Road 263 (Potter Ridge Road), South 42 degrees 24 minutes 52 seconds West a distance of 55.67 feet to a Point;

Thence with the centerline of said County Road 263 (Potter Ridge Road), South 61 degrees 24 minutes 33 seconds West a distance of 60.28 feet to a Point;

Thence leaving the centerline of said County Road 263 (Potter Ridge Road), South 05 degrees 44 minutes 21 seconds West a distance of 100.00 feet to a 5/8" iron pin set, passing a 5/8" iron pin set at a distance of 15.82 feet;

Thence South 44 degrees 45 minutes 53 seconds West a distance of 366.94 feet to a 5/8" iron pin set; Thence South 25 degrees 39 minutes 16 seconds East a distance of 443.55 feet to a 5/8" iron pin set; Thence South 06 degrees 50 minutes 36 seconds West a distance of 468.42 feet to a 5/8" iron pin set on the South line of the Southeast quarter of the Northeast quarter;

Thence with the South line of the Southeast quarter of the Northeast quarter, North 81 degrees 52 minutes 55 seconds West a distance of 377.79 feet to a 5/8" iron pin set at the Southwest corner of the Southeast quarter of the Northeast quarter;

Thence North 06 degrees 52 minutes 14 seconds East a distance of 1359.18 feet, crossing said County Road 263 (Potter Ridge Road) to the point of beginning and containing 10.000 acres, more or less, subject to the public easement of said County Road 263 (Potter Ridge Road), and any other public or private easements of record.

The above 10.000 acre survey was based upon information obtained from tax maps, deed descriptions, previous surveys, existing monumentation, and an existing public road. The reference bearing for this survey is the North line of the Southeast quarter of the Northeast quarter as South 81 degrees 19 minutes 01 seconds East. Bearings are based upon an assumed meridian and are to denote angles only.

All iron pins set by this survey are 5/8" by 30" and are capped by a 1-1/4" plastic identification cap stamped "SVE-8127".

The above described property was surveyed by S. Vince Evans, Ohio Registered Surveyor No. 8127, on April 6, 2005.

S. Vince Evans, P. S. 8127

Survey by: SVE Surveying

S. Vince Evans, P. S. 8127 37381 Davis Chapel Road Logan, Ohio 43138 Phone (740) 380-3884 FAX (740) 380-0134

Approved - Mathematically Hocking County Engineer's Office

DATE 4-8-05

BENTON 35 439

PLAT OF 1.000 ACRE TRACT FOR ROD SCOTT

Situated in Benton Township, Hocking County, Ohio; being part of the Southeast quarter of the Southeast quarter of Section 35 and part of the South half of the Southwest quarter of Section 36, both of Township 11, Range 18.

WAYNE A. 589°09'40"W-1935.51' N89°30'40"E-1244.	& SHARON I. OCKER 10' N89°30'40"E - 151.08	185-714 TOTAL	N81° 30′ 40′ E 5/8′
NW CORNER OF THE SE Y4 OF THE SE 1/4 OF SECTION 35.	NOIL	53,48' 55 NOIL	981.03'
SCALE:	SEC	SE	N
1" = 40' 0 10 20 30 40	;		A
LEGEND:	1	\	
o Iron pin found o 5/8" iron pin with 1%" plastic ID cap set or previously set.	RALPH & PAUL 111 - 331	SMITH	- 267.46°
REFERENCES:	1.000 ACRES		; ×
Tax maps Deed descriptions Previous surveys Existing monumentation Existing fence lines Existing public road	LARRY P.	RES	50°29'20
REFERENCE BEARING:	GERSTNER S-6344 OF S	AC	N
North line of the South- east quarter of the South- east quarter of Section 35 as North 89 degrees 30 minutes 40 seconds	CONTROL OF THE CONTRO		
East.	Z 121.17' S 89° 30' 40" W - 174.6	53.48' Z	_

Approved - Mathematically
Hecking County Engineer's efficiency
By FN Date II-17-88

be used as separate building site or transferred as an independent parcel in the future without Planning Commission and/or health Dept. approval.

Registered Surveyor No. 6344

Survey by:

Larry P. Gerstner - Engineering and Surveying 119 West Main St., Logan, Ohio 43138 385-4260

Situated in Benton Township, Hocking County, Ohio; being part of the Southeast quarter of the Southeast quarter of Section 35 and part of the South half of the Southwest quarter of Section 36, both of Township 11, Range 18; and being more particularly described as follows:

Commencing for reference at a 5/8" iron pin previously set at the Northwest corner of the Southeast quarter of the Southeast quarter of Section 35, from which a 5/8" iron pin found in the center of County Road 263, Potter Ridge Road, and located at the Southwest corner of a 22.0276 acre tract previously owned by Alice Smith bears North 89 degrees 30 minutes 40 seconds East at a distance of 2376.81 feet and a 1/2" iron pin found at the Southeast corner of a 32 acre tract owned by Marilyn Strayer bears South 83 degrees minutes 40 seconds West at a distance of 1935.51 feet; thence North degrees 30 minutes 40 seconds East a distance of 1244.70 to a 5/8" iron pin previously set and being the point of Beginning of the tract of land to be described; thence continuing North 89 degrees 30 minutes 40 seconds. East, a distance of 151.08 feet to a 5/8" iron pin set and passing into Section 36 at a distance of 97.60 feet; thence South 0 degrees 29 minutes 20 seconds East a distance of 267.46 feet to a 5/8" iron pin set; thence South 89 degrees 30 minutes 40 seconds West a distance of 174.65 feet to a 5/8" iron pin set and passing back into Section 35 at a distance of 53.48 feet; thence North 4 degrees 32 minutes 50 seconds East a distance of 268.50 feet to the point of beginning containing 1.000 acres more or less, with .672 acres being in Section 35 and .328 acres being in Section 36, and subject to any private easements of record.

The above 1.000 acre survey is intended to describe part of the 38.25 acre part of the Southeast quarter of the Southeast quarter of Section 35 and part of the 80.0 acre South half of the Southwest quarter of Section 36, both as deeded to Ralph D. and Paul G. Smith, deed reference Volume 111, Page 331, Hocking County Recorder's Office. This survey was based upon information obtained from tax maps, deed descriptions, previous surveys, existing monumentation, existing fence lines, and an existing public road. The reference bearing for this survey is the North line of the Southeast quarter of the Southeast quarter of the Southeast quarter of the Southeast quarter of section 35 as North 89 degrees 30 minutes 40 seconds East. All iron pins set by this survey are capped by a 1-1/4" plastic identification cap. The above described property was surveyed by Larry P. Gerstner, Ohio Registered Surveyor No. 6344, on November 15, 1368.



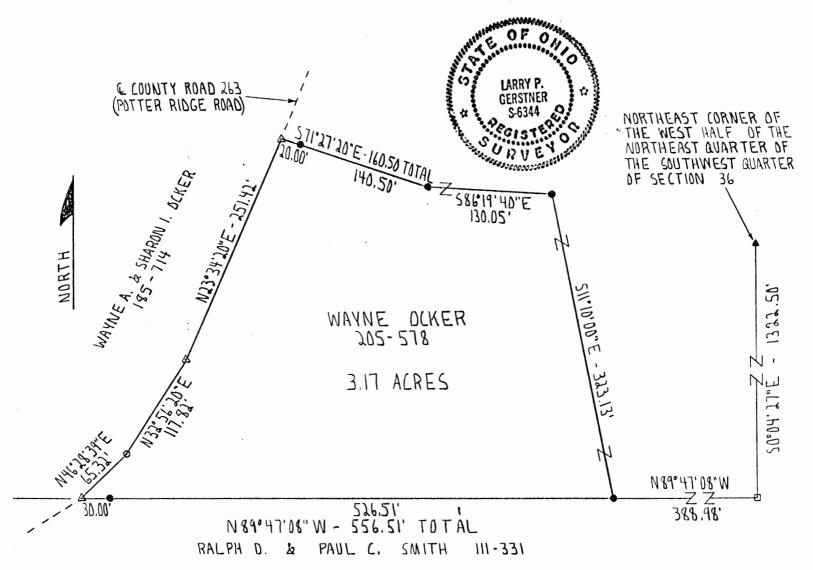
Survey by:

Lawy P. Versto.

Larry P. Gerstner - Engineering and Surveying 119 West Main Street, Logan, Ohio 43138 385-4260

Approved - Mathematically #
Hocking County Engineer's office
By Date II-17-68

Situated in Benton Township, Hocking County, Ohio; being part of the North half of the Southwest quarter of Section 36, Township 11, Range 18.



~	\sim		~	T		
v.	11	Λ		. н.	•	

1" = 100' 0 50 100

LEGEND:

- 5/8" iron pin with 114" plastic ID cap set
- ▲ Post
- □ White oak tree
- o 5/8" iron pin found
- △ Damaged 5/8" iron pin found

REFERENCES:

Tax maps
Deed descriptions
Previous surveys
Existing monumentation
Existing public road

REFERENCE BEARING:

Set by an October 29, 1971 survey by J. A. Mathias.

I hereby certify that an actual survey was made under my supervision of the premises shown hereon on the 29th day of April, 1992 and that the plat is a correct representation of the premises as described by said survey.

Approved · Mathematically SUBDIVISION REGULATIONS WAIVED

Hocking County Engineer's office PENDING HEALTH DEPT. APPROVAL

By Date 5-1-12

BY DATE 5-192

Registered Surveyor No. 6344

Survey by:

Larry P. Gerstner - Engineering and Surveying 119 West Main St., Logan, Ohio 43138 385-4260

Situated in Benton Township, Hocking County, Ohio; part of the North half of the Southwest quarter of Section 36, Township 11, Range 18; and being more particularly described as follows:

Commencing for reference at a post at the Northeast corner of the West half of the Northeast quarter of the Southwest quarter of Section 36; thence South 0 degrees 04 minutes seconds East a distance of 1322.50 feet to a white oak tree; thence North 89 degrees 47 minutes 08 seconds West a distance of 388.98 feet to a 5/8" iron pin set and being the point Beginning of the tract of land to be described;

thence continuing North 89 degrees 47 minutes 08 seconds West a distance of 556.51 feet to a damaged 5/8" iron pin found in the center of County Road 263, Potter Ridge Road, passing a 5/8" iron pin set at a distance of 526.51 feet;

thence with the center of said County Road 263 following three bearings and distances:

1) North 46 degrees 28 minutes 39 seconds East distance of 65.32 feet to a 5/8" iron pin found;

2) North 32 degrees 56 minutes 20 seconds East distance of 117.82 feet to a damaged 5/8" iron pin found;

3) North 23 degrees 34 minutes 20 seconds East of 251.42 feet to a damaged 5/8" iron pin found;

thence leaving the center of said County Road 263 South degrees 27 minutes 20 seconds East a distance of 160.50 feet a 5/8" iron pin set and passing a 5/8" iron pin set at distance of 20.00 feet;

thence South 86 degrees 19 minutes 40 seconds East distance of 130.05 feet to a 5/8" iron pin set;

thence South 11 degrees 10 minutes 00 seconds East distance of 323.13 feet to the point of beginning containing 3.17 acres more or less, subject to the public easement of County Road 263 and any private easements of record.

The above 3.17 acre survey is intended to describe part of a 22.0276 acre tract as deeded to Wayne Ocker, deed reference Volume 205, Page 578, Hocking County Recorder's Office. survey was based upon information obtained from tax maps, deed descriptions, previous surveys, existing monumentation, and an existing public road. The reference bearing for this survey is that set by an October 29, 1971 survey by J. A. Mathias. iron pins set by this survey are capped by a 1-1/4" identification cap. The above described property was surveyed by Larry P. Gerstner, Ohio Registered Surveyor No. 6344, on April 29, 1992. Marine Constitution of the Constitution of the

LARRY P

Approved - Mathematically Hocking County Engineer's office By Part Date 5-1-92

SUBDIVISION REGULATIONS WAIVED PENDING HEALTH DEPT. APPROVAL Risce Devel 5-22-42 1-92

Survey by:

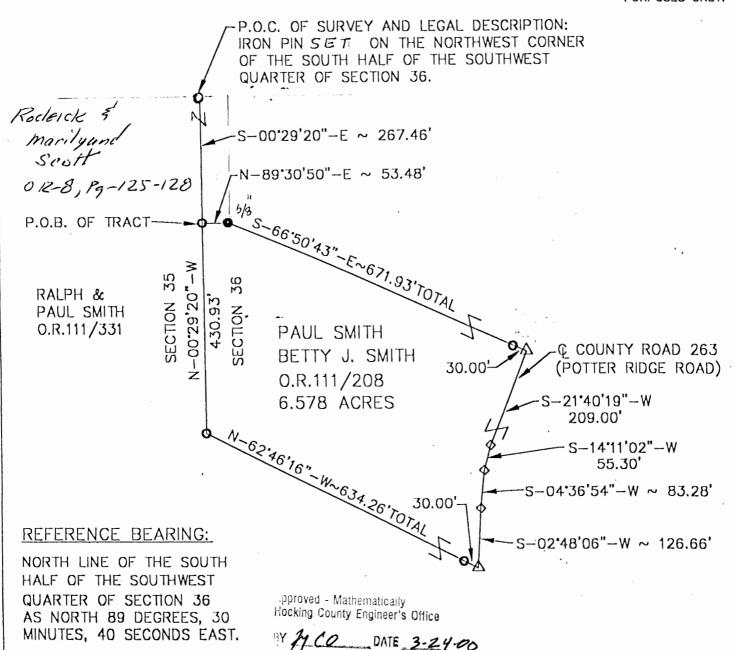
Larry P. Gerstner - Engineering Band Surveying
119 West Main Street, Logan, Ohio 43138 385-42 385-4260

BENTON 36

PLAT OF SURVEY FOR PAUL & BETTY J. SMITH OF 6.578 6-518 ACRES LOCATED IN THE SOUTH HALF OF THE SOUTHWEST QUARTER OF SECTION 36, T~11~N, R~18~W, BENTON TOWNSHIP, HOCKING COUNTY, OHIO.



ALL COURSES ARE
CORRECTED MAGNETIC
& ARE FOR ANGULAR
PURPOSES ONLY.




NOTE: IRON PINS SET ARE 1/2" DIAMETER X 30" WITH I.D. CAPS. IRON PINS FOUND ARE 5/8" WITH 1 1/4" PLASTIC I.D. CAPS. I DO HEREBY CERTIFY THAT THE ABOVE DELINEATED AREA IS THE RESULT OF AN ACTUAL SURVEY DONE BY ME AND IS TRUE AND CORRECT TO THE BEST, OF WY BELIEF.

W. ROYCE HORTON, P.S. 5465 MELISSA MILLER, E.I.T., S.I.T.

IT IS HEREBY UNDERSTOOD THAT THE ABOVE SIGNED IS NOT RESPONSIBLE FOR THE LOST OR OBLITERATED.

REFERENCES:

TAX MAPS, DEED DESCRIPTIONS
PREVIOUS SURVEYS, EXISTING
MONUMENTATION, EXISTING
FENCE LINES, EXISTING
PUBLIC ROADS



LEGEND

- ♦ POINT
- IRON PIN FOUND 58
- O IRON PIN SET
- ▲ P.K. OR SPIKE FOUND △ P.K. OR SPIKE SET

MARCH, 2000

ADCADD8\OMC\2000\2000-5.DWG

OHIO MINÍNG CONSULTANTS

W. Royce Horton 5465

240 HURON STREET JACKSON, OHIO 45640 (740) 286-3585

Legal Description of 6.578 acres Paul Smith

.pproved - Mathematically Hocking County Engineer's Office

Y TY CO DATE 3-24-00

A tract of land located in part of the South one-half of the Southwest Quarter of Section 36, T-11-N. R-18-W, Benton Township, Hocking County, Ohio and being more particularly described as follows:

Commencing at an iron pin set at the Northwest corner of the South one-half of the Southwest Quarter of Section 36;

thence, with the West line of Section 36, also being the East line of Section 35, S-00°29'20'-E, a distance of 267.46 feet to a iron pin set and being THE POINT OF BEGINNING of the tract herein to be described and convyed, Said iron pin also being in the South line of a parcel of land as Recorded in O.R.8, page 125, 126 and 127, in the name of RodeRICK Marilyn, Scott;

thence, with the South line of Said Scott parcel,

N-83°30′50"-E, a distance of 53.48 feet to an iron pin found; thence, S-66°50′43"-E, passing an iron pin set at 641.93 feet for a total distance of 671.93 feet to a p.k.nail set in the centerline of County Road 263 (commonly called Potter Ridge Road);

thence, with the centerline of said road the following 4 courses and distances;

thence, S-21°40'(9"-W, a distance of 209.00 feet to a point thence, S-14°11'02"-W, a distance of 55.30 feet to a point; thence, S-04°36'54"-W, a distance of 83.28 feet to a point; thence, S-02°48'06"-W, a distance of 126.66 feet to a p.k. nail set;

thence, Departing said road, N-62°46′16"-W, passing an iron pin set at 30.00 feet for a total distance of 634.26 feet to an iron pin set in the West line of Section 36, the same being the East line of Section 35;

thence, with said Section line, N-00°29'20"-W, a distance of 403.93 feet to the POINT OF BEGINNING and containing 6.578 acres, more or less, subject to all easements and right of

ways of record.
All iron pins found are 5\8 inch diameter; All iron pins set are one-half inch diameter by 30 inches long with id.caps, unless denoted;

All bearings based on the North line of the South half of the Southwest Quarter of Section 36 being N-

89°30'40"-E, are for angular purposes only; last prior conveyance recorded in deed book OR.1145

Page 877 of the Hocking County deed record;

This description prepared from an actual survey. March 2000 by;

OHIO MINING CONSULTANTS 240 EAST HURON STREET JACKSON. OHIO W.R. HORTON P.S. 5465

W. Kayer Sonto

W. Royce Horton 5465 .

REGISTERED

PLAT OF A 3,974.81 FOOT LONG BY 15 FOOT WIDE EASEMENT BENTON OF INGRESS AND EGRESS FOR PAUL AND ARNIE STAMBAUGH & SURVINION Situated in Benton Township, Hocking County, Ohio; being a 3,974.81 foot long by 15 foot wide centerline easement description of ingress and egress through part of the Northwest quarter of Section 36 and part of the Northeast quarter of Section 35, both of Township 11, Range 18.

WILLIAM & SHAROW MEDIORN 123-915 = 552° 48'50" W - 41.37' NWY+. - 561' 33' 10"W - 92.13" NORTH S 66°14'10"W - 139.71' SCALE: PAUL & ARNIE 1" 300° STRAM BAUGH S69' 15' 30"W - 198.01' 203-390 200 300 100 LEGEND: 569°37'30"W - 319.22' • 5/8" iron pin with 1%" plastic ID cap set • Damaged 5/8" iron pin 589°43'20'W- 52.25' found in the center - N81° 28'00"W - 40.21' N14 "13'50"W - 51.47' of County Road 263 · Point - N68. 17,00.M - 83.04, - N 39° 06' 50"W - 103.92' N 51'55' 00"W - 59.65' REFERENCES: N65°45'10"W-174.23' Tax maps Deed descriptions Previous surveys N75°38'40"W-92.24' -Existing monumentation Existing public road Existing private roadway 5 89°45'30" W-90,85' -570° 34' 30" W - 45.08' 553° 24' 20"W - 44.22' 54x 51'40"W -55,40' -- 530°07'10"W - 65.43' 519° 33' 10" W - 112. 98' -5 50° 18' 50" W - 30. 01' 534°00'00"W-30.45' N78º38'30"W-35.84' N52°39'00"W-34.32, GERSTNER

N 40.25.301W. 38.59. N53°15'50'W. 83.86. N59033'50"W. 62.26' N 26° 44' 20"W. 38.30. N 70. 29.30"W. 50.78. - N1603.10.M-55.43 SURVEY. N7° 46' 40" W-154.62 Z Z N 85°10'10"W - 46.50' يرا 씽 N..01. F 1 584° 39'20"W ~ 68.63' 2 N88°13'30"W 36.94' ١ 7 • N77°35'50"W- 29.81' يچ 71.47,00,M

NORTH EAST CORNER OF THE N81°33'00"W- 44.67' MRTHEAST QUARTER OF THE SOUTHWEST QUARTER > OF SELTION 36 N 90.00000 N 648.30'

E COUNTY ROAD 263 I hereby certify that an actual survey was made under my supervision of the premises shown hereon on the 11th day of November, 1991 and that the plat is a correct representation of the premises as described by said survey.

N12° 38' 20" E

Approved - Mathematically Hocking County Engineer's office By H Date 11-18-97

<u>,</u> aur Registered Surveyor 6344

EDWARD L. THIES

180 - 306

6

17°39'30"W 21

N 82° 49' 30"W - 43.11' -N 73° 19' 50"W - 39.45' N 61° 09' 10"W - 64.61'

Survey by:

Larry P. Gerstner - Engineering and Surveying 119 West Main St., Logan, Ohio 43138 385-4260

Situated in Benton Township, Hocking County, Ohio; being a 3,974.81 foot long by 15 foot wide centerline easement description of ingress and egress through part of the Northwest quarter of Section 36 and part of the Northeast quarter of Section 35, both of Township 11, Range 18; and being more particularly described as follows:

Commencing for reference at the Northeast corner of the West half of the Northeast quarter of the Southwest quarter of said Section 36; thence North 90 degrees 00 minutes 00 seconds West a distance of 648.30 feet to a damaged 5/8" iron pin found in the center of County Road 263, Potter Ridge Road; thence not following the center of said County Road 263 North 12 degrees 38 minutes 20 seconds East a distance of 469.39 feet to a 5/8" iron pin set in the center of said County Road 263 and being the point of Beginning of the centerline surveyed easement to be described;

the centerline surveyed easement to be described;
thence leaving the center of said Courty Road 263 and with the center of an existing private roadway the following 49 bearings and distances:

ter of an existing private roadway	che lollow	1119	49	bear ings	and
tances: 1) North 61 degrees 09 minutes 2	0 seconds	West	a	distance	of
64.61 feet to a 5/8" iron pin set 2) North 73 degrees 19 minutes 5	0 seconds	West	a	distance	of
39.45 feet to a 5/8" iron pin set 3) North 82 degrees 49 minutes 30		West	a	distance	of
43.11 feet to a 5/8" iron pin set 4) North 87 degrees 39 minutes 2		West	a	distance	of
63.19 feet to a 5/8" iron pin set 5) North 81 degrees 33 minutes 0		West	a	distance	of
44.67 feet to a 5/8" iron pin set 6) North 71 degrees 47 minutes 00		West	a	distance	of
61.80 feet to a 5/8" iron pin set 7) North 77 degrees 35 minutes 50		West	a	distance	of
29.81 feet to a 5/8" iron pin set 8) North 88 degrees 13 minutes 30		West	a	distance	of
36.94 feet to a 5/8" iron pin set 9) South 84 degrees 39 minutes 20		West	a	distance	of
68.63 feet to a 5/8" iron pin set; 10) North 85 degrees 10 minutes 10	;	West	a	distance	of
46.50 feet to a 5/8" iron pin set; 11) North 70 degrees 29 minutes 30	;	West	a	distance	of
50.78 feet to a 5/8" iron pin set; 12) North 59 degrees 33 minutes 50	;	West	a	distance	of
62.26 feet to a 5/8" iron pin set; 13) North 53 degrees 15 minutes 50		West	a	distance	of
83.86 feet tó a 5/8" iron pin set: 14) North 40 degrees 25 minutes 30		West	a	distance	of
98.59 feet to a 5/8" iron pin set; 15) North 45 degrees 01 minutes 50	;	West	a	distance	of
88.74 feet to a 5/8" iron pin set; 16) North 19 degrees 09 minutes 50	;	West	a	distance	of
25.51 feet to a 5/8" iron pin set; 17) North 1 degree 30 minutes 40	;	West	a	distance	of
88.25 feet to a 5/8" iron pin set; 18) North 3 degrees 03 minutes 10	;	West	a	distance	of
72.66 feet to a 5/8" iron pin set; 19) North 7 degrees 59 minutes 50	;	West	a	distance	of
76.86 feet to a 5/8" iron pin set; 20) North 7 degrees 46 minutes 40	;	West	a	distance	οť
154.62 feet to a 5/8" iron pin set 21) North 11 degrees 03 minutes 10	t;	West	a.	distance	of
55.43 feet to a 5/8" iron pin set; 22) North 26 degrees 44 minutes 20	:	West	ā	distance	of
38.30 feet to a 5/8" iron pin set; 23) North 52 degrees 39 minutes 00	;	West	a	distance	of
34.32 feet to a 5/8" iron pin set; 24) North 78 degrees 38 minutes 30	:	West	a	distance	of
35.84 feet to a 5/8" iron pin set; 25) South 86 degrees 16 minutes 00	;	West	a	distance	of
257.97 feet to a 5/8" iron pin set 26) South 86 degrees 52 minutes 00	Ξ;	West	a	distance	of
218.29 feet to a 5/8" iron pin set 27) South 81 degrees 11 minutes 30	: ;	West	a	distance	of
51) Dodon of dodress if mindes of	, nocotima	11000	a	arbeance	~ L

78.55 feet to a 5/8" iron pin set; 28) South 75 degrees 27 minutes 20 seconds West οf distance 33.35 feet to a 5/8" iron pin set; 29) South 50 degrees 28 minutes 50 seconds 30.01 feet to a 5/8" iron pin set; West of distance 30) South 34 degrees 00 minutes 00 seconds West distance of 30.45 feet to a 5/8" iron pin set; 31) South 19 degrees 33 minutes 10 seconds 112.98 feet to a 5/8" iron pin set; West distance of 32) South 30 degrees 07 minutes 10 seconds West distance of 65.43 feet to a 5/8" iron pin set; 33) South 42 degrees 51 minutes 40 seconds 55.40 feet to a 5/8" iron pin set; West distance of 34) South 53 degrees 24 minutes 20 seconds 44.22 feet to a 5/8" iron pin set; West distance of 35) South 70 degrees 34 minutes 30 seconds 45.08 feet to a 5/8" iron pin set; West distance of 36) South 89 degrees 45 minutes 30 seconds West a distance οf 90.85 feet to a 5/8" iron pin set; 37) North 75 degrees 38 minutes 40 seconds of West distance 92.24 feet to a 5/8" iron pin set; 38) North 65 degrees 45 minutes 10 seconds 174.23 feet to a 5/8" iron pin set; West distance of 39) North 51 degrees 55 minutes 00 seconds 59.65 feet to a 5/8" iron pin set; West distance οf 40) North 39 degrees 06 minutes 50 seconds West of a distance 103.92 feet to a 5/8" iron pin set; 41) North 68 degrees 12 minutes 00 seconds 83.09 feet to a 5/8" iron pin set; West distance of 42) North 74 degrees 23 minutes 50 seconds 51.47 feet to a 5/8" iron pin set; West distance of 43) North 81 degrees 28 minutes 00 seconds 40.21 feet to a 5/8" iron pin set; West distance of 44) South 89 degrees 43 minutes 20 seconds West οť a distance 52.25 feet to a 5/8" iron pin set; 45) South 69 degrees 37 minutes 30 seconds 319.22 feet to a 5/8" iron pin set; West of a distance 46) South 69 degrees 15 minutes 30 seconds 198.01 feet to a 5/8" iron pin set; West of distance 47) South 66 degrees 14 minutes 10 seconds 139.71 feet to a 5/8" iron pin set; West distance a of 48) South 61 degrees 33 minutes 10 seconds West distance 92.13 feet to a 5/8" iron pin set;
49) South 52 degrees 48 minutes 50 seconds. West a distance of 41.37 feet to a 5/8" iron pin set and being the end of the 3,974.81 foot long centerline surveyed easement.

The above 3.974.81 foot long by 15 foot wide easement of ingress and egress is intended to describe an existing private roadway running westward from County Road 263 through the lands of Edward L. Thies, deed reference Volume 180, Page 306, and E. Paul and Arnie Stambaugh, deed reference Volume 203, Page 390, to the lands of William and Sharoh Medford, deed reference Volume 123, Page 915, all of the Hocking County Recorder's Office. This easement survey was based upon information obtained from tax maps, deed descriptions, previous surveys, existing monumentation, an existing public road, and an existing private roadway. The reference bearing for this survey is that set by registered surveyor no. 6044 making the North line of the West half of the Northeast quarter of the Southwest quarter of Section 36 as North 90 degrees 00 minutes 00 seconds West. All iron pins set by this survey are capped by a 1-1/4" plastic identification cap. The above described property was surveyed by Larry P. Gerstner, Ohio Registered Surveyor No. 6344, on November 11, 1991.

LARRY P.
GERSTNER
S-6344
DVE

Approved • Mathematically
Hocking County Engineer's office
By Date 1F18-91

Survey by:

Vary P. Verster

Larry P. Gerstner - Engineering and Surveying 119 West Main Street, Logan, Ohio 43138 385-4260

TRON PIN 120 BENTON 36 22.0276 As DUE WEST 648.30 of the Southwest Quarter of NORTHEAST CORNER of the SECTION 36, BENTON TOWNSHIP, HOCKING COUNTY, OHIO " 4°38'24"W 631.491 N 00 04 27 W Seorge F. Segmon 1322.50' 22.0276 Plat prepared ACRES 5°51'19"W PART of the WEST to of the N.E. to of the S.W. 4 of Sec. 36 PART of the N.W. & of the S.W. & of SEC. 36 648,49 8d, dJ, 08,, E

Sec 3/2 Benton

Being a part of the West half of the Northeast Quarter and a part of the Northwest Quarter of the Southwest Quarter of Section No. 36, Township No. 11, Range No. 18, Benton Township, Hocking County, Ohio, and being more particularly described as follows:

Beginning at a fence post being known as the Northeast corner of the West half of the Northeast Quarter of the Southwest Quarter of said Section 36; thence with the North line of said Quarter Quarter West 648.30 feet to an iron pin in the center of Township Road No. 263; thence with the center of said Township Road No. 263 the following five courses South 4° 38' 24' West 631.49 feet to a railroad spike, South 5° 51' 19" West 316.68 feet to an iron pin, South 23° 35' 44" West 251.57 feet to an iron pin, South 32° 53' 19" West 117.88 feet to an iron pin, and South 46° 28' 39" West 65.32 feet to an iron pin; thence leaving said road and with the South line of said Quarter Quarter South 89° 47' 08" East 945.49 feet to a 26" White Oak being known as the Southeast corner of the West half of the Northeast Quarter of the Southwest Quarter; thence with the East line North 00° 04' 27" West 1322.50 feet to the place of beginning, containing 22.0276 acres, more or less.

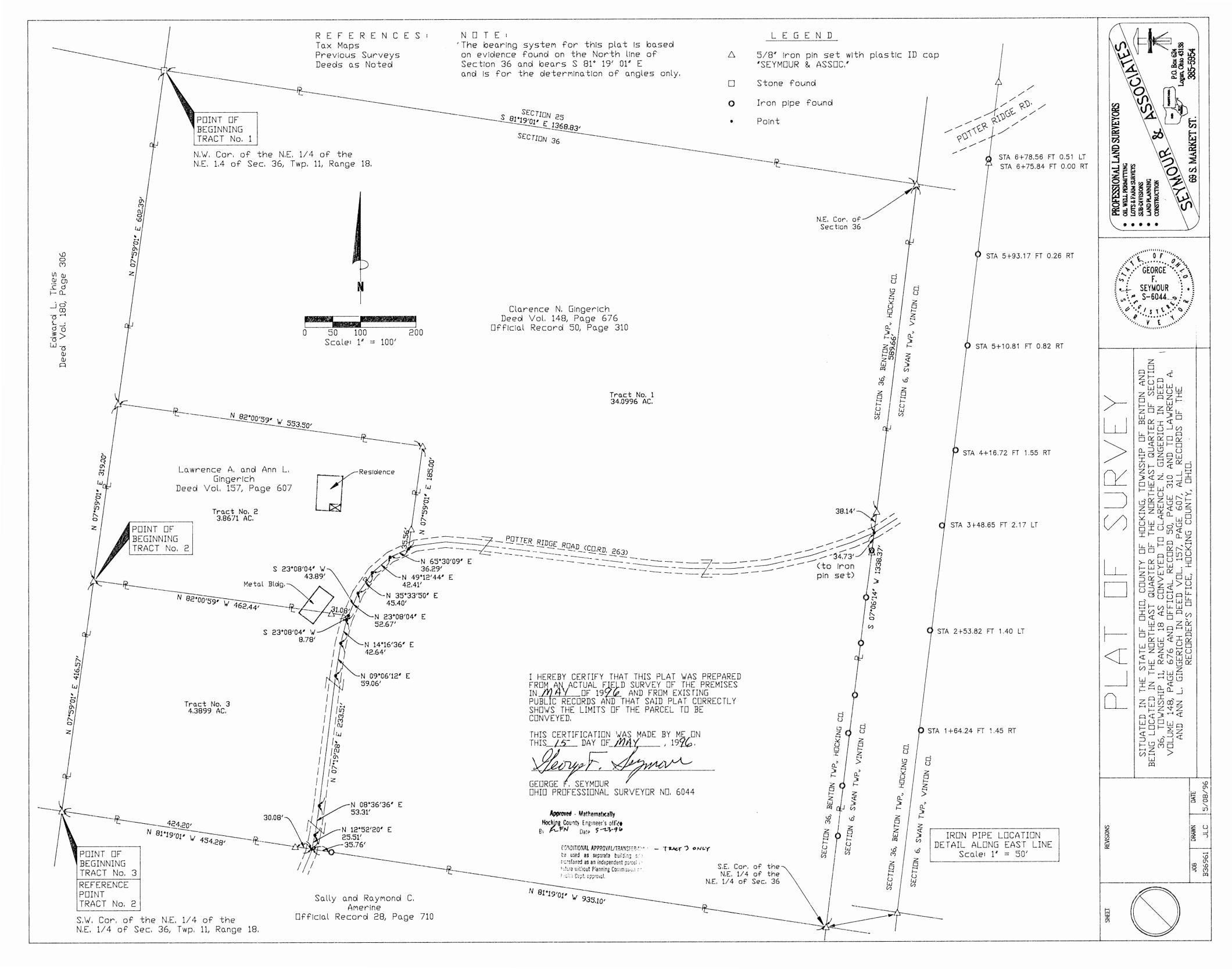
A survey of the above described tract was made by George F. Seymour and checked by J. A. Mathias, Registered Surveyor, October 29, 1971.

APPROVED FOR TRANSFER
BY HOCKING TRANSFER
ENGINEER'S OFFICE
DAYS

George F. Seymour 10-29-71

Ja Malluas 1999

Lutt &



Being a part of the tract of land that is now or formerly in the name of Clarence N. Gingerich as recorded in Deed Book 148 at page 676 and Official Record 50 at page 310, Hocking County Recorder's Office, said tract being part of the northeast quarter of the northeast quarter of Section 36, T11N, R18W, Benton Township, Hocking County, State of Ohio and being more particularly described as follows:

Beginning at a stone found on the northwest corner of the northeast quarter of the northeast quarter of Section 36 and the grantor's northwest corner;

Thence along the north line of Section 36 and the grantor's north line, South 81 degrees 19 minutes 01 second East a distance of 1368.83 feet to a 5/8" X 30" iron pin with a plastic identification cap set on the grantor's northeast corner and the northeast corner of Section 36;

Thence along the east line of Section 36, the grantor's east line and the Hocking - Vinton County line, South 07 degrees 06 minutes 14 seconds West, passing through 5/8" X 30" iron pins with plastic identification caps set at 589.66 feet and 662.53 feet, going a total distance of 1338.37 feet to a 5/8" X 30" iron pin with a plastic identification cap set on the southeast corner of the northeast quarter of the northeast quarter and the grantor's southeast corner;

Thence along the grantor's south line and the south line of the northeast quarter of the northeast quarter, North 81 degrees 19 minutes 01 second West, passing through a 5/8" X 30" iron pin with a plastic identification cap set at 899.34 feet, going a total distance of 935.10 feet to a point in the center of County Road 263;

Thence leaving the south line of the northeast quarter of the northeast quarter and along the center of said road the following nine courses:

- North 12 degrees 52 minutes 20 seconds East a distance of 25.51 feet to a point;
- North 08 degrees 36 minutes 36 seconds East a distance 2.
- of 53.31 feet to a point; North 07 degrees 19 minutes 28 seconds East a distance of 233.51 feet to a point;
- North 09 degrees 06 minutes 12 seconds East a distance 4. of 59.06 feet to a point;
- North 14 degrees 16 minutes 36 seconds East a distance 5. of 42.64 feet to a point;
- North 23 degrees 08 minutes 04 seconds East a distance 6. of 52.67 feet to a point;
- North 35 degrees 33 minutes 50 seconds East a distance 7. of 45.40 feet to a point;
- North 49 degrees 12 minutes 44 seconds East a distance 8. of 42.41 feet to a point, and;
- North 65 degrees 30 minutes 09 seconds East a distance 9. of 36.29 feet to a point;



[continued on page 2]

Thence leaving the center of said road, North 07 degrees 59 minutes 01 second East, passing through a 5/8" X 30" iron pin with a plastic identification cap set at 35.56 feet, going a total distance of 185.00 feet to a 5/8" X 30" iron pin with a plastic identification cap set;

Thence North 82 degrees 00 minutes 59 seconds West a distance of 553.50 feet to a 5/8" X 30" iron pin with a plastic identification cap set on the west line of the northeast quarter of the northeast quarter and a corner to the grantor;

Thence along the west line of the northeast quarter of the northeast quarter and the grantor's west line, North 07 degrees 59 minutes 01 second East a distance of 602.39 feet to the place of beginning, containing 34.0996 acres, more or less, and subject to the right of way of County Road 263 and all easements of record.

All 5/8" X 30" iron pins with plastic identification caps set are stamped "Seymour & Associates".

The bearings used in the above described tract were based on the north line of Section 36 as bearing South 81 degrees 19 minutes 01 second East and are for the determination of angles only.

The above described tract was surveyed by George F. Seymour, Ohio Professional Surveyor No. 6044, May 8, 1996.

George F. Seymour, P.S. #6044

Approved - Mathematically
Hocking County Engineer's office
Engineer's Office
Date 5-2394



Being all of the tract of land that is now or formerly in the name of Lawrence A. and Ann L. Gingerich as recorded in Deed Book 157 at page 607, Hocking County Recorder's Office, said tract being part of the northeast quarter of the northeast quarter of Section 36, T11N, R18W, Benton Township, Hocking County, State of Ohio and being more particularly described as follows:

Beginning at a 5/8" X 30" iron pin with a plastic identification cap set on the west line of the northeast quarter of the northeast quarter of Section 36 and the grantor's southwest corner from which a 5/8" X 30" iron pin with a plastic identification cap set on the southwest corner of the northeast quarter of the northeast quarter of said section bears South 07 degrees 59 minutes 01 second West a distance of 416.57 feet;

Thence along the grantor's west line and the west line of the northeast quarter of the northeast quarter, North 07 degrees 59 minutes 01 second East a distance of 319.00 feet to a 5/8" X 30" iron pin with a plastic identification cap set on the grantor's northwest corner;

Thence leaving the west line of the northeast quarter of the northeast quarter and along the grantor's north line, South 82 degrees 00 minutes 59 seconds East a distance of 553.50 feet to a 5/8" X 30" iron pin with a plastic identification cap set on the grantor's northeast corner;

Thence along the grantor's east line, South 07 degrees 59 minutes 01 second West, passing through a 5/8" X 30" iron pin with a plastic identification cap set at 149.44 feet, going a total distance of 185.00 feet to a point in the center of County Road 263;

Thence continuing along the grantor's east line and along the center of said road the following four courses:

- 1. South 65 degrees 30 minutes 09 seconds West a distance of 36.29 feet to a point;
- 2. South 49 degrees 12 minutes 44 seconds West a distance of 42.41 feet to a point;
- 3. South 35 degrees 33 minutes 50 seconds West a distance of 45.40 feet to a point, and;
- 4. South 23 degrees 08 minutes 04 seconds West a distance of 43.89 feet to a point being the grantor's southeast corner;

Thence leaving the center of said road and along the grantor's south line, North 82 degrees 00 minutes 59 seconds West, passing through a 5/8" X 30" iron pin with a plastic identification cap set at 31.08 feet, going a total distance of 462.44 feet to the place of beginning, containing 3.8671 acres, more or less, and subject to the right of way of County Road 263 and all easements of record.



[Continued on page 2]

Page 1 of 2

All 5/8" X 30" iron pins with plastic identification caps set are stamped "Seymour & Associates".

The bearings used in the above described tract were based on the north line of Section 36 as bearing South 81 degrees 19 minutes 01 second East and are for the determination of angles only.

The above described tract was surveyed by George F. Seymour, Ohio Professional Surveyor No. 6044, May 8, 1996.

George F. Seymont, P.S. #6044

Approved Mathematically # Hocking County Engineer's office

4 EXISTING TRACT



Being a part of the tract of land that is now or formerly in the name of Clarence N. Gingerich as recorded in Deed Book 148 at page 676 and Official Record 50 at page 310, Hocking County Recorder's Office, said tract being part of the northeast quarter of the northeast quarter of Section 36, T11N, R18W, Benton Township, Hocking County, State of Ohio and being more particularly described as follows:

Beginning at a 5/8" X 30" iron pin with a plastic identification cap set on the southwest corner of the northeast quarter of the northeast quarter of Section 36 and a southwesterly corner to the grantor;

Thence along the grantor's west line and the west line of the northeast quarter of the northeast quarter, North 07 degrees 59 minutes 01 second East a distance of 416.57 feet to a 5/8" X 30" iron pin with a plastic identification cap set on a corner to the grantor;

Thence leaving the west line of the northeast quarter of the northeast quarter and along a line to the grantor, South 82 degrees 00 minutes 59 seconds East, passing through a 5/8" X 30" iron pin with a plastic identification cap set at 431.36 feet, going a total distance of 462.44 feet to a point in the center of County Road 263;

Thence along the center of said road the following six courses:

- 1. South 23 degrees 08 minutes 04 seconds West a distance of 8.78 feet to a point;
- South 14 degrees 16 minutes 36 seconds West a distance 2. of 42.64 feet to a point;
- South 09 degrees 06 minutes 12 seconds West a distance 3. of 59.06 feet to a point;
- South 07 degrees 19 minutes 28 seconds West a distance 4. of 233.51 feet to a point; South 08 degrees 36 minutes 36 seconds West a distance
- of 53.31 feet to a point, and;
- South 12 degrees 52 minutes 20 seconds West a distance of 25.51 feet to a point on the grantor's south line and the south line of the northeast quarter of the northeast quarter;

Thence along the grantor's south line and the south line of the northeast quarter of the northeast quarter, North 81 degrees 19 minutes 01 second West, passing through a 5/8" X 30" iron pin with a plastic identification cap set at 30.08 feet, going a total distance of 454.28 feet to the place of beginning, containing 4.3899 acres, more or less, and subject to the right of way of County Road 263 and all easements of record.

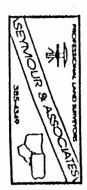
All 5/8" X 30" iron pins with plastic identification caps set are stamped "Seymour & Associates".

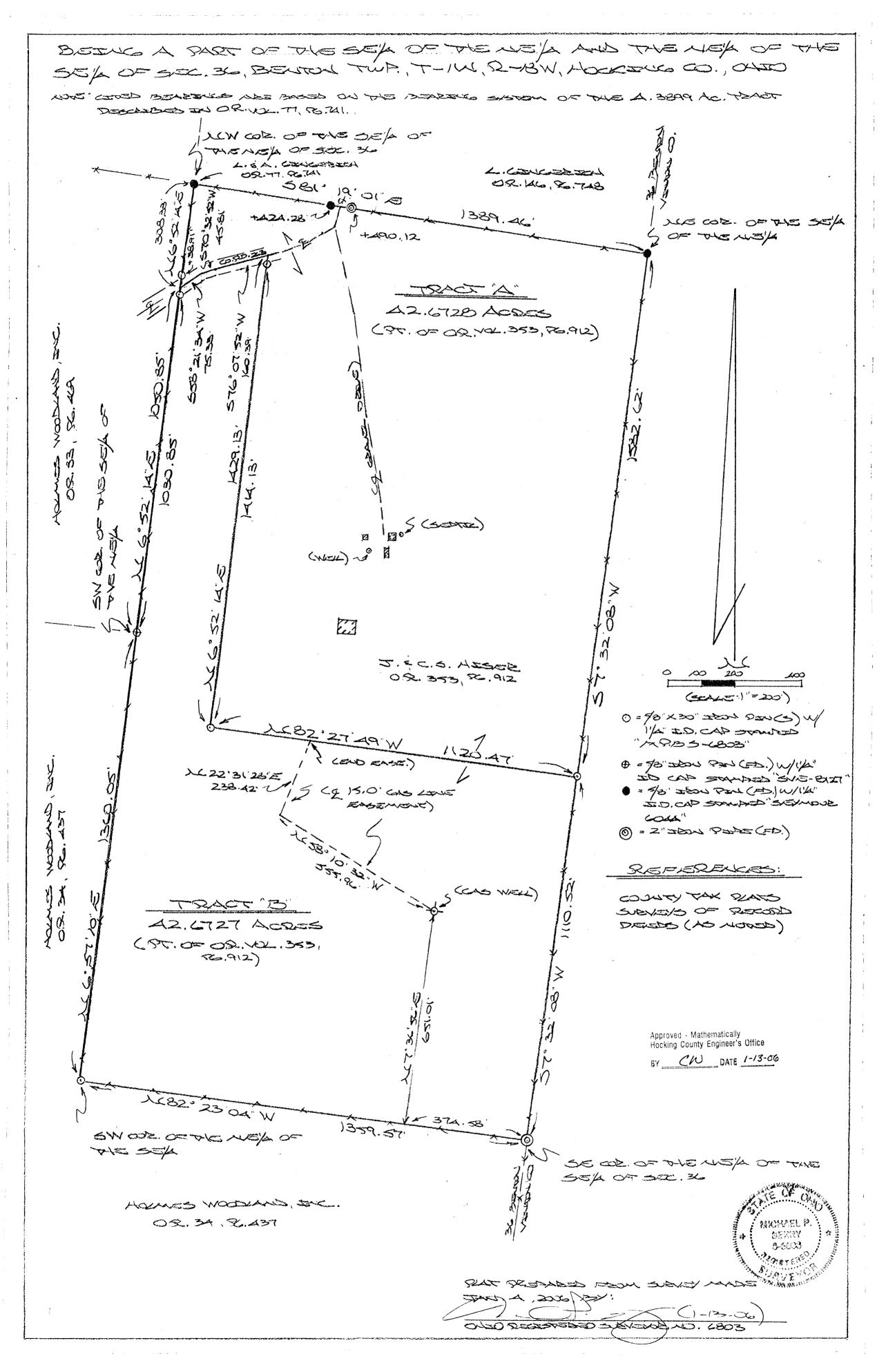
The bearings used in the above described tract were based on the north line of Section 36 as bearing South 81 degrees 19 minutes 01 second East and are for the determination of angles only.

The above described tract was surveyed by George F. Seymour, Ohio Professional Surveyor No. 6044, May 8, 1996.

Approved - Mathematically * Hocking County Engineer's office

HINDITIONAL APPROVAL/TRANSFER OF HE usod as separate building s referred as an independent percel i without Planning Commission and Dept. approval.





DESCRIPTION OF SURVEY FOR MR. JAMES HISER

TRACT "A":

Being a part of the tract of land transferred to J & C.S. Hiser in Vol. 353, Pg. 912, Hocking Co. Official Records, situated in the SE ¼ of the NE ¼ and the NE ¼ of the SE ¼ of Sec. 36, Benton Twp., T-11N, R-18W, Hocking Co., Ohio, and being more particularly described as follows:

Beginning at an iron pin found on the NW corner of said SE ¼ of the NE ¼; Thence, with the north line of said SE ¼ of the NE ¼, S 81 degrees 19' 01" E, passing an iron pin found at 424.28 ft. and a 2" iron pipe found at 490.12 ft., going a total distance of 1389.46 ft. to an iron pin found on the NE corner of the SE ¼ of the NE ¼;

Thence, with the east line of Sec. 36, S 7 degrees 32' 08" W a distance of 1582.62 ft. to an iron pin set;

Thence with new lines the following two (2) courses:

- 1) N 82 degrees 27' 49" W a distance of 1120.47 ft. to an iron pin set;
- 2) N 6 degrees 52' 14" E, passing an iron pin set at 1414.13 ft., going a total distance of 1429.13 ft. to a point in the center of Co. Rd. 263;

Thence with the centerline of said county road the following three (3) courses:

- 1) S 76 degrees 07' 52" W a distance of 160.39 ft. to a point;
- 2) S 70 degrees 32' 52" W a distance of 45.81 ft. to a point;
- 3) S 58 degrees 21' 34" W a distance of 75.33 ft. to a point on the west line of the SE ¼ of the NE ¼;

Thence, with said west line, N 6 degrees 52' 14" E, passing an iron pin set at 38.91 ft., going a total distance of 308.33 ft. to the place of beginning, containing 42.6728 acres, more or less, and being subject to the right-of-way of Co. Rd. No. 263 and all valid easements.

Cited bearings are based on the bearing system of the 4.3899 Ac. tract described in O.R. Vol. 77, Pg. 741.

All iron pins described as being set are 5/8" X 30" with a 1 1/4" I.D. cap stamped "M.P.B. S-6803".

All iron pins described as being found are 5/8" with a 1 1/4" I.D. cap stamped "Seymour-6044".

The above description is the result of an actual survey made by Michael P. Berry, Ohio Registered Surveyor No. 6803, on Jan. 4, 2006.

Approved - Mathematically Hocking County Engineer's Office

BY CN DATE 1-13-06

Michael P. Berry

#6803

DESCRIPTION OF SURVEY FOR MR. JAMES HISER

TRACT "B":

Being a part of the tract of land transferred to J & C.S. Hiser in Vol. 353, Pg. 912, Hocking Co. Official Records, situated in the SE ¼ of the NE ¼ and the NE ¼ of the SE ¼ of Sec. 36, Benton Twp., T-11N, R-18W, Hocking Co., Ohio, and being more particularly described as follows:

Beginning at a 2" iron pipe found on the SE corner of said NE ¼ of the SE ¼; Thence, with the south line of said quarter-quarter section, N 82 degrees 23' 04" W a distance of 1359.57 ft. to an iron pin set on the SW corner of the NE ¼ of the SE ¼;

Thence N 6 degrees 57' 10" E a distance of 1360.05 ft. to an iron pin found on the SW corner of the SE /14 of the NE $\frac{1}{4}$;

Thence, with the west line of said quarter-quarter section, N 6 degrees 52' 14" E, passing an iron pin set at 1030.85 ft., going a total distance of 1050.85 ft. to a point in the center of Co. Rd. No. 263;

Thence with the centerline of said county road the following three (3) courses:

- 1) N 58 degrees 21' 34" E a distance of 75.33 ft. to a point;
- 2) N 70 degrees 32' 52" E a distance of 45.81 ft. to a point;
- 3) N 76 degrees 07' 52" E a distance of 160.39 ft. to a point;

Thence with new lines the following two (2) courses:

- 1) S 6 degrees 52' 14" W, passing an iron pin set at 15.00 ft., going a total distance of 1429.13 ft. to an iron pin set;
- 2) S 82 degrees 27' 49" E a distance of 1120.47 ft. to an iron pin set on the east line of the NE ¼ of the SE ¼;

Thence, with said east line, S 7 degrees 32' 08" W a distance of 1110.52 ft. to the place of beginning, containing 42.6727 acres, more or less, and being subject to the right-of-way of Co. Rd. No. 263 and all valid easements.

Cited bearings are based on the bearing system of the 4.3899 Ac. tract described in O.R. Vol. 77, Pg. 741.

All iron pins described as being set are 5/8" X 30" with a 1 1/4" I.D. cap stamped "M.P.B. S-6803".

All iron pins described as being found are 5/8" with a 1 $\frac{1}{4}$ " I.D. cap stamped "SVE-8127".

The above description is the result of an actual survey made by Michael P. Berry, Ohio Registered Surveyor No. 6803, on Jan. 4, 2006.

Approved - Mathematically Hocking County Engineer's Office

EY CW DATE 1-13-06

Michael P. Berry

#6803

DESCRIPTION OF 15.0 FT. WIDE GAS LINE EASEMENT

Being a 15.0 ft. wide gas line easement across part of the tract of land described in O.R. Vol. 353, Pg. 912, situated in the NE ¼ of the SE ¼ of Sec. 36, Benton Twp., T-11N, R-18W, Hocking Co., Ohio.

The centerline of said easement is described as follows:

Beginning at an existing gas well from which a 2" iron pipe found on the SE corner of said NE ¼ of the SE ¼ which bears S 7 degrees 36' 56" W a distance of 651.01 ft. and S 82 degrees 23' 04" E a distance of 374.58 ft.;

Thence with said easement centerline the following two (2) courses:

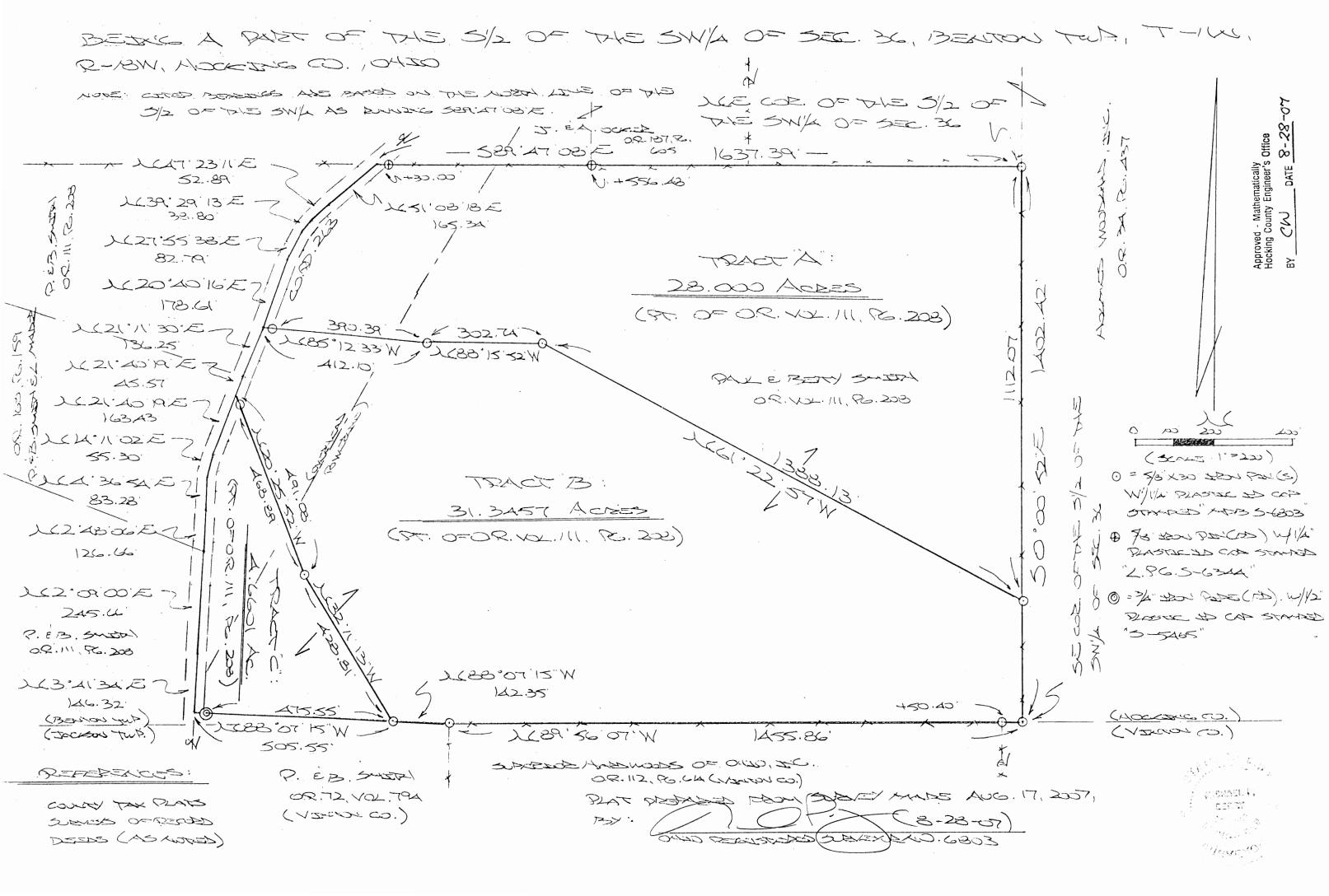
- 1) N 58 degrees 10' 32" W a distance of 555.96 ft. to a point;
- 2) N 22 degrees 31' 28" E a distance of 238.42 ft. to a point on the north line of the previously described 42.6727 Ac. tract.

The above description is the result of an actual survey made by Michael P. Berry, Ohio Registered Surveyor No. 6803, on Jan. 4, 2006.

Approved - Mathematically Hocking County Engineer's Office

BY ______ DATE 1-13-06

Michael P. Berry



DESCRIPTION OF SURVEY FOR MR. & MRS. PAUL SMITH

TRACT "A":

Being a part of a tract of land described in Vol. 111, Pg. 208, Hocking Co. Official Records, situated in the S ½ of the SW ¼ of Sec. 36, Benton Twp., T-11N, R-18W, Hocking Co., Ohio, and being more particularly described as follows:

Beginning at an iron pin set on the NE corner of the S ½ of the SW ¼;

Thence, with the east line of said S ½, S 0 degrees 00' 00" E a distance of 1112.07 ft. to an iron pin set;

Thence with new lines the following three (3) courses:

- 1) N 61 degrees 22' 57" W a distance of 1388.13 ft. to an iron pin set;
- 2) N 88 degrees 15' 52" W a distance of 302.74 ft. to an iron pin set;
- 3) N 85 degrees 12' 33" W, passing an iron pin set at 390.39 ft., going a total distance of 412.10 ft. to a point in the center of Co. Rd. 263;

Thence with the centerline of said county road the following five (5) courses:

- 1) N 20 degrees 40' 16" E a distance of 178.61 ft. to a point;
- 2) N 27 degrees 55' 38" E a distance of 82.79 ft. to a point;
- 3) N 39 degrees 29' 13" E a distance of 38.80 ft. to a point;
- 4) N 47 degrees 23' 11" E a distance of 52.89 ft. to a point;
- 5) N 51 degrees 08' 18" E a distance of 165.34 ft. to a point on the north line of said S ½ of the SW ¼;

Thence, with said north line S 89 degrees 47' 08" E, passing iron pins found at 30.00 ft. and 556.48 ft.., going a total distance of 1637.39 ft. to the place of beginning, containing 28.000 Acres, more or less, and being subject to the right-of-way of Co. Rd. 263 and all valid easements.

Cited bearings are based on the north line of the S ½ of the SW ¼ as running S 89 degrees 47' 08" E.

All iron pins described as being set are 5/8" X 30" with a 1 ¼" plastic I.D. cap stamped "M.P.B. S-6803".

All iron pins described as being found are 5/8" X 30" with a 1 1/4" plastic I.D. cap stamped "LPG. S-6344".

The above description is the result of an actual survey made by Michael P. Berry, Ohio Registered Surveyor No. 6803, on August 17, 2007.

Approved - Mathematically Hocking County Engineer's Office

EY CW DATE 8-28-07

Michael P. Berry

DESCRIPTION OF SURVEY FOR MR. & MRS. PAUL SMITH

TRACT "B":

Being a part of a tract of land described in Vol. 111, Pg. 208, Hocking Co. Official Records, situated in the S ½ of the SW ¼ of Sec. 36, Benton Twp., T-11N, R-18W, Hocking Co., Ohio, and being more particularly described as follows:

Beginning at an iron pin set on the SE corner of the S ½ of the SW ¼;

Thence, with the south line of Sec. 36 and along the county line, N 89 degrees 56' 07" W, passing an iron pin set at 50.40 ft., going a total distance of 1455.86 ft. to an iron pin set on the NE corner of the 5.003 Ac. tract incorrectly described in Vinton Co. Official Records Vol. 72, Pg. 794;

Thence, with the south line of said 5.003 Ac. tract, N 88 degrees 07' 15" W a distance of 142.35 ft. to an iron pin set;

Thence with new lines the following two (2) courses:

- 1) N 32 degrees 11' 13" W a distance of 428.81 ft. to an iron pin set;
- 2) N 20 degrees 25' 52" W, passing an iron pin set at 468.89 ft., going a total distance of 491.08 ft. to a point in the center of Co. Rd. 263;

Thence with the centerline of said county road the following two (2) courses:

- 1) N 21 degrees 40' 19" E a distance of 45.57 ft. to a point;
- 2) N 21 degrees 11' 30" E a distance of 136.25 ft. to a point;

Thence leaving Co. Rd. 263 and with new lines the following three (3) courses:

- 1) S 85 degrees 12' 33" E, passing an iron pin set at 21.71 ft., going a total distance of 412.10 ft. to an iron pin set;
- 2) S 88 degrees 15' 52" E a distance of 302.74 ft. to an iron pin set;
- 3) S 61 degrees 22' 57" E a distance of 1388.13 ft. to an iron pin set on the east line of the S ½ of the SW ¼;

Thence, with said east line, S 0 degrees 00' 52" E a distance of 290.35 ft. to the place of beginning, containing 31.3457 acres, more or less, and being subject to the right-of-way of Co. Rd. 263 and all valid easements.

Cited bearings are based on the north line of the S ½ of the SW ¼ as running S 89 degrees 47' 08" E.

All iron pins described as being set are 5/8" X 30" with a 1 1/4" plastic I.D. cap stamped "M.P.B. S-6803".

The above description is the result of an actual survey made by Michael P. Berry, Ohio Registered Surveyor No. 6803, on August 17, 2007.

Approved - Mathematically Hocking County Engineer's Office

EY CW DATE 8-28-07

Michael P. Berry

#6803

DESCRIPTION OF SURVEY FOR MR. & MRS. PAUL SMITH

TRACT "C":

Being a part of a tract of land described in Vol. 111, Pg. 208, Hocking Co. Official Records, situated in the S ½ of the SW ¼ of Sec. 36, Benton Twp., T-11N, R-18W, Hocking Co., Ohio, and being more particularly described as follows:

Beginning, for reference, at an iron pin set on the NE corner of the 5.003 Ac. tract incorrectly described in Vinton Co. Official Records Vol. 72, Pg. 794, said pin being referenced by an iron pin set on the SE corner of said S ½ of the SW ¼ which bears S 89 degrees 56' 07" E a distance of 1455.86 ft.;

Thence, with the north line of said 5.003 Ac. tract, N 88 degrees 07' 15" W a distance of 142.35 ft. to an iron pin set, said pin being the principal place of beginning for the tract herein described;

Thence, continuing with the north line of said 5.003 Ac. tract, N 88 degrees 07' 15" W, passing an iron pipe found at 475.55 ft., going a total distance of 505.55 ft. to a point in the center of Co. Rd. 263;

Thence with the centerline of said county road the following six (6) courses:

- 1) N 3 degrees 41' 34" E a distance of 146.32 ft. to a point;
- 2) N 2 degrees 09' 00" E a distance of 245.66 ft. to a point;
- 3) N 2 degrees 48' 06" E a distance of 126.66 ft. to a point;
- 4) N 4 degrees 36' 54" E a distance of 83.28 ft. to a point;
- 5) N 14 degrees 11' 02" E a distance of 55.30 ft. to a point;
- 6) N 21 degrees 40' 19" E a distance of 163.43 ft. to a point;

Thence leaving Co. Rd. 263 and with new lines the following two (2) courses:

- 1) S 20 degrees 25' 52" E, passing an iron pin set at 22.19 ft., going a total distance of 491.08 ft. to an iron pin set;
- 2) S 32 degrees 11' 13" E a distance of 428.81 ft. to the principal place of beginning, containing 4.6601 acres, more or less, and being subject to the right-of-way of Co. Rd. 263 and all valid easements.

Cited bearings are based on the north line of the S ½ of the SW ¼ as running S 89 degrees 47' 08" E.

All iron pins described as being set are 5/8" X 30" with a 1 $\frac{1}{4}$ " plastic I.D. cap stamped "M.P.B. S-6803".

All iron pipes described as being found are 3/4" with a 1/2" plastic I.D. cap stamped "S-5465".

The above description is the result of an actual survey made by Michael P. Berry, Ohio Registered Surveyor No. 6803, on August 17, 2007.

Approved - Mathematically Hocking County Engineer's Office

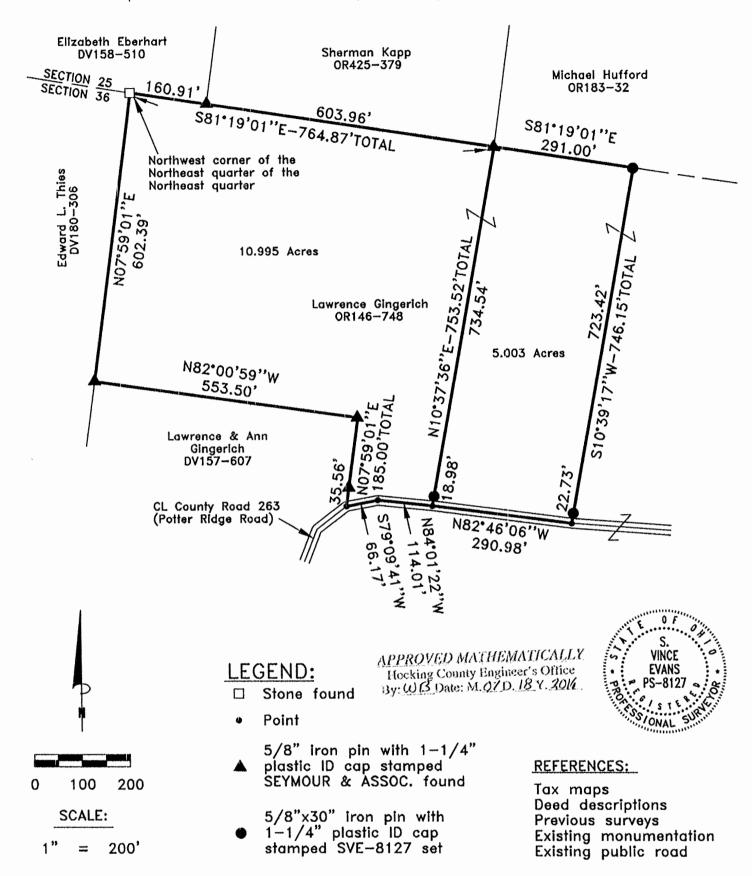
EY CW DATE 8-28-07

Michael P. Berry

#680

PLAT OF A 10.995 ACRE TRACT AND A 5.003 ACRE TRACT

Situated in Benton Township, Hocking County, Ohio; being part the Northeast quarter of the Northeast quarter of Section 36, Township 11, Range 18.



REFERENCE BEARING:

The north line of Section 36 as South 81 degrees 19 minutes 01 seconds East. Bearings are based upon an assumed meridian and are to denote angles only.

CERTIFICATION:

I hereby certify that an actual survey was made under my supervision of the premises shown hereon on the 8th day of July, 2016 and that the plat is a correct representation of the premises as described by said survey.

Registered Surveyor No. 8127

Survey by:

S. Vince Evans Surveying — S. Vince Evans P.S. 8127 64103 Woodgeard Road, Creola, Ohio 45622 Phone (740) 380—3884 FAX (740) 596—5831

SURVEY DESCRIPTION OF A 5.003 ACRE TRACT

Situated in Benton Township, Hocking County, Ohio; being part of the Northeast quarter of the Northeast quarter of Section 36, Township 11, Range 18; and being more particularly described as follows:

Being part of a 32.1101 acre tract as described in Volume OR146, Page 748, to Lawrence Gingerich.

Commencing at a Stone found at the Northwest corner of the Northeast quarter of the Northeast quarter;

Thence with the north line of Section 36, South 81 degrees 19 minutes 01 seconds East a distance of 764.87 feet to a 5/8" iron pin with 1-1/4" plastic ID cap stamped SEYMOUR & ASSOC. found, passing a 5/8" iron pin with 1-1/4" plastic ID cap stamped SEYMOUR & ASSOC. found at a distance of 160.91 feet, to the point of **Beginning** of the tract of land to be described;

Thence with the north line of Section 36, South 81 degrees 19 minutes 01 seconds East a distance of 291.00 feet to a 5/8" iron pin set;

Thence leaving the north line of Section 36, South 10 degrees 39 minutes 17 seconds West a distance of 746.15 feet to a Point in the centerline of County Road 263 (Potter Ridge Road), passing a 5/8" iron pin set at a distance of 723.42 feet;

Thence with the centerline of County Road 263 (Potter Ridge Road), North 82 degrees 46 minutes 06 seconds West a distance of 290.98 feet to a Point;

Thence leaving the centerline of County Road 263 (Potter Ridge Road), North 10 degrees 37 minutes 36 seconds East a distance of 753.52 feet, passing a 5/8" iron pin set at a distance of 18.98 feet, to the point of beginning and containing 5.003 acres, more or less, subject to any public or private easements of record.

The above 5.003 acre survey was based upon information obtained from tax maps, deed descriptions, previous surveys, existing monumentation, and an existing public road. The reference bearing for this survey is the north line of Section 36 as South 81 degrees 19 minutes 01 seconds East. Bearings are based upon an assumed meridian and are to denote angles only.

All iron pins set by this survey are 5/8" by 30" and are capped by a 1-1/4" plastic identification cap stamped "SVE-8127".

The above described property was surveyed by S. Vince Evans, Ohio Registered Surveyor No. 8127, on July 8, 2016.

S. Vince Evans, P. S. 8127

Survey by: S. Vince Evans Surveying

S. Vince Evans, P. S. 8127 64103 Woodgeard Road Creola, Ohio 45622

Phone (740) 380-3884

FAX (740) 596-5831

APPROVED MATHEMATICALLY Hocking County Engineer's Office By: WB Date: M.O.7 D. 18 Y. 2016

SURVEY DESCRIPTION OF A 10.995 ACRE TRACT

Situated in Benton Township, Hocking County, Ohio; being part of the Northeast quarter of the Northeast quarter of Section 36, Township 11, Range 18; and being more particularly described as follows:

Being part of a 32.1101 acre tract as described in Volume OR146, Page 748, to Lawrence Gingerich.

Beginning at a Stone found at the Northwest corner of the Northeast quarter of the Northeast quarter;

Thence with the north line of Section 36, South 81 degrees 19 minutes 01 seconds East a distance of 764.87 feet to a 5/8" iron pin with 1-1/4" plastic ID cap stamped SEYMOUR & ASSOC. found, passing a 5/8" iron pin with 1-1/4" plastic ID cap stamped SEYMOUR & ASSOC. found at a distance of 160.91 feet;

Thence leaving the north line of Section 36, South 10 degrees 37 minutes 36 seconds West a distance of 753.52 feet to a Point in the centerline of County Road 263 (Potter Ridge Road), passing a 5/8" iron pin set at a distance of 734.54 feet;

Thence with the centerline of County Road 263 (Potter Ridge Road), North 84 degrees 01 minutes 22 seconds West a distance of 114.01 feet to a Point;

Thence South 79 degrees 09 minutes 41 seconds West a distance of 66.17 feet to a Point; Thence leaving the centerline of County Road 263, North 07 degrees 59 minutes 01 seconds East a distance of 185.00 feet to a 5/8" iron pin with 1-1/4" plastic ID cap stamped SEYMOUR & ASSOC. found, passing a 5/8" iron pin with 1-1/4" plastic ID cap stamped SEYMOUR & ASSOC. found at a distance of 35.56 feet;

Thence North 82 degrees 00 minutes 59 seconds West a distance of 553.50 feet to a 5/8" iron pin with 1-1/4" plastic ID cap stamped SEYMOUR & ASSOC. found;

Thence North 07 degrees 59 minutes 01 seconds East a distance of 602.39 feet to the point of beginning and containing 10.995 acres, more or less, subject to any public or private easements of record.

The above 10.995 acre survey was based upon information obtained from tax maps, deed descriptions, previous surveys, existing monumentation, and an existing public road. The reference bearing for this survey is the north line of Section 36 as South 81 degrees 19 minutes 01 seconds East. Bearings are based upon an assumed meridian and are to denote angles only.

All iron pins set by this survey are 5/8" by 30" and are capped by a 1-1/4" plastic identification cap stamped "SVE-8127".

The above described property was surveyed by S. Vince Evans, Ohio Registered Surveyor No. 8127, on July 8, 2016.

S. Vince Evans, P. S. 8127

5. lo lus

Survey by: S. Vince Evans Surveying

S. Vince Evans, P. S. 8127 64103 Woodgeard Road

Creola, Ohio 45622

APPROVED MATHEMATICALLY Phone (740) 380-3884

FAX (740) 506 5021

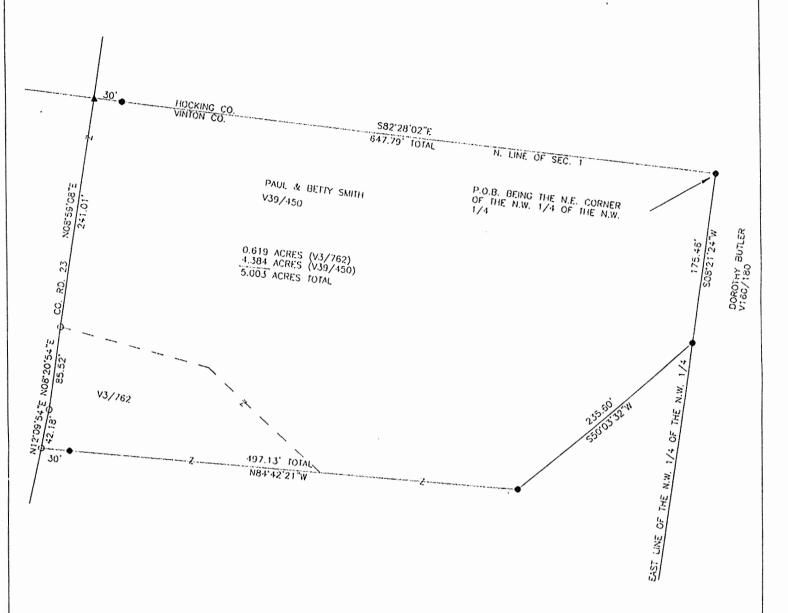
Hocking County Engineer's Office
By: WB Date: M.67 D. 18 Y. 2016.

FAX (740) 596-5831

OHIO MINING CONSULTANTS 240 E. HURON ST. JACKSON, OHIO 45640 614-286-3585



ALL COURSES ARE CORRECTED MAGNETIC AND ARE FOR ANGULAR PURPOSES ONLY.



NOTE: IRON PINS SET ARE 30" X 1/2" WITH ID. CAPS.

NOTE: INFORMATION WAS AQUIRED FROM TAX MAPS, SURROUNDING DEEDS, AND PHYSICAL EVIDENCE FOUND ON SITE.

W. Royce Horton 5465

50' 100' 200' SCALE:1"=100'

LEGEND

-× FENCE

- 1/2" I.P. FND. 0
- R.R. SPIKE FOUND
- I.P. SET
- P.K. OR SPIKE SET
- P.K. OR SPIKE FND. Δ

ACOUSTICED

TO HEREBY CERTIFY THAT THE ABOVE DELINEATED AREA IS THE RESULT OF AN ACTUAL SURVEY BY ME AND IS TRUE AND CORRECT TO THE BEST OF MY BELIEF.

5465

W. ROYCE HORTON P.S. 5465

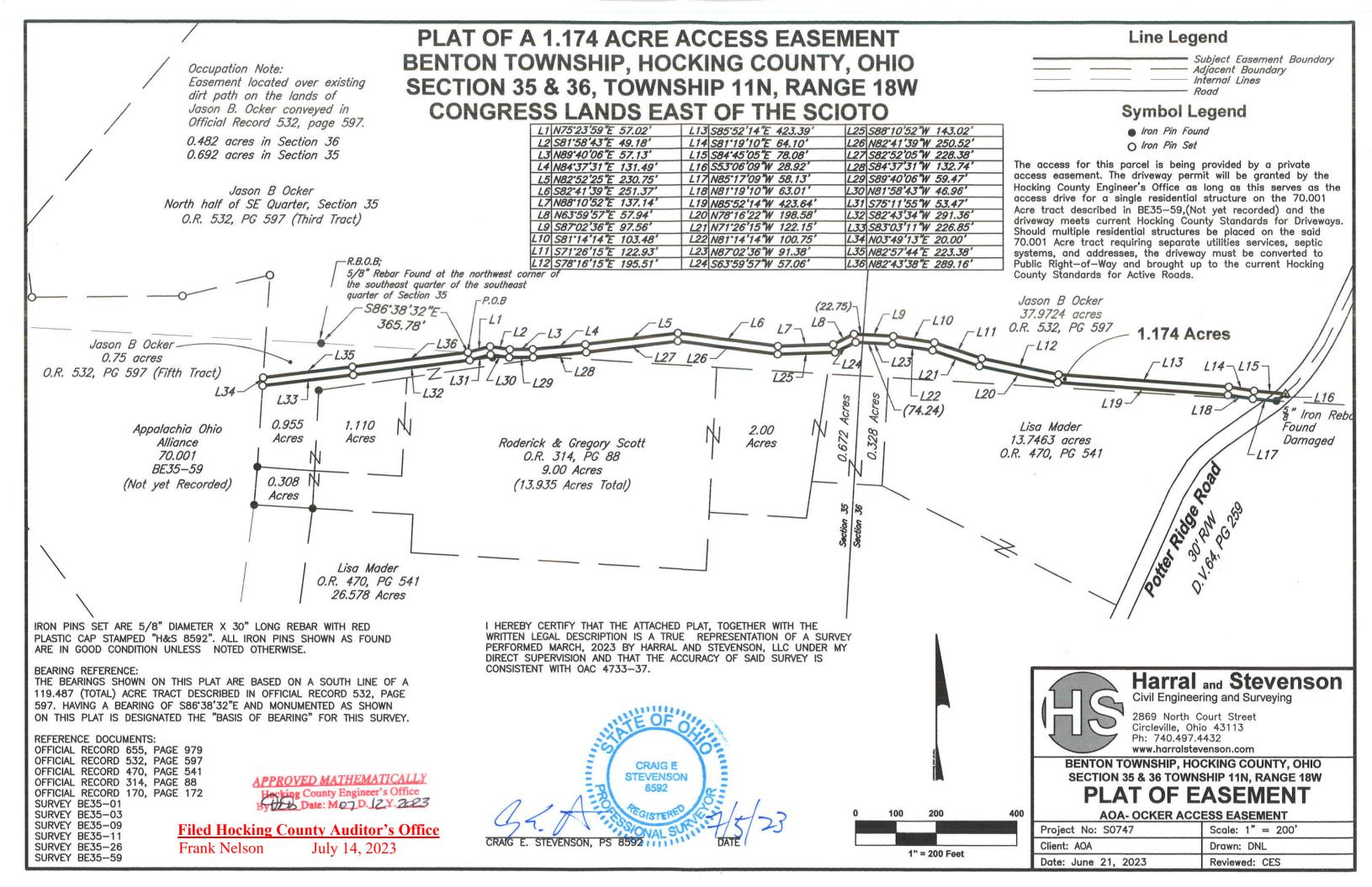
IT IS HEREBY UNDERSTOOD THAT

THE ABOVE SIGNED IS NOT RESPONSIBLE
FOR LOST OR OBLITERATED POINTS

AFTER DATE SHOWN ON PLAT.

PLAT OF SURVEY OF 5.003 ACRES LOCATED IN THE N.W. 1/4 OF THE N.W. 1/4 OF SECTION 1, T-10-N, R-18-W, JACKSON TWP., VINTON COUNTY, OHIO.

---- FOR---PAUL & BETTY SMITH **DATE:** FEB. 1998



Legal Description Benton Township, Hocking County, Ohio Section 35 & 36 Township 11N, Range 18W Congress Lands East of the Scioto River AOA Ocker – 1.174 Acre Access Easement

Situated in the Township of Benton, County of Hocking, and State of Ohio and in Section 35 & 36 Town 11N, Range 18W, Congress Lands East of the Scioto River being more particularly bounded and described as follows:

Being part of a 100 acre tract (Third Tract), part of the forth tract, part of a 0.75 acre tract (fifth tract) (119.487 Total Acres) and part of a 37.9724 acre tract (Second Tract) all conveyed to Jason B. Ocker in Official Record 532, Page 597, in the Hocking County Recorder's Office;

Beginning for reference at a 5/8" Rebar Found at the northwest corner of the southeast quarter of the southeast quarter of Section 35;

Thence S86°38'32"E 365.78 feet to Iron Pin Set being the TRUE POINT OF BEGINNING;

Thence on new lines through said 119.487 acre tract and said 37.9724 acre tract the following fifteen (15) calls;

```
N75°23′59″E 57.02 feet to an Iron Pin Set (L1);

S81°58′43″E 49.18 feet to an Iron Pin Set (L2);

N89°40′06″E 57.13 feet to an Iron Pin Set (L3);

N84°37′31″E 131.49 feet to an Iron Pin Set (L4);

N82°52′25″E 230.75 feet to an Iron Pin Set (L5);

S82°41′39″E 251.37 feet to an Iron Pin Set (L6);

N88°10′52″E 137.14 feet to an Iron Pin Set (L7);

N63°59′57″E 57.94 feet to an Iron Pin Set (L8);

S87°02′36″E ( passing into Section36 at 22.75 feet) 97.56 feet to an Iron Pin Set (L9);

S81°14′14″E 103.48 feet to an Iron Pin Set (L10);

S71°26′15″E 122.93 feet to an Iron Pin Set (L11);

S78°16′15″E 195.51 feet to an Iron Pin Set (L12);

S85°52′14″E 423.39 feet to an Iron Pin Set (L13);

S81°19′10″E 64.10 feet to an Iron Pin Set (L14);
```

\$84°45'05"E 78.08 feet to a Mag Nail Set (L15) in the east line of said 37.9724 acre tract and in the centerline of Potter Ridge Road;

Thence with the east line of said 37.9724 acre tract and the centerline of said Potter Ridge Road \$53°06'09"W 28.92 feet to a 5/8" Iron Rebar Found Damaged (L16) at a common corner to said 37.9724 acre tract and a 26.578 acre tract conveyed to Lisa Mader in Official Record 470, page 54;

Thence on new lines through said 37.9724 acre tract the following seventeen (17) calls;

```
N85°17'09"W 58.13 feet to an Iron Pin Set (L17);
      N81°19'10"W 63.01 feet to an Iron Pin Set (L18);
      N85°52'14"W 423.64 feet to an Iron Pin Set (L19);
      N78°16'22"W 198.58 feet to an Iron Pin Set (L20);
      N71°26'15"W 122.15 feet to an Iron Pin Set (L21);
      N81°14'14"W 100.75 feet to an Iron Pin Set (L22);
      N87°02'36"W (passing into Section 35 at 74.24 feet) 91.38 feet to an Iron Pin Set
(L23);
      S63°59'57"W 57.06 feet to an Iron Pin Set (L24);
```

\$88°10'52"W 143.02 feet to an Iron Pin Set (L25);

N82°41'39"W 250.52 feet to an Iron Pin Set (L26);

S82°52'05"W 228.38 feet to an **Iron Pin Set** (L27);

S84°37'31"W 132.74 feet to an Iron Pin Set (L28);

\$89°40'06"W 59.47 feet to an Iron Pin Set (L29);

N81°58'43"W 46.96 feet to an Iron Pin Set (L30);

\$75°11'55"W 53.47 feet to an Iron Pin Set (L31);

\$82°43'34"W 291.36 feet to an Iron Pin Set (L32);

\$83°03'11"W 226.85 feet to an Iron Pin Set (L33) in the east line of a 70.001 acre tract Survey BE35-59 not yet recorded;

Thence with a common line of said 70.001 acre tract and said 119.487 acre tract N03°49'13"E 20.00 feet to an Iron Pin Set (L34);

Thence on new lines through said 119.487 acre tract the following two (2) calls;

N82°57'44"E 223.38 feet to an Iron Pin Set (L35);

N82°43'38"E 289.16 feet to an Iron Pin Set (L36) back to the TRUE POINT OF **BEGINNING**:

Containing 1.174 Acres, 0.482 acres in Section 36, 0.692 acres in Section 35, more or less;

Subject to all existing rights-of-way and easements of record.

The access for this parcel is being provided by a private access easement. The driveway permit will be granted by the Hocking County Engineer's Office as long as this serves as the access drive for a single residential structure on the 70.001 Acre tract described in BE35-59, (Not yet recorded) and the driveway meets current Hocking County Standards for Driveways. Should multiple residential structures be placed on the said 70.001 Acre tract requiring separate utilities services, septic systems, and addresses, the driveway must be converted to Public Right-of-Way and brought up to the current Hocking County Standards for Active Roads.

Bearings are based on a south line of said 119.487 (Total) acre tract, being S86°38'32"E.

Iron Pins Set are 5/8" diameter x 30" long rebar with 11/4" diameter red plastic cap stamped "H&S 8592"

I, Craig E. Stevenson P.S. 8592, hereby certify that the foregoing legal description is a true representation of the conditions as they existed on March 22, 2023 and that the accuracy of same is consistent with OAC 4733-37.

Craig E. Stevenson P.S. 8592 Harral and Stevenson

Filed Hocking County Auditor's Office

Frank Nelson

July 14, 2023

Hocking County Engineer's Office
By Do Date: MO2 D.12 Y.2023

Date /