1.0 Acre 6.77 ACRES AHNA LOUISE COAKLEY 17.00 ACRES 10. Z3 Acres DEED REF. YOU 99 PG. 482

Description:

Being a part of the East Half of Section 30 and also part of Fractional Lot #3 of said Section 30, Township 14 (Falls-Gore Twp.), Range 16, Hocking County, Ohio and bounded and described as follows:

Beginning at an iron pipe at the Northeast Corner of said Lot #3, thence with east line of said Lot #3 South 1360.40 feet to a railroad spike in the center of Township Road #388 (Vanatta Road) (passing an iron pipe at 1230.70 feet); thence with said Vanatta Road the following courses: North 13040' West 265.65 feet to a railroad spike; thence North 25058' West 436.70 feet to a railroad spike; thence North 20026' West 553.66 feet to a railroad spike; thence leaving said road North 66054' East 486.20 feet (passing an iron pipe at 24.20 feet) to the place of beginning containing 6.77 acres and subject to all legal rights-of-way and easements of previous record.

I do hereby certify that the plat shown hereon is correct as surveyed by me.

DATED:

October 9, 1976

SIGNED:

Josep a Beiter
George A. Beiter

Registered Surveyor #5348 Lancaster, Ohio

APPROVED

HE KING COUNTY ENGINEER'S OFFICE

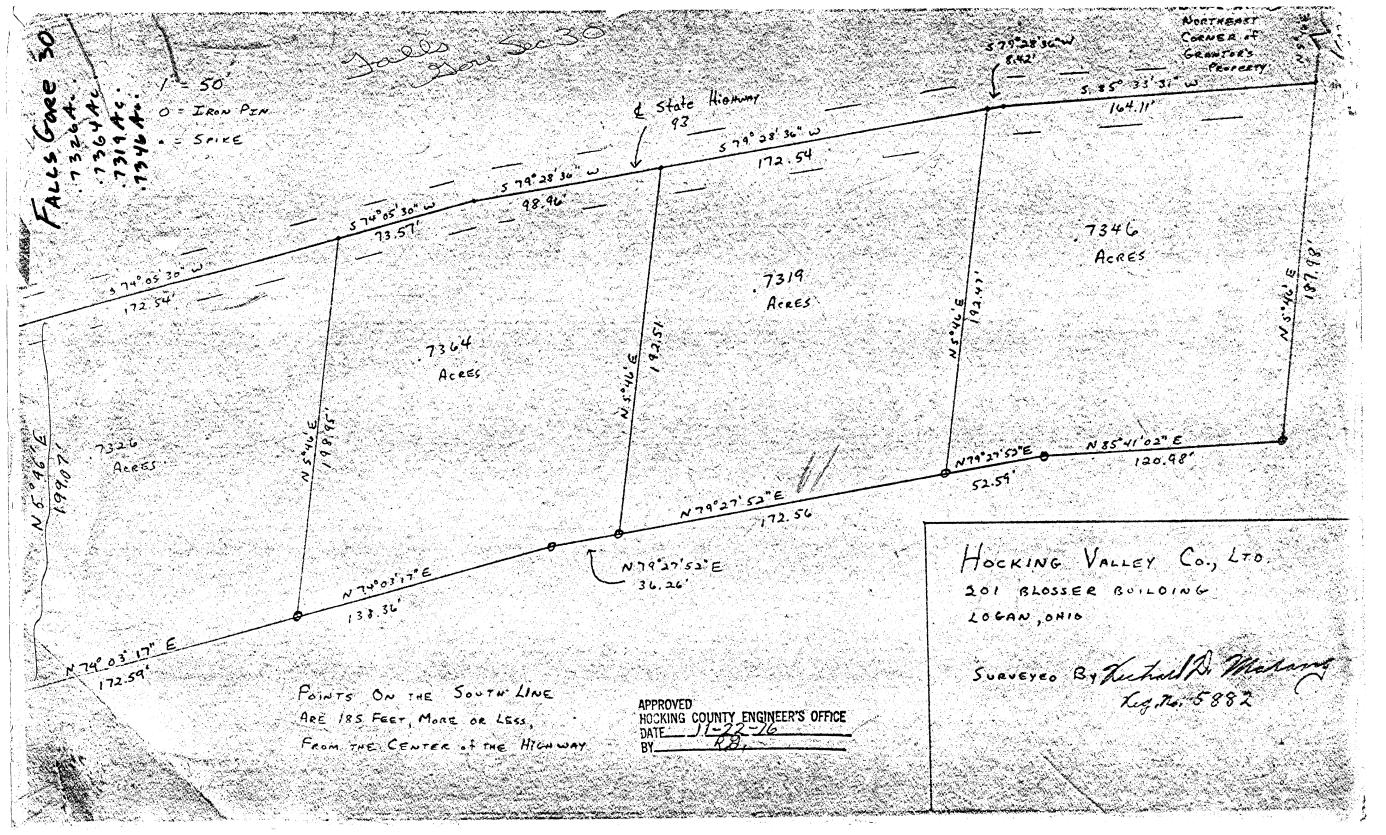
ATELON ATELON

PLAT OF SURVEY

BEITER

Mr. Larry R. Coakley
Mrs. Anna Louise Coakley
in

Section 30 Falls-Gore Twp.
Hocking County, Ohio



E1/2 SW1/2 Sec 30 Donated, June 1982, by ALBERT W. SEABRIGHT, P.E., P.S. COUNTY ENGINEER 1949 - 196 WAYNE TIMBERLAKE Pt E1/2 SW14 Sec 30 Falls Gord Two Hocking County Ohio Survey by A.W. SEAbright. May 21 1951 Approved - Mathematically Hocking County Engineer's office Donated, June 1982, by ALBERT W. SEABRIGHT, P.E., P.S. COUNTY ENGINEER 1949 - 1964 840-14'W 161.43 ong Chord Q. Stato Road 47.

WAYNE TIMBERIAKE to IRWIN HUBER Pt. E3 SW1 Sec. 30, Falls-Gore

Being a part of the East half of the Southwest quarter, Section 30, Falls-Gore Township, T14N, R16W, Hocking County and State of Ohio, and further described as follows:

Beginning at a point in the center of the 3tate Highway #75, leading from Logan to New Straitsville, said point bears South 5° - 46' West 1631.73 feet along the quarter section line, and North 84° - 14' West 161.43 feet from the stone corner of said East half of the Southwest quarter; thence with the curve in the center line of said State Highway, the long chord of which bears South 80° - 24' West 293.37 feet to a point; thence leaving the said center line, North 8° - 28' West 148.51 feet to an iron pin; thence North 81° - 32' East 293.33 feet to an iron pin; thence South 8° - 28' East 142.69 feet to the place of beginning and passing a 19 inch sycamore at 97 feet, containing 0.9803 Acres, and being a part of the Grantor's land as recorded in Vol. 93, Page 40, Hocking County Deed Record and out of the first tract thereof.

Donated, June 1982, by ALBERT W. SEABRIGHT, P.E., P. COUNTY ENGINEER 1949 - 1964

Donated, June 1982, by ALBERT W. SEABRIGHT, P.E COUNTY ENGINEER 1948

Privato Red Charlotte Redd. 10-40 E 257.84 P+ Lot 1 1.1436ac. N88°-26W 262.01° 6 Iron Pipe

Donated, June 1982, by ALBERT W. SEABRIGHT, P.E. P COUNTY ENGINEER 1949 - 196

John L. Brown (OTTO SHAW, Realton) (OTTO SHAW, Realton) PHLOTI E1/2 See 30 Falls Goro. Sept 3 1960 Sept 3 1960

1 en

JOHN L. BROWN (Otto Shaw) Pt. Lot 1, B½, Sec. 30, Falls Gore

Being a part of Lot 1 in the East half of Section 30, Falls Gore Township, T14N, R16W, Hocking County and State of Ohio, and also being the west part of the tract of land described in Vol. 93, Page 317. Hocking County Deed Record, and further described as follows: Beginning at an iron pin set at the intersection of the south line of the Charlotte Redd private road and the east line of the township road, said iron pin bears North 31° - 30' West 1827.04 feet from the Southeast corner of said Section 30: thence North 79° - 40° East on the said South line of the private road 257.89 feet to an iron pin set in a Maple tree stump, a 10-inch Pine bears South 6° - 30' West 34 feet; thence South 2° - 56' West 221.40 feet to an iron pipe and a corner for the tract of land described in said Vol. 93, Page 317; thence North 88° - 26' West 262.01 feet to an iron pipe set in said east line of the township road, a 10-inch Wild Cherry bears South 83° West 29 feet; thence on said east line of the township road North 50 - 39' Bast 168.83 feet to the place of beginning, containing 1.1436 Acres, more or less.

Donated, June 1982, by ALBERT W. SEABRIGHT, P.E., P.S COUNTY ENGINEER 1949 - 1964 SPETING A PART OF FRAC. LOT NO. 6 OF SEC. 30, FALLS GORE TUD, T- LM, R-16W, HOCKENIG CO., OHTO

MOTE: CITED BEAZENCE ARE BASED ON THE BEARING SHOWN OF THE 5.177 Ac. YEART DESCRIPTION IN VOL. 164, 96.45.

2. WOLFE W. 213, PG. 334 O.R. VOL. 11, PO. 189 25.50 207.42 587, 28, 14 2.110TAc. (Pt. OF VOL. 213, PG. 334, 20, R. 10L.11,96,189))B9.B0 +2.70 L86°51A6 'n OB.W (SCALE: 1 = 100) 4 0 = 90 ×30" LEON PENCE) W/ ED CAD = 2204 PIN (ID.) 78°58'20"W 90.66 R. WOLFE SE COE. S. 177 Ac. YEACT. VOL. 213, PG, 334 VOL. 164, PC. AS

REFERENCES:

COMY TAK DAYS
SURJES OF RECORDS
1880 PRAT DECORDS
DEEDS (AS NEWS)

Approved - Mathematically Hocking County Engineer's Office

BY K FN DATE 5-21-98

SUBDIVISION REGULATIONS WAIVED PENDING HEALTH DEPT. APPROVAL BY DATE 5-21-88

O.Q. VOL.11, FG. 129

PLAT PREDICT PROM SELEY

MADE MAX 12, 1998, BY:

OLLO RELEXAND DELEGE NO. CANS



DESCRIPTION OF SURVEY FOR MR. & MRS TERRY BELL

Being a part of a tract of land last transferred in Vol. 11, Pg. 189, Hocking Co. Official Records, situated in Frac. Lot No. 6 of Sec. 30, Falls Gore Twp., T-14N, R-16W, Hocking Co., Ohio, and being more particularly described as follows:

Beginning at a point in the center of St. Rt. 93, said point being the SE corner of the 5.177 Ac. tract described in Vol. 164, Pg. 45;

Thence, with the east line of said 5.177 Ac. tract, N 8 degrees 45' 00" W, passing an iron pin found at 46.25 ft., going a total distance of 373.76 ft. to a point;

Thence with a series of new lines the following six (6) courses:

- 1) S 87 degrees 28' 54" E, passing an iron pin set at 2.70 ft., going a total distance of 99.34 ft. to an iron pin set;
 - 2) N 8 degrees 07' 28" E a distance of 208.08 ft. to an iron pin set;
 - 3) S 85 degrees 29' 49" E a distance of 207.42 ft. to an iron pin set;
 - 4) S 4 degrees 31' 48" E a distance of 203.79 ft. to an iron pin set;
 - 5) N.86 degrees 51' 46" W a distance of 189.80 ft. to an iron pin set;
- 6) S 2 degrees 41' 08" W, passing an iron pin set at 299.09 ft., going a total distance of 345.03 ft. to a point in the center of St. Rt. 93;

Thence, with the center of said St. Rt. 93, S 78 degrees 58' 20" W a distance of 90.66 ft. to the place of beginning, containing 2.1107 acres, more or less, and being subject to the right-of-way of St. Rt. 93 and all valid easements.

Cited bearings are based on the bearing system of the 5.177 Ac. tract described in Vol. 164, Pg. 45.

All iron pins described as being set are 5/8" X 30" with an attached plastic identification cap.

The above description is the result of an actual survey made by Michael P. Berry, Ohio Registered Surveyor No. 6803, on May 12, 1998.

Approved - Mathematically Hocking County Engineer's Office

BY R FN DATE 5-21-98

SUBDIVISION REGULATIONS WAIVED PENDING HEALTH DEPT. APPROVAL

BY 1 DATE 5-21-98

APPROVED LOGAN-HOCKING COUNTY

Date 6-12-58 KRM

Michael P. Berry

#6803

FALLS GORE
30
1.35 Ac. 93 Loke ... STATE ROJTE STONE IN SOUTH LINE OF SECTION 30, TIAN, RIGW, BEARS 585" +0'20" E SOUTHWEST CHENER OF LANDS CONVEYED AS TRACTS WAYNE TIMBERLAKE et UX, RECORDED VOLUME 93, pg. to, RECORDS of DERDS, HOCKING COUNTY, OHIO 5 50 S 1,3500 Acres ONE AND TWO IN A DEED TO 4 2 9° 5 4 330.00. 2,54' from the 71/AT PREPARED B = R.R. SPIKE 0 - IRON PIN . = P.K. NAIL 1"= 50' 182°40'30"E

NORTHLAND

SURVEYING COMPANY

30 3-583A2-614-888-2455

CERTIFIED TO LOUISVILLE TITLE CO	COUNTY OF HOCKING
LENDER FIRST INVESTMENT CO.	P.B. PG D.B. PG 473
SCALE 1" = 100' DATE APR. 5, 1976	BUYER TOLLIVER
DATE -	DOTEN
	3.583 ACRES TION 30, TOWNSHIP 14, RANGE 16 FALL GORE TOWNSHIP
	190
3.583 ACRE	
S 73°27' SO"W	RUN RD, (C.R
1 I-ST.FR. HOUSE	Ω
2 FR.GARAGE	ING TO
(3) GRAVEL & BT. DEIVE	BEAR # 93
(4) FRAME SHED	Ø 2
We hereby certify that the foregoing plat was prep	 NORTHLAND SURVEYING COMPANY

We hereby certify that the foregoing plat was prepared from an actual survey of the premises and correctly shows the location of the building or buildings including any drives. This plat is prepared for mortgage loan and title purposes only and is not to be construed as having been prepared for the owner or for the use of the owner for any purpose.

Subject to all rights-of-way easements and restrictions if any of previous record (249-76)

ORDER NO. COL. 10405

359-76

NORTHLAND SURVEYING COMPANY

6797 North High Street - Suite 320 Columbus, Onio 43085

Registered Surveyor No.

431F (K)

VISTA SURVEYING SERVICES, INC. 20525 Buena Vista Road

Rockbridge, Ohio 43149

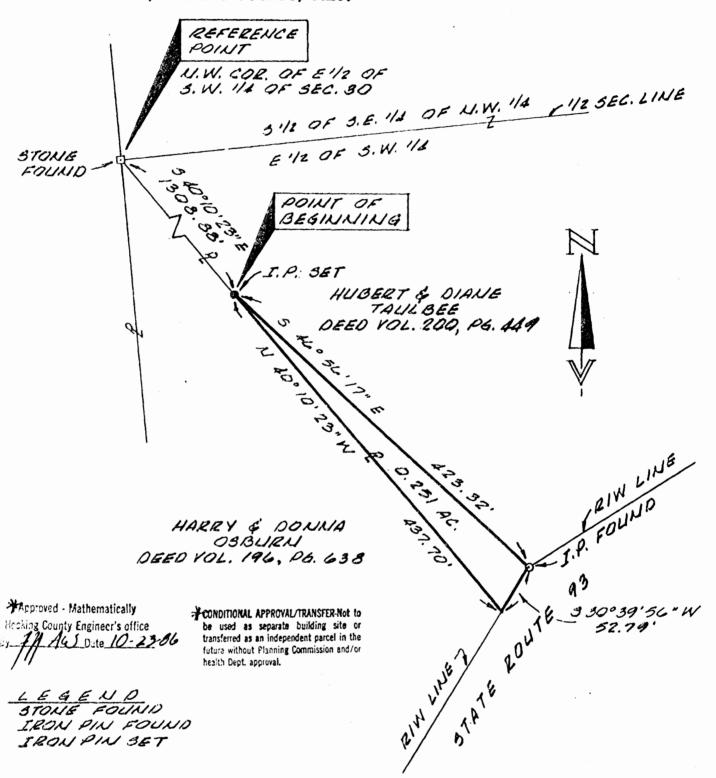
Falls Gore 30

Southeastern Ohio (614) 969-4101

Central Ohio (614) 442-0202

PLAT OF SURVEY

SITUATED IN THE STATE OF OHIO, COUNTY OF HOCKING, TOWNSHIP OF FALLS GORE, AND BEING A PART OF A 65.654 ACRE PARCEL OF LAND AS CONVEYED TO HUBERT AND DIANE TAULBEE IN DEED VOLUME , PAGE AND LOCATED IN THE EAST HALF OF THE SOUTHWEST QUARTER OF SECTION 30, TOWNSHIP 14, RANGE 16, CONGRESS LANDS, ALL RECORDS OF THE RECORDER'S OFFICE, HOCKING COUNTY, OHIO.



The bearing system for this plat is based on the right of way plans for State Route 93, the description for which is recorded in Deed Volume 161, Page 262.

All Iron Pins (I.P.) set are 3/4 inch iron pipe, with plastic identification caps.

> 50 100 200 SCALE: 1"= 100'

I hereby certify that this plat was prepared from an actual field survey of the premises or 1900 and from existing public recin Oct. of 1986 and from existing public rec-1 E Olfmits of the parcel to be conveyed.

JERRY This certification was made by me on this day of Oct. 1986. 1574 day of Oct., 1986. CASSELL S-6378

THE Y LANGUE

Jerry L. Cassell, Reg. Surveyor No. 6378

3137

LEGAL DESCRIPTION

Situated in the State of Ohio, County of Hocking, Township of Falls Gore, and being a part of a 65.654 acre parcel of land located in the east half of the southwest quarter of Section 30, Township 14, Range 16, Congress Lands, as conveyed to Hubert and Diane Taulbee (hereinafter refered to as "Grantor") in Deed Volume 200, Page 449, all records of the Recorder's Office, Hocking County, Ohio and being more particularly described as follows:

Commencing for reference at a stone found at the at the northwest corner of the east half of the southwest quarter of Section 30, said stone being on the easterly property line of a 70.799 acre parcel of land as conveyed to Donald E. and Suzanne J. Lynd in Deed Volume 139, Page 206, the northern most property corner of a 16.021 acre parcel of land as conveyed to Harry and Donna Osburn in Deed Volume 196, Page 638 and a corner of the Grantor;

Thence S 40° 10' 23" E along the common property line of the Grantor's parcel and the aforementioned Osburn parcel a distance of 1308.88 feet to an iron pin set, said iron pin being the true <u>POINT OF BEGINNING</u> for the parcel herein described;

Thence S 46° 56' 17" E through the Grantor's lands a distance of 423.32 feet to an iron pin found, said iron pin being a point of deflection in the Grantor's southerly property line and on the northerly right of way line of State Route 93 as conveyed to the State of Ohio in Deed Volume 161, Page 262;

Thence S 30° 39' 56" W along the northerly right of way line of State Route 93 and the Grantor's southerly property line a distance of 52.79 feet to a point, said point being the Grantor's southwesterly property corner and the southeasterly property corner of the afforementioned Osburn parcel;

Thence N 40° 10' 23" W along the common property line of the Grantor's parcel and the aforementioned Osburn parcel a distance of 437.70 feet to the point of beginning, containing 0.251 acres, more or less, and subject to all legal easements and rights of way of record.

The bearing system for this description is based on the right of way plans for State Route 93, the descripton for which is recorded in Deed Volume 161, Page 262.

All iron pins set are 3/4 inch diameter iron pipe with plastic identification caps unless stated otherwise.

This description was prepared on Oct. 15, 1986 by Jerry L. Cassell, Registered Surveyor No. 6378 for Vista Surveying Services, Inc. and is based on an actual field survey of the premises and existing public records.

Approved - Nothernsticetly
Hocking County Engineer's office
By ## Aw Dita 10 - 23-86

CONDITIONAL APPROVAL/TRANSFER Not to be used as separate building site or transferred as an independent parcel in the future without Planning Commission and/or health Dept. approval.

BETALC A PART OF THE NW/A OF THE NW/A OF SEC. 30, FALLS GORE TWP., T- IAN, R-16W, HOCCOXIG CO., OHTO MUSTER CETED DEADERS ARE BASED ON THE RAST LOSS OF THE NIW/A OF THE UNIX OF SKE. 30, TALLS GORE THA. AS RUMBUS DUE MOREN & SUTTH. SERW CO HOCKSIG CO. MOCKENIC CO. M. EM. ASSOC. VOL. 193, 86. 80 20.4208 ACRES REFERENCES: 1 24°20'35"W (ST. OF VOL. 193, COUNTY TAX PLATS Sc. 190) SURVEYS OF RECURD 186.17 1830 PLAT RECORDS DEEDS (AS NOTED) 2(23°22'33"W7 183.14° JL 26°09'20"W-M. EM. ASSOC. < 1, L32° 28' 29" W 109.93 (SCALE 1" = 200") VOL. 193, 96.190 116.08 0 = 1/2" 2004 PEN(5) W/ID CAP M. EM. ASSOC. 1 = stone mountent (50.) VOL. 193 Sc. 190 * * * > = EXISTING FEXE 2135°40'00'W 235.67 1238°12 09"W 20274 SE COD. OF THE NWA 419.78 OF THE NW'S OF SEC X(44°)5'04"W 12(89° A5' A5' W 30, FALLS GORE TUP. 75.99 入(89°S9'32"E Approved Mathematically Hocking County Engineer's office D. ES. LYND By Man Date 5-25-97 VOL. 139, 86,206 PLAT PREPARED FROM SUBJEY MASE MARCH 11, 1993, BY: CHES RELETIESED SURVEYED MO. GOURS REVISED: 5-29-93

DESCRIPTION OF SURVEY FOR M, & M, ASSOCIATES

Being a part of a tract of land last transferred in Vol. 193, Pg. 190, Hocking Co. Deed Records, situated in the NW% of the NW% of Sec. 30, Falls Gore Twp., T-14N, R-16W, Hocking Co., Ohio, and being more particularly described as follows:

Beginning, for reference, at a point on the south line of the NW4 of the NW4, said point being referenced by a stone monument found on the SE corner of said quarter-quarter section which bears N 89° 59' 32" E a distance of 1023.08 ft.;

Thence North a distance of 60.00 ft. to an iron pin set, said pin being the principal place of beginning for the tract herein described.

Thence, with a new line, N $89^{\circ}45^{\circ}$ 45" W, passing an iron pin set at 419.78 ft., going a total distance of 460.37 ft. to a point in the center of Co. Rd. No. 76;

Thence with the center of said Co. Rd. No. 76 the following seven (7) courses:

- 1) N 44° 15' 04" W a distance of 75.99 ft, to a point;
- 2) N 38° 12' 09" W a distance of 89.28 ft. to a point;
- 3) N 35° 40' 00" W a distance of 235.67 ft. to a point;
- 4) N 32° 28' 29" W a distance of 116.08 ft. to a point;
- 5) N 26° 09' 20" W a distance of 109.93 ft. to a point;
- 6) N 23° 22° 33° W a distance of 183.14 ft. to a point;
- 7) N 24° 20' 35" W a distance of 186.17 ft, to a point;

Thence, leaving Co. Rd. No. 76, N 54° 14 59" E, passing an iron pin set at 19.98 ft., going a total distance of 715.00 ft. to a point on the north line of Sec. 30;

Thence, with said north line, S 89° 43' 32" E a distance of 337.62 ft. to an iron pin set;

Thence S 2° 10' 54" E a distance of 1269.33 ft. to the principal place of beginning, containing 20.4208 acres more or less, and being subject to the right-of-way of Co. Rd. No. 76 and all valid easements.

Cited bearings are based on the east line of the NW $\frac{1}{4}$ of the NW $\frac{1}{4}$ of Sec. 30 as running due North & South.

All iron pins described as being set are $1/2^{\prime\prime}$ X $30^{\prime\prime}$ with an attached plastic identification cap.

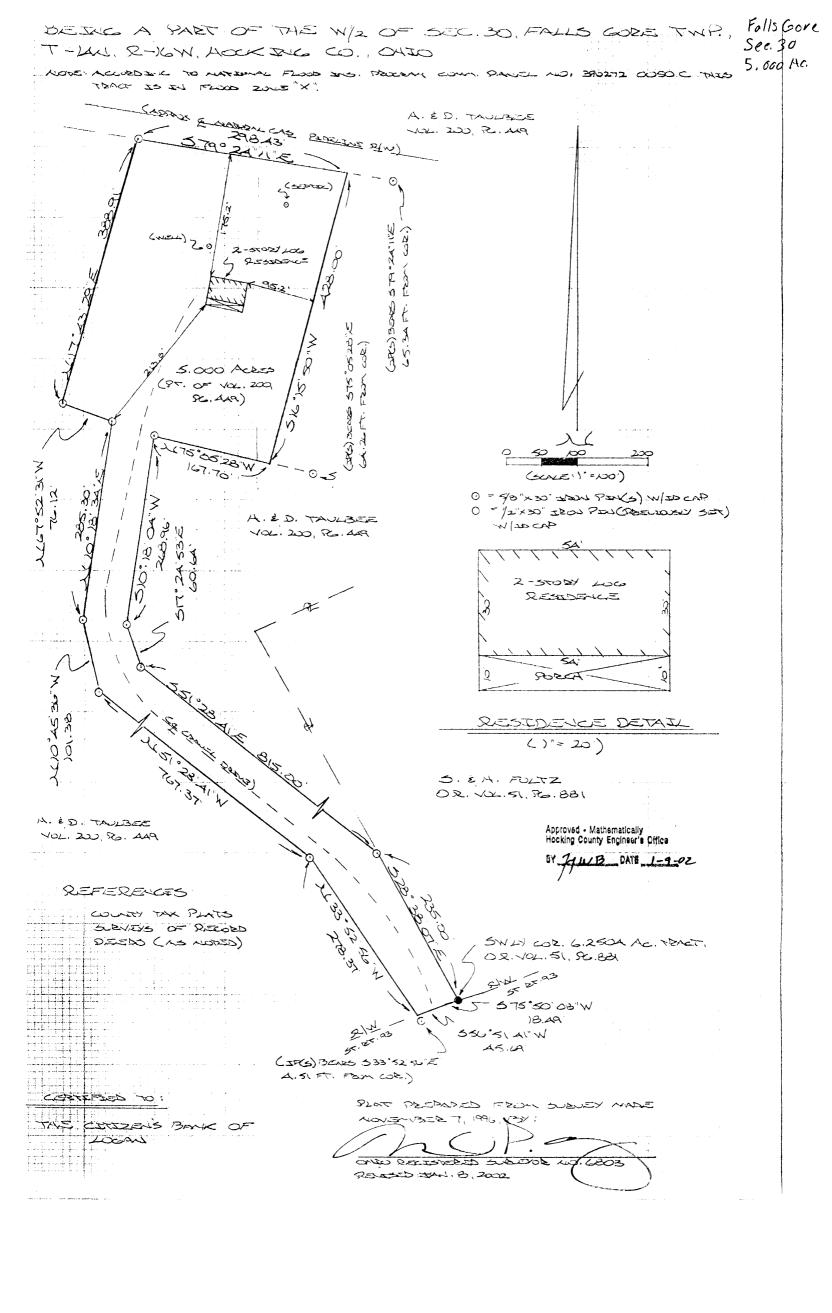
The above description is the result of an actual survey made by Michael P. Berry, Ohio Registered Surveyor No. 6803, on March 11, 1993.

Approved · Mathematically
Hocking County Engineer's office
By Au Date 5-25-93

Pericul: 6-3-93

Michael P. Berry

#6803



DESCRIPTION OF 5.000 AC. TRACT

Being a part of a tract of land last transferred in Vol. 200, Pg. 449, Hocking Co. Deed Records, situated in the west half of Sec. 30, Falls Gore Twp., T-14N, R-16W, Hocking Co., Ohio, and being more particularly described as follows:

Beginning at an iron pin previously set on the southwesterly corner of the 6.2504 Ac. tract described in O.R. Vol. 51, Pg. 881;

Thence with the northerly right-of-way line of St. Rt. 93 the following two (2) courses:

- 1) S 75 degrees 50' 08" W a distance of 18.49 ft. to a point;
- 2) S 56 degrees 51' 41" W a distance of 45.69 ft. to a point, said point being referenced by an iron pin set which bears S 33 degrees 52' 56" E a distance of 4.51 ft.;

Thence, leaving said right-of-way and with a series of new lines the following twelve (12) courses:

- 1) N 33 degrees 52' 56" W a distance of 278.37 ft. to an iron pin set;
- 2) N 51 degrees 28' 41" W a distance of 767.37 ft. to an iron pin set,
- 3) N 10 degrees 45' 36" W a distance of 101.38 ft. to an iron pin set;
- 4) N 10 degrees 18' 34" E a distance of 285.30 ft. to an iron pin set;
- 5) N 67 degrees 52' 31" W a distance of 76.12 ft. to an iron pin set;
- 6) N 17 degrees 43' 29" E a distance of 388.91 ft. to an iron pin set;
- 7) S 79 degrees 24' 11" E a distance of 298.43 ft. to a point from which an iron pin set bears S 79 degrees 24' 11" E a distance of 65.34 ft.;
- 8) S 16 degrees 15' 50" W a distance of 428.00 ft. to a point from which an iron pin set bears S 75 degrees 05' 28" E a distance of 64.26ft.;
 - 9) N 75 degrees 05' 28" W a distance of 167.70 ft. to an iron pin set,
 - 10) S 10 degrees 18' 04" W a distance of 268.96 ft. to an iron pin set,
 - 11) S 17 degrees 24' 53" E a distance of 60.64 ft. to an iron pin set,
- 12) S 51 degrees 28' 41" E a distance of 815.00 ft. to an iron pin set on the westerly line of 6.2504 Ac. tract described in O.R. Vol. 51, Pg. 881;

Thence, with said westerly line, S 28 degrees 38' 07" E a distance of 235.00 ft. to the place of beginning, containing 5.000 acres, more or less, and being subject to all valid easements.

Cited bearings are based on the bearing system of the 6.2504 Ac. tract described in O.R. Vol. 51, Pg. 881.

All iron pins described as being set are 5/8" X 30" with an attached plastic identification cap.

All iron pins described as being previously set are 1/2" X 30" with an attached plastic identification cap.

The above description is the result of an actual survey made by Michael P. Berry, Ohio Registered Surveyor No. 6803, on November 7, 1996.

Approved - Mathematically Hocking County Engineer's Office

BY 21 WE DATE 1-9-02

Michael P. Berry

#6803

FALLS-GORE 30 SEING A PART OF THE E/2 OF THE SW/A FALLS GODE TUP. T-IAN R-16W, HOCKING CO., OHEO cover comics menerous has nowed by the previous system of the US. USA Me. TONAT ELECTRICATES THE YOUR 200, SC. 449. H. ED. TAULBEE VOL. 200. FC. 449 6.2504 ACRES (ST. OF YOL. 200) SEALE) "-100" 56. 419) = /2" x 2000 Pm (5) W 25 CND skow Paul (=D.) REFERENCES COLUTY TAX TENIO CONTRACTOR OF THE ARE DITENS (No survey) LED MUSICE VOL. 200 PG. 149 517°03 01 E 65.76 JL28 38 07 W " 2/4 597.09 SE COR. 65,654 Ac. TONE VOL. 200, 56, 449 Approved - Mathematicals Hocking County Engineer's the Hocking County Engineer's 19-12-47 Kinding City Planning Comm. Approval 5 Ja. 10 10 122) 5x. 9x. 03 HITY OF LOGAN FLANNING COMMESSION APPROVAL DATE 9/21/93 APPROVAL DATE 575'50'08'W SLAT STREET, FOUR DELEY MADE S5. TO MICHALL P BELLET 3-600 SEPTEMBER 1, 1993, BY: Secretary. AO DRELITEDED ENVEROE (W. CANS

DESCRIPTION OF SURVEY FOR MR. & MRS. HUBERT TAULBEE

Being a part of a tract of land last transferred in Vol. 200, Pg. 449, Hocking Co. Deed Records, situated in the E½ of the SW½ of Sec. 30, Falls Gore Twp., T-14N, R-16W, Hocking Co., Ohio, and being more particularly described as follows:

Beginning at an iron pin found on the SE corner of the 65.654 acre tract described in Vol. 200, Pg. 449;

Thence with the northerly right-of-way line of St. Rt. 93 the following two (2) courses:

- 1) S 59° 09° 31° W a distance of 304.04 ft. to an iron pin found;
- 2) S 75° 50 08" W a distance of 33.70 ft. to an iron pin set;

Thence, with a new line, N 28° 38° 07° W a distance of 597.09 ft. to an iron pin set;

Thence N 60° 12' 14" E a distance of 580.18 ft, to an iron pin set on the west line of a 20.15 acre tract described in Vol. 196, Pg. 638;

Thence with said west line the following two (2) courses:

- 1) S 5° 34' 18" E a distance of 588.16 ft. to an iron pin found;
- 2) S 17° 03° 04" E a distance of 65.76 ft. to the place of beginning, containing 6.2504 acres, more or less, and being subject to all valid easements.

Cited bearings are based on the bearing system of the 65.654 acre tract described in Vol. 200, Pg. 449.

All iron pins described as being set are 1/2" X 30" with an attached plastic identification cap.

The above description is the result of an actual survey made by Michael P. Berry, Ohio Registered Surveyor No. 6803, on September 11, 1993.

Approved - Mathematically
Hocking County Engineer's office

ling City Planning Comm

Michael P Berry

#680

DEICO A PART OF FRAC. LOT NO. B AND W FALLS GORE SEC. 30, FALLS GOBE TUP., T-LAN, R-16W, HOCKEY CO., DAGO MONE CHIES BEARINGS ARE BASID ON THE BEARING SKING OF THE LOT ALL TONCE D=+086365 EN VOL. 216, PS. 900. V. CROY855, 0.2.18, 82, 619 17,9612 AC 815.03 2500 E DLW COR. FRA. 207 110.8 OF 5,50. 30, T-LW, R-16W 08.704.166, PB. 583 17.9612 ACES (87. OF VOL. 221, PE.77, E VOL. 222. SE.577) 33 1251. C.58, 28, 12, M 163.73 1659° 21' 10"W 73.79 (62°23'10"W 5 X 58°00'57'W 101.32 58.19 150°37'6"W 60.30 LCA5° 32 35 W LL46°55 54 W G. LYNICH VUX. 222,86,577 JL58° 12'28'W-59.17 50 0 263°28'38'W-(SCALE 1"=/W) TB.50' AN AT W (S)MP PENCE "CEX" BY = 0 X156° AZ' 54' WA REFICE CES. 99.47 COLUMN TAX PLATS العلاية و و والعلاية PLAT PLEASED FOR ELEV 1880 PLAT DECORDS inco , cook , T event sham DEATH (AS AUNED) ONE RECEITAGE SUS S-8803 approved - Mathematically Hocking County Engineer's Office Y KIFN DATE 6-1600

DESCRIPTION OF SURVEY FOR MR. & MRS. GEORGE LYNCH

Being a part of tracts of land described in Vol. 222, Pg. 577, and Vol. 221, Pg. 77, Hocking Co. Deed Records, situated in Fractional Lots No 8 and No. 9 of Sec. 30, Falls Gore Twp., T-14N, R-16W, Hocking Co., Ohio, and being more particularly described as follows:

Beginning at an iron pin set on the NW corner of said Frac. Lot No. 8;

Thence, with the north line of said Frac. Lot, N 88 degrees 56' 00" E a distance of 815.03 ft. to an iron pin set;

Thence, with a new line, S 3 degrees 53' 22" W, passing an iron pin set at 1251.33 ft., going a total distance of 1271.33 ft. to a point in the center of Twp. Rd. No. 74;

Thence with the center of said Twp. road the following ten (10) courses:

- 1) N 56 degrees 42' 54" W a distance of 99.47 ft. to a point;
- 2) N 63 degrees 48' 38" W a distance of 78.50 ft. to a point;
- 3) N 58 degrees 12' 28" W a distance of 59.17 ft. to a point;
- 4) N 46 degrees 55' 54" W a distance of 59.72 ft. to a point;
- 5) N 45 degrees 32' 35" W a distance of 84.77 ft. to a point;
- 6) N 51 degrees 37' 16" W a distance of 60.30 ft. to a point; 7) N 58 degrees 08' 57" W a distance of 58.19 ft. to a point;
- 8) N 62 degrees 23' 10" W a distance of 101.38 ft. to a point;
- 9) N 59 degrees 21' 10" W a distance of 73.79 ft. to a point;
- 10) N 58 degrees 28' 12" W a distance of 163.73 ft. to a point on the west line of Frac. Lot No. 8;

Thence, with said west line, N 2 degrees 14' 23" W, passing an iron pin set at 14.29 ft., going a total distance of 794.90 ft. to the place of beginning, containing 17.9612 acres, more or less, and being subject to the right-of-way of Twp. Rd. No. 74 and all valid easements.

Cited bearings are based on the bearing system of the 1.99 Ac. tract described in Vol. 216, Pg. 900.

All iron pins described as being set are 5/8" X 30" with an attached plastic identification cap.

The above description is the result of an actual survey made by Michael P. Berry, Ohio Registered Surveyor No. 6803, on June 7, 2000.

aproved - Mathematically Hocking County Engineer's Office

Y/LFX DATE 6-16-00

Donated, June 1982, by ALBERT W. SEABRIGHT, P.E., P.S. Hocking County Engineer's office - Approved - Mathematically COUNTY ENGINEER 1949 - 1964 N84.44W/ 1169.40 Parcel #2 7.540 ac. S 84"- 44 E 1169.98" Redd. DIR VA7: 47W 112.66 N83-21W N60. 52 1.P. to 1.P. 1221.66 86 69' Parcel #1 20.86906. . 504°.28'E 1173.54 Post

PARCEL Z WEBB 584"-44'E 1/69.98 Pt Lot 11'W 512.20' 161°-56W 182.96 I'W 200.15 WEBB. 51076. SKETCH PLAT. OR DEED OF CORRECTION

Kitchen to Redd Middle Part of Lot 1 Sec 30 Fails Gors Tap. NOT TO SCALE

F.G 30

Division Emmett Kitchen 48 Ac. Tract Part SE Sec. 30 Falls-Gore Twp. Hocking Co. Ohio

Parcel 1 - Being a part of the SE 30. T 14, R 16 (Falls-Gore Twp.), Hooking County, Chio, and beginning for the same at a stone in the Township road and being the southeast corner of said Section 30: thence North on the east line of said Section 30, the magnetic bearing of which is N 50 - 18'E (declination 1 - 48'W) to an iron pin in the said township road; thence with the center of said township road the following bearings and distances: N 23°- 57'W 86.69 ft; N 60°-54'W 360.65 ft; N 83° - 21'W 200.15'; N 61° - 56'W 182.96 ft; N 47° - 47'W 112.66 ft; N 35° - 17°W 512.20 ft to an iron pin on the property line; thence 8 5°- 25°W 1221.66 ft; to a corner post, and south line of said Section 30; thence with the said south line of Section 30, S 84°- 28'E 1173.54 ft. to the place of beginning, containing 20.869 acres, (all bearings are magnetic).

Parcel 2 - Beginning at an iron pin on the east line of said Section 30 which said iron pin is 1542.2 ft. distant from the southeast corner of said section 30; thence North with the east line of said Section 30, the magnetic bearing of which is N 5°- 18'E, 281.0 ft. to the land of. C. G. Webb; thence with the said land of C. G. Webb N 84°-44'W 1169.40 ft. to a corner; thence S 5°-25'W 281.0 ft. to an iron pin; thence S 84°-44'E 1169.98 ft. to the place of beginning, containing 7.540 acres, (all bearings are magnetic).

Donated, June 1982, by ALBERT W. SEABRIGHT, P.E., P.S. COUNTY ENGINEER 1949 - 1964

• 0000 •

• .

 $\phi \bullet \phi \phi \phi \phi$

4 m 00

(1)

9

00-

- N --

00000 · 0000

0 W W W 4 W 6 - O 01 •

C.0000

0000 •

Approved - Mathematically - 784 **Hocking County Engineer's office** _Date_

00001-7 C - O O - O O - O C NHO

Emmitt Retains Ret Rell Vol 72 g 316

Buy apart of Let I in the East hay of Section 30 Fells fore

Townsto, TI + N, RIW, Hooking County and State of also,

and Juttle described as beginning on the least line of said

Section 30 at an uning in in the township road North

5°-18' East Checkman 1°-48' West) 475 Jet from said

South East corner, as said corner is cited in Father 116.

The original unwigner, Petitlen to Retain Vol 72 g 316, there

and the cuter line of said township to all "North 23° 57' West

and the cuter line of said township to all "North 23° 57' West

North 31' North 60' - 5 at West; 260.65 Jh North 83°-21' West 200.15 Jh;

North 31' North 512.20 Jt to an uning on the graph line, there

North 31' 15 Jt to critical inversion; there South 84°-44' East

North 31' 15 Jt to critical inversion; there South 5°-18' West 1047.2 Jt to

116998 Jtts an im give them South 5°-18' West 1047.2 Jt to

The place of least corner on the place of the place o

Donated, June 1982, by ALBERT W. SEABRIGHT, P.E., P.S. COUNTY ENGINEER 1949 - 1964

5001.008 5006.316 1.0000 0.

FAIIS GOKE 30 . 878544.

Seymour-Shaw & Associates, Inc.

	Cons	ulting Engineers & Surveyors	
WILLIAM III, SHAW, P.E. GEORGE P. SEYMOURI P	, s	PHONE 614 - 385-4349	615 WALHONDING AVE. LOGAN, OHIO 43138
D. L.Y Vol. 1886	1. PG. 206	Sept.	Approved - Mathematically Hocking County Engineer's Office 6x <u>Ber Pur</u> Data 6-3-80
	ATASA	Ac. TOLLIVE YOL. 157 PG. 2	
	400. 100. 100. 100.		NE COR. OF TRACT RECORDED IN YOL. 128 PG. 592
		SUBDIVIS	ION REGULATIONS WAIVED *
• = 8: Mair(E) • • ison sen(E) • = Ison sen(E) • echen,=100, • V(والله المرا	DATEG-7-80 DATEG-7-80 DATEG-7-80 Some used as a separate Gife on transformed as an dant pascel in the future.
	FALLS GORE OHIO	TOF THE WEST HALF O	CXING CO.
	supervision of the pre	that an actual survey was made under mises shown hereon on the 30 TH of the plat is a capremises as determined by said sinere are no encroachments either way is shown hereon.	lay of orrect urvey.

Seymour-Shaw & Associates, Inc.

Consul	tina	Engineers	ε	Surveyors
Contour	,,	1.211341110010	_	Carocyord

WILLIAM R. SHAW, P.E. GEORGE F. SEYMOUR, P.S. PHONE 614 - 385-4349 615 WALHONDING AVE. LOGAN, OHIO 43138

Description of Survey for John Tolliver

Being a part of the west half of the northwest quarter of Section 30, T14N, R16W, Falls Gore Township, Hocking County, State of Ohio, and more particularly described as follows:

Beginning, for reference, at the northeast corner of a 5.0 acre tract as recorded in Deed Book 128 at page 592, Hocking

County Recorder's Office;

Thence with the north line of said 5.0 acre tract, South 73° 27' 50" West a distance of 596.63 feet to the southwest corner of a 3.583acre tract as recorded in Deed Book 157 at page 318;

Thence with the west line of said 3.583 acre tract, North 17° 46' West a distance of 182.00 feet to an iron pin found on the northeast corner of said 3.583 acre tract said iron pin being the principal place of beginning of the tract herein described;

Thence North 35° 39' 47" West a distance of 120.00 feet to a 5/8" iron pin;

Thence North 59° 29' 55" East a distance of 352.07 feet to

an iron pin found on a corner of the 3.583 acre tract;

Thence with the line of said 3.583 acre tract, South 35° 11' 51" East a distance of 98.49 feet to a P.K. nail found in the tree corner to the 3.593 acre tract;

Thence continuing with the line of the 3.583 acre tract, South 56° West a distance of 349.99 feet, (363.00 feet Deed), to the principal place of beginning, containing .8785 acre, more or less.

The above described tract was surveyed by George F. Seymour, Ohio Registered Surveyor No. 6044, May 30, 1980.

Approved - Mathematically

Hocking County Engineer's Office

By Alupu Date 6-3-80

SUBDIVISION REGULATIONS WAIVED *

BY DATE 6-3-80

* Not to Be used as a separate building site on tempsferard as an independent pancel in the future.

Fallsbor30 92745Az.

Seymour-Shaw & Associates, Inc.

WILLIAM R. SHAW, P.E. P.S. GEORGE F. SEYMOUR, P.S. 614 - 385-4349 LOGAN, OHIO 43138 BEING A PART OF THE E//2 OF THE SW/4 OF SEC. 30 FALLS GORE TWR, T-MN, R-NW HOCKING CO., OHIO NOTE: BEARINGS DELINED FROM SPEVIOUS SURVEY AND ARE FOR DETERMINATION OF ANGLES CNLY. REFFRENCES: COUNTY TAX PLATS BEO PRAT RECEAS PREVIOUS SUBJECTS DECO PRATECULAS VOLUS FRAD ON TONEFELIKE. CAS NOTED ON GLAT) NOTONEFELIKE. ON TONEFELIKE. ON TONEFEL	OF THE HE SEYA LIWYA OF
BEING A PART OF THE E1/2 OF THE SW/A OF SEC. 30 FALLS GORE TWP, T-MN, R-NLW HOCKING CO., OHIO NOTE: BERZINGS DELIVED FROM FREVIOUS SURVEY AND ARE FOR DETERMINATION OF ANGLES CNLY. REFERENCES: COUNTY TAX PLATS 1880 FALT RECEDS PREVIOUS SURVEYS DEED RECEDS CAS NOTED ON CLAT) N. TEMPSTELAKE. VOL. 113 FR. 40 214 215 N. TEMPSTELAKE. VOL. 113 FR. 40 215 N. TEMPSTELAKE. VOL. 11	ie seja in a of
BEING A PART OF THE E/2 OF THE SW/A OF SEC. 30 FALLS GORE TWR, T-MN, R-MW HOCKING CO., OHIO NOTE: BEARINGS DELINED FROM SEEVIOUS SURVEY AND ARE FOR DETERMINATION OF ANGLES CNWY. REFERENCES: COUNTY TAX PLATS 1880 PLAT RECEASE PREVIOUS SURVEYS DEED RECEASE CAS NOTED ON GLAT) N. TSHREPRLAKE VOLUS FOLIO N.	IN/A OF
HOCKING CO., OHIO NOTE: BEARINGS DERIVED FROM FREVIOUS SURVEY AND ARE FOR DETERMINATION OF ANGLES CALY. REFERENCES: COUNTY TAX PLATS 1880 PRAT RECEAS 92 ENJOYS SURVEYS DERO RECEAS (AS NOTED ON QUAT) NOTE ON QUAT 15 TO THE TOTAL PLATS NOTE ON QUAT 15 TO THE TOTAL STREET OF THE TOTAL	-)47L, R-)6W
NOTE: BEARINGS DELIVED FROM PREVIOUS SURVEY AND ARE FOR DETERMINATION OF ANGLES CALY. REFERENCES: COUNTY TAN PLATS 1880 FRAT RECORDS PREVIOUS SURVEYS DEED RECORDS VOL 93 FRA 40 CAS NOTED ON GLAT) NOTE STATES 201 180 201 201	
SURVEY AND ARE FOR DETERMINATION OF ANGLES CALLY. REFERENCES: COUNTY TAX PLATS 1880 PRAT RECEAS 9RENJEORS SURJEVS DEED RECORDS (AS NOTED ON GLAT) N. TEMBFELIXE. VOL. 93 FG. 40 214 214 215 215 215 215 215 215	
REFERENCES: COUNTY TAX PLATS)880 FEAT RECEASS PRENIDOS SURVEYS DEED RECORDS (AS NOTED ON GLAT) VOL 93 FEAD VOL 93 FEAD PARTIES P	
COUNTY TAX PLATS 1880 FRAT RECEENS PREVIOUS SURVEYS DEED RECORDS (AS NOTED ON PLAT) VOL 95 FR 40 PLATITION OF WAY STAND TO BE PLATITION OF THE PLATE PLATITION OF THE PLA	
1880 FRAT RECORDS PREVIOUS SURVEYS DEED RECORDS VOL 93 FRA 40 PLANTIZE N STANTIZE N PLANTIZE N	
VOL. 93 FE 40 VOL. 94 FE 40 VOL. 9	
Master W Start	
Master W Start	
Master W Start	
22.00	
25.00	
25.00	
Nin 3 m	
) 922.5 40 06: 7. 802. 143. 8	
	1
(PT OF YOU 93 PG 40)	CAD
O=HIGHWAYMON.(F)	
0 - 566° 55' 44" W = RIR SPICE(F)	
E. TIMBERLINE	
VOL. 130 58. 14%.	
I hereby certify that an actual survey was made under members shown hereon on the 13 TH day of MAXIII. 19 78; and that the plat is a correction of the premises shown hereon on the 13 TH day of the premises shown hereon on the 13 TH day of the premises shown hereon on the 13 TH day of the premises shown hereon on the 13 TH day of the premises shown hereon on the 13 TH day of the premises shown hereon on the 13 TH day of the premises shown hereon on the 13 TH day of the premises shown hereon on the 13 TH day of the premises shown hereon on the 13 TH day of the premises shown hereon on the 13 TH day of the premises shown hereon on the 13 TH day of the premises shown hereon on the 13 TH day of the premises shown hereon on the 13 TH day of the premises shown hereon on the 13 TH day of the premises shown hereon on the 13 TH day of the premises shown hereon on the 13 TH day of the premises shown hereon on the 13 TH day of the premises shown hereon on the 13 TH day of the premises shown hereon on the 13 TH day of the premises shown here on the 13 TH day of the premises shown here on the 13 TH day of the premises shown here on the 13 TH day of the premises shown here on the 13 TH day of the premises shown here on the 13 TH day of the 13	of
representation of the premises as determined by said surveil; further certify that there are no encroachments either way across any boundary line except as shown hereon.	et .
17.42. Levy F. Surmair	N-ship
SUBDIVISION REGULATIONS WAIVE Approved - Mathematically PENDING HEALTH DEPT. APPROVA	
Hocking County Engineer's Office BY BY DATE 9-21-8	San J

Seymour-Shaw & Associates, Inc.

Consulting Engineers & Surveyors

WILLIAM R. SHAW, P.E. P.S. GEORGE F. SEYMOUR, P.S.

PHONE 614 - 385-4349 615 WALHONDING AVE. LOGAN, OHIO 43138

Description of Survey for Wayne Timberlake

Being a part of the tract of land as transferred to Wayne Timberlake recorded in Deed Book 93 at page 40, Hocking County Pecorder's Office said tract being situated in the east half of the southwest quarter of Section 30, T14N, R16W, Falls Gore Township, Hocking County, State of Ohio, and more particularly described as follows:

Beginning, for reference, at a stone found on the northeast corner of the south half of the southeast quarter of the northwest quarter of Section 30, \$\text{14N}\$, \$\text{R16W}\$;

Thence with the east line of said quarter section, South 5° 40° 08" East, passing through an iron pin found at 1442.91 feet, going a total distance of 1602.63 feet to a rialroad spike found in the center of State Route 93;

Thence leaving said east line and with the center of said road, South 74° 07° 23" West a distance of 164.11 feet to a point;

Thence continuing with the center of said road, South68° 02' 18". West a distance of 180.96 feet to a railroad spike found on the north-west corner of a .732 acre tract as recorded in Deed Book 143 at page 566, said spike corner being the principal place of beginning of the tract herein described;

Thence leaving the center of said road and with the west line of said .732 acre tract, South 5° 40' 08" East a distance of 192.51 feet to an iron pin found;

Thence South 66° 55' 44" West a distance of 36.62 feet to a 5/8" iron pin with a 2" aluminum identification cap set;

Thence South 62° 33' 05" West a distance of 166.36 feet to a 5/8" iron pin with a 2" aluminum identification cap set on the right of way line of State Poute 93;

Thence with said right of way line the following four courses: (1)North 25° 47° 41" West a distance of 17.42 feet to a highway monument found,

- (2)North %0 80° 15' 25" West a distance of 43.01 feet to a 5/8" iron pin with a 2" aluminum identification cap set,
- (3)North 0° 46' 40" West a distance of 82.77 feet to a 5/8" iron pin with a 2" aluminum identification cap set, and
- (4)North 39° 58' 39" East a distance of 109.66 feet to a 5/8" iron pin with a 2" aluminum identification cap set;

Thence North 25° 47' 41" West a distance of 25.00 feet to a railroad spike set in the center of State Route 93;

(continued)

Seymour-Shaw & Associates, Inc.

Consulting Engineers & Surveyors

WILLIAM R. SHAW, P.E., P.S. GEORGE F. SEYMOUR, P.S.

PHONE 614 - 385-4349 615 WALHONDING AVE. LOGAN, OHIO 43138

Description of Survey for Wayne Timberlake (continued)

Thence with the center of said road, North 65° 25' 39" East a distance of 169.14 feet to the principal place of beginning, containing .92745 acre, more or less, subject to the right of way of State Route 93 and all easements of record.

The bearings used in the above described tract were taken from a previous survey and are for the determination of angles only.

The above described tract was surveyed by George F. Seymour, Ohio Registered Surveyor No. 6044, March 13, 1978.

SUBDIVISION REGULATIONS WAIVED DATE 9-21-81 Leonge F. Seymonn PENDING HEALTH DEPT. APPROVAL

Approved - Mathematically

Hocking County Engineer's Office 108 10 Date 211

FAMGC 20 5.171 Ac. ALBERT W. SEABRIGHT, P.E. 104 NORTH STREET LOGAN, OHIO 43138 1.19 MEMA WOLFE VOI 15309 303 SELL OUT TO MENNETH BELL.
5.1770 at ±
PtLot6. Sec 30, Falls Gore Twp., TIAM, RILM., Hocking County, Onio 5" Ash NOEMS N81°-02'E 292.70' Magnetic North 1919 58°45'E 586.86' M7:27:15'E 628.20 KENNETH BELL 5.1770ac ± I.P. 575.20 BEOIH J,P. 53.00 N42 38 £ 19867 APPROVED FOR TRANSFER BY THE HOCKING COUNTY ENGINEER'S OFFICE stone

Donated, June 1982, by ALBERT W. SEABRIGHT, P.E., P.S COUNTY ENGINEER 1949 - 1964 albert W. Scalus Att 360-31

ALBERT W. SEABRIGHT, P.E. 104 HORTH STREET LOGAR, ONIO 43138 FALLS GORE

REMA WOLFE SELL-OUT TO KENNETH BELL From Vol. 153, Page 303 - 5.1770 Acres Part Lot 6, Sec. 30, Falls Gore, T14N, R16W Hocking County, Ohio

Being a part of Lot 6, East Quarter Section 30, Falls Gore Township, T14N, R16W, Hocking County and State of Ohio, and further described as commencing at the stone marking the southwest corner of said Lot 6; thence on the west line of said Lot 6, North 4 degrees - 38 minutes East 178.67 fee to the center line of State Highway 93 North, the place of beginning for the tract of land herein conveyed; thence continuing on said west line of Lot 6, as marked by a fence North 7 degrees - 27 minutes - 15 seconds East 628.20 feet to an iron pin, a 5-inch Ash bears North 7 degrees - 00 minutes East 17.5 feet, and passing an iron pin at 53.00 feet; thence leaving said Lot line North 81 degrees - 02 minutes East 292.70 feet to an iron pin; thence South 8 degrees - 45 minutes East 586.86 feet to the said center line of the Highway, and passing an iron pin at 540.61 feet; thence on said center line of the Highway, South 79 degrees - 06 minutes - 30 seconds West 468.33 feet to the place of beginning, containing 5.1770 acres, more or less, but subject to the rights of said Highway, and oil and gas leases and rights.

The description was prepared by Albert W. Seabright, Surveyor No. 753, June 15-August 2, 1977.

APPROVED FOR TRANSFER BY THE HOCKING COUNTY ENGINEER'S OFFICE

Donated, June 1982, by ALBERT W. SEABRIGHT, P.E., P.S. COUNTY ENGINEER 1949 - 1964

DATE 9-8-27

Ohio Registered Surveyor #4968

Dated: - OCT 25 1974

A = N 44°24' 40" W 131.48'

B = N 38°58'30' W 186.33'

C= N34°/2'00° W 104.31'

D= N37°12'20'W 57.27'

E=N 46°52 14" E 90.09'

F= S 34° 12' 00" E 263.76'

G = S 42 04 13" E 723.53'

H = N 46 45' 00 E 41.05'

I = 5 41°01' 13' E .93.13'

J= S 46°45'00'W 117.19'

1.000 ACRE

APPROVED HOCKING COUNTY ENGINEER'S OFFICE

· IRON PIN O SPIKE DE STAKE

SE CORNER OF THE SWY4 OF THE SWY4 OF SEC. 30

SE COR FRACTIONAL VOT NO. 8

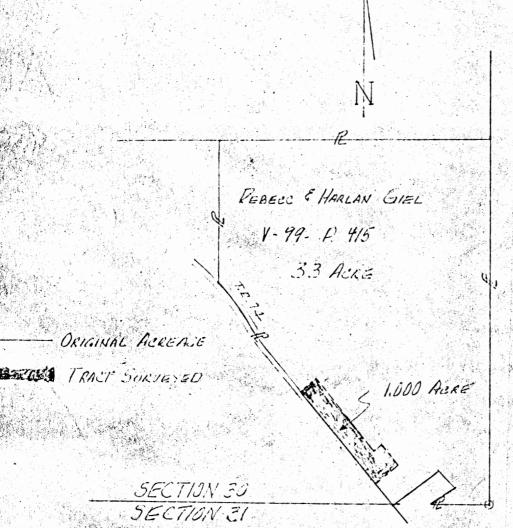
FALLS GORE TWP. HOCKING COUNTY

SCALE 1 = 100.

John W. Hagan, P.E. Ohio Registered Surveyor #4968

Dated: OCT, 25, 1974

2 OF 2



SE CER. SW4 OF SW4. SEC. 30 AND SE COR. FREGULAL LOT No. 8.

PALLS CICKE TWR HOCKWG Co.

SCALE 1"= 400"

F.6 # 30

DEED DESCRIPTION

Being a part of a 33 acre tract in the west half of the southwest quarter of Section 30, Township 14, Range 16, Falls Gore Township, Hocking County, Ohio (also a part of Fractional Lot No. 8 in Section 30) and more particularly described as follows:

Beginning, for reference, at the southeast corner of the southwest quarter of the southwest quarter of Section 30 (Also the southeast corner of Fractional Lot No. 8 in Section 30); thence N 89° 52' 10" W 362.016 feet, in the south line of the northwest quarter of Section 30 (Also the south line of Fractional lot no. 8), to a point in the center-line, of Township Road 74; thence N 43° 23' 30" W 131.95 feet, in the center-line to Township Road 74, to a spike and the principal place of beginning of the tract herein to be conveyed; thence N 44° 24' 40" W 131.48 feet, in the center-line of Township Road 74, to a spike; thence N 38° 58' 30" W 186.33 feet, in the center-line of Township Road 74, to a spike; thence N 34° 12' 00" W 104.31 feet, in the center-line of Township Road 74, to a spike; thence N 37° 12' 20" W 57.27 feet, in the center-line of Township Road 74, to a spike; thence N 46° 52' 14" E 90.09 feet to an iron pin, passing a reference iron pin at 25 feet; thence S 34° 12' 00" E 263.76 feet to an iron pin; thence S 42° 04' 13" E 123.53 feet to an iron pin; thence N 46° 45' 00" E 41.05 feet to an iron pin; thence S 41° 01' 13" E 93.13 feet to an iron pin; thence S 46° 45' 00" W 117.19 feet to the principal place of beginning, passing a reference iron pin at 89.48 The tract as surveyed contains 1.000 acre, more or less, subject to all legal highways and easements of record.

All bearings noted in this description are based on the south line of the northwest quarter of Section 30 and the south line of Fractional Lot No. 8 as being N 89° 52' 10" W.

DONALD GENCOhio Reconstruction W. Ohio Reconstruction Dated:

Ohio Registered Surveyor #4968

Dated: OCT, 25,197

1.00 Ac.

 Falls Gove 30

Highway Property
IN THE COMMON PLEAS COURT OF HOCKING COUNTY, OHIO

Jackson
Of Transportation

Richard D. Jackson Director of Transportation State of Ohio 25 South Front Street Columbus, Ohio 43215

Plaintiff

Wayne Timberlake Route 4 Logan, Ohio 4**3**138

Margaret Timberlake Route 4 Logan, Ohio 43138

Logan Federal Savings and Loan Association Logan, Ohio 43138

The Farmers and Merchants Bank Logan, Ohio 43138

Quaker State Oil and Refining Company 1226 Putnam Howe Drive Belpre, Ohio

Treasurer of Hocking County, Ohio Logan, Ohio

Auditor of Hocking County, Ohio Logan, Ohio

Defendants

. 88 Ac.

Case No. 76-CIV-98

PETITION

PROCEEDING TO APPROPRIATE PROPERTY

AND TO FIX VALUE THEREOF

WILLIAM J. BROWN Attorney General

DONALD J. GUITTAR Assistant Attorney General Chief, Transportation Section 25 South Front Street Columbus, Ohio (614) 466-4656 43215

Assistant Attorney General District 10 Ohio Department of Transportation P.O. Box 658 Marietta, Ohio (614) 466-4751

R.C. 163.05, ff.

Telephone (614) 466-4751

Frank L. Scherments. 25 S. Front. Room 215 Columbus, Ohio 43209

Wayne Timberlake, et al. Hocking State Route 93 Section 16.50/17.64 Parcel 4-WD,4-WD-1,4-X,4-X-1,4-X-2 (Page i of iv)

DESCRIPTION OF EACH PARCEL OF LAND AND ESTATE, INTEREST OR RIGHT THEREIN APPROPRIATED

The following parcels, located in Town 14 North, Range 16 West, Section 30, Falls Gore Township, Hocking County, Ohio, and being more fully described as follows:

PARCEL NO. 4-WD (HIGHWAY)
ALL RIGHT, TITLE AND INTEREST IN FEE SIMPLE, EXCLUDING LIMITATION OF ACCESS,
IN THE FOLLOWING DESCRIBED PROPERTY

Commencing at a stone in the Southerly line of Section 30 at the Northwesterly corner of a 5.22 acre tract in Section 31, now or formerly owned by George W. Davis and Inez G. Davis; thence along the Southerly line of said Section 30, North 83 degrees 13 minutes 05 seconds East a distance of 356.85 feet to a point in the proposed Westerly right of way line of State Route Hocking 93 - (16.35)(17.63) at a point 80.00 feet left of Station 869 plus 68.88 and being the true place of beginning;

thence North 18 degrees 58 minutes 13 seconds East a distance of 681.41 feet to a point 100.00 feet left of Station 876 plus 50; thence North 13 degrees 15 minutes 55 seconds East a distance of 225.25 feet to a point 128,96 feet left and at tangent Station 878 plus 73,38; thence North 30 degrees 27 minutes 17 seconds East a distance of 441.07 feet to a point 125.00 feet left of Station 882 plus 75; thence North 57 degrees 14 minutes 08 seconds East a distance of 508.81 feet to a point 60.00 feet left of Station 887 plus 50; thence North 75 degrees 03 minutes 20.

seconds East a distance of 52.77 feet to a point 45.00 feet left of Station 888 plus 00; thence North 59 degrees 11 minutes 36 seconds East a distance of 304.65 feet to a point 55.00 feet left of Station 891 plus 00; thence North 86 degrees 00 mintues 24 seconds East a distance of 53.85 feet to a point 35.00 feet left of Station 891 plus 50; thence South 25 degrees 47 minutes 41 seconds East a distance of 60.00 feet to a point 25.00 feet right of Station 891 plus 50; thence South 39 degrees 58 minutes 39 seconds West a distance of 109.66 feet to a point 70.00 feet right of Station 890 plus 50; thence South 00 degrees 46 minutes 40 seconds East a distance of 82.77 feet to a point 145.00 feet right of Station 890 plus 15; thence South 80 degrees 15 minutes 25 seconds East a distance of 43.01 feet to a point 170.00 feet right of Station 890 plus 50; thence South 25 degrees 47 minutes 41 seconds East a distance of 17.42 feet to a point 187.42 feet right of Station 890 plus 50; thence South 25 degrees 47 minutes 41 seconds East a distance of 17.42 feet to a point 187.42 feet right of Station 890 plus 50; thence South 62 degrees 33 minutes 05 seconds West a distance of 94.21 feet to a point 186.77 feet right of Station 889 plus 39.42; thence South 59 degrees 06 minutes 45 seconds West a distance of 56.83 feet to a point 186.83 feet right of Station 888 plus 82.54; thence North 3 degrees 12 minutes 35 seconds West a distance of 185.02 feet to a point 22.85 feet right of Station 889 plus 68.22; thence South 50 degrees 06 minutes 25 seconds West a distance of 27.42 feet to a point 21.24 feet right of Station 889 plus 40.85; thence South 59 degrees 06 minutes 25 seconds West a distance of 28.23 feet to a point 21.29 feet right of Station 889 plus 12.62; thence South 50 degrees 12 minutes 35 seconds East a distance of 30.00 feet to a point 47.88 feet right of Station 888 plus 98.73; thence South 50 degrees 13 minutes 30 seconds West a distance of 400.00 feet to a point 47.88 feet right of Station 888 plus 98.73; thence South 50 degrees 13 minutes 30 seconds North 86 degrees 00 mintues 24 seconds East a distance of 53.85 feet to a Station 888 plus 98.73; thence South 50 degrees 13 minutes 30 seconds West a distance of 409.83 feet to a point 90.00 feet right of C. S. Station 884 plus 77.07; thence South 36 degrees 10 minutes 00 seconds West a distance of 411.00 feet to a point 105.38 feet right of Station 880 plus 32.88 on the short tangent of a spiral curve to the right; thence South 22 degrees 54 minutes 25 seconds West a distance of 205.58 feet to a point 106.21 feet right of tangent Station 878 plus 09.06; thence South 12 degrees 22 minutes 45 seconds West a distance of 292.03 feet to a point 148.24 feet right of Station 875 plus 20.07; thence South 18 degrees 34 minutes 46 seconds West a distance of 94.94 feet to a property corner, said corner being 151.67 feet right of Station 874 plus 25.19; thence North 74 degrees 13 minutes 58 seconds West along said property line a distance of 158.77 feet to a point on a property corner in the center of

APPROVED
HOCKING COUNTY ENGINEER'S OFFE
DATE 5-20-76
BY 14, W.

Wayne Timberlake, et al. Hocking State Route 93 Section 16.50/17.64 Parcel 4-WD,4-WD-1,4-X,4-X-1,4-X-2 (Page ii of iv)

old State Route 93, said point being 6.52 feet left of Station 874 plus 11.67; thence along the Owners' property line and the centerline of old State Route 93 South 19 degrees 03 minutes 33 seconds West a distance of 229.11 feet to a point 0.15 feet left of Station 871 plus 82.65; thence continuing along said lines South 20 degrees 46 minutes 35 seconds West a distance of 172.51 feet to a railroad spike in the Owners' South-easterly corner in the Southerly line of Section 30 and being 0.52 feet left of Station 870 plus 10.14; thence along the Southerly line of Section 30, South 83 degrees 13 minutes 05 seconds West a distance of 89.55 feet to the true place of beginning containing 8.46 acres of which the present road occuies 2.68 acres, more or less.

Owners reserve the right of ingress and egress to the facility to be constructed thereon.

Description for the above described parcel is based upon a survey made of the centerline of Hocking 93 -(16.35) (17.63) by W.D. Lacey, Registered Surveyor #5116, for the Ohio Department of Transportation.

Said stations being the Station numbers as stipulated in the hereinbefore mentioned survey.

Owners claim title by instrument of record in Deed Book Volume 98, Page 428, County Recorder's Office.

PARCEL NO. 4-WD-1 (HIGHWAY)
ALL RIGHT, TITLE AND INTEREST IN FEE SIMPLE, EXCLUDING LIMITATION OF ACCESS, IN THE FOLLOWING DESCRIBED PROPERTY


Commencing at a stone in the Southerly line of Section 30 at the Northwesterly corner of a 5.22 acre tract in Section 31, now or formerly owned by George W. Davis and Inez G. Davis; thence along the Southerly line of said Section 30, North 83 degrees 13 minutes 05 seconds East a distance of 446.99 feet to the centerline of State Route Hocking 93 - (16.35) (17.63) at Station 870 plus 10.41; thence North 20 degrees 39 minutes 08 seconds East a distance of 639.59 feet to a point on centerline at Station 876 plus 50; thence North 69 degrees 20 minutes 52 seconds West at right angles to centerline a distance of 100.00 feet to a point 100.00 feet left of Station 876 plus 50 on State Route 93, said point also 81.19 feet left of Station 0 plus 76.87 on County Road 76 and being the true place of beginning;

thence North 34 degrees 11 minutes 21 seconds West a distance of 249.70 feet to a point 75.00 feet left of Station 3 plus 00 on County Road 76; thence North 9 degrees 03 minutes 28 seconds West a distance of 105.95 fee to a point 40.00 feet left of Station 4 plus 00 on County Road 76; thence North 61 degrees 39 minutes 08 seconds East a distance of 85.00 feet to a point 45.00 feet right of Station 4 plus 00 on County Road 76; thence South 45 degrees 20 minutes 19 seconds East a distance of 188.22 feet to a point 100.00 feet right of Station 2 plus 20 on County Road 76, said point also 128.96 feet left of State Route 93 tangent Station 878 plus 73.38; thence South 13 degrees 15 minutes 55 seconds West a distance of 225.25 feet to the true place of beginning containing 0.88 of an acre, more or less, of which the present road occupies 0.27 of an acre, more or less.

Owners reserve the right of ingress and egress to the facility to be constructed thereon.

Description for the above described parcel is based upon a survey made of the centerline of Hocking 93 - (16.35)(17.63) by W. D. Lacey, Registered Surveyor #5116, for the Ohio Department of Transportation.

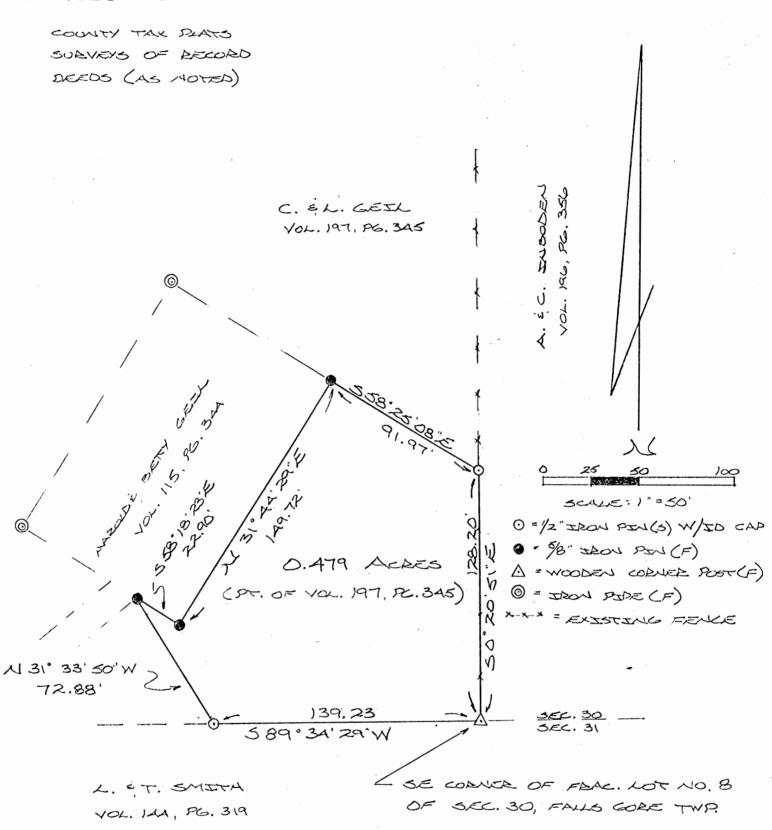
Owners claim title by instrument of record in Deed Book Volume 98, Page 428, County Recorder's Office.



FAILS GORE

BEING A PART OF FRACILOT NO.8 OF SEC. 30, TWP., T-MU, R-16W, MOCKING CO., OHIO FALLS GORE NUTTE: CITED BEARINGS ARE BASED ON A PREVIOUS SURVEY AND ARE FOR THE DETERMENATION OF ANGLES ONLY.

REFERENCES:



Approved - Mathematically

Hocking County Engineer's office

By 1/4 4 Date 7-21-87 * Redised 8-5-87 1/6B * * Revises 8-8-87

CONDITIONAL APPROVAL/TRANSFER-Not to be used as separate building site or transferred as an independent parcel in the future without Planning Commission and/or health Dept. approval.

* Remainden needs

Health Dept. Apprount

PRIOR TO TRANSFER See Altached

AND ACCURATE DEPRESENTATION OF THE PREMISES SHOWN HEREON AS DETERMENTED BY AN ACTUAL LOZZZIVBBAUC TSBAZD VM BEALLU BAAM KBIVAUC 18TH DAY JULY, 1987.

NO. 6803 SURVEYOR

DEVISED: 8-5-87 REVISED: 8-18-87



DESCRIPTION OF SURVEY FOR HAROLD & BETTY GEIL

Being a part of a tract of land last transferred to Charles & Linda Geil in Vol. 197, Pg. 345, Hocking Co. Deed Records, situated in Frac. Lot No. 8 of Sec. 30, Falls Gore Twp., T-14N, R-16W, Hocking Co., Ohio, and being more particularly described as follows:

Beginning at a wooden corner post found on the SE corner of said Frac. Lot No. 8; Thence, with the south line of Sec. 30, S 89° 34' 29" W a distance of 139.23 ft. to an iron pin set;

Thence, leaving said south section line, N 31° 33' 50" W a distance of 72.88 ft. to an iron pin found on the southerly line of a 0.34 acre tract described in Vol. 115, Pg. 344;

Thence, with the southerly & easterly lines of said 0.34 acre tract the following two (2) courses:

- 1) S 58° 18' 23" E a distance of 22.90 ft. to a 5/8" iron pin found;
- 2) N 31° 44' 29" E a distance of 149.72 ft. to a 5/8" iron pin found;

Thence, leaving said 0.34 acre tract, S 58° 25' 08" E a distance of 91.97 ft. to an iron pin set on the east line of Frac. Lot No. 8;

Thence, with said east line, S 0° 20' 51" E a distance of 128.20 ft. to the place of beginning, containing 0.479 acres, more or less, and being subject to all valid easements.

Cited bearings are based on a previous survey and are for the determination of angles only.

All iron pins described as being set are 1/2" X 30" with an attached plastic identification cap.

The above description is the result of an actual survey made by Michael P. Berry, Ohio Registered Surveyor No. 6803, on July 18, 1987.

Approved - Mathematically *
Hocking County Engineer's office
By *### Date *8-5-97*

Peviso : 8-18-87

See Attached

Michael P Rerry

LOGAN-HOCKING COUNTY HEALTH DEPARTMENT

605 St. Rt. 664, Logan, Ohjo 43138 Telephone: (614) 385-3030

September 9, 1987

Charles Geil 34428 Blackburn Road Logan, Ohio 43138

Dear Mr. Geil:

The Logan-Hocking County Board of Health met on September 8, 1987 and approved your variance request to deed over a small portion of your property to an adjoining neighbor; leaving you with approximately 78,000 sq. ft.

Sincerely,

michael H. moone

Michael H. Moore Sanitarian

MHM/bb

FALLS GORE
30
William R. Shaw & Associates, Inc. 2.2698AL.

Consulting Engineers & Surveyors 63 WEST MAIN ST. PHONE WILLIAM R. SHAW, P.E., P.S. LOGAN, OHIO 4313B 614 - 385 - 4349 WAYNE I B JEMBERLAKE Silo Agon or At. J.F. Soft .0. II 54. 59 A Sent Robert Set Les Con Control of Control September of Poor Pourse Agon at A touris 144.18 Yatras BEING A PART OF LOT 8 OF SECTION 30, F.I4-N, A-16-W, FALLS GORE TOWNSHIR, HOCKING COUNTY, STATE OF CHIO 295.60' CHARLES & LINDA GELL Dang Sandara S 59' 22.90 540 180.87 2698 ACRES 168.35. 67°34'50" 2 673 18.81 N' 103.53 TOWHSHEP EAHEST & ETHEL MALONE ROAD HO. 74

William R. Shaw & Associates, Inc.

Consulting Engineers & Surveyors

WILLIAM R. SHAW, P.E., P.S.

PHONE 614 · 385 · 4349 63 WEST MAIN ST. LOGAN, OHIO 43138

Description of Survey for Nancy Danielson

Being a part of the tract of land last transferred to Lawrence and Nancy Danielson as recorded in Deed Book 184 at page 713, Hocking County Recorder's Office, said tract being a part of Lot 8 in Section 30, T14N, R16W, Falls Gore Township, Hocking County, State of Ohio, and more particularly described as follows:

Beginning at a corner post found at the southeast corner of Lot 8 in Section 30, T14N, R16W;

Thence with the south line of Section 30, South 89° 21° 50" West a distance of 333.34 feet to a a railroad spike set;

Thence leaving the south line of said section and with the south line of a 15 foot wide strip of ground last transferred to Harold and Betty Geil as recorded in Deed Book 116 at page 157, North 67° 36° 50" East a distance of 169.35 feet to a 5/8" iron pin with I.D. cap set on the south line of a .34 acre tract recorded in Deed Book 115 at page 344;

Thence with the boundaries of said 0.34 acre tract, the following five courses:

- (1) South 58° 28° 10" East a distance of 22.90 feet to a 5/8" iron pin with I.D. cap set,
- (2) North 31° 31° 50" East a distance of 150.00 feet to a 5/8" iron pin with I.D. cap set,
- (3) North 58° 28' 10" West a distance of 100.00 feet to a 5/8" iron pin with I.D. cap set,
- (4) South 31° 31° 50" West a distance of 150.00 feet to a 5/8" iron pin with I.D. cap set, and
- (5) South 58° 28' 10" East a distance of 58.54 feet to a 5/8" iron pin with I.D. cap set on the north line of said 15 foot wide strip recorded in Deed Book 116 at page 157;

Thence with the north line of said 15 foot strip of land, South 67° 36° 50" West, Passing a railroad spike set at 169.35 feet, going a total distance of 180.87 feet to a point in the centerline of Township Road No. 74;

Thence with the center of said road, North 42° 17° 19" West a distance of 96.02 feet to a point;

Thence leaving the center of said road and with the south line of a 4.49 acre tract recorded in Deed Book 168 at page 417, the following three courses:

(1) North 29° 07° 21" East, passing an iron pin found at 20.41 feet, going a total distance of 119.91 feet to an iron pin found,

(continued)

William R. Shaw & Associates, Inc.

Consulting	Engineers	હ	Surveyors	
------------	-----------	---	-----------	--

WILLIAM R. SHAW, P.E., P.S.

PHONE 614 - 385-4349 63 WEST MAIN ST. LOGAN, OHIO 43138

Description of Survey for Nancy Danielson (continued)

- (2) North 54° 59° 23" East a distance of 295.60 feet to an iron pin found, and
- (3) North 54° 59° 19" East a distance of 146.18 feet to an iron pin found on the east line of Lot 8;

Thence with the east line of Lot 8, South 0° 33° 30" East a distance of 430.88 feet to the place of beginning, containing 2.2698 acres, more or less, subject to the right of way of Township Road No. 74 and all easements of record.

The bearings used in the above description were derived from a previous survey and are for the determination of angles only.

The above description was prepared from a survey made on June 5, 1984, by William R. Shaw, Ohio Registered Surveyor No. 6650.

Approved - Mathematically Hocking County Auditor's Office

By H Date 6-6-84

Existing Parcel

William R. Than

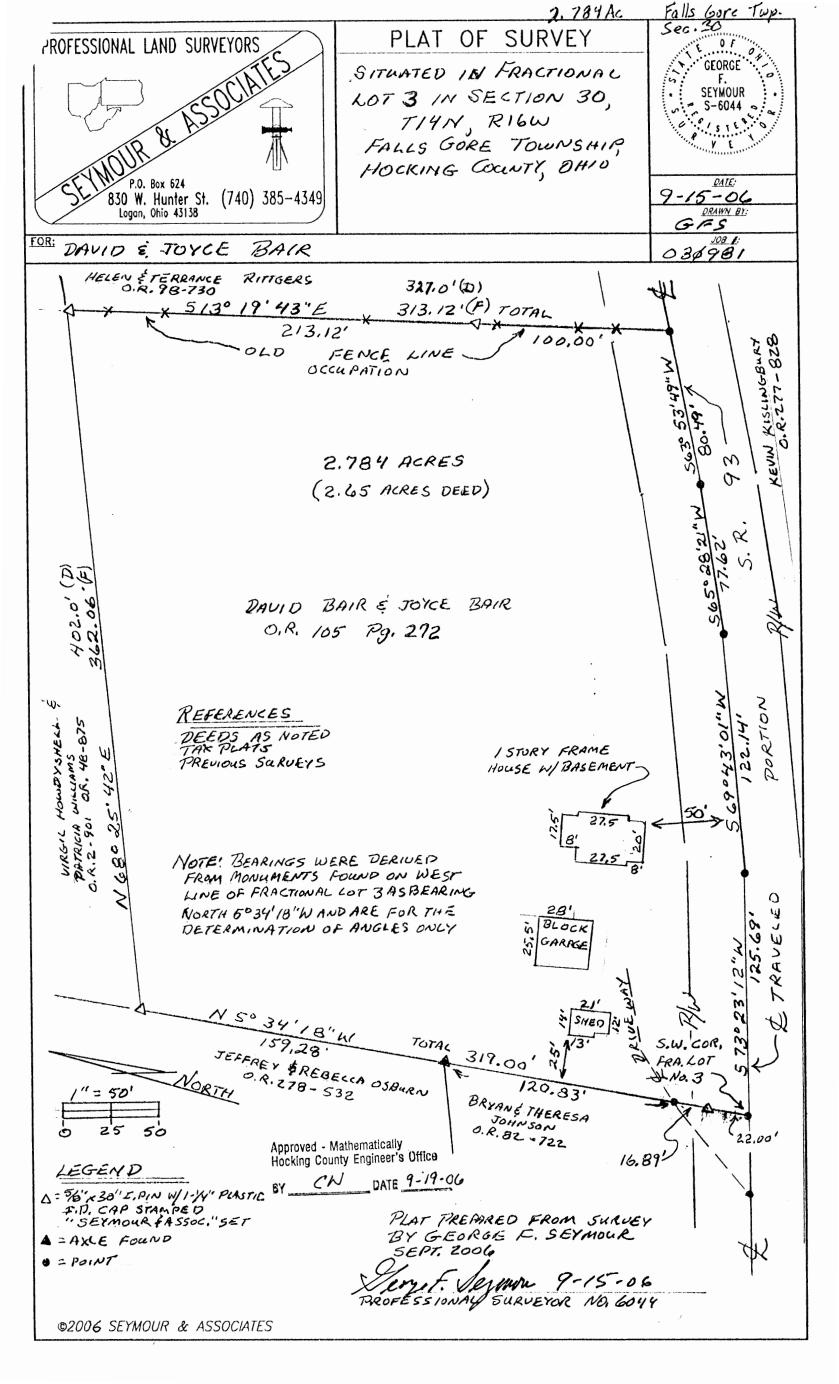


EXHIBIT "A" 2.784 ACRE TRACT

Being all of the tract of land that is now or formerly in the name of David and Joyce Bair as recorded in Official Record 105 at page 272, Hocking County Recorder's Office, said tract being situated in Fractional Lot 3 in Section 30, T14N, R16W, Falls Gore Township, Hocking County, State of Ohio, and being more particularly described as follows:

Beginning at a point taken to be the southwest corner of Fractional Lot 3 and the grantor's southwest corner in Section 30, T14N, R16W;

Thence along the west line of Fractional Lot 3, North 5 degrees 34 minutes 18 seconds West, passing through a 5/8" iron pin set at 22.00 feet and passing through an axle found at 159.72 feet going a total distance of 319.00 feet to a 5/8" iron pin set;

Thence along the north line of the grantor North 68 degrees 25 minutes 42 seconds East a distance of 362.06 feet (402.0 feet by deed) to a 5/8" iron pin set in an old fence line and taken to be the east line of the grantor;

Thence along the old fence line, South 13 degrees 19 minutes 43 seconds East, passing through a 5/8" iron pin set at 213.12 feet, going a total distance of 313.12 feet (327.0 feet by deed) to a point in the center of the traveled portion of State Route 93 and the south line of Fractional Lot 3;

Thence along the center of State Route 93 the following four courses:

- 1. South 63 degrees 53 minutes 49 seconds West a distance of 80.49 feet to a point,
- 2. South 65 degrees 28 minutes 21 seconds West a distance of 77.62 feet to a point,
- 3. South 69 degrees 43 minutes 01 seconds West a distance of 122.14 feet to a point, and
- 4. South 73 degrees 23 minutes 12 seconds West a distance of 125.69 feet to the place of beginning, containing 2.784 acres, more or less, (2.65 acres by deed), subject to the right of way of State Route 93 and all easements of record.

The bearings used in this survey were based on the West line of Fractional Lot 3 as bearing North 5 degrees 34 minutes 18 seconds West and are for the determination of angles only.

All iron pins set are 5/8"X 30" iron pins with a 1-1/4" plastic identification cap stamped "Seymour & Associates".

This description was prepared from a survey by George F. Seymour, Professional Surveyor No. 6044, in September 2006.

George F. Seymour, P.S. 6044

George F. Seymour, P.S. 6044


Approved - Mathematically Hocking County Engineer's Office

BY CW DATE 9-19-06

Seymour & Associates 830 W. Hunter St. Logan, Ohio 43138

(02. WL. 37, 86. AA, OR. WL. D. E. SOA)

Edam Grace Local assauced tails MARCH 14, 2002, BY:



53.50

168.15

OF SEC. 30, FAUS 60 >=

-tup

DESCRIPTION OF 4.7786 AC. TRACT

Being the tract of land last transferred in Vol. 3, Pg. 717, Hocking Co. Official Records, situated in the SW 1/4 of the NW 1/4 of Sec. 30, Falls Gore Twp., T-14N, R-16W, Hocking Co., Ohio, and being more particularly described as follows:

Beginning, for reference, at an iron pin previously set on the south line of the SW 1/4 of the NW 1/4, said pin being referenced by an iron pin previously set on the NW corner of Frac. Lot No. 8 of Sec. 30 which bears S 88 degrees 56' 00" W a distance of 815.03 ft.;

Thence, with said south line, N 88 degrees 30' 25" E a distance of 199.79 ft. to an iron pin set, said pin being the principal place of beginning for the tract herein described;

Thence leaving said south line and with an existing fence, N 23 degrees 33' 40" W a distance of 194.33 ft. to an iron pin set, said pin being referenced by an iron pipe found which bears N 23 degrees 33' 40" W a distance of 182.00 ft.;

Thence, with the south line of the 3.583 Ac. tract described in O.R. Vol. 55, Pg. 484, N 67 degrees 40' 10" E, passing an iron pin set at 571.96 ft., going a total distance of 596.11 ft to a point in the center of Co. Rd. No. 76;

Thence with the center of said county road the following six (6) courses:

- 1) S 45 degrees 04' 12" E a distance of 75.33 ft. to a point;
- 2) S 43 degrees 34' 23" E a distance of 49.11 ft. to a point;
- 3) S 40 degrees 23' 13" E a distance of 76.45 ft. to a point;
- 4) S 34 degrees 03' 19" E a distance of 38.59 ft. to a point;
- 5) S 26 degrees 06' 15" E a distance of 53.56 ft. to a point;
- 6) S 18 degrees 57' 19" E a distance of 168.15 ft. to a point;

Thence, leaving Co. Rd. 76 and with the south line of said SW 1/4 of the NW 1/4, S 88 degrees 30' 25" W, passing an iron pin found at 26.69 ft., going a total distance of 710.48 ft. to the principal place of beginning, containing 4.7786 acres, more or less, and being subject to the right-of-way of Co. Rd. No. 76 and all valid easements.

Cited bearings are based on the bearing system of the 1.99 Ac. tract described in Vol. 216, Pg. 900.

All iron pins described as being set or previously set are 5/8" X 30" with an attached plastic identification cap.

The above description is the result of an actual survey made by Michael P. Berry, Ohio Registered Surveyor No. 6803, on March 14, 2002.

Approved - Mathematically Hocking County Engineer's Office

BY FN WB DATE 03-26-02

Michael P. Berry

#6803

Fahnie Blackstone 100-359 Pagerlif Mary I. VAUGHH = & Brenda G. Shamb. 157-523 FACLE GOWN TWING HOOKING CO OHE FRE FILE ST ECOLUMN NEEDWAR FIRE PROPERTURE + TREELING. CONSULTING ENGINEERS & BURNEYS ATHELIS OHIS GAHAN A OHIO John 5.16 5CALE: 1"=100" William M. Wathins

APPROVED FOR TRANSFER
BY THE HOCKING COUNTY
ENGINEER'S OFFICE

BY Alex. DATE 8-9-77

DESCRIPTION 1.99 ACRES

Falls Gove 30

Situated in the Township of Falls-Gore, County of Hocking, W
State of Ohio and being a part of Fractional Lot 8 in the west
half of the southwest Quarter of Section 30, Town 14, Range 16,
more particularly described as follows:

Beginning at a point in the center of Township Road 74, said point being north 752.05 feet and west 991.44 feet from the southeast corner of the southwest quarter of the southwest quarter of Section 30, said corner also being the southeast corner of Fractional Lot 8; thence north 34° 54' 00" west along the center of Township Road 74, 136.01 feet to a point; thence continuing with the center of the Township Road north 39° 36' 40" west 51.39 feet to a point; thence leaving the Township Road, north 1° 45' 19" west 584.04 feet to a fence corner post, passing an iron pin at 25.00 feet; thence north 89° 18' 47" east 135.51 feet to an iron pin; thence south 0° 47' 24" east 724.28 feet to an iron pin; thence south 54° 05' 00" west 21.00 feet to the place of beginning and containing 1.99 acres, more or less, subject to the right of way of Falls-Gore Township Road 74.

Prepared by: Evans, Mechwart, Hambleton & Tilton, Inc.

(Collier, M. Wetkeins)

Registered Surveyor #5216

APPROVED FOR TRANSFER
BY THE HOCKING COUNTY
ENGINEER'S OFFICE

BY SAN DATES CT

RR. SPIKE ST. RT. 9.3. 117-52 É Ra FIDLER. PK NAIL N-73020E R.R. SPIXE 279.02 N-81048E 19.836 AS ± 1 136-749 LEWIS FRILOT #2 TMBERLAKE. MARY K. REDD. SALE TO LARRY AND JANET MOUSER. PLAT FOR LARRY AND JANET MOUSER TO COARECT DEED-VOL 154 PAGE 494 BEING FR LOT #5 - SEC#30 -FALLS GORE TWP, HOCKING CO. OHIO AUG-1979 SCALE- /"=200' CHECKED BY Schlathias Appreced - Mathematically Indian County Engineer's Office B4. 0010 8.31-) TONE FOUND. S.W. COR. OF JOHNSON. FRI KOT #5 SEC#30 - FALLS GORE TWP. HACKING CO., OHIO T-14 R-16

FAIIS - Core Sec .30 19.636 AL.

Description of Property of Mary K. Redd as recorded in Fook 154 Page 494, Record of Deeds, Recorder's Office, Hocking County, Chio.

Being Fractional Lot #5, Section 30, Township 14, Range 16, Falls Gore Township, Hocking County, Ohio as described as follows: From the Southwest Corner of said Fractional Lot #5, Section 30, Township 14, Range 16, Falls Gore Townshio, Hocking County, Chio, A Stone, thence North 3 degrees 45 minutes *** East 1644.56 feet to a Railroad Spike in the center of State Route 93 North; thence with the center of State Route 93 North, North 81 degrees 48 minutes East 250.80 feet to a PK nail; thence North 73 degrees 20 minutes East 279.02 feet to a Railroad Spike; thence leaving said State *** Route 93 North, South 3 degrees 45 minutes 32 seconds West 1786.27 feet to a Stone at the Southen t Corner of said Fractional Lot #5; thence North 87 degrees 6 minutes, 6 seconds West 506.61 feet to the place of beginning, containing 19.836 Acres mor. or less and being subject ** to Legal Highway Richt-of-Way.

Surveyed by

Robert Moore

24 Benery

August 1979.

Survey Checked by

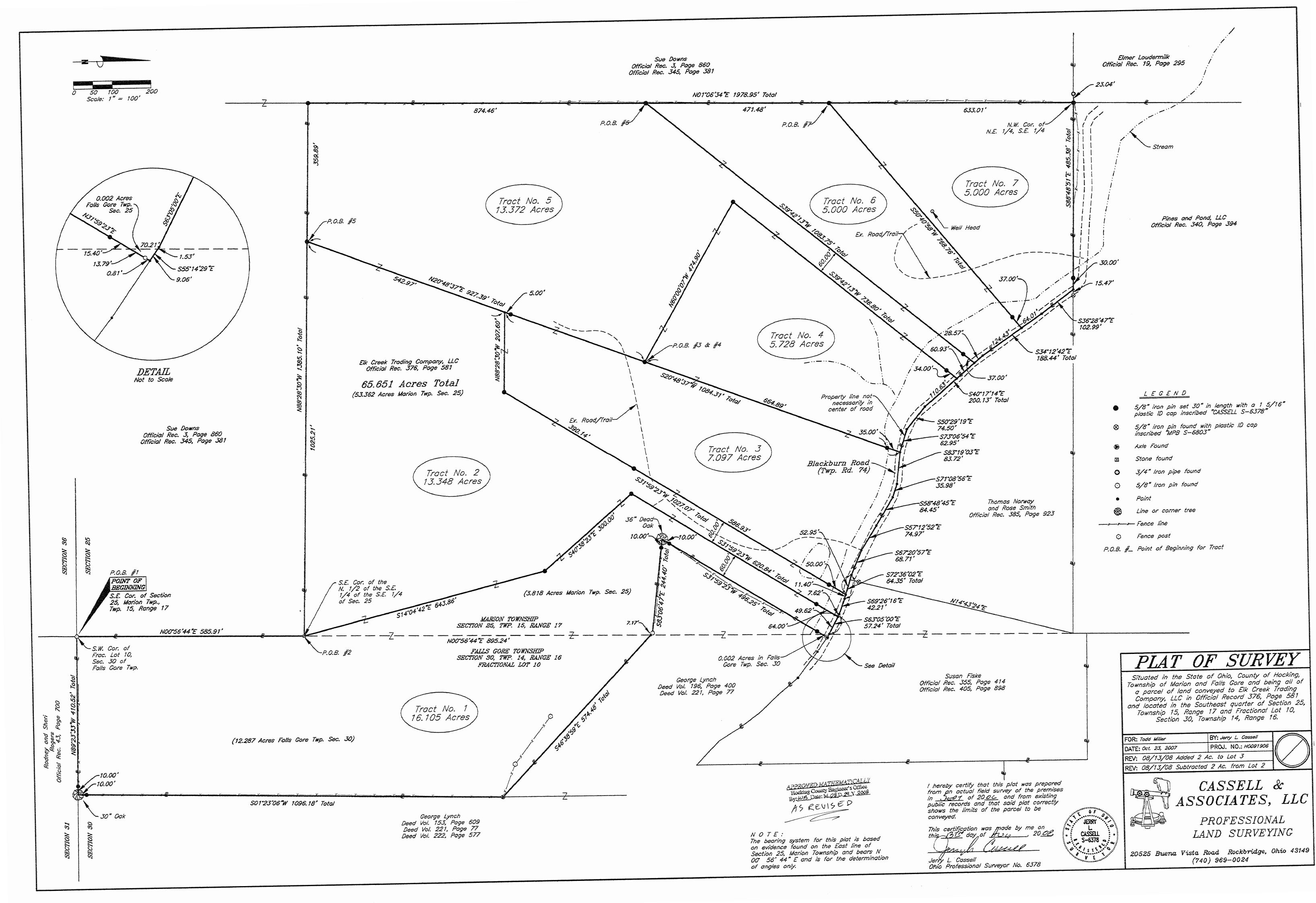
J.A. Mathias 8-3259, August 18, 1979.

Hocking County Engineer's Office

By D.W. F.W. Date 8-21-79

THIS PAGE LEFT BLANK

INTENTIONALLY



DESCRIPTION OF A 16.105 ACRE PARCEL Iract No. 1

Situated in the State of Ohio, County of Hocking, Township of Marion and Falls Gore and being part of a parcel of land conveyed to Elk Creek Trading Company, LLC (hereinafter referred to as "Grantor") in Official Record 376, Page 581 and located in the Southeast Quarter of Section 25, Township 15, Range 17 and Fractional Lot 10, Section 30, Township 14, Range 16 and being more particularly described as follows:

<u>BEGINNING</u> at a 5/8 inch iron pin found, said iron pin being the Southeast corner of Section 25 of Marion Township, the Southwest corner of Fractional Lot 10 of Falls Gore Township, a property corner of the Grantor, on the Easterly property line of a parcel of land conveyed to Sue Downs in Official Record 3, Page 860 and Official Record 345, Page 381 and the Northwesterly property corner of a parcel of land conveyed to the Rodney and Sheri Rogers in Official Record 43, Page 700;

Thence N 00° 56′ 44″ E along the East line of Section 25 of Marion Township, the west line of Fractional Lot 10 of Falls Gore Township, a property line of the Grantor and the Easterly property line of the aforementioned Downs parcel a distance of 585.91 feet to a stone found, said stone being the Southeast corner of the North Half of the Southeast Quarter of the Southeast Quarter of Section 25, a property corner of the Grantor and the Northeasterly property corner of the aforementioned Downs parcel;

Thence through the Grantor's lands the following three (3) courses:

- 1) N 14° 04' 42" W a distance of 643.86 feet to an iron pin set;
- 2) N 40° 38' 23" W a distance of 300.00 feet to an iron pin set;
- 3) N 31° 59' 23" E a distance of 620.84 feet (passing an iron pin set at 556.84 feet) to a point, said point being on the Grantor's Northerly property line, the Southerly property line of a parcel of land conveyed to Aaron and Susan Fiske in Official record 355, Page 414 and Official Record 303, Page 92 and within the traveled portion of Blackburn Road (Township Road 74);

Thence S 63° 05′ 00″ E along the Grantor's Northerly property line, the Southerly property line of the aforementioned Fiske parcel and within the traveled portion of Blackburn Road a distance of 49.62 feet to a point;

Thence S 55° 14' 29" E continuing along the Grantor's Northerly property line, the Southerly property line of the aforementioned Fiske parcel and within the traveled portion of Blackburn Road a distance of 10.59 feet to a point, said point being the Grantor's Northeasterly property corner and the Northwesterly property corner of a parcel of land conveyed to George Lynch in Deed Volume 196, Page 400 and Deed Volume 221, Page 77;

Thence S 31° 59' 23" W along the Grantor's Easterly property line and the Westerly property line of the aforementioned Lynch parcel a distance of 496.25 feet to a 36 inch

dead Oak tree (passing a 5/8 inch iron pin found at 0.81 feet, the township line at 14.60 feet, an iron pin set at 30.00 feet and an iron pin set at 486.25 feet);

Thence S 83° 06' 47" E continuing along a property line of the Grantor and the aforementioned Lynch parcel a distance of 244.40 feet to a 5/8 inch iron pin found (passing an iron pin set at 10.00 feet);

Thence S 46° 38′ 59″ E continuing along a property line of the Grantor and a property line of the aforementioned Lynch parcel a distance of 574.48 feet to an axle found (passing the East line of Section 25 of Marion Township and the West line of Section 30, Fractional Lot 10 of Falls Gore Township at 7.17 feet), said axle being a property corner of the Grantor, the Southeasterly property corner of the aforementioned Lynch parcel as conveyed in Deed Volume 196, Page 400 and Deed Volume 221, Page 77 and on the Easterly property line of a parcel of land conveyed to George Lynch in Deed Volume 153, Page 609, Deed Volume 221, Page 77 and Deed Volume 222, Page 577;

Thence S 01° 23′ 06″ W along the Grantor's Easterly property line and the Westerly property line of the aforementioned George Lynch parcel as conveyed in Deed Volume 153, Page 609, Deed Volume 221, Page 77 and Deed Volume 222, Page 577 parcel a distance of 1096.18 feet to a 30″ Oak tree (passing an iron pin set at 1086.18 feet), said tree being the Southeast corner of Fractional Lot 10, on the North line of Section 31 of Falls Gore Township, the Grantor's Southeasterly property corner, the Southwesterly property corner of the above aforementioned Lynch parcel and on the Northerly property line of the aforementioned Rogers parcel;

Thence N 89° 23′ 33″ W along the South line of Fractional Lot 10 of Falls Gore Township, the North line Section 31 of Falls Gore Township, the Grantor's Southerly property line and the Northerly property line of the aforementioned Rogers parcel a distance of 410.52 feet (passing an iron pin set at 10.00 feet) to the point of beginning, containing 16.105 Acres, more or less (3.818 Acres in Section 25 of Marion Township and 12.289 Acres in Section 30 of Falls Gore Township) and subject to all legal easements and rights of way of record.

The bearing system for this description is based on the East line of Section 25, Marion Township and bears N 00° 56' 44" E and is for the determination of angles only.

This description was prepared on October 22, 2007 by Jerry L. Cassell, Ohio Professional Surveyor No. 6378 and is based on an actual field survey of the premises in September of 2006 and existing public records.

Approved - Mathematically Hocking County Engineer's Office

BY WB DATE 10-26-07

Jerry L. Cassell, P.S.

DESCRIPTION OF A 13.348 ACRE PARCEL Tract No. 2

Situated in the State of Ohio, County of Hocking, Township of Marion and being part of a parcel of land conveyed to Elk Creek Trading Company, LLC (hereinafter referred to as "Grantor") in Official Record 376, Page 581 and located in the Southeast Quarter of Section 25, Township 15, Range 17 and being more particularly described as follows:

Commencing for reference at a 5/8 inch iron pin found, said iron pin being the Southeast corner of Section 25 of Marion Township, the Southwest corner of Fractional Lot 10 of Falls Gore Township, a property corner of the Grantor, on the Easterly property line of a parcel of land conveyed to Sue Downs in Official Record 3, Page 860 and Official Record 345, Page 381 and the Northwesterly property corner of a parcel of land conveyed to the Rodney and Sheri Rogers in Official Record 43, Page 700;

Thence N 00° 56' 44" E along the East line of Section 25 of Marion Township, the west line of Fractional Lot 10 of Falls Gore Township, a property line of the Grantor and the Easterly property line of the aforementioned Downs parcel a distance of 585.91 feet to a stone found, said stone being the Southeast corner of the North Half of the Southeast Quarter of the Southeast Quarter of Section 25, a property corner of the Grantor, the Northeasterly property corner of the aforementioned Downs parcel and the TRUE POINT OF BEGINNING for the parcel herein described;

Thence leaving the section line N 88° 28' 30" W along the South line of the North Half of the Southeast Quarter of the Southeast Quarter of Section 25, the Grantor's Southerly property line and the Northerly property line of the aforementioned Downs parcel a distance of 1025.21 feet to an iron pin set;

Thence through the Grantor's lands the following three (3) courses:

- 1) N 20° 48' 37" E a distance of 542.97 feet to point;
- 2) S 88° 28' 30" E a distance of 207.60 feet to an iron pin set;
- 3) N 31° 59' 23" E a distance of 1027.07 feet to a point (passing iron pins set at 390.14 feet and 977.07 feet), said point being on the Grantor's Northerly property line, the Southerly property line of a parcel of land conveyed to Aaron and Susan Fiske in Official Record 355, Page 414 and Official Record 405, Page 898 and within the traveled portion of Blackburn Road (Township Road 74);

Thence along the Grantor's Northerly property line, the Southerly property line of the aforementioned Fiske parcel and within the traveled portion of Blackburn Road the following three (3) courses:

- 1) S 72° 36' 02" E a distance of 11.40 feet to a point;
- 2) S 69° 26' 16" E a distance of 42.21 feet to a point;
- 3) S 63° 05' 00" E a distance of 7.62 feet to a point;

Thence leaving Blackburn Road and through the Grantor's lands the following three (3) courses:

- 1) S 31° 59' 23" W a distance of 620.84 feet to an iron pin set (passing an iron pin set at 64.00 feet);
- 2) S 40° 38' 23" E a distance of 300.00 feet to an iron pin set;
- 3) S 14° 04' 42" E a distance of 643.86 feet to the point of beginning, containing 13.348 Acres, more or less and subject to all legal easements and rights of way of record.

All iron pins set are 5/8-inch iron pins 30" in length with 1 5/16 inch plastic identification caps inscribed "CASSELL S-6378."

The bearing system for this description is based on the East line of Section 25, Marion Township and bears N 00° 56' 44" E and is for the determination of angles only.

This description was prepared on October 22, 2007 and revised on August 13, 2008 by Jerry L. Cassell, Ohio Professional Surveyor No. 6378 and is based on an actual field survey of the premises in September of 2006 and existing public records.

JERRY L. CASSELL S-6378

Jerry L. Cassell, P.S.

Rev. 08/28/08

APPROVED MATHEMATICALLY
Hocking County Engineer's Office
By: ws Date: M.OS D.29 Y.2008

DESCRIPTION OF A 7.097 ACRE PARCEL Tract No. 3

Situated in the State of Ohio, County of Hocking, Township of Marion and being part of a parcel of land conveyed to Elk Creek Trading Company, LLC (hereinafter referred to as "Grantor") in Official Record 376, Page 581 and located in the Southeast Quarter of Section 25, Township 15, Range 17 and being more particularly described as follows:

Commencing for reference at a 5/8 inch iron pin found, said iron pin being the Southeast corner of Section 25 of Marion Township, the Southwest corner of Fractional Lot 10 of Falls Gore Township, a property corner of the Grantor, on the Easterly property line of a parcel of land conveyed to Sue Downs in Official Record 3, Page 860 and Official Record 345, Page 381 and the Northwesterly property corner of a parcel of land conveyed to the Rodney and Sheri Rogers in Official Record 43, Page 700;

Thence N 00° 56′ 44″ E along the East line of Section 25 of Marion Township, the west line of Fractional Lot 10 of Falls Gore Township, a property line of the Grantor and the Easterly property line of the aforementioned Downs parcel a distance of 585.91 feet to a stone found, said stone being the Southeast corner of the North Half of the Southeast Quarter of the Southeast Quarter of Section 25, a property corner of the Grantor, the Northeasterly property corner of the aforementioned Downs parcel;

Thence leaving the section line N 88° 28' 30" W along the South line of the North Half of the Southeast Quarter of the Southeast Quarter of Section 25, the Grantor's Southerly property line and the Northerly property line of the aforementioned Downs parcel a distance of 1025.21 feet to an iron pin set;

Thence N 20° 48′ 37" E through the Grantor's lands a distance of 542.97 feet to a point, said point being the **TRUE POINT OF BEGINNING** for the parcel herein described;

Thence continuing N 20° 48' 37" E through the grantors lands a distance of 1084.31 feet to a point (passing iron pins set at 5.00 feet, 384.42 feet and 1049.31 feet), said point being on the Grantor's Northerly property line, on the Southerly property line of a parcel of land conveyed to Thomas Norway and Rose Smith in Official Record 385, Page 923 an within the traveled portion of Blackburn Road (Township Road 74);

Thence along the Grantor's Northerly property line, the Southerly property line of the aforementioned Norway and Smith parcel, the Southerly property line of a parcel of land conveyed to Aaron and Susan Fiske in Official Record 355, Page 414 and Official Record 405, Page 898 and within the traveled portion of Blackburn Road the following six (6) courses:

- 1) S 83° 19' 03" E a distance of 83.72 feet to a point;
- 2) S 71° 08' 56" E a distance of 35.98 feet to a point;
- 3) S 58° 48' 45" E a distance of 84.45 feet to a point;
- 4) S 57° 12' 52" E a distance of 74.97 feet to a point;
- 5) S 67° 20' 57" E a distance of 68.71 feet to a point;
- 6) S 72° 36' 02" E a distance of 52.95 feet to a point;

Thence leaving Blackburn Road and through the Grantor's lands the following two (2) courses:

- 1) S 31° 59' 23" W a distance of 1027.07 feet an iron pin set (passing iron pins set at 50.00 feet and 636.93 feet);
- 2) N 88° 28' 30" W a distance of 207.60 feet to the point of beginning, containing 7.097 Acres, more or less and subject to all legal easements and rights of way of record.

All iron pins set are 5/8-inch iron pins 30" in length with 1 5/16 inch plastic identification caps inscribed "CASSELL S-6378."

The bearing system for this description is based on the East line of Section 25, Marion Township and bears N 00° 56' 44" E and is for the determination of angles only.

This description was prepared on October 22, 2007 and revised on August 13, 2008 by Jerry L. Cassell, Ohio Professional Surveyor No. 6378 and is based on an actual field survey of the premises in September of 2006 and existing public records.

JERRY L. CASSELL S-6378

Jerry L. Cassell, P.S.

Rev. 08/28/08

APPROVED MATHEMATICALLY
Hocking County Engineer's Office
By: WB Date: M. C. D. 29 Y. 2008

DESCRIPTION OF A 5.728 ACRE PARCEL

Situated in the State of Ohio, County of Hocking, Township of Marion and being part of a parcel of land conveyed to Elk Creek Trading Company, LLC (hereinafter referred to as "Grantor") in Official Record 376, Page 581 and located in the Southeast Quarter of Section 25, Township 15, Range 17 and being more particularly described as follows:

Commencing for reference at a 5/8 inch iron pin found, said iron pin being the Southeast corner of Section 25 of Marion Township, the Southwest corner of Fractional Lot 10 of Falls Gore Township, a property corner of the Grantor, on the Easterly property line of a parcel of land conveyed to Sue Downs in Official Record 3, Page 860 and Official Record 345, Page 381 and the Northwesterly property corner of a parcel of land conveyed to the Rodney and Sheri Rogers in Official Record 43, Page 700;

Thence N 00° 56' 44" E along the East line of Section 25 of Marion Township, the west line of Fractional Lot 10 of Falls Gore Township, a property line of the Grantor and the Easterly property line of the aforementioned Downs parcel a distance of 585.91 feet to a stone found, said stone being the Southeast corner of the North Half of the Southeast Quarter of the Southeast Quarter of Section 25, a property corner of the Grantor, the Northeasterly property corner of the aforementioned Downs parcel;

Thence leaving the section line N 88° 28' 30" W along the South line of the North Half of the Southeast Quarter of the Southeast Quarter of Section 25, the Grantor's Southerly property line and the Northerly property line of the aforementioned Downs parcel a distance of 1020.25 feet to an iron pin set;

Thence N 20° 48' 37" E through the Grantor's lands a distance of 927.39 feet to an iron pin set said iron pin being the <u>TRUE POINT OF BEGINNING</u> for the parcel herein described;

Thence through the Grantor's lands the following two (2) courses:

- 1) N 60° 00' 07" W a distance of 474.90 feet to an iron pin set;
- 2) N 39° 42' 13" E a distance of 736.80 feet to a point (passing an iron pin set at 702.80 feet), said point being on the Grantor's Northerly property line, on the Southerly property line of a parcel of land conveyed to Thomas Norway and Rose Smith in Official Record 385, Page 923 and within the traveled portion of Blackburn Road (Township Road 74);

Thence along the Grantor's Northerly property line, the Southerly property line of the aforementioned Norway and Smith parcel and within the traveled portion of Blackburn Road the following three (3) courses:

1) S 4° 17' 14" E a distance of 110.63 feet to a point;

- 2) S 50° 29′ 19" E a distance of 74.50 feet to a point;
- 3) S 73° 06' 54" E a distance of 62.95 feet to a point;

Thence leaving Blackburn Road S 20° 48′ 37″ W a distance of 699.89 feet (passing an iron pin set at 35.00 feet) to the point of beginning, containing 5.728 Acres, more or less and subject to all legal easements and rights of way of record.

The bearing system for this description is based on the East line of Section 25, Marion Township and bears N 00° 56' 44" E and is for the determination of angles only.

This description was prepared on October 22, 2007 by Jerry L. Cassell, Ohio Professional Surveyor No. 6378 and is based on an actual field survey of the premises in September of 2006 and existing public records.

JERRY L. CASSELL S-6378

Jerry L. Cassell, P.S.

Approved - Mathematically Hocking County Engineer's Office

EY WB DATE 10-26-07

DESCRIPTION OF A 13.372 ACRE PARCEL -Tract No. 5

Situated in the State of Ohio, County of Hocking, Township of Marion and being part of a parcel of land conveyed to Elk Creek Trading Company, LLC (hereinafter referred to as "Grantor") in Official Record 376, Page 581 and located in the Southeast Quarter of Section 25, Township 15, Range 17 and being more particularly described as follows:

Commencing for reference at a 5/8 inch iron pin found, said iron pin being the Southeast corner of Section 25 of Marion Township, the Southwest corner of Fractional Lot 10 of Falls Gore Township, a property corner of the Grantor, on the Easterly property line of a parcel of land conveyed to Sue Downs in Official Record 3, Page 860 and Official Record 345, Page 381 and the Northwesterly property corner of a parcel of land conveyed to the Rodney and Sheri Rogers in Official Record 43, Page 700;

Thence N 00° 56' 44" E along the East line of Section 25 of Marion Township, the west line of Fractional Lot 10 of Falls Gore Township, a property line of the Grantor and the Easterly property line of the aforementioned Downs parcel a distance of 585.91 feet to a stone found, said stone being the Southeast corner of the North Half of the Southeast Quarter of the Southeast Quarter of Section 25, a property corner of the Grantor and the Northeasterly property corner of the aforementioned Downs parcel;

Thence leaving the section line N 88° 28' 30" W along the South line of the North Half of the Southeast Quarter of the Southeast Quarter of Section 25, the Grantor's Southerly property line and the Northerly property line of the aforementioned Downs parcel a distance of 1020.25 feet to an iron pin set, said iron pin being the TRUE POINT OF BEGINNING for the parcel herein described;

Thence continuing N 88° 28' 30" W along the South line of the North Half of the Southeast Quarter of the Southeast Quarter of Section 25, the Grantor's Southerly property line and the Northerly property line of the aforementioned Downs parcel a distance of 359.89 feet to an iron pin set, said iron pin being the Grantor's Southwesterly property corner and a property corner of the aforementioned Downs parcel;

Thence N 01° 06' 34" E along the West line of the North Half of the Southeast Quarter of the Southeast Quarter and the West line of the Northeast Quarter of the Southeast Quarter of Section 25, the Grantor's Westerly property line and the Easterly property line of the aforementioned Downs parcel a distance of 874.46 feet to an iron pin set;

Thence N 39° 42' 13" E through the Grantor's lands a distance of 1083.75 feet to a point (passing an iron pin set at 1046.75 feet), said point being on the Grantor's Northerly property line, on the Southerly property line of a parcel of land conveyed to Thomas Norway and Rose Smith in Official Record 385, Page 923 and within the traveled portion of Blackburn Road (Township Road 74);

Thence S 40° 17' 14" E along the Grantor's Northerly property line, the Southerly property line of the aforementioned Norway and Smith parcel and within the traveled portion of Blackburn Road a distance of 60.93 feet to a point;

Thence leaving Blackburn Road and through the Grantor's lands the following three (3) courses:

- 1) S 39° 42' 13" W a distance of 736.80 feet to an iron pin set (passing an iron pin set at 34.00 feet);
- 2) S 60° 00' 07" E a distance of 474.90 feet to an iron pin set;
- 3) S 20° 48' 37" W a distance of 927.39 feet (passing an iron pin set at 379.92 feet) to the point of beginning, containing 13.372 Acres, more or less and subject to all legal easements and rights of way of record.

All iron pins set are 5/8-inch iron pins 30" in length with 1 5/16 inch plastic identification caps inscribed "CASSELL S-6378."

The bearing system for this description is based on the East line of Section 25, Marion Township and bears N 00° 56' 44" E and is for the determination of angles only.

This description was prepared on October 22, 2007 by Jerry L. Cassell, Ohio Professional Surveyor No. 6378 and is based on an actual field survey of the premises in September of 2006 and existing public records.

JERRY L CASSELL S-6378

Jerry L. Cassell, P.S.

Rev. 08/28/08

APPROVED MATHEMATICALLY
Hocking County Engineer's Office
By: WB Date: M.08 D.29 Y.2008

DESCRIPTION OF A 5.000 ACRE PARCEL Tract No. 6

Situated in the State of Ohio, County of Hocking, Township of Marion and being part of a parcel of land conveyed to Elk Creek Trading Company, LLC (hereinafter referred to as "Grantor") in Official Record 376, Page 581 and located in the Southeast Quarter of Section 25, Township 15, Range 17 and being more particularly described as follows:

Commencing for reference at a 5/8 inch iron pin found, said iron pin being the Southeast corner of Section 25 of Marion Township, the Southwest corner of Fractional Lot 10 of Falls Gore Township, a property corner of the Grantor, on the Easterly property line of a parcel of land conveyed to Sue Downs in Official Record 3, Page 860 and Official Record 345, Page 381 and the Northwesterly property corner of a parcel of land conveyed to the Rodney and Sheri Rogers in Official Record 43, Page 700;

Thence N 00° 56' 44" E along the East line of Section 25 of Marion Township, the west line of Fractional Lot 10 of Falls Gore Township, a property line of the Grantor and the Easterly property line of the aforementioned Downs parcel a distance of 585.91 feet to a stone found, said stone being the Southeast corner of the North Half of the Southeast Quarter of the Southeast Quarter of Section 25, a property corner of the Grantor and the Northeasterly property corner of the aforementioned Downs parcel;

Thence leaving the section line N 88° 28' 30" W along the South line of the North Half of the Southeast Quarter of the Southeast Quarter of Section 25, the Grantor's Southerly property line and the Northerly property line of the aforementioned Downs parcel a distance of 1385.10 feet to an iron pin set, said iron pin being the Southwest corner of North Half of the Southeast Quarter of the Southeast Quarter of Section 25, the Grantor's Southwesterly property corner and a property corner of the aforementioned Downs parcel;

Thence N 01° 06′ 34″ E along the West line of the North Half of the Southeast Quarter of the Southeast Quarter and the West line of the Northeast Quarter of the Southeast Quarter of Section 25, the Grantor's Westerly property line and the Easterly property line of the aforementioned Downs parcel a distance of 874.50 feet to an iron pin set, said iron pin being the **TRUE POINT OF BEGINNING** for the parcel herein described;

Thence continuing N 01° 06' 34" E along the West line of the North Half of the Southeast Quarter of the Southeast Quarter and the West line of the Northeast Quarter of the Southeast Quarter of Section 25, the Grantor's Westerly property line and the Easterly property line of the aforementioned Downs parcel a distance of 471.48 feet to an iron pin set;

Thence N 50° 40' 58" E through the Grantor's lands a distance of 768.76 feet to a point (passing an iron pin set at 731.76 feet), said point being on the Grantor's Northerly

property line, on the Southerly property line of a parcel of land conveyed to Thomas Norway and Rose Smith in Official Record 385, Page 923 and within the traveled portion of Blackburn Road (Township Road 74);

Thence along the Grantor's Northerly property line, the Southerly property line of the aforementioned Norway and Smith parcel and within the traveled portion of Blackburn Road the following two (2) courses:

- 1) S 34° 12' 42" E a distance of 124.43 feet to a point;
- 2) S 40° 17' 14" E a distance of 28.57 feet to a point;

Thence leaving Blackburn Road S 39° 42' 13" W a distance of 1083.75 feet (passing an iron pin set at 37.00 feet) to the point of beginning, containing 5.000 Acres, more or less and subject to all legal easements and rights of way of record.

The bearing system for this description is based on the East line of Section 25, Marion Township and bears N 00° 56' 44" E and is for the determination of angles only.

This description was prepared on October 22, 2007 by Jerry L. Cassell, Ohio Professional Surveyor No. 6378 and is based on an actual field survey of the premises in September of 2006 and existing public records.

JERRY L. CASSELL S-6378

Approved - Mathematically Hocking County Engineer's Office

EY WB DATE 10-24-07

DESCRIPTION OF A 5.000 ACRE PARCEL Tract No. 7

Situated in the State of Ohio, County of Hocking, Township of Marion and being part of a parcel of land conveyed to Elk Creek Trading Company, LLC (hereinafter referred to as "Grantor") in Official Record 376, Page 581 and located in the Southeast Quarter of Section 25, Township 15, Range 17 and being more particularly described as follows:

Commencing for reference at a 5/8 inch iron pin found, said iron pin being the Southeast corner of Section 25 of Marion Township, the Southwest corner of Fractional Lot 10 of Falls Gore Township, a property corner of the Grantor, on the Easterly property line of a parcel of land conveyed to Sue Downs in Official Record 3, Page 860 and Official Record 345, Page 381 and the Northwesterly property corner of a parcel of land conveyed to the Rodney and Sheri Rogers in Official Record 43, Page 700;

Thence N 00° 56' 44" E along the East line of Section 25 of Marion Township, the west line of Fractional Lot 10 of Falls Gore Township, a property line of the Grantor and the Easterly property line of the aforementioned Downs parcel a distance of 585.91 feet to a stone found, said stone being the Southeast corner of the North Half of the Southeast Quarter of the Southeast Quarter of Section 25, a property corner of the Grantor and the Northeasterly property corner of the aforementioned Downs parcel;

Thence leaving the section line N 88° 28' 30" W along the South line of the North Half of the Southeast Quarter of the Southeast Quarter of Section 25, the Grantor's Southerly property line and the Northerly property line of the aforementioned Downs parcel a distance of 1385.10 feet to an iron pin set, said iron pin being the Southwest corner of North Half of the Southeast Quarter of the Southeast Quarter of Section 25, the Grantor's Southwesterly property corner and a property corner of the aforementioned Downs parcel;

Thence N 01° 06′ 34″ E along the West line of the North Half of the Southeast Quarter of the Southeast Quarter and the West line of the Northeast Quarter of the Southeast Quarter of Section 25, the Grantor's Westerly property line and the Easterly property line of the aforementioned Downs parcel a distance of 1345.98 feet to an iron pin set, said iron pin being the **TRUE POINT OF BEGINNING** for the parcel herein described;

Thence continuing N 01° 06' 34" E along the West line of the North Half of the Southeast Quarter of the Southeast Quarter and the West line of the Northeast Quarter of the Southeast Quarter of Section 25, the Grantor's Westerly property line and the Easterly property line of the aforementioned Downs parcel a distance of 633.01 feet to an iron pin set, said iron pin being the Northwest Corner of the Northeast Quarter of the Southeast Quarter of Section 25, the Grantor's Northwesterly property corner, the Northeasterly property corner of the aforementioned Downs parcel, the Southeasterly property corner of a parcel of land conveyed to Elmer Loudermilk in Official Record 19,

Page 295 and the Southwesterly property corner of a parcel of land conveyed to Pines and Pond, LLC in Official Record 340. Page 394;

Thence S 88° 48′ 51″ E along the North line of the Northeast Quarter of the Southeast Quarter of Section 25, the Grantor's Northerly property line and the Southerly property line of the aforementioned Pines and Pond parcel a distance of 485.38 feet to a point (passing an iron pin set at 455.38 feet), said point being a property corner of the Grantor, the Western most property corner of a parcel of land conveyed to Thomas Norway and Rose Smith in Official Record 385, Page 923 and in the traveled portion of Blackburn Road (Township Road 74), said point also bears N 88° 48′ 51″ W a distance of 15.47 feet from a 5/8 inch iron pin found with a plastic identification cap inscribed MPB S-6803);

Thence leaving the North line of the Northeast Quarter of the Southeast Quarter of Section 25 and with the Grantor's Northerly property line, the Southerly property line of the aforementioned Norway and Smith parcel and within the traveled portion of Blackburn Road the following two (2) courses:

- 1) S 36° 28' 47" E a distance of 102.99 feet to a point;
- 2) S 34° 12' 42" E a distance of 64.01 feet to a point;

Thence S 50° 40′ 58" W through the Grantor's lands a distance of 768.76 feet (passing an iron pin set at 37.00 feet) to the point of beginning, containing 5.00 Acres, more or less and subject to all legal easements and rights of way of record.

The bearing system for this description is based on the East line of Section 25, Marion Township and bears N 00° 56' 44" E and is for the determination of angles only.

This description was prepared on October 22, 2007 by Jerry L. Cassell, Ohio Professional Surveyor No. 6378 and is based on an actual field survey of the premises in September of 2006 and existing public records.

JERRY L. CASSELL S-6378

HILL P.S.

Approved - Mathematically Hocking County Engineer's Office

EY WB DATE 10-26-07

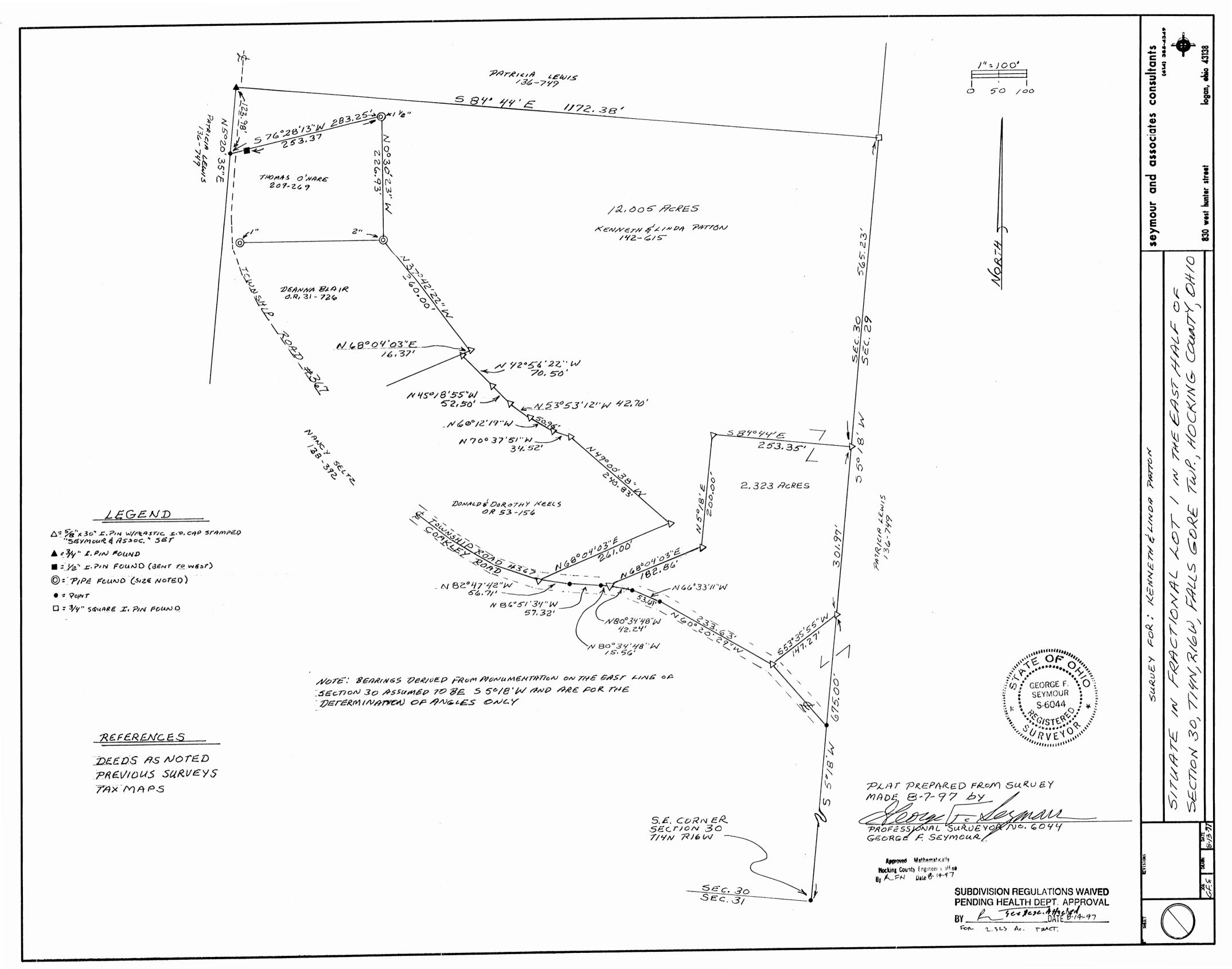


EXHIBIT "A"

Being a part of the tract of land that is now or formerly in the name of Kenneth & Linda Patton as recorded in Deed Book 142 at page 615, Hocking County Recorder's Office, said tract being part of Fractional Lot 1 in the east half of Section 30, T14N, R16W, Falls Gore Township, Hocking County, State of Ohio, and being more particularly described as follows:

Beginning at a 5/8" X 30" iron pin with a plastic identification cap set on the grantor's southeasterly corner and the east line of Section 30 from which the southeast corner of said section bears South 05 degrees 18 minutes West a distance of 675.00 feet;

Thence leaving the east line of Section 30 and along a southerly line to the grantor, South 53 degrees 35 minutes 55 seconds West a distance of 147.27 feet to a 5/8" X 30" iron pin with a plastic identification cap set in the center of Township Road 367 and a corner to the grantor;

Thence continuing along a southerly line to the grantor and along the center of said road the following three courses:

- 1. North 60 degrees 20 minutes 29 seconds West a distance of 233.63 feet to a point;
- 2. North 66 degrees 33 minutes 11 seconds West a distance of 53.69 feet to a point, and;
- 3. North 80 degrees 34 minutes 48 seconds West a distance of 42.24 feet to a 5/8" X 30" iron pin with a plastic identification cap set;

Thence leaving the center of said road and with a new line through the grantor's land the following three courses:

- 1. North 68 degrees 04 minutes 03 seconds East a distance of 182.86 feet to a 5/8" X 30" iron pin with a plastic identification cap set;
- 2. North 05 degrees 18 minutes East a distance of 200.00 feet to a 5/8" X 30" iron pin with a plastic identification cap set, and;
- 3. South 84 degrees 44 minutes East a distance of 253.35 feet to a 5/8" X 30" iron pin with a plastic identification cap set on the grantor's east line and the east line of Section 30;

Thence along the grantor's east line and the east line of Section 30, South 05 degrees 18 minutes West a distance of 301.97 feet to the place of beginning, containing 2.323 acres, more or less, and subject to the right-of-way of Township Road 367 and all easements of record.

All 5/8" X 30" iron pins with plastic identification caps set are stamped "Seymour & Associates".

The bearings used in the above described tract were based on the east line of Section 30 as bearing South 05 degrees 18 minutes West and are for the determination of angles only.

The above described tract was surveyed by George F. Seymour, Ohio Professional Surveyor No. 6044, August 8, 1997.



Approver Mathematically
Hocking County Engineer's office
By K-FM Dale 8-14-97

APPROVED
LOGAN-HOCKING COUNTY
HEALTH DEPT.

Date 8-14-97 In houre

By Mathematically
SUBDIVISION REGULATIONS WAIVED
PENDING HEALTH DEPT. APPROVAL

BY DATE 8-14-97

Date 8-14-97 In houre

EXHIBIT "A"

Being a part of the tract of land that is now or formerly in the name of Kenneth & Linda Patton as recorded in Deed Book 142 at page 615, Hocking County Recorder's Office, said tract being part of Fractional Lot 1 in the east half of Section 30, T14N, R16W, Falls Gore Township, Hocking County, State of Ohio, and being more particularly described as follows:

Beginning at a 5/8" X 30" iron pin with a plastic identification cap set on the grantor's east line and the east line of Section 30 from which the southeast corner of said section bears South 05 degrees 18 minutes West a distance of 976.97 feet;

Thence leaving the east line of Section 30 and with a new line through the grantor's land the following three courses:

- 1. North 84 degrees 44 minutes West a distance of 253.35 feet to a 5/8" X 30" iron pin with a plastic identification cap set;
- 2. South 05 degrees 18 minutes West a distance of 200.00 feet to a 5/8" X 30" iron pin with a plastic identification cap set, and;
- 3. South 68 degrees 04 minutes 03 seconds West a distance of 182.86 feet to a 5/8" X 30" iron pin with a plastic identification cap set in the center of Township Road 367 and the grantor's southerly line;

Thence along a southerly line to the grantor and the center of said road the following three courses:

- 1. North 80 degrees 34 minutes 48 seconds West a distance of 15.56 feet to a point;
- 2. North 86 degrees 51 minutes 34 seconds West a distance of 57.32 feet to a point, and;
- 3. North 82 degrees 47 minutes 42 seconds West a distance of 56.71 feet to a 5/8" X 30" iron pin with a plastic identification cap set on a corner to the grantor;

Thence leaving the center of said road and along a line to the grantor the following eleven courses:

- 1. North 68 degrees 04 minutes 03 seconds East a distance of 261.00 feet to a 5/8" X 30" iron pin with a plastic identification cap set;
- North 49 degrees 00 minutes 38 seconds West a distance of 240.83 feet to a 5/8" X 30" iron pin with a plastic identification cap set;
- 3. North 70 degrees 37 minutes 51 seconds West a distance of 34.52 feet to a 5/8" X 30" iron pin with a plastic identification cap set;
- 4. North 60 degrees 12 minutes 19 seconds West a distance of 50.96 feet to a 5/8" X 30" iron pin with a plastic identification cap set;
- 5. North 53 degrees 53 minutes 12 seconds West a distance of 42.70 feet to a 5/8" X 30" iron pin with a plastic identification cap set;
- 6. North 45 degrees 18 minutes 55 seconds West a distance of 52.50 feet to a 5/8" X 30" iron pin with a plastic identification cap set;



[continued on page 2]

Page 1 of 2

EXHIBIT "A"

- 7. North 42 degrees 56 minutes 22 seconds West a distance of 70.50 feet to a 5/8" X 30" iron pin with a plastic identification cap set;
- 8. North 68 degrees 04 minutes 03 seconds East a distance of 16.37 feet to a 5/8" X 30" iron pin with a plastic identification cap set;
- 9. North 37 degrees 42 minutes 22 seconds West a distance of 260.00 feet to a 2" pipe found;
- 10. North 00 degrees 30 minutes 23 seconds West a distance of 226.93 feet to a 1 1/2" pipe found, and;
- 11. South 76 degrees 28 minutes 13 seconds West, passing through a 1/2" iron pin found that is bent to the west at 253.37 feet, going a total distance of 283.25 feet to a point being a corner to the grantor;

Thence along a west line to the grantor, North 05 degrees 20 minutes 35 seconds East a distance of 123.98 feet to a $3/4^{\prime\prime}$ iron pin found on the grantor's northwest corner;

Thence along the grantor's north line, South 84 degrees 44 minutes East a distance of 1172.38 feet to a 3/4" square iron pin found on the grantor's northeast corner and the east line of Section 30;

Thence along the grantor's east line and the east line of Section 30, South 05 degrees 18 minutes West a distance of 565.23 feet to the place of beginning, containing 12.005 acres, more or less, and subject to the right-of-way of Township Road 367 and all easements of record.

All 5/8" X 30" iron pins with plastic identification caps set are stamped "Seymour & Associates".

The bearings used in the above described tract were based on the east line of Section 30 as bearing South 05 degrees 18 minutes West and are for the determination of angles only.

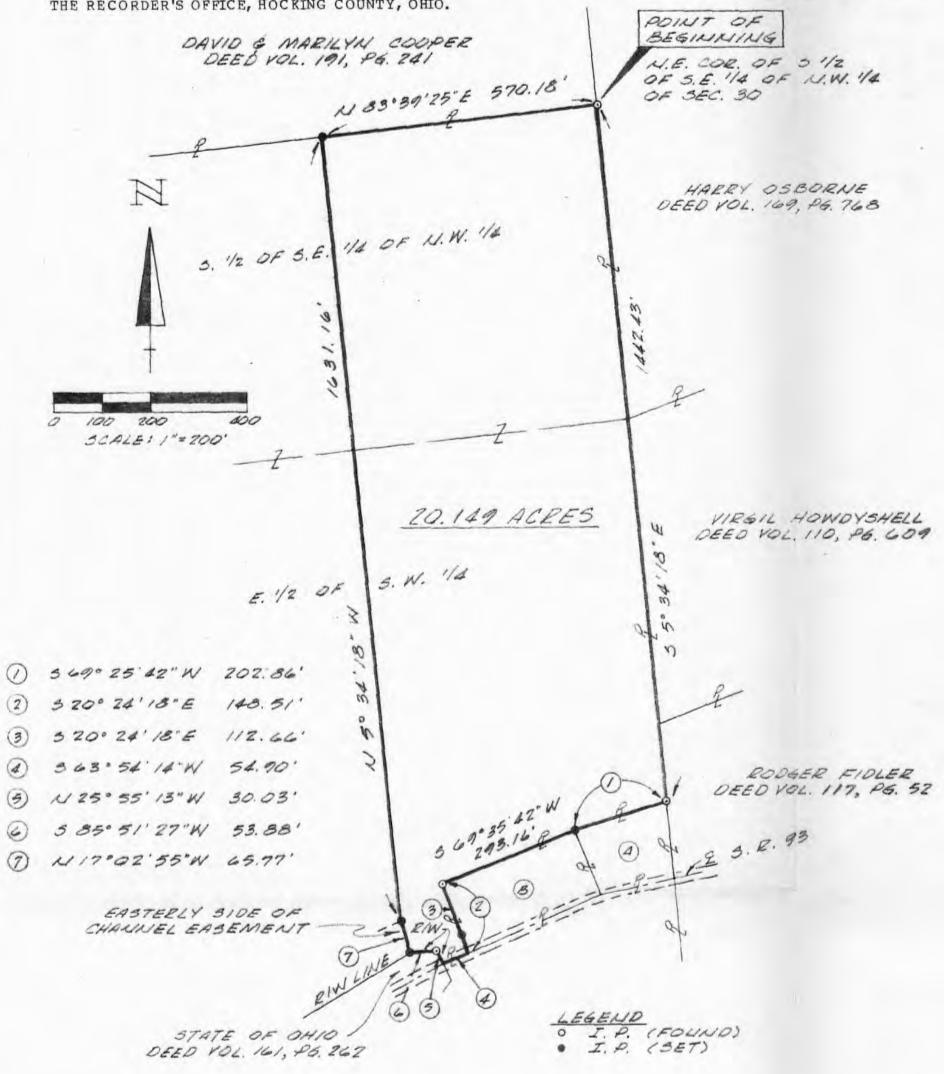
The above described tract was surveyed by George F. Seymour, Ohio Professional Surveyor No. 6044, August 8, 1997.

Approven Mathematically
Hocking County Engineer's office
By LFN Date B-14-77



PLAT OF SURVEY

SITUATED IN THE STATE OF OHIO, COUNTY OF HOCKING, TOWNSHIP OF FALLS GORE AND BEING A PART OF A 126.4198 ACRE PARCEL OF LAND LOCATED IN THE EAST HALF OF THE SOUTHWEST QUARTER AND THE SOUTH HALF OF THE SOUTHEAST QUARTER OF THE NORTHWEST QUARTER OF SECTION 30, TOWNSHIP 14, RANGE 16, CONGRESS LANDS AS CONVEYED TO WAYNE TIMBERLAKE IN DEED VOLUME 183, PAGE 108, ALL RECORDS OF THE RECORDER'S OFFICE, HOCKING COUNTY, OHIO.



A PAUL & DIANE HOYD DEED YOL. 174, PG. 385

B JENNIE HUBER DEED VOL. 156, PG. 554 Approved - Mathematically
Hocking County Engineer's office.

By Date 8-19-85

I hereby certify that this plat was prepared from an actual field survey of the premises in August of 1985 and from existing public records and that said plat correctly shows the limits of the parcel to be conveyed.

This certification was made by me on this 15 day of August, 1985.

The bearing system for this plat is based on the right of way plans for State Route 93, the description for which is recorded in Deed Vol. 161, Pg. 262.

All I.P.'s set are 3/4 inch (inside diameter) iron pipe with plastic identification caps.



Jerry L. Cassell, Registered Surveyor No. 6378

for

VISTA SURVEYING SERVICES, INC. 20525 Buena Vista Rd. Rockbridge, Ohio 43149

DESCRIPTION OF A 20,149 ACRE PARCEL OF LAND

Situated in the State of Ohio, County of Hocking, Township of Falls Gore and being a part of a 126.4198 acre parcel of land located in the east half of the south-west quarter of Section 30 and the south half of the southeast quarter of the north-west quarter of Section 30, Township 14, Range 16, Congress Lands as conveyed to Wayne Timberlake in Deed Vol. 183, Page 108, (hereinafter referred to as "Grantor"), all records of the Recorder's Office, Hocking County, Ohio and being more particularly described as follows:

<u>BEGINNING</u> at an iron pin found, said iron pin being the northeast corner of the south half of the southeast quarter of the northwest quarter of Section 30 and the Grantor's northeasterly property corner;

Thence S 5° 34' 18" E along the easterly line of the south half of the southeast quarter of the northwest quarter of Section 30, the easterly line of the east half of the southwest quarter of Section 30, the Grantor's easterly property line, and the westerly property line of a 10.23 acre parcel of land as conveyed to Harry Osborne in Deed Vol. 169, Page 768, the westerly property line of a 90.00 acre parcel of land as conveyed to Virgil Howdyshell in Deed Vol. 110, Page 609, and the westerly property line of a 2.65 acre parcel of land as conveyed to Rodger Fidler in Deed Vol. 117, Page 52 a distance of 1442.43 feet to an iron pin found, said iron pin being the Grantor's southeasterly property corner, the northeasterly property corner of a 0.629 acre parcel of land as conveyed to Paul and Diane Hoyd in Deed Vol. 174, Page 385, and the southeasterly property corner of the parcel herein described;

Thence S 69° 25' 42" W along the Grantor's southerly property line, and the northerly property line of the aforementioned Hoyd parcel a distance of 202.86 feet to an iron pin set, said iron pin being an angle point in the Grantor's southerly property line, the northwesterly property corner of the aforementioned Hoyd parcel, the northeasterly property corner of a 0.98 acre parcel of land as conveyed to Jennie Huber in Deed Vol. 156, Page 554;

Thence S 69° 35' 42" W continuing along the Grantor's southerly property line and the northerly property line of the aforementioned Huber parcel a distance of 293.16 feet to an iron pin found, said iron pin being an angle point in the Grantor's property line and the northwesterly property corner of the aforementioned Huber parcel;

Thence S 20° 24' 18" E along the Grantor's property line and the westerly property line of the aforementioned Huber parcel a distance of 148.51 feet (passing an iron pin set at 112.66 feet) to a point in the center of State Route 93, the description for which is recorded in Deed Vol. 161, Page 262, said point also being an angle point in the Grantor's property line and the southwesterly property corner of the aforementioned Huber parcel;

Thence S 63° 54' 14" W along the Grantor's property line and the center of the aforementioned State Route 93 a distance of 54.90 feet to a point, said point being an angle point on the Grantor's property line and the intersection of the aforementioned center of State Route 93 with the right of way line of State Route 93 as it crosses same;

Thence N 25° 55' 13" W along the Grantor's property line and the right of way line of the aforementioned State Route 93 a distance of 30.03 feet to an iron pin found, said iron pin being an angle point on the Grantor's property line and the right of way line of the aforementioned State Route 93;

Thence S 85° 51' 27" W along the Grantor's property line and the right of way line of the aforementioned State Route 93 a distance of 53.88 feet to an iron pin set, said iron pin being an angle point in the Grantor's property line and the right of way line of the aforementioned State Route 93;

Thence leaving the Grantor's property line and the right of way line of the aforementioned State Route 93, N 17° 02' 55" W through the Grantor's lands and along the easterly line of a channel easement for the aforementioned State Route 93 a distance of 65.77 feet to an iron pin set, said iron pin being an angle point on the Grantor's property line and the northeasterly corner of the aforementioned channel easement for State Route 93;

Thence N 5° 34' 18" W continuing through the Grantor's lands a distance of

1631.16 feet to an iron pin set, said iron pin being on the northerly line of the south

half of the southeast quarter of the northwest quarter of Section 30 and the Grantor's

northerly property line and the northwesterly property corner of the parcel herein de-

scribed;

Thence N 83° 39' 25" E along the northerly line of the south half of the south-

east quarter of the northwest quarter of Section 30 and the Grantor's northerly prop-

erty line a distance of 570.18 feet to the point of beginning, containing 20.149 acres,

more or less, and subject to all legal easements and rights of way of record.

The bearing system for this description is based on the right of way plans for

State Route 93, the description for which is recorded in Deed Vol. 161, Page 262.

All iron pins set are 3/4 inch (inside diameter) iron pipe with plastic identifica-

tion caps.

This description was prepared on August 16, 1985 by Jerry L. Cassell, Registered

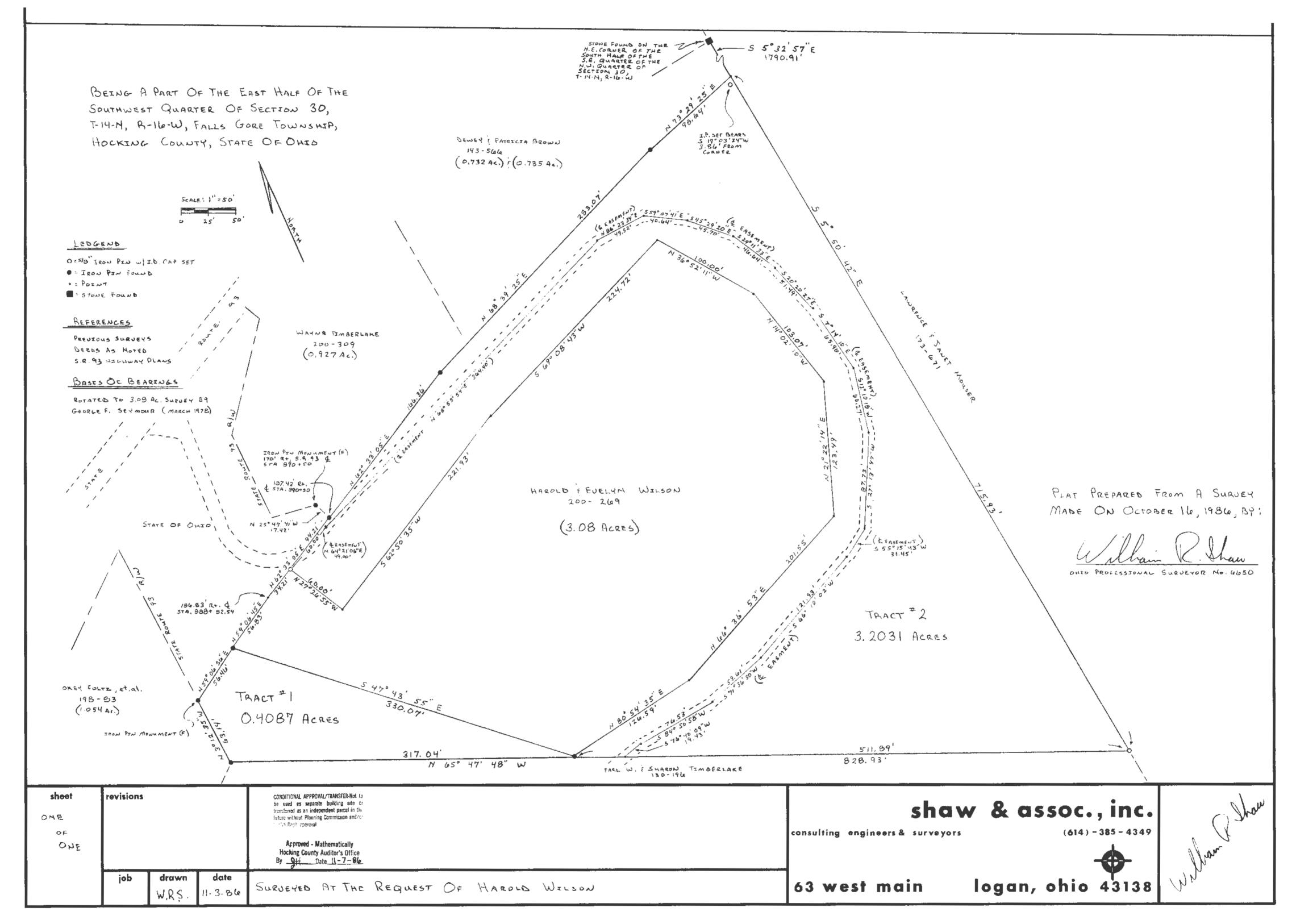
Surveyor No. 6378 and is based on an actual field survey and existing public records.

Approved - Mathematically

Hocking County Engineer's office

By A-5m Date B-19-85

BEING THE NWILL OF THE NWILL OF SEC. 30, FALLS GORE TUP, T-IAN, R-16W, PARTY OF THE EX OF THE SEVA OF SEL 24, MARSON TUR, T-154, R-174, MOUSING FOR AND THE SWILL OF SEC. 19, MOUSIN CREEK TUR. T-IAN, R-16W, PERRY CO., OHSO MORE CETED BEATERIOS NOE PLACE ON THE RIST LEVE OF THE MY'N OF THE LIE MI MYEDS VOL. 139, PC, 179 5. NE COR. OF THE SELA XL89° 39 28 E OF SEC. 24 THISH, B-ITW LOAT. DA C. E.E. BUTTER YOL. IK. T. LIA 1 35 AL 26 E 433.06 14.1325 ACRES # NO 55 20 5 1 (ST. DF VOL. A3, R. MO) 155.15 SEE DEGLETION SEL 24 MARION XL28 AT 29 W 550° 31 19'W Liab JL22" 15 22" W SEC. 19, MOUDAY CREEK YUR. TE. 93.01 (55"11" ON W 1621,14,18,M 399.21 450.31 1420'02'AI'W 589°04'40" E 589° 42 28 E 2358.86 1000 M. EMI ADDOCEMENTES VOL: 93, 96, 190 NO ACREAGE J. KS. WAGONESE NO DESCRIPTION VOL. 187, PE. 961 70.6811 Ac. (SEC. A , MOUDAY COSER TW9.) SWIL OF THE SWIA NO PESCRIPTION MICH PO'PBIX 100.00 C. Survice VOL. 128, 80.34 SE CUZ. SEL. SWCOR, SEC. A 24. THISM, RATIN WESTER STATE (3K) BEARS 50"55 30"W 2.51 FT. FROM COR.) 300,00 2358,37 168 "AB 32" W X(89°)6,53E 337.62 949.74 2(81°)6 53/E JOTI AL 1.559aA 05232 LEW COZ. SEC. 30. SEE OTHER T-IAN, Q-XW SURVET SEE OTHER SURVEY 9. MYERS 51.5393 Ac. J. ES. WALLER SP. P(TO A WIN LE STEWARD YOL: 151, 52, 243 20.4208 Ac. MWY OF SEC. 30, THA, R-KW) XL24 20 35 W (02, val. 19, 96, 611) 126.17 SEE OTHER SURVEY MIEM ASSOCIALES VOL. 193, 92.190 XL24°20 35 W 1126,00,50,M 109.93 6 2632 25 29 W 116.08 1135 4000 WY 335.67 (sens 11000) X 38 12 09 W 0 = 42 soon Par (3) W/ 50 CAP [& SMILE MONUPLEME (PD) DLAA" IS ON W W ZA ZA PELL & · " subsul 9524 (asp.) A A A P EXERTIME FRANCE 589 59, 32 W 2358.65 SW COR. OF THE MW/ DE COR OF ME QEFERENCES OF THE MANY OF SELL TO, メライリア しり ようろ T- 44, Q-16W OF 550 30 COLUMN TAX PLATS SUEVEYS OF DECORD D. 63. LYND 1880 PLAT PAROSOS YOUNG, R. DE Holding County Engineer's cities DEEDS (AS MOLES) 1 14.1325AL- Treet MICHAEL P PLAT PREPARED FROM SIELEY MADE BERRY MARCH M, 1993, BY: 5-6803



William R. Shaw & Associates, Inc.

CONSULTING ENGINEERS & SURVEYORS WILLIAM R. SHAW, P.E., P.S.

63 WEST MAIN STREET LOGAN OHIO 43138 (614) 385-4349

Description of Survey for Harold Wilson

TRACT #1

Being a part of the tract of land last transferred to Earl W. and Sharon Timberlake as recorded in Deed Book 130 at page 196, Hocking County Recorder's Office, said tract being a part of the east half of the southwest quarter of Section 30, T14N, R16W, Falls Gore Township, Hocking County, State of Ohio, and being more particularly described as follows:

Beginning at a point on the east line of the west half of Section 30, T14N, R16W, from which a stone found on the northeast corner of the south half of the southeast quarter of the northwest quarter bears North 5° 32' 57" West a distance of 1790.91 feet. said point being referenced by a 5/8" iron pin with I.D. cap set which bears South 19° 03' 24" West a distance of 3.86 feet;

Thence with the east line of the west half of said section, South 5° 50' 42" East a distance of 715.93 feet to a 5/8" iron pin with I.D. cap set;

Thence North 65° 47' 48" West a distance of 511.89 feet to an iron pin found at the southwest corner of a 3.08 acre tract recorded in Deed Book 200 at page 269:

Thence with the south, east and north lines of said 3.08 acre tract, the following eight courses:

- 1) North 80° 54' 35" East a distance of 126.59 feet to a point, 2) North 66° 36° 53" East a distance of 201.55 feet to a point, 3) North 21° 22' 14" East a distance of 123.49 feet to a point,

- 4) North 14° 02' 10" West a distance of 103.07 feet to a point,
- 5) North 36° 52' 11" West a distance of 100.00 feet to a point,

- 6) South 69° 08' 43" West a distance of 224.72 feet to a point, 7) South 62° 50' 35" West a distance of 221.93 feet to a point, and 8) North 27° 26' 55" West a distance of 60.00 feet to a 5/8" iron pin with I.D. cap set on the south right of way of State Route 93;

Thence with the right of way of said road, North 62° 33' 05" East a distance of 60.00 feet to an iron pin found at the southwest corner of a 0.927 acre tract recorded in Deed Book 200 at page 309, an iron pin monument found 170 feet right of State Route 93 center-line station 890+50 bears North 25° 47° 41" West a distance of 17.42 feet:

Thence with the south lines of said 0.927 acre tract and a 0.732 acre and 0.735 acre tracts recorded in Deed Book 143 at page 566, the following three courses:

- 1) North 62° 33' 05" East a distance of 166.36 feet to an iron pin found,
- 2) North 68° 39° 25" East a distance of 283.07 feet to an iron pin found, and
- 3) North 73° 29' 25" East a distance of 98.64 feet to the place of

(continued)

beginning, containing 3.2031 acres, more or less, subject to all easements of record.

The bearings used were rotated to a 3.08 acre survey by George F. Seymour on March, 1978, and are to be used for the determination of angles only.

The above description was prepared from a survey made on October 16th, 1986, by William R. Shaw, Ohio Professional Surveyor No. 6650.

TRACT #2

Being a part of the tract of land last transferred to Earl W. and Sharon Timberlake as recorded in Deed Book 130 at page 196, Hocking County Recorder's Office, said tract being a part of the east half of the southwest quarter of Section 30, T14N, R16W, Falls Gore Township, Hocking County, State of Ohio, and being more particularly described as follows:

Beginning for reference at a stone found on the northeast corner of the south half of the southeast quarter of the northwest quarter of Section 30, T14N, R16W;

Thence with the east line of the west half of said section, South 5° 32' 57" East a distance of 1790.91 feet to a point;

Thence South 73° 29' 25" West a distance of 98.64 feet to an iron pin found;

Thence South 68° 39' 25" West a distance of 283.07 feet to an iron pin found;

Thence South 62° 33' 05West, passing an iron pin found at 166.36 feet, and 5/8% ironipin with 1206.cap set at 226.36 feet, going a total distance of 260.57 feet to a point;

Thence South 59° 06' 45" West a distance of 56.83 feet to an iron pin found at the northwest corner of a 3.08 acre tract recorded in Deed Book 200 at page 269, said iron pin also being on the south right of way of State Route 93, and being the principal place of beginning for the tract herein described;

Thence leaving the road right of way, and with the west line of said 3.08 acre tract, South 47° 43' 55" East a distance of 330.07 feet to an iron pin found at the southwest corner of said 3.08 acre tract;

Thence North 65° 47° 48" West a distance of 317.04 feet to an iron pin found at the southeast corner of a 1.054 acre tract recorded in Deed Book 198 at page 83;

Thence with the east line of said 1.054 acre tract, North 3° 12' 35" West a distance of 63.14 feet to an iron pin found on the State Route 93 right of way;

Thence with the right of way of said road, North 59° 06° 36" East a distance of 56.46 feet to the principal place of beginning,

containing 0.4087 acres, more or less, subject to all easements of record.

The bearings used were rotated to a 3.08 acre survey by George F. Seymour on March, 1978, and are to be used for the determination of angles only.

The above description was prepared from a survey made on October 16th, 1986, by William R. Shaw, Ohio Professional Surveyor No. 6650.

Centerline Description of a 60.00 Foot Wide Easement for Ingress and Egress:

Beginning at a 5/8" iron pin with I.D. cap set on the southerly right of way of State Route 93 at the northwest corner of the above described 3.2031 acre tract, also being the northerly corner of the 3.08 acre tract recorded in Deed Book 200 at page 269;

Thence with the centerline of an existing private roadway, the following fifteen courses:

- 1) North 64° 21° 06" East a distance of 49.00 feet to a point,
- 2) North 68° 55' 54" East a distance of 364.40 feet to a point,
- 3) North 86° 23' 34" East a distance of 49.52 feet to a point,
- 4) South 59° 07' 41" East a distance of 40.64 feet to a point,
- 5) South 45° 29° 20" East a distance of 45.70 feet to a point, 6) South 29° 11° 33" East a distance of 46.64 feet to a point,
- 7) South 20° 20' 27" East a distance of 51.49 feet to a point,
- 8) South 7° 14' 10" East a distance of 65.96 feet to a point,
- 9) South 12° 10' 18" West a distance of 60.27 feet to a point, 10) South 27° 13' 47" West a distance of 87.73 feet to a point,

- 11) South 55° 15' 43" West a distance of 31.45 feet to a point, 12) South 66° 10' 02" West a distance of 121.93 feet to a point, 13) South 71° 36' 30" West a distance of 59.61 feet to a point,
- 14) South 84° 50' 58" West a distance of 76.53 feet to a point, and
- 15) South 76° 40' 09" West a distance of 19.43 feet to a point on the previously described 3.2031 acre tract, said point being the terminus of the centerline herein described.

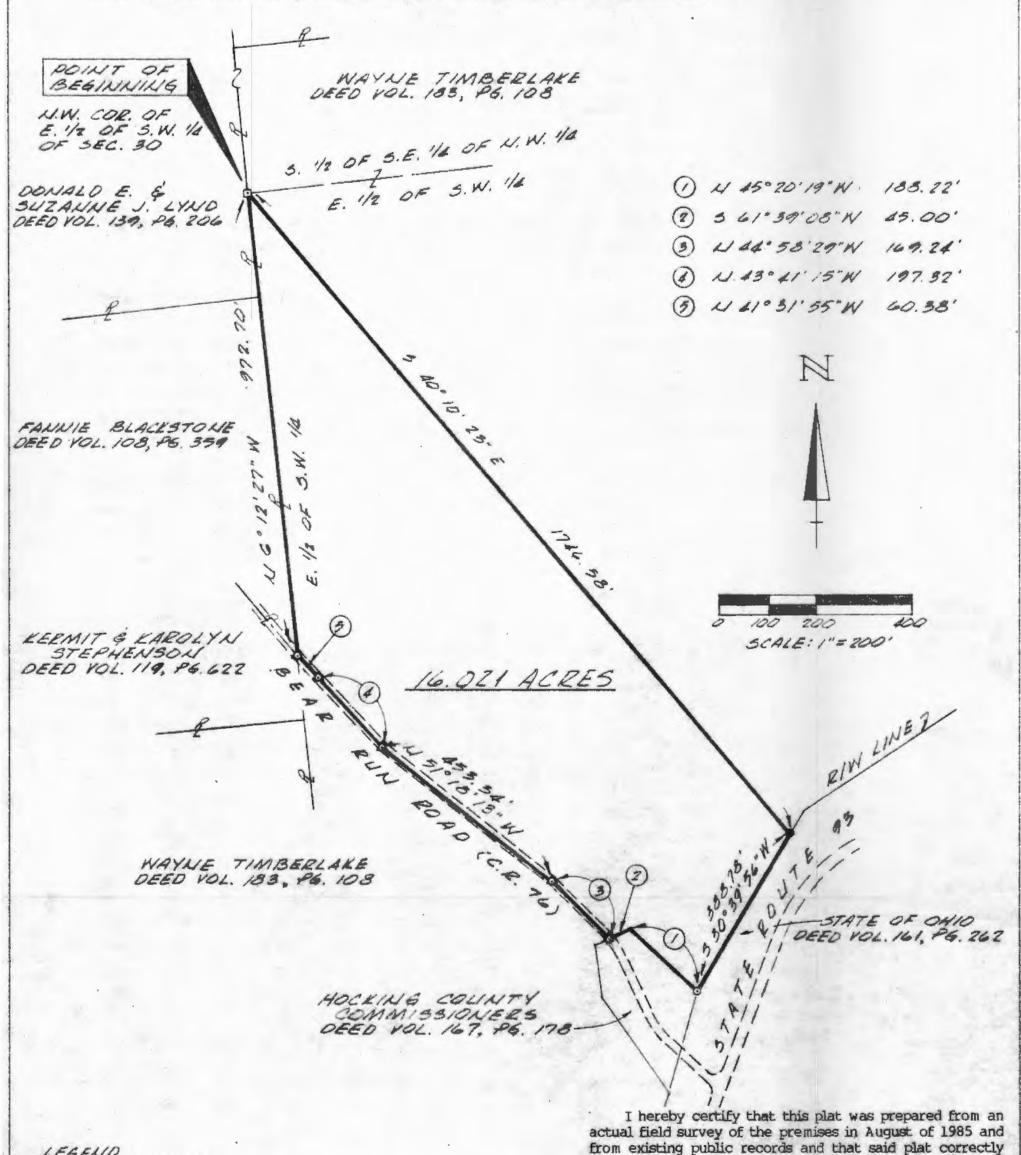
Approved - Mathematically Hocking County Auditor's Office
By Date 11-7-86

CONDITIONAL APPROVALITRANSFER-Not to be used as separate building site or transferred as an independent parcel in the future without Planning Commission and/cr hoolth Dept. approval.

William R. Show

PLAT OF SURVEY

SITUATED IN THE STATE OF OHIO, COUNTY OF HOCKING, TOWNSHIP OF FALLS GORE AND BEING A PART OF A 126.4198 ACRE PARCEL OF LAND LOCATED IN THE EAST HALF OF THE SOUTHWEST QUARTER OF SECTION 30, TOWNSHIP 14, RANGE 16, CONGRESS LANDS AS CONVEYED TO WAYNE TIMBERLAKE IN DEED VOLUME 183, PAGE 198, ALL RECORDS OF THE RECORDER'S OFFICE, HOCKING COUNTY, OHIO.



The bearing system for this plat is based on the right of way plans for State Route 93, the description for which is recorded in Deed Vol. 161, Pg. 262.

All I.P.'s set are 3/4 inch (inside diameter) iron pipe with plastic identification caps.

> Approved - Mathematically Hocking County Engineer's offic By Au-500 Date 8-19-85

(FOLIND)

STONE (FOUND)

(SET) NAIL (FOUND)

This certification was made by me on this 15 day

shows the limits of the parcel to be conveyed.

of AUGUST, 1985.

Walterstreet to Walter OF

CASSELL

PVEY

Proposition of the Parket

6

S-6378 40!

Jerry L. Cassell, Registered Surveyor No. 6378 for

VISTA SURVEYING SERVICES, INC. 20525 Buena Vista Rd. Rockbridge, Ohio 43149

DESCRIPTION OF A 16.021 ACRE PARCEL OF LAND

Situated in the State of Ohio, County of Hocking, Township of Falls Gore and being a part of a 126.4198 acre parcel of land located in the east half of the south-west quarter of Section 30, Township 14, Range 16, Congress Lands as conveyed to Wayne Timberlake in Deed Vol. 183, Page 108, (hereinafter referred to as "Grantor"), all records of the Recorder's Office, Hocking County, Ohio and being more particularly described as follows:

BEGINNING at a stone, said stone being the northwest corner of the east half of the southwest quarter of Section 30, on the the Grantor's westerly property line, and the most northerly point of the parcel herein described;

Thence S 40° 10' 23" E through the Grantor's lands a distance of 1746. 58 feet to an iron pin set, said iron pin being on the southerly property line of the Grantor, the northerly right of way line of State Route 93 as conveyed to the State of Ohio in Ded Vol. 161, Page 262 and the most easterly point of the parcel herein described;

Thence S 30° 39' 56" W along the Grantor's southerly property line and the northerly right of way line of the aforementioned State Route 93 a distance of 388.78 feet to an iron pin found, said iron pin being a corner of the Grantor's parcel, an angle pont in the northerly right of way line of the aforementioned State Route 93 and the eastely most corner of a 0.88 acre parcel of land as conveyed for right of way purposes for Bear Run Road (County Road 76) to the Hocking County Commissioners in Deed Vol. 167, Page 178;

Thence N 45° 20' 19" W along the Grantor's property line and the right of way line of the aforementioned Bear Run Road a distance of 188.22 feet to a point, said point being an angle point in the Grantor's property line and right of way line of the aforementioned Bear Run Road;

Thence S 61° 39' 08" W along the Grantor's property line and the right of way line of the aforementioned Bear Run Road a distance of 45.00 feet to a "P.K." nail found, said nail being an angle point in the Grantor's property line and right of way line of the aforementioned Bear Run Road and in the center of Bear Run Road;

Thence with the center of the aforementioned Bear Run Road and through the Grantor's lands the following four (4) courses:

N 44° 58' 29" W a distance of 169.24 feet to a "P.K." nail found;

N 51° 18' 13" W a distance of 453.34 feet to a "P.K." nail found;

N 43° 41' 15" W a distance of 197.32 feet to a "P.K." nail found;

N 41° 31' 55" W a distance of 60.38 feet to a "P.K." nail found, said nail being on the Grantor's westerly property line, in the center of the aforementioned Bear Run Road, and a corner of a 1.96 acre parcel of land as conveyed to Kermit and Karolyn Stephenson in Deed Vol. 119, Page 622;

Thence N 6° 12' 27" W along the westerly line of the east half of the southwest quarter of Section 30, the Grantor's westerly property line, and the easterly property line of a 22.64 acre parcel of land as conveyed to Fannie Blackstone in Deed Vol. 108, Page 359 and the easterly property line of a 70.799 acre parcel of land as conveyed to Donald E. and Suzanne J. Lynd in Deed Vol. 139, Page 206 a distance of 972.70 feet to the point of beginning, containing 16.021 acres, more or less, and subject to all legal easements and rights of way of record.

The bearing system for this description is based on the right of way plans for State Route 93, the description for which is recorded in Deed Vol. 161, Page 262.

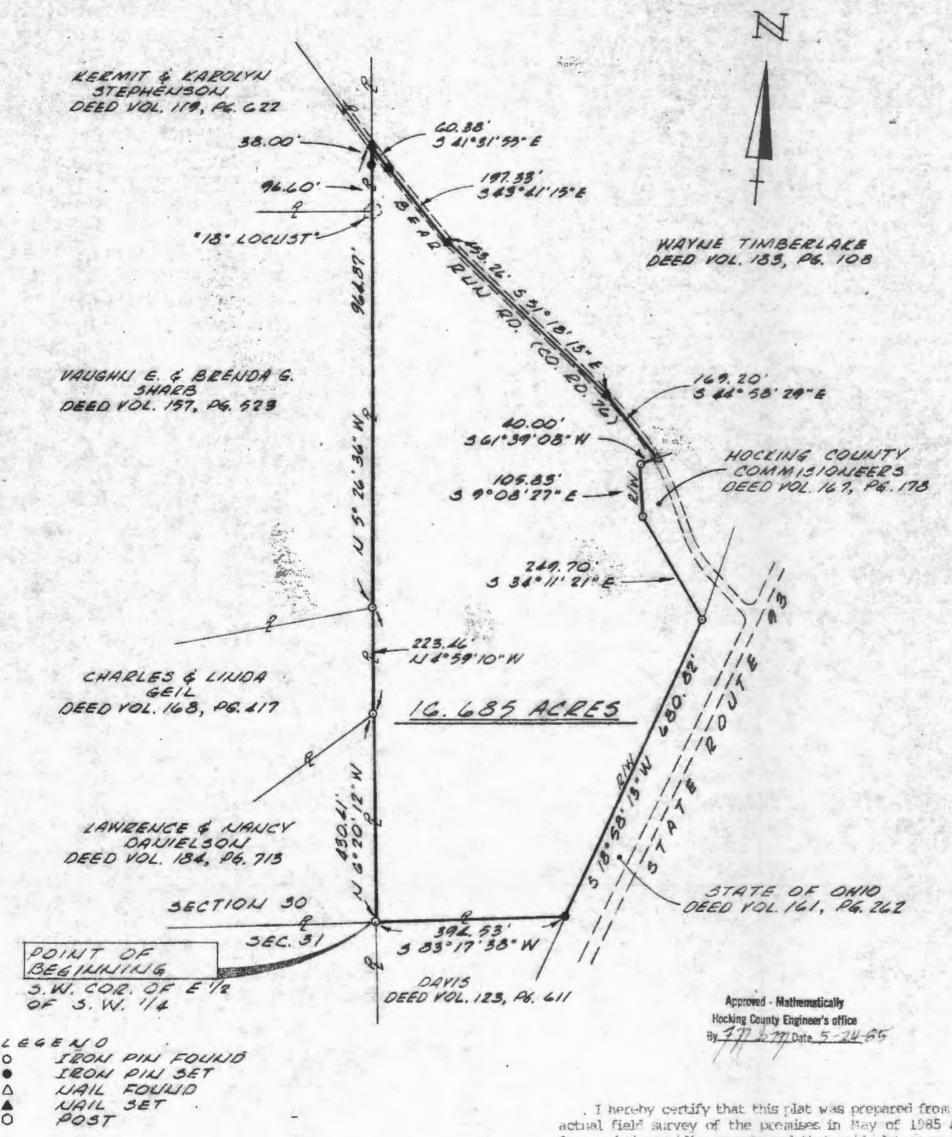
All iron pins set are 3/4 inch (inside diameter) iron pipe with plastic identification caps.

This description was prepared on August 16, 1985 by Jerry L. Cassell, Registered Surveyor No. 6378 and is based on an actual field survey and existing public records.

Approved - Mathematically
Hocking County Engineer's office
By 5 5 Date 6-17-85

PLAT OF SURVEY

SITUATED IN THE STATE OF CHIO, COUNTY OF HOCKING, TOWNSHIP OF FALLS COPP AND BEING A PART OF A 126,4198 ACRE PARCEL OF LAND LOCATED BY THE FAST HALF OF THE SOUTHWEST QUARTER OF SECTION. 30, TOWNSHIP 14, RANGE 16, CONGRESS LANDS AS CONVEYED TO WAYNE TIMBEPLAKE IN DEED VOLUME 183, PAGE 188, ALL RECORDS OF THE RECORDER'S OFFICE, HOCKING COUNTY, DITO.



The bearing system for this plat is based on the right of way plans for State Route 93, the parcel; for which are recorded in Deed Vol. 161, Pg. 262 and Deed

200 3CALE: 1"= 200

All I.P.'s set are 3/4 inch (inside diameter) iron ploe with plastic identification caps.

0

Δ 0

Vol. 167, Pg. 178.

L. CASSELL 5-6378 4

A.VEY

Action of the State of the Paris,

. I hereby certify that this plat was prepared from an actual field survey of the premises in May of 1985 and from existing public records and that said plat correctly shows the limits of the parcel to be conveyed.

This certification was made by me on this 2320 day of MAY , 1985.

Jerry L. Cassell, Pegistered Surveyor No. 6378

for

VISTA SURVEYING SERVICES, INC.

20525 Buena Vista Pd. Pockbridge, Ohio 43149

DESCRIPTION OF A 16.685 ACRE PARCEL OF LAND

Situated in the State of Ohio, County of Hocking, Township of Falls Gore and being a part of a 126,4198 acre parcel of land located in the east half of the south-west quarter of Section 30, Township 14, Range 16, Congress Lands as conveyed to Wayne Timberlake in Deed Vol. 183, Page 108, (hereinafter referred to as "Grantor"), all records of the Recorder's Office, Hocking County, Ohio and being more particularly described as follows:

BEGINNING at a post at the southwest corner of the east half of the southwest quarter of Section 30, said post being the Grantor's southwesterly property corner, the northwesterly property corner of a 4.18 acre parcel of land as conveyed to Davis in Deed Vol. 123, Page 611, the southeasterly property corner of a 5.123 acre parcel of land as conveyed to Lawrence and Nancy Danielson in Deed Vol. 184, Page 713, and the southwesterly property corner of the parcel herein described;

Thence N 6° 20' 12" W along the Grantor's westerly property line and the easterly property line of the aforementioned Danielson parcel a distance of 430.41 feet to an iron pin found, said iron pin being the northeasterly property corner of the aforementioned Danielson parcel and the southeasterly property corner of a 5.543 acre parcel of land as conveyed to Charles and Linda Geil in Deed Vol. 168, Page 417;

Thence N 4° 59' 10" W continuing along the Grantor's westerly property line and along the easterly property line of the aforementioned Geil parcel a distance of 223.46 feet to an iron pin found, said iron pin being the northeasterly property corner of the aforementioned Geil parcel and the southeasterly property corner of a 20.01 acre parcel of land as conveyed to Vaughn E. and Brenda G. Sharb in Deed Vol. 157, Page 523;

Thence N 5° 26' 36" W continuing along the Grantor's westerly property line, the easterly property line of the aforementioned Sharb parcel, and the easterly property line of a 0.71 acre parcel of land as conveyed to Kermit and Karolyn Stephenson in need Vol. 119, Page 622 a distance of 964.87 feet (passing an '18" Locust tree' at 830.27 feet and an iron pin set 926.56 feet) to a nail set in the center of Bear Run Road (County Road 76), said nail being on the Grantor's westerly property line and an easterly property corner of the aforementioned Stephenson parcel;

Thence with the center of the aforementioned Bear Run Road and through the Grantor's lands the following four (4) courses:

S 41° 31' 55" E a distance of 60.38 feet to a nail set;

S 43° 41' 15" D a distance of 197.33 feet to a nail set;

S 51° 18' 13" E a distance of 453,26 feet to a nail set;

S 44° 58' 29" E a distance of 169.20 feet to a nail found;

Thence leaving the center of the aforementioned Bear Run Road S 61° 39' 08" W along the Grantor's property line and the right of way line of the aforementioned Bear Run Road as conveyed to the Hocking County Commissioneers in Deed Vol. 167, Page 178 a distance of 40.00 feet to an iron pin found;

Thence S 9° 08' 27" E continuing along the Grantor's property line and the west-erly right of way line of the aforementioned Bear Run Road a distance of 105.83 feet to an iron pin found;

Thence S 34° 11' 21" E continuing along the Grantor's property line and the aforementioned westerly right of way line a distance of 249.70 feet to an iron pin found;

Thence S 18° 58' 13" W continuing along the Grantor's property line and along the westerly right of way line of State Route 93 as conveyed to the State of Ohio in Deed Vol. 161, page 262 a distance of 680.82 feet to an iron pin set, said iron pin being on the Grantor's southerly property line and the northerly property line of the aforementioned Davis parcel;

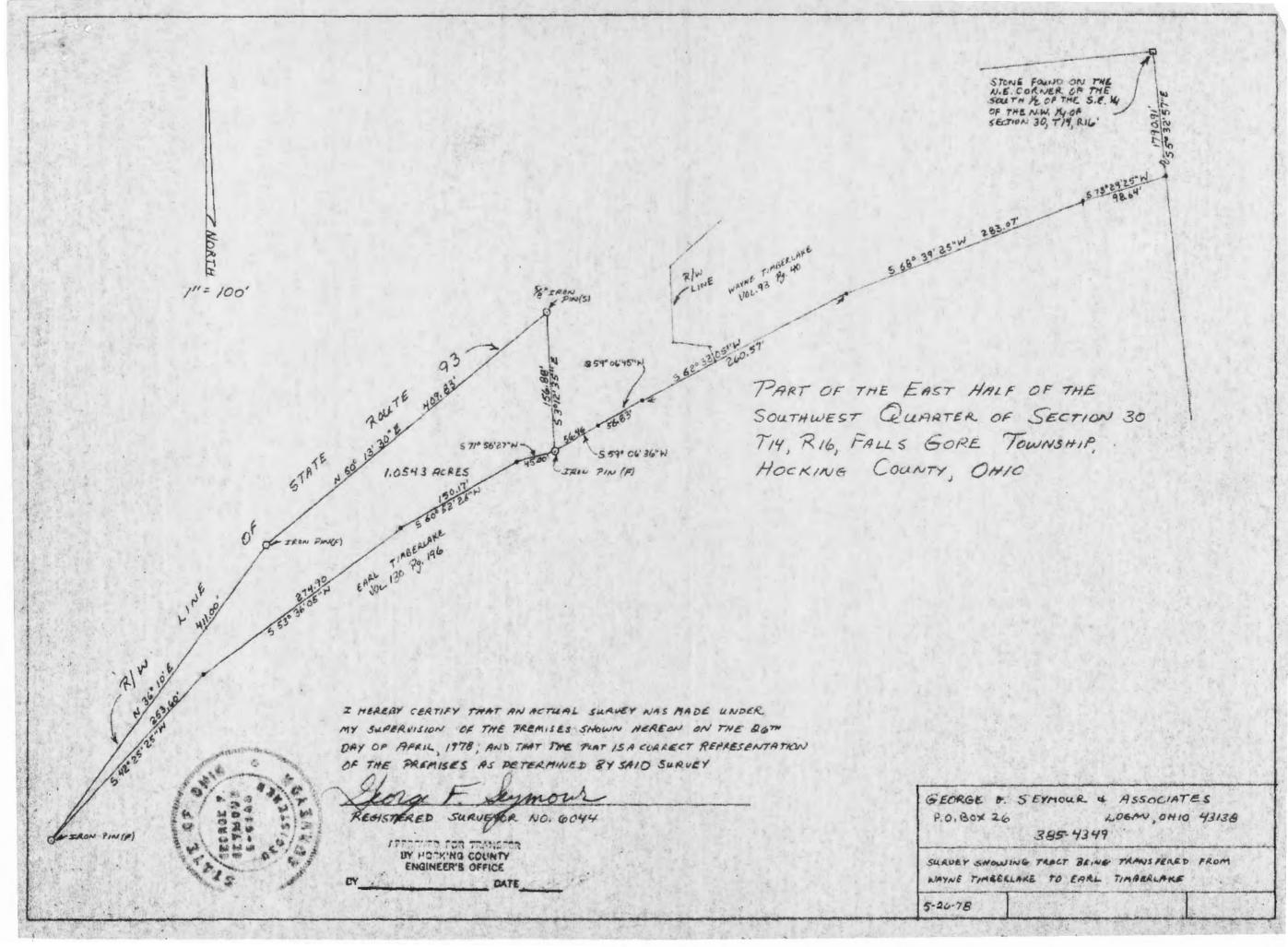
Thence S 83° 17' 38" W along the Grantor's southerly property line and the northerly property line of the aforementioned Davis parcel a distance of 394.53 feet to the point of beginning, containing 16.685 acres, more or less, and subject to all legal easements and rights of way of record.

The bearing system for this description is based on the right of way plans for State Route 93, the parcels for which are recorded in Deed Vol. 161, Page 262 and Deed Vol. 167, Page 178.

All iron pins set are 3/4 inch (inside diameter) iron pipe with plastic identification caps.

This description was prepared on May 23, 1985 by Jerry L. Cassell, Registered Surveyor No. 6378 and is based on an actual field survey and existing public records.

Approved - Mathematically
Hocking County Engineer's office
By 77 A27 Date 5-24-85



P. O. Box 26

GEORGE F. SEYMOUR & ASSOCIATES Engineering, Surveying & Mapping Service Logan, Ohio 43138

Phone: 614/385-4349

Description of Tract being transfered to Earl Timberlake

Being a part of the east half of the Southwest Quarter of Section 30, T14N, R16W, Falls Gore Township, Hocking County, State of Ohio, and more particularly described as follows:

Beginning, for reference, at a stone found on the northeast corner of the South Half of the Southeast Quarter of the Northwest Quarter of Section 30, T14N, R16W;

Thence with the east line of the west half of Section 30, South 50 32' 57" East a distance of 1790.91 feet to a point;

Thence leaving said east line, South 73° 29' 25" West a distance of 98.64 feet to a point;

Thence South 68° 39' 25" West a distance of 283.07 feet to a point; Thence South 62° 33' 05" West a distance of 260.57 feet to a point on the south right of way line of State Route 93;

Thence South 59° 06' 45" West a distance of 56.83 feet to a point on said south right of way line;

Thence South 59° 06' 36" West a distance of 56.46 feet to an iron pin found marking a corner to said right of way line, said iron pin being the principal place of beginning of the tract herein described;

Thence leaving said right of way line, South 71° 56' 27" West a distance of 45.00 feet to a point;

Thence South 60° 52' 26" West a distance of 150.17 feet to a point;

Thence South 53° 36' 05" West a distance of 274.90 feet to a point; Thence South 42° 25' 25" West a distance of 253.60 feet to a point

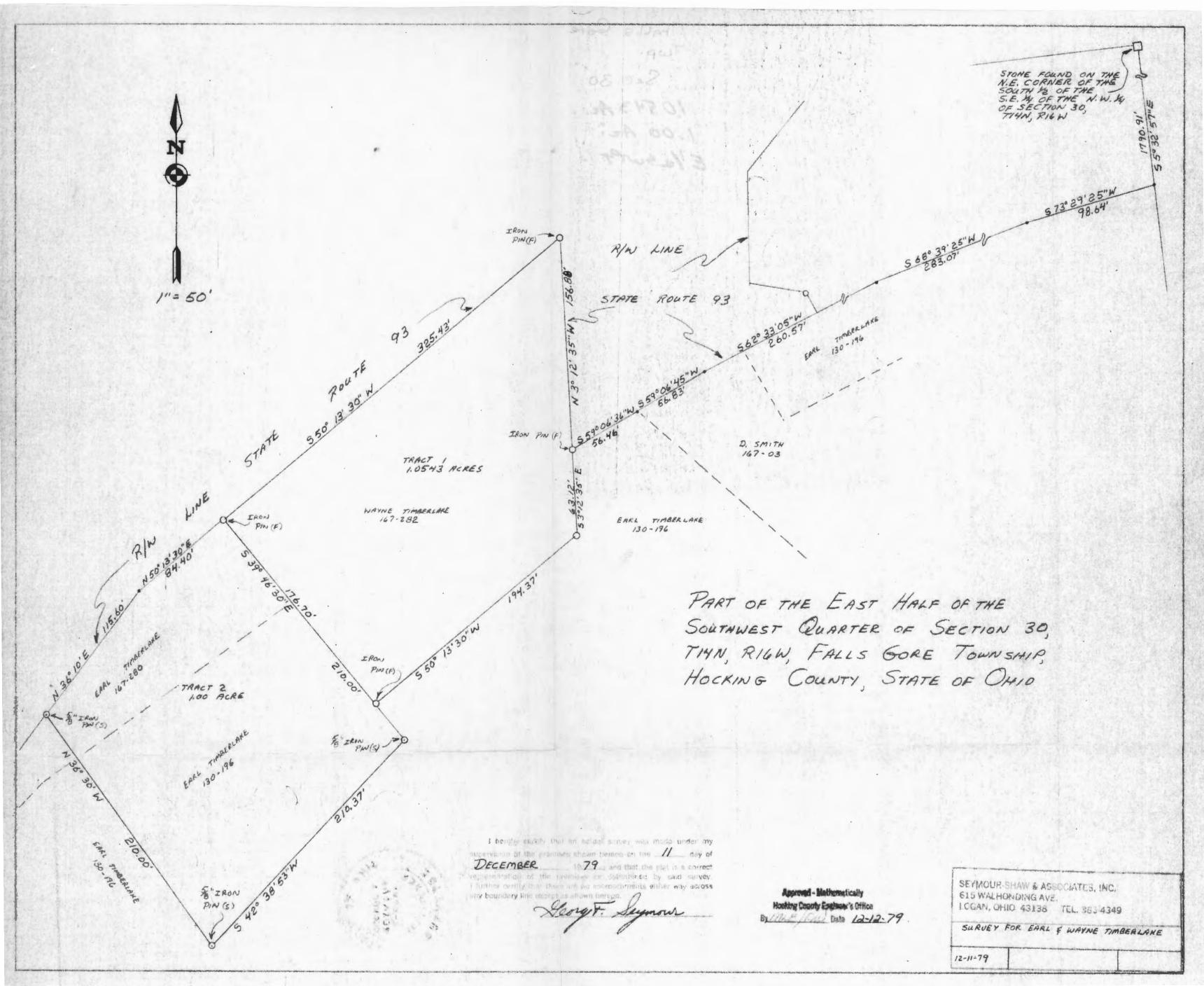
on the south right of way line of State Route 93;

Thence with said right of way line the following three courses:

- (1) North 36° 10' East a distance of 411.00 feet to an iron pin,
- (2) North 50° 13' 30" East a distance of 409.83 feet to a 5/8" iron pin,
- (3) South 3° 12' 35" East a distance of 156.88 feet to the principal place of beginning, containing 1.0543 acres, more or less.

The above described tract was surveyed by George F. Seymour, Ohio Registered Surveyor No. 6044, April 26, 1978.

AFPROVED FOR TRANSFER BY HOCKING COUNTY ENGINEER'S OFFICE



Seymour-Shaw & Associates, Inc.

Consulting Engineers & Surveyors

WILLIAM R. SHAW, P.E. GEORGE F. SEYMOUR, P.S. PHONE 614 - 385-4349 615 WALHONDING AVE. LOGAN, OHIO 43138

Description of Survey for Earl Timberlake

Being a part of the east half of the southwest quarter of Section 30, T14N, R16W, Falls Gore Township, Hocking County, State of Ohio, and more particularly described as follows:

Beginning, for reference, at a stone found on the northeast corner of the south half of the southeast quarter of the north-west quarter of Section 30, T14N, R16W;

Thence with the east line of said west half of Section 30, South 5° 32' 57" East a distance of 1790.91 feet to a point;

Thence leaving said east line, South 73° 29' 25" West a distance of 98.64 feet to a point;

Thence South 68° 39' 25" West a distance of 283.07 feet to a point;

Thence South 62° 33' 05" West a distance of 260.57 feet to a point; on the southerly right of way line of State Route 93;

Thence South 59° 06' 45" West a distance of 56.83 feet to a point on said right of way line;

Thence South 59° 06' 36" West a distance of 56.46 feet to an iron pin found marking the corner of said right of way line said iron pin also being on the east line of a 1.05 acre tract as recorded in Deed Book 167 at page 282, Hocking County Pecorder's Office;

Thence continuing with said right of way line and the east line of said 1.05 acre tract, North 3° 12' 35" West a distance of 156.88 feet to a 5/8" iron pin;

Thence continuing with said right of way line and with the north line of said 1.05 acre tract, South 50° 13' 30" West a distance of 325.43 feet to a 5/8" iron pin found on the northwest corner of said 1.05 acre tract said iron pin being the principal place of beginning of the tract herein described;

Thence leaving said right of way line and with the west line of said 1.05 acre tract, South 30° 46' 30" East, passing through a 5/8" iron pin found on the southwest corner of said 1.05 acre tract at 176.70 feet, going a total distance of 210.00 feet to a 5/8" iron pin corner;

Thence South 42° 38' 53" West a distance of 210.37 feet to a 5/8" iron pin corner;

Thence North 36° 30' West a distance of 210.00 feet to a 5/8" iron pin set on the southerly right of way line of State Poute 93;

Thence with said right of way line, North 36° 10' East a distance of 115.60 feet to a point;

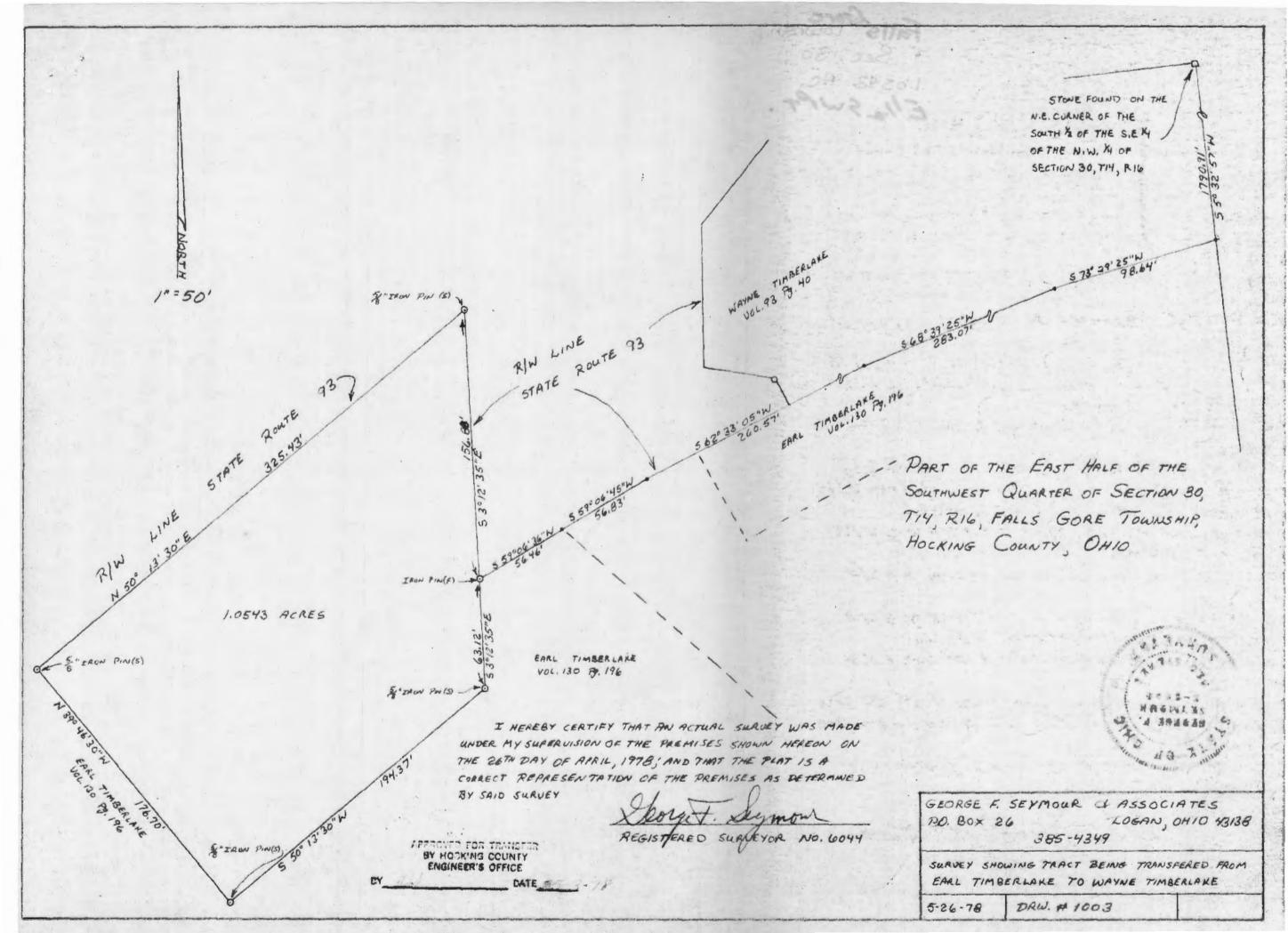
Thence continuing with said right of way line, North 50° 13' 30" East a distance of 84.40 feet to the principal place of beginning, containing 1.00 acre, more or less.

The above described tract was surveyed by George F. Seymour, Ohio Registered Surveyor No. 6044, December 11, 1979.

Approved - Mathematically
Hocking County Engineer's Office

Stands Date 12-12-79

Sloy F. Symour



GEORGE F. SEYMOUR & ASSOCIATES Engineering, Surveying & Mapping Service Logan, Ohio 43138

Phone: 614/385-4349

Description of Tract being transfered to Wayne Timberlake

Being a part of the east half of the Southwest Quarter of Section 30, T14N, R16W, Falls Township, Hocking County, State of Ohio and more particularly described as follows:

Beginning, for reference, at a stone found on the northeast corner of the South Half of the Southeast Quarter of the Northwest Quarter of Section 30, T14N, R16W;

Thence with the east line of the west half of Section 30, South 5° 32' 57" East a distance of 1790.91 feet to a point;

Thence leaving said east line, South 73° 29' 25" West a distance of 98.64 feet to a point;

Thence South 68° 39' 25" West a distance of 283.07 feet to a point; Thence South 62° 33' 05" West a distance of 260.57 feet to a point on the south right of way line of State Route 93;

Thence South 59° 06' 45" West a distance of 56.83 feet to a point on said right of way line;

Thence South 59° 06' 36" West a distance of 56.46 feet to an iron pin found marking a corner to said right of way line, said iron pin being the principal place of beginning of the tract herein described;

Thence leaving said right of way line, South 3° 12' 35" East a distance of 63.12 feet to a 5/8" iron pin;

Thence South 50° 13' 30" West a distance of 194.37 feet to a 5/8" iron pin;

Thence North 39° 46' 30" West a distance of 176.70 feet to a 5/8" iron pin set on the south right of way line of State Route 93;

Thence with said right of way line, North 50° 13' 30" East a distance of 325.43 feet to a 5/8" iron pin;

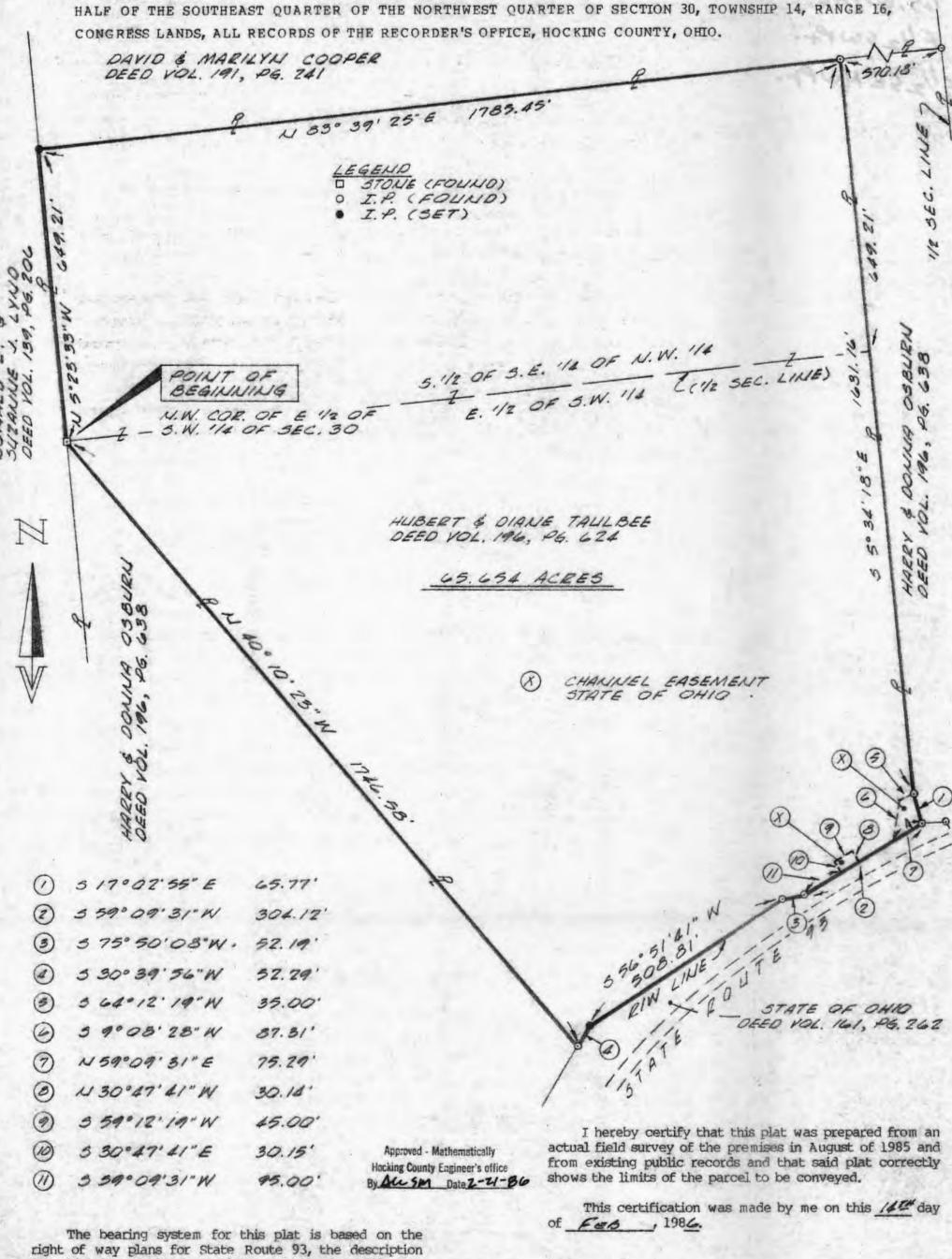
Thence continuing with said right of way line, South 3° 12' 35" East a distance of 156.86 feet to the principal place of beginning, containing 1.0543 acres, more or less.

The above described tract was surveyed by George F. Seymour, Ohio Registered Surveyor No. 6044, April 26, 1978.

AFFROVED FOR TRANSTER
BY HOCKING COUNTY
ENGINEER'S OFFICE

DATE 5. 3. 75

PLAT OF SURVEY SITUATED IN THE STATE OF OHIO, COUNTY OF HOCKING, TOWNSHIP OF FALLS GORE AND BEING A 72.44 ACRE PARCEL OF LAND (BY DEED) LOCATED IN THE EAST HALF OF THE SOUTHWEST QUARTER AND THE SOUTH



distantining, OF

JERRY


L.

CASSELL S-3378

AVEY

for which is recorded in Deed Volume 161, Page 262.

All I.P.'s set are 1/2 inch (inside diameter) iron pipe with plastic identification caps.



Jerry L. Cassell, Registered Surveyor No. 6378

VISTA SURVEYING SERVICES, INC. 20525 Buena Vista Rd. Rockbridge, Ohio 43149

DESCRIPTION OF A 65.654 ACRE PARCEL OF LAND

Situated in the State of Ohio, County of Hocking, Township of Falls Gore, and being a 72.64 acre parcel of land by deed (65.654 acres by survey) located in the east half of the southwest quarter of Section 30 and the south half of the southeast quarter of the northwest quarter of Section 30, Township 14, Range 16, Congress Lands as conveyed to Hubert and Diane Taulbee in Deed Volume 196, Page 624, all records of the Recorder's Office, Hocking County, Ohio and being more particularly described as follows:

BEGINNING at a stone found at the northwest corner of the east half of the southwest quarter of Section 30, said stone being on the easterly property line of a 70.799 acre parcel of land as conveyed to Donald E. and Suzanne J. Lynd in Deed Volume 139, Page 206, the northern most property corner of a 16.021 acre parcel of land as conveyed to Harry and Donna Osburn in Deed Volume 196, Page 638, and a corner of the aforementioned Taulbee parcel;

Thence N 5° 23' 33" W along the westerly property line of the aforementioned Taulbee parcel and the easterly property line of the aforementioned Lynd parcel a distance of 649.21 feet to an iron pin set, said iron pin being the northwesterly property corner of the aforementioned Taulbee parcel, on the easterly property line of the aforementioned Lynd parcel and the southwesterly property corner of a 108.0 acre parcel of land as conveyed to David and Marilyn Cooper in Deed Volume 191, Page 241;

Thence N 83° 39' 25" E along the northerly property line of the aforementioned Taulbee parcel and the southerly property line of the aforementioned Cooper parcel a distance of 1785.45 feet to an iron pin found, said iron pin being the northeasterly property corner of the aforementioned Taulbee parcel, on the southerly property line of the aforementioned Cooper parcel and the northwesterly property corner of a 20.149 acre parcel of land as conveyed to Harry and Donna Osburn in Deed Volume 196, Page 638;

Thence S 5° 34' 18" E along the easterly property line of the aforementioned Taulbee parcel and the westerly property line of the aforementioned Osburn 20.149 acre parcel, a distance of 1631.16 feet to an iron pin found;

Thence continuing along the easterly property line of the aforementioned Taulbee parcel and the westerly property line of the aforementioned Osburn 20.149 acre parcel S 17° 02' 55" E a distance of 65.77 feet to an iron pin found, said iron pin being the southeasterly property corner of the aforementioned Taulbee parcel, the southwesterly property corner of the afforementioned Osburn 20.149 acre parcel and on the northerly right of way line of State Route 93 as conveyed to the State of Ohio in Deed Volume 161, Page 262;

Thence along the southerly property line of the aforementioned Taulbee parcel and the northerly right of way line of State Route 93 the following four (4) courses:

S 59° 09' 31" W a distance of 304.12 feet to an iron pin found;

S 75° 50' 08" W a distance of 52.19 feet to an iron pin found;

S 56° 51' 41" W a distance of 508.81 feet to an iron pin set;

S 30° 39' 56" W a distance of 52.29 feet to an iron pin found, said iron pin being the southwesterly property corner of the aforementioned Taulbee parcel and the southeasterly property corner of the afforementioned Osburn 16.021 acre parcel;

Thence N 40° 10′ 23″ W along the westerly property line of the aforementioned Taulbee parcel and the easterly property line of the aforementioned Osburn 16.021 acre parcel a distance of 1746.58 feet to the point of beginning, containing 65.654 acres, more or less, and subject to all legal easements and rights of way of record.

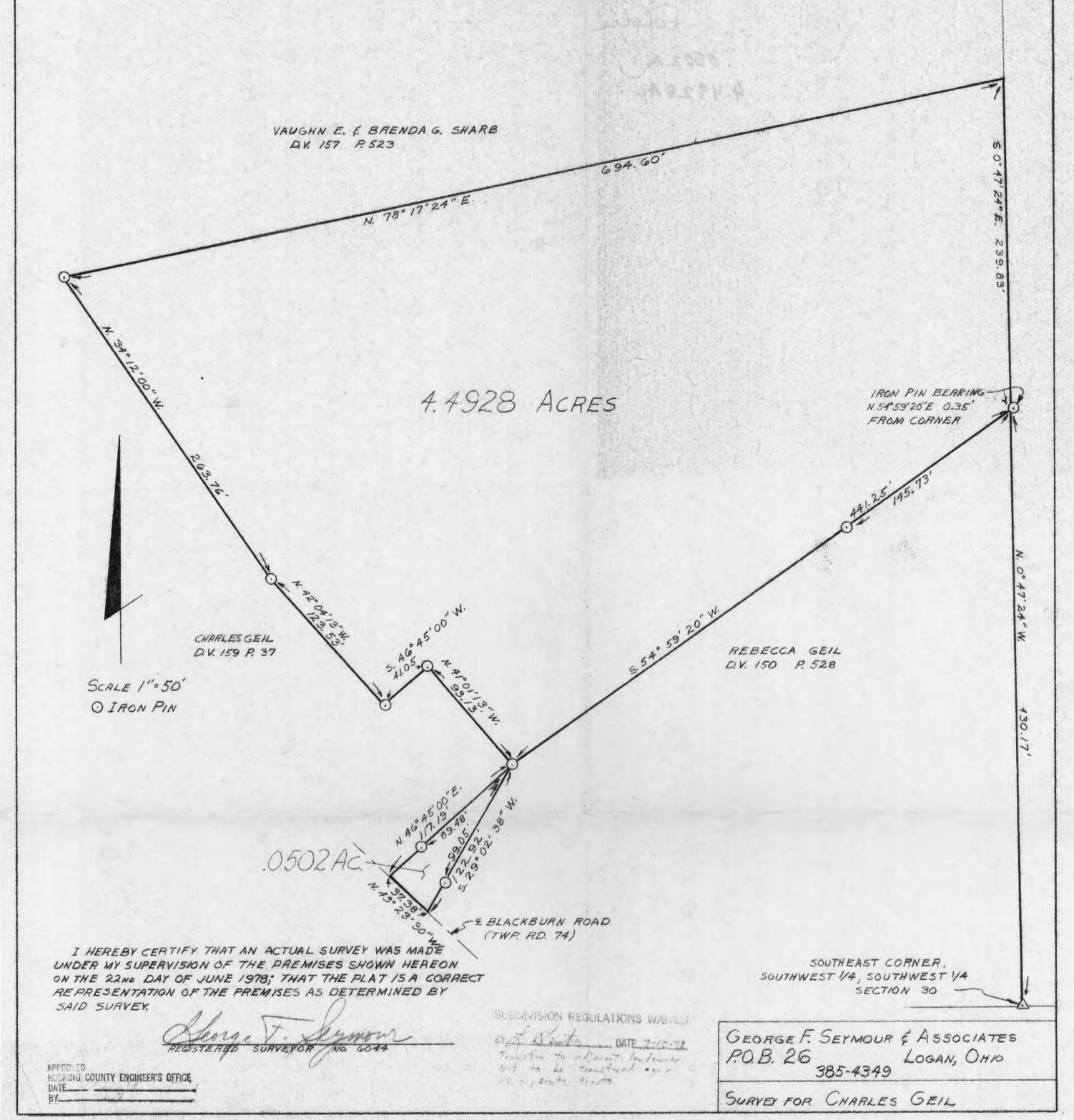
The bearing system for this description is based on the right of way plans for State Route 93, the description for which is recorded in Deed Volume 161, Page 262.

All iron pins set are 1/2 inch diameter iron pipe with plastic identification caps.

This description was prepared on Feb. 14, 1986 by Jerry L. Cassell, Registered Surveyor No. 6378 and is based on an actual field survey of the premises and existing public records.

Approved - Mathematically
Hocking County Engineer's office
By Date 2-21-86

PART OF FRACTIONAL LOT 8 IN THE WEST HALF OF THE SOUTHWEST QUARTER OF SECTION 30, T-14-N, R-16-W, FALLS-GORE TOWNSHIP, HOCKING COUNTY, OHIO



Talls Gore Sec 30

P. O. Box 26

GEORGE F. SEYMOUR & ASSOCIATES Engineering, Surveying & Mapping Service Logan, Ohio 43138

Phone: 614/385-4349

Description of Survey for Charles Geil

Being a part of the southwest quarter of the southwest quarter of Section 30, T14N, R16W, Falls Gore Township, Hocking County, State of Ohio, and more particularly described as follows:

Beginning, for reference, at the southeast corner of the southwest quarter of the southwest quarter of Section 30, T14N, R16W;

Thence with the east line of said quarter quarter section, North 00 47' 24" West a distance of 430.17 feet to a point;

Thence leaving said east line, South 54° 59' 20" West, passing through a 5/8" iron pin set at 145.73 feet, going a total distance of 441.25 feet to an iron pin found on the southeast corner of a 1.00 acre tract as recorded in Deed Book 159 at page 37, Hocking County Recorder's Office, said iron pin being the principal place of beginning of the tract herein described:

Thence South 29° 02' 38" West, passing through a 5/8" iron pin set at 99,05 feet, going a total distance of 122.92 feet to a point in the center of Township Road 74;

Thence with the center of Township Road 74, North 43° 23° 30" West a distance of 37.38 feet to the southwest corner of said 1.00 acre tract;

Thence leaving the center of said road and with the south line of said 1.00 acre tract, North 46° 45' East, passing through an iron pin found at 27.71 feet, going a total distance of 117.19 feet to the principal place of beginning, containing .0502 acre, more or less, subject to all legal highways.

The above described tract was surveyed by George F, Seymour, Ohio Registered Surveyor No. 6044, June 22, 1978.

SUBDIVISION REGULATIONS WAIVED

DATE 7-10-28

Transfer to adjacent landowner

Not to be transfered again as a

separate truit.

APPROVED

HOCKING COUNTY ENGINEER'S OFFICE

falles Is one See 30

A TOMOR HIS AND MERCHANING NEW COMMON AS TO

P. Q. Box 26

GEORGE F. SEYMOUR & ASSOCIATES Engineering, Surveying & Mapping Service Logan, Ohio 43138

Phone: 614/385-4349

Description of Survey for Charles Geil

Being a part of the southwest quarter of the southwest quarter of Section 30, T14N, R16W, Falls Gore Township, Hocking County, State of Ohio, and more particularly described as follows:

Beginning at a point on the east line of the southwest quarter of the southwest quarter of Section 30, T14N, R16W, from which the southeast corner of said quarter guarter section bears South 0° 47' 24" East a distance of 430.17 feet, also said point being referenced by a 5/8" iron pin which bears North 54° 59' 20" East a distance of .35 feet;

Thence leaving the east line of the southwest quarter of the southwest quarter, South 54° 59' 20" West, passing through a 5/8" iron pin set at 145.73 feet, going a total distance of 441.25 feet to an iron pin found on the southeast corner of a 1.00 acre tract as recorded in Deed Book 159 at page 37, Hocking County Recorder's Office;

Thence with the east line of said 1.00 acre tract the following four courses

- (1) North 41° 011 13" West a distance of 93.13 feet to an iron pin,
- (2) South 46° 45! West a distance of 41.05 feet to an iron pin,
- (3) North 42° 04' 13" West a distance of 123.53 feet to an Iron pin, and
- (4) North 34° 12' West a distance of 263.76 feet to an iron pin on the northeast corner of said 1.00 acre tract;

Thence leaving the east line of said 1.00 acre tract and with the south line of a 20.01 acre tract as recorded in Deed Book 157 at page 523, North 78° 17' 24" East a distance of 694.60 feet to the southeast corner of said 20.01 acre tract;

Thence leaving the south line of said 20.01 acre tract and with the east line of the southwest quarter of the southwest quarter, South 0° 47) 24" East a distance of 239.83 feet to the place of beginning, containing 4.4928 acres, more or less.

The above described tract was surveyed by George Fn Seymour, Ohio Registered Surveyor No. 6044, June, 22, 1978.

SUBDIVISION REGULATIONS WAIVED

... DATE 7-10-78

Transfer to adjacent landowner. Not to be transfered again as a segmente tract.

APPROVED

HOCKING COUNTY ENGINEER'S OFFICE

BEDUL A PART OF THE SIZOF THE SEX OF THE NWA AND THE ELD OF THE SWILL OF SEE, SO, FALLS CORE TW. T-LIN, R-KW, MOCKERG CO. OHAD NUMBER CORREST DEARERS AND SHEET DEARERS SHORTEN OF THE C. 250% AC. WHAT DEMONSO EN 02. VOL. 51: 12. 821. NEW COR. OF THE E/2 of the only of sec. 20, 4 FALLS GODE FOUR. LBI ZINE 315.40 525°03 52 E 235.18 7.6155 Ac. COT. OF: VOL. 200, R. AA) A. & D. HANDE VOL. 200, PG. AAR 539°23 26 E 1354 3L 160"11"00"W 7 1309.20 M. &D. ODAN NOL. PL. 12.638 0 50 00 200 CHEALE 1 =100) 0 = 40, 400, 500, 500 (2) m/20 cut (c) 100 post (cd) @ 's show rane (co.) (.OD FEMALES ADMINES & [] SEPERENCE: COURT THE PLACE. المحمد مع المعدد W 10 12 31 01 W DOEDS (AS HOUSE) #23.32 mugg - Magematically Engineer's Uffice 71th 42601 split Fee Paje 6-11-01 see Peed SIME GRANDS HOW SUBJECT MANGE I YE ICCE , CK METHY MICHAEL P BERRY 9-6803

DESCRIPTION OF SURVEY FOR MR. & MRS. HUBERT TAULBEE

Being a part of the tract of land last transferred in Vol. 200, Pg. 449, Hocking Co. Deed Records, situated in the S 1/2 of the SE 1/4 of the NW 1/4 and the E 1/2 of the SW 1/4 of Sec. 30, Falls Gore Twp., T-14N, R-16W, Hocking Co., Ohio, and being more particularly described as follows:

Beginning at a stone monument found on the NW corner of said E 1/2 of the SW 1/4;

Thence with new lines the following three (3) courses:

- 1) N 81 degrees 26' 11" E a distance of 315.48 ft. to an iron pin set;
- 2) S 25 degrees 03' 52" E a distance of 235.18 ft. to an iron pin set;
- 3) S 39 degrees 23' 28" E a distance of 1354.36 ft. to a point on the northerly R/W line of St. Rt. 93 as acquired by the State of Ohio in Vol. 161, Pg. 262, said point being referenced by an iron pin set which bears S 39 degrees 23' 28" E a distance of 2.13 ft.;

Thence, with said R/W line, S 56 degrees 50' 46" W a distance of 139.70 ft. to an iron pin found;

Thence, leaving St. Rt. 93 and with the easterly lines of tracts described in Vol. 201, Pg. 839 and Vol. 196, Pg. 638, the following two (2) courses:

- 1) N 46 degrees 57' 01" W a distance of 423.32 ft. to an iron pipe found;
- 2) N 40 degrees 11' 08" W a distance of 1309.20 ft. to the place of beginning, containing 7.6155 acres, more or less, and being subject to all valid easements.

Cited bearings are based on the bearing system of the 6.2504 Ac. tract described in O.R. Vol. 51, Pg. 881.

All iron pins described as being set are 5/8" X 30" with an attached plastic identification cap.

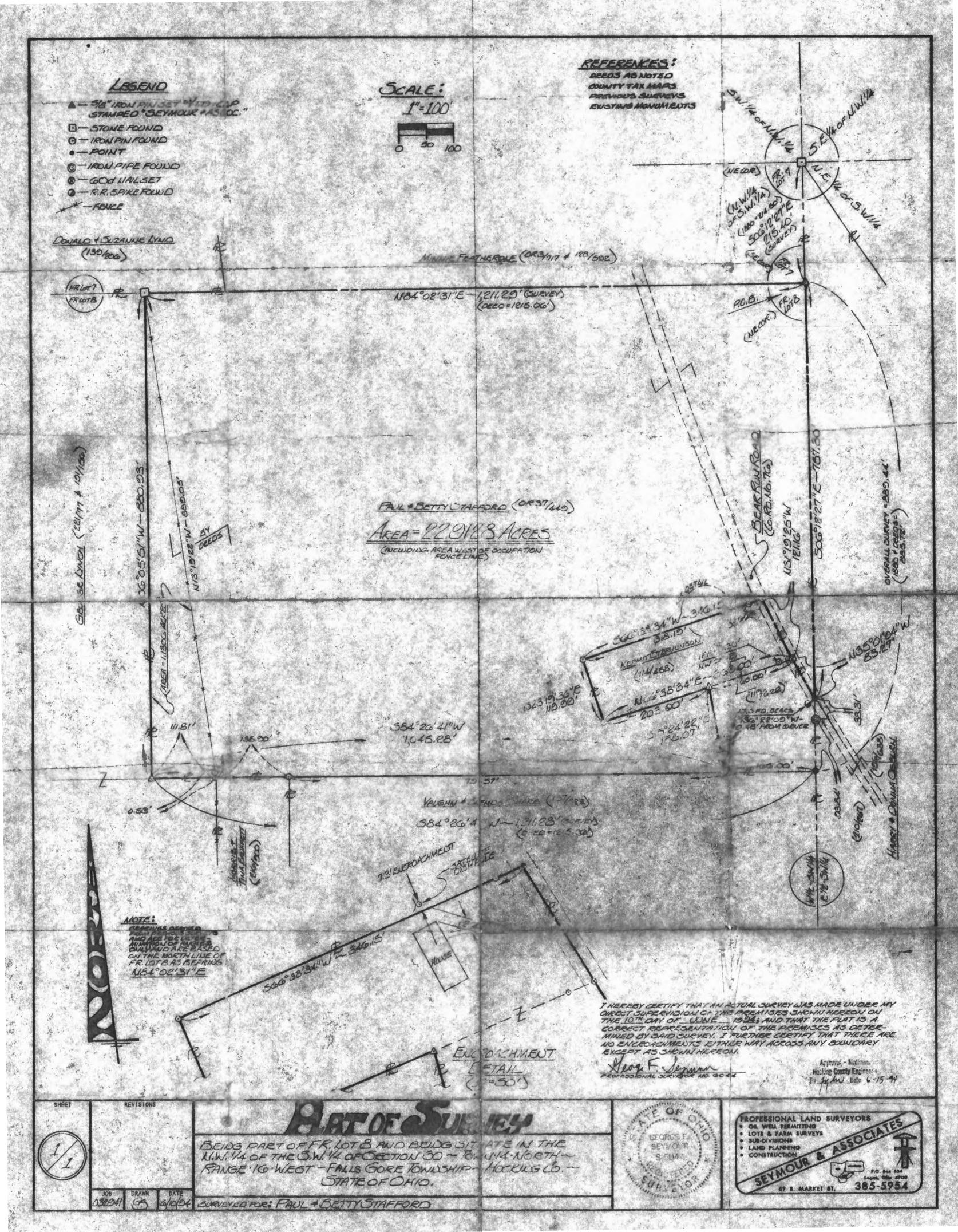
The above description is the result of an actual survey made by Michael P. Berry, Ohio Registered Surveyor No. 6803, on March 20, 2001.

Toved - mathematically the king County Engineer's Office

DATE 4-26-01

Michael P Berry

#6803



Being all of the tract of land that is now or formerly in the name of Paul and Betty Stafford as recorded in Official Record 37 at page 449, Hocking County Recorder's Office, said tract being part of Fractional Lot 8 situated in northwest quarter of the southwest quarter of Section 30, T14N, R16W, Falls Gore Township, Hocking County, State of Ohio and being more particularly described as follows:

Beginning at a 5/8" iron pin with a plastic identification cap set on the northeast corner of Fractional Lot 8, the grantor's northeast corner and the east line of the northwest quarter of the southwest quarter, said iron pin being referenced by a stone found on the northeast corner of the northwest quarter of the southwest quarter of Section 30 which bears North 06 degrees 12 minutes 27 seconds East a distance of 215.40 feet;

Thence along the east line of the northwest quarter of the southwest quarter and the grantor's east line, South 06 degrees 12 minutes 27 seconds East a distance of 757.30 feet to a point in the center of County Road No. 76, said point being referenced by a railroad spike found which bears South 36 degrees 22 minutes 09 seconds West a distance of 0.48 feet;

Thence leaving the east line of the northwest quarter of the southwest quarter and the grantor's east line and along the center of said road the following two courses:

- [1] North 35 degrees 01 minute 04 seconds West a distance of 83.27 feet to a 60d nail set, and;
- 83.27 feet to a 60d nail set, and;
 [2] North 31 degrees 19 minutes 25 seconds West a distance of 121.16 feet to a 60d nail set;

Thence leaving the center of said road, South 66 degrees 38 minutes 34 seconds West, passing through an iron pin found at 27.96 feet, going a total distance of 346.15 feet to an iron pin found;


Thence South 23 degrees 19 minutes 36 seconds East a distance of 119.99 feet to an iron pin found;

Thence North 66 degrees 38 minutes 34 seconds East a distance of 203.00 feet to a 5/8" iron pin with a plastic identification cap set;

Thence South 15 minutes 24 seconds 22 seconds East a distance of 158.07 feet to a 5/8" iron pin with a plastic identification cap set on a southerly corner to the grantor;

Thence along the grantor's south line, South 84 degrees 26 minutes 41 seconds West, crossing an existing occupational fence line at 933.47 feet, going a total distance of 1045.28 feet to a 5/8" iron pin with a plastic identification cap set on the grantor's southwest corner;

Thence along the grantor's west line, North 06 degrees 05 minutes 51 seconds West a distance of 880.93 feet to stone found on the north line of Fractional Lot 8 and the grantor's northwest corner;



[continued on page 2]

Page 1 of 2

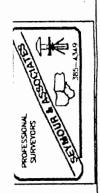
Thence along the north line of Fractional Lot 8 and the grantor's north line, North 84 degrees 02 minutes 31 seconds East a distance of 1211.29 feet to the place of beginning, containing 22.9128 acres, more or less, and subject to the right of way of County Road No. 76 and all easements of record.

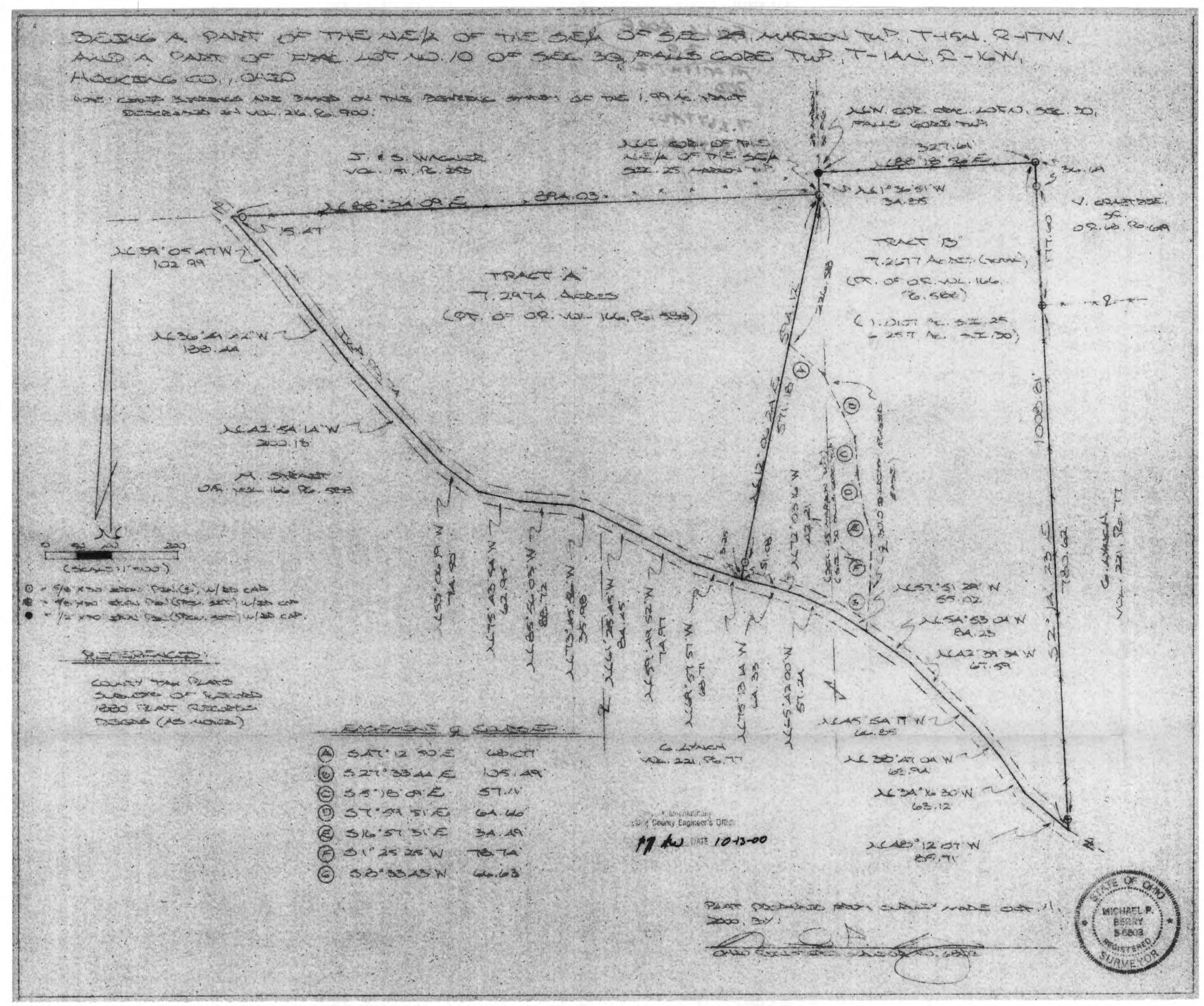
All 5/8" iron pins with plastic identification caps set are stamped "Seymour & Associates".

The bearings used in the above described tract were based on the north line of Fractional Lot 8 as bearing North 84 degrees 02 minutes 31 seconds East and are for the determination of angles only.

The above described tract was surveyed by George F. Seymour, Ohio Professional Surveyor No. 6044, June 10, 1994.

Approved - Mathematical Hocking County Engineers
By Late 6-1594





DESCRIPTION OF 7.2974 AC. TRACT

-TRACT"A"

Being a part of a tract of land last transferred in Vol. 166, Pg. 588, Hocking Co. Official Records, situated in the NE 1/4 of the SE 1/4 of Sec. 25, Marion Twp., T-15N, R-17W, Hocking Co., Ohio, and being more particularly described as follows:

Beginning at an iron pin set on the NE corner of said NE 1/4 of the SE 1/4;

Thence with a new line, S 12 degrees 06' 24" W, passing an iron pin set at 571.18 ft., going a total distance of 594.12 ft. to a point in the center of Twp. Rd. No. 74;

Thence with the center of said Twp. Rd. the following eleven (11) courses:

- 1) N 75 degrees 13' 14" W a distance of 13.25 ft. to a point;
- 2) N 69 degrees 57' 57" W a distance of 68.71 ft. to a point;
- 3) N 59 degrees 49' 52" W a distance of 74.97 ft. to a point;
- 4) N 61 degrees 25' 45" W a distance of 84.45 ft. to a point;
- 5) N 73 degrees 45' 56" W a distance of 35.98 ft. to a point;
- 6) N 85 degrees 56' 03" W a distance of 83.72 ft. to a point;
- 7) N 75 degrees 43' 54" W a distance of 62.95 ft. to a point;
- 8) N 53 degrees 06' 19" W a distance of 74.50 ft. to a point;
- 9) N 42 degrees 54' 14" W a distance of 200.13 ft. to a point;
- 10) N 36 degrees 49' 42" W a distance of 188.44 ft. to a point;
- 11) N 39 degrees 05' 47" W a distance of 102.99 ft. to a point on the north line of the NE 1/4 of the SE 1/4;

Thence, with said north line, N 88 degrees 34' 09" E, passing an iron pin set at 15.47 ft., going a total distance of 894.03 ft. to the place of beginning, containing 7.2974 acres, more or less, and being subject to the right-of-way of Twp. Rd. No. 74 and all valid easements.

Cited bearings are based on the bearing system of the 1.99 Ac. tract described in Vol. 216, Pg. 900.

All iron pins described as being set are 5/8" X 30" with an attached plastic identification cap.

The above description is the result of an actual survey made by Michael P. Berry, Ohio Registered Surveyor No. 6803, on October 11, 2000.

hoproved - Mathematically Hocking County Engineer's Office

1 R FN DATE 101600

Michael P. Berry

#6803

DESCRIPTION OF 7.2677 AC. TRACT

TRACT"B"

Being a part of a tract of land last transferred in Vol. 166, Pg. 588, Hocking Co. Official Records, situated in the NE 1/4 of the SE 1/4 of Sec. 25, Marion Twp., T-15N, R-17W, and in Frac. Lot No. 10 of Sec. 30, Falls Gore Twp., T-14N, R-16W, Hocking Co., Ohio, and being more particularly described as follows:

Beginning at a 1/2" iron pin previously set on the NW corner of said Frac. Lot 10; Thence with the north and east lines of said Frac. Lot the following two (2) courses:

- 1) N 88 degrees 18' 56" E a distance of 327.61 ft. to an iron pin set;
- 2) S 2 degrees 14' 23" E, passing an iron pin set at 36.69 ft. and iron pins previously set at 214.29 ft. and 994.91 ft., going a total distance of 1008.81 ft. to a point in the center of Twp. Rd. No. 74;

Thence with the center of said Twp. road the following ten (10) courses:

- 1) N 48 degrees 12' 07" W a distance of 85.71 ft. to a point;
- 2) N 34 degrees 16' 30" W a distance of 63.12 ft. to a point;
- 3) N 38 degrees 47' 04" W a distance of 63.94 ft. to a point;
- 4) N 45 degrees 54' 17" W a distance of 66.85 ft. to a point;
- 5) N 42 degrees 39' 34" W a distance of 67.59 ft. to a point;
- 6) N 54 degrees 53' 04" W a distance of 84.23 ft. to a point;
- 7) N 57 degrees 51' 29" W, passing into Sec. 25, 55.02 ft. to a point,
- 8) N 65 degrees 42' 00" W a distance of 57.24 ft. to a point;
- 9) N 72 degrees 03' 16" W a distance of 42.21 ft. to a point;
- 10) N 75 degrees 13' 14" W a distance of 51.03 ft. to a point;

Thence, with a new line, N 12 degrees 06' 24" E, passing an iron pin set at 22.94 ft., going a total distance of 594.12 ft. to an iron pin set on the NE corner of said NE 1/4 of the SE 1/4 of Sec. 25;

Thence, with the east line of said section, N 1 degree 36' 51" W a distance of 34.85 ft. to the place of beginning, containing 1.0107 acres in Sec. 25 and 6.2570 acres in Sec. 30, making a total of 7.2677 acres, more or less, and being subject to the right-of-way of Twp Rd. No. 74 and all valid easements.

Cited bearings are based on the bearing system of the 1.99 Ac. tract described in Vol. 216, Pg. 900.

All iron pins described as being set are 5/8" X 30" with an attached plastic identification cap.

All iron pins described as being previously set are 1/2" X 30" or 5/8" X 30" with an attached plastic identification cap.

The above description is the result of an actual survey made by Michael P. Berry, Ohio Registered Surveyor No. 6803, on October 11, 2000.

payout - Mathematically coking County Engineer's Office

24 Aw DATE 10-13-00

Michael P. Berry

#6803

DESCRIPTION OF 30.0 FT. WIDE EASEMENT

Being a non-exclusive 30.0 ft. wide easement for the purpose of ingress and egress across part of a tract described in O.R. Vol. 166, Pg. 588, situated in the NE 1/4 of the SE 1/4 of Sec. 25, Marion Twp., T-15N, R-17W, and in Frac. Lot No. 10 of Sec. 30, Falls Gore Twp., T-14N, R-16W, Hocking Co., Ohio. The centerline of said easement is described as follows:

Beginning at a point in the center of a private roadway from which an iron pin set on the NE corner of said NE 1/4 of the SE 1/4 of Sec. 25 bears N 12 degrees 06' 24" E a distance of 226.58 ft.;

Thence with the center of said roadway the following seven (7) courses:

- 1) S 47 degrees 12' 50" E a distance of 68.07 ft. to a point;
- 2) S 27 degrees 33' 44" E, passing into Sec. 30, a distance of 105.49 ft. to a point;
- 3) S 5 degrees 18' 09" E a distance of 57.11 ft. to a point;
- 4) S 7 degrees 59' 51" E a distance of 64.66 ft. to a point;
- 5) S 16 degrees 57' 31" E a distance of 34.49 ft. to a point;
- 6) S 1 degree 25' 25" W a distance of 78.74 ft. to a point;
- 7) S 8 degrees 33' 43" W a distance of 66. 63 ft. to a point of termination in the center of Twp. Rd. No. 74;

The above description is the result of an actual survey made by Michael P. Berry, Ohio Registered Surveyor No. 6803, on October 11, 2000.

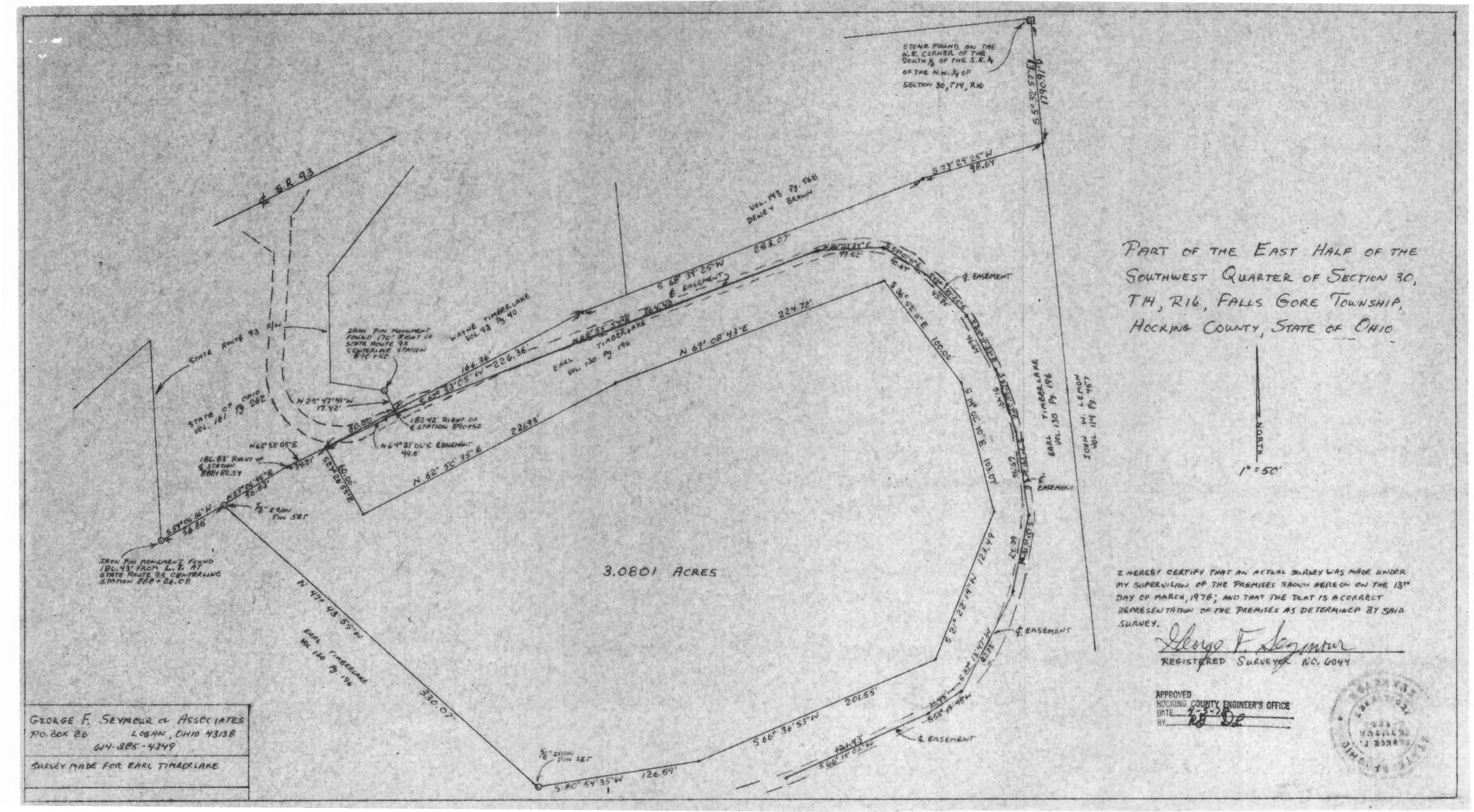
Tarevert-only

working County Engineer's Office

MAW DATE 10-13-00

Michael P. Berry

‡6803



ACEROVED

LINING COUNTY ENGINEER'S OFFICE
DATE
BY

P. O. Box 26

GEORGE F. SEYMOUR & ASSOCIATES Engineering, Surveying & Mapping Service Logan, Ohio 43138 3 0

Phone: 614 385-4349

Lescription of Survey for Earl Pimberlake

Being a part of the East half of the Southwest Juarter of Section 30, FidN, FidN, Falls Hore Township, Hocking County, State of Chio, and Sec more particularly described as follows:

Beginning, for reference, at a stone found on the northeast corner of the South half of the Southeast Quarter of the Northwest Quarter of Section 30, T14N. 315W;

Thence with the east line of the west half of Section 30, South 5° 32' 57" East a distance of 1790.91 feet to a point;

Thence leaving said east line. South 73° 20' 25" test a distance of 98.64 feet to a point;

Thence South 69° 39' 25" West a distance of 283.07 feet to a point;
Thence South 62° 33' 05" West a distance of 226.31 feet to a point on the southerly right of way line of State oute 93, said point being the principal place of beginning of the tract beginn described;

Thence leaving said right of way line, 304th 27° 26' 55" East a distance of 60.00 feet to a point;

Thence North 62° 50' 35" East a distance of 221.93 feet to a point;
Thence North 69° 08' 43" East a distance of 224.72 feet to a point;
Thence South 36° 52' 11" East a distance of 100.00 feet to a point;
Thence South 14° 02' 10" East a distance of 103.07 feet to a point;
Thence South 21° 22' 14" West a distance of 123.49 feet to a point;
Thence South 66° 36' 53" West a distance of 201.55 feet to a point;
Thence South 90° 54' 35" West a distance of 126.50 feet to a 5/2"
iron pin;

Thence North 47° 43' 55" Nest a distance of 330.07 feet to a 5/8" iron pin set on the southerly right of way line of State Foute 93 from which a right of way marker found bears South 50° 06' 36" West a distance of 56.86 feet;

Thence with soid right of way line, North 59° 06' 45" East a distance of 56.33 feet to a point;

Thence continuing with said right of way line, North 62° 33' 05" East a distance of 34.21 feet to the principal place of beginning containing 3.0901 acres, more or less.

The above described tract was surveyed by George F. Seymour, Ohio Eecistered Surveyor No. 6044, March 13, 1979.

Storge F. Seymour

P. O. Box 26

GEORGE F. SEYMOUR & ASSOCIATES Engineering, Surveying & Mapping Service Logan, Ohio 43138

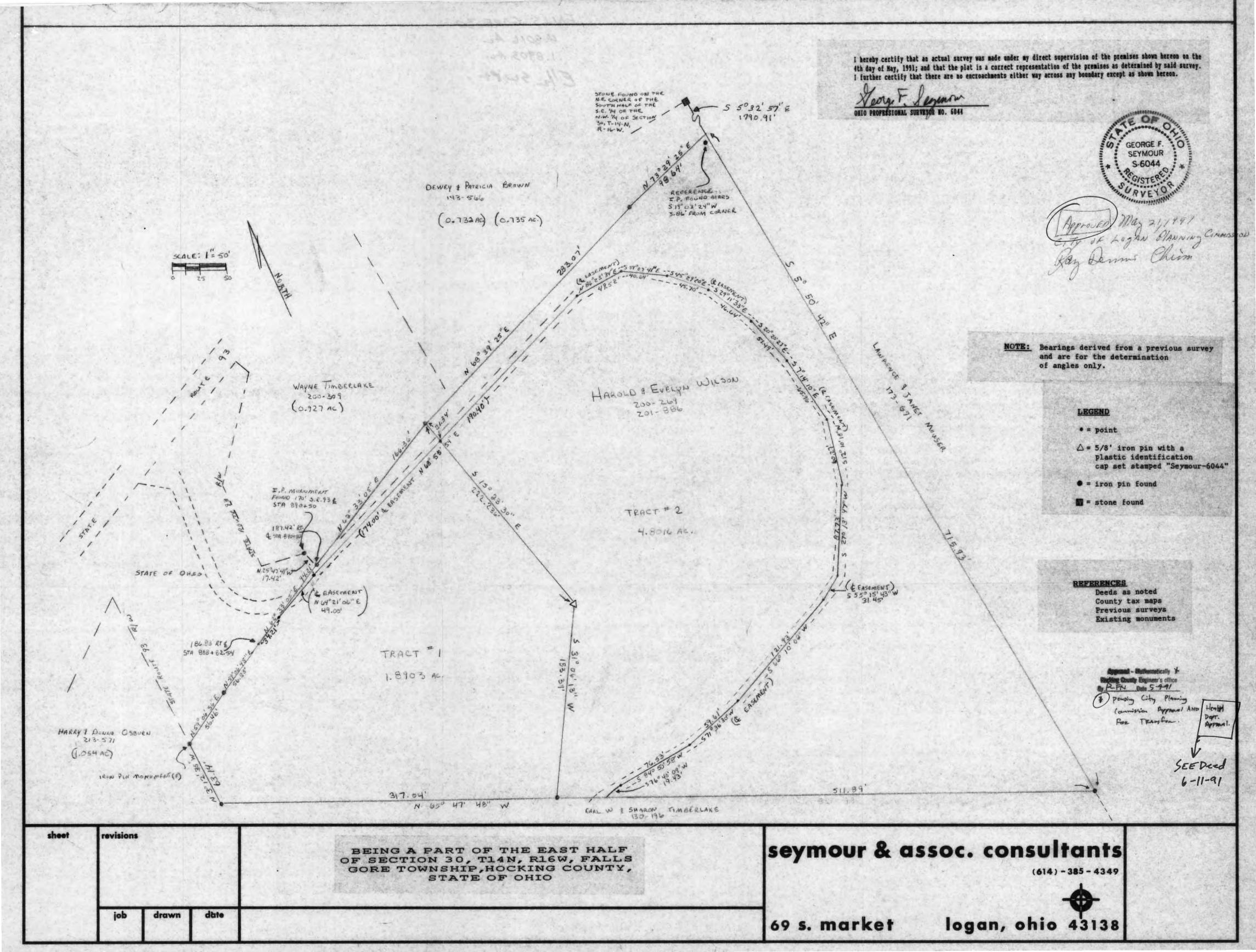
Phone: 614/385-4349

Centerline line description of 60.00 foot wide easement for ingress and egress to the 3.0801 agre tract.

Beginning at a point on the southerly right of way line of State Foute 93 at the northerly corner of said 3:0801 agre tract;

Thence North 64° 21' 36" East a distance of 49.00 feet to a point; Thence North 69° 55' 54" East a distance of 364.40 feet to a point; Thence North 86° 23' 34" East a distance of 40.52 feet to a point; Thence South 59° 07' 41" East a distance of 40.64 feet to a point; Thence South 45° 29' 20" East a distance of 45.70 feet to a point; Thence South 29° 11' 33" East a distance of 46.64 feet to a point; Thence South 20° 20' 27" East a distance of 51.49 feet to a point; Thence South 7° 14' 10" East a distance of 65.96 feet to a point; Thence South 12° 10' 18" West a distance of 60.27 feet to a point; Thence South 55° 15' 43" West a distance of 31.45 feet to a point;

Thence South 66° 10' 02" West a distance of 121.93 feet to a point.



SION REGULATIONS WAIVED

EXHIBIT "A"

Being a part of the tract of land now or formerly in the name of Harold and Evelyn Wilson as recorded in Deed Book 200 at page 269 and Deed Book 201 at page 886, Hocking County Recorders Office, said tract being a part of the east half of the southwest quarter of Section 30, T14N, R16W, Falls Gore Township, Hocking County, State of Ohio and more particularly described as follows:

Beginning, for reference, at a stone found on the northeast corner of the south half of the southeast quarter of the northwest quarter of Section 30;

Thence with the east line of the west half of said section, South 5 degrees 32 minutes 57 seconds East a distance of 1790.91 feet to a point from which an iron pin found bears South 19 degrees 03 minutes 24 seconds West a distance of 3.86 feet;

Thence South 73 degrees 29 minutes 25 seconds West a distance of 98.64 feet to an iron pin found;

Thence South 68 degrees 39 minutes 25 seconds West a distance of 283.07 feet to an iron pin found and the principal place of beginning of the tract herein described;

Thence with a new line, South 15 degrees 23 minutes 30 seconds East a distance of 222.236 feet to a 5/8" iron pin with a plastic identification cap set;

Thence South 31 degrees 06 minutes 13 seconds West a distance of 183.39 feet to an iron pin found;

Thence North 65 degrees 47 minutes 48 seconds West a distance of 317.04 feet to an iron pin found at the southeast corner of a 1.054 acre tract as recorded in Deed Book 213 at page 571;

Thence with the east line of said 1.054 acre tract, North 3 degrees 12 minutes 35 seconds West a distance of 63.14 feet to an iron pin found on the State Route 93 right of way;

Thence with the right of way of said State Route the following three courses:

- [1] North 59 degrees 06 minutes 56 seconds East a distance of 56.46 feet to an iron pin found,
- [2] North 59 degrees 06 minutes 45 seconds East a distance of 56.83 feet to a point, and
- [3] North 62 degrees 33 minutes 05 seconds East a distance of 94.21 feet to an iron pin found at the southwest corner of a 0.927 acre tract as recorded in Deed Book 200 at page 309, an iron pin monument found 170 feet right of State Route 93 centerline-station 890+50 bears North 25 degrees 47 minutes 41 seconds West a distance of 17.42 feet;

Thence with the south line of said 0.927 acre tract North 62 degrees 33 minutes 05 seconds East a distance of 166.36 feet to the place of beginning, containing 1.8903 acres, more or less, and subject to the right of way of State Route 93 and all easements of record.

EXHIBIT "A"

Being a part of the tract of land now or formerly in the name of Harold and Evelyn Wilson as recorded in Deed Book 200 at page 269 and Deed Book 201 at page 886, Hocking County Recorders Office, said tract being a part of the east half of the southwest quarter of Section 30, T14N, R16W, Falls Gore Township, Hocking County, State of Ohio and more particularly described as follows:

Beginning at a point on the east line of the west half of Section 30, from which a stone found on the northeast corner of the south half of the southeast quarter of the northwest quarter bears North 5 degrees 32 minutes 57 seconds West a distance of 1790.91 feet, said point being referenced by an iron pin found which bears South 19 degrees 03 minutes 24 seconds West a distance of 3.86 feet;

Thence with the east line of the west half of said section, South 5 degrees 50 minutes 42 seconds East a distance of 715.93 feet to an iron pin found;

Thence North 65 degrees 47 minutes 48 seconds West a distance of 511.89 feet to an iron pin found;

Thence with a new line North 31 degrees 06 minutes 13 seconds East a distance of 183.39 feet to a 5/8" iron pin with a plastic identification cap set;

Thence North 15 degrees 23 minutes 30 seconds West a distance of 222.236 feet to an iron pin found;

Thence North 68 degrees 39 minutes 25 seconds East a distance of 283.07 feet to an iron pin found;

Thence North 73 degrees 29 minutes 25 seconds East a distance of 98.64 feet to the place of beginning, containing 4.8016 acres, more or less, and subject to all easements of record.

The bearings used in the above described tract were derived from a previous survey and are for the determination of angles only.

The above described tract was surveyed by George F. Seymour, Ohio Professional Surveyor No. 6044, May 4th, 1991.

Hocking County Engineer's office

By EFN Date 5-9-91

**Transfer pending City Planning.

Commission & Health Dept Approval.

SUBDIVISION REGULATIONS WAIVED PENDING HEALTH DEPT. APPROVAL

BY City Plan. Comm. DATE 5-22-91

See Deed

6-11-91

SUBDIVISION REGUL TOWN AND TO PENDING HEALTH LIEPT

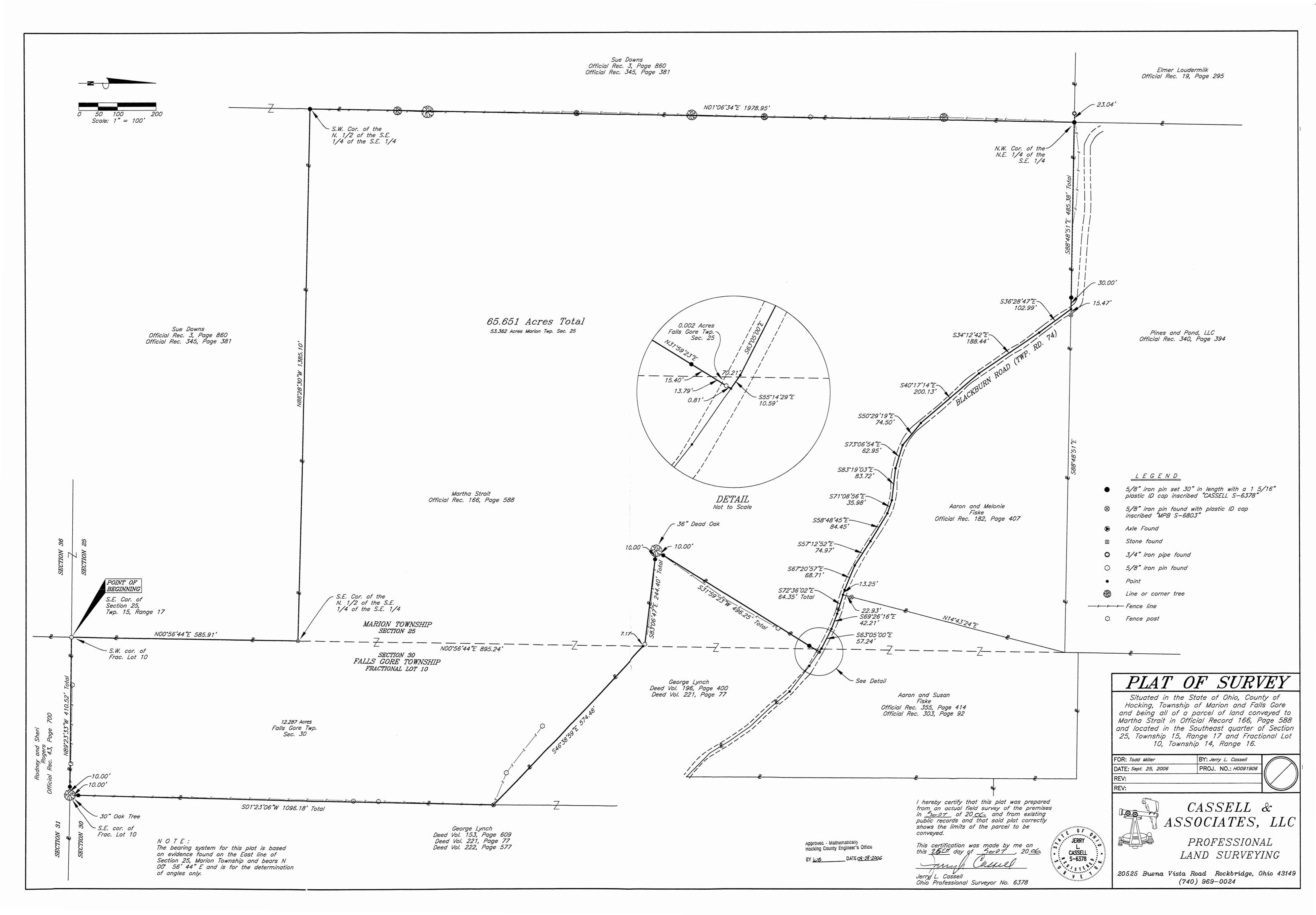
Centerline Description of a 60.00 Wide Easement for Ingress and Egress:

Beginning at a point on the west line of the above described 4.8016 acre tract from which the northwest corner of said tract bears North 15 degrees 23 minutes 30 seconds West a distance of 21.34 feet;

Thence with the centerline of an existing private roadway the following two courses:

- [1] South 68 degrees 55 minutes 54 seconds West a distance of 174.00 feet to a point, and
- [2] South 64 degrees 21 minutes 06 seconds West a distance of 49.00 feet to a point on the southerly right of way line of State Route 93, said point being the terminus of the centerline herein described.

Approved - Mathematically
Hocking County Engineer's office
By Date 5 - 10-91



DESCRIPTION OF A 65.651 ACRE PARCEL OF LAND

Situated in the State of Ohio, County of Hocking, Township of Marion and Falls Gore and being all of a parcel of land conveyed to Martha Strait (hereinafter referred to as "Grantor") in Official Record 166, Page 588 and located in the Southeast Quarter of Section 25, Township 15, Range 17 and Fractional Lot 10, Section 30, Township 14, Range 16 and being more particularly described as follows:

BEGINNING at a 5/8 inch iron pin found, said iron pin being the Southeast corner of Section 25 of Marion Township, the Southwest corner of Fractional Lot 10 of Falls Gore Township, a property corner of the Grantor, on the Easterly property line of a parcel of land conveyed to Sue Downs in Official Record 3, Page 860 and Official Record 345, Page 381 and the Northwesterly property corner of a parcel of land conveyed to the Rodney and Sheri Rogers in Official Record 43, Page 700;

Thence N 00° 56' 44" E along the East line of Section 25 of Marion Township, the west line of Fractional Lot 10 of Falls Gore Township, a property line of the Grantor and the Easterly property line of the aforementioned Downs parcel a distance of 585.91 feet to a stone found, said stone being the Southeast corner of the North Half of the Southeast Quarter of the Southeast Quarter of Section 25, a property corner of the Grantor and the Northeasterly property corner of the aforementioned Downs parcel;

Thence leaving the section line N 88° 28' 30" W along the South line of the North Half of the Southeast Quarter of the Southeast Quarter of Section 25, the Grantor's Southerly property line and the Northerly property line of the aforementioned Downs parcel a distance of 1385.10 feet to an iron pin set, said iron pin being the Southwest corner of North Half of the Southeast Quarter of the Southeast Quarter of Section 25, the Grantor's Southwesterly property corner and a property corner of the aforementioned Downs parcel;

Thence N 01° 06′ 34″ E along the West line of the North Half of the Southeast Quarter of the Southeast Quarter and the West line of the Northeast Quarter of the Southeast Quarter of Section 25, the Grantor's Westerly property line and the Easterly property line of the aforementioned Downs parcel a distance of 1978.95 feet to an iron pin set, said iron pin being the Northwest Corner of the Northeast Quarter of the Southeast Quarter of Section 25, the Grantor's Northwesterly property corner, the Northeasterly property corner of the aforementioned Downs parcel, the Southeasterly property corner of a parcel of land conveyed to Elmer Loudermilk in Official Record 19, Page 295 and the Southwesterly property corner of a parcel of land conveyed to Pines and Pond, LLC in Official Record 340. Page 394;

Thence S 88° 48' 51" E along the North line of the Northeast Quarter of the Southeast Quarter of Section 25, the Grantor's Northerly property line and the Southerly property line of the aforementioned Pines and Pond parcel a distance of 485.38 feet to a point (passing an iron pin set at 455.38 feet), said point being a property corner of the Grantor, the Western most property corner of a parcel of land conveyed to Aaron and Melodie Fiske in Official Record 182, Page 407 and in the traveled portion of Blackburn Road (Township Road 74), said point also bears N 88° 48' 51" W a distance of 15.47 feet from a 5/8 inch iron pin found with a plastic identification cap inscribed MPB S-6803);

Thence leaving the North line of the Northeast Quarter of the Southeast Quarter of Section 25 and with the Grantor's Northerly property line, the Southerly property line of the aforementioned Aaron and Melodie Fiske parcel, the Southerly property line of a parcel of land conveyed to Aaron and Susan Fiske in Official Record 355, Page 414 and Official Record 303, Page 92 and within the traveled portion of Blackburn Road the following fourteen (14) courses:

- 1) S 36° 28' 47" E a distance of 102.99 feet to a point;
- 2) S 34° 12' 42" E a distance of 188.44 feet to a point;
- 3) S 40° 17' 14" E a distance of 200.13 feet to a point;
- 4) \$ 50° 29' 19" E a distance of 74.50 feet to a point;
- 5) S 73° 06' 54" E a distance of 62.95 feet to a point;
- 6) \$ 83° 19' 03" E a distance of 83.72 feet to a point;
- 7) S 71° 08' 56" E a distance of 35.98 feet to a point;
- 8) S 58° 48' 45" E a distance of 84.45 feet to a point;
- 9) S 57° 12' 52" E a distance of 74.97 feet to a point;
- 10) \$ 67° 20' 57" E a distance of 68.71 feet to a point;
- 11) S 72° 36' 02" E a distance of 64.35 feet to a point;
- 12) \$ 69° 26' 16" E a distance of 42.21 feet to a point;
- 13) S 63° 05' 00" E a distance of 57.24 feet to a point;

14) S 55° 14' 29" E a distance of 10.59 feet to a point, said point being the Grantor's Northeasterly property corner and the Northern most property corner of a parcel of land conveyed to George Lynch in Deed Volume 196, Page 400 and Deed Volume 221, Page 77;

Thence S 31° 59' 23" W along the Grantor's Easterly property line and the Westerly property line of the aforementioned Lynch parcel a distance of 486.25 feet to a 36 inch dead Oak tree (passing a 5/8 inch iron pin found at 0.81 feet, an iron pin set at 30.00 feet and an iron pin set at 486.25 feet);

Thence \$ 83° 06' 47" E along a property line of the Grantor and the aforementioned Lynch parcel a distance of 244.40 feet to a 5/8 inch iron pin found (passing an iron pin set at 10.00 feet);


Thence S 46° 38' 59" E along a property line of the Grantor and a property line of the aforementioned Lynch parcel a distance of 574.48 feet to an axle found (passing the East line of Section 25 of Marion Township and the West line of Fractional Lot 10 of Falls Gore Township at 7.17 feet), said axle being a property corner of the Grantor, the Southeasterly property corner of the aforementioned Lynch parcel as conveyed in Deed Volume 196, Page 400 and Deed Volume 221, Page 77 and on the Easterly property line of a parcel of land conveyed to George Lynch in Deed Volume 153, Page 609, Deed Volume 221, Page 77 and Deed Volume 222, Page 577;

Thence S 01° 23' 06" W along the Grantor's Easterly property line and the Westerly property line of the aforementioned George Lynch parcel as conveyed in Deed Volume 153, Page 609, Deed Volume 221, Page 77 and Deed Volume 222, Page 577 parcel a distance of 1096.18 feet to a 30" Oak tree (passing an iron pin set at 1086.18 feet), said tree being the Southeast corner of Fractional Lot 10, on the North line of Section 31 of Falls Gore Township, the Grantor's Southeasterly property corner, the Southwesterly property corner of the above aforementioned Lynch parcel and on the Northerly property line of the aforementioned Rogers parcel;

Thence N 89° 23' 33" W along the South line of Fractional Lot 10 of Falls Gore Township, the North line Section 31 od Falls Gore Township, the Grantor's Southerly property line and the Northerly property line of the aforementioned Rogers parcel a distance of 410.52 feet (passing an iron pin set at 10.00 feet) to the point of beginning, containing 65.651 Acres, more or less (53.362 Acres in Section 25 of Marion Township and 12.289 Acres in Section 30 of Falls Gore Township) and subject to all legal easements and rights of way of record.

The bearing system for this description is based on the East line of Section 25, Marion Township and bears N 00° 56' 44" E and is for the determination of angles only.

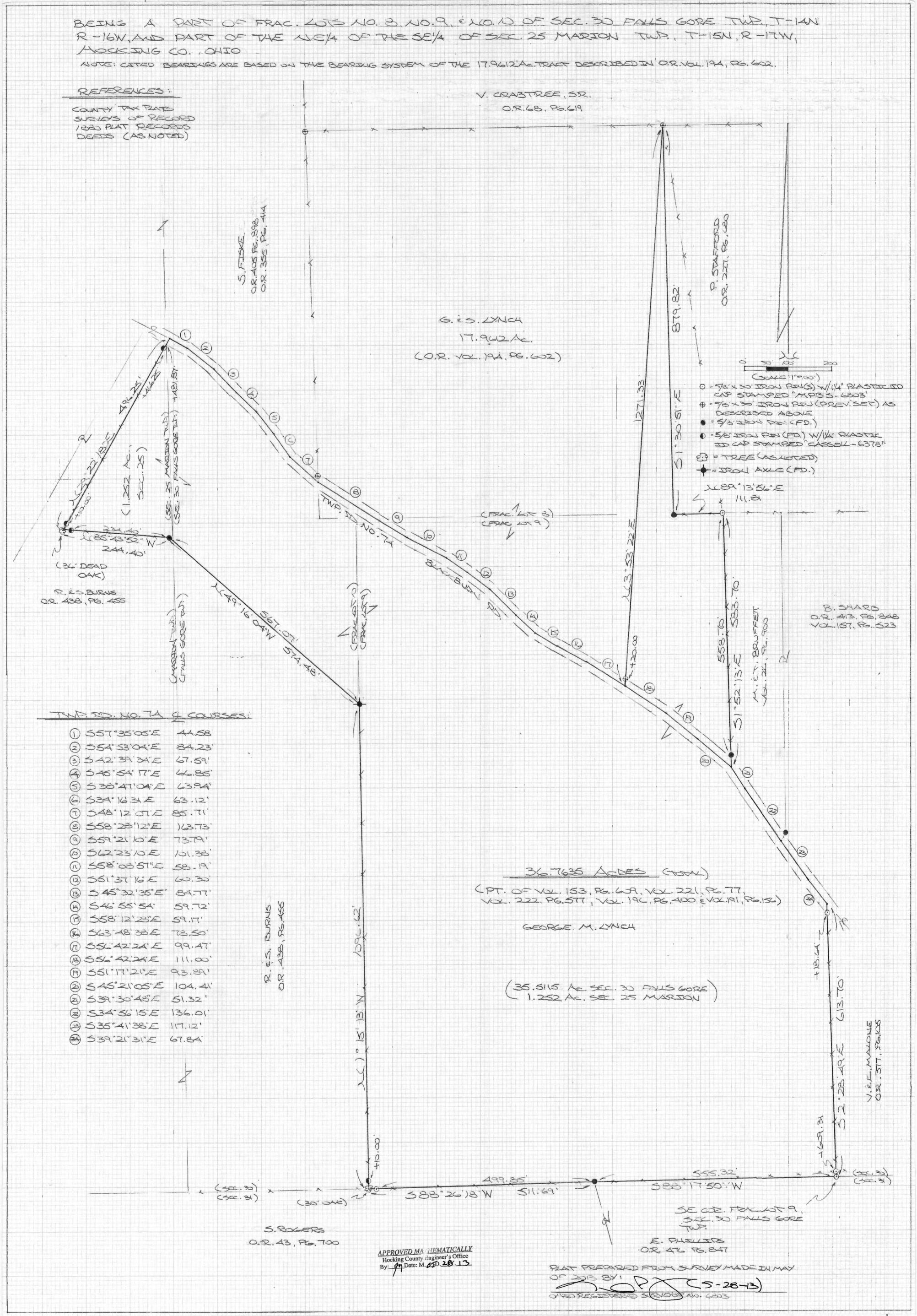
This description was prepared on September 25, 2006 by Jerry L. Cassell, Ohio Professional Surveyor No. 6378 and is based on an actual field survey of the premises in September of 2006 and existing public records.



Jeny L. Cassen, 1.0

Approved - Mathematically Hooking County Engineer's Office

BY WB DATE 09-28-2006



DESCRIPTION OF SURVEY FOR MR. AARON LYNCH

Being the remainder of the tracts of land transferred to George M. Lynch in Vol. 153, Pg. 609, Vol. 191, Pg. 156, Vol. 196, Pg. 400, Vol. 221, Pg. 77, and Vol. 222, Pg. 577, Hocking Co. Deed Records, situated in Frac. Lots No. 8, No. 9, and No. 10 of Sec. 30 Falls Gore Twp., T-14N, R-16W, and in the NE ¼ of the SE ¼ of Sec. 25 Marion Twp., T-15N, R-17W, Hocking Co., Ohio, and being more particularly described as follows:

Beginning at an iron pin set on the SE corner of Frac. Lot No. 9;

Thence with the south line of Sec. 30 the following two (2) courses:

- 1) S 88 degrees 17' 50" W a distance of 555.32 ft. to a 5/8" iron pin found on the NE corner of the 17.657 Ac. tract described in O.R. Vol. 43, Pg. 700;
- 2) S 88 degrees 26' 18" W, passing an iron pin set at 499.85 ft., going a total distance of 511.69 ft. to a 30" Oak tree found on the SE corner of the 16.105 Ac. tract described in O.R. Vol. 438, Pg. 455;

Thence, leaving the south line of Sec. 30 and with the easterly boundary of said tract the following four (4) courses:

- 1) N 1 degree 15' 13" W passing a Cassell pin found at 10.00 ft., going a total distance of 1096.62 ft. to an iron axle found;
- 2) N 49 degrees 16' 04" W, passing a point on the east line of Sec. 25 Marion Twp. at 567.07 ft., going a total distance of 574.48 ft. to a 5/8" iron pin found;
- 3) N 85 degrees 43' 52" W, passing a Cassell pin found at 234.40 ft., going a total distance of 244.40 ft. to a dead 36" Oak tree;
- 4) N 29 degrees 22' 18" E, passing Cassell pins found at 10.00 ft. and 466.25 ft. and passing the west line of Sec. 30 at 481.87 ft., going a total distance of 496.25 ft. to a point in the center of Twp. Rd. 74 (Blackburn Rd.);

Thence, with the centerline of said Twp. road the following seventeen (17) courses:

- 1) S 57 degrees 35' 05" E a distance of 44.58 ft. to a point;
- 2) S 54 degrees 53' 04" E a distance of 84.23 ft. to a point;
- 3) S 42 degrees 39' 34" E a distance of 67.59 ft. to a point;
- 4) S 45 degrees 54' 17" E a distance of 66.85 ft. to a point;
- 5) S 38 degrees 47' 04" E a distance of 63.94 ft. to a point;
- 6) S 34 degrees 16' 31" E a distance of 63.12 ft. to a point;
- 7) S 48 degrees 12' 07" E a distance of 85.71 ft. to a point, said point being the SW corner of the 17.9612 Ac. tract described in O.R. Vol. 194, Pg. 602;
- 8) S 58 degrees 28' 12" E a distance of 163.73 ft. to a point;
- 9) S 59 degrees 21' 10" E a distance of 73.79 ft. to a point;
- 10) S 62 degrees 23' 10" E a distance of 101.38 ft. to a point;
- 11) S 58 degrees 08' 57" E a distance of 58.19 ft. to a point;
- 12) S 51 degrees 37' 16" E a distance of 60.30 ft. to a point;
- 13) S 45 degrees 32' 35" E a distance of 84.77 ft. to a point;
- 14) S 46 degrees 55' 54" E a distance of 59.72 ft. to a point;
- 15) S 58 degrees 12' 28" E a distance of 59.17 ft. to a point;
- 16) S 63 degrees 48' 38" E a distance of 78.50 ft. to a point;
- 17) S 56 degrees 42' 54" E a distance of 99.47 ft. to a point;

Thence, leaving Twp. Rd. No. 74 and with the east line of the 17.9612 Ac. tract described in O.R. Vol. 194, Pg. 602, N 3 degrees 53' 22" E, passing an iron pin previously set at 20.00 ft., going a total distance of 1271.33 ft. to an iron pin previously set on the NE corner of said 17.9612 Ac. tract;

Thence S 1 degree 30' 51" E a distance of 879.82 ft. to a 5/8" iron pin found on the SW corner of the 22.9128 Ac. tract described in O.R. Vol. 227, Pg. 680;

Thence, with the south line of said tract, N 89 degrees 13' 56" E a distance of 111.81 ft. to an iron pin set on the NW corner of the 1.99 Ac. tract described in Vol. 216, Pg. 900;

Thence, with the west line of said 1.99 Ac. tract, S 1 degree 52' 13" E, passing a 5/8" iron pin found at 558.70 ft., going a total distance of 583.70 ft.to a point in the center of Twp. Rd. No. 74;

Thence with the centerline of said Twp. road the following four (4) courses:

- 1) S 39 degrees 30' 48" E a distance of 51.32 ft. to a point;
- 2) S 34 degrees 56' 15" E a distance of 136.01 ft. to a point;
- 3) S 35 degrees 41' 38" E a distance of 117.12 ft. to a point;
- 4) S 39 degrees 21' 31" E a distance of 67.84 ft. to a point;

Thence, leaving Twp. Rd. 74 and with an existing fence along the east line of Frac. Lot No. 9, S 2 degrees 28' 49" E, passing an iron pin set at 18.64 ft. and an iron pin set in an existing fence corner at 609.31 ft., going a total distance of 613.70 ft. to the place of beginning, containing 1.252 acres in Sec. 25 Marion Twp. and 35.5115 acres in Sec. 30 Falls Gore Twp., making a total of 36.7635 acres, more or less, and being subject to the right-of-way of Twp. Rd. No. 74 and all valid easements.

Cited bearings are based on the bearing system of the 17.9612 Ac. tract described in O.R. Vol. 194, Pg. 602.

All iron pins described as being set or previously set are 5/8" X 30" with a 1 1/4" plastic I.D. cap stamped "M.P.B. S-6803".

All Cassell pins described as being found are 5/8" with a 1 1/4" plastic I.D. cap stamped "Cassell-6378".

The above description is the result of an actual survey made by Michael P. Berry, Ohio Registered Surveyor No. 6803, in May of 2013.

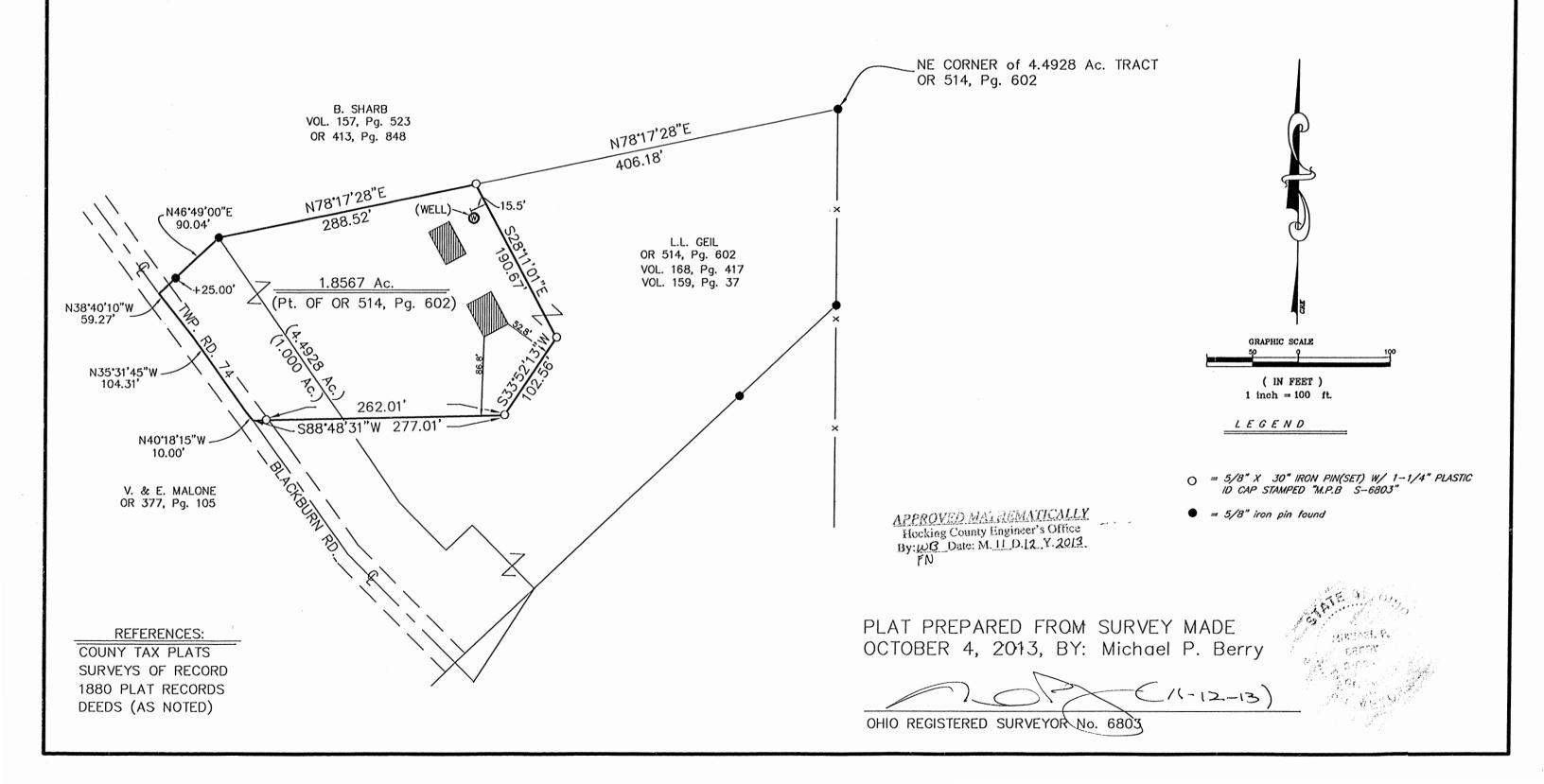
Michael P. Berry

#6803

APPROVED MATHEMATICALLY
Hocking County Engineer's Office
By: M.Date: M.O.D.28X.1.3

BEING A PART OF FRAC. LOT No. 8 IN THE W1/2 OF THE SW1/4 OF SECTION 30,T-14N, R-16W, FALLS GORE TOWNSHIP, HOCKING COUNTY, OHIO

NOTE: CITED BEARINGS ARE BASED ON THE NORTH LINE OF THE 4.4928 AC. TRACT DESCRIBED IN OR 514, Pg 602 AS RUNNING N78° 17'28"E.



DESCRIPTION OF 1.8567 ACRE TRACT

Being a part of the 1.000 Ac. and 4.4928 Ac. tracts described in Vol. 514, Pg. 602, Hocking Co. Official Records, situated in Frac. Lot No. 8 of the W ½ of the SW ¼ of Sec. 30 Falls Gore Twp., T-14N, R-16W, Hocking Co., Ohio, and being more particularly described as follows:

Beginning at an iron pin set on the north line of said 4.4982 Ac. tract from which a 5/8" iron pin found on the northeasterly corner of said tract bears N 78 degrees 17' 28" E a distance of 406.18 ft.;

Thence with new lines the following three (3) courses:

- 1) S 28 degrees 11' 01" E a distance of 190.67 ft. to an iron pin set;
- 2) S 33 degrees 52' 13" W a distance of 102.56 ft. to an iron pin set;
- 3) S 88 degrees 48' 31" W, passing an iron pin set at 262.01 ft., going a total distance of 277.01 ft. to a point in the center of Twp. Rd. 74 (Blackburn Rd.);

Thence with the centerline of said Twp. road the following three (3) courses:

- 1) N 40 degrees 18' 15" W a distance of 10.00 ft. to a point;
- 2) N 35 degrees 31' 45" W a distance of 104.31 ft. to a point;
- 3) N 38 degrees 40' 10" W a distance of 59.27 ft. to a point;

Thence leaving Twp. Rd. 74 and with the northerly lines of said 1.000 Ac. and 4.4928 Ac. tracts the following two (2) courses:

- 1) N 46 degrees 49' 00" E, passing a 5/8" iron pin found at 25.00 ft., going a total distance of 90.04 ft. to a 5/8" iron pin found;
- 2) N 78 degrees 17' 28" E a distance of 288.52 ft. to the place of beginning, containing 1.8567 acres, more or less, and being subject to the right-of-way of Twp. Rd. No. 74 and all valid easements.

Cited bearings are based on the north line of the 4.4928 Ac. tract described in O.R. Vol. 514, Pg. 602, as running N 78 degrees 17' 28" E.

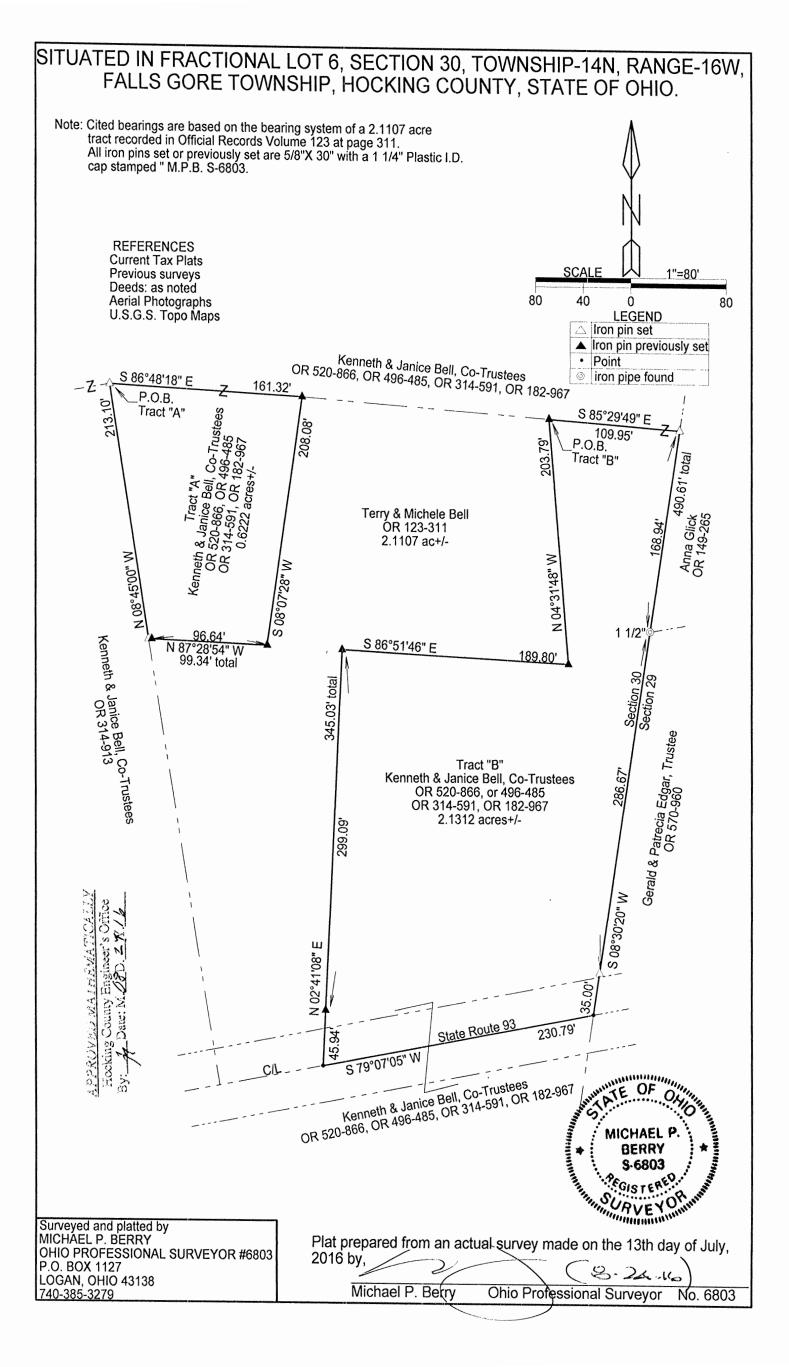
All iron pins described as being set are 5/8" X 30" with a 1 1/4" plastic I.D. cap stamped "M.P.B. S-6803".

The above description is the result of an actual survey made by Michael P. Berry, Ohio Registered Surveyor No. 6803, on October 4, 2013.

APPROVED MATHEMATICALLY
Hocking County Engineer's Office
By: WB Date: M.H. D. 12 Y. 2013
FN

Michael P. Berry

#6803



DESCRIPTION OF SURVEY FOR MR. & MRS. TERRY BELL

TRACT "A":

Being a part of the tract of land described in Vol. 520, Pg. 866, Vol. 496, Pg. 485, Vol. 314, Pg. 591, Vol. 182, Pg. 967, Hocking County Official Records, situated in Frac. Lot No. 6 of Sec. 30, Falls Gore Twp., T-14N, R-16W, Hocking County, Ohio, and being more particularly described as follows:

Beginning at an iron pin set on the NE corner of the 5.177 Ac. tract described in O.R. Vol. 314, Pg. 913;

Thence, with a new line, S 86 degrees 48' 18" E a distance of 161.32 ft. to an iron pin previously set on the northwesterly corner of the 2.1107 Ac. tract described in O.R.123, Pg. 311;

Thence with part of the westerly boundary of said 2.1107 Ac. tract the following two (2) courses:

- 1) S 8 degrees 07' 28" W a distance of 208.08 ft. to an iron pin previously set;
- 2) N 87 degrees 28' 54" W, passing an iron pin previously set at 96.64 ft., going a total distance of 99.34 ft. to an iron pin set on the east line of the previously cited 5.177 Ac. tract;

Thence, with said east line, N 8 degrees 45' 00" W a distance of 213.10 ft. to the place of beginning, containing 0.6222 acres, more or less, and being subject to all valid easements.

Cited bearings are based on the bearing system of the 2.1107 Ac. tract described in O.R. Vol. 123, Pg. 311.

All iron pins described as being set or previously set are 5/8" X 30" with a 1 1/4" plastic I.D. cap stamped "M.P.B. S-6803".

The above description is the result of an actual survey made by Michael P. Berry, Ohio Registered Surveyor No. 6803, on July 13, 2016.

APPROVED MATHEMATICALLY
Hocking County Engineer's Office
By: 71Date: M.03 D.248.16

Michael P. Berry

#6803

DESCRIPTION OF SURVEY FOR MR. & MRS. TERRY BELL

TRACT "B":

Being a part of the tract of land described in Vol. 520, Pg. 866, Vol. 496 Pg. 485, Vol. 314, Pg. 591, Vol. 182, Pg. 967, Hocking County Official Records, situated in Frac. Lot No. 6 of Sec. 30, Falls Gore Twp., T-14N, R-16W, Hocking County, Ohio, and being more particularly described as follows:

Beginning at an iron pin previously set on the northeasterly corner of the 2.1107 Ac. tract described in O.R. Vol. 123, Pg. 311;

Thence, with a new line, S 85 degrees 29' 49" E a distance of 109.95 ft. to an iron pin set on the east line of Sec. 30;

Thence, with said section line, S 8 degrees 30' 20" W, passing a 1 ½" iron pipe found at 168.94 ft., and passing an iron pin set at 455.61 ft., going a total distance of 490.61 ft. to a point in the centerline of St. Rt. 93;

Thence, leaving said section line and with the centerline of said St. Rt. 93, S 79 degrees 07' 05" W a distance of 230.79 ft. to a point on the southeasterly corner of the previously cited 2.1107 Ac. tract;

Thence leaving St. Rt. 93 and with the east boundary of said 2.1107 Ac. tract the following three (3) courses;

- 1) N 2 degrees 41' 08" E, passing an iron pin previously set at 45.94 ft., going a total distance of 345.03 ft. to an iron pin previously set;
- S 86 degrees 51' 46" E a distance of 189.80 ft. to an iron pin previously set;
- 3) N 4 degrees 31' 48" W a distance of 203.79 ft. to the place of beginning, containing 2.1312 acres, more or less, and being subject to the right-of-way of St. Rt. 93 and all valid easements.

Cited bearings are based on the bearing system of the 2.1107 Ac. tract described in O.R. Vol. 123, Pg. 311.

All iron pins described as being set or previously set are 5/8" X 30" with a 1 1/4" plastic I.D. cap stamped "M.P.B. S-6803".

The above description is the result of an actual survey made by Michael P. Berry, Ohio Registered Surveyor No. 6803, on July 13, 2016.

OF SHI

OF

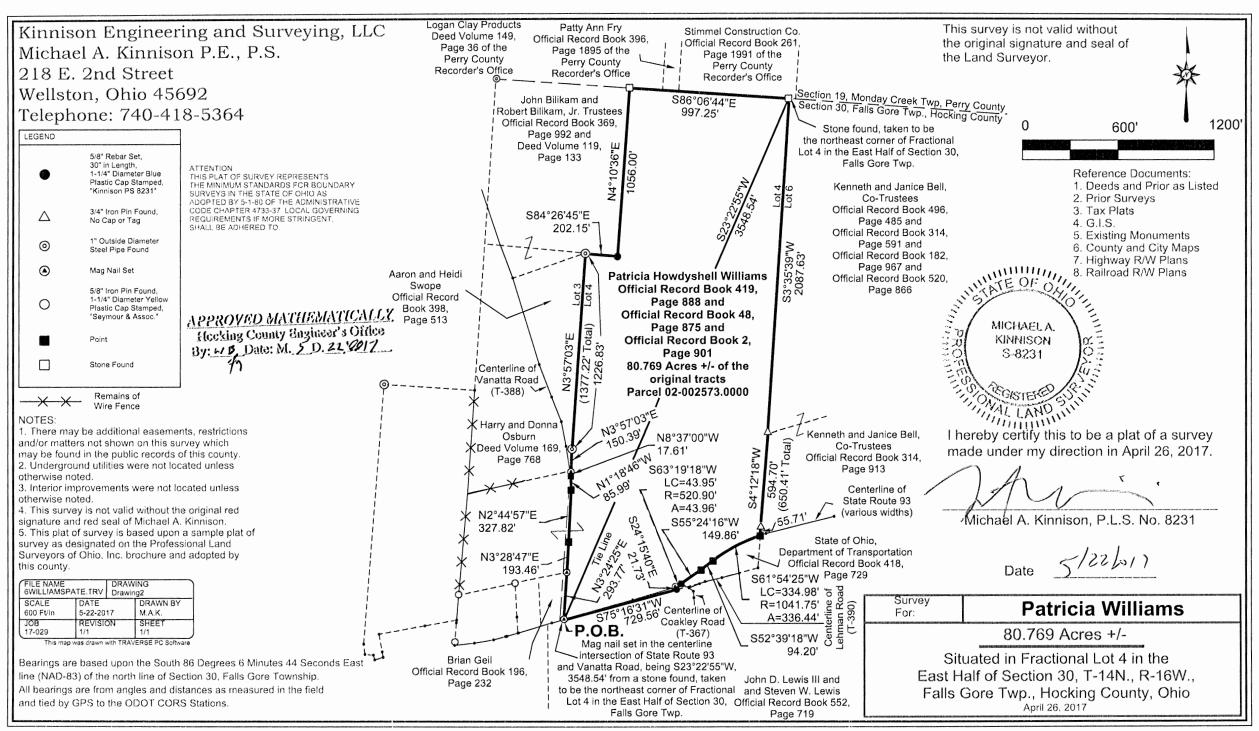
BERRY S-6803

<u>APPROYED MATHEMATICALLY</u> Hocking County Engineer's Office By: 1 Date: M. 08 D. 2 . 16

Mighael P. Berry

46803

B-24-16



Survey for Patricia Williams 80.769 Acres more or less

Situated in the State of Ohio, County of Hocking, Township of Falls Gore, being in Fractional Lot 4, in the East Half of Section 30, Township 14N., Range 16W. and being a part of the original tract as transferred to Patricia Howdyshell Williams and recorded in Official Record Book 419, Page 888 and Official Record Book 48, Page 875 and Official Record Book 2, Page 901 (Parcel 02-002573.0000) and being bounded and described as follows:

Beginning at a stone found, taken to be the northeast corner of said Fractional Lot 4;

thence, South 23 degrees 22 minutes 55 seconds West a distance of 3548.54 feet to a mag nail set in the centerline intersection of Vanatta Road (T-388) and State Route 93 (various widths), taken to be in the northerly line of a tract as conveyed to John D. Lewis III and Steven W. Lewis and recorded in Official Record Book 552, Page 719 and being the principle **Point of Beginning** of this survey;

thence with the centerline of said Vanatta Road, being a division line through said tract that this survey is a part for the next 4 calls:

- 1. North 3 degrees 24 minutes 25 seconds East a distance of 293.77 feet to a mag nail set; thence
- 2. North 3 degrees 28 minutes 47 seconds East a distance of 193.46 feet to a point; thence
- 3. North 2 degrees 44 minutes 57 seconds East a distance of 327.82 feet to a point; thence
- 4. North 1 degrees 18 minutes 46 seconds West a distance of 85.99 feet to a point; thence
- 4. North 8 degrees 37 minutes 0 seconds West a distance of 17.61 feet to a mag nail set, taken to be in the west line of said Lot 4, taken to be the southeasterly corner of a tract as conveyed to Aaron and Heidi Swope and recorded in Official Record Book 398, Page 513;

thence leaving the centerline of said Vanatta Road and with a line taken to be the west line of said Lot 4, taken to be the easterly line of said tract as conveyed to Aaron and Heidi Swope, North 3 degrees 57 minutes 3 seconds East a distance of 1377.22 feet to a 1" outside diameter steel pipe found, taken to be the northeasterly corner of said tract as conveyed to Aaron and Heidi Swope, taken to be in the southerly line of a tract as conveyed to John Bilikam and Robert Bilikam, Jr., Trustees and recorded in Official Record Book 369, Page 992 and Deed Volume 119, Page 133, passing a 1" outside diameter steel pipe found at a distance of 150.39 feet;

thence with a line taken to be the southerly line of said tract as conveyed to John Bilikam and Robert Bilikam, Jr., Trustees, South 84 degrees 26 minutes 45 seconds East a distance of 202.15 feet to an iron pin set, taken to be the southeasterly corner of said tract as conveyed to John Bilikam and Robert Bilikam, Jr., Trustees;

thence leaving the west line of said Lot 4 and with a line taken to be the easterly line of said tract as conveyed to John Bilikam and Robert Bilikam, Jr., Trustees, North 4 degrees 10 minutes 36 seconds East a distance of 1056.00 feet to a stone found, taken to be in the north line of said Section 30, taken to be in the south line of Section 19, Monday Creek Township, Perry County, taken to be in the north line of said Lot 4, taken to be the northeasterly corner of said tract as conveyed to John Bilikam and Robert Bilikam, Jr., Trustees, taken to be in the southerly line of a tract as conveyed to Logan Clay Products and recorded in Deed Volume 149, Page 36 of the Perry County Recorder's office;

thence with a line taken to be the north line of said Section 30, taken to be the south line of said Section 19, Monday Creek Township, Perry County, taken to be the north line of Lot 4, taken to be the southerly line of said tract as conveyed to Logan Clay Products and continuing with a line taken to be the southerly lines of a tract as conveyed to Patty Ann Fry and recorded in Official Record Book 396, Page 1895 of the Perry County Recorder's office and a tract as conveyed to Stimmel Construction Company and recorded in Official Record Book 261, Page 1991 of the Perry County Recorder's office, South 86 degrees 6 minutes 44 seconds East a distance of 997.25 feet to a stone found, taken to be in the north line of said Section 30, taken to be in the south line of Section 19, Monday Creek Township, Perry County, taken to be the northeast corner of said Lot 4, taken to be in the southerly line of said tract as conveyed to Stimmel Construction Company, taken to be the northwesterly corner of a tract as conveyed to Kenneth and Janice Bell, Co-Trustees and recorded in Official Record Book 496, Page 485 and Official Record Book 314, Page 591 and Official Record Book 182, Page 967 and Official Record Book 520, Page 866;

thence leaving the north line of said Section 30 and with a line taken to be the east line of said Lot 4, taken to be the westerly line of said tract as conveyed to Kenneth and Janice Bell, Co-Trustees, South 3 degrees 35 minutes 39 seconds West a distance of 2087.63 feet to a 3/4" iron pin found (no cap or tag), taken to be the southwesterly corner of said tract as conveyed to Kenneth and Janice Bell, Co-Trustees and recorded in Official Record Book 496, Page 485 and Official Record Book 314, Page 591 and Official Record Book 182, Page 967 and Official Record Book 520, Page 866, taken to be the northwesterly corner of a tract as conveyed to Kenneth and Janice Bell, Co-Trustees and recorded in Official Record Book 314, Page 913;

thence with a line taken to be the east line of said Lot 4, taken to be the westerly line of said tract as conveyed to Kenneth and Janice Bell, Co-Trustees, South 4 degrees 12 minutes 18 seconds West a distance of 650.41 feet to a point in the centerline of said State Route 93, taken to be the southwesterly corner of said tract as conveyed to Kenneth and Janice Bell, Co-Trustees, taken to be the northeasterly corner of a tract as conveyed to the State of Ohio, Department of Transportation and recorded in Official Record Book 418, Page 729, passing a 3/4" iron pin found (no cap or tag) at a distance of 594.70 feet;

thence with the centerline of said State Route 93, taken to be the northerly line of said tract as conveyed to the State of Ohio, Department of Transportation and leaving the east line of said Lot 4 for the next 4 calls:

- 1. With a curve to the left having a long chord bearing of South 61 degrees 54 minutes 25 seconds West, a long chord distance of 334.98 feet an arc length of 336.44 feet and a radius of 1041.75 feet to a point; thence
- 2. South 52 degrees 39 minutes 18 seconds West a distance of 94.20 feet to a point; thence
- 3. South 55 degrees 24 minutes 16 seconds West a distance of 149.86 feet to a point; thence
- 4. With a curve to the right having a long chord bearing of South 63 degrees 19 minutes 18 seconds West, a long chord distance of 43.95 feet, an arc length of 43.96 feet and a radius of 520.90 feet to a mag nail set;

thence leaving the centerline of said State Route 93 and with a line taken to be the westerly line of said tract as conveyed to the State of Ohio, Department of Transportation, South 24 degrees 15 minutes 40 seconds East a distance of 21.73 feet to an iron pin set, taken to be the southwesterly corner of said tract as conveyed to the State of Ohio, Department of Transportation, taken to be in the northerly line of a tract as conveyed to said John D. Lewis III and Steven W. Lewis and recorded in Official Record Book 552, Page 719;

thence with a line taken to be the northerly line of said tract as conveyed to said John D. Lewis III

and Steven W. Lewis, South 75 degrees 16 minutes 31 seconds West a distance of 729.56 feet to the **Point of Beginning** and containing 80.769 acres more or less and subject to all legal rights-of way, restrictions, reservations, zoning and easements of record.

All iron pins set are 5/8" steel rebar, 30 inches in length with a 1-1/4" diameter blue plastic cap stamped "Kinnison PS 8231".

All Deed Volumes and Official Record Books are referenced to the Hocking County Recorder's Office unless otherwise noted.


Bearings are based upon the South 86 degrees 6 minutes 44 seconds East line (NAD-83) of the north line of Section 30, Falls Gore Township. All other bearings are from angles and distances as measured in the field and tied by GPS to the ODOT CORS stations.

A survey of this property was completed on April 26, 2017 under the supervision of Michael A. Kinnison, Engineer and Surveyor, 218 E. 2nd Street, Wellston, Ohio. Registered Surveyor Number 8231

APPROVED MATHEMATICALLY

More than County Engineer's Office

By: Date: M. C.D. 221. Les7

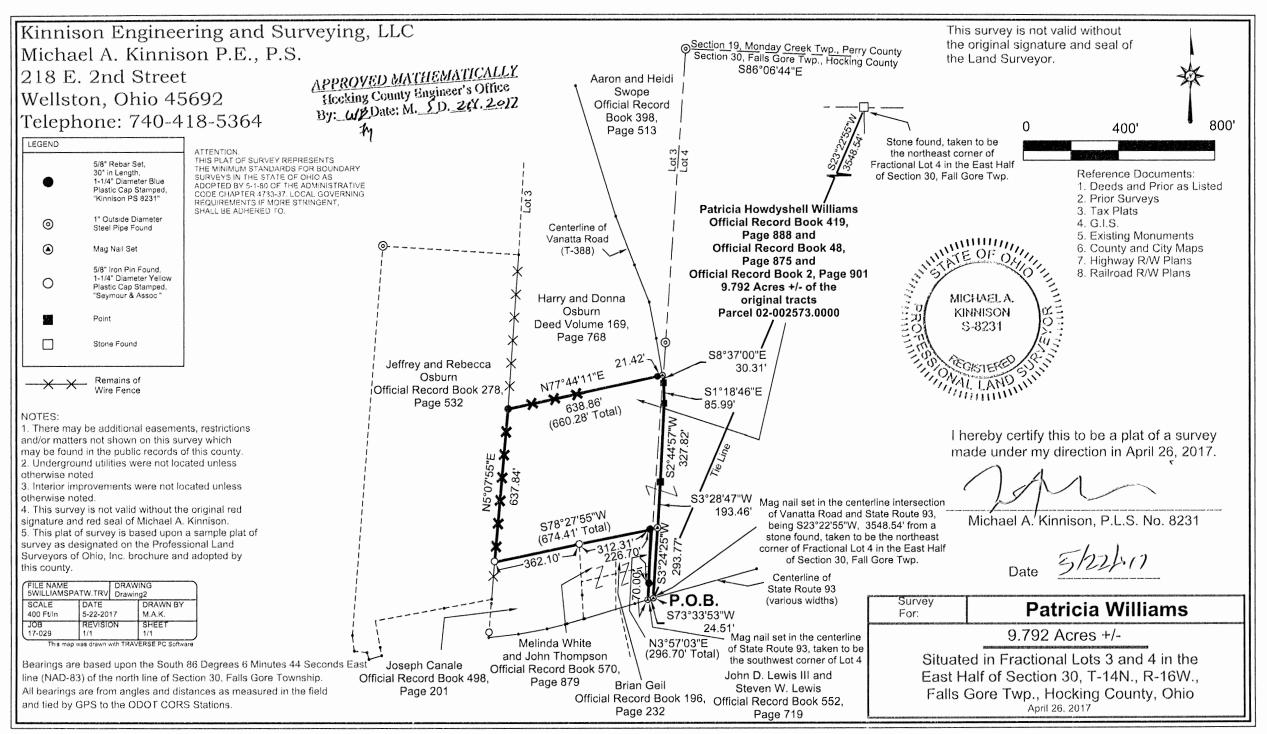


Michael A. Kinnison, P.L.S. No. 8231

Date

5/22/17

***************** End of Description ****************



Survey for Patricia Williams 9.792 Acres more or less

Situated in the State of Ohio, County of Hocking, Township of Falls Gore, being in Fractional Lots 3 and 4, in the East Half of Section 30, Township 14N., Range 16W. and being a part of the original tract as transferred to Patricia Howdyshell Williams and recorded in Official Record Book 419, Page 888 and Official Record Book 48, Page 875 and Official Record Book 2, Page 901 (Parcel 02-002573.0000) and being bounded and described as follows:

Beginning at a stone found, taken to be the northeast corner of said Fractional Lot 4;

thence, South 23 degrees 22 minutes 55 seconds West a distance of 3548.54 feet to a mag nail set in the centerline intersection of Vanatta Road (T-388) and State Route 93 (various widths), taken to be in the northerly line of a tract as conveyed to John D. Lewis III and Steven W. Lewis and recorded in Official Record Book 552, Page 719 and being the principle **Point of Beginning** of this survey;

thence with the centerline of said State Route 93, taken to be the northerly line of said tract as conveyed to John D. Lewis III and Steven W. Lewis, South 73 degrees 33 minutes 53 seconds West a distance of 24.51 feet to a mag nail set, taken to be the southwest corner of said Lot 4, taken to be in the northerly line of said tract as conveyed to John D. Lewis III and Steven W. Lewis, taken to be the southeasterly corner of a tract as conveyed to Brian Geil and recorded in Official Record Book 196, Page 232;

thence leaving the centerline of said State Route 93 and with a line taken to be the west line of said Lot 4, taken to be the easterly line of said tract as conveyed to Brian Geil, North 3 degrees 57 minutes 3 seconds East a distance of 296.70 feet to an iron pin set, taken to be in the west line of said Lot 4, taken to be the northeasterly corner of said tract as conveyed to Brian Geil, passing an iron pin set at a distance of 70.00 feet;

thence leaving the west line of said Lot 4 and with a line taken to be the northerly line of said tract as conveyed to Brian Geil and continuing with a line taken to be the northerly lines of a tract as conveyed to Melinda White and John Thompson and recorded in Official Record Book 570, Page 879 and a tract as conveyed to Joseph Canale and recorded in Official Record Book 498, Page 201, South 78 degrees 27 minutes 55 seconds West a distance of 674.41 feet to a 5/8" iron pin found (with a 1-1/4" diameter yellow cap stamped "Seymour & Assoc."), taken to be in the west line of said Lot 3, taken to be the northwesterly corner of said tract as conveyed to Joseph Canale, taken to be in the easterly line of a tract as conveyed to Jeffrey and Rebecca Osburn and recorded in Official Record Book 278, Page 532, passing a 5/8" iron pin found (with a 1-1/4" diameter yellow cap stamped "Seymour & Assoc.") at a distance of 312.31 feet;

thence with a line taken to be the west line of said Lot 3, taken to be the easterly line of said tract as conveyed to Jeffrey and Rebecca Osburn, North 5 degrees 7 minutes 55 seconds East a distance of 637.84 feet to an iron pin set, taken to be in the easterly line of said tract as conveyed to Jeffrey and Rebecca Osburn, taken to be the southwesterly corner of a tract as conveyed to Harry and Donna Osburn and recorded in Deed Volume 169, Page 768;

thence leaving the west line of said Lot 3 and with a line taken to be the southerly line of said tract as conveyed to Harry and Donna Osburn, North 77 degrees 44 minutes 11 seconds East a distance of 660.28 feet to a mag nail set in the centerline of said Vanatta Road, taken to be the southeasterly corner of said tract as conveyed to Harry and Donna Osburn, taken to be in the westerly line of a tract as conveyed to Aaron and Heidi Swope and recorded in Official Record Book 398, Page 513, passing an iron pin set at a distance of 638.86 feet;

thence with the centerline of said Vanatta Road, taken to be the westerly line of said tract as conveyed to Aaron and Heidi Swope, South 8 degrees 37 minutes 0 seconds East a distance of 30.31 feet to a point in the centerline of said Vanatta Road, taken to be the southeasterly corner of said tract as conveyed to Aaron and Heidi Swope, taken to be the east line of said Lot 3;

thence continuing with the centerline of said Vanatta Road and leaving the east line of said Lot 3, being a division line through said tract that this survey is a part for the next 4 calls:

- 1. South 1 degrees 18 minutes 46 seconds East a distance of 85.99 feet to a point; thence
- 2. South 2 degrees 44 minutes 57 seconds West a distance of 327.82 feet to a point; thence
- 3. South 3 degrees 28 minutes 47 seconds West a distance of 193.46 feet to a point; thence
- 4. South 3 degrees 24 minutes 25 seconds West a distance of 293.77 feet to the **Point of Beginning** and containing 9.792 acres more or less and subject to all legal rights-of way, restrictions, reservations, zoning and easements of record.

All iron pins set are 5/8" steel rebar, 30 inches in length with a 1-1/4" diameter blue plastic cap stamped "Kinnison PS 8231".

All Deed Volumes and Official Record Books are referenced to the Hocking County Recorder's Office unless otherwise noted.

Bearings are based upon the South 86 degrees 6 minutes 44 seconds East line (NAD-83) of the north line of Section 30, Falls Gore Township. All other bearings are from angles and distances as measured in the field and tied by GPS to the ODOT CORS stations.

A survey of this property was completed on April 26, 2017 under the supervision of Michael A. Kinnison, Engineer and Surveyor, 218 E. 2nd Street, Wellston, Ohio. Registered Surveyor Number 8231.

APPROVED MATHEMATICALLY
Hocking County Engineer's Office
By 21 Date: M.5 D. 24.201)

Separate of the control of

Michael A. Kinnison, P.L.S. No. 8231

Date

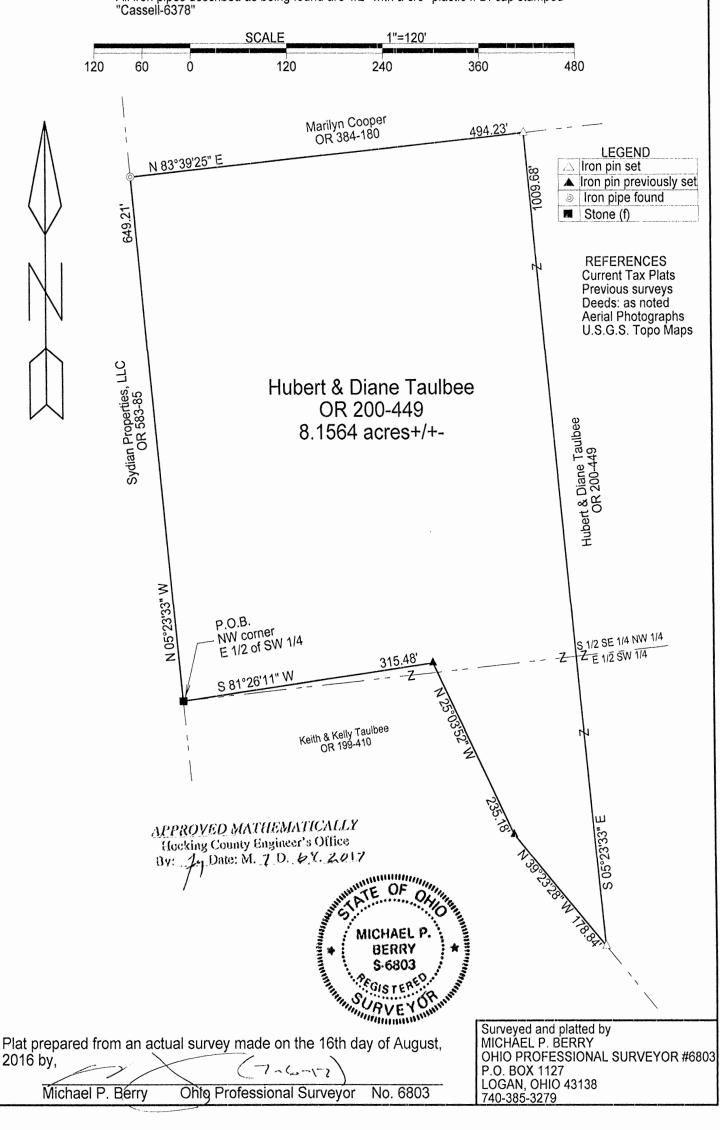
************************** End of Description *******************

SITUATED IN THE EAST HALF OF THE SOUTHWEST QUARTER AND THE SOUTH HALF OF THE SOUTHEAST QUARTER OF THE NORTHWEST QUARTER OF SECTION 30, TOWNSHIP-14N, RANGE-16W, FALLS GORE TOWNSHIP, HOCKING COUNTY, STATE OF OHIO.

Note: Cited bearings are based on the bearing system of the 65.654 Ac. tract described in Deed Vol. 200, Pg. 449.

All iron pins described as being set or previously set are 5/8" X 30" with a 1 1/4" plastic I.D. cap stamped " M.P.B. S-6803".

All iron pipes described as being found are 1/2" with a 3/8" plastic I. D. cap stamped



DESCRIPTION OF SURVEY FOR MR. HUBERT TAULBEE

Being a part of the 65.654 Ac. tract described in Vol. 200, Pg. 449, Hocking County Official Records, situated in the E ½ of the SW ¼ and the S ½ of the SE ¼ of the NW ¼ of Sec. 30, Falls Gore Twp., T-14N, R-16W, and being more particularly described as follows:

Beginning at a stone monument found on the NW corner of said E ½ of the SW ¼;

Thence, with the west line of said SE ¼ of the NW ¼, N 5 degrees 23' 33" W a distance of 649.21 ft. to an iron pipe found on the NW corner of said 65.654 Ac. parent tract;

Thence, with the north line of said tract, N 83 degrees 39' 25" E a distance of 494.23 ft. to an iron pin set;

Thence, with a new line, S 5 degrees 23' 33" E a distance of 1009.68 ft. to an iron pin set on the easterly boundary of the 7.6155 Ac. tract described in O.R. Vol. 199, Pg. 410;

Thence with the easterly and northerly boundary of said tract the following three (3) courses:

- 1) N 39 degrees 23' 28" W a distance of 178.84 ft. to an iron pin previously set;
- 2) N 25 degrees 03' 52" W a distance of 235.18 ft. to an iron pin previously set;
- 3) S 81 degrees 26' 11" W a distance of 315.48 ft. to the place of beginning, containing 8.1564 acres, more or less, and being subject to all valid easements.

Cited bearings are based on the bearing system of the 65.654 Ac. tract described in Deed Vol. 200, Pg. 449.

All iron pins described as being set or previously set are 5/8" X 30" with a 1 1/4" plastic I.D. cap stamped "M.P.B. S-6803".

All iron pipes described as being found are ½" with a 3/8" plastic I.D. cap stamped "Cassell-6378".

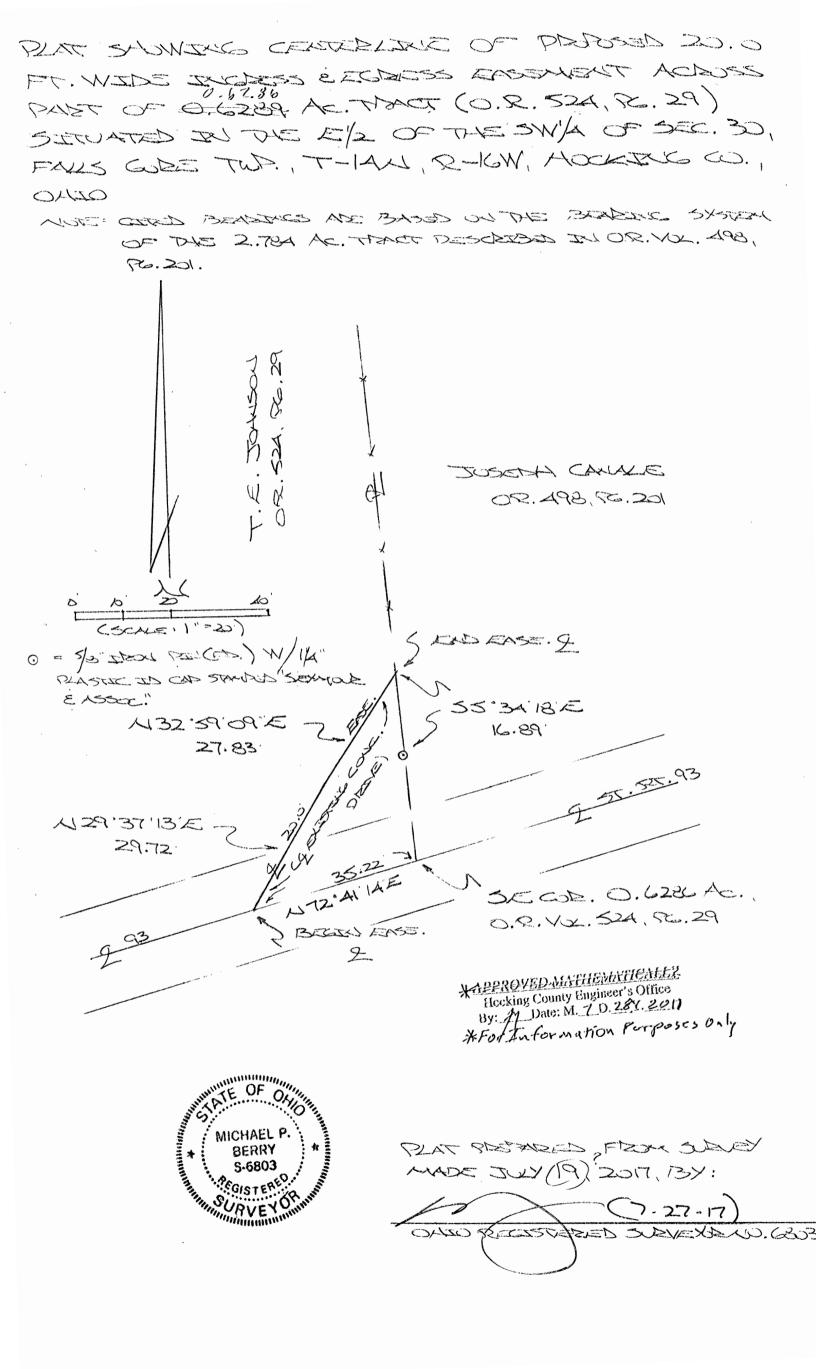
The above description is the result of an actual survey made by Michael P. Berry, Ohio Registered Surveyor No. 6803, on August 16, 2016.

CHAEL

APPROVED MAINEMATICALLY
Hocking County Engineer's Office
By: 12 Date: M. 7.D. L.Y. 2017

Michael P. Berry

#6803



DESCRIPTION OF 20.0 FT. WIDE EASEMENT

Being a 20.0 ft. wide easement for the purpose of ingress and egress across part of the 0.6286 Ac. tract described in O.R. Vol. 524, Pg. 29, situated in the E ½ of the SW ¼ of Sec. 30, Falls Gore Twp., T-14N, R-16W, Hocking County, Ohio. The centerline of said easement is described as follows:

Beginning at a point in the center of St. Rt. 93 from which the SE corner of said 0.6286 Ac. tract bears N 72 degrees 41' 14" E a distance of 35.22 ft.;

Thence leaving St. Rt. 93 and with the centerline of and existing concrete drive the following two (2) courses:

1) N 29 degrees 37' 13" E a distance of 29.72 ft. to a point;

2) N 32 degrees 59' 09" E a distance of 27.83 ft. to the point of termination on the west line of the 2.784 Ac. tract described in O.R. Vol. 498, Pg. 201, said point being referenced by a 5/8" iron pin found with a 1 1/4" plastic I.D. cap stamped "Seymour & Assoc." which bears S 5 degrees 34' 18" E a distance of 16.89 ft.;

Cited bearings are based on the bearing system of the 2.784 Ac. tract described in O.R. Vol. 498, Pg. 201.

The above description is the result of an actual survey made by Michael P. Berry, Ohio Registered Surveyor No. 6803, on July 18, 2017.

MICHAEL P.

MICHAEL P.

S.6803

RGISTEREO

ROUNDING

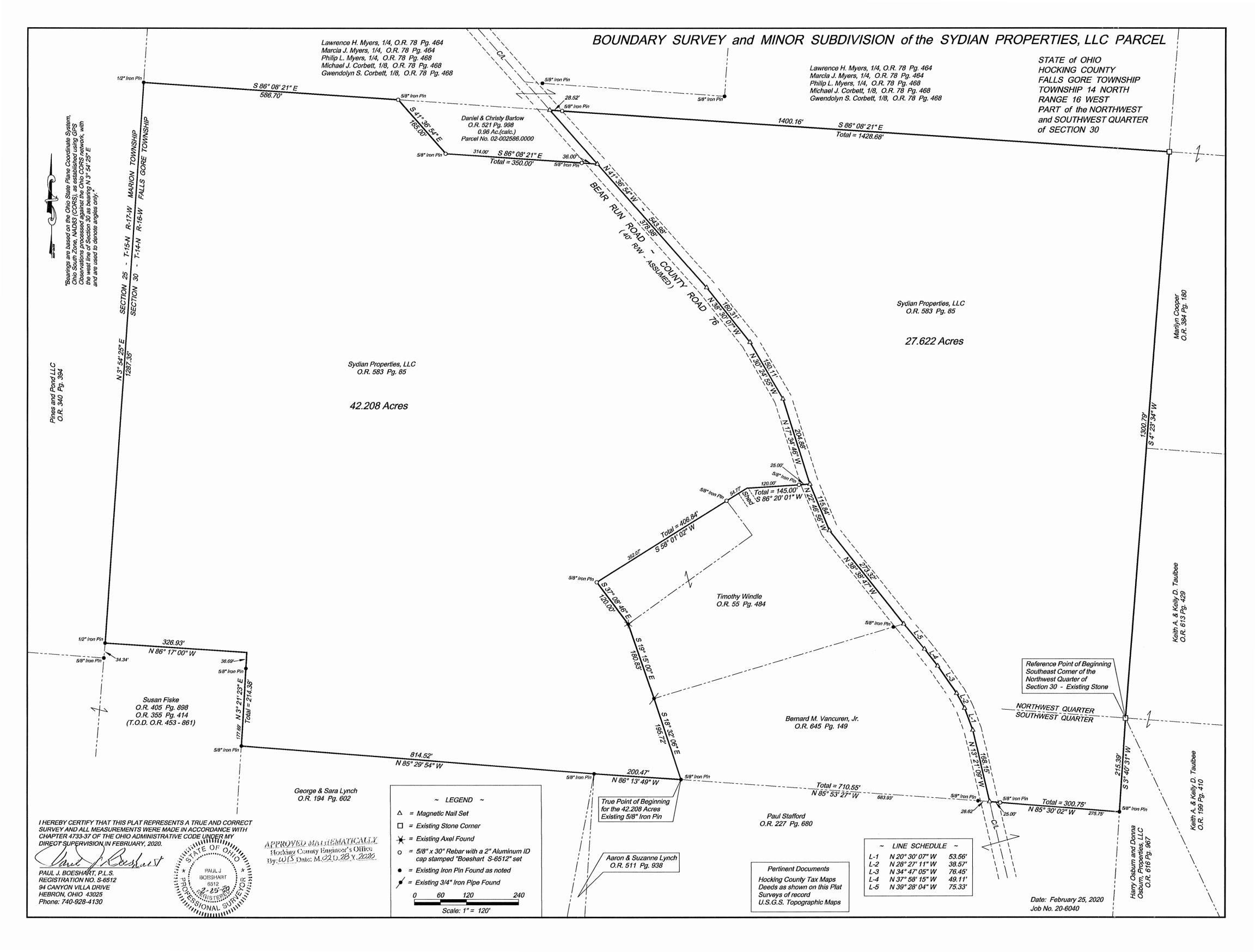
Michael P. Berry #6803

Hocking County Engineer's Office

Hocking County Engineer's Office

By: 4 Date: M. 7.D. 20.7.2011

For Enformation Purposes only



PAUL J. BOESHART, PLS Email: pjboeshart@hotmail.com

94 CANYON VILLA DRIVE HEBRON, OH 43025

Ph: 740-928-4130

February 20, 2020 Job No. 20-6040

Surveyor's Description ~ Part of Parcel No. 02-002589.0000 ~ 27.622 Acres,

The parcel herein described is known as being a part of the same lands conveyed to Sydian Properties, LLC as described in Official Record 583 Page 85 and is situated in the Northwest Quarter of Section 30 in Falls Gore Township, Township 14 North in Range 16 West in Hocking County, Ohio and is better described as follows:

Beginning for a reference at the Southeast Corner of the Northwest Quarter of Section 30 at an existing Stone Corner;

Thence, with the west line of Harry Osburn and Donna Osburn Properties, LLC (O.R. 616 Pg. 967), South 3 degrees 40 minutes 31 seconds West, 215.39 feet to an existing 5/8" iron pin;

Thence, with the north line of Paul Stafford (O.R. 227 Pg. 680), North 85 degrees 30 minutes 02 seconds West, 300.75 feet to a set Magnetic Nail in the center of Bear Run Road (County Road 76);

Thence, with the said road and the east line of Bernard M. Vancuren, Jr. (O.R. 645 Pg. 149) and Timothy Windle (O.R. 55 Pg. 484), the following (8) eight courses:

- 1.) North 13 degrees 21 minutes 09 seconds West, 168.15 feet to a set Magnetic Nail;
- 2.) Thence, North 20 degrees 30 minutes 07 seconds West, 53.56 feet to a set Magnetic Nail;
- 3.) Thence, North 28 degrees 27 minutes 11 seconds West, 38.57 feet to a set Magnetic Nail;
- 4.) Thence, North 34 degrees 47 minutes 05 seconds West, 76.45 feet to a set Magnetic Nail;
- 5.) Thence, North 37 degrees 58 minutes 15 seconds West, 49.11 feet to a set Magnetic Nail;
- 6.) Thence, North 39 degrees 28 minutes 04 seconds West, 75.33 feet to a set Magnetic Nail; 7.) Thence, North 38 degrees 38 minutes 47 seconds West, 273.32 feet to a set Magnetic Nail;
- 8.) Thence, North 22 degrees 46 minutes 56 seconds West, 115.84 feet to a set Magnetic Nail;

Thence, continuing with the said road on a new line through the Sydian Properties, LLC parcel, the following (4) four courses:

- 1.) North 17 degrees 34 minutes 46 seconds West, 204.88 feet to a set Magnetic Nail;
- 2.) Thence, North 30 degrees 24 minutes 55 seconds West, 150.11 feet to a set Magnetic Nail;
- 3.) Thence, North 38 degrees 30 minutes 07 seconds West, 160.31 feet to a set Magnetic Nail;
- 4.) Thence, North 41 degrees 36 minutes 54 seconds West, passing a set Magnetic Nail at 378.98 feet, a total distance of 543.98 feet to a set Magnetic Nail;

Thence, leaving the said road and with the south line of Lawrence H. Myers, 1/4, (O.R. 78 Pg. 464), Marcia J. Myers, 1/4, (O.R. 78 Pg. 464), Philip L. Myers, 1/4, (O.R. 78 Pg. 468), Michael J. Corbett, 1/8, (O.R. 78 Pg. 468), Gwendolyn S. Corbett, 1/8, (O.R. 78 Pg. 468), South 86 degrees 08 minutes 21 seconds East, passing a set 5/8" iron pin at 28.52 feet, a total distance of 1428.68 feet to an existing Stone Corner;

Thence, with the west line Marilyn Cooper (O.R. 384 Pg. 180), South 4 degree 23 minutes 34 seconds West, 1300.79 feet to the true point of beginning.

Containing 27.622 Acres and being subject to all legal roads, easements and restrictions of record. "Bearings are based on the Ohio State Plane Coordinate System, Ohio South Zone, NAD83 (CORS), as established using GPS Observations processed against the Ohio CORS network, with the west line of Section 30 as bearing North 3 degrees 54 minutes 25 seconds East and are used to denote angles only."

I, Paul J. Boeshart, hereby certify that the above description represents a true and correct survey and all measurements were made under my direct supervision in accordance with Chapter 4733-37 of the Ohio PAUL J
BOESHART
6512
0
SONAL SURVINION Administration Code in February, 2020.

Paul J. Boeshart, Professional Land Surveyor

Registration No. S-6512

aul

APPROVED MATHEMATICALLY Hocking County Engineer's Office By: WBI Into: M 02 1 28 Y 2020

PAUL J. BOESHART, PLS Email: pjboeshart@hotmail.com

94 CANYON VILLA DRIVE HEBRON, OH 43025

Ph: 740-928-4130

February 25, 2020

Job No. 20-6040

Surveyor's Description ~ 42.208 Acres

The parcel herein described is known as being a part of the same lands conveyed to **Sydian Properties**, **LLC** as described in Official Record 583 Page 85 and is situated in the Northwest Quarter and Southwest Quarter of Section 30 in Falls Gore Township, Township 14 North in Range 16 West in Hocking County, Ohio and is better described as follows:

Beginning for a reference at the Southeast Corner of the Northwest Quarter of Section 30 at an existing Stone Corner;

Thence, with the west line of Harry Osburn and Donna Osburn Properties, LLC (O.R. 616 Pg. 967), South 3 degrees 40 minutes 31 seconds West, 215.39 feet to an existing 5/8" iron pin;

Thence, with the north line of Paul Stafford (O.R. 227 Pg. 680), North 85 degrees 30 minutes 02 seconds West, passing a set 5/8" iron pin at 275.75 feet, a total distance of 300.75 feet to a set Magnetic Nail in the center of Bear Run Road (County Road 76);

Thence, continuing with Stafford's north line and leaving the center of the said road, North 85 degrees 53 minutes 27 seconds West, passing an existing 5/8" iron pin at 26.62 feet, a total distance of 710.55 feet to an existing 5/8" iron pin and the **true point of beginning** for the **42.208 acres**;

Thence, continuing with Stafford's north line, North 86 degrees 13 minutes 49 seconds West, 200.47 feet to an existing 5/8" iron pin;

Thence, with the north line of Aaron & Suzanne Lynch (O.R. 511 Pg. 938) and George & Sara Lynch (O.R. 194 Pg. 602), North 85 degrees 29 minutes 54 seconds West, 814.52 feet to an existing 5/8" iron pin;

Thence, with the lines of Susan Fiske (O.R. 405 Pg. 898, O.R. 355 Pg. 414, T.O.D. O.R. 453 Pg. 861), the following (2) two courses:

- 1.) North 3 degrees 21 minutes 23 seconds East, passing an existing 5/8" iron pin at 177.69 feet, a total distance of 214.38 feet to a point;
- 2.) **Thence**, North 86 degrees 17 minutes 00 seconds West, 326.93 feet to an existing 1/2" iron pin on the west line of Section 30, the same being the line between Marion and Falls Gore Townships;

Thence, with the east line of Pines and Ponds LLC (O.R. 340 Pg. 394), the same being the west line of Section 30 and the said Township line, North 3 degrees 54 minutes 25 seconds East, 1287.35 feet to an existing 1/2" iron pin;

Thence, with the south line of Lawrence H. Myers, 1/4, (O.R. 78 Pg. 464), Marcia J. Myers, 1/4, (O.R. 78 Pg. 464), Philip L. Myers, 1/4, (O.R. 78 Pg. 468), Michael J. Corbett, 1/8, (O.R. 78 Pg. 468), Gwendolyn S. Corbett, 1/8, (O.R. 78 Pg. 468), South 86 degrees 08 minutes 21 seconds East, 586.70 feet to a set 5/8" iron pin;

Thence, with the lines of Daniel & Christy Bartow (O.R. 521 Pg. 998), the following (2) two courses:

- 1.) South 41 degrees 36 minutes 54 seconds East, 165.00 feet to a set 5/8" iron pin;
- 2.) **Thence**, South 86 degrees 08 minutes 21 seconds East, passing a set 5/8" iron pin at 314.00 feet, a total distance of 350.00 feet to a set Magnetic Nail in the center of Bear Run Road (County Road 76);

Thence, with the said road on a new line through the Sydian Properties, LLC parcel, the following (4) four courses:

- 1.) Thence, South 41 degrees 36 minutes 54 seconds East, 378.98 feet to a set Magnetic Nail;
- 2.) Thence, South 38 degrees 30 minutes 07 seconds East, 160.31 feet to a set Magnetic Nail;
- 3.) Thence, South 30 degrees 24 minutes 55 seconds East, 150.11 feet to a set Magnetic Nail;

4.) Thence, South 17 degrees 34 minutes 46 seconds East, 204.88 feet to a set Magnetic Nail;

Thence, leaving the said road and the lines of Bernard M. Vancuren, Jr. (O.R. 645 Pg. 149) and Timothy Windle (O.R. 55 Pg. 484), the following (5) five courses:

- 1.) South 86 degrees 20 minutes 01 seconds West, passing a set 5/8" iron pin at 25.00 feet, a total distance of 145.00 feet to a point occupied by the north wall of an existing Shed;
- Thence, South 58 degrees 01 minutes 02 seconds West, passing a set 5/8" iron pin at 54.77 feet, a total distance of 406.84 feet to a set 5/8" iron pin;
- 3.) Thence, South 37 degrees 08 minutes 46 seconds East, 120.00 feet to an existing Axel;
- 4.) Thence, South 19 degrees 15 minutes 00 seconds East, 180.83 feet to an existing 3/4" iron pipe;
- 5.) Thence, South 18 degrees 32 minutes 06 seconds East, 195.72 feet to an existing 5/8" iron pin and the true point of beginning.

Containing 42.208 Acres and being subject to all legal roads, easements and restrictions of record. "Bearings are based on the Ohio State Plane Coordinate System, Ohio South Zone, NAD83 (CORS), as established using GPS Observations processed against the Ohio CORS network, with the west line of Section 30 as bearing North 3 degrees 54 minutes 25 seconds East and are used to denote angles only."

I, Paul J. Boeshart, hereby certify that the above description represents a true and correct survey and all measurements were made under my direct supervision in accordance with Chapter 4733-37 of the Ohio Administration Code in February, 2020.

Paul J. Bogshart, Professional Land Surveyor.

Registration No. S-6512

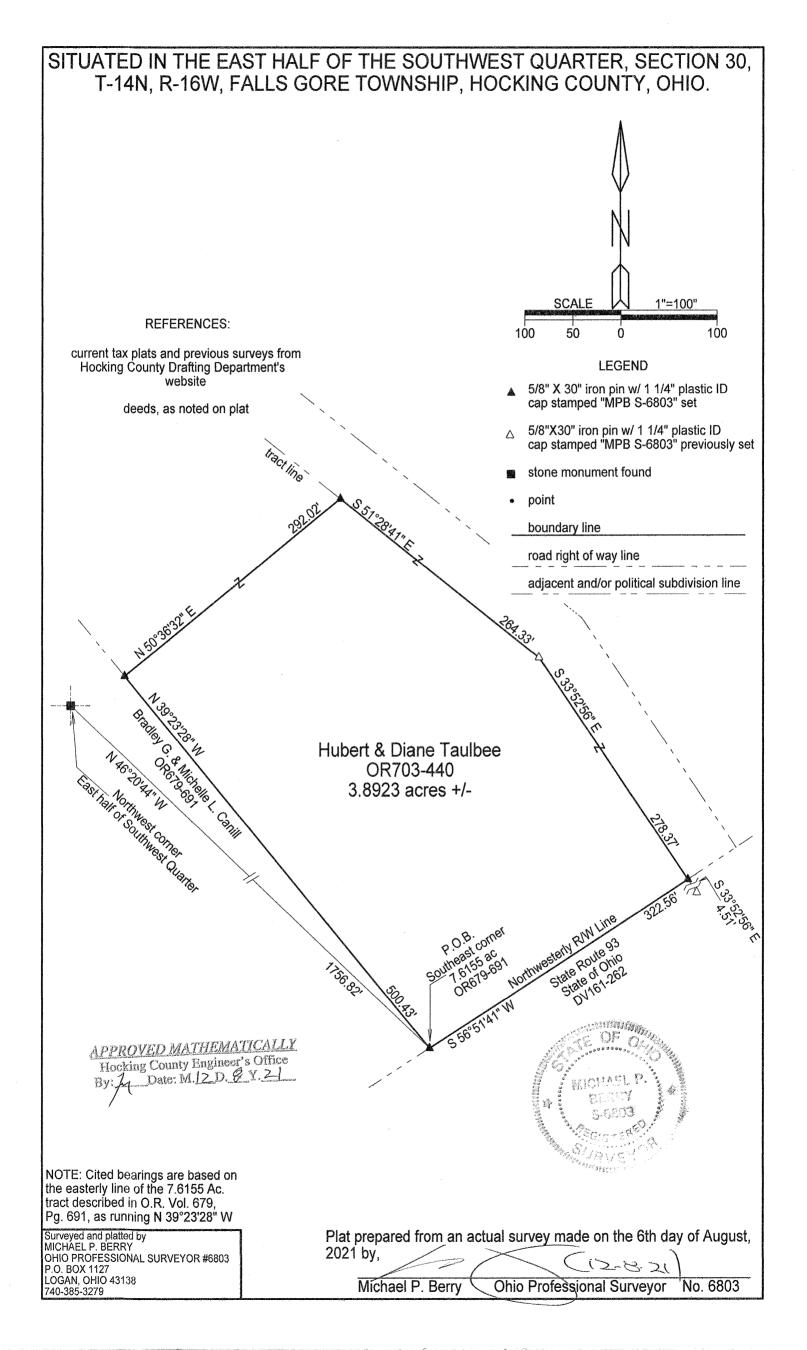
PAUL J
BOESHART
6512

CONAL SUMMER

BOOM AL SUMMER

BO

APPROVED MATHEMATICACIX Hocking County Engineer's Office 114 EWBOARD: M. 02 U. 28 Y 2020



DESCRIPTION OF SURVEY FOR MR. HUBERT TAULBEE

Being a part of the tract of land described in O.R. Vol. 703, Pg. 440, situated in the E ½ of the SW ¼ of Sec. 30, Falls Gore Twp., T-14N, R-16W, Hocking County, Ohio, and being more particularly described as follows:

Beginning at an iron pin set on the southeasterly corner of the 7.6155 Ac. tract described in O.R. Vol. 679, Pg. 691, said corner being referenced by a stone monument found on the NW corner of said E ½ of the SW ¼ which bears N 46 degrees 20' 44" W a distance of 1756.82 ft.;

Thence, with the easterly line of said 7.6155 Ac. tract, N 39 degrees 23' 28" W a distance of 500.43 ft. to an iron pin set on the westerly boundary of the 5.000 Ac. tract described in O.R. Vol. 703, Pg. 440;

Thence, with a new line, N 50 degrees 36' 32" E a distance of 292.02 ft. to an iron pin set on the westerly boundary of the 5.000 Ac. tract described in O.R. Vol. 703, Pg. 440;

Thence with said westerly boundary the following two (2) courses:

- 1) S 51 degrees 28' 41" E a distance of 264.33 ft. to an iron pin previously set;
- 2) S 33 degrees 52' 56" E a distance of 278.37 ft. to an iron pin set on the northerly line of a State Rt. 93 right-of-way tract acquired by the State of Ohio in Deed Vol. 161, Pg. 262, said pin being referenced by an iron pin previously set which bears S 33 degrees 52' 56" E a distance of 4.51 ft.;

Thence, with said right-of-way line, S 56 degrees 51' 41" W a distance of 322.56 ft. to the place of beginning, containing 3.8923 acres, more or less, and being subject to all valid easements.

Cited bearings are based on the easterly line of the 7.6155 Ac. tract described in O.R. Vol. 679, Pg. 691, as running N 39 degrees 23' 28" W.

All iron pins described as being set or previously set are 5/8" X 30" with a 1 $\frac{1}{4}$ " plastic I.D. cap stamped "M.P.B. S-6803".

The above description is the result of an actual survey made by Michael P. Berry, Ohio Registered Surveyor No. 6803, on August 6, 2021.

MICHAEL P. BERRY S-6803

Michael P. Berry #6803

APPROVED MATHEMATICALLY
Hocking County Engineer's Office
By: Jy Date: M/2 D. 9 Y. 21