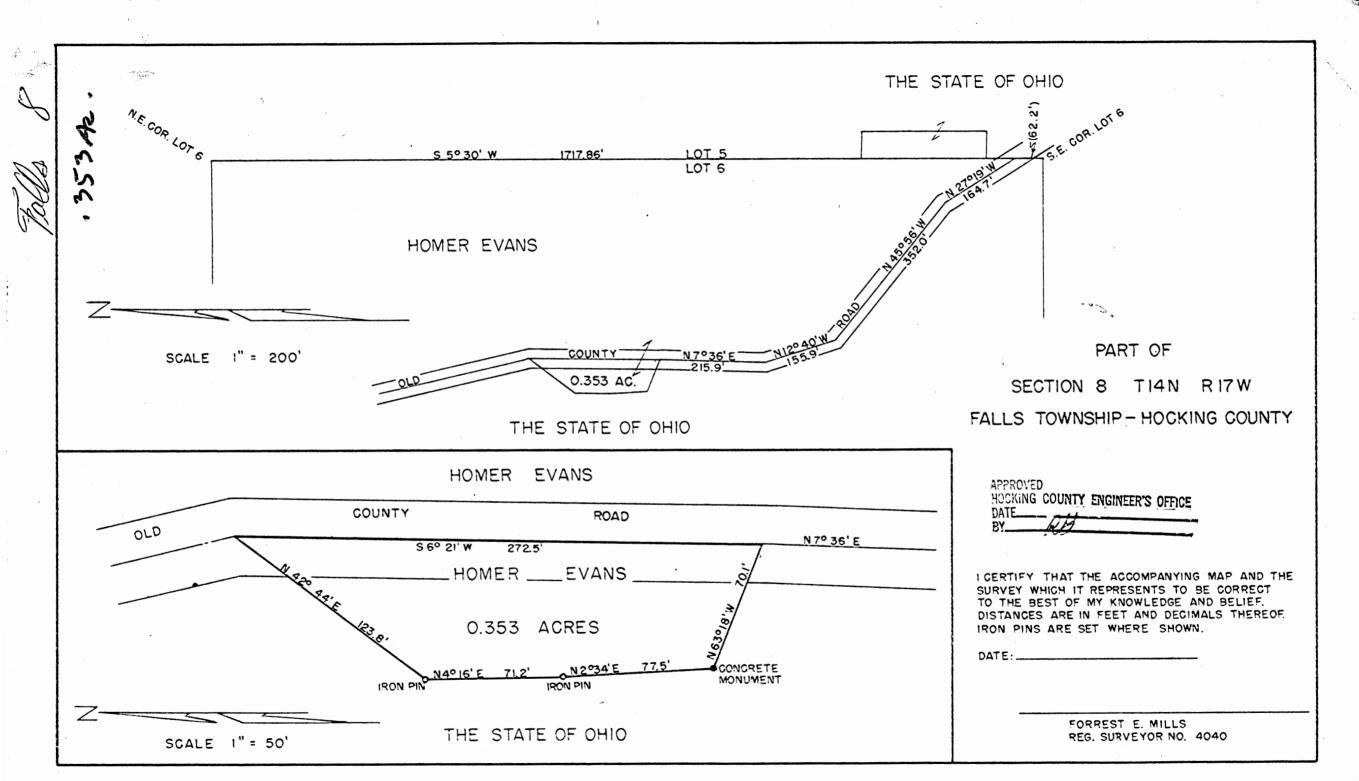


.

-



The-real estate, the transfer of which is memorialized by this certificate, is described as follows [describe below, using extra sheets if necessary. If decedent's interest was a fractional share, be sure to so state]: . 14A2.

BEING AN UNDIVIDED ONE-HALF INTEREST IN THE FOLLOWING REAL ESTATE:

TRACT 2:

. 10 Ar. El/2 SWAT. Parcel 1: Situated in the County of Hocking, State of Ohio and Township of Falls, and bounded as follows:

Being Lot No. 7 of the Homer Evans' 10.5 acre tract in Fractional Lot 6, Sec. 8, Twp. 14, Range 17 and more particularly described as follows:

Commencing at a point in the center of the County Road, South 5° 18 West 1617.5 feet from the Northeast corner (iron pin) of said Fractional Lot 6 of the above Section; thence North 5° 18' East 285.46 feet to an iron pipe; thence along a 14 foot roadway North 40° 10' West 143.2 feet to a point; thence North 33° 17' West 41.0 feet to a point, the place of beginning; thence North 78° 45' West 26.0 feet to a point; thence South 51° 20' West 87.70 feet to a point in the center of a 14 foot roadway on the South side of Lot 7; thence North 31° 14' West 60.0 feet to a point; thence North 51° 12' East 102.5 feet to a point; thence South 33° 17' East 78.5 feet to the point, the place of beginning, and containing 0.14 acre, more or less, excepting all existing rights-of-way.

Ref: Vol. 114, page 498, Deed Records of Hocking County, Ohio.

Parcel 2: Situated in the County of Hocking, State of Ohio and Township of Falls, and bounded as follows:

Being a part of Fractional Lot 6, Sec. 8, Twp. 14, Range 17 and described as follows:

Commencing at a point in center of County Road South 5° 18' West 1617.5 feet from the Northeast corner (iron pipe) of said Fractional Lot 6 of the above Section; thence North 5° 18' East 285.46 feet to an iron pipe; thence along center of 14 foot roadway North 40° 10' West 143.2 feet to the place of beginning, a point in center of 14 foot roadway and also the Northeast corner of Lot No. 9; thence South 51° 10' West 102.75 feet to a point in center of 14 foot roadway, and also the Northwest corner of Lot No. 9; thence along said roadway North 36° 15' West 60.0 feet to a point in center of said roadway and also the Southwest corner of Lot No. 7; thence North 51° 20' East 87.70 feet to a point on driveway; thence South 78° 45' East 26.0 feet to a point in center of 14 foot roadway; thence South 33° 17' East 41.0 feet to a point, the place of beginning and containing in all 0.10 acre, more or less, save and excepting all existing rights-ofways, as surveyed by Glenn A. Allen, Registered Surveyor #2582. Ref: Vol. 150, CONKNAMY page 113, Deed Records, Hockingwaxxxxx County, Ohio.

February 10, 1978 Date issued

AUTHENTICATION

/s/ S. Farrell Jackson Probate Judge

Sec. 8 S. Falls Twp. Survey Folder

I certify that the above document is a true copy of the original kept by me as custodian of the official records of this Court.

S. Farrell Jackson, Judge

February 10, 1978

Date

By: Deniet & Beaugher_

SB6°03E 174 60 Lot #6 Lot #6

FA115 Sec#8 1.42.40.

Description:

Being a part of Lot "6, Sec. 8 T14 R17, Hocking County" Ohio and bound as follows:

58.16

Beginning at an iron pin in the N.E. Corner Lot 6, thence 54°56W 434.67ft to an iron pin; thence S88°00W is alget to an iron pin; thence N13°41'E 296.60ft to an iron pin; thence N24°22'W 91.30ft to an Iron pin; thence N7°49'W 800ft to an iron pin in North Line of Lot 6; thence S86°03'E 17460ft to the place of beginning, containing 1.42 Ac

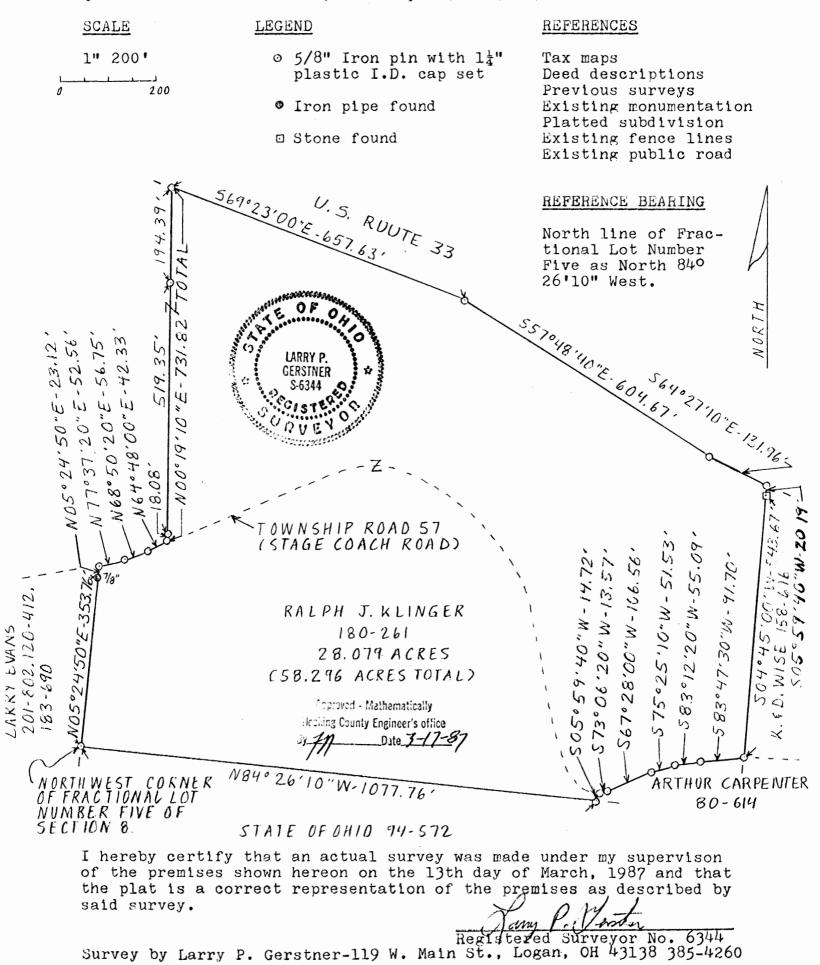
APPROVED HOCKING COUNTY ENGINEER'S OFFICE PLAT OF SURVEY See 8 FALLS TWP HOCKING CO OHIO For Homer Evans Logan, Ohio

Scale 1"=100 Dumond Sifford Assoc Dec. 1966 Lancastér, Ohio-Surveyers

PLAT OF 28.079 ACRE TRACT FOR MARGIE KLINGER

FALLS 8

28.07 ALC. Situated in Falls Township, Hocking County, Ohio; being part of Fractional Lot Number Four and part of the East half of the Southeast quarter both of Section 8, Township 14, Range 17.




SURVEY DESCRIPTION OF 28,079 ACRE TRACT FOR MARGIE KLINGER

Situated in Falls Township, HocKing County, Ohio; being part of Fractional Lot Number Four and part of the East half of the Southeast quarter both of Section 8, Township 14, Range 17; and being more particularly described as follows:

Beginning at a 5/8" iron pin set at the Northwest corner of Fractional Lot Number Five of Section 8; thence North 5 degrees 24 minutes 50 seconds East a distance of 353.76 feet to a 7/8" iron pipe found; thence North 5 degrees 24 minutes 50 seconds East a distance of 23.12 feet to a 5/8" iron pin set in the center of Township Road 57, Stage Coach Road; thence with the center of said Township Road 57 the following three bearings and distances North 77 degrees 37 minutes 20 seconds East a distance of 52.56 feet to a 5/8" iron pin set; thence North 68 degrees 30 minutes 20 seconds East a distance of 56.75 feet to a 5/8" iron pin set; thence North 64 degrees 48 minutes 00 seconds East a distance of 42.33 feet to a 5/8" iron pin set; thence leaving said Township Road 57 North Ø degrees 19 minutes 10 seconds East a distance of 731.82 feet to a 5/8" iron pin set on the South Right of Way of U.S. Route 33 and passing 5/8" iron pins set at distances of 18.08 feet and 537.43 feet; thence with the South Right of Way of U.S. Route 33 the following three bearings and distances South 69 degrees 23 minutes 00 seconds East a distance of 657.63 feet to a 5/8" iron pin set; thence South 57 degrees 48 minutes 40 seconds East a distance of 604.67 feet to a 5/8" iron pin set; thence South 64 degrees 27 minutes 10 seconds East a distance of 131.96 feet to a 5/8" iron pin set; thence leaving the South Right of Way of U.S. Route 33 South 5 degrees 59 minutes 40 seconds West a distance of 20.13 feet to a stone found; thence South 4 degrees 45 minutes 00 seconds West a distance of 543.67 feet to a 5/8" iron pin set in the center of said Township Road 57; thence with the center of said Township Road 57 the following five bearings and distances South 83 degrees 47 minutes 30 seconds West a distance of 91.70 feet to a 5/8" iron pin set; thence South 83 degrees 12 minutes 20 seconds West a distance of 55.09 feet to a 5/8" iron pin set; thence South 75 degrees 25 minutes 10 seconds West a distance of 51.53 feet to a 5/8" iron pin set; thence South 67 degrees 28 minutes 00 seconds West a distance of 106.56 feet to a 5/8" iron pin set; thence South 73 degrees 6 minutes 20 seconds West a distance of 13.57 feet to a 5/8" iron pin set; thence leaving said Township Road 57 South 5 degrees 59 minutes 40 seconds West a distance of 14.72 feet to a 5/8" iron pin set; thence North 84 degrees 26 minutes 10 seconds West a distance of 1077.76 to the point of beginning containing 28.079 acres more or less, subject to the public easement of Township Road 57 and any private easements of record.

The above 28.079 acre survey is intended to describe part of the remainder of Fractional Lot Number Four as deeded to Ralph J. Klinger, deed reference Volume 180, Page 261, Hocking County Recorder's Office. This survey was based upon information obtained from tax maps, deed descriptions, previous surveys, existing monumentation, a platted subdivision, existing fence lines, and an existing public road. The reference bearing for this survey is the North line of Fractional Lot Number Five as North 84 degrees 26 minutes 10 seconds West. All iron pins set by this survey are capped by a 1-1/4" plastic identification cap. The above described property was surveyed by Larry P. Gerstner, Ohio Registered Surveyor No. 6344, on March 13, 1987.



Approved - Mathematically Hocking County Engineer's office _____Date 3-17-87

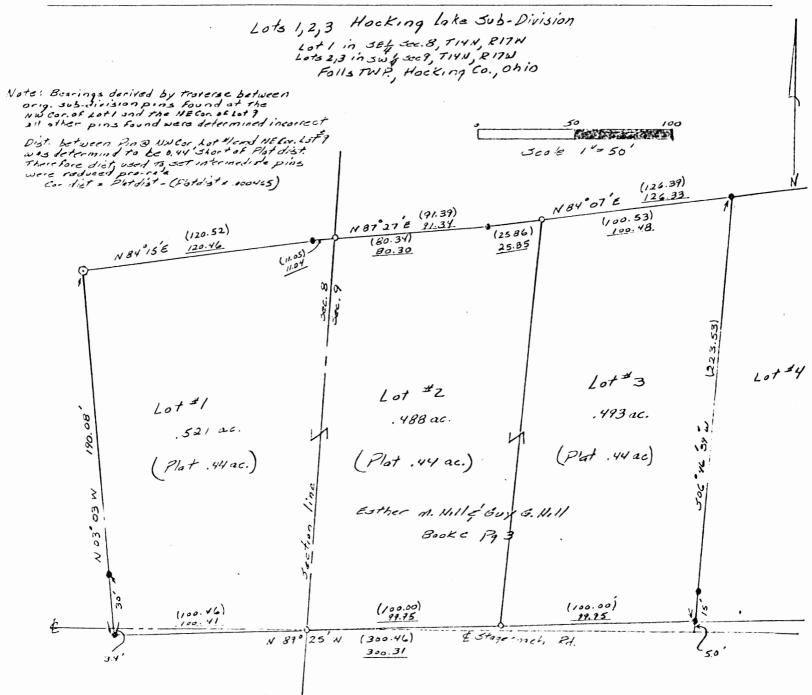
Jan P. Auster

Survey by: Larry P. Gerstner - Engineering and Surveying 119 West Main Street, Logan, Ohio 43138 385-4260

FAlls (8) 9 . 521Az

MOORMAN & TAYLOR SURVEYING REGISTERED LAND SURVEYORS

Frank Moorman, P.S. 10538 Marie Lane Pickerington, Ohio 43147 (614) 837-4712 Russell C. Taylor, P.S. 7235 Long Road Canal Winchester, Ohio 43110 (614) 837-7023



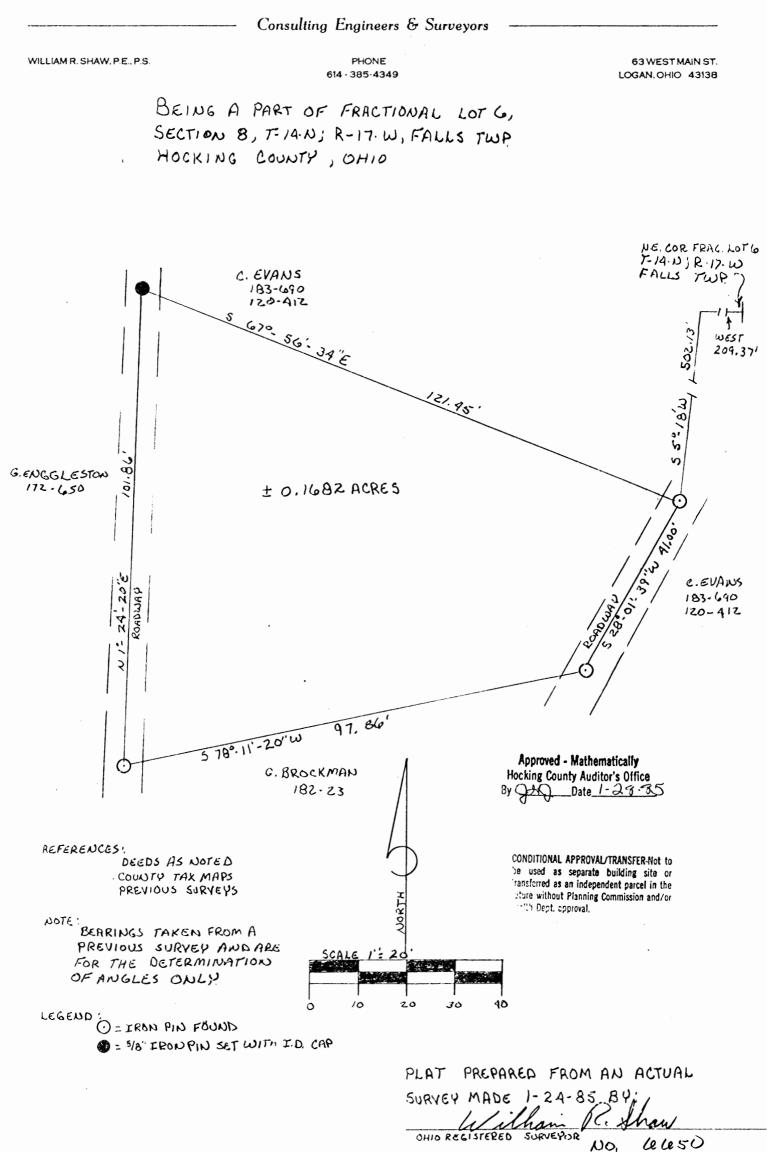
 Iron Pin Found
 Iron Pin With I.D Cap Let (Plat dist) Pro-rola dist

* Approved - Mathematically Only Hocking County Engineer's Office BL 771 Date 5-21-81 * No De Scription Supplyed The Above Never To Box USED On A Transfer I hereby certify that an actual survey was made under my supervision of the premises shown hereon on the 12th day May, 1981

REGISTERED SURVEYOR 10, 5812

FALLS .1632A

William R. Shaw & Associates, Inc.



William R. Shaw & Associates, Inc.

Consulting Engineers & Surveyors

WILLIAM R. SHAW, P.E., P.S.

PHONE 614 · 385 · 4349 63 WEST MAIN ST. LOGAN, OHIO 43138

Description of Survey for Charles Schrader

Being a part of a tract of land last transferred to Carl Evans, et. al. as recorded in Deed Book 183 at page 690, Hocking County Recorder's Office, said tract being a part of Fractional Lot 6 in Section 8, T14N, R17W, Falls Township, Hocking County, State of Chio, and being more particularly described as follows:

Beginning at an iron pin found in a private roadway, from which the northeast corner of Fractional Lot 6 in Section 8, T14N, R17W, bears North 5° 18' East a distance of 502.13 feet and East a distance of 209.37 feet;

Thence with the said private roadway, South 28° 01' 39" West a distance of 41.00 feet to an iron pin found at the northeast corner of a 0.20 acre tract recorded in Deed Book 182 at page 023;

Thence leaving said roadway and with the north line of said 0.20 acre tract, South 78° 11' 20" West a distance of 97.86 feet to an iron pin found at the northwest corner of said 0.20 acre tract in the centerline of a private roadway;

Thence with the centerline of said roadway, North 1° 24' 20" East a distance of 101.86 feet to a 5/8" iron pin with I.D. cap set;

Thence leaving said roadway, South 67° 56' 34" East a distance of 121.45 feet to the place of beginning, containing 0.1682 acres, more or less, subject to all easements of record.

The bearings used in the above description were derived from a previous survey and are for the determination of angles only.

The above description was prepared from a survey made on January 24, 1985, by William R. Shaw, Ohio Registered Surveyor No. 6650.

Approved - Mathematically Hocking County Auditor's Office By J-D____Date_1-20-55

CONDITIONAL APPROVAL/TRANSFER-Not to be used as separate building site cr transferred as an independent parcel in the future without Planning Commission and health Dept. approval.

FALLS 8 23.518Au Thelma and Pearl Blackstone Vol. 113, Pg. 396 11.29 Ac. Harry and Linda Risch Beginning Vol. 142, Pg. 317 West, 1636 from S.E. Corner Sect. 5 (by deed) 75EC.5 5EC.8 N89º 51'59"E, 9.34.14' ٦ N85°38'46"E N 33°16'58'W 81.94' 151.11 Previous 585°41'44"E N_35°50'05"W 107.31 263.06" 500°05'0/"E; Record N 32°49'14"W 44.0 T. 254.74' 23.518 Acres 0 w. 1042 0 333 下 N22°03'18"W 00 323.15' ŵ r 0 N P N36°05'35"W 231.42' ۷ 5 N46°49'13"W P - 420.35' Jar Legend -/ W., Zlene, Mir... Uol. 163, Pg. 540 76.0 Ac. iron pipe set iron pin found N34°43'59"W 145.62', ---- Fence ら ň V situated in the state of Ohio, County of Hocking, Township of Falls, Township 14, Range 17, Section 8. and being all of lot NEZ. ò Approved - Mathematically Risch Hocking County Engineer's office . By + A A Date # - 3-87 I hereby certify that the platshown Surveyed for: here on is correct as surveyed by me. Harry Risch Norman (, Registered Surveyor No. S-6363 Date: F May 15, 1980 1 THOMAS E. \mathcal{O} 100111 THOMAS E. TOBIN AND ASSOCIATES 5-5363 PROFESSIONAL LAND SURVEYORS 914 BECK'S KNOB ROAD - LANCASTER, OHIO 43130 PHONE (614) 687-1710 ą, $V \in \mathcal{X}$

Situated in the State of Ohio, County of Hocking, Township of Falls, Township 14, Range 17, North half of Section 8.

Being all of Fractional Lot No. Two (2) and known as the third tract described in deed to Harry I. Risch and Linda L. Risch and recorded in Volume 142, page 317, of the deed records in the Office of the Recorder of Hocking County, Ohio, and being more fully described as follows:

Beginning at an iron pin found in the northerly line of the aforementioned Section 8 and marking the southeasterly corner of a 11.29 acre tract which is of record in deed volume 113, page 396, said beginning point is located by deed as West a distance of 1636 feet from the southeast corner of Section 5, Township 14, Range 17;

thence South 00° 05' 01" East a distance of 813.12 feet to an iron pipe;

thence South 23° 57' 54" West a distance of 637.17 feet to an iron pipe in the easterly line of the abandoned Hocking Canal;

thence the following seven (7) courses with said canal line:

- North 34° 43' 59" West a distance of 145.62 feet to an iron pipe;
- (2) North 46° 49' 13" West a distance of 420.35 feet to an iron pipe;
- (3) North 36° 05' 35" West a distance of 231.42 feet to an iron pipe;
- (4) North 22° 03' 18" West a distance of 323.15 feet to an iron pipe;
- (5) North 32° 49' 14" West a distance of 254.74 feet to an iron pipe;
- (6) North 35° 50' 05" West a distance of 263.06 feet to an iron pipe;
- (7) North 33° 16' 58" West a distance of 81.94 feet to an iron pipe in the northerly line of Section 8;

thence North 89° 51' 59" East along the northerly line of Section 8 a distance of 984.14 feet to an iron pin (found):

thence North 85° 38' 46" 'East a distance of 151.11 feet to an iron pin (found);

thence South 85° 41' 44" East a distance of 107.31 feet to the point of beginning, containing 23.518 acres and being subject to all legal easements

and rights-of-way of record.

Description for this parcel is based on a survey made in May, 1980, by Thomas E. Tobin, Registered Surveyor No. 6363.

Approved - Mathematically ing County Engineer's office _Date 8

Thomas E. Tobin or No 6262

Falls 87949 00 South Long Chord Fer Curve Mad 688605" N 20"35" a 54 81-870 South R/W and Limited Accessions now under construction N83-15-30"N 1618.00 a) Hub Part Lot 1 Pent Lot3 3.1100. . 357.90 4.19.ac Sec 9-8,50 40. 12" Jack Oak 373E154 NO" 23 W 50.00 -20 The Maple N 87º-31 E 80.52 = 77° 37'W 357.88' 10" ApharNLSE 14.5" 50° 23' E 20.35 # 587º 37'W 10°Elin South 21. 582°-38 w201.38 33-60-30" E 90.26 383-06-30 E 140.12 #84" 09' 30"E 411.96 30°-23'F NE2: 50'E 279.67 N999 51-30" = 196.46 19.01 0 -4re 91.39 N82° 39 E 43.09 N78:01 227.52 NB4 - 11 30" E 120.52 Ebert McBroom. Residue Land Sec 8 & 9 Falls Twp. South of R/W State Kod presenty being constructed across southern part Donated, June 1982, by ALBERT W. SEABRIGHT, P.E., P.S. COUNTY ENGINEER 1949 - 1964 3009 Hocking County Ohio 27027151966 Approved - Mathematically Hoching County Engineer's office Date

Ed Jetuiston & his seen my carbon capey with Mr S's. notes Then I checked my carbon capey with Mr S's. notes the pleawing day & called Mr. Johnston's office & Meifued 2 corrections kelow. Donated June 1000 L.

ALBERT W. SEABRIGHT, P.E., P.S. COUNTY ENGINEER 1949 - 1964

BBERT MCBROOM Pt. Lot 1 & 3, Sec. 9 and SE¹₄, Sec. 8, Falls

Being a part of Lot 1 and Lot 3, Section 9, and a part of the Southeast Quarter of Section 8, Falls Township, T14N, R17W, Hocking County and State of Ohio, and further described as commencing at an iron pin which bears North 5 degrees = 49 minutes East 1866.77 feet and South 84 degrees - 11 minutes East 792.04 feet from the southwest corner of said Section 9; thence North 6 degrees - 20 minutes -30 seconds East 403.53 feet to a hub on the south right of way and limited access line for the State Highway across the southern part of said Section 9, (presently in the process of construction); thence on said R/W and L.A. North 83 degrees - 15 minutes - 30 seconds West 618.00 feet to a point of curve to the right, the radius of curve being 6886.05 feet; thence on said curve to the right to the grantees' west property line, the long chord to said west property line bears North 70 degrees - 39 minutes - 45 seconds West 964.87 feet and passing the west section line of said Section 9, into said Section 8, at 177 feet; thence on the said west property the following ten courses, South 22 degrees - 19 minutes East 701.55 feet to an iron pin, a 12" Jack Oak bears South 73 degrees Bast 25.4 feet; thence North 87 degreas - 37 minutes Bast 80.52 feet to an iron pin, a 20" Maple bears West 5 feet; thence North 0 degrees - 23 minutes West 50.00 feet to an iron pin; thence North 77 degrees - 37 minutes Bast 357.90 feet to an iron pin; thence South 0 degrees - 23 minutes East 200.01 feet to an iron pin, a 10" Poplar bears North 65 degrees Bast 14.5 feet; thence South 77 degrees - 37 minutes West 357.78 feet to an iron pin; thence South 87 degrees - 37 minutes West 200.00 feet to an iron ping thence South O degrees - 23 minutes Bast 20.35 feet to the north side of a 19 ft. lane; thence on the north side of said lane South 82 de-grees - 33 west 201.38 feet to the center line of the township road; thence on said center line South O degrees - 23 minutes Bast 19.01 feet to a point; thence on the south line of said lane and the grantees' south property line, North 82 degrees - 38 minutes East 93.09 feet to an iron pin; thence North 82 degrees - 50 minutes Bast 279.67 feet to a 20" Poplar tree; thence North 78 degrees - Ol minutes Bast 227.52 feet to an iron pin, a 10-inch Elm bears South 21 feet; thence leaving said lane, South 3 degrees - 00 minutes - 30 seconds East 90.26 feet to an iron pin; thence North 84 degrees - 17 minutes - 30 seconds East 120.52 feet; North 87 degrees - 29 minutes - 30 seconds East 91.39 feet and passing into said Section 9 at 11.05 feet; North 84 degrees -09 minutes - 30 seconds East 411,96 feet; North 79 degrees - 52 minutes -30 seconds East 176.46 feet; and South 83 degrees - 06 minutes - 30 seconds East 140.12 feet to the place of beginning, the last five courses being along a creak, containing 14.9750 Acres, more or less: there being 3.71 acres in said Lot 1 and 4.79 acres in said Lot 3, both in said Section 9, and 6.475 acres in said Section 8, all acres being more or less, subject to the rights of said township road, and the rights of ingress and egress over or on said 19 ft. lane.

The description for this deed was prepared from survey by Albert Seabright, Octoper 7-15, 1966.

Hocking County Engineer's office Approved - Mathematically

J. 24


Donated, June 1982, by ALBERT W. SEABRIGHT, P.E., P.S COUNTY ENGINEER 1949 - 1964

Approved - Mathematically Hocking County Engineer's editor By______ Date

NECOr

Ebert Mc Broom to Milson Pt 5 Elly Sec & Falls Twp. Hocking County Ohio

50044 69: 13 Egit 10571 Co. KINIKe wa 191976



NIBUIEJO

S

0G

EBERT MCBROOM to WILSON

Being a part of the Southeast Quarter of Section 8, Falls Township, TLAN, RI7M Hocking County and State of Ohio, and further described as follows: Beginning at an iron pin which bears South 69° -13' East 1051.68 feet from the Northeast corner Lot 5, said Section 8; thence North 0° 23' West 150 feet to an iron pin; thence South 87° -37' West 200 feet to a hub; thence South 0° - 23' East 150 feet to an iron pin; thence North 87° - 37' East 200 feet to the place of beginning, containing 0.6882 Acres.

Also the right of ingress and egress over a 19 ft. lane from the center line of the township road to the Southwest corner of the above described tract of land, and of sufficient extra width along the south side of the above described tract so that the north line of the lane is contiguous thereto, the south line of the lane is described as ollows: Beginning at a point in the center of said township road; thence North $87^{\circ} - 21'$ East 98.83 feet to an iron pin; thence North $82^{\circ} - 50'$ East 279.67 feet to a blaved 16" Poplar tree; thence North $78^{\circ} - 01'$ East 30 feet to a point South of the Southeast corner o the above described tract.

Donated, June 1982, by ALBERT W. SEABRIGHT, P.E., P.S. COUNTY ENGINEER 1949 - 1964

Approved - Mathematically Hocking County Englands's office By Dela

NV. FALLS & . 6882 Ac. NE Cue -37 West 5008 Śł Pt SE'e 23 2 150'00 0.68824 N 81 37 E 200.00 Stetch Plat Pt SEla Sec & Falls Tryp. Hocking County 6882 60 Parcel 01.0 Ebert Mª Broom to Blackford. (Willims har 31906 Donated, June 1982, by LBERT W. SEABRIGHT, P.E., P.S. OUNTY ENGINEER 1949 - 1964

EBERT McBROOM to BLACKFORD Pt. 8E¹/₄ Sec. 8, Falls Twp. Hocking County

Being a part of the Southeast Quarter of Section 8, Falls Township, T14N, R17W, Hocking County and State of Ohio, and more particularly described as follows:

Beginning at a spike in the township road, which spike bears South $67^{\circ} - 37'$ East 630.06 feet from the Northeast corner of Lot 5 in said Section 8; thence in the center line of said township road South 0° - 23' East 150.00 feet to an iron pin; thence leaving said road North $87^{\circ} - 37'$ Sast 200 feet to an iron pin; thence North 0° - 23' West 150.00 feet to a square hub, an iron pin bears North $87^{\circ} - 37'$ East 30.79 feet; thence South $87^{\circ} - 37'$ West 200 feet to the place of beginning, containing 0.6882 Acres.

Subject to the public road.

Donated, June 1982, by ALBERT W. SEABRIGHT, P.E., P.S. COUNTY ENGINEER 1949 - 1964

Approved - Mathematically Hocking County Engineer's office 3y______ Date

Falls 8-86.76 Ac. Ex 2.035444. N 85°-00' w 48 W 7. 269 WM N7º 41 W 103.10' 1.05 CUR 1067,5 Ν 269 N130-37W 393.58' 4 6 P+ WZNW 4 Q N'23°.08'W 199.05' Ø MARIE WATTS C PtLor3 84 13 Hc. NET = 0 70 N 310.57 W/ 3 372.67 'n N360.08W 403,56 state Rop Moh the County Room SW \$ 85°-12'E 1332,54 NC7-56'E (20.19ch) 167.731 17.1 6.65 113 63 1 13.130 137.0 KOTT I'VE FIRE THE ARIE WATTS PROPERTY See 8 Falls Twp TIAN' RIAW HOCKING COUNTY, OHIO * * 86 state BASE-The Official Plat Prop Mon. Sec 8, Falls Twp, Hocking vinues raikes 5 ful ICUR 0.0000 County Recorder Offico. 5 stune WENW 4 and Lot3 Reduced in Acreage by three Surveyed Sellouts. IOU SEALS 1 3-400' repared Distance as the Far tox SEDACE 1491 07 21956 28 A.P Reproved - Mathematically Donated, June 1982, by ALBERT W. SEABRIGHT, P.E., P.S. **Hocking County Engineer's office** COUNTY ENGINEER 1949 - 1964 Date Βı. * 86. 76.Ac-Tractonly

MARIE WATTS

Falls Section 8, Pt. W NW and Pt. Lot 3

Being a part of the West hal? of the Northwest quarter; and also a part of Lot 3, Section 8, Falls Township, T14N, R17W, Hocking County and State of Ohio, and further described as follows: Beginning at a point on the west line of said Section 8, at a distance of 163.5 feet from the northwest corner of said Section 8; thence on said west line of Section 8, South 5° - 06' West 1056.5 feet to a State of Ohio property monument; thence on the property line of the State of Ohio three courses South 31° - 41' Rast 1152.90 feet, South 50° - 40' East 408.9 feet, and North 76° - 41' East 331.71 feet to a State of Ohio property monument; thence on the east line of said West half of the Northwest quarter, North 5° - 15' East 932 feet to the southwest corner of said Lot 3; thence on the south line of said Lot 3, South 85° - 12' East 1332.54 feet or (20.19 chains); thence North 67° - 56' East 167.73 feet to the center line of the C. & O. R. R. track; thence on the center line of said track the following six long chord distances, North 36° - 08' West 403.56 feet, North 31° -57' West 372.67 feet, North 23° - 08' West 199.05 feet, North 13° - 37' West 393.58 feet, North 7° - 41' West 103.10 feet, and North 11° - 48' West 7 feet to the north line of said Section 8; thence on said north line North 85° -00' West 753.5 feet to the northwest corner of said Lot 3; thence continuing on said north line, North 85° - 00' West 1067.5 feet to a point; thence South and parallel to said west line of Section 8 a distance of 163.5 feet to a point; thence west and parallel to said north line of Section 8, a distance of 269 fast to the place of beginning, containing 86.76 Acres, more or less.

Approved - Mathematically Hocking County Engineer's offi

by E. P.S. - 1964

Donated, June 1982, I ALBERT W. SEABRIGHT, P. COUNTY ENGINEER 1949

ð

沐

Except a 2.0354 tract of land situate west half of the northwest quarter, of said Section 8, commencing at a point in the center of the county road from which a stone set at the southwest corner of said northwest quarter bears South $36^{\circ} - 47'$ West 1154.32 feet; thence from said point in the center of the county road North $38^{\circ} - 00'$ East 34.02 feet to an iron pin, a 6" Blm bears South $18^{\circ} - 25'$ East 16.55 feet; thence continuing with said bearing North $38^{\circ} -$ 00' East 477.34 feet to a stake; thence South $52^{\circ} - 00'$ East 173.40 feet to an iron pin; thence South $38^{\circ} - 00'$ West 460.85 feet to an iron pin, a 6" Hickory bears North $60^{\circ} - 45'$ West 9 feet, and a 4" Elm bears South 3.2 feet; thence continuing with said bearing South $38^{\circ} - 00'$ West 40.40 feet to the center of the said road; thence with the said road North $52^{\circ} - 06'$ West 173.41 feet to the place of beginning, and containing 2.0354 Acres.

There being conveyed 84.73 Acres, more or less, subject to all highways, railroad and public utilities, and also subject to a right of way over the premises of the grantor via the old road where now located, to and from premises immediately east of said C. & O. R. R.

-0-6 ·0000 · - 000 · · 00000 · · 00000 · 0 . m NW N @ • O C O N • O 4 M M • • O O M M O • O O M O N & A . Ś . • m ٠ -5 4 . . M • N N O O • • O O MINM ONOO M ΜO • ٠ 00 . .00 00 9 • • **NN••**NN 4 4 $\boldsymbol{\omega}$ ٠ 3 . Jape for 2,0354 Aci Trad 1

Donated, June 1982, by ALBERT W. SEABRIGHT, P.E., P.S. COUNTY ENGINEER 1949 - 1964 I.P. NORTH 584°-46'E 145.35' 176.46 Section 8 1 630 1313 1.7 1 1 1313 1.P. N 84°. 15 E 120.52 0. 07'E 41 187 27 E Acres Sec8-0.4356 91,39 5069-6.2623 11.0 Total Acros in Tract 6.6979 SWY SE'4 For Williams 190.08 N89°25W 306.10 N63°38 W 111.88 5x.05 406.56 Try Road. A State IS IN REALING Ebert Mc Broom Approved - Mathematically Williams Survey Hocking County Engineer's office Pt SE' Soc 8; Pt SW = Sco 9 Falls Twp. Date Br Survey by AWScabright Aug 11 1950 Robert W Scalight

EBERT MCBROOM

Williams Tract

Part SEt Sec 8 and Part SWt Sec. 9 Falls Twp.

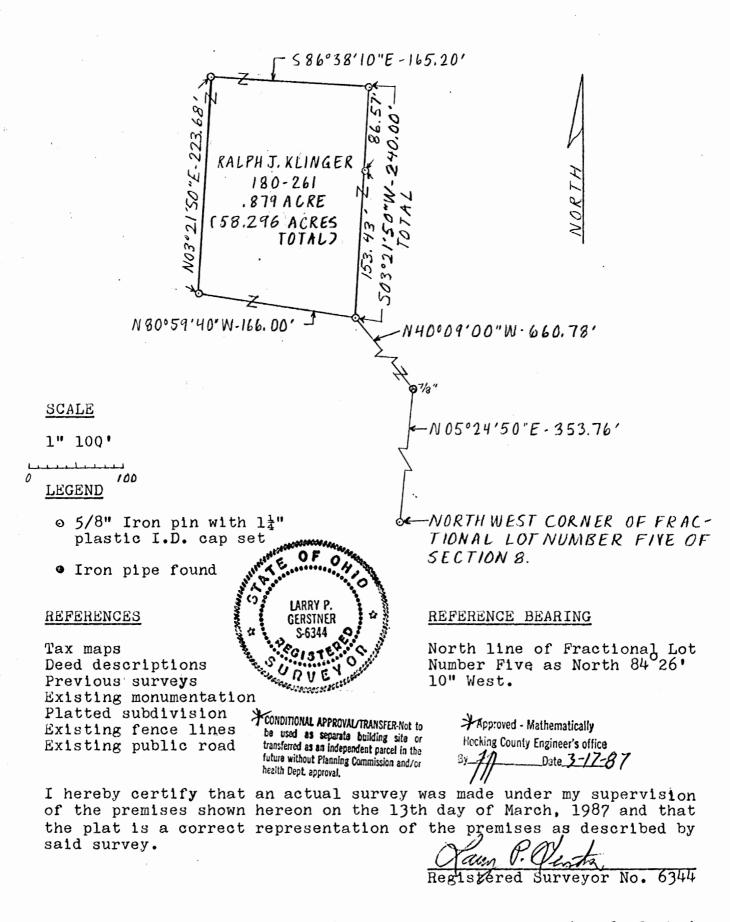
Being a part of the South East quarter of Section 8 and a part Quarter

of the SW $\frac{1}{2}$ Section 9 both of Falls Township Tl4N; RLTW; Hocking County and State of Ohio and further described as follows: beginning at an iron pin from which the north east corner of Lot 5 said Section 8, bears North 67° -29' West 1317.41 ft; thence North 84° - 15' East 120.52 ft. to a stake; thence North 87° -27'East 91.39 ft. to a stake and passing the east line of said Section 8 at 11.05 ft; thence North 84° - 07' East 411.96 ft. to a stake; thence North 79° - 50' East 176.46 ft. to a stake; thence South 84° - 46' East 145.35 ft to an iron pin; thence South 5° - 49' West 584.52 ft. to the center of the township road; thence with the center of said towaship road North 54° -15' West 447.61 ft; thence North 63° - 38 West 111.88 ft; thence North 89° - 25' West 406.56 ft to a spike and passing the said East line of said Section 8 at 306.10 ft.; thence leaving said township road North 3° - 03' West 190.08 ft to the place of beginning containing 6.6979 acres, there being 0.4356 acres in Section 8 and 6.2623 acres in Section 9.

Donated, June 1982, by ALBERT W. SEABRIGHT, P.E., P.S COUNTY ENGINEER 1949 - 1964

Approved - Mathematically Hocking County Engineer's office By_____ Date PLAT OF .879 ACRE TRACT FOR RICHARD AND LEROY KLINGER 870 A.

Situated in Falls Township, Hocking County, Ohio; being part of Fractional Lot Number Four of Section 8, Township 14, Range 17.



Survey by Larry P. Gerstner-119 W. Main St., Logan, OH 43138 385-4260

SURVEY DESCRIPTION OF .879 ACRE TRACT FOR RICHARD AND LEROY KLINGER

Situated in Falls Township, Hocking County, Ohio; being part of Fractional Lot Number Four of Section 8, Township 14, Range 17; and being more particularly described as follows:

Commencing for reference at a 5/8" iron pin set at the Northwest corner of Fractional Lot Number Five of Section 8; thence North 5 degrees 24 minutes 50 seconds East a distance of 353.76 feet to a 7/8" iron pipe found; thence North 40 degrees 9 minutes 00 seconds West a distance of 660.78 feet to a 5/8" iron pin set and being the point of Beginning of the tract of land to be described; thence North 80 degrees 59 minutes 40 seconds West a distance of 166.00 feet to a 5/8" iron pin set; thence North 3 degrees 21 minutes 50 seconds East a distance of 223.68 feet to a 5/8" iron pin set; 38 thence South 86 degrees minutes 10 seconds East a distance of 165.20 feet to a 5/8" iron pin set; thence South 3 degrees 21 minutes 50 seconds West a distance of 240.00 feet to the point of beginning, passing a 5/8" iron pin set at a distance of 86.57 feet and containing .879 acres more or less, subject to any private easements of record.

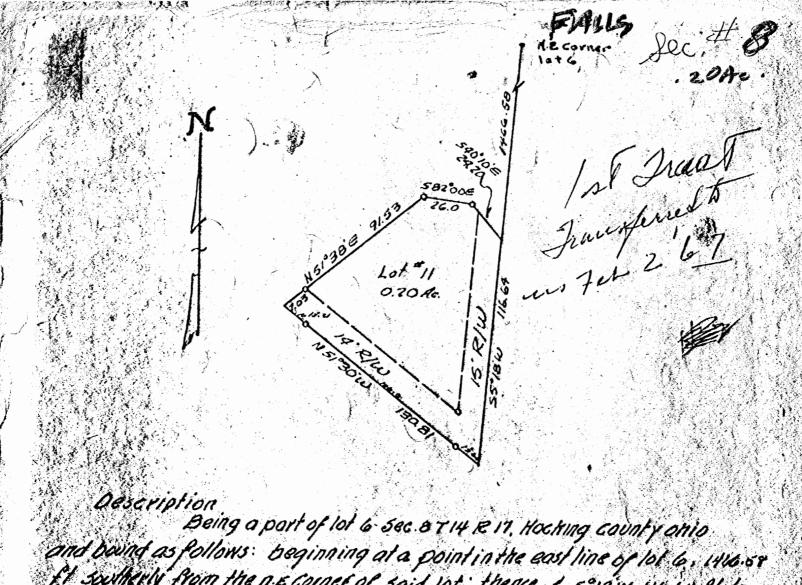
The above .879 acre survey is intended to describe part of the remainder of Fractional Lot Number Four as deeded to Ralph J. Klinger, reference deed Volume 180, Page 261, Hocking County Recorder's Office. This survey was based upon information obtained from tax maps, deed descriptions, previous surveys, existing monumentation, a platted subdivision, existing fence lines, and an The reference bearing for this survey is the North existing public road. line of Fractional Lot Number Five as North 84 degrees 26 minutes 10 seconds West. All iron pins set by this survey are capped by a 1-1/4" plastic identification cap. The above described property was surveyed by Larry P. Gerstner, Ohio Registered Surveyor No. 6344, on March 13, 1987.



*Approved - Mathematically **Hecking County Engineer's office**

+CONDITIONAL APPROVAL/TRANSFER-Not to be used as separate building site or transferred as an independent parcel in the future without Planning Commission and/or health Dept. approval.

Survey by: Larry P. Gerstner - Engineering and Surveying 119 West Main Street, Logan, Ohio 43138 385-4260



It southerly from the nE corner of said lot; thence & so is will be for to a point, thence itsi 30 W., passing iron pins at 15.6 ph and its. 4 ph to a point thence itsi 38 & 91,53 fl to an iron pin: thence 82 05 & 26.0 pt. to a point; thence 340° 10 & 24.20 fl to the place of beginning, containing Q. 20 dele, and subject to all legar right of ways.



PLATOFSURVEY

IN SEC O FALLS TOWNSHIP. HOCKING CO for HOMER EVANS LOGAN O Scale 1's 30 Dumondi Sippora. Dec 1966 Lancastor. O

FALLS 8 .15 Ac. . 10 A= NE Lov 19.37 E 200.0' 50°.23'E 20.35 יאו. 0.1500 0 82°-38W 201.38 N 0°-23W 37.86 Land 14 N82°-3.8'E 535°.58 W 106.18 N 0-23 N 410-08 W 45.68 SKETCH PLAT Parte" SE"4 Soce Falls Tmp. Hocking Wonty Ohio Hocking Wonty Ohio Survey for RAYMOND SMITH Ebort Mc Broom Land, Approved - Mothematically -K-Hocking Oceanly Englanger's office Date Br_ * . 15 AC. TRACT ONLY Donated, June 1982, by LBERT W. SEABRIGHT, P.E., P.S. OUNTY ENGINEER 1949 - 1964

RAYHOND SHITH From Ebert MoBroom 2 Parcels - Part East half SE: Section 8, -- Falls Twp.

First Parcel:

Being a part of the East half of the Southeast quarter of Section 8, Falls Township, TLAN, RITW, Hooking County and State of Ohio, and more particularly described as follows: Beginning at an iron pin from which pin, the northeast corner of Lot 5 in said section bears North 56° - 22' West 837.16 feet; thends South 35° - 58' West 106.18 feet to a spike in the center of the township road and passing an iron pin at 77.08'; thence with the center line of said road two courses, North 41° - 08' West 45.68 feet to an iron pin; thence North 9° - 23' Mest 39.05 feet to an iron pin; thence on the South side of the Lane North 82° - 38' East 93.09 feet to the place of beginning, containing 0.10 Acres, more or less, and subject to the right of way of said township road, and the utility company.

Second Parcel:

 \tilde{n} states and Expinent's office operad - Mathematically AC. TRACT DNLY ×

Donated, June 1982, by ALBERT W. SEABRIGHT, P.E., P.S. COUNTY ENGINEER 1949 - 1962

> Also a second parcel of land situate East half of the Southeast quarter of Section 8, Falls Township, and beginning at an iron pin, from which pin, the said North east corner of Lot 5 bears North 55° - 14' West 735.25 feet; thence North 87° - 37' East 200.0 feet to an iron pin; thence South 0° - 23' East 20.35 feet to a point on the north side of the lane; thence on the said North side of the lane South 82° - 38' West 201.38 feet to a point in the center of the township road; thence with the center of the township road North 0° - 23' West 37.86 feet to the place of beginning containing 0.15 acres more or less but subject to both the right of way of the township road and the utility company.

Also the right of ingress and egress over the lane, 19 feet in width abutting the two parcels herein conveyed.

The two parcels contain 0.25 sores, more or less.

* * * *	* * * *		* * * *	1
• • • • • ∢	•	• • • • • • • •	•• <	• • • • • • •
4 1 • 00000 8 • 00000 0 • 00000 0 • 00000 4 5 • 6 8 000 3 4 • 4 0 5 2 9 4 9 6 0 • 4 0 3 4 5 4 • • 0 3 4 5 4 • • • • • • •	• 0 0 0 0 0 0 0 0 0 0 0 0 0 0 0 0 0 0 0	9 • 0 4 9 • 0 4 9 • 0 4 9 • 0 4 9 • 0 4 9 • 0 4 9 • 0 4 9 • 0 4 9 • 0 4 9 • 0 4 9 • 0 4 9 • 0 4 9 • 0 4 9 • 0 4 9 • 0 0 0 0 0 0 0 0 0 0 0 0 0 0 0 0 0 0	000 00 00 00 00 00 00 00 00 00	7 • • • • • • • • • • • • • • • • • • •

Ebert Mc Broom. Pt El'2 SElla Sect Falls Twp Hocking County WEST END to SPRADLIN. NE by AWSEEbright Aug 11 1950 Cur (IW Leabing It 560 F1/2 SE'4 SEC & FAILLS TOWNSHIP S IN 8.73 North 16" Poplar Blazed N78-01E 227.52 N82º 50'E 219.67 1.9 35-58E106.18 2.37346 Spiki 0 K Spike Twp Road Donated, June 1982, by ALBERT W. SEABRIGHT, P.E., P.S. COUNTY ENGINEER 1949 - 1964

They's MaBrook West tract, North of Road SEP Sec. 9 FALLSB

Being a part of the East half of the Southeast quarter of Section 9, Falls Township, T14N, R17W, Hooking County and State of Ohio, and more particularly described as follows:

:0

ed, June 1982 SEABRIGHT, F

Donated, ALBERT W. SE

10 0

m

4

٠

Ś

0

5 . Μ 5 ຽ 0

 \sim

OBM

5

000N

0 0

0000

1000

ΟO

. . .

000

on in

000

0

0

 \circ 5

0 S •

m

0

~

٠

۲

٠ ٠ ٠ 3

~

0000

0000

0005

8-05

000N • M 0

2 .

N

MO

0....

N

.

1 1

SM

4000

000

0 N 1

NM

00 •

•

٠ •

0 . .

500

Beginning at an iron pin from which the Northeast corner of Lot 5 in said Section 9 bears North 56° - 22' West 837.16 feet; thence North 82° - 50' East 279.67 feet to a blazed 16 inch Poplar; thence North 78° - OF East 227.52 feet to an iron pin from which a 10 inch Bim bears Bouth 21 feet; thence South 3" - 03! East 90.26 feet to an iron pins thence continuing on said bearing South 3" - 031 East 190.08 fact to a spike in the township road; thence in said road North 82° -11' West 436.65 feet to a spike; thence in said road North 69" - 56' West 153.89 fest to a spike; thence leaving said road North 35" - 58" East 106.18 feat to the place of beginning, containing 2.373 Acres.

00000

.

œ

m ~

0

M

 \mathbf{m}

~

δ

0

رم

SIG

m 0

> d 4

•

• 0 0 0 N 0

04

054

MN

**** 2

ထတ

0 . O 0 4 m N ~

• 0

.

. ۲

Ś

ONMO

00000-

O

0

0

.

00-

. . • .

00

00

50

OM

Ebert M. Broom 8 Falls Twp 1.5 Hocking County Ohio

EBERT McBROOM to KING

ERT W. SFARRW

Being a part of the Southeast quarter of Section 8, Falls Township, T14N, R17W, Hocking County and State of Ohio, and further described as follows: Beginning at an iron pin from which the Northeast corner of Lot 5, said Section 8. bears North 69° 13' West 1051.68 feet; thence North 77° - 37' East 357.38 feet to an iron pin; thence North 0° - 23' West 200'feet to an iron pin; thence South 77° -37' West 357.90 feet to an iron pin; thence South 0° - 23' East 200 feet and passing an iron pin at 50.00 to the place of beginning, containing 1.6109 Acres.

Also the right of ingress and egress from the township road over and on a lane 19 ft. in width to the above described tract of land, the south line o said lane being described as follows: Beginning at a point in the center line of said township road; thence North 87° -21: East 98.3 feet to an iron pin; thence North 82° - 50' East 279.67 feet to a blazed 16" poplar tree; thence North 78° - 01' East 227.52 feet to an iron pin; thence North 77° - 37' East 166.0% feet to a point 19 ft. South of the So theast corner of the above described tract. The said place of beginning for the lane bears South 52° - 47° East 725.68 feet from the said Northeast corner of Lot 5.

.

FALLS 5.00 Ac. 1P. 200 500 TRACT Ebert Mc Broom Pt SE' SEC. 8 Falls Try Hocking County Chio i. Č 195 26 150. NE CorLots Sec 8. Falls Twp. 4º 33 6 1 14. 55 143°- 15'W 46.48' Norka. 04 JE1/4 Jec 8 5.0000 ac N24º 24 11 197.58 Donated, June 1982, by ALBERT W. SEABRIGHT, P.E., P.S COUNTY ENGINEER 1949 - 1964 17 88.12 7.37

D. M. SCOTT (Lancaster) from Ebert McBroom PT. SE4, Sec. 8

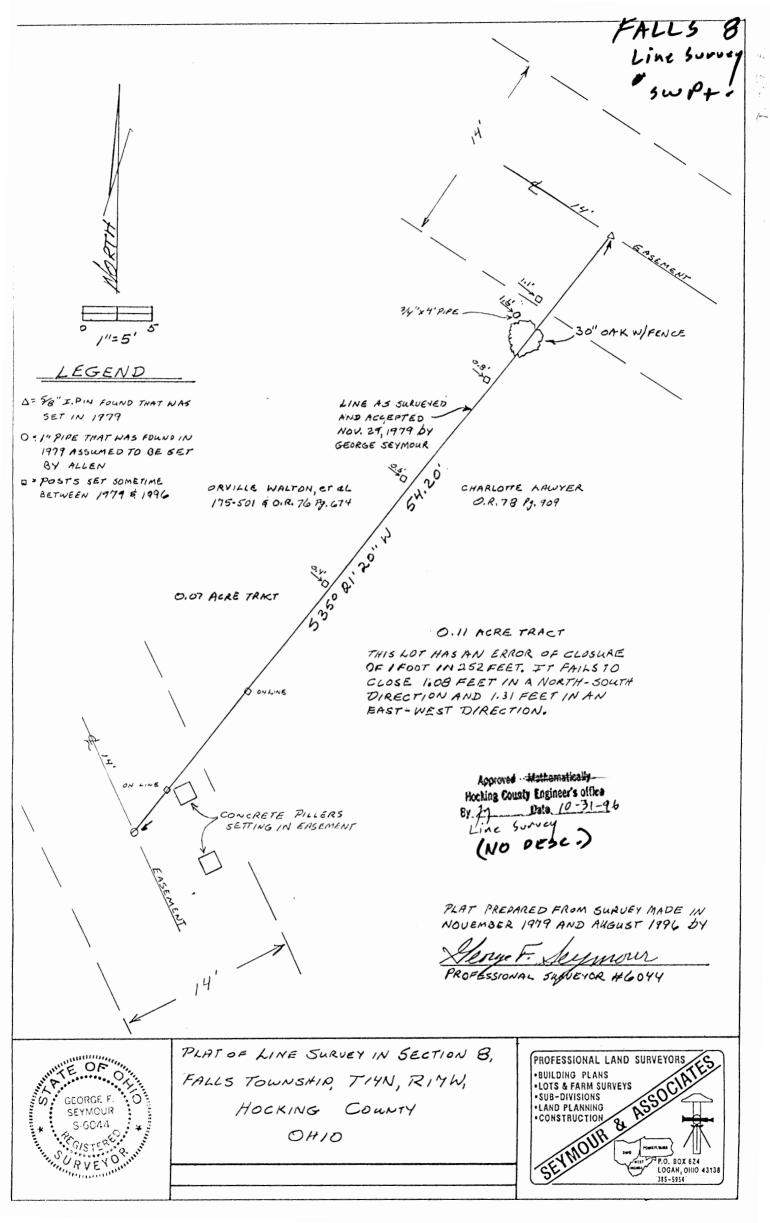
Being a part of the Southeast Quarter of Section 8, Falls Township, TlhN, R17W, Hocking County and State of Ohio, and more particularly described as follows:

Beginning at a spike in the township road which bears South 67 degrees - 37 minutes East 630.06 feet from the northeast corner of Lot 5 in said Section 8; thence in the center line of said township road North 24 degrees - 24 minutes West 197.88 feet to a spike; thence North 43 degrees - 45 minutes West 46.48 feet to a spike; thence North 4 degrees -33 minutes East 144.55 feet to a point; thence North 85 degrees - 27 minutes West 50 feet; thence North 4 degrees - 33 minutes East 499.20 feet to an iron pin a 28" Black Oak bears North 88 degrees - 30 minutes West 14.7 feet and a 14" Pignut bears South 42 degrees - 30 minutes East 15 feet; thence South 85 degrees - 05 minutes East 88.89 feet to a point; thence South 22 degrees - 19 minutes West 319.51 feet to the place of beginning, and passing an iron pin at 88.72 feet, containing 5 Acres. Subject to public highway.

Donated, June 1982, by ALBERT W. SEABRIGHT, P.E., P.S. COUNTY ENGINEER 1949 - 1964

0000 • 6008 • 0000 • 48 88 • 0000 • 008 • 0 \circ • 0 0 0 0 • 0 0 0 0 4 • • 0 0 0 4 0 • 0 0 0 4 0 0 0 • ---ω 9 . S 00000 • 00000 • 00000 • 00000 • 00000 • 00000 . Q . • . ٠ ٠ . • ۲ 044 0 000 • • 00 MM Sm. Ś α δ • 0 M O m M **V V** 00 • • 00 00 St. . 1 00 • 00 2 5 5 4 2

THIS PAGE LEFT BLANK INTENTIONALLY



THIS PAGE LEFT BLANK INTENTIONALLY

FALLS 540 N81-50 5 3.00 To1. 17.2504Ac 13-45642 5210.02'5 65.16' 370 2,73.28 Used By Hockin-1 Total RIVOR RR. Auros 1 Deros. Aures. 30 162 0.65 3.7942 Ptlot & see 5 2.95 P+ Lof 3 500 8 13.4562 1.10 4.57 2,35 17.2504 Total. North Tola 304.54 2.250 Har 3 Part of Marie Matts. Lying Botween & R.R. and Hocking Kivo, Approx Scale 1 = 200 13, 40 F 1 54 5×12-51,37 fpr 11 19.54 TW Realinger Approved - Mathematically N 3 Hocking County Engineer's office 616.67 By. ナかい Date 200.005 Donated, June 1982, by ALBERT W. SEABRIGHT, P.E., P.S. Ø COUNTY ENGINEER 1949 1964 Appread - Restriction 5 567-56 11. 115.08 1. R. 567 56W 245.59 167.33

Approved - Mathematically A SEABRATT, P.E., Date A SEABRATT, P.E., Date A SEABRATT, P.E., Date Constraints office

M STREET

MARIE WATTS

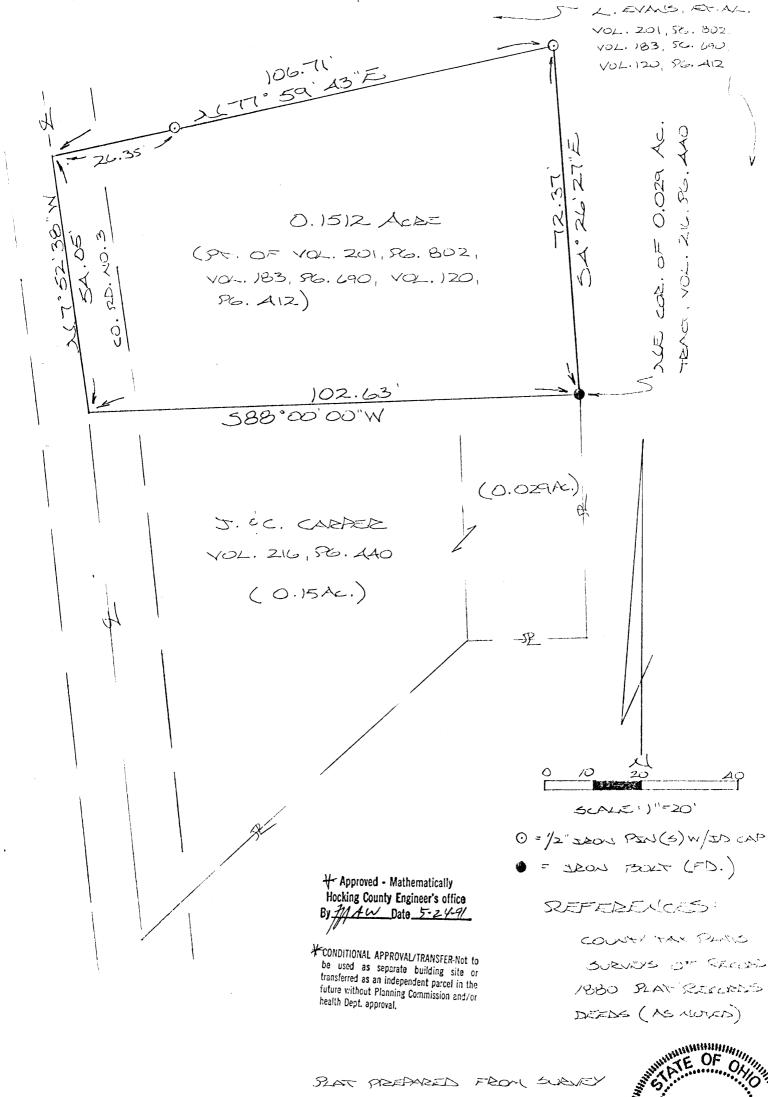
Part of Lot 4, Section 5, and Part of Lot 3, Section 8, Falls Township Land between Railroad and River (1997) actives and a

Being a part of Lot 4, Section 5, and Lot 3, Section 8, Falls Township, T14N, R17W, Hocking County, Ohio, and further described as follows:

Being all the land owned by the Grantor herein which lies between the center line of the C. & O. R. R. and the east bank of the Hocking River. and beginning 20.19 chains east and north 67° - 56' East 167.33 feet from the southwest corner of said Lot 3; thence on the said center line of the railroad the following seven courses: North 36° - 08' West 403.56 feet; North 31° - 57' West 372.67 feet; North 23° - 08' West 199.05 feet; North 13° - 37' West 393.58 feet; North 7° - 41' West 103.10 feet; North 11° -48' West 287.34 feet and passing the north line of said Section 8 into said Begtion 3 at 7.00 feet; North 20° - 13' West 287.29 feet to the center of a drain; thence leaving said center line, and with the center of said drain North 81° -50' East 200 feet to the east bank of said Hocking River; thence with the east bank the following six courses: South 21° - 02' East 65.76 feet; South 33" - 30' East 366.16 feet; South 28" - 55' East 338.52 feet and passing the south line of said Section 5 into said Section 8 at 273.28 feet; South 30° - 58' East 304.59 feet; South 15° - 55' East 296.37 feet; South 27° - 50' Bast 616.67 feet; thence leaving said bank of the River, Bouth 67° - 56' West 360.67 feet to the place of beginning, and passing an iron pin at 115.08 feet a Box Alder tree bears North 71° - 30' East 10.6 feet, containing 17.2504 Acres, there being 3.7942 Acres in said Lot 4, of which .65 Acres are C. & O. R. R. Right of Way and 1.62 Acres are River, and 13.4562 Acres in said Lot 3, of which 1.70 Acres are C. & O. R. R. Right of Way and 2.95 Acres are River.

Donated, June 1982, by ALBERT W. SEABRIGHT, P.E., COUNTY ENGINEER 1960 - 1

FALLS 8 1512 AL. BEILIG A PART OF FRAC. LOT NO.6 OF SEC. 8, FALS TWP, T-LAN, R-17W, MOCKING CO., OHIO WORKE CETED BEARINGS ARE BASED ON THE BEARING SYSTEM OF THE 0.029 A. TRACT DESCRIBED IN VOL. 216, 96.440.



MADE MAY 10, AFII, BY: MADE MAY 10, AFII, BY: MADE MAY 10, AFII, BY: 01110 RECEPTERED SURVEROR (10. 1003)



Being a part of a tract of land last transferred in Vol. 201, Pg. 802, Hocking Co. Deed Records, situated in Frac. Lot No. 6 of Sec. 8, Falls Twp., T-14N, R-17W, Hocking Co., Ohio, and being more particulary described as follows:

Beginning at an iron bolt found on the NE corner of a 0.029 acre tract described in Vol. 216, Pg. 440;

Thence, with the north line of said 0.029 acre tract and an extension thereof, S 88° 00' 00" W a distance of 102.63 ft, to a point in the center of Co. Rd. No. 3;

Thence, with the center of said county road, N 7° 52' 38" W a distance of 54.05 ft. to a point;

Thence, leaving Co. Rd. No. 3 and with a new line, N 77⁰ 59' 43" E, passing an iron pin set at 26.35 ft., going a total distance of 106.71 ft. to an iron pin set;

Thence S 4^o 26⁺ 27" E a distance of 72.37 ft. to the place of beginning, containing 0.1512 acres, more or less, and being subject to the right-of-way of Co. Rd. No. 3 and all valid easements.

Cited bearings are based on the bearing system of the 0.029 acre tract described in Vol. 216, Pg. 440.

All iron pins described as being set are 1/2" X 30" with an attached plastic identification cap.

The above description is the result of an actual survey made by Michael P. Berry, Ohio Registered Surveyor No. 6803, on May 10, 1991.

+ Approved • Mathematically Hocking County Engineer's office By 11+ Date 5-24-9/

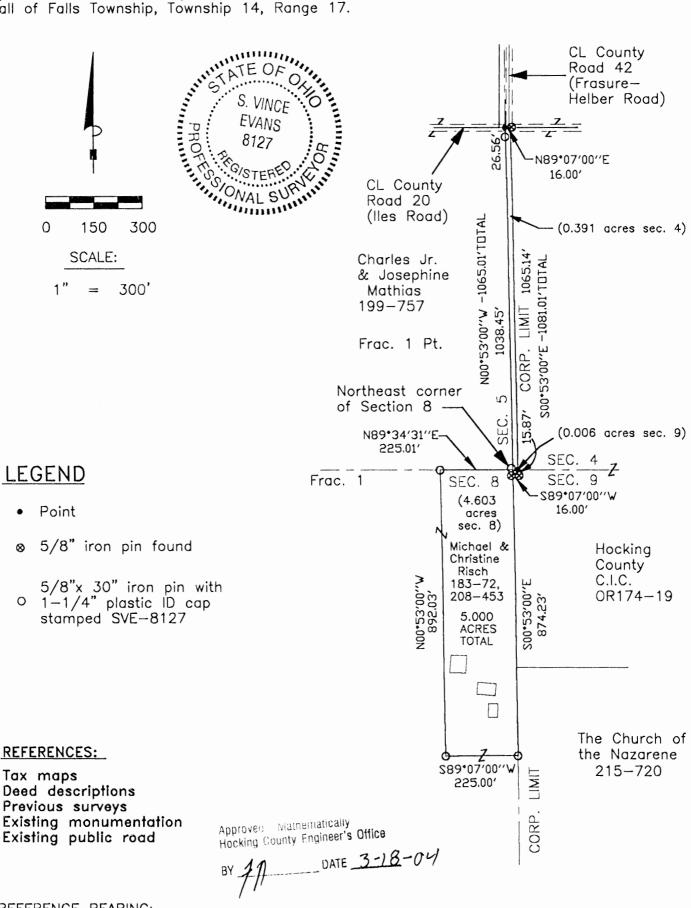
CONDITIONAL APPROVAL/TRANSFER-Not to be used as separate building site or transferred as an independent parcel in the future without Planning Commission and/or health Dopt. approvel.

Michael P. Berry #6803

PLAT OF A 5.000 ACRE TRACT FOR MICHAEL RISCH

FALLS 4, (8) +9 To+ 5.00A.

Situated in Falls Township, Hocking County, Ohio; being part of Fractional Lot 1 of Section 8, part of the Southwest quarter of Section 4, and part of the Northwest quarter of Section 9, all of Falls Township, Township 14, Range 17.



REFERENCE BEARING:

The North line of Fractional Lot 1 of Section 8 as South 89 degrees 34 minutes 31 seconds West. Bearings are based upon an assumed meridian and are to denote angles only. CERTIFICATION:

I hereby certify that an actual survey was made under my supervision of the premises shown hereon on the 9th day of March , 2004 and that the plat is a correct representation of the premises as described by said survey.

S. Unin Curs Registered Surveyor No. 8127

Survey by:

SVE Surveying - S. Vince Evans P.S. 8127 37381 Davis Chapel Road, Logan, Ohio 43138 Phone (740) 380-3884 FAX (740) 380-0134

SURVEY DESCRIPTION OF A 5.000 ACRE TRACT FOR MICHAEL RISCH

Situated in Falls Township, Hocking County, Ohio; being part of Fractional Lot 1 of Section 8, part of the Southwest quarter of Section 4 and part of the Northwest quarter of Section 9, all of Falls Township, Township 14, Range 17; and being more particularly described as follows:

Being part of a 75.38 acre tract as described in deed book Volume 183, Page 72, and Volume 208, Page 453, to Michael and Christine Risch.

Beginning at an Iron pin set on the east edge of a wood post at the Northeast corner of Section 8;

Thence with West line of Section 4, North 00 degrees 53 minutes 00 seconds West a distance of 1065.01 feet to a Point on the North edge of County Road 20 (Iles Road), passing a 5/8" iron pin set at a distance of 1038.45 feet;

Thence leaving the West line of Section 4, North 89 degrees 07 minutes 00 seconds East a distance of 16.00 feet to a 5/8" iron pin found on the North edge of County Road 20 (Iles Road);

Thence leaving the North edge of said County Road 20 (Iles Road), South 00 degrees 53 minutes 00 seconds East a distance of 1081.01 feet to a 5/8" iron pin found, passing a Point on the North line of Section 9 at a distance of 1065.14 feet;

Thence South 89 degrees 07 minutes 00 seconds West a distance of 16.00 feet to a 5/8" iron pin found on the East line of Section 8;

Thence with the East line of Section 8, South 00 degrees 53 minutes 00 seconds East a distance of 874.23 feet to a 5/8" iron pin set;

Thence leaving the East line of Section 8, South 89 degrees 07 minutes 00 seconds West a distance of 225.00 feet to a 5/8" iron pin set;

Thence North 00 degrees 53 minutes 00 seconds West a distance of 892.03 feet to a 5/8" iron pin set on the North line of Section 8;

Thence with the North line of Section 8, North 89 degrees 34 minutes 31 seconds East a distance of 225.01 feet to the point of beginning and containing 5.000 acres (0.391 acres in section 4, 0.006 acres in section 9, and 4.603 acres in section 8), more or less, subject to the public easement of said County Road 20 (Iles Road), and any other public or private easements of record.

The above 5.000 acre survey was based upon information obtained from tax maps, deed descriptions, previous surveys, existing monumentation, and an existing public road. The reference bearing for this survey is the North line of Fractional Lot 1 as South 89 degrees 34 minutes 31 seconds West. Bearings are based upon an assumed meridian and are to denote angles only.

All iron pins set by this survey are 5/8" by 30" and are capped by a 1-1/4" plastic identification cap stamped "SVE-8127".

The above described property was surveyed by S. Vince Evans, Ohio Registered Surveyor No. 8127, on March 9, 2004.

S. Vince Evans, P. S. 8127

Survey by: SVE Surveying

S. Vince Evans, P. S. 8127 37381 Davis Chapel Road Logan, Ohio 43138 Phone (740) 380-3884 FAX (740) 380-0134



Approved - Mathematically Hocking County Engineer's Office

DATE 3-18-04

FALLS 2.0354 Az. M. Incston, P. EEM SW. Stellers Stake witte 1. P. LA Elm South 3.2 0354.00 N36.41 E 1154.32 Survey for. Mrs Matilda Hensel pt Nul 1/4 Section 8 Falls Township as of June 15 1948 VIN 1/2 Section 8 Donated, June 1982, by

ALBERT W. SEABRIGHT, P.E., P.S. COUNTY ENGINEER 1949 - 1964

FALLS8

MRS. MATILDA HANSEL NV1 Section 8, Falls Twp.

Being a part of the Northwest quarter, Section 8, Falls Township, TLAN, RITW, Hocking County and State of Ohio, and further described as follows: Commencing at the stone at the Southwest corner of said Northwest quarter; thence North 36° -47' East 1154.32 feet to the center of the County Road; thence North 38° - 00' East 34.02 feet to an iron pin, a 6" Min bears South 18° - 25' East 16,55 feet; thence continuing with said bearing North 38' - 00' East 477.34 feat to a stake; thenwo Bouth 52° - 00' East 173.40 feet to an iron pin; thence South 38° - 00' West 460.85 feet to an iron pin a 6" Hickory bears North 60° - 45' West 9 feet and a 4° Elm bears South 3.2 feet; thence continuing with said bearing South 38" - 00' West 40.40 feet to the center of said road; thence with said road, North 52° - 06' West 173.41 feet to the place of beginning, containing 2.0354 Acres, subject to legal highway, and all bearings magnetic as of 1948.

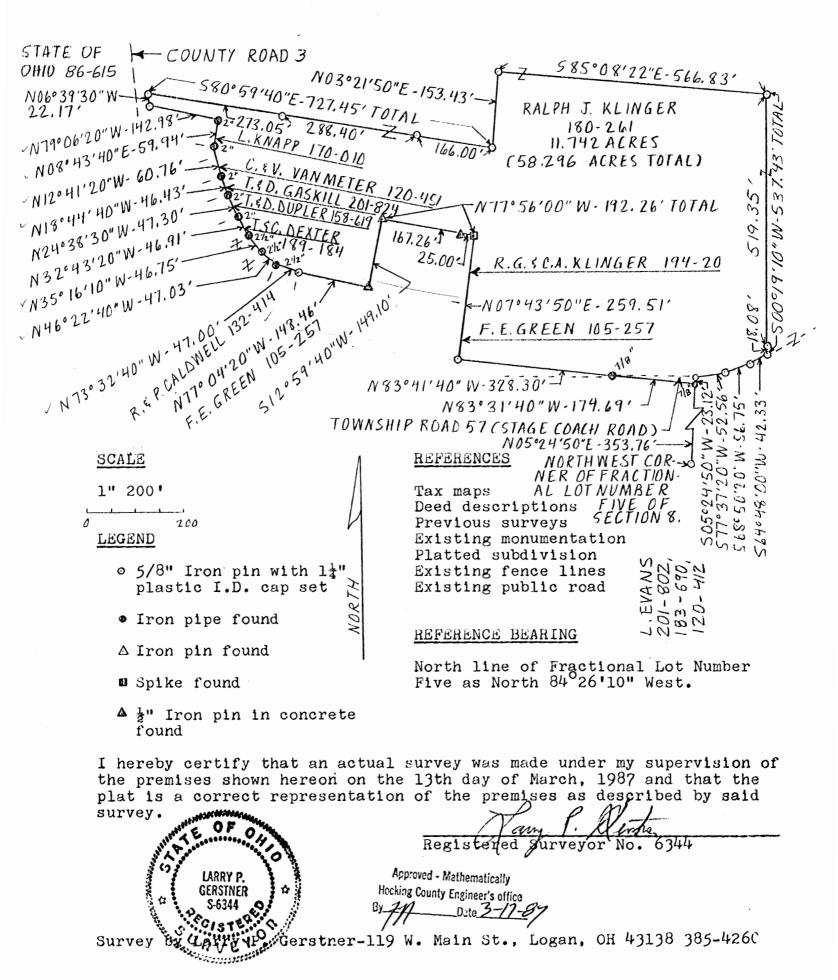
Donated, June 196

25.40

COUNTY FM

00 C . 0 • 0 0 401.000100W Μ 0000 • ₩ ₩ 40 ٠ ٠ .00 ٠ • 000 • 0 0 M 0 N 9 A • . • 00MM0 O' M M m • 000-٠ 00 . 6 • 0 0 N Ø . .00000 4 60 ٠ 50-700 0004 . ٠ • ٠ • . . . • • . . • . • . • . • Ь .00000-000000 00 ω . • N VON . 0000 ٠ m . 00 MINM 5 4 r.omoo • 5 M 00 ٠ 00 • 00 Ś 50 . • n n œ

PLAT OF 11.742 ACRE TRACT FOR HICHARD KLINGER FALLS 8 Situated in Falls Township, Hocking County, Ohio; being part of Fractional Lot Number Four of Section 8, Township 14, Range 17.



SURVEY DESCRIPTION OF 11.742 ACRE TRACT FOR RICHARD KLINGER

Situated in Falls Township, HocKing County, Ohio; being part of Fractional Lot Number Four of Section 8, Township 14, Range 17; and being more particularly described as follows:

Commencing for reference at a 5/8" iron pin set at the Northwest corner ofFractional Lot Number Five of Section 8; thence North 5 degrees 24 minutes 50 seconds East a distance of 353.76 feet to a 7/8" iron pipe found and being the point of Beginning of the tract of land to be described; thence North 83 degrees 31 minutes 40 seconds West a distance of 174.69 feet to a 7/8" iron pipe found in the center of Township Road 57, Stage Coach Road; thence North 83 degrees 41 minutes 40 seconds West a distance of 328.30 feet to a 5/8" iron pin set; thence North 7 degrees 43 minutes 50 seconds East a distance of 259.51 feet to a spiKe found; thence North 77 degrees 56 minutes 00 seconds West a distance of 192.26 feet to a 1/2" iron pin in concrete found and passing a 1/2" iron pin in concrete found at a distance of 25.00 feet; thence South 12 degrees 59 minutes 40 seconds West a distance of 143.10 feet to a 1/2" iron pin in concrete found; thence North 77 degrees 04 minutes 20 seconds West a distance of 148.46 feet to a 5/8" iron pin set; thence North 73 degrees 32 minutes 40 seconds West a distance of 47.00 feet to a 2-1/2" iron pipe found; thence North 46 degrees 22 minutes 40 seconds West a distance of 47.03 feet to a 2-1/2" iron pipe found; thence North 35 degrees 16 minutes 10 seconds West a distance of 46.75 feet to a 2-1/2" iron pipe found; thence North 32 degrees 43 minutes 20 seconds. West a distance of 46.31 feet to a 2" iron pipe found; thence North 24 degrees 38 minutes 30 seconds West a distance of 47.30 feet to 2" iron pipe found; thence North 18 degrees 44 minutes 40 seconds West a distance of 46.43 feet to a 2" iron pipe found; thence North 12 degrees 41 minutes 20 seconds West a distance of 60.76 feet to a 2" iron pipe found; thence North 8 degrees 43 minutes 40 seconds East a distance of 53.34 feet to a 2" iron pipe found; thence North 79 degrees 6 minutes 20 seconds West a distance of 142.98 feet to a 5/8" iron pin set; thence North 6 degrees 39 minutes 30 seconds West a distance of 22.17 feet to a 5/8" iron pin set; thence South 80 degrees 59 minutes 40 seconds East a distance of 727.45 feet to a 5/8" iron pin set and passing 5/8" iron pins set at distances of 273.05 feet and 561.45 feet; thence North 3 degrees 21 minutes 50 seconds East a distance of 153.43 feet to a 5/8" iron pin set; thence South 85 degrees 08 minutes 22 seconds East a distance of 566.83 feet to a 5/8" iron pin set; thence South Ø degrees 13 minutes 10 seconds West a distance of 537.43 feet to a 5/8" iron pin set in the center of said Township Road 57 and passing a 5/8" iron pin set at a distance of 513.35 feet; thence with the center of said Township Road 57 the following three bearings and distances South 64 degrees 48 minutes 00 seconds West a distance of 42.33 feet to a 5/8" iron pin set; thence South 68 degrees 30 minutes 20 seconds West a distance of 56.75 feet to a 5/8" iron pin set; thence South 77 degrees 37 minutes 20 seconds West a distance of 52.56 feet to a 5/8" iron pin set; thence leaving said Township Road 🎜 South 5 degrees 24 minutes 50 seconds West a distance of 23.12 feet to the point of beginning containing 11.742 acres more or less, subject to the public easement of said Township Road 57 and County Road 3, Lake Logan Road, and any private easements of record.

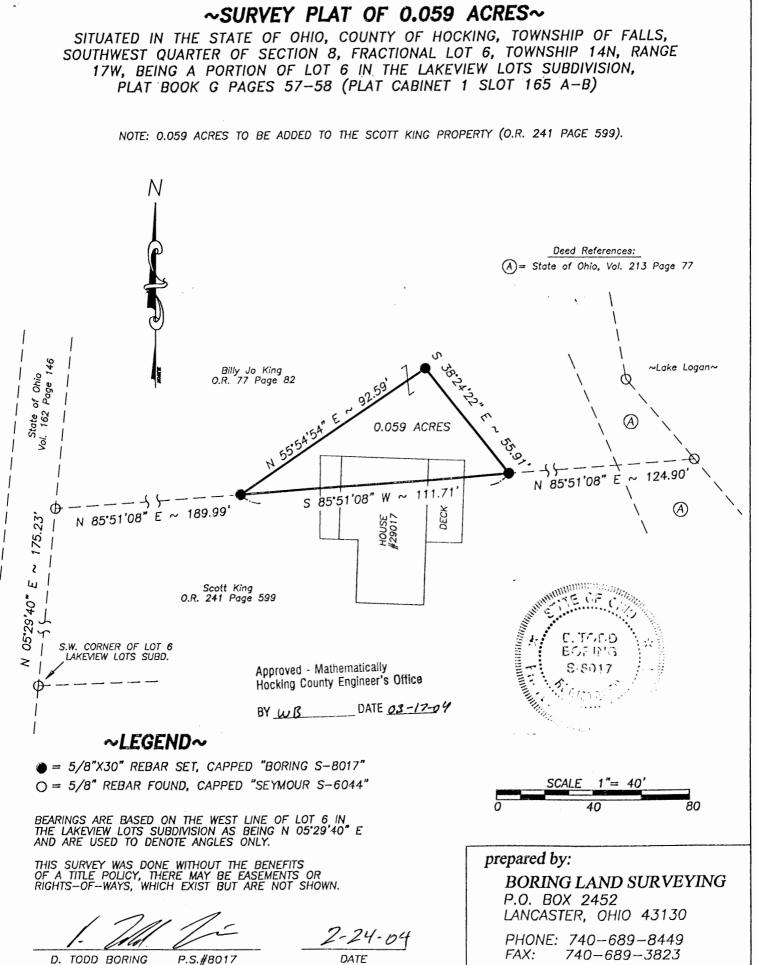
The above 11.742 acre survey is intended to describe part of the remainder of Fractional Lot Number Four as deeded to Ralph J. Klinger, deed reference Volume 180, Page 261, Hocking County Recorder's Office. This survey was based upon information obtained from tax maps, deed descriptions, previous surveys, existing monumentation, a platted subdivision, existing fence lines, and an artisting public road. The reference bearing for this survey is the North line of Fractional Lot Number Five as North 84 degrees 26 minutes 10 seconds West. All iron pins set by this survey are capped by a 1-1/4" plastic identification cap. The above described property was surveyed by Larry P. Gerstner, Ohio Reference Surveyor No. 6344, on March 13, 1987.

Approved - Mathematically Hocking County Engineer's office _Date 3-12-81 Survey by : Larry F.

inte ---- (- Naroz-

eer - Engineering and Surveying

FALLS 8 .059A2.



P.S.#8017

.

Phone: 740-689-8449 Fax: 740-689-3823

Deed Description of 0.059 Acres

Situated in the State of Ohio, County of Hocking, Township of Falls, southwest quarter of Section 8, Fractional Lot 6, Township 14N, Range17W. Being part of Lot 6 in the Lakeview Lots Subdivision, Plat Book G Pages 57-58 (Plat Cabinet 1 Slot 165 A-B) and containing a portion of tract one of the lands conveyed to Billy Jo King in Official Record 77 Page 82 and being further described as follows:

Commencing for reference at an iron pin found at the southwest corner of Lot 6 in the Lakeview Lots Subdivision. Thence, along the west line of Lot 6, N 05°29'40" E 175.23 feet to an iron pin found at the southwest corner of said lands of Billy Jo King.

Thence, along the south line of said lands of Billy Jo King, N 85°51'08" E 189.99 feet to an iron pin set marking the true place of beginning of the tract herein to be described.

Thence, with new lines the following two (2) courses and distances:

- 1) N 55°54'54" E 92.59 feet to an iron pin set.
- S 38°24'22" E 55.91 feet to an iron pin set on the north line of the lands conveyed to Scott King in Official Record 241 Page 599.

Thence, along the common line of Billy Jo King and Scott King, S 85°51'08" W 111.71 feet to the true place of beginning.

The parcel as surveyed contains a total of 0.059 acres more or less.

All iron pins set are 5/8" x 30" rebar capped "Boring S-8017".

All iron pins found are 5/8" rebar capped "Seymour S-6044".

Subject to all legal easements, right-of-ways, setbacks, restrictions, & reservations of record.

Bearings are based on the west line of Lot 6 in the Lakeview Lots Subdivision as being N 05°29'40"E and are used to denote angles only.

The above description was prepared from an actual field survey in February 2004 by D. Todd Boring, Ohio Professional Surveyor #8017.

2-24-00 Date:

SUBDIVISION REGULATIONS WAIVED ¥ BY _____ DATE 3-13-04





D. Todd Boring, Surveyor #8017

Approved - Mathematically Hocking County Engineer's Office

BY $\omega\beta$ DATE <u>03-17-04</u> **T**HIS PARCEL SHALL NOT BE UTILIZED AS A SEPARATE BUILDING SITE UNTIL APPROVED BY THE EXISTING PLANNING AGENCY WITH PLATTING AUTHORITY OVER THE AREA; UNLESS SUCH APPROVAL IS OBTAINED, THIS PARCEL SHALL BE USED IN CONJUNCTION WITH PARCEL NUMBER 02-000221.0601 RECORDED IN VOLUME 241, PAGE 599, OFFICIAL RECORDS, HOCKING COUNTY, OHIO.

rotom soll 200 con log these? I or su

Uhat Cliff ROGER EDWARD KING, married, of 2029 W. 6th Av., Lancast er, Ohio; ROBERT MERTON KING, married, of P.O. Box 102, University, Mississippi; RICHARD JAMES KING, married, Route 2, Box 364, Locar, Ohio and JOHN WHITCRAFT KING, married, Rt. 2,

or the County of -a1 ul Logan Hocking City und State of Grantor s, in consideration of the sum of Ohio One Dollar (\$1.00) and other good and valuable considerations

In them parel to.

al the

and State of

acknowledged do.

HAZEL I. LESCALLEET

Ohio

3 Stant Counts of Logan, Rt. 2

and in the Township

hereby grant, bargain, sell and convey to the said

liocking

Folder

Grantie the recept whereas is need to

Jurvey

lianda a se HAZEL I. LESCALLEEP,

> hours and assigns forestr the her

intowing Real Estate selected on the Counts of Hocking

mithe State of Ohio Falls

and bounded and described as follows

Being a part of the west half of the Northwest Quarter of Section 8, T14N, R17W, Falls Township, Hocking County, Ohio, and more particularly described as follows:

Beginning at a rail road spike set on the east line of the west half of the Northwest Quarter of Section 8, T14N, R17W, in the center of County Road NO. 3, at the southwest corner of a .119 acre tract as recorded in Volume 109 at page 580, Hocking County Recorder's Office, said spike bears North 5° 15' East 468.99 feet from the southeast corner of said west half, also said spike bears North 5° 15' East 173.10 feet of a State of Ohio concrete right of way monument; thence along the east line of said west half North 5° 15' East 135.00 feet to an iron pin found at the northwest corner of said .119 acre tract; thence along an existing fence south 45° 47' 36" west 111.26 feet to a rail road, spike in the center of County Road No. 3; thence along the center of said road South 49° 50' 57" East 33.13 feet to the place of beginning, containing .112 acre, more or less, subject to all legal highways.

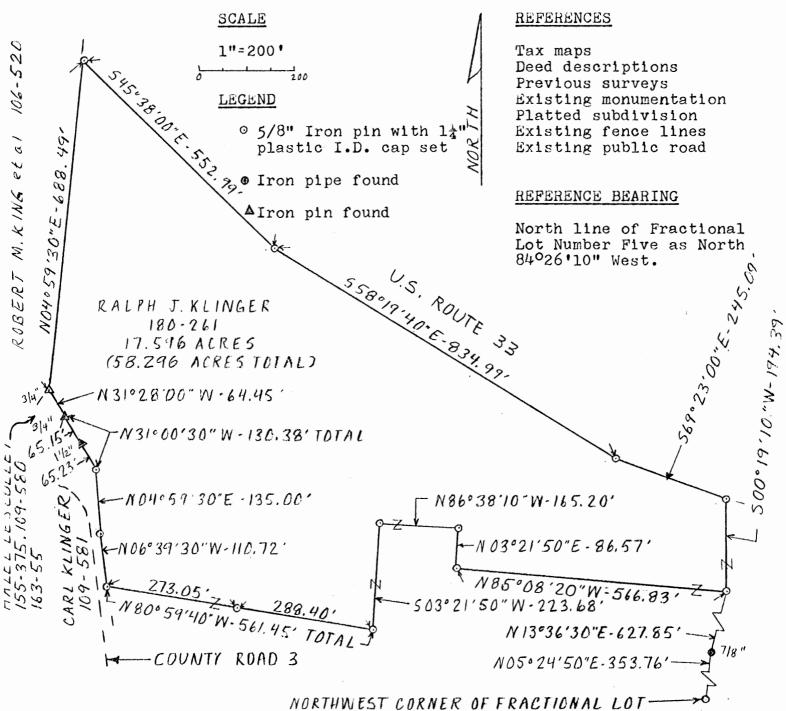
ped tract was surveyed by George F. Seymour, for No. 6044, December 2, 1975.

APPROVED HOCKING COUNTY ENGINEER'S OFFICE DATE

RY

PLAT OF 17.596 ACRE TRACT FOR LEROY KLINGER

Situated in Falls Township, Hocking County, Ohio; being part of Fractional Lot Number Four of Section 8, Township 14, Range 17.



NUMBER FIVE OF SECTION 8.

I hereby certify that an actual survey was made under my supervision of the premises shown hereon on the 13th day of March, 1987 and that the plat is a correct representation of the premises as described by said survey.



Registered Surveyor No. 6344

FALLS 8

17.596AL.

Approved - Mathematically Hooking County Engineer's office Dute 3-17-87

Survey by Larry P. Gerstner-119 W. Main St., Logan, OH 43138 385-4260

Situated in Falls Township, Hocking County, Ohio; being part of Fractional Lot Number Four of Section 8, Township 14, Range 17; and being more particularly described as follows:

Commencing for reference at a 5/8" iron pin set at the Northwest corner of Fractional Lot Number Five of Section 8; thence North 5 degrees 24 minutes 50 seconds East a distance of 353.76 feet to a 7/8" iron pipe found; thence North 13 degrees 36 minutes 30 seconds East a distance of 627.85 feet to a 5/8" iron pin set and being the point of Beginning of the tract of land to be described; thence North 85 degrees 08 minutes 20 seconds West a distance of 566.83 feet to a 5/8" iron pin set; thence North 3 degrees 21 minutes 50 seconds East a distance of 86.57 feet to a 5/8" iron pin set; thence North 86 degrees 38 minutes 10 seconds West a distance of 165.20 feet to a 5/8" iron pin set; thence South 3 degrees 21 minutes 50 seconds West a distance of 223.68 feet to a 5/8" iron pin set; thence North 80 degrees 59 minutes 40 seconds West a distance of 561.45 feet to a 5/8" iron pin set and passing a 5/8" iron pin set at a distance of 288.40 feet; thence North 6 degrees 39 minutes 30 seconds West a distance of 110.72 feet to a 5/8" iron pin set; thence North 4 degrees 59 minutes 30 seconds East a distance of 135.00 feet to a 5/8" iron pin set; thence North 31 degrees 00 minutes 30 seconds West a distance of 130.38 feet to a 3/4" iron pin found and passing a 1-1/2" iron pin found at a distance of 65.23 feet; thence North 31 degrees 28 minutes 00 seconds West a distance of 64.45 feet to a 3/4" iron pin found; thence North 4 degrees 59 minutes 30 seconds East a distance of 688.49 feet to a 5/8" iron pin set on the South Right of Way of U.S. Route 33; thence with the South Right of Way of U.S. Route 33 the following three bearings and distances South 45 degrees 38 minutes ดก seconds East a distance of 552.33 feet to a 5/8" iron pin set; thence South 58 degrees 13 minutes 40 seconds East a distance of 834.99 feet to a 5/8" iron pin set; thence South 69 degrees 23 minutes 00 seconds East a distance of 245.09 feet to a 5/8" iron pin set; thence leaving the South Right of Way of U.S. Route 33 South Ø degrees 13 minutes 10 seconds West a distance of 194.39 feet to the point of beginning containing 17.596 acres more or less, subject to the public easement of County Road 3, Lake Logan Road, and any private easements of record.

The above 17.596 acre survey is intended to describe part of the remainder of Fractional Lot Number Four as deeded to Ralph J. Klinger, deed reference Volume 180, Page 261, Hocking County Recorder's Office. This survey was based upon information obtained from tax maps, deed descriptions, previous surveys, existing monumentation, a platted subdivision, existing fence lines, and an existing public road. The reference bearing for this survey is the North line of Fractional Lot Number Five as North 84 degrees 26 minutes 10 seconds West. All iron pins set by this survey are capped by a 1-1/4" plastic identification cap. The above described property was surveyed by Larry P. Gerstner, Ohio Registered Surveyor No. 6344, on March 13, 1987.

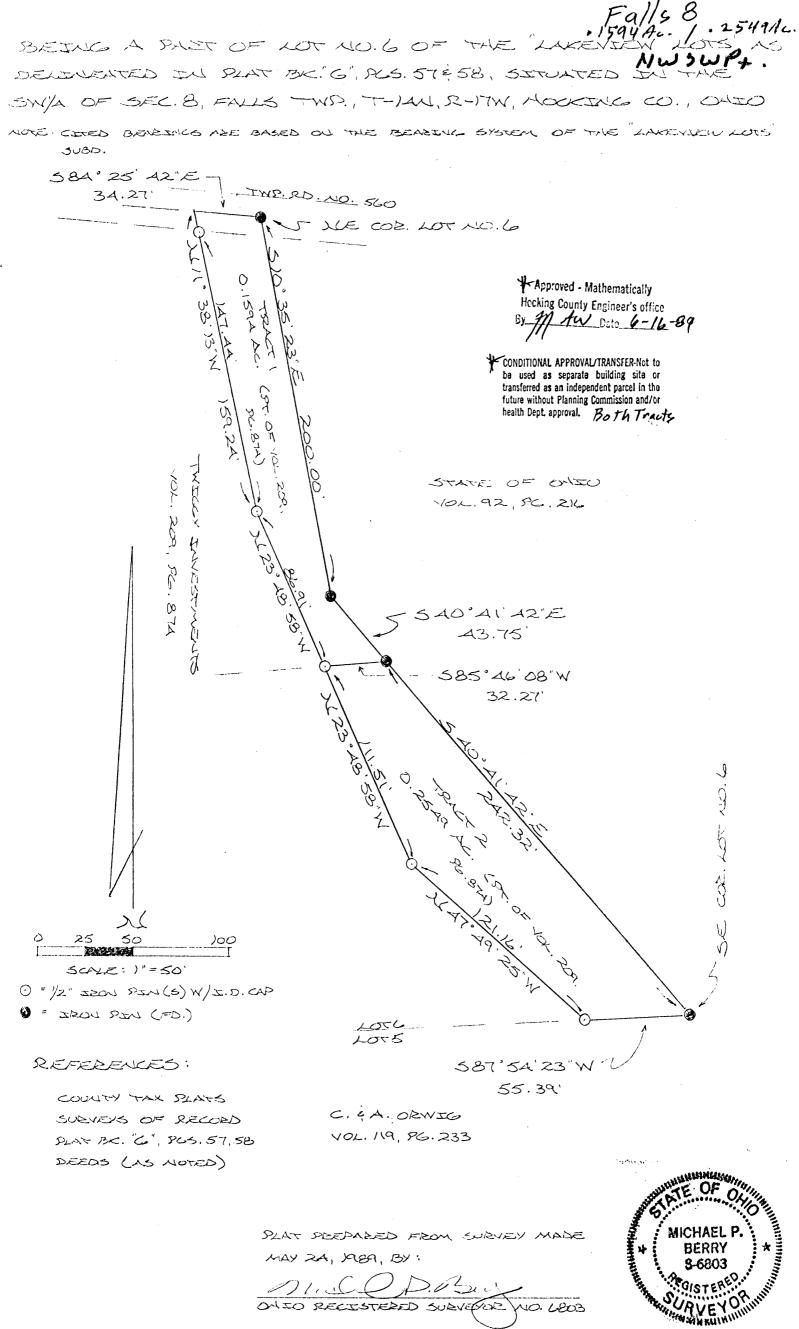
factored - Mathematically **Hocking County Engineer's office**

Date 3

Jany P. Vers



' Survey by: Larry P. Gerstner - Engineering and Surveying 119 West Main Street, Logan, Ohio 43138 385-4260



DESCRIPTION OF SURVEY FOR B. J. KING

TRACT 1:

Being a part of a 2.150 acre tract last transferred in Vol. 209, Pg. 874, Hocking Co. Deed Records, situated in Lot No. 6 of the "Lakeview Lots" subdivision of the SW¹/₄ of Sec. 8, Falls Twp., T-14N, R-17W, Hocking Co., Ohio, and being more particularly described as follows:

Beginning at an iron pin found on the NE corner of said the Lot No. 6;

Thence with the easterly boundary of said lot the following two (2) courses:

1) S 10° 35' 23" E a distance of 200.00 ft. to an iron pin found;

2) S 40° 41' 42" E a distance of 43.75 ft. to an iron pin found;

Thence, leaving said easterly boundary, S 85° 46' 08" W a distance of 32.27 ft. to an iron pin set;

Thence, with a new line, N 23⁰ 48' 58" W a distance of 86.91 ft. to an iron pin set;

Thence, N 11° 38' 13" W, passing an iron pin set 147.44 ft., going a total distance of 159.24 ft. to a point on the north line of said Lot No. 6;

Thence, with said north line, S 84[°] 25' 42" E a distance of 34.27 ft. to the place of beginning, containing 0.1594 acres, more or less, and being subject to the right-of-way of Twp. Rd. No. 560 and all valid easements.

Cited bearings are based on the bearing system of the "Lakeview Lots" subdivision.

All iron pins described as being set are 1/2" X 30" with an attached plastic

identification cap.

The above description is the result of an actual survey made by Michael P. Berry, Ohio Registered Surveyor No. 6803, on May 24, 1989.

#Approved - Mathematically Hooking County Engineer's office EW Dato 6-16

CONDITIONAL APPROVAL/TRANSFER-Not to be used as separate building site or transferred as an independent parcel in the future without Planning Commission and/or health Dept. approval.

DESCRIPTION OF SURVEY FOR B. J. KING

TRACT 2:

Being a part of a 2.150 acre tract last transferred in Vol. 209, Pg. 874, Hocking Co. Deed Records, situated in Lot No. 6 of the "Lakeview Lots" subdivision of the SW¹/₄ of Sec. 8, Falls Twp., T-14N, R-17W, Hocking Co., Ohio, and being more particularly described as follows:

Beginning at an iron pin found on the SE corner of said Lot No. 6;

Thence, with the south line of said lot, S 87° 54' 23" W a distance of 55.39 ft. to an iron pin set;

Thence, with a new line, N 47° 49" 25" W a distance of 121.16 ft. to an iron pin set;

Thence N 23°48' 58" W a distance of 111,51 ft. to an iron pin set;

Thence N 85° 46' 08" E a distance of 32.27 ft. to an iron pin found on the easterly boundary of said Lot No. 6;

Thence, with said easterly boundary line, S 40° 41' 42" E a distance of 242.32 ft. to the place of beginning, containing 0.2549 acres, more or less, and being subject to the right-of-way of Twp. Rd. No. 560 and all valid easements.

Cited bearings are based on the bearing system of the "Lakeview Lots" subdivision.

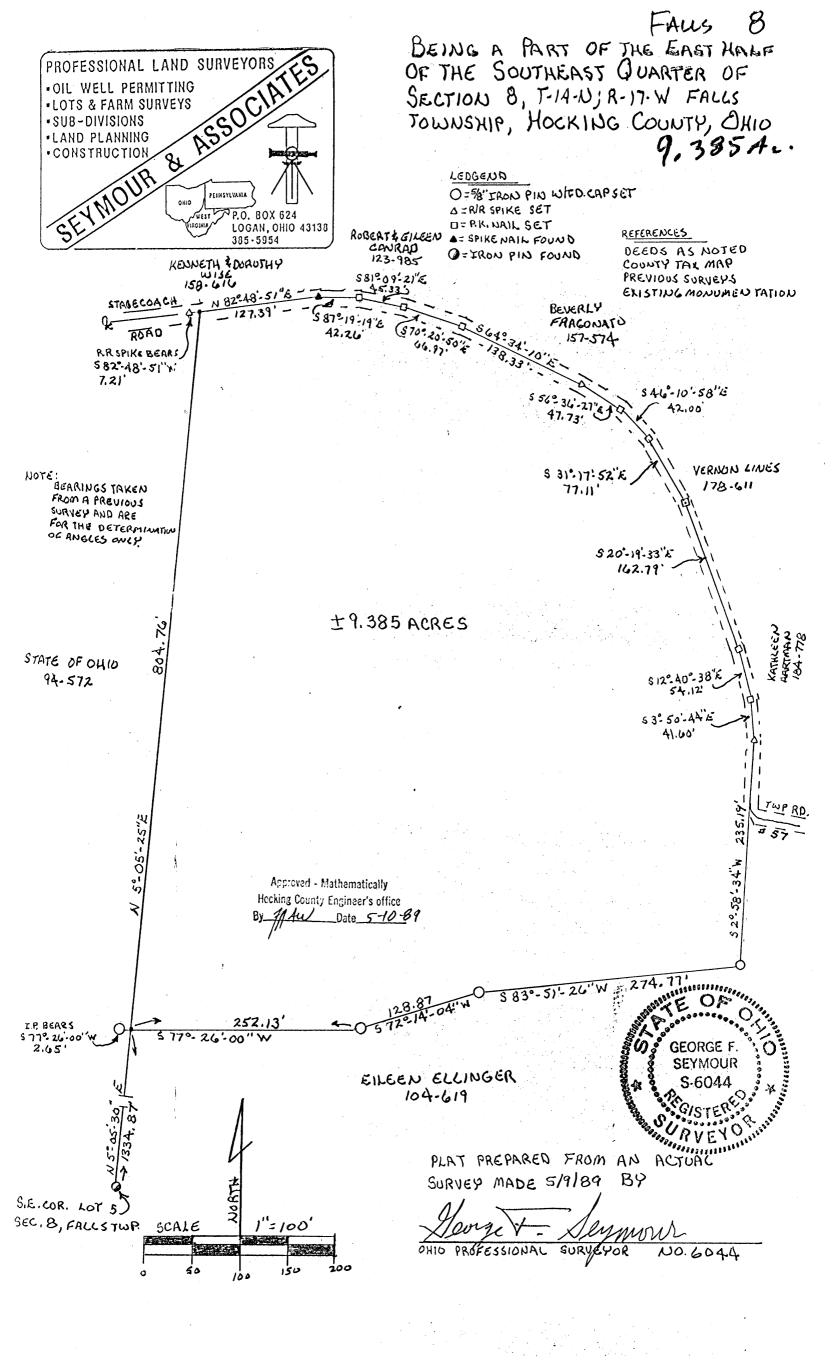
All iron pins described as being set are 1/2" X 30" with an attached plastic identification cap,

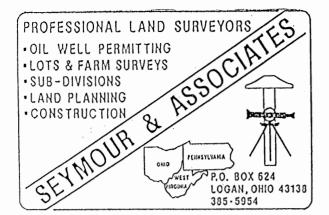
The above description is the result of an actual survey made by Michael P. Berry, Ohio Registered Surveyor No. 6803, on May 24, 1989.

*Approved - Mathematically Hocking County Engineer's office By 71 AW Date 6-16-8

#6803

CONDITIONAL APPROVAL/TRANSFER-Not to be used as separate building site or transferred as an independent parcel in the future without Planning Commission and/or health Dept. approval.





DESCRIPTION OF SURVEY FOR EILEEN ELLINGER

Being a part of the tract of land in the name of Eileen Ellinger as recorded in Deed Book 104 at page 619, Hocking County Recorder's Office, said tract being situated in the east half of the southeast quarter of Section 8, T14N, R17W, Falls Township, Hocking County, State of Ohio, and more particularly described as follows:

Beginning at a point on the west line of the east half of the southeast quarter from which an iron pin found on the southeast corner of Fractional Lot 5 bears South 5° 05' 30" West a distance of 1334.87 feet and from which a 5/8" iron pin with a plastic ident-

Thence with the west line of said east half, North 5° 05' 25" East a distance of 804.76 feet to a point in the center of Township Road No. 57 from which a railroad spike set for reference bears South 82° 48' 51" West a distance of 7.21 feet;

Thence with the center of said road the following eleven courses: [1]North 82° 48' 51" East a distance of 127.39 feet to a spike nail found, [2]South 87° 19' 19" East a distance of 42.26 feet to a P.K. nail set, [3]South 81° 09' 21" East a distance of 45.33 feet to a P.K. nail set, [4]South 70° 20' 50" East a distance of 66.97 feet to a P.K. nail set, [5]South 64° 34' 10" East a distance of 138.33 feet to a railroad spike set, [6]South 56° 36' 27" East a distance of 47.73 feet to a P.K. nail set, [7]South 46° 10' 58" East a distance of 42.00 feet to a P.K. nail set, [8]South 31° 17' 52" East a distance of 77.11 feet to a P.K. nail set, [9]South 20° 19' 33" East a distance of 162.79 feet to a P.K. nail set, [10]South 12° 40' 38" East a distance of 54.12 feet to a P.K. nail set, and [11]South 3° 50' 44" East a distance of 41.60 feet to a railroad spike set;

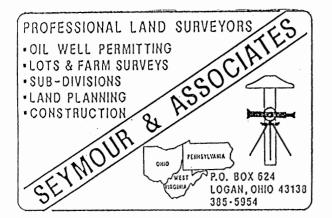
Thence leaving the center of said road, South 2° 58' 34" West a distance of 235.19 feet to a 5/8" iron pin with a plastic identification cap set;

Thence South 83° 51' 26" West a distance of 274.77 feet to a 5/8" iron pin with a plastic identification cap set;

Thence South 72° 14' 04" West a distance of 128.87 feet to a 5/8" iron pin with a plastic identification cap set;

[continued]

page 1



DESCRIPTION OF SURVEY FOR EILEEN ELLINGER [continued from page 1]

Thence South 77° 26' West a distance of 252.13 feet to the place of beginning, containing 9.385 acres, more or less, subject to the right of way of Township Road No. 57 and all 'easements of record.

The bearings used in the above described tract were derived from a previous survey and are for the determination of angles only.

The above described tract was surveyed by George F, Seymour, Ohio Registered Surveyor No. 6044, May 9, 1989.

ner

Approved - Mathematically Hecking County Engineer's office By______Date___5-10-89

Fails -8 2.3618Ac. 2.1311Ac. SUSPOSIJOUR SOUTH INTER ESTIDUT 5.00A. Storic riginal Lines of Bush Sactiant 18"WO. West port of caline ; 61.32 2.36 18 10 PHE'S SE'S See 8 m Division of Bush Sac 1 Fails Trys N 51-31 Ù, Trat. 2033 Part of E'2 SE'4 Sec & Falls Twp Hocking County Ohio East Part of Sac 5 1620 2.1311 ac b, DW. Seabrisht Marze-Apr 11968 441 Pt El SEL See Stalls Tup 44 8 ~ 517° 42'W 21.09' 101°30'W 54.234 101.38 オンシン E OX JOW ASHIP RUAD Her 20 1968 È 20.42 Approved - Mathematically NECOr Hocking County Engineer's office Lots Date PART ONLY EAST Donated, June 1982, by * ALBERT W. SEABRIGHT, P.E., P.S. CUNTY ENGINEER 1949 - 1964

DIVISION OF LEONARD BUSH 5 ACRE TRACT INTO TWO PARTS For Robt. Conrad Part #13 SE14 Section 8, Falls Twp. East Half

Being a part of the Bast half of the Southeast quarter of Section 8, Falls Township, Tl4N, R17W, Hocking County and State of Ohio, and being the east part of a five acre tract, and further described as follows: Commencing at a spike in the center line of the township road, which spike bears North 11 degrees - 20 minutes East 119 feet and North 83 degrees - 30 minutes East 101.88 feet from the northeast corner of Lot 5 of said Section 8; thence leaving said township road, North 7 degrees - 44 minutes East 184.04 feet to an iron pin; thence North 57 degrees - 37 minutes East 355.99 feet to an iron pin on the South Limited Access Line of the State Highway and passing through an 18" White Oak at 294.67 feet; thence leaving said Access Line, South 4 degrees - 32 minutes - 30 seconds East 474.65 feet to a point in the said center line of the township road, and passing an iron pin at 454.23 feet; thence on the said center line of the township road North 67 degrees - 56 minutes West 281.62 feet to a point; thence South 77 degrees - 42 minutes West 27.09 feet to the place of beginning, containing 2.1311 acres, more or less, but subject to the rights of said township road.

The description for this conveyance was prepared from survey by Albert Seabright March 26-April 7, 1968.

Appurer - mathematically Asing Crunty Engineer's office Date

Donated, June 1982, by ALBERT W. SEABRIGHT, P.E., P.C. COUNTY ENGINEER 1949 - 100

Fails-8

Stone 85:05 128 397.15 I,P N40 33 E 52.64 PtE'1SE'4 Jec8 Falls Twp. Ebert M. Broom to U X: 33 W JSK 20 LEONARD BUSH Sac. -82-3 1950 Sept 29 128.71 Donated, June 1982, by **?,**8. ALBER COUNT

لحل بر برا بر برا

LEONARD BUBH Part E1 851 Sec. 8, Falls Typ. From Ebert McBroom

Being a part of the East half of the Southeast quarter, Section 8, Falls Township, TI4N, R17W, Hocking County and State of Ohio, and further described as commencing at the Northeast corner of Lot 5 in said Section 8; thence North 11° - 20' East to a point in the center of the township road and the place of beginning for the tract of land herein conveyed; thence North 4° - 33' East 542.64 feet to a stone; thence South 85° - 05' - 30" East 397.15 feet to an iron pin, a 28" White Oak bears North 88° - 30' West 14.7 feet and a 14" Pignut bears South 42° - 30' East 15 feet; thence South 4° - 33' West 599.2 feet to a point in the center of said township road; thence with the center line of said road North 87° - 56' West 284.43 feet; thence continuing on said center line, South 82° - 39' West 128.71 feet, containing 5 Acres, more or less.

(Draw attention to public highway rights)

Oorean), date 1932, by Alment W. Grannint, P.S., P.B. County **Environ 1969** - 1834

> dependent - Nachanastader Northey Craniy Kashartu estin Su

Donated, June 1982, by ALBERT W. SEABNGHT, P.E., P. COUNTY ENGINEER 1949 - 196

Approved - Mathe Hocking County East

Falls -8 2.3618A. 2.1311Ac. 5.00 A. 31016 Original Lines of Bush Sactiait 8 1.10. West part of 61.32 culine 2.36 18 60 ŭ ITE'S SE' See 8 .m Division of Bush Sac 35 Fails Trop N 51.37 Ų, Trat. 33 Part of E'2 SE'4 N V Sec & Falls Twp. Hocking County Ohio East Part of Sac 5 2.1311 46 b, AW. Scabright Nar26-Apr 11968 PHEL SEL See & Falls Two 517° 42'W 27.09' 183° 30'W 101.08 54.234 Trik. 25/ 25/ 62 01P 20.42 0196 NECor Approved - Mathematically * Lat.5 Hocking County Engineer's office Date WEST 1/2 Doesn't close ✻ Donated, June 1982, by. ALBERT W. SEABRIGHT, P.E., P.S **CUNTY ENGINEER 1949 - 1964**

DIVISION OF LEONARD BUSH 5 acre tract into two parts FOR ROBT. CONRAD Part E¹₄ SE¹₄ Sec. 8, Falls Township West Half

Being a part of the East half of the Southeast quarter of Section 8, Falls Township, Tl4N, R17W, Hocking County and State of Ohio, and being the west part of a five acre tract, and further described as follows: Commencing at a point in the township road which point bears North 11 degrees - 20 minutes Bast 119 feet from the northeast corner of Lot 5 of said Section 8; thence North 4 degrees - 33 minutes Bast 543.45 feet to a stone; thence South 85 degrees - 05 minutes - 30 seconds East 59.32 feet to a point on the South Limited Access Line of the State Highway; thence on said Access Line South 65 degrees -52 minutes - 50 seconds East 358.00 feet to an iron pin; thence leaving said Access Line, South 57 degrees - 37 minutes West 355.99 feet to an iron pin, and passing through an 18" White Oak at 61.32 feet; thence South 7 degrees - 44 minutes West 184.04 feet to a spike in the center line of said township road; thence on said center line South 83 degrees - 30 minutes West 101.88 feet to the place of beginning, containing 2.3618 Acres, more or less, but subject to the rights of said township road.

The description for this conveyance was prepared from survey by Albert Seabright March 26-April 7, 1968.

* ***	• * * * *
••••	•••••••
• MMNIG • 0000 •	N4400 • 00000 • 000000 • • • • • N
• M @ • 0000 •	NNV
• M-0M • 000N •	COO4 • • COO4O • OOO 0 0 0 4 W • • • 4
• N-000	
	· • • • • • • • • • • • • • • • • • • •
• - M O M N N N N O A •	N N N N N N N N N N N N N N N N N N N
• 44-4 00 MIV •	
• \$ 0 \$ •	N ••• 40 00••00
• 10-4 •	
•	
• •	
/	1

5

Donated, June 1982, by ALBERT W. SEABRIGHT, P.E., P.S. COUNTY ENGINEER 1949 - 1964

Fails 8

Stone QI.P 85-05 2 391.15 v"s va P+ E'1 SE'4 Jec 8 0.42.64 Falls Twp Eburt M. Broom U 44 33 W 57920 14 · tu 3 LEONARD BUSH 40 Sac. 6 1950 82-39 W oneted, June 1982, by 128.71 **P.S**. D 1964 w. 82 ALBERT COUNTY 1 Haching County Es A LA LA

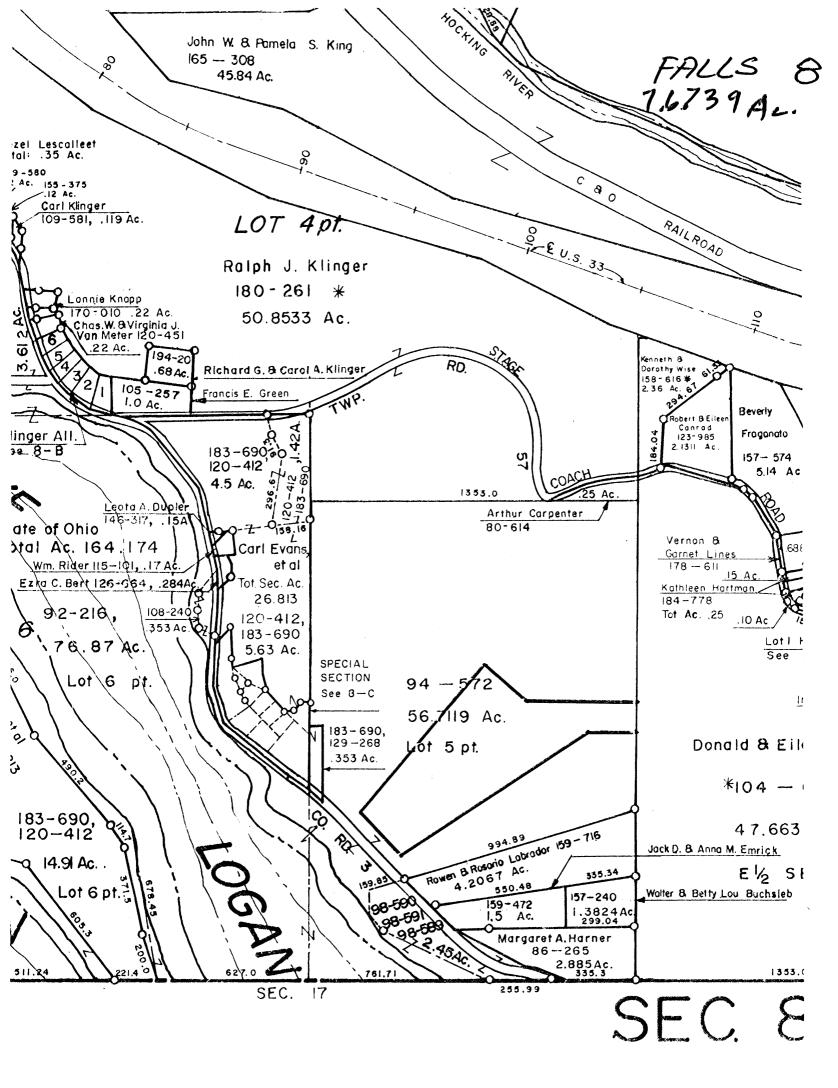
LEONARD BUBH Part E SE Sec. 8, Falls Tvp. From Ebert McBroom

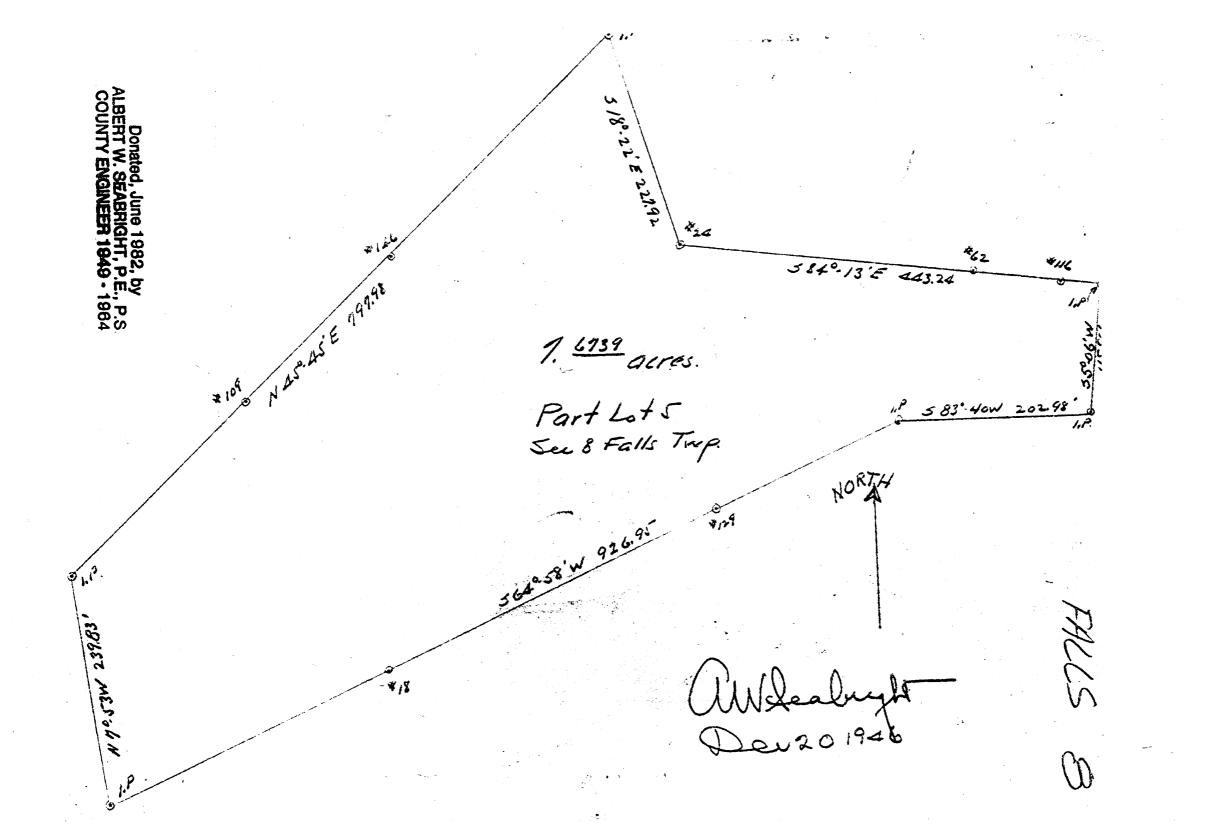
Being a part of the East half of the Southeast quarter, Section 8, Falls Township, Tl4N, R17W, Hocking County and State of Ohio, and further described as commencing at the Northeast corner of Lot 5 in said Section 8; thence North 11° - 20' East to a point in the center of the township road and the place of beginning for the tract of land herein conveyed; thence North 4° - 33' East 542.64 feet to a stone; thence Scuth 85° - 05° - 30° East 397.15 feet to an iron pin, a 28" White Oak bears North 88° - 30' West 14.7 feet and a 14" Pignut bears South 42° - 30' East 15 feet; thence South 4° - 33' West 599.2 feet to a point in the center of said township road; thence with the center line of said road North 67° - 56° West 284.43 feet; thence continuing on said center line, South 82° - 39° West 128.71 feet, containing 5 Acres, more or less.

(Draw attention to public highway rights)

Donated, June 1982, by ALBERT W. SEABRIGHT, P.E., F COUNTY ENGINEER 1949 - 19

Hocking County Engineers Approved - Mathe





Letha Green Description From Elza Ringhizer Falls Twp., Pt. Lot 5, Sec. 8, Hocking County, Ohio

Being a part of Lot 5, Section 8, Falls Township, T14N, H17N, Hocking County and State of Ohio, and more particularly described as follows:

Beginning at an iron pin set on the East line of said Lot 5 and witnessed by a 12" Elm, bearing North 82 degrees -30 minutes West 19.9 feet, and a 10" White Oak bearing South 20 degrees - 15 minutes West 23.8 foet; said beginning pin bears North 5 degrees - 06 minutes East 1024.32 feet from the South East corner of said Lot 5; thence South 83 degrees -40 minutes West 202,98 feet to an iron pin a 12" leaning White Oak bears South 60 degrees - 00 minutes West 9.8 feet; thence South 64 degrees - 58 minutes West 926,95 feet to an iron pin; thence North 7 degrees - 58 minutes West 239.83 feet to an iron pin; thence North 45 degrees - 45 minutes East 797.98 feet to an iron pin, a 10" White Oak bears South 44 degrees - 00 minutes West 145.0 feet; thence South 18 degrees - 22 minutes East 227.92 feet to a stake; thence South 84 degrees - 13 minutes East 443.24 feet to an iron pin on said East line of Lot 5, a 14" Black Oak bears North 13 degrees Nest 8.8 feet and an 8" Black Oak bears North 88 degrees - 45 minutes East 3.5 feet; thence with the said East line of Lot 5, South 5 degrees - 06 minutes West 116.88 feet to the place of beginning, containing 7.6739 acres.

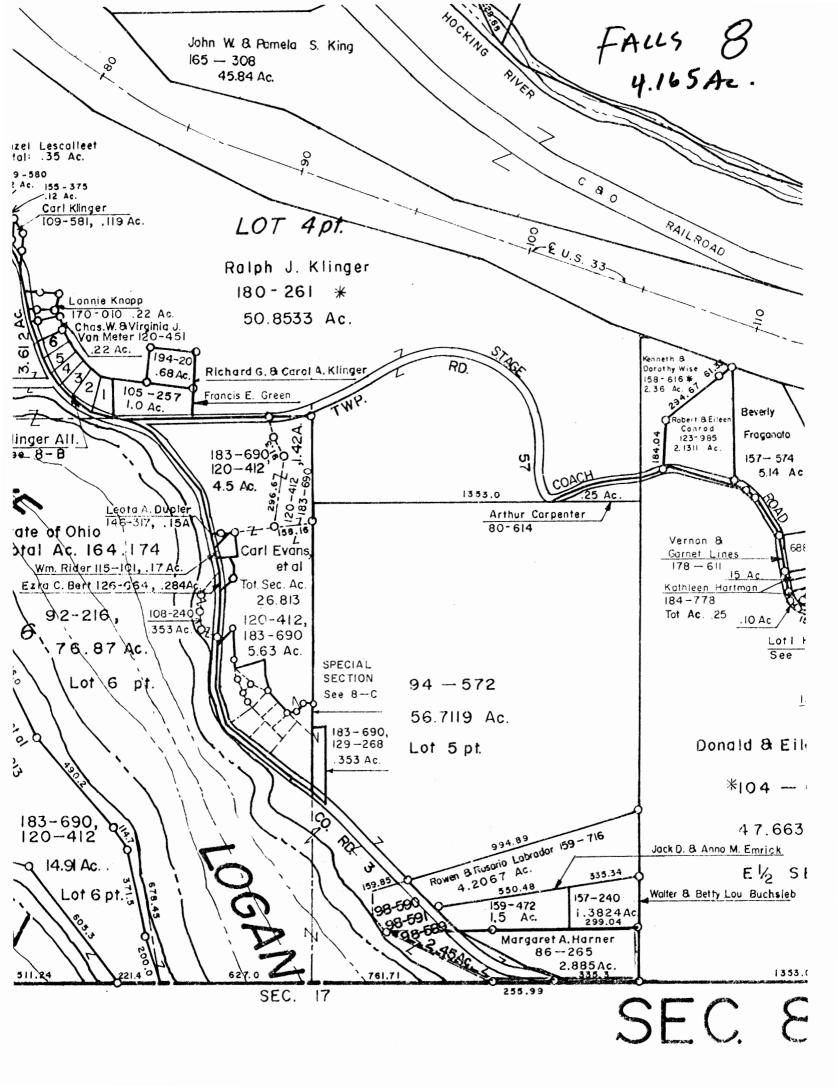
910 800 470 • 0000 • 0000 • 5655 • 4149 0• 4149 • 6437 • • • 0000. 1.0000 . • 0 00 . m \sim 0 0 0 3 0 0 4 ٠ • 9903 ŝ 000 80 • • • • • • • • • . Μ $\mathbf{t}_{\mathbf{r}}$ \sim • • • • ٠ m • m Ś . v 4 556.82 • \$ \mathcal{O} M 10 16.2 •
•
•
•
•
•
•
• • a n 0 . . • • 0.00 ω . ŝ -• • 3 . ٠ 5 m 4 Ŷ ~ • • . ٠ \mathbf{A} 9 9 9999 OOM $^{\circ}$ 0 0 . • 500 295301 105 ---4 8 • . 00 9 . • ∞ 9 9 M M 4 N 4 4 5 $^{\circ}$ 0 5 9 4 4 2 2 • ۲ 50 4 • 5 m . đ 1 3 3 . . m • .

Donated, June 1982, by ALBERT W. SEABRIGHT, P.E., P.S. CCUNTY ENGINEER 1949 - 1964

1

THIS PAGE LEFT BLANK INTENTIONALLY

THIS PAGE LEFT BLANK INTENTIONALLY

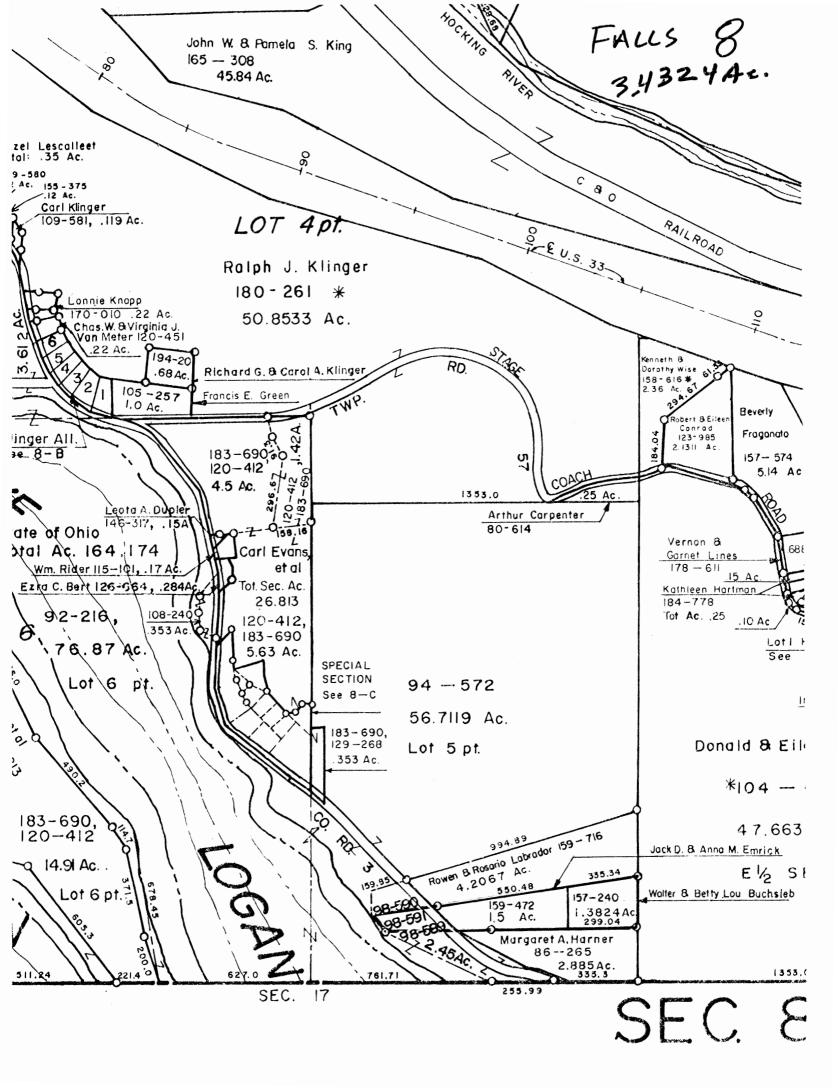


Falls 0

BRUCE HARNER TRACT From E. Ringhizer Falls Twp. Pt. SW2 SE2, Sec. 8, T.14, R.17

Being a part of Lot 5, Section 8, Falls Township, T14N, R17%, Hocking County, and State of Obio, and more particularly described as follows: Beginning at an iron pin set at the Southeast corner of said Lot 5 and on the South line of said Section 8; thence North 5 degrees - 06 minutes East, 220.91 feet to an iron pin on the East line of said Lot 5; thence North 85 degrees - 57 minutes West, 605.46 feet to an iron pin; thence continuing with said bearing, North 85 degrees - 57 minutes West 441.32 feet to an iron pin and the water line of the proposed Logan Lake, when said lake is made; thence with the meanders of said proposed Lake to the County Road, the straight line course of the meandering of the said Lake being South 57 dogrees - 54 minutes Rast 443.85 feet; thence with the said road South 85 degrees - 57 minutes East 50 feet to an iron pin buried one foot in the ground, an 8 inch Black Oak bears South 74 degrees - 30 minutes West 36.5 feet; thence continuing with said bearing South 85 degrees - 57 minutes East 255.99 feet to an iron pin buried in the said road, an 18 inch White Oak bears North 66 degrees East 32.5 feet; thence South 35 degrees - 38 minutes East 15.8 feet; thence leaving said road, South 85 degrees - 57 minutes Bast 335.30 feet, to the place of beginning, an 8 inch White Oak bears North 6 degrees - 45 minutes West 17.8 feet, containing 4.165 Acres.

Approved - Mathematically Hocking County Engineer's office By______Date_____ Donated, June 1982, by ALBERT W. SEABRIGHT, P.E., P.S. COUNTY ENGINEER 1949 - 1964

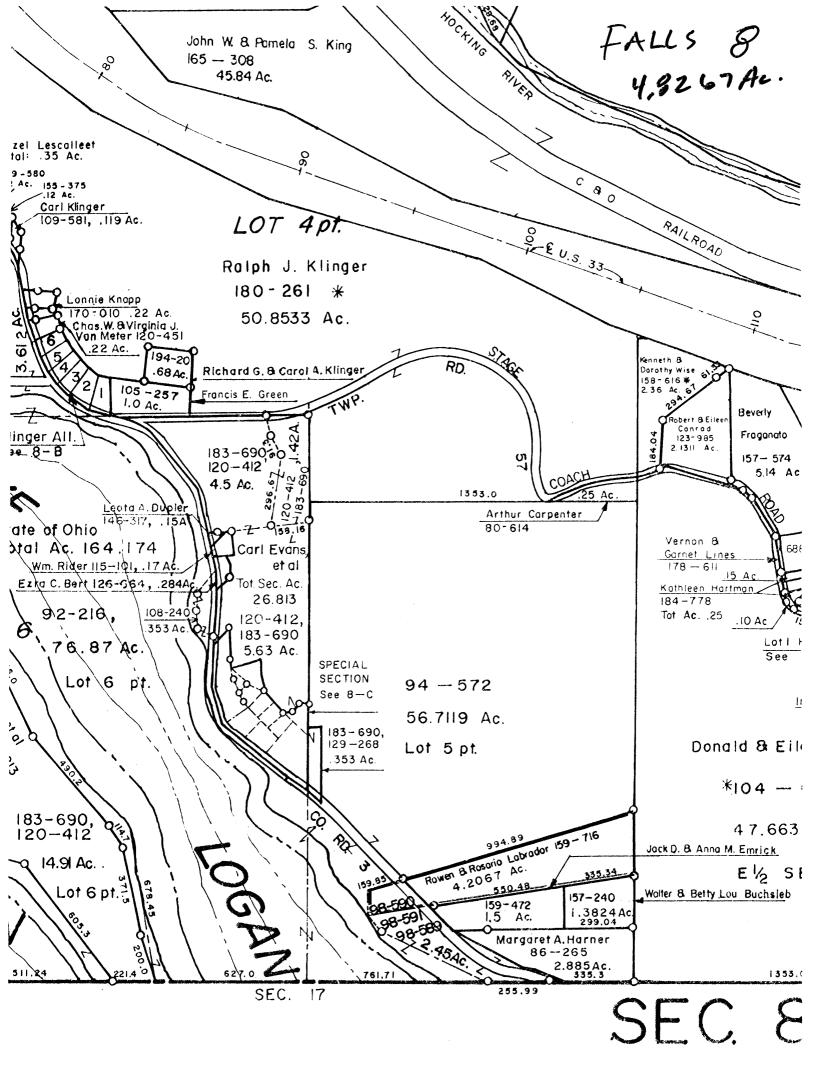


Courtwright Description From Elza Ringhizer Falls Twp., Part Lot 5, Sec. 8, T. 14, R. 17, Hooking County, Ohio

Being a part of Lot 5, Section 8, Falls Township, T14N, R17W, Hocking County and State of Ohio, and more particularly described as follows: Beginning at an iron pin set on the East line of said Lot 5, the Southeast corner of said Lot 5 bears South 5 degrees - 06 minutes West 220,91 feet; thence from the beginning pin, North 85 degrees -57 minutes West 605.46 feet to an iron pin; thence continuing with said bearing North 85 degrees - 57 minutes West 441.62 feet to an iron pin and the water line of the proposed Logan Lake when said lake is mide; thence with the meanders of said proposed lake to a drain or run and the Northwest corner of the tract herein conveyed, the straight line course of said meanders being North 36 degrees - 55 minutes West 84.25 feet, un iron pin bears South 36 degrees - 55 minutes East 7.35 feet from said Northwest corner; thence North 86 degrees # 28 minutes East 230,40 feet to an iron pin, a 10 inch Apple tree bears North 44 degrees - 00 minutes West 40.1 feet and an 8 inch Apple tree bears West 59 feet; thence North 86 degrees -30 minutes East 085,82 feet to an iron pin on said East line of Lot 5, a 14 inch Chestnut Oak bears North 8 degrees - 00 minutes West 12,9 fest and a 14 inch Fig Nut bears South 86 degrees - 30 minutes West 38.4 feet; thence with said East line of Lot 5, South 5 degrees - 06 minutes West 210,46 feet to the place of beginning, containing 3.4324 Acres.

Donated, June 1982, by ALBERT W. SEABRIGHT, P.E., P.S. COUNTY ENGINEER 1949 - 1964

Approved - Methemeticsity Hocking County Engineer's office By______Date_____



Falls O

James McFee Description From Elza Ringhiser Falls Twp., Part Lot 5, Section 8, Hooking County, Ohio

Being a part of Lot 5, Section 8, Falls Township, T14N, R17W, Hocking County and State of Ohio, and more particularly described as follows: Beginning at an iron pin set on said East line of Lot 5, the Southeast corner of said Lot 5 bears South 5 degrees - 06 minutes West 431.37 feet; thence from the beginning pin, South 86 degrees - 30 minutes West 885.82 feet to an iron pin, an 8 inch Apple tree bears West 59 feet, and a 10 inch Apple tree bears North 44 degrees - 00 minutes West 40.1 feet; thence South 86 degrees - 28 minutes West 230.4 feet to the Southwest corner of the tract herein conveyed, said Southwest corner being a point in a drain or run, and in line with the meanders of the proposed Logan Lake when caid lake is made, an iron pin bears South 36 degrees -55 minutes East 7.35 feet; thence from said Southwest corner and with the meanders of said proposed lake, to an iron pin, the straight line course of said meandering being North 3 degrees - 51 minutes East 107.57 feet; thence North 78 degrees - 23 minutes East 159,85 feet to an iron pin; thence continuing with said bearing North 78 degrees - 23 minutes Bast 994.39 feet to an iron pin set in the said Fast line of Lot 5, a 20 inch crooked Poplar tree bears North 24 degrees East 6.4 feet, a 24 inch Beach tree bears South 31 degrees - 45 minutes West 39,8 feet; and a 30 inch Red Oak tree bears South 10 degrees West 32.6 feet; thence South 5 degrees - 08 minutes West 272.88 feet to the place of beginning, containing 4.8267 Aores.

Donated, June 1982, by ALBERT W. SEABRIGHT, P.E., P.S COUNTY ENGINEER 1949 - 1964

FALLS 8 2.15Ac. 2.15Ac. Lot 6Pt. Lakeview LOTS

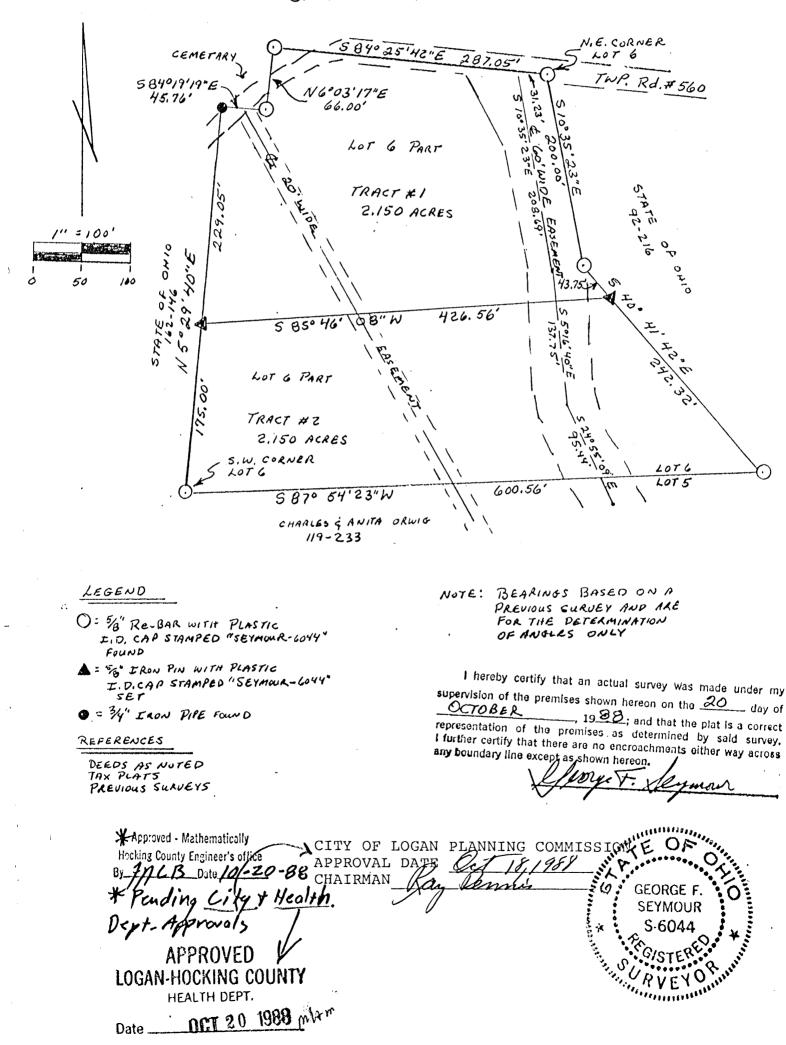
STATE OF WEST VIRGINIA

STATE OF OHIO COMMONWEALTH OF PENNSYLVANIA PLAT SHOWING DIVISION OF LOT 6 OF "LAKEVIEW LOTS" SITUATED IN FRACTIONAL LOT 6 IN THE SOUTHWEST QUARTER OF SECTION B, THY, RIT, FALLS TOWNSHIP, HOCKING COUNTY STATE OF OHIO

SEYMOUR and ASSOCIATES

PROFESSIONAL LAND SURVEYORS

P.O. Box 624 Logan, Ohio 43138 614-385-5954



SEYMOUR and ASSOCIATES PROFESSIONAL LAND SURVEYORS P.O. Box 624 Logan, Ohio 43138 614-385-5954

STATE OF OHIO COMMONWEALTH OF PENNSYLVANIA STATE OF WEST VIRGINIA

Description of Survey for Charles Orwig

Tract l

Being a part of the tract of land in the name of Charles and Anita Orwig as recorded in Deed Book 119 at page 233, Hocking County Recorder's Office, said tract being a part of Lot 6 of the "LAKEVIEW LOTS" situated in Fractional Lot 6 in the southwest quarter of Section 8, T14N, R17W, Falls Township, Hocking County, State of Ohio, and more particularly described as follows:

Beginning at a 5/8" re-bar with a plastic identification cap found on the northeast corner of Lot 6 in "LAKEVIEW LOTS" situated in Fractional Lot 6 in the southwest quarter of Section 8, TI4N, RI7W;

Thence with the east line of Lot 6, South 10° 35' 23" East a distance of 200.00 feet to a 5/8" re-bar with a plastic identification cap found;

Thence South 40° 41'' 42'' East a distance of 43.75 feet to a 5/8'' iron pin with a plastic identification cap set;

Thence leaving said east line, South 85° 46' 08'' West a distance of 426.56 feet to a 5/8'' iron pin with a plastic identification cap set on the west line of Lot 6;

Thence with said west line, North 5° 29' 40" East a distance of 229.05 feet to a 3/4" iron pipe found;

Thence South 84° 19' 19" East a distance of 45.76 feet to a 5/8" re-bar with a plastic identification cap found;

Thence North 6° 03' 17" East a distance of 66.00 feet to a 5/8" re-bar with a plastic identification cap found;

Thence with the north line of Lot 6, South 84° 25' 42" East a distance of 287.05 feet to the place of beginning, containing 2.15 acres, more or less, subject to the right of way of Township Road 1 No. 560 and all easements of record.

The bearings used in the above described tract were derived from a previous survey and are for the determination of angles only.

The above described tract was surveyed by George F. Seymour, Ohio Registered Surveyor No. 6044, October 20, 1988.

*Approved - Mathematically Hocking County Engineer's office By 7 16 B Date 10-20-88 * Pending City + Health Dept Approvals

APPROVED LOGAN-HOCKING COUNTY HEALTH DEPT. Date OCT 20 1988 m & M

> 1/8/1985 CITY OF LOGAN PLANNING COMMISSION APPROVAL DATE CHAIRMAN Ay 1

SEYMOUR and ASSOCIATES PROFESSIONAL LAND SURVEYORS P.O. Box 624 Logan, Ohio 43138 614-385-5954

STATE OF OHIO COMMONWEALTH OF PENNSYLVANIA STATE OF WEST VIRGINIA

Description of Survey for Charles Orwig

Tract 2

Being a part of the tract of land in the name of Charles and Anita Orwig as recorded in Deed Book 119 at page 233, Hocking County Recorder's Office, said tract being a part of Lot 6 of the "LAKEVIEW LOTS" situated in Fractional Lot 6 in the southwest quarter of Section 8, Tl4n, R17W, Falls Township, Hocking County, State of Ohio, and more particularly described as follows:

Beginning at a 5/8" re-bar with a plastic identification cap found on the southwest corner of Lot 6 in "LAKEVIEW LOTS" situated in Fractional Lot 6 in the southwest quarter of Section 8, TI4N, RI7W;

Thence with the west line of Lot 6, North 5° 29' 40" East a distance of 175.00 feet to a 5/8" iron pin with a plastic identification cap set;

Thence leaving said west line, North 85° 46' 08" East a distance of 426.56 feet to a 5/8" iron pin with a plastic identification cap set on the east line of Lot 6;

Thence with said east line, South 40° 41' 42" East a distance of 242.32 feet to a 5/8" re-bar found on the southeast corner of Lot 6;

Thence with the south line of Lot 6, South 87° 54' 23" West a distance of 600.56 feet to the place of beginning, containing 2.15 acres, more or less, subject to all easements of record.

The bearings used in the above described tract were derived from a previous survey and are for the determination of angles only.

The above described tract was surveyed by George F. Seymour, Ohio Registered Surveyor No. 6044, October 20, 1988.

Deory 8. Symon

#Approved - Mathematically Hocking County Engineer's office By #1 6B Date 10-20-BB * Pending City + Health Dept.

Approvals

APPROVED LOGAN-HOCKING COUNTY HEALTH DEPT. Date ____OCT. 2.0 1988 m WM

CITY OF LOGAN PLANNING COMMISSION
APPROVAL DATE Ost. 18, 1988
CHAIRMAN Ray Dennis
- May cannu

в FALLS -7931Ac. **GEORGE F. SEYMOUR & ASSOCIATES** Phone: 614/385-4349 Engineering, Surveying & Mapping Service P. O. Box 26 Logan, Ohio 43138 Folder 07 5 86° 19'24'E EAST - WEST HALF SECTION LINE Ŋ 346.87 CORNER POST FOUND TO BE SET ON THE NORTHWEST CORNER OF THE SOUTHWEST QUARTER OF SECTION 8, TIYN, RITW RON PIPE FOUND 1"=50' T.D. T.T. CHARLES ORWIS VOL, 119 Pg. 233 SRON PIPE FOUND CORNER FO EVANS, ORWIG, SF STATE OF CHIO IRON PIN in the are of the or o 5. A SET T-0 9 D Z IRON PIPE FOUND CORNER TO EVANS + OKWIG 1.1.1 PART OF FRACTIONAL LOTG SITUATE IN SECTION 8, TIAN, RITH, FALLS TOWN SHIP, HOCKING COUNTY, STATE OF CHIO 204. ,7931 ACRE CARL 120 Pg. CONCRETS MONUMENT FOUND ba. Altr 5 "IRON PIN B SET APPROVED FOR TRANSFER 532 45'20"2 BY HOCKING TRANSFER ENGINEER'S OFFICE 10.00 DATE (2-19-)) BY S TRON SET I HERE BY CERTURY THAT AN ACTUAL SURVEY WAS MADE UNDER MY SWIENVESION OF THE PREMISES SHOWN HEREON ON THE GTH DAY OF DECEMBER 1977, THE PLAT IS A CORRECT REPRESENTATION OF THE PREMISES AS DETERMINED BY SAID SURVEY. EVANSAI 22.00 120 mou la V-5" IRON PIN SET REGISTERED SURVEYOR NO. 6044

P. O. Box 26

THE REAL STREET

GEORGE F. SEYMOUR & ASSOCIATES Engineering, Surveying & Mapping Service Logan, Ohio 43138

Phone: 614/385-4349

Description of Survey for Carl Evans

Being a part of Fractional Lot 6, situate in Section 8, Tl4N, Rl7W, Falls Township, Hocking County, State of Ohio, and more particularly described as follows:

Beginning, for reference, at a corner post found to be on the northwest corner of the Southwest Quarter of Section 8, T14N, R17W;

Thene with the northlline of said Southwest Quarter, South 86° 19' 24" East a distance of 346.87 feet to a point, said point being the corner to Charles Orwig property and the State of Ohio property;

Thence property line between Charles Orwig and the State of Ohio, South 14° 31' 26" East a distance of 200.86 feet to an iron pipe;

Thence continuing with said line, South 42° 45' 26" East a distance of 483.07 feet to an iron pipe, said pipe being the corner to Charles Orwig property, State of Ohio property, and Carl Evans property, also said iron pipe being the principal place of beginning of the tract herein described;

Thence with the north line of the Evans property, South 45° 14' 10" East a distance of 310.27 feet to a concrete monument;

Thence continuing with thenorth line, South 32° 45' 20" East a distance of 10.00 feet to a 5/8" iron pin;

Thence leaving said north property line, South 51° 26' 05" West a distance of 125.85 feet to a 5/8" iron pin;

Thence North 42° 48' 48" West a distance of 122.00 feet to a 5/8" iron pin;

Thence North 30° 22' 37" West a distance of 204.16 feet to a 5/8" iron pin set on the property line between Charles Orwig and Carl Evans, from which an iron pipe corner to Charles Orwig and Carl Evans bears South 55° 58' 02" West a distance of 101.50 feet;

Thence with the property line between Charles Orwig and Carl Evans, North 55° 58' 02" East a distance of 71.00 feet to the principal place of beginning, containing .7931 acre, more or less.

The above described tract was surveyed by George F. Seymour, Ohio Registered Surveyor No. 6044, December 6, 1977.

APPROVED FOR TRANSFER

BY HOCKING TRANSFER

MM

FALLS . 07 Ac.

Seymour-Shaw & Associates, Inc.

Consulting Engineers & Surveyors

615 WALHONDING AVE. PHONE WILLIAM R. SHAW, P.E. LOGAN, OHIO 43138 GEORGE F. SEYMOUR, P.S. 614 - 385-4349 BEING A PART OF FRACTIONAL LOT 6 SECTION 8, T-14-N, R-17-W, FALLS TOWNSHIP, HOCKING COUNTY, OHIO. 80. *6*6 SCALE 1'= 20' . - IRON PIN (F) NE COR FRAC. ()-\$6" IRON PIN(S) LOT 6, SEC 8 <u>[1]</u> 54.00" T. 14, R-17 FALLS TWP. °0 DAKEN Eggleston 0.07 ACRES 72-650 WEST 180.0 Approved - Mathematically Hocking County Engineer's Office 5x DW 77 Date 11-30-79 SUBDIVISION REGULATIONS WAIVED I hereby certify that an actual survey was made under my supervision of the premises shown hereon on the 29 day of BY DW 777 NOVEMBER, 19.79; and that the plat is a correct BY DW FT DATE 11-30-74 * Not To Be Used As A seperate representation of the premises as determined by said survey. I further certify that there are no encroachments either way across Building Site or Transferred As An Independent Porcel In The Future Unless Approved By Planning Comm.

any boundary line except as shown hereon. XLOY, F.

Seymour-Shaw & Associates, Inc.

Consulting Engineers & Surveyors

WILLIAM R. SHAW, P.E. GEORGE F. SEYMOUR, P.S. PHONE 614 - 385-4349 615 WALHONDING AVE. LOGAN, OHIO 43138

Description of Survey for Joseph Tankovich

Being a part of Fractional Lot 6 situate in Section 8, T14N, P17W, Falls Township, Hocking County, State of Ohio, and more particularly described as follows:

Beginning, for reference, at the northeast corner of Fractional Lot 6 situate in Section 8, T14N, E17W;

Thence South 5° 18' West a distance of 685.00 feet to a point;

Thence West a distance of 180.00 feet to a point;

Thence North 59° 58' 39" West a distance of 82.34 feet to a 5/8" iron pin set on the south line of a .20 acre tract in the center of a 14 foot roadway easement as recorded in Deed Book 149 at page 657, Hocking County Recorder's Office, said iron pin being the principal place of beginning of the tract herein described;

Thence leaving the center of said roadway easement and with the west line of a .11 acre tract as recorded in Deed Book 125 at page 738, South 35° 21' 20" West a distance of 54.20 feet to an iron pin found on the southwest corner of said .11 acre tract in the center of another 14 foot wide roadway easement;

Thence with the center of said roadway easement and the easterly line of a 1.02 acre tract as recorded in Deed Book 172 at page 650, North 28° 27' 53" West a distance of 54.86 feet to an iron pin found;

Thence continuing with the center of said roadway easement, North 0° 54' 06" East a distance of 80.66 feet to an iron pin found on-the northwest corner of the previously mentioned .20 acre tract;

Thence with the west line of said .20 acre tract and the center of thefirst mentioned 14 foot wide roadway easement, South 25° 12' 41" East a distance of 79.22 feet to a 5/8" iron pin;

Thence with the south line of said .20 acre tract, South 59° 58' 39" East a distance of 25.98 feet to the principal place of beginning, containing .07 acre, more or less, subject to all easements of record.

The above described tract was surveyed by George F. Seymour, Ohio Redistered Surveyor No. 6044, November 29, 1979.

Sery. T. Seymour

Approved - Mathematically Hocking County Engineer's Office by FMDW Date 11-30-79

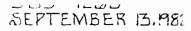
SUBDIVISION REGULATIONS WAIVED

- DATE 11-30-74 * Not To Be Used As A Seperat Building Site Or Independent Parcel In Future Unless Approved By Planning Comm.

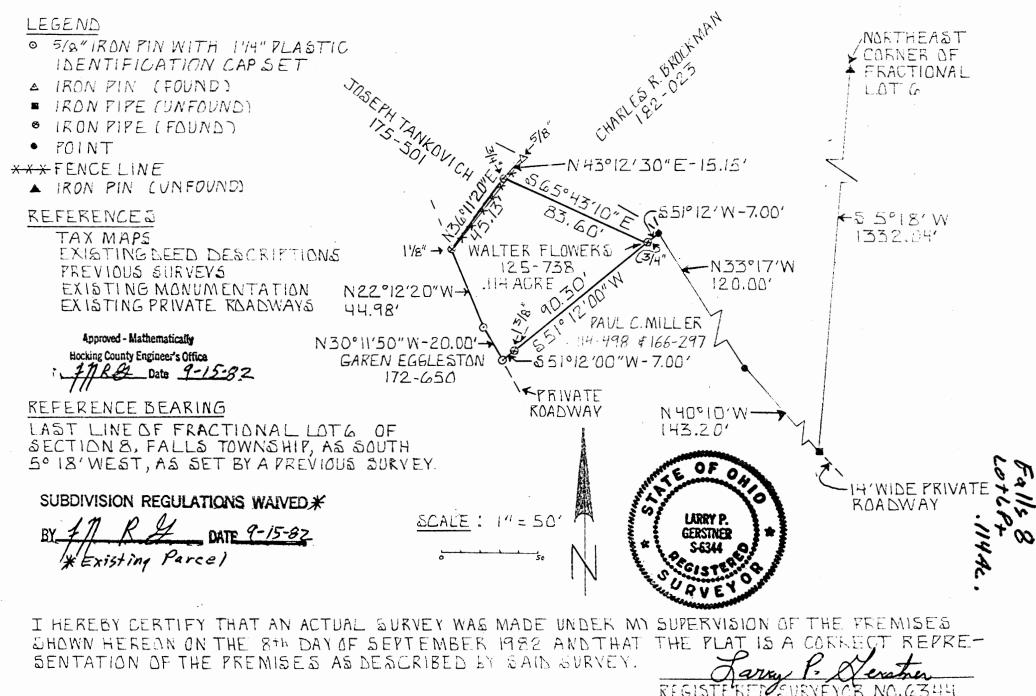


LINIII VILINIXU

BURVEY FOR WALTER FLOWERS



BEING A PART OF FRACTIONAL LOT & OF SECTION 8, TOWNSHIP 14, RANGE 17, TOWNSHIP OF FALLS, COUNTY OF HOCKING, STATE OF 0410.



EARTH WORKS

119 W. Main St. Legan, Ohie 385-4260 September 8, 1982

SURVEY DISCRIPTION OF .114 ACRE TRACT FOR WALTER FLOWERS

Situated in the Township of Falls, County of Hocking, and State of Ohio; being a part of Fractional Lot 6 of Section 8, Township 14, Range 17; and being more particularly described as follows:

Commencing for reference at an iron pin (unfound) at the Northeast Corner of said Fractional Lot 6; thence by a previous survey South 5°18' West 1332.04 feet to an iron pipe (unfound): thence along the center of a 14 foot wide private roadway the following two bearings and distances. North 40°10' West 143.20 feet to a point; thence North 33°17' West 120.00 feet to a point; thence leaving said private readway center South 51°12' West 7.00 feet to a 3/4" iron pipe found and the point of Beginning for this survey; thence continuing South 51°12'00" West 97.30 feet to a 5/8" iron pin set in the center of a second private roadway and passing a 1 3/8" iron pipe found at 90.30 feet; thence continuing along said second private readway center the following two bearings and distances, North 30°11'50" West 20.00 feet to a 5/8" iron pin set to replace a 3/8" iron bolt found damaged; thence North 22°12'20" West 44.98 feet to a 1 1/8" iron pipe found; thence leaving said second private readway center North 36°11'20" East 45.13 feet to a 3/4" iron pipe found from which a 5/8" iron pin found bears North 43°12'30" East at 15.15 feet; thence South 65°43'10" East 83.60 feet to the point of beginning containing .114 acres more or less subject to private easements of record.

-- Page 2, survey for Walter Flowers --

The above described .114 acre survey description is intended to be all of a .11 acre tract of land belonging to Walter R. Flowers, deed reference Volume 125, Page 738, Hooking County Recorder's Office. This survey was based upon information obtained from tax maps, existing deed descriptions, previous surveys, existing monumentation, and existing private readways. The reference bearing for this survey is one set by a previous survey making the East line of Fractional Let 6 of Section 8, Falls Township, as South 5°18' West. All iron pins set by this survey are capped by a 1 1/4" plastic identification cap. The above described property was surveyed by Larry P. Gerstner, Ohic Registered Surveyor No. 6344, on September 8, 1982.

Approved - Mathematically ocking County Engineer's Office Date 1-15-82

Larry P. Verstrer

Registered Surveyor No. 634



SUBDIVISION REGULATIONS WAIVED * BY 17 R DATE 9-15-82 * EXISTING PARCEL

FALLS # 8 Burvey ASSOCIATES .1322AL Folder **GEORGE F. SEYMOUR & ASSOCIATES** Phone: 614/385-6150 P.O. Box 26 Engineering, Surveying & Mapping Service RIR SPIKE **1013 West Hunter Street** Logan, Ohio 43138 PART of the WEST 2 of the NORTHWEST 14 R/R SFIRE of SECTION No. 8, T14N, R17W, SECTION LINE FAILS TOWNSHIP, X HOCKING COUNTY, OHIO County. STATE of OHIO PERTY MONUMENT-R/R SPIKE KING THE S.V. CORNER OF AN 7322 ACRE 34.13 ACRE TRACT PND THE WEST LINE of SECTION B, THAN, RITHS SURJEY MADE FOR MR. KING REGISTERED SURCEYON NO. 6044 120PERTY APPROVED HOCKING COUNTY ENGINEER'S OFFICE DATE_____ BY. R/R SFIXE I. P.(5) . STATE OF OHIO

National Graphics Corp., Cols., O. 4627 allMenbythe BEATRICE N. BRAUN, unmarried, of 2334 North Fourth Street, of the City of **Oliciti** Columbus, County of Franklin and State of Ohio, and ROGER N. KING and NOVA A. KING, husband and wife, said KINGS being vendees under that certain recorded Land Contract dated March 4, 1959 between said BEATRICE N. BRAUN, vendor, and ROGER N. KING and NOVA A. KING as vendees, of Route 2, N. KII of of the City and State of County of Logan Hocking < Qhio, Grantors , in consideration of the sum of One dollar and other good and valuable considerations them puid by to JOHN W. KING and PAMELA SUE KING, Route 2. of the City County of Logan and State of Ohto Grantees the receipt whereof is hereby ucknowledged, do hereby grant, bargain, sell and convey to the said Grantees JOHN W. KING and PAMELA SUE KING, their heirs and assigns forever, the following Real Estate situated in the County of Hocking in the State of and in the Township of Ohio and bounded and described as follows: Falls

Being a part of an 84.73 acre tract in the West half of the Northwest Quarter of Section 8, T14N, R17W, Falls Township, Hocking County, Ohio, and more particularl described as follows:

Beginning at a State of Ohio concrete property monument on the west line of Section 8, T14N, R17W, at the southwest corner of aforementioned 84.73 acre tract situated in said section; thence along the west line of said Section 8 North 5° 05' 32" East 105.56 feet to a railroad spike in the center of County Road No. 3; thence leaving said section line and along the center of said county road the following three courses: South 41° 06' 36.5" East 87.16 feet to a railroad spike, South 31° 52' 36.5" East 161.49 feet to a railroad spike, and South 31° 18' 16.5" East 203.44 feet to a railroad spike; thence leaving said county road South 55° 36' 37" West 77.24 feet to an iron pin on the north line of the State of Ohio property; thence along said north line North 31° 36' 34" West 370.00 feet to the place of beginning, containing .7322 acre, more or less.

Subject to all valid easements, rights of way and leases of record, if any, and legal highways.

The above described tract was surveyed by George F: Seymour, Registered Surveyor No. 6044, May 17, 1975. TRANSFERRED

Grantos bas compiled with some on the pile of the Revised Code. County Audites IEES_______EXEMPT_____

Last Transfer: Deed Record Volume 103, Page 122.

LEONARD A. MYERS HOCKING COUNTY AUDITOR

and their

heirs

JUL 1 4 1975

196

OUNAVE AND TO HOLD said premises with all the privileges and appurtenances thereward belonging, to the said Grantee s.

JOHN W. KING and PAMELA SUE KING,

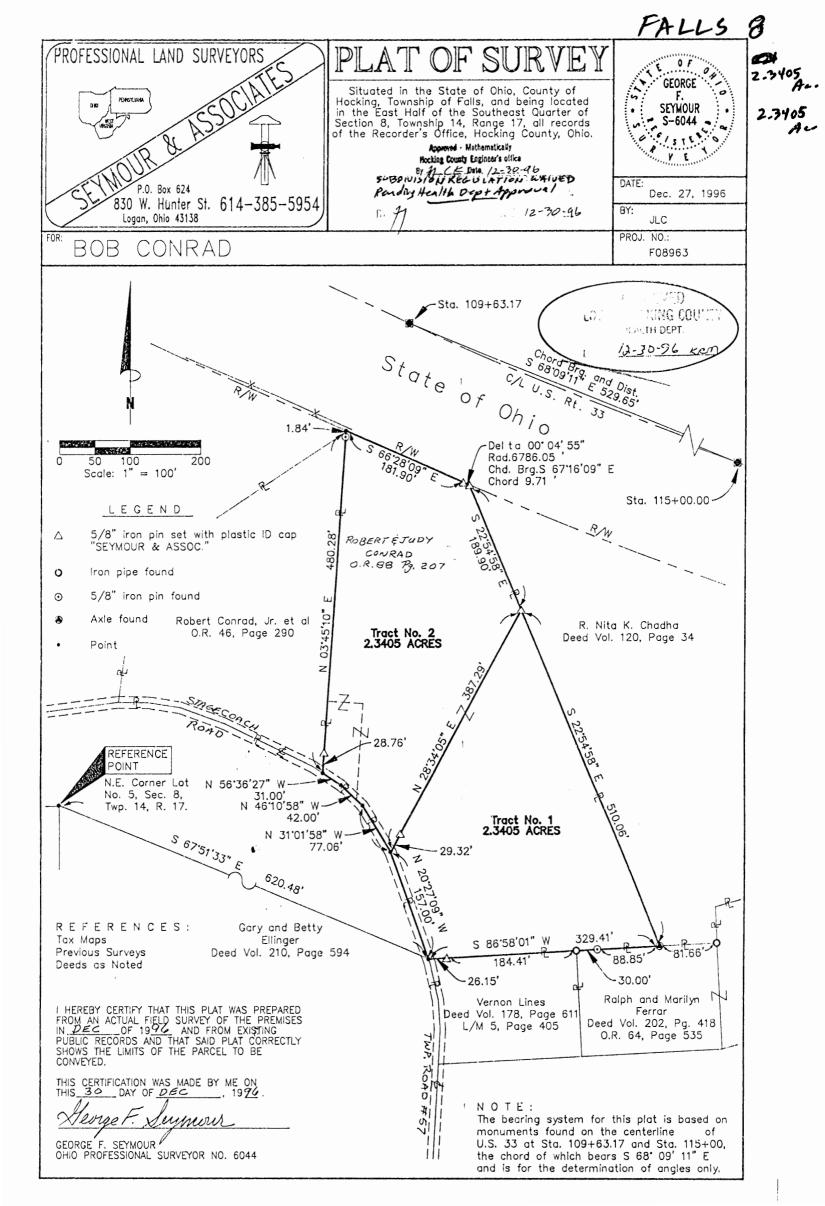
And the said Grantors, And the said Grantors, PRATRICELN BRAIN ROCKE N. KING and NOVA A. KING

BEATRICE/N. BRAUN, ROGER N. KING and NOVA A. KING,

do hereby covenant with the said Grantee's,

JOHN W. KING and PAMELA SUE KING,

their *heirs and assigns, that* they are *lawfully seized of the premises afores and, that the suid premises are* **Free and Clear from all Innumbrances whatsoeher** except all valid easements, rights of way and leases of record, if any, and legal highways, and further excepting accrued undetermined real estate taxes for the year 1975, which grantees, JOHN W. KING and PAMELA SUE KING, assume and agree to pay,



Being a part of the tract of land that is now or formerly in the name of Robert and Judy Conrad, as recorded in Official Record 88 at page 207, Hocking County Recorder's Office, said tract being part of the east half of the southeast quarter of Section 8, T14N, R17W, Falls Township, Hocking County, State of Ohio, and being more particularly described as follows:

Beginning, for reference, at the northeast corner of Lot 5 in Section 8;

Thence South 67 degrees 51 minutes 33 seconds East a distance of 620.48 feet to a point in the center of Township Road 57 and a corner to the grantor;

Thence along a line to the grantor and the center of said road, North 20 degrees 27 minutes 09 seconds West a distance of 157.00 feet to a point being the principal place of beginning for the tract herein described;

Thence continuing along the center of said road and a line to the grantor the following three courses:

- North 31 degrees 01 minute 58 seconds West a distance of 77.06 feet to a point;
- 2. North 46 degrees 10 minutes 58 seconds West a distance of 42.00 feet to a point, and;
- 3. North 56 degrees 36 minutes 27 seconds West a distance of 31.00 feet to a point being a corner to the grantor;

Thence leaving the center of said road and along the grantor's westerly line, North 03 degrees 45 minutes 10 seconds East, passing through a 5/8" X 30" iron pin with a plastic identification cap set at 28.76 feet and passing through a 5/8" iron pin found at 478.44 feet, going a total distance of 480.28 feet to a point on the south right of way line of U.S. Route 33 and a corner to the grantor;

Thence along the grantor's north line and the south right of way of U.S. Route 33 the following two courses:

- South 66 degrees 28 minutes 09 seconds East a distance of 181.90 feet to a 5/8" X 30" iron pin with a plastic identification cap set, and;
- 2. With a curve to the left having a radius of 6786.05 feet and a delta of 00 degrees 04 minutes 55 seconds, the chord bearing South 67 degrees 16 minutes 09 seconds East a distance of 9.71 feet to a 5/8" X 30" iron pin with a plastic identification cap set on a corner to the grantor;

Thence leaving said right of way line and along the grantor's easterly line, South 22 degrees 54 minutes 58 seconds East a distance of 189.90 feet to a 5/8" X 30" iron pin with a plastic identification cap set;

劓

[continued on page 2]

Page 1 of 2

Thence leaving the grantor's easterly line and with a new line through the grantor's land, South 28 degrees 34 minutes 05 seconds West, passing through a 5/8" X 30" iron pin with a plastic identification cap set at 357.97 feet, going a total distance of 387.29 feet to the principal place of beginning, containing 2.3405 acres, more or less, and subject to the right of way of Township Road 57 and all easements of record.

All 5/8" X 30" iron pins with plastic identification caps set are stamped "Seymour & Associates".

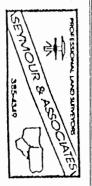
The bearings used in the above described tract were based on the centerline of U.S. 33 at Station 109+63.17 and Station 115+00 as the chord bearing South 68 degrees 09 minutes 11 seconds East and are for the determination of angles only.

The above described tract was surveyed by George F. Seymour, Ohio Professional Surveyor No. 6044, in December of 1996.

Approved - Mathematically Hocking County Engineer's office E) JA- 6. K. Date 12-30-96

SUBDIVISION REGULATIONS WAIVED

DATE /2-30-96 Gee Plat



Page 2 of 2

Being a part of the tract of land that is now or formerly in the name of Robert and Judy Conrad, as recorded in Official Record 88 at page 207, Hocking County Recorder's Office, said tract being part of the east half of the southeast quarter of Section 8, T14N, R17W, Falls Township, Hocking County, State of Ohio, and being more particularly described as follows:

Beginning, for reference, at the northeast corner of Lot 5 in Section 8;

Thence South 67 degrees 51 minutes 33 seconds East a distance of 620.48 feet to a point in the center of Township Road 57, a corner to the grantor and the principal place of beginning for the tract herein described;

Thence along a line to the grantor and the center of said road, North 20 degrees 27 minutes 09 seconds West a distance of 157.00 feet to a point;

Thence leaving the center of said road and with a new line through the grantor's land, North 28 degrees 34 minutes 05 seconds East, passing through a 5/8" X 30" iron pin with a plastic identification cap set at 29.32 feet, going a total distance of 387.29 feet to a 5/8" X 30" iron pin with a plastic identification cap set on the grantor's easterly line;

Thence along a line to the grantor, South 22 degrees 54 minutes 58 seconds East a distance of 510.06 feet to an axle found on the grantor's southeast corner;

Thence along the grantor's south line, South 86 degrees 58 minutes 01 seconds West, passing through a 5/8" iron pin found at 88.85 feet, passing through an iron pipe found at 118.85 feet and passing through a 5/8" X 30" iron pin with a plastic identification cap set at 303.26 feet, going a total distance of 329.41 feet to the principal place of beginning, containing 2.3405 acres, more or less, and subject to the right of way of Township Road 57 and all easements of record.

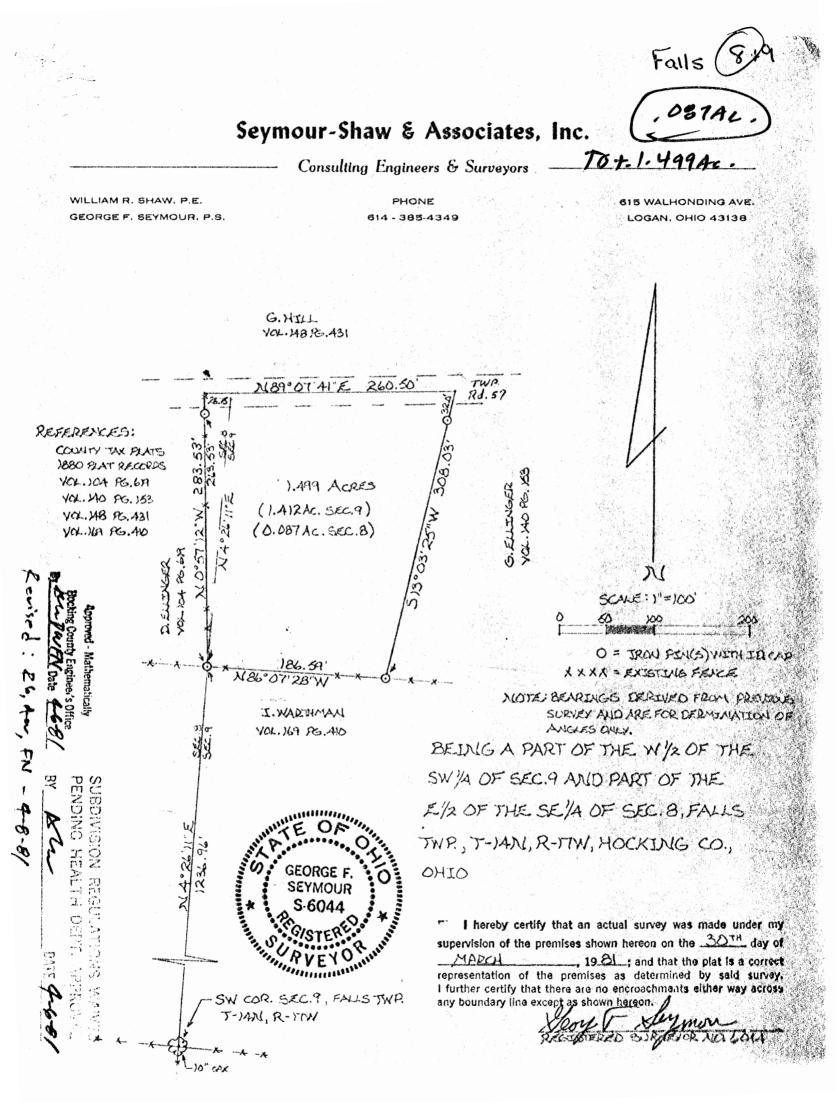
All 5/8" X 30" iron pins with plastic identification caps set are stamped "Seymour & Associates".

The bearings used in the above described tract were based on the centerline of U.S. 33 at Station 109+63.17 and Station 115+00 as the chord bearing South 68 degrees 09 minutes 11 seconds East and are for the determination of angles only.

The above described tract was surveyed by George F. Seymour, Ohio Professional Surveyor No. 6044, in December of 1996.

Hocking County Engineer's office By 71 CK Date 12-30-96 1013 M 1) 1 NEGUL SULL <u>___</u> DAN GO 12-30-16 Sec Plat

Approved - Mathematically



Seymour-Shaw & Associates, Inc.

Consulting Engineers & Surveyors

WILLIAM R. SHAW, P.E., P.S. GEORGE F. SEYMOUR, P.S.

PHONE 614 - 385-4349 615 WALHONDING AVE. LOGAN, OHIO 43138

Description of Survey for Donald Ellinger

Being a part of an 84.5 acre tract transferred to Donald Ellinger as recorded in Deed Book 104 at page 619, Hocking County Recorder's Office, said tract being situate in the southwest guarter of Section 9, and the southeast guarter of Section 8, T14N, R17W, Falls Township, Hocking County, State of Ohio, and more particularly described as follows:

Beginning at a 5/8" iron pin with a 2" aluminum identification cap set on the west line of Section 9, T14N, R17W, from which a 10 inch oak tree found on the southwest corner of said section bears South 4° 26' 11" West a distance of 1236.96 feet;

Thence leaving the west line of Section 9, North 0° 57' 12" West, passing through a 5/8" iron pin with a 2" aluminum identification cap set at 263.53 feet, going a total distance of 283.53 feet to a point in the center of Township Road 57;

Thence with the center of said road, North 89° Q7' 41° East; crossing the east line of Section 8 at 26.75 feet, going a total distance of 260.50 feet to a point;

Thence leaving the center of said road, South 13° 03' 25" West, passing through a 5/8" iron pin with a 2" aluminum identification cap set at 32.00 feet, going a total distance of 308.03 feet to a 5/8" iron pin with a 2" aluminum identification cap set on the north line of a 2.20 acre tract as recorded in Deed Book 169 at page 410;

Thence with the north line of said 2.20 acre tract, North 86° 07' 28" West a distance of 186.59 feet to the place of beginning, containing 0.087 acre in Section 8 and 1.442 acres in Section 9 making a total of 1.499 acres, more or less, subject to the right of way of Township Road 57,

The bearings used in the above described tract were derived from a previous survey and are for the determination of angles only.

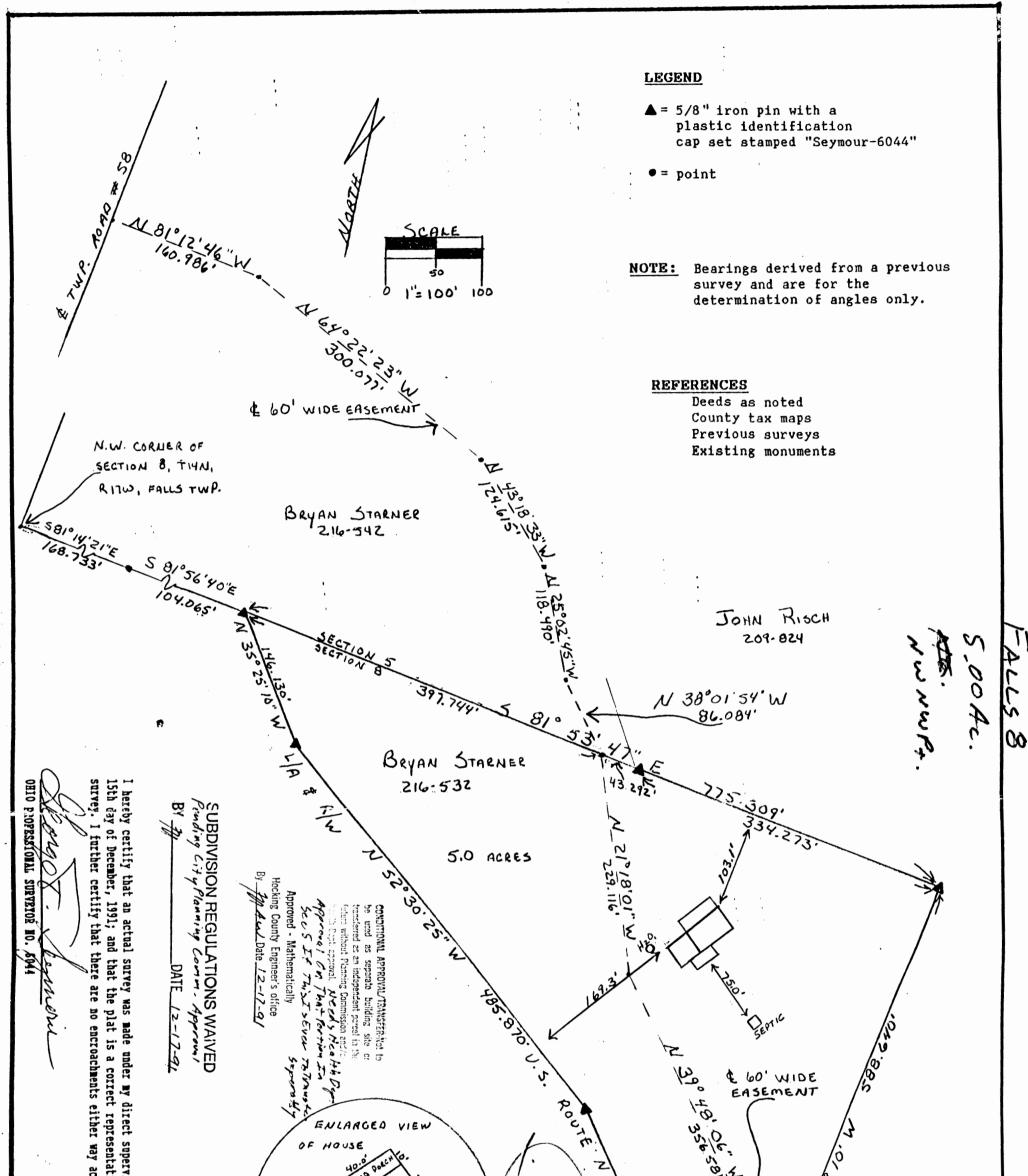
The above described tract was surveyed by George F. Seymour, Ohio Registered Surveyor No. 6044, March 30, 1981.

2002201

Approved - Mathematically Hocking County Engineer's Office By <u>Exercut</u> Date <u>F-6-81</u> F-Evisel: 4-8-81 Aw, R6, FN

and the second second

SUBDIVISION REGULATIONS WARACO PENDING HEALTH DEPT. AFPROPRIE BY Ken DATE 4-6-8/



•

up and the premises shown hereon.	ARTHOUGH BEYAN STARNER 216-532 2000 # 33
BEING A PART OF THE NORTHWEST QUARTER OF SECTION 8, T14N, R17W, FALLS TOWNSHIP, HOCKING COUNTY,	seymour & assoc., consultants [614]-385-4349
STATE OF OHIO	.69 s. market st. logan, ohio 43138

۰.

Being a part of the tract of land that is now or formerly in the name of Bryan Starner as recorded in Deed Book 216 at page 532, Hocking County Recorder's Office, said tract being situated in Section 8, T14N, R17W, Falls Township, Hocking County, State of Ohio and more particularly described as follows:

Beginning, for reference, at the northwest corner of Section 8;

Thence along the north line of Section 8 the following two courses:

- South 81 degrees 14 minutes 21 seconds East a distance of 168.733 feet to a point; and,
- [2] South 81 degrees 56 minutes 40 seconds East a distance of 104.065 feet to a 5/8" iron pin with a plastic identification cap set for the principal place of beginning of the tract herein described;

Thence continuing along said north line, South 81 degrees 53 minutes 47 seconds East, passing through a 5/8" iron pin with a plastic identification cap set at 441.036 feet, going a total distance of 775.309 feet to a 5/8" iron pin with a plastic identification cap set;

Thence leaving said north line, South 8 degrees 10 minutes West a distance of 588.640 feet to a 5/8" iron pin with a plastic identification cap set on the northerly L/A-R/W line of U.S. Route 33;

Thence along said L/A-R/W line the following three courses:

- [1] North 37 degrees 38 minutes 34 seconds West a distance of 350.0 feet to a 5/8" iron pin with a plastic identification cap set;
- [2] North 52 degrees 30 minutes 25 seconds West a distance of 485.870 feet to a 5/8" iron pin with a plastic identification cap set; and,
- [3] North 35 degrees 25 minutes 10 seconds West a distance of 146.130 feet to the principal place of beginning, containing 5.0 acres, more or less, and subject to all easements of record and also subject to a 60.0 foot wide easement the centerline of which begins on the east line of the 5.0 acre tract from which the most southerly corner of said tract bears, South 8 degrees 10 minutes West a distance of 150.0 feet;

Thence North 39 degrees 48 minutes 06 seconds West a distance of 356.581 feet to a point;

Thence North 21 degrees 18 minutes 01 second West a distance of 229.116 feet to a point on the north line of the 5.0 acre tract.

The bearings used in the above described tract were derived from a previous survey and are for the determination of angles only.

The above described tract was surveyed by George F. Seymour, Ohio Professional Surveyor No. 6044, December 15th, 1991. SUBDIVISION REGULATIONS WAIVED

 (cont. on page 2) Page 1 of 2

ending Lit	y Planning Comm Approval
3Y	DATE_12-12-91
77	

EASEMENT

Also included with the above described tract is a 60 foot wide easement for ingress and egress the centerline being more particularly described as follows:

Beginning at a point on the north line of the above described 5.0 acre tract from which the northwest corner of said tract bears, North 81 degrees 53 minutes 47 seconds West a distance of 397.744 feet;

Thence North 38 degrees 01 minute 54 seconds West a distance of 86.084 feet to a point

Thence North 25 degrees 02 minutes 45 seconds West a distance of 118.490 feet to a point

Thence North 43 degrees 18 minutes 33 seconds West a distance of 124.615 feet to a point;

Thence North 64 degrees 22 minutes 23 seconds West a distance of 300.077 feet to a point;

Thence North 81 degrees 12 minutes 46 seconds West a distance of 160.986 feet to a point in the center of Township Road No. 58.

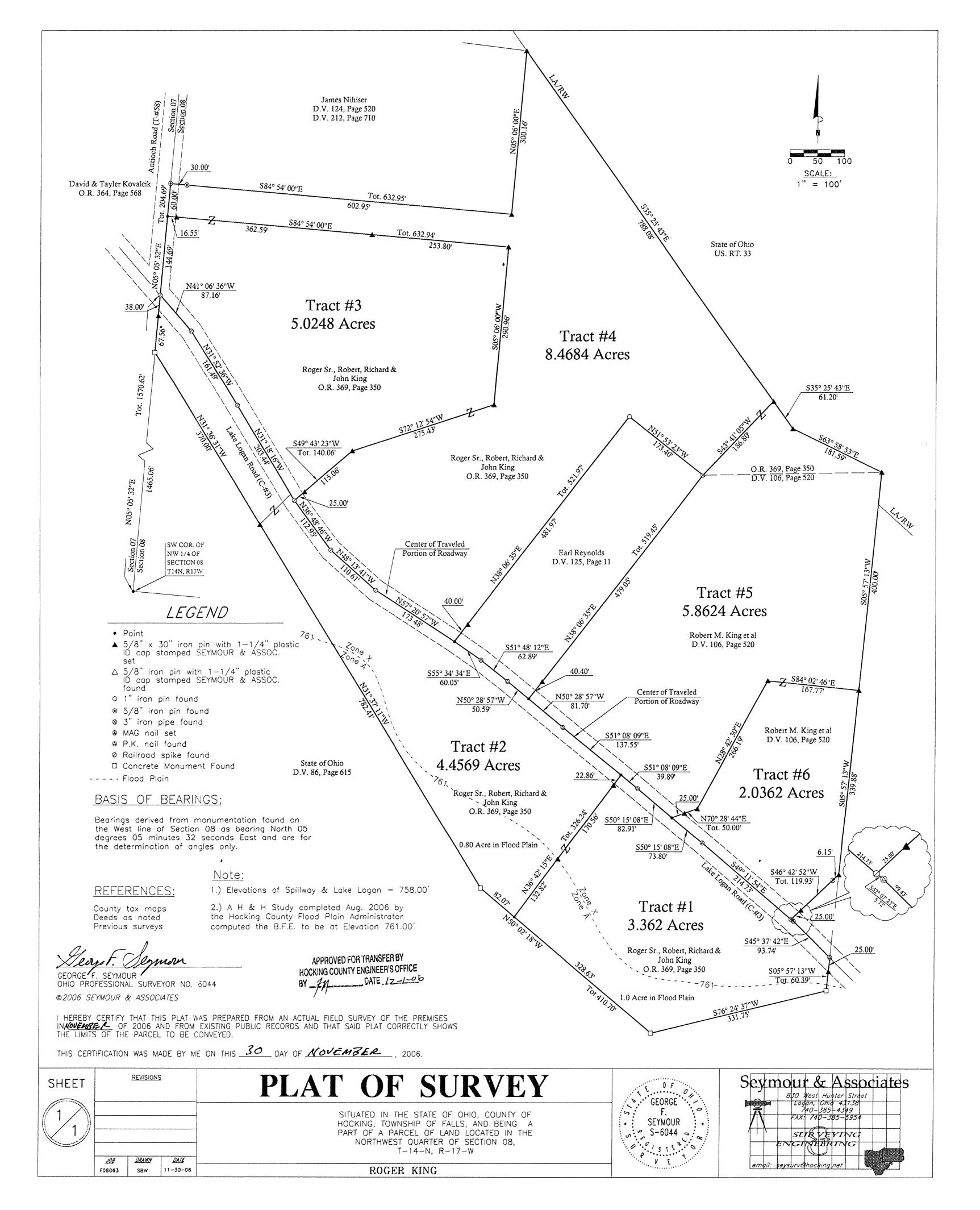


EXHIBIT "A" 8.4684 ACRE TRACT

Being a part of the tract of land that is now or formerly in the name of Roger, Sr., Robert, Richard and John King, as recorded in Official Record 369 at page 350, Hocking County Recorder's Office, said tract being situated in the Northwest quarter of Section 8, T14N, R17W, Falls Township, Hocking County, State of Ohio, and being more particularly described as follows:

Beginning at a point on the West line of Section 8, the Grantor's West line and within the right-of-way of Antioch Road (Township Road 58), said point being referenced by a Concrete Monument found which bears, South 05 degrees 05 minutes 32 seconds West a distance of 250.25 feet, also from which said point the Southwest corner of the Northwest quarter of Section 8 bears, South 05 degrees 05 minutes 32 seconds West a distance of 1,715.31 feet;

Thence along the Grantor's West line, the West line of Section 8 and within the right-of-way of Antioch Road (Township Road 58), North 05 degrees 05 minutes 32 seconds East a distance of 60.00 feet to a 5/8" iron pin found;

Thence leaving the West line of Section 8, and along the Grantor's North line, South 84 degrees 54 minutes 00 seconds East, passing through a 5/8" iron pin found at 30.00 feet, going a total distance of 632.95 feet to a 5/8"X30" iron pin with a 1 1/4" plastic identification cap stamped "Seymour & Associates" set;

Thence along the Grantor's West line, North 05 degrees 06 minutes 00 seconds East a distance of 300.16 feet to a 5/8"X30" iron pin with a 1 1/4" plastic identification cap stamped "Seymour & Associates" set on the LA/RW line of U.S. Route 33 and the Grantor's Northeasterly line;

Thence along said LA/RW line of U.S. Route 33 line, South 35 degrees 25 minutes 43 seconds East a distance of 788.08 feet to a 5/8"X30" iron pin with a 1 1/4" plastic identification cap stamped "Seymour & Associates" set;

Thence leaving the Grantor's North line, and with a new line through the Grantor's land, South 43 degrees 41 minutes 05 seconds West a distance of 186.80 feet to a 3" pipe found on the Northeast corner of a tract in the name of Earl Reynolds recorded in Deed Book 125 at page 11;

Thence along said tract, North 51 degrees 53 minutes 23 seconds West a distance of 173.40 feet to a 1" iron pin found;

Thence along the West line of said tract, South 38 degrees 06 minutes 35 seconds West, passing through a 5/8"X30" iron pin with a 1 1/4" plastic identification cap stamped "Seymour & Associates" set at 481.97 feet, going a total distance of 521.97 feet to a point in the center of the traveled portion of Lake Logan Road (County Road 3);

Thence along the center of the traveled portion of said road, the following three courses:

- North 57 degrees 20 minutes 57 seconds West a distance of 173.48 feet to a Railroad Spike found;
- North 48 degrees 13 minutes 41 seconds West a distance of 110.61 feet to a Railroad Spike found, and;
- North 36 degrees 48 minutes 46 seconds West a distance of 112.95 feet to a Railroad Spike found;

EXHIBIT "A" 8.4684 ACRE TRACT (Con't)

Thence leaving the center of the traveled portion of said road, and with new lines through the Grantor's land, the following four courses:

- North 49 degrees 43 minutes 23 seconds East, passing through a 5/8"X30" iron pin with a 1 1/4" plastic identification cap stamped "Seymour & Associates" set at 25.00 feet, going a total distance of 140.06 feet to a 5/8" iron pin with a 1 1/4" plastic identification cap stamped "Seymour & Associates" set;
- North 72 degrees 12 minutes 54 seconds East a distance of 275.43 feet to a 5/8"X30" iron pin with a 1 1/4" plastic identification cap stamped "Seymour & Associates" set;
- 3. North 05 degrees 06 minutes 00 seconds East a distance of 290.96 feet to a 5/8"X30" iron pin with a 1 1/4" plastic identification cap stamped "Seymour & Associates" set, and;
- 4. North 84 degrees 54 minutes 00 seconds West, passing through 5/8"X30" iron pins with a 1 1/4" plastic identification caps stamped "Seymour & Associates" set at 253.80 feet and 616.39 feet, going a total distance of 632.94 feet to the point of beginning containing 8.4684 acres, more or less, and subject to the rights-of-way of Antioch Road (Township Road 58), Lake Logan Road (County Road 3) and all easements of record;

The bearings used in this survey were based on monumentation found on the West line of Section 8 as bearing, North 05 degrees 05 minutes 32 seconds East and are for the determination of angles only.

This description was prepared from a survey by George F. Seymour, Ohio Professional Surveyor No. 6044, in November of 2006.

Approved - Mathematically Hocking County Engineer's Office

DATE 12-1-06

George F. Seymour, P.S. 6044

GEORGE F SEYMOUR

<u>11-30-04</u> Date

830 W. Hunter St. Logan, Ohio 43138 Seymour ጵ Associat res

EXHIBIT "A" 2.0362 ACRE TRACT

Being a part of the tract of land that is now or formerly in the name of Roger, Sr., Robert, Richard and John King, as recorded in Official Record 369 at page 350, Hocking County Recorder's Office, said tract being situated in the Northwest quarter of Section 8, T14N, R17W, Falls Township, Hocking County, State of Ohio, and being more particularly described as follows:

Beginning for reference at a point taken to be the Southwest corner of the Northwest quarter of Section 8, T14N, R17W;

Thence along the West line of Section 8, North 05 degrees 05 minutes 32 seconds East, passing through a Concrete Monument found at 1,465.06 feet, going a total distance of 1,775.31 feet to a 5/8" iron pin found;

Thence leaving said section line, South 84 degrees 54 minutes 00 seconds East, passing through a 5/8" iron pin found at 30.00 feet, going a total distance of 632.95 feet to a 5/8"X30" iron pin with a 1 1/4" plastic identification cap stamped "Seymour & Associates" set;

Thence North 05 degrees 06 minutes 00 seconds East a distance of 300.16 feet to a 5/8"X30" iron pin with a 1 1/4" plastic identification cap stamped "Seymour & Associates" set;

Thence South 35 degrees 25 minutes 43 seconds East a distance of 849.28 feet to a 5/8"X30" iron pin with a 1 1/4" plastic identification cap stamped "Seymour & Associates" set;

Thence South 63 degrees 58 minutes 53 seconds East a distance of 181.59 feet to a 5/8"X30" iron pin with a 1 1/4" plastic identification cap stamped "Seymour & Associates" set on the Grantor's Northeast corner;

Thence along the Grantor's East line, South 05 degrees 57 minutes 13 seconds West a distance of 400.00 feet to a 5/8"X30" iron pin with a 1 1/4" plastic identification cap stamped "Seymour & Associates" set for the principle place of beginning of the tract herein described;

Thence along the Grantor's East line, South 05 degrees 57 minutes 13 seconds West a distance of 339.88 feet to a 5/8"X30" iron pin with a 1 1/4" plastic identification cap stamped "Seymour & Associates" set;

Thence South 46 degrees 42 minutes 52 seconds West, passing through a 5/8" iron pin found at 6.15 feet and passing through a 5/8"X30" iron pin with a 1 1/4" plastic identification cap stamped "Seymour & Associates" set at 94.93 feet, going a total distance of 119.93 feet to a Railroad Spike found in the center of the traveled portion of Lake Logan Road (County Road 3);

Thence along the center of the traveled portion of said road, North 49 degrees 11 minutes 54 seconds West a distance of 214.73 feet to a PK Nail found;

Thence continuing along the center of the traveled portion of said road, North 50 degrees 15 minutes 08 seconds West a distance of 73.80 feet to a point;

Thence leaving said road, North 70 degrees 28 minutes 44 seconds East, passing through a 5/8"X30" iron pin with a 1 1/4" plastic identification cap stamped "Seymour & Associates" set at 25.00 feet, going a total distance of 50.00 feet to a 5/8" iron pin with a 1 1/4" plastic identification cap stamped "Seymour & Associates" set;

EXHIBIT "A" 2.0362 ACRE TRACT (Con't)

Thence North 28 degrees 42 minutes 30 seconds East a distance of 266.19 feet to a 5/8"X30" iron pin with a 1 1/4" plastic identification cap stamped "Seymour & Associates" set;

Thence South 84 degrees 02 minutes 46 seconds East a distance of 167.77 feet to the principle place of beginning containing 2.0362 acres, more or less, and subject to the right-of-way of Lake Logan Road (County Road 3) and all easements of record.

The bearings used in the above described tract were based on monumentation found on the West line of Section 8 as bearing, North 05 degrees 05 minutes 32 seconds East and are for the determination of angles only.

This description was prepared from a survey by George F. Seymour, Ohio Professional Surveyor No. 6044, in November of 2006.

Approved - Mathematically Hocking County Engineer's Office

DATE 12-1-06

FOF ς * George F. Seymour P.S. 6044 GEORGEF SEYMOUR S-6044 SYONAL SUIR 63

11-30-04 Date

ののないないとい

Seymour & Asso 830 W. Hunter St. Logan, Ohio 43138 Associates

EXHIBIT "A" 5.8624 ACRE TRACT

Being a part of the tract of land that is now or formerly in the name of Roger, Sr., Robert, Richard and John King, as recorded in Official Record 369 at page 350, Hocking County Recorder's Office, said tract being situated in the Northwest quarter of Section 8, T14N, R17W, Falls Township, Hocking County, State of Ohio, and being more particularly described as follows:

Beginning for reference at a point taken to be the Southwest corner of the Northwest quarter of Section 8, T14N, R17W;

Thence North 05 degrees 05 minutes 32 seconds East, passing through a Concrete Monument found at 1,465.06 feet, going a total distance of 1,775.31 feet to a 5/8" iron pin found;

Thence South 84 degrees 54 minutes 00 seconds East, passing through a 5/8" iron pin found at 30.00 feet, going a total distance of 632.95 feet to a 5/8"X30" iron pin with a 1 1/4" plastic identification cap stamped "Seymour & Associates" set;

Thence North 05 degrees 06 minutes 00 seconds East a distance of 300.16 feet to a 5/8"X30" iron pin with a 1 1/4" plastic identification cap stamped "Seymour & Associates" set on the LA/RW line of U.S. Route 33;

Thence along said LA/RW line of U.S. Route 33 line, South 35 degrees 25 minutes 43 seconds East a distance of 788.08 feet to a 5/8"X30" iron pin with a 1 1/4" plastic identification cap stamped "Seymour & Associates" set for the principle place of beginning of the tract herein described;

Thence continuing along the LA/RW line of U.S. Route 33, the following two courses:

- 1. South 35 degrees 25 minutes 43 seconds East a distance of 61.20 feet to a 5/8"X30" iron pin with a 1 1/4" plastic identification cap stamped "Seymour & Associates" set, and;
- 2. South 63 degrees 58 minutes 53 seconds East a distance of 181.59 feet to a 5/8"X30" iron pin with a 1 1/4" plastic identification cap stamped "Seymour & Associates" set on the Grantor's northeast corner;

Thence continuing for a short distance along the LA/RW line of U.S. Route 33, and along the Grantor's East line, South 05 degrees 57 minutes 13 seconds West a distance of 400.00 feet to a 5/8"X30" iron pin with a 1 1/4" plastic identification cap stamped "Seymour & Associates" set;

Thence leaving the Grantor's East line, North 84 degrees 02 minutes 46 seconds West a distance of 167.77 feet to a 5/8"X30" iron pin with a 1 1/4" plastic identification cap stamped "Seymour & Associates" set;

Thence South 28 degrees 42 minutes 30 seconds West a distance of 266.19 feet to a 5/8"X30" iron pin with a 1 1/4" plastic identification cap stamped "Seymour & Associates" set;

Thence South 70 degrees 28 minutes 44 seconds West, passing through a 5/8"X30" iron pin with a 1 1/4" plastic identification cap stamped "Seymour & Associates" set at 25.00 feet, going a total distance of 50.00 feet to a point in the center of the traveled portion of Lake Logan Road (County Road 3);

EXHIBIT "A" 5.8624 ACRE TRACT (Con't)

Thence along the center of the traveled portion of said road, the following three courses:

- 1. North 50 degrees 15 minutes 08 seconds West a distance of 82.91 feet to a PK Nail found;
- 2. North 51 degrees 08 minutes 09 seconds West a distance of 177.44 feet to a PK Nail found, and;
- 3. North 50 degrees 28 minutes 57 seconds West a distance of 81.70 feet to a point being the Southeast corner of a tract in the name of Earl Reynolds recorded in Deed Book 125 at page 11;

Thence leaving the center of the traveled portion of said road, and along the East line of said tract, North 38 degrees 06 minutes 35 seconds East, passing through a 5/8"X30" iron pin with a 1 1/4" plastic identification cap stamped "Seymour & Associates" set at 40.40 feet, going a total distance of 519.45 feet to a 3" iron pipe found on the Northeast corner of said tract;

Thence North 43 degrees 41 minutes 05 seconds East a distance of 186.80 feet to the principle place of beginning containing 5.8624 acres, more or less, and subject to the right-of-way of Lake Logan Road (County Road 3) and all easements of record.

The bearings used in this survey were based on monumentation found on the West line of Section 8 as bearing, North 05 degrees 05 minutes 32 seconds East and are for the determination of angles only.

This description was prepared from a survey by George F. Seymour, Ohio Professional Surveyor No. 6044, in November of 2006.

EYMOUR S-6044

Approved - Mathematically Hocking County Engineer's Office

DATE 12-1-06

George F. Seymour, P.S. 6044

11-30-06 Date

Seymour & Associates 830 W. Hunter St. Logan, Ohio 43138

EXHIBIT "A" 3.362 ACRE TRACT

Being a part of the tract of land that is now or formerly in the name of Roger, Sr., Robert, Richard and John King, as recorded in Official Record 369 at page 350, Hocking County Recorder's Office, said tract being situated in the Northwest quarter of Section 8, T14N, R17W, Falls Township, Hocking County, State of Ohio, and being more particularly described as follows:

Beginning for reference a point taken to be the Southwest corner of the Northwest quarter of Section 8, T14N, R17W;

Thence along the section line, North 05 degrees 05 minutes 32 seconds East a distance of 1,465.06 feet to a Concrete Monument found;

Thence leaving said section line, along the Grantor' South line and the North line of a tract in the name of The State of Ohio, recorded in Deed Book 86 at page 615, the following three courses:

- South 31 degrees 36 minutes 31 seconds East a distance of 370.00 feet to a 5/8"X30" iron pin with a 1 1/4" plastic identification cap stamped "Seymour & Associates" set;
- 2. South 31 degrees 37 minutes 11 seconds East a distance of 782.41 feet to a Concrete Monument found, and;
- 3. South 50 degrees 02 minutes 18 seconds East a distance of 82.07 feet to a point for the principle place of beginning of the tract herein described;

Thence leaving the Grantor's South line, and with a new line through the Grantor's land, North 36 degrees 42 minutes 15 seconds East, passing through 5/8"X30" iron pins with a 1 1/4" plastic identification caps stamped "Seymour & Associates" set at 132.82 feet and 303.38 feet, going a total distance of 326.24 feet to a point in the center of the traveled portion of Lake Logan Road (County Road 3);

Thence along the center of the traveled portion of said road, the following five courses:

- 1. South 51 degrees 08 minutes 09 seconds East a distance of 39.89 feet to a PK Nail found;
- 2. South 50 degrees 15 minutes 08 seconds East a distance of 156.71 feet to a PK Nail found;
- 3. South 49 degrees 11 minutes 54 seconds East a distance of 214.73 feet to Railroad Spike found;
- 4. South 52 degrees 07 minutes 23 seconds East a distance of 5.72 feet to a PK Nail found, and;
- 5. South 45 degrees 37 minutes 42 seconds East a distance of 93.74 feet to a PK Nail found on the Grantor's East line;

Thence leaving the center of the traveled portion of said road, and along the Grantor's East line, South 05 degrees 57 minutes 13 seconds West, passing through a 5/8"X30" iron pin with a 1 1/4" plastic identification cap stamped "Seymour & Associates" set at 25.00 feet, going a total distance of 60.39 feet to a Concrete Monument found;

Thence along the Grantor's South line, South 76 degrees 24 minutes 37 seconds West a distance of 331.75 feet to a Concrete Monument found;

Thence continuing along the Grantor's South line, North 50 degrees 02 minutes 18 seconds West a distance of 328.63 feet to the principle place of beginning containing 3.362 acres, more or less, and subject to the right-of-way of Lake Logan Road (County Road 3) and to all easements of record;

The bearings used in the above described tract were based on monumentation found on the West line of Section 8 as bearing, North 05 degrees 05 minutes 32 seconds East and are for the determination of angles only.

This description was prepared from a survey by George F. Seymour, Ohio Professional Surveyor No. 6044, in November of 2006.

George F. Seymour, P.S. 6044

Approved - Mathematically Hocking County Engineer's Office

DATE 12-1-06

JATE O.S. TATE OF OX ر. * : <u>11-30-06</u> Dat GEORGE F. SEYMOUR S-6044 Date Ň CONAL SURVIN

Seymour & Asso 830 W. Hunter St. Logan, Ohio 43138 Associates

EXHIBIT "A" 4.4569 ACRE TRACT

Being a part of the tract of land that is now or formerly in the name of Roger, Sr., Robert, Richard and John King, as recorded in Official Record 369 at page 350, Hocking County Recorder's Office, said tract being situated in the Northwest quarter of Section 8, T14N, R17W, Falls Township, Hocking County, State of Ohio, and being more particularly described as follows:

Beginning at a Concrete Monument found on the Grantor's Southwest corner and the West line of Section 8, from which a point taken to be the Southwest corner of the Northwest quarter of Section 8 bears, South 05 degrees 05 minutes 32 seconds West a distance of 1,465.06 feet;

Thence along the Grantor's West line, and the West line of Section 8, North 05 degrees 05 minutes 32 seconds East, passing through a 5/8"X30" iron pin with a 1 1/4" plastic identification cap stamped "Seymour & Associates" set at 67.56 feet, going a total distance of 105.56 feet to Railroad Spike found in the center of Lake Logan Road (County Road 3);

Thence leaving the Grantor's West line, and along the center of Lake Logan Road (County Road 3), the following ten courses:

- 1. South 41 degrees 06 minutes 36 seconds East a distance of 87.16 feet to a Railroad Spike found;
- 2. South 31 degrees 52 minutes 36 seconds East a distance of 161.49 feet to a Railroad Spike found;
- 3. South 31 degrees 18 minutes 16 seconds East a distance of 203.44 feet to a Railroad Spike found;
- 4. South 36 degrees 48 minutes 46 seconds East a distance of 112.95 feet to a Railroad Spike found:
- 5. South 48 degrees 13 minutes 41 seconds East a distance of 110.61 feet to a Railroad Spike found;
- 6. South 57 degrees 20 minutes 57 seconds East a distance of 173.48 feet to a point;
- 7. South 55 degrees 34 minutes 34 seconds East a distance of 60.05 feet to a PK Nail found;
- South 51 degrees 48 minutes 12 seconds East a distance of 62.89 feet to a PK Nail found; 8.
- 9. South 50 degrees 28 minutes 57 seconds East a distance of 132.29 feet to a PK Nail found, and:
- 10. South 51 degrees 08 minutes 09 seconds East a distance of 137.55 feet to a point;

Thence leaving the center of said road, and with a new line through the Grantor's land, South 36 degrees 42 minutes 15 seconds West, passing through 5/8"X30" iron pins with a 1 1/4" plastic identification caps stamped "Seymour & Associates" set at 22.86 feet and 193.42 feet, going a total distance of 326.24 feet to a point on the Grantor's South line;

Thence along the Grantor's South line, North 50 degrees 02 minutes 18 seconds West a distance of 82.07 feet to a Concrete Monument found;

Thence continuing along the Grantor's South line, North 31 degrees 37 minutes 11 seconds West a distance of 782.41 feet to a 5/8"X30" iron pin with a 1 1/4" plastic identification cap stamped "Seymour & Associates" set;

Thence continuing along the Grantor's South line, North 31 degrees 36 minutes 31 seconds West a distance of 370.00 feet to the point of beginning containing 4.4569 acres, more or less, and subject to the right-of-way of Lake Logan Road (County Road 3) and all easements of record;

The bearings used in the above described tract were based on monumentation found on the West line of Section 8 as bearing, North 05 degrees 05 minutes 32 seconds East and are for the determination of angles only.

This description was prepared from a survey by George F. Seymour, Ohio Professional Surveyor No. and C. T. T. 6044, in November of 2006. ANNIELIEU.,

O_{KIIO}

XATEOF

GEORGEE

SEYNOUR S-6044

SONAL SURVE

George F. Seymour, P.S. 6044

Approved - Mathematically Hocking County Engineer's Office

DATE 12-1-06 11-30-06 Date

EXHIBIT "A" 5.0248 ACRE TRACT

Being a part of the tract of land that is now or formerly in the name of Roger, Sr., Robert, Richard and John King, as recorded in Official Record 369 at page 350, Hocking County Recorder's Office, said tract being situated in the Northwest quarter of Section 8, T14N, R17W, Falls Township, Hocking County, State of Ohio, and being more particularly described as follows:

Beginning at a Railroad Spike found on the West line of Section 8, in the intersection of Antioch Road (Township Road 58) and Lake Logan Road (County Road 3), from which a Concrete Monument found bears, South 05 degrees 05 minutes 32 seconds West a distance of 105.56 feet, and from which a point taken to be the Southwest corner of the Northwest quarter of Section 8 bears, South 05 degrees 05 minutes 32 seconds West a distance of 1,570.62 feet;

Thence along the West line of Section 8, within the right-of-way of Antioch Road (Township Road 58) and the Grantor's West line, North 05 degrees 05 minutes 32 seconds East a distance of 144.69 feet to a point;

Thence leaving the West line of Section 8, the right-of-way of Antioch Road (Township Road 58) and with a new line through the Grantor's land, the following four courses:

- South 84 degrees 54 minutes 00 seconds East, passing through 5/8"X30" iron pins with a 1 1/4" plastic identification caps stamped "Seymour & Associates" set at 16.55 and at 379.14 feet, going a total distance of 632.94 feet to a 5/8"X30" iron pin with a 1 1/4" plastic identification cap stamped "Seymour & Associates" set;
- South 05 degrees 06 minutes 00 seconds West a distance of 290.96 feet to a 5/8"X30" iron pin with a 1 1/4" plastic identification cap stamped "Seymour & Associates" set;
- 3. South 72 degrees 12 minutes 54 seconds West a distance of 275.43 feet to a 5/8"X30" iron pin with a 1 1/4" plastic identification cap stamped "Seymour & Associates" set, and;
- South 49 degrees 43 minutes 23 seconds West, passing through a 5/8"X30" iron pin with a 1 1/4" plastic identification cap stamped "Seymour & Associates" set at 115.06, going a total distance of 140.06 feet to a Railroad Spike found in the center of the traveled portion of Lake Logan Road (County Road 3);

Thence along the center of the traveled portion of Lake Logan Road (County Road 3), the following three courses:

- 1. North 31 degrees 18 minutes 16 seconds West a distance of 203.44 feet to a Railroad Spike found;
- 2. North 31 degrees 52 minutes 36 seconds West a distance of 161.49 feet to a Railroad Spike found, and;
- 3. North 41 degrees 06 minutes 36 seconds West a distance of 87.16 feet to the point of beginning containing 5.0248 acres, more or less, and subject to the rights-of-way of Lake Logan Road (County Road 3), Antioch Road (Township Road 58) and all easements of record;

The bearings used in the above described tract were based on monumentation found on the West line of Section 8 as bearing, North 05 degrees 05 minutes 32 seconds East and are for the determination of angles only.

This description was prepared from a survey by George F. Seymour, Ohio Professional Surveyor No. 6044, in November of 2006.

O, George F. Seymour, P.S. 6044 11-30.06 SEYNOUR Date S-6044 SUP SIONAL Approved - Mathematically Hocking County Engineer's Office DATE 12-1-06

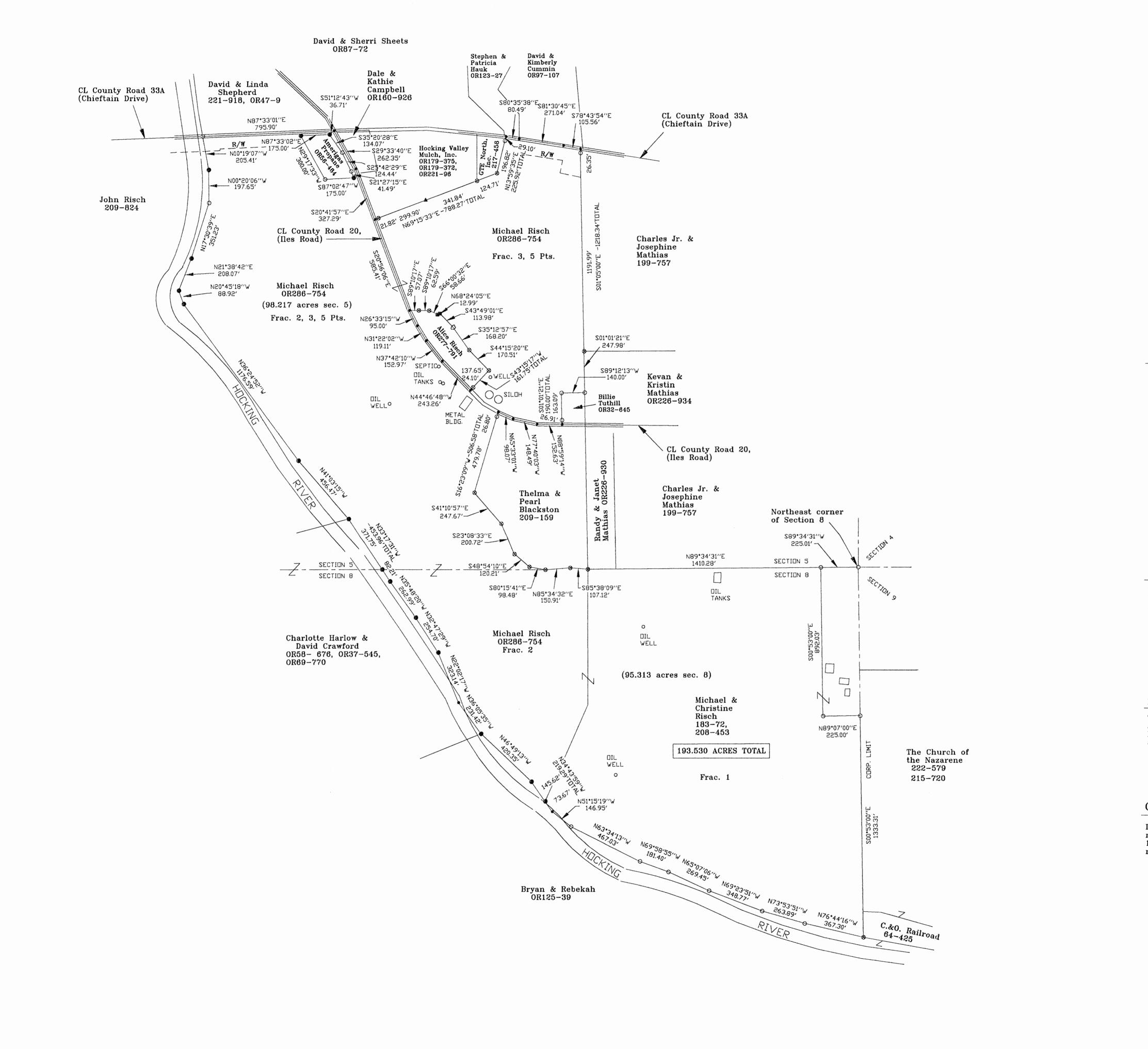
830 W. Hunter St. Logan, Ohio 43138

Seymour

ጵ

Associat

tes



10.1. (10.1. 10.1.1.)



SURVEY DESCRIPTION OF A 193.530 ACRE TRACT FOR SHELLY & SANDS

Situated in Falls Township, Hocking County, Ohio; being part of Fractional Lot 1 and all of Fractional Lot 2 of Section 8, and part of Fractional Lots 2, 3, and 5 of Section 5, all of Falls Township, Township 14, Range 17; and being more particularly described as follows:

Being part of a 75.38 acre tract as described in deed book Volume 183, Page 72, and Volume 208, Page 453 to Michael and Christine Risch; being all of a 23.52 acre tract, all of a 66.36 acre tract, and all of a 34.77 acre tract as described in deed book Volume OR286, Page 754 to Michael and Christine Risch.

Commencing at an Iron pin set on the east edge of a wood post at the Northeast corner of Section 8;

Thence with North line of Fractional Lot 1 of Section 8, North 89 degrees 34 minutes 31 seconds West a distance of 225.01 feet to a 5/8" iron pin set and being the point of **Beginning** of the tract of land to be described;

Thence leaving said North line of Fractional Lot 1 of Section 8, South 00 degrees 53 minutes 00 seconds East a distance of 892.03 feet to a 5/8" iron pin set;

Thence North 89 degrees 07 minutes 00 seconds East a distance of 225.00 feet to a 5/8" iron pin set on the East line of said Fractional Lot 1 of Section 8;

Thence with the East line of said Fractional Lot 1 of Section 8, South 00 degrees 53 minutes 00 seconds East a distance of 1333.31 feet to a 5/8" iron pin found on the easterly boundary of abandoned Hocking Canal;

Thence leaving the East line of said Fractional Lot 1 and with said easterly boundary of abandoned Hocking Canal, the following bearings and distances:

1) North 76 degrees 44 minutes 16 seconds West a distance of 376.30 feet to a 5/8" iron pin set;

2) North 73 degrees 53 minutes 51 seconds West a distance of 263.89 feet to a 5/8" iron pin set;

3) North 69 degrees 23 minutes 51 seconds West a distance of 348.77 feet to a 5/8" iron pin set;

4) North 65 degrees 07 minutes 06 seconds West a distance of 269.45 feet to a 5/8" iron pin set;

5) North 69 degrees 58 minutes 55 seconds West a distance of 181.40 feet to a 5/8" iron pin set;

6) North 63 degrees 34 minutes 13 seconds West a distance of 467.03 feet to a 5/8" iron pin set;

7) North 51 degrees 15 minutes 19 seconds West a distance of 146.95 feet to a Point in the edge of the Hocking River;

8) North 34 degrees 43 minutes 59 seconds West a distance of 219.29 feet to a 3/4" pipe found, passing a 3/4" pipe found at a distance of 73.67 feet;

9) North 46 degrees 49 minutes 13 seconds West a distance of 420.35 feet to a 3/4" pipe found;
10) North 36 degrees 05 minutes 35 seconds West a distance of 231.42 feet to a Point in the edge of the Hocking River;

11) North 22 degrees 02 minutes 17 seconds West a distance of 323.14 feet to a 3/4" pipe found;

12) North 32 degrees 47 minutes 29 seconds West a distance of 254.70 feet to a 3/4" pipe found;

13) North 35 degrees 48 minutes 20 seconds West a distance of 262.99 feet to a 3/4" pipe found;

14) North 33 degrees 17 minutes 31 seconds West a distance of 453.96 feet to a 3/4" pipe found, passing a 3/4" pipe found (on the North line of Section 8) at a distance of 82.21 feet;

15) North 41 degrees 03 minutes 15 seconds West a distance of 456.47 feet to a 3/4" pipe found;

16) North 36 degrees 24 minutes 52 seconds West a distance of 1176.59 feet to a 3/4" pipe found;

17) North 20 degrees 45 minutes 18 seconds West a distance of 88.92 feet to a 3/4" pipe found;

18) North 21 degrees 38 minutes 42 seconds East a distance of 208.07 feet to a 3/4" pipe found;

19) North 17 degrees 30 minutes 39 seconds East a distance of 351.23 feet to a 5/8" iron pin set;

20) North 00 degrees 20 minutes 06 seconds West a distance of 197.65 feet to a 3/4" pipe found;

21) North 10 degrees 19 minutes 07 seconds West a distance of 205.41 feet to a 5/8" iron pin set under a bridge and also being the centerline of County Road 33A (Chieftain Drive);

Thence leaving said easterly boundary of abandoned Hocking Canal and with the centerline of said County Road 33A (Chieftain Drive), North 87 degrees 33 minutes 01 seconds East a distance of 795.90 feet to a Point in the centerline intersection of said County Road 33A (Chieftain Drive) and County Road 20 (Iles Road);

Thence leaving said intersection, South 51 degrees 12 minutes 43 seconds West a distance of 36.71 feet to a 3/4" pipe found at the Northeast corner of a 1.13 acre tract;

Thence with the boundary of said 1.13 acre tract, the following bearings and distances: 1) South 35 degrees 20 minutes 28 seconds East a distance of 134.07 feet to a 5/8" iron pin set; 2) South 25 degrees 42 minutes 29 seconds East a distance of 124.44 feet to a 5/8" iron pin set; 3) South 21 degrees 27 minutes 15 seconds East a distance of 41.49 feet to a 3/4" pipe found; 4) South 87 degrees 02 minutes 47 seconds West a distance of 175.00 feet to a 5/8" iron pin set; 5) North 29 degrees 17 minutes 33 seconds West a distance of 300.00 feet to a 3/4" pipe found; 6) North 87 degrees 33 minutes 02 seconds East a distance of 175.00 feet to said 3/4" pipe found at the Northeast corner of a 1.13 acre tract;

Thence leaving the boundary of said 1.13 acre tract, North 51 degrees 12 minutes 43 seconds East a distance of 36.71 feet to said Point in the intersection of County Road 33A (Chieftain Drive) and County Road 20 (Iles Road);

Thence with the centerline of said County Road 20 (Iles Road), the following bearing and distances:

1) South 29 degrees 33 minutes 40 seconds East a distance of 262.35 feet to a Point;

2) South 20 degrees 41 minutes 57 seconds East a distance of 327.29 feet to a Point;

3) South 20 degrees 56 minutes 06 seconds East a distance of 585.41 feet to a Point at the Northwest corner of a poorly surveyed 2.10 acre tract;

Thence leaving the centerline of said County Road 20 (Iles Road) and with the boundary of said poorly surveyed 2.10 acre tract, the following bearings and distances:

1) South 89 degrees 10 minutes 17 seconds East a distance of 57.07 feet to a 5/8" iron pin found;

2) South 89 degrees 10 minutes 17 seconds East a distance of 62.59 feet to a 5/8" iron pin found;

3) South 66 degrees 00 minutes 32 seconds East a distance of 58.66 feet to a Wood post found;

4) North 68 degrees 24 minutes 05 seconds East a distance of 12.99 feet to a Wood post found;

5) South 43 degrees 49 minutes 01 seconds East a distance of 113.98 feet to a 36" diameter maple tree found;

6) South 35 degrees 12 minutes 57 seconds East a distance of 168.20 feet to a 5/8" iron pin found;

7) South 44 degrees 15 minutes 20 seconds East a distance of 170.51 feet to a 5/8" iron pin found;

8) South 43 degrees 15 minutes 17 seconds West a distance of 161.75 feet to a Point in the centerline of said County Road 20 (Iles Road), passing a 5/8" iron pin found at a distance of 137.65 feet;

Thence continuing with the boundary of said poorly surveyed 2.10 acre tract and with the centerline of said County Road 20 (Iles Road), the following bearings and distances:

1) North 44 degrees 46 minutes 48 seconds West a distance of 243.26 feet to a Point;

2) North 37 degrees 42 minutes 10 seconds West a distance of 152.97 feet to a Point;

3) North 31 degrees 22 minutes 02 seconds West a distance of 119.11 feet to a Point;

4) North 26 degrees 33 minutes 15 seconds West a distance of 95.00 feet to said Point at the Northwest corner of a poorly surveyed 2.10 acre tract;

Thence leaving said boundary of a poorly surveyed 2.10 acre tract and with the centerline of said County Road 20 (Iles Road), North 20 degrees 56 minutes 06 seconds West a distance of 585.41 feet to a Point;

Thence leaving said County Road 20 (Iles Road), North 69 degrees 15 minutes 33 seconds East a distance of 788.27 feet to a 5/8" iron pin found, passing a 5/8" iron pin found at a distance of 21.82 feet, passing a 2" axle found at a distance of 321.72 feet, and passing a 5/8" iron pin found at a distance of 663.56 feet;

Thence North 13 degrees 59 minutes 35 seconds East a distance of 225.92 feet to a Point in the centerline of said County Road 33A (Chieftain Drive), passing a 5/8" iron pin set at a distance of 196.82 feet;

Thence with the centerline of said County Road 33A (Chieftain Drive), the following bearings and distances:

1) South 80 degrees 35 minutes 38 seconds East a distance of 80.49 feet to a Point;

2) South 81 degrees 30 minutes 45 seconds East a distance of 271.04 feet to a Point;

3) South 78 degrees 43 minutes 54 seconds East a distance of 105.56 feet to a Point;

Thence leaving said County Road 33A (Chieftain Drive), South 01 degrees 05 minutes 00 seconds East a distance of 1218.34 feet to a 5/8" iron pin found, passing a 5/8" iron pin set at a distance of 26.35 feet;

Thence South 01 degrees 01 minutes 21 seconds East a distance of 247.98 feet to a 5/8" iron pin set;

Thence South 89 degrees 12 minutes 13 seconds West a distance of 140.00 feet to a 5/8" iron pin set;

Thence South 01 degrees 01 minutes 21 seconds East a distance of 190.00 feet to a Point in the centerline of said County Road 20 (Iles Road), passing a 5/8" iron pin set at a distance of 163.09 feet;

Thence with the centerline of said County Road 20 (Iles Road), the following bearings and distances:

1) North 88 degrees 59 minutes 14 seconds West a distance of 152.63 feet to a Point;

2) North 77 degrees 40 minutes 03 seconds West a distance of 148.49 feet to a Point;

3) North 65 degrees 33 minutes 01 seconds West a distance of 98.07 feet to a Point;

Thence leaving the centerline of said County Road 20 (Iles Road), South 16 degrees 23 minutes 09 seconds West a distance of 506.58 feet to a 5/8" iron pin found, passing a 5/8" iron pin set at a distance of 26.80 feet;

Thence South 41 degrees 10 minutes 57 seconds East a distance of 247.67 feet to a 5/8" iron pin found;

Thence South 23 degrees 08 minutes 33 seconds East a distance of 200.72 feet to a 5/8" iron pin found;

Thence South 48 degrees 54 minutes 10 seconds East a distance of 120.21 feet to a 5/8" iron pin found;

Thence South 80 degrees 15 minutes 41 seconds East a distance of 98.48 feet to a 5/8" iron pin found on the North line of Section 8;

Thence with said North line of Section 8, North 85 degrees 34 minutes 32 seconds East a distance of 150.91 feet to a 5/8" iron pin found;

Thence with said North line of Section 8, South 85 degrees 38 minutes 09 seconds East a distance of 107.12 feet to a 5/8" iron pin found at the Northwest corner of said Fractional Lot 1 of Section 8;

Thence with the North line of said Fractional Lot 1 of Section 8, North 89 degrees 34 minutes 31 seconds East a distance of 1410.28 feet to the point of beginning and containing 193.530 acres (95.313 acres in Section 8 and 98.217 acres in Section 5), more or less, subject to the public easement of said County Road 33A (Chieftain Drive), County Road 20 (Iles Road), and any other public or private easements of record.

The above 193.530 acre survey was based upon information obtained from tax maps, deed descriptions, previous surveys, existing monumentation, and an existing public road. The reference bearing for this survey is the North line of Fractional Lot 1 as South 89 degrees 34 minutes 31 seconds West. Bearings are based upon an assumed meridian and are to denote angles only.

All iron pins set by this survey are 5/8" by 30" and are capped by a 1-1/4" plastic identification cap stamped "SVE-8127".

The above described property was surveyed by S. Vince Evans, Ohio Registered Surveyor No. 8127, on March 10, 2004.

S. lin Cars

S. Vince Evans, P. S. 8127

Survey by: SVE Surveying S. Vince Evans, P. S. 8127 37381 Davis Chapel Road Logan, Ohio 43138 Phone (740) 380-3884 FAX (740) 380-0134 ATE OF OF S. VINCE EVANS 8127 FG/STERED

Approved - Mathematically Hocking County Engineer's Office

DATE 3-19-04




EXHIBIT "A" 0.7787 ACRE TRACT

Being a part of the tract of land that is now or formerly in the name of Larry Evans, et. al, as recorded in Official Record 159 at page 942, Hocking County Recorder's Office, said tract being a part of Fractional Lot 6, in Section 8, T14N, R17W, Falls Township, Hocking County, State of Ohio, and being more particularly described as follows:

Beginning at a 5/8" iron pin with a plastic identification cap stamped "LPG-6344" found on the North line of Fractional Lot 6, from which a 1 ¹/₂" iron pipe found on the Northeast corner of Fractional Lot 6 bears, South 83 degrees 28 minutes 40 seconds East a distance of 174.69 feet, said iron pin being in the center of the traveled portion of Stage Coach Road (Township Road 57) and on the Grantor's North line;

Thence leaving the Grantor's North line and along the center of the traveled portion of Stage Coach Road (Township Road 57), the following ten courses:

- 1. South 87 degrees 48 minutes 11 seconds West a distance of 56.10 feet to a point;
- 2. South 74 degrees 10 minutes 55 seconds West a distance of 30.76 feet to a point;
- 3. South 68 degrees 27 minutes 26 seconds West a distance of 101.82 feet to a point;
- 4. South 75 degrees 20 minutes 50 seconds West a distance of 39.20 feet to a point;
- 5. North 86 degrees 32 minutes 18 seconds West a distance of 26.03 feet to a point;
- 6. North 73 degrees 35 minutes 54 seconds West a distance of 25.42 feet to a point;
- 7. North 65 degrees 01 minute 51 seconds West a distance of 62.43 feet to a point;
- 8. North 74 degrees 16 minutes 15 seconds West a distance of 32.20 feet to a point;
- North 80 degrees 31 minutes 34 seconds West a distance of 47.84 feet to a point, and;
 North 83 degrees 51 minutes 28 seconds West a distance of 184.79 feet to a point in the intersection of Stage Coach Road (Township Road 57) and Lake Logan Road (County Road 3);

Thence along the center of the traveled portion of Lake Logan Road (County Road 3), the following three courses:

- 1. North 61 degrees 41 minutes 53 seconds West a distance of 29.67 feet to a point;
- 2. North 68 degrees 43 minutes 00 seconds West a distance of 77.33 feet to a point, and;
- 3. North 66 degrees 17 minutes 23 seconds West a distance of 72.87 feet to a point on the North line of Fractional Lot 6 and the Grantor's North line;

Thence leaving the traveled portion of said road, and along the North line of Fractional Lot 6, South 83 degrees 32 minutes 45 seconds East, passing through a 5/8" iron pin with a 1 1/4" plastic identification cap stamped "Seymour & Associates" set at 186.70 feet, going a total distance of 428.44 feet to a 5/8" iron pin with a plastic identification cap stamped "LPG-6344" found;

Thence continuing along the North line of Fractional Lot 6 and the Grantor's North line, South 83 degrees 32 minutes 45 seconds East a distance of 328.43 feet to the point of beginning containing 0.7787 acres, more or less, and subject to the right-of-ways of Stage Coach Road (Township Road 57) and Lake Logan Road (County Road 3) and all easements of record.

This tract, as surveyed, is to be held in continuous and contiguous ownership with an adjoining tract and is not to be used as a separate building site.

The bearings used in this survey were based on monumentation found on the East line of Fractional Lot 6 as bearing, South 05 degrees 27 minutes 45 seconds West and are for the determination of angles only.

This description was prepared from a survey by George F. Seymour, Ohio Professional Surveyor No. 6044, in November of 2006.

Approved - Math Hocking County	iematically Engineer's	Office
-----------------------------------	---------------------------	--------

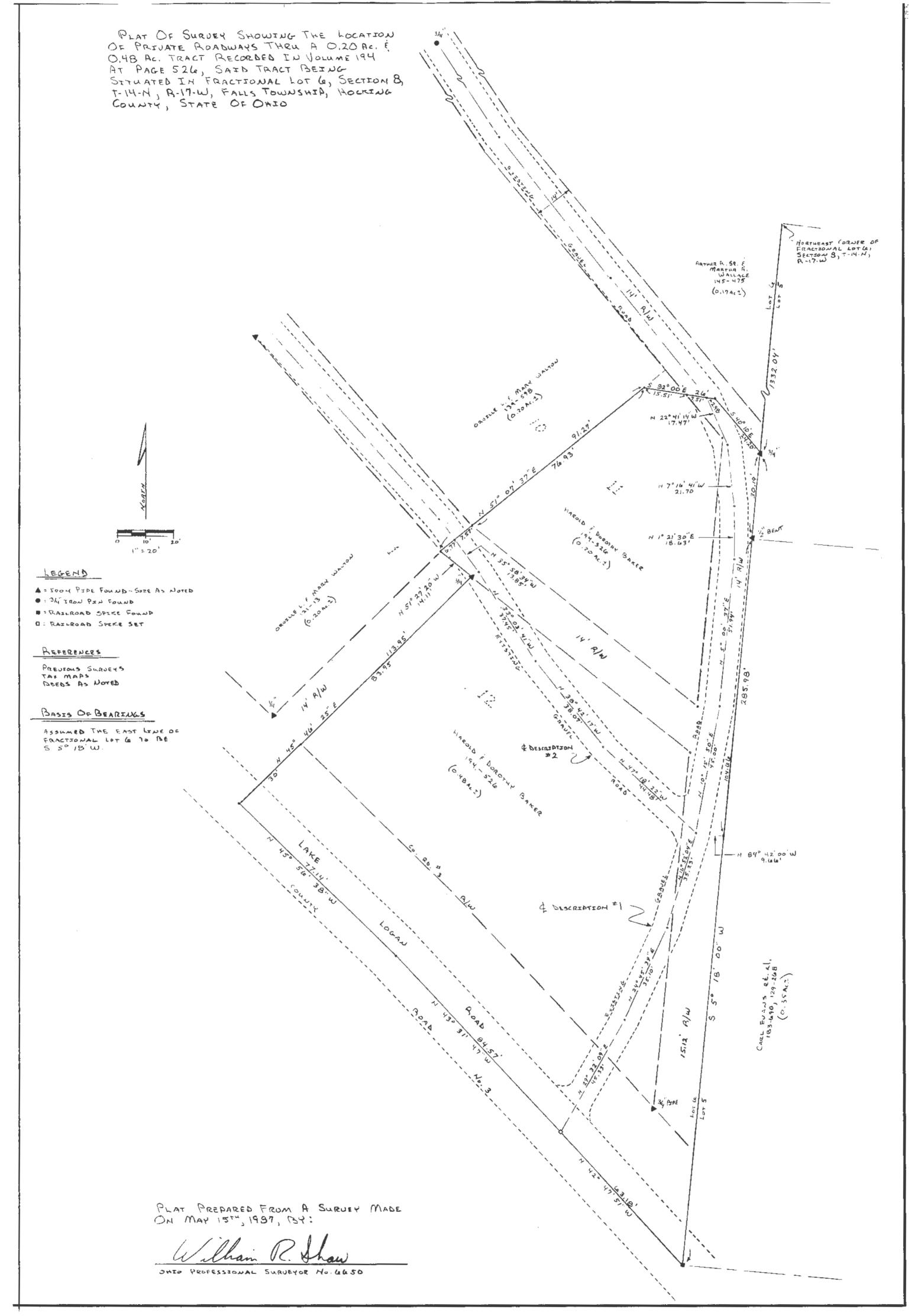
ey <u>wr</u>	DATE 12-15-06
11	- h
191.00	FILINA

Juger. SC min George F. Seymour, P,8. 6044



CONDITIONAL APPROVAL/ TRANSFER Not to be used as separate building site or transferred as an independent parcel in the future without Planning Commission and/or Health Department approval

12-8-06 Date



William R. Shaw & Associates, Inc.

CONSULTING ENGINEERS & SURVEYORS WILLIAM R. SHAW, P.E., P.S. 63 WEST MAIN STREET LOGAN OHIO 43138 (614) 385-4349

Description of Private Road Centerline Survey

Being the centerline location of private roadways thru a 0.20 acre and a 0.48 acre tract last transferred to Harold and Dorothy Baker as recorded in Deed Book 194 at page 526, Hocking County Recorder's Office, said tracts being situated in Fractional Lot 6, Section 8, Tl4N, Rl7W, Falls Township, Hocking County, State of Ohio, the centerlines of said roadways being more particularly described as follows:

DESCRIPTION #1

Beginning for reference at a railroad spike found in the centerline of County Road 3 at the southwest corner of a 0.35 acre tract recorded in Deed Book 183 at page 690, said spike being on the east line of Fractional Lot 6, the northeast corner of said Fractional Lot bears North 5 18' 00" East a distance of 1618.02 feet;

Thence with the centerline of County Road 3, North 42 47' 51" West a distance of 63.18 feet to a railroad spike set at the intersection of the centerline of County Road 3 and the centerline of a private roadway, said railroad spike being the principal place of beginning for the centerline herein described;

Thence with the centerline of said private roadway, the following eight courses: 1)North 29 32' 09" East a distance of 45.33 feet to a point, 2)North 24 45' 39" East a distance of 35.10 feet to a point, 3)North 16 52' 04" East a distance of 35.23 feet to a point, 4)North 10 15' 50" East a distance of 45.00 feet to a point, 5)North 5 00' 37" East a distance of 51.94 feet to a point, 6)North 1 21' 30" East a distance of 18.63 feet to a point, 7)North 7 16' 41" West a distance of 21.70 feet to a point

8)North 22 41' 14" West a distance of 17.47 feet to a point, said point bears North 82 00' West a distance of 2.98 feet and North 40 10' West a distance of 24.20 feet from a 3/4" pipe found at the northeast corner of said 0.20 acre tract on the east line of said fractional lot, said point being the terminus of the centerline herein described.

DESCRIPTION #2

Beginning for reference at a point on the east line of Fractional Lot 6, the northeast corner of said fractional lot bears North 5 18' 00" East a distance of 1466.89 feet;

Thence leaving the lot line, North 84 42' 00" West a distance of 9.66 feet to a point in the centerline of the previously described private roadway, said point being the principal place of beginning for the centerline herein described;

Thence with the centerline of said private roadway, the following four courses: 1)North 47 18' 22" West a distance of 44.48 feet to a point, 2)North 38 42' 17" West a distance of 38.07 feet to a point, 3)North 33 03' 41" West a distance of 37.45 feet to a point, and 4)North 35 58' 34" West a distance of 13.85 feet to a point on the west line of said 0.20 acre tract, the southwest corner of said tract bears South 51 07' 37" West a distance of 6.77 feet, said point being the terminus of the centerline herein described.

The bearings used in the above descriptions were derived assuming the east line of Fractional Lot 6 to be South 5 18' 00" West, and are to be used for the determination of angles only.

The above descriptions were prepared from a survey made on May 15th, 1987, by William R. Shaw, Ohio Professional Surveyor No. 6650.

Will

page 2 of 2

SITUATED IN AND BEING A PART OF FRACTIONAL LOT 6, SECTION 8, T-14-N; R-17-W, FALLS JOWNSHIP HOCKING COUNTY OHID

LEGENA

O = " TRON PIN WITH CAT SET

A = TRON PIPE FOUND SIZE NOTED . RAILROAD SPING FOUND

. PK NAIL SET

REFERENCES

PREVIOUS EURVEYS COUNTY TAX MARS DEEDS AS NOTED

NOTE : BEARINGS TAKEN FROM ASSUMING THE EAST LINE OF FRACTIONAL LOT & TO BE 55-18.00'W

NOTE : ROADWAY EASMENT ESTABLISHED + AGREED UPON IN MAC REC. VOL. 4. P6 884 HOCKING CO. RECORDERS OFFICE

00 285. RAUGL 16 ±0.67 ACRES Fle CARL EVAUS ET. AL 183-440, 129-268 Port T. GEORGE F. S-6044 NO. 6044

ONVILLE 1397.598


N 51- 27-20

ORHULE 21-13

Approved - Mathematically Hocking County Engineer's office By 711 ft Date 8 4-89

PLAT PREPARED FROM A SURVEY MADE ON AUG. 244 1989 BY

OHIO PROFESSIONAL SURVEYOR



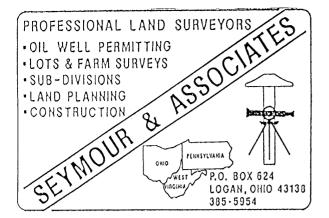


NORTHEAST CORNER OF FRACTONAL LOFG, SECTION B, T-14-N R-17-W

ARTAUR R. 4 MARTHA WALLACE

0.582°

145-475



Description of survey for Harold Baker

Being the tract of land in the name of Harold and Dorothy Baker as recorded in Deed Book 194 at page 526, Hocking County Recorder's Office, said tract being situated in Fractional Lot 6 in Section 8, T14N, R16W, Falls Township, Hocking County, State of Ohio, and more particularly described as follows:

Beginning at a 3/4" iron pipe found on the east line of Fractional Lot 6 from which the northeast corner of said fractional lot bears North 5° 18' East a distance of 1332.04 feet;

Thence with the east line of said fractional lot, South 5° 18' West, passing through a 1/2" iron pipe found at 30.19 feet, going a total distance of 285.98 feet to a railroad spike found in the center of County Road No. 3;

Thence leaving the east line of said fractional lot and with the center of said roadthe following three courses: [1]North 42° 47' 51" West a distance of 63.18 feet to a railroad spike found, [2]North 43° 31' 47" West a distance of 84.57 feet to a P.K. nail set, and [3]North 45° 56' 38" West a distance of 77.14 feet to a P.K. nail set;

Thence leaving the center of said road, North 45° 46' 25" East a distance of 113.95 feet to a 3/4" iron pipe found;

Thence North 51° 27' 20" West a distance of 14.11 feet to a 5/8" iron pin with a plastic identification cap set;

Thence North 51° 04' 37" East a distance of 91.27 feet to a 5/8" iron pin with a plastic identification cap set;

Thence South 82° East a distance of 26.00 feet to a 5/8" iron pin with a plastic identification cap set;

Thence South 40° 10' East a distance of 24.20 feet to the place of beginning, containing 0.67 acre, more or less, subject to the right of way of County Road No. 3 and the roadway easements as recorded in Miscellaneous Records Book 4 at page 884.

The bearings used in the above described tract were derived from assuming the east line of Fractional Lot 6 to be South 5° 18' West.

The above described tract was surveyed by George F. Seymour, Ohio Registered Surveyor No. 6044, August 2, 1989.

Approved - Mathematically coking County Engineer's office


mine 41215336 • X te or نور. الأور 8 n GEORGE F SEYMOUR S-6044 RVEYO

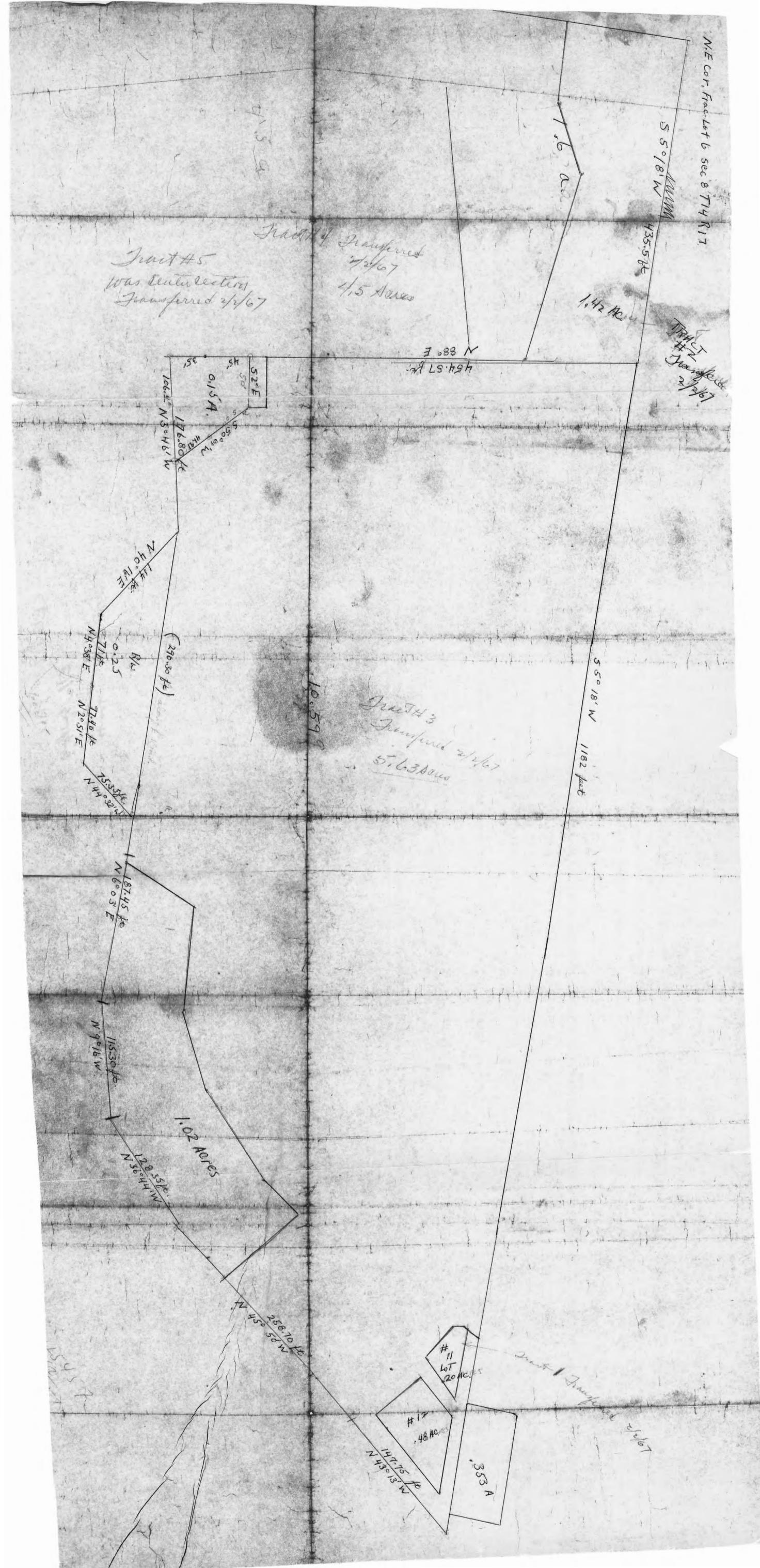
roin Preice, hancester 654-9833 Nº Cor 124 12 .-July in mar Surres 24 1:5.07 WEST 210.0 1.114 0.00 T He. 5 58 EKE 0.10 AG NCCAY 178 03 E 20.10 As A 16 11 5.55 5 A less and WEST 180.0 FLAM Stading Malting Asing -For CALL EVANCE D Exist, Class

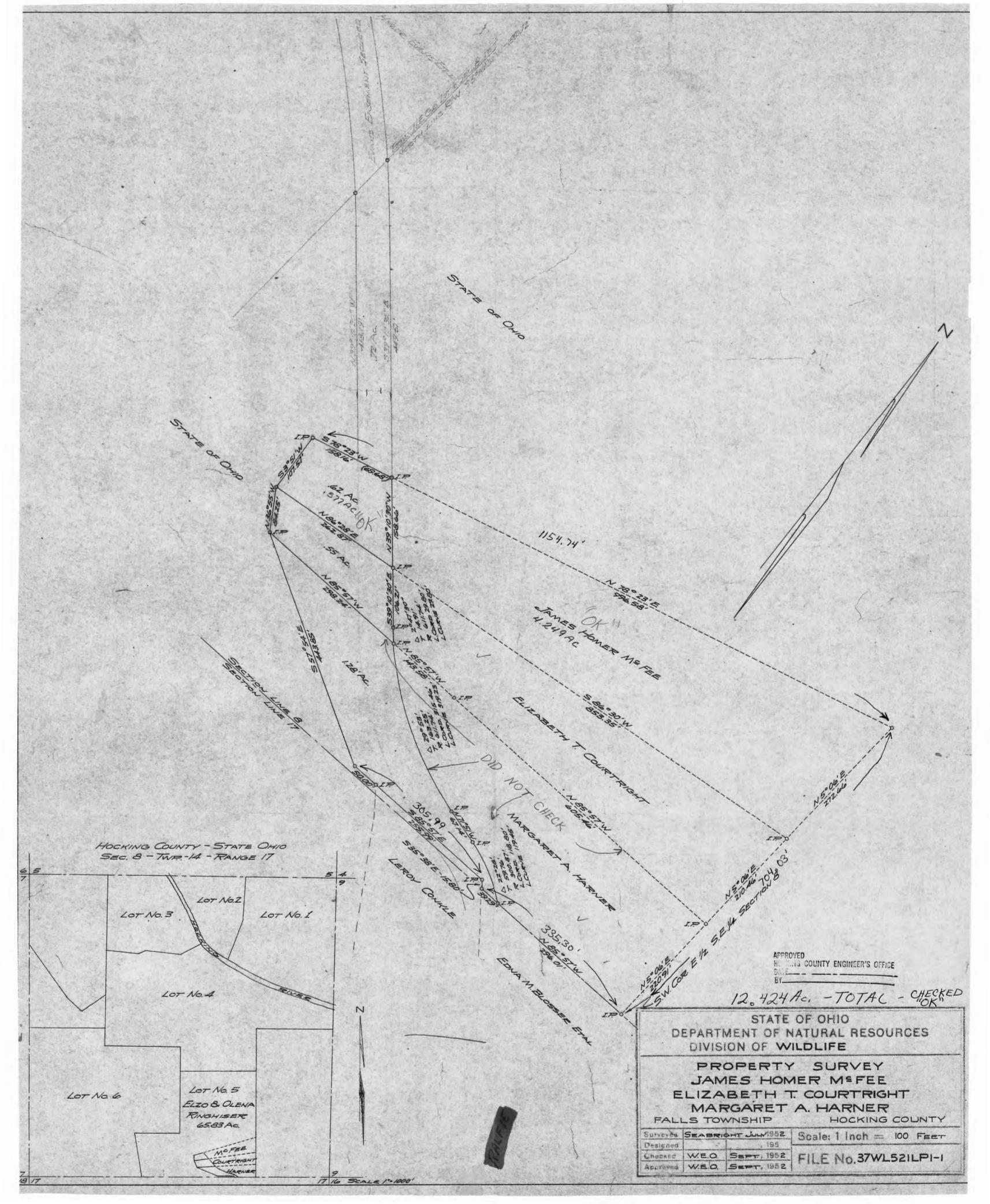
-MXL L-VANS - LIKENIEN, U E. Boing a part of the South Fast of (HONIER) CARL Exaits, 10:5 acre brown in Free Kit No 6, Action 8 (T. 14 - R.17) Falls Jurp Hocking County, Okis and described as follows -685° feet from an from put South 5 Deg 18 Million Avid 10,9+ all That Thence West, 180.0 feet B and Iron Pin, the ME Corner 2 old Nob Lot, the those of Beguinner; Thence Worth 58 Dag 48'Thin West 108.32 feet to an Iron Pen in Center of 15' Roadway; Thenee Morth 2.7' Areg 09'Min West; 79.25 feet to an Iron Pin also in center 2 Road; Thence to Morth Rodway, Morth 78° Deg 03'Min East, 109. 19 fest to a point in Center of North Roadway; House South 3" Day 25 Min. West, 51. Bopert to & pourt also in center of Predway; Thence Touth 7 Day 28 Min East 30? Jeet to a point in Conter of Road; Thenes South 23 Deg 14 Min East, 52? feet to a point in Center of Roadway; Thence South 33° Day 17 Min, Eart, 20.21 jeep, to a paint in Center of Road & place of Bequinney. A Pontenneg in Old 0.20t of an asia Mara on leves And + succept all sejecting Right of Ways. They Dead - Jol - Page - Hooking County Records Description by Alexand aller Suro No 25.82 AZ. CLOSURE : 0°01 North 1.21 Mr Mara this is taken from East -1.48 Computer this the Best I Can do Elenn & allen TRAV . SNorth . 1.21 oct poster

FAUS B CARLEVANS BREMENOHID V "B" Boung a part of the South Part of (Honner) Carl Evous, 10.5 de tract in Frace Lot 6 Dection 8 (T. 14 - R. 17) Fail's Township, Hoeking County Olic, Sul Described an follows .-Commencing at a point South 5 Day 18 Min Ha 502.0, frem an Iron Pin, The N.E. Carner of How Evon 10.5 al brook; Thence West 210.0 feel to a point, the NE Corner of Let to be described; Therea South 25 Deg 36 Min West 40, 8 feet to a pour in Center of 15 foot, roadway; hense South 78° Dag 03'Min West 100,65 feet to and Iron Pen in Center of Radiosed formed Theuse Morth 1° Day 16 Min East, 101.86. feet to an Dron for in center of So. Rook way, Swith 68 Key 1.5 Min, East, 120,04 to a point in Canter of Rood (north) and the place Degunning & Contouring in all 0, 35 talres Mareo Louis Nove & except all scienting Right of Ways. Prev Dead Vol _ Toge __ Hocking Co. Recardo ok Descreption by Glenn a allen Surv no 2582

•







PART OF FRACTIONAL LOT 5, SITUATED IN SECTION 8. TIAN, RITW, FALLS TOWNSHIP, HOCKING COUNTY, OHIO. 2479 I.P.(F) STATE OF ONIO PARKING LOT N 78-23'E 996.10' I.A.(S) JAMES MCFEE 296.50 4.2479 ACRES SET AN IRON FIN ON THE N.W. 0 CORNER OF THE 4.2499 ACK. TRACT. FOUND AN MO PIN WHICH DEARS N #8" 34 03"E .37' OF THE CORMER PIN THIS ERON PAN BEARS \$5"06 W . 46' OF THE S.E. CORNER OF STATE OF LOD D ROBERT KESSLER THE 4.2979 ACRE TRACT ONIO 852.77' 34° 30' N HARRY ROGGLES Dr. P. (S) S.E. CORNER OF FRACTIONAL LOTS THE .60 ACRE TRACT SOLD TO THE STATE OF CHIO OFF OF IN SECTION B THE WEET END OF THE ORIGINAL TRACT MAS AN ERROR OF . DY764 ' NORTH + SOUTH AND 1.1274 EAST AND WEST. TIYN, RITW SECTION LINE SECTION B I HERE BY CERTIFY THAT THIS PLAT IS A TRUE AND CORRECT REPRESENTATION OF AN ACTUAL SURVEY OF THE PREMISES SHOWN HEREON. UNDER MY DIRECT SUPERVISION, I FURTHER CERTIFY THAT THERE ARE NO ENCROACHMENTS EITHER WAY ACROSS ANY BOMMEDARY EXCEPT AS ENDWIN HERE ON 147 1 1 1 K 四至1000世间美 REGISTERED SURVEYOR NO. 6044 國共主法司当 1"=100' GEORGE F. SEYMOUR MD ASSC. RO. BOX 26. LOGAN, OHO SURVEY MADE AT THE REQUEST OF JAMES ACFEE APPROVED TO ESTABLISH THE HELT SW. CORNERS 385-4349 HOCKING COUNTY ENGINEER'S OFFICE SURVEY OF MEFLE THACT IN SEC.8. FAME

WARRANTY DEED, short form, with lease of dower --- No. 22

Survey Know All Men by These Presents

That James Homer McFee and Helen R. McFee, his wife

> Lancaster, of

Fairfield

County, Ohio, in consideration of One Dollar (\$1.00) and other good and valuable consideration

No hes been examined and the

ter has complied with Section 4.4 a

d Code County Augu

UC- Din

40.

PEI 1

in hand paid by Rowan D. Labrador and Rosario M. Labrador them to

whose address is 991 Marla Avenue, Logan, Ohio 43138

hereby Grant, Bargain Sell and Convey

Rowan D. Labrador and Rosario M. Labrador to the said

their heirs

and assigns forever, the following described Real Estate,⁽¹⁾

Situate in the Township of Falls, County of Hocking and State of Ohio, and being a part of Fractional Lot 5, situated in Section 8, Township 14 North, Range 17 West, and more particularly described as follows:

do

Beginning at a point on the east line of Fractional Lot 5, from which the southeast corner of Fractional Lot 5 bears south 5° 06' west a distance of 431.37 feet, and also said beginning point being referenced by an iron pin which bears south 5° 06. west a distance of .46 feet; thence leaving the east line of Fractional Lot 5 south 86° 30' west a distance of 852.77 feet to an iron pin set on the easterly right-of-way line of County Road 3; thence along said right-of-way line north 39° 10' 30" west a distance of 158.74 feet to an iron pin, said iron pin being referenced by another iron pin which bears north 48° 36' 03" east a distance of .37 feet; thence leaving said right-of-way line north 78° 23' east, passing through an iron pin set at 296.50 feet, going a total distance of 996.10 feet to an iron pin found to be on the east line of Fractional Lot 5; thence along said east line south 5° 06' west a distance of 272.66

feet to the place of beginning, containing 4.2479 acres, more or less. The above described tract was surveyed by George F. Seymour, Registered Surveyor No. 6044, September 6, 1976.

For prior reference, see deed recorded in Volume 91, page 176, Deed Records of Hocking County, Ohio.

IN MOFERRED

DCT 251976 354

INDERS A. MYERS UNING COUNTY AUDITOR

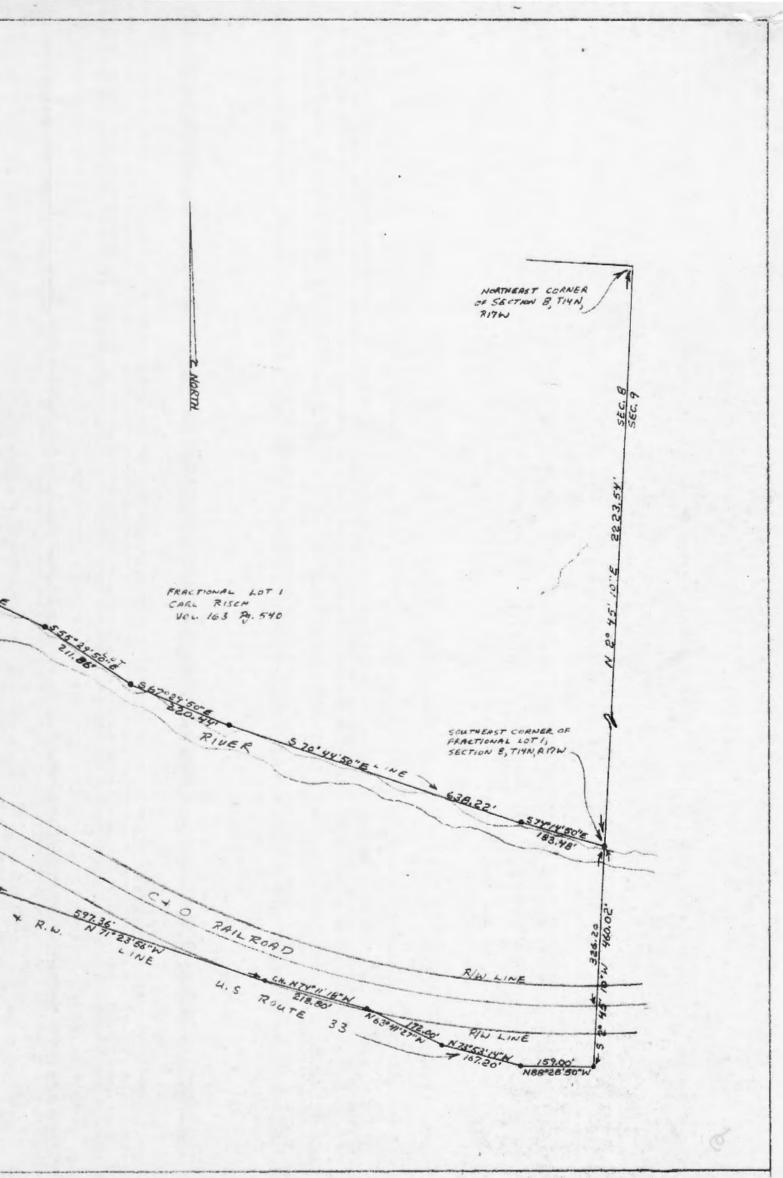
and all the Estate, Right, Title and Interest of the said grantors in and to said premises; To have and to hold the same, with all the privileges and appurtenances thereunto belonging, to said grantees their

heirs and assigns forever. And the said James Homer McFee and Helen R. McFee

dohereby Covenant and Warrant that the title so conveyed is Clear, Free and Unincumbered, and that they will Defend the same against all lawful claims of all persons whomsoever. Except all taxes due and payable after the date of this conveyance, which the Grantees herein assume and agree to pay.

((1) Include reference to volume and page of next preceding recorded instrument through which grantor claims title. (R.C. § 319.20.)

1º 26 06 E OLD ER FRACTIONAL LOTS ROBER RING Vol. 155 B.655 - 27 1.78 25° 44:50-E FRACTIONAL X 47 49 19 19 19 588° 48' 48' E 745.85 45.8377 ACRES N 73 52 25" W PRIL RORD - L.A. + R.W. LINE Stratice 4.5. Route 33 AX 50° 57 10" AT \$25.22 PART OF FRACTIONAL LOT 4, SITUATE IN SECTION 8, TIAN, RITW, FALLS TOWNSHIP, HOCKING COUNTY, OHIO N 72* 47' 41" W 902.34 3.7 I HEREBY CERTIFY THAT AN ACTUAL SURVEY WAS MADE UNDER MY SUPERVISION OF THE PREMISES SHOWN HEREON ON THE 30 TH DAY OF OCTOBER 1977; THAT THE PLAT IS A CORRECT REPRESENTATION OF THE PREMISES AS DETERMINED BY SAID SURVEY 103 3403 7. \$1. 7563 4 8 意动在中国之 12 1 42 7 7 7 7 8 A eymon NO. 6044 REGISTERED SURVEYOR APPROVED FOR TRANSFER DATE 11-2-17 GEORGE F. SEYMOUR + ASSOCIATES P.O. BOX 26 LOGAN OHIO 43138 614-385-4349 SURVEY FOR MR. KING 10-30-77



GEORGE F. SEYMOUR & ASSOCIATES Engineering, Surveying & Mapping Service Logan, Ohio 43138 urvey

Phone: 614/385-4349

45.8377A

folder

Description of Survey for John King

P. O. Box 26

Being a part of Fractional Lot 4, situate in Section 8, TI4N, RI7W, Falls Township, Hocking County, State of Ohio, and more particularly described as follows:

Beginning at a point on the east line of Section 8, T14N, R17W, at the southeast corner of Fractional Lot 1 from which the northeast corner of said section bears North 2° 45' 10" East a distance of 2223.54 feet;

Thence with the east line of said section, South 2° 45' 10" West, crossing the center of the C.&O. Railroad right of way at 326.20 feet, going a total distance of 460.02 feet to a point;

Thence leaving the east line of said section, North 88° 28' 50" Nest a distance of 159.00 feet to a point on the northerly right of way line of U.S. Route 33;

Thence with the right of way line of U.S. Route 33 the following eight courses:

(1) North 73° 53' 14" West a distance of 167.20 feet to a point,
(2) North 63° 41' 27" West a distance of 172.00 feet to a point on the

southerly right of way line of the C.&O. Railroad;

(3) With a curve to the right on the C.&O. Railroad right of way having a radius of 1959.86 feet a chord of North 74° 11' 18" West a distance of 218.80 feet to a point,

(4) Leaving the railroad right of way and continuing with the U.S. Route 33 right of way, North 71° 23' 56" West a distance of 597.36 feet to a point,

(5) North 72° 47' 41" West a distance of 902.34 feet to a point,

(6) North 60° 51' 10" West a distance of 805.97 feet to a point,

(7) North 73° 52' 25" West a distance of 482.55 feet to a point, and

(8) North 42° 49' 19" West, a distance of 389.61 feet to a point;

Thence leaving said U.S. Route 33 right of way and with the north line of Fractional Lot 4, South 88° 48' 48" East a distance of 745.85 feet to an 18" blazed oak tree corner;

Thence North 71° 26' 06" East, crossing the center of the C.&O. Railroad, right of way at 274.78 feet, and passing through an existing iron pin at 542.10 feet, going a total distance of 762.21 feet to a point on the southerly line of Fractional Lot 2;

Thence with the southerly line of Fractional Lot 2, South 41° 14° 50" East a distance of 162.92 feet to a point;

GEORGE F. SEYMOUR & ASSOCIATES Engineering, Surveying & Mapping Service Logan, Ohio 43138

Phone: 614/385-4349

Description of Survey for John King (continued) Thence South 25° 44' 50" East a distance of 226.38 feet to the southwest corner of Fractional Lot 1;

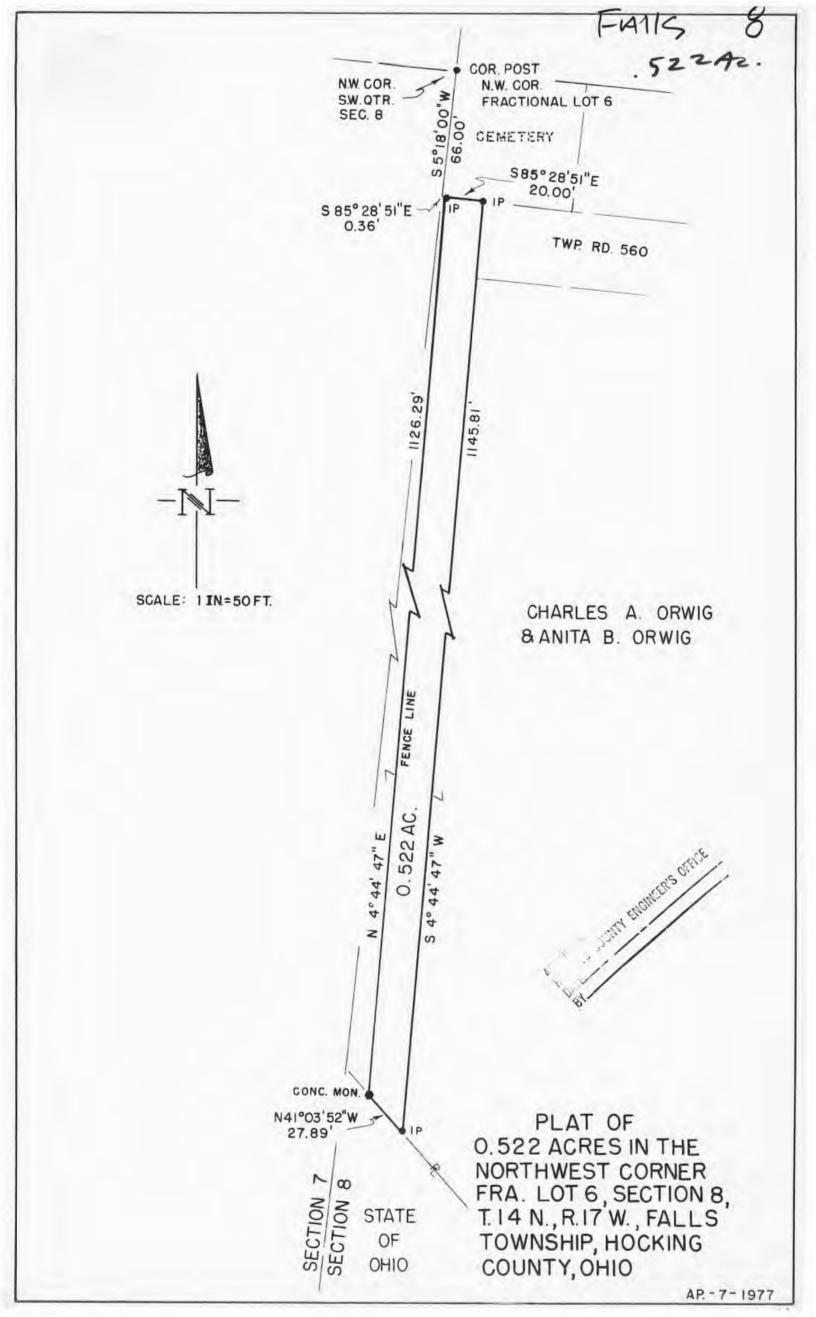
Thence with the southerly line of Fractional Lot 1 the following seven courses:

(1) South 39° 14' 50" East a distance of 141.24 feet to a point,
(2) South 62° 14' 50" East a distance of 426.36 feet to a point,
(3) South 64° 59' 50" East a distance of 297.00 feet to a point,
(4) South 55° 29' 50" East a distance of 211.86 feet to a point,
(5) South 67° 29' 50" East a distance of 220.44 feet to a point,
(6) South 70° 44' 50" East a distance of 638.22 feet to a point, and
(7) South 74° 14' 50" East a distance of 183.48 feet to the place of beginning, containing 45.8377 acres, more or less, subject to the right of way of the C.&O. Railroad.

The above described tract was surveyed by George F. Seymour, Ohio Registered Surveyor No. 6044, October 30, 1977.

APPROVED FOR TRANSFER BY HOCKING TRANSFER ACHENGINEER'S OFFICE

P. O. Box 26



and the reaction with release of dower -- No. 22 Mar

I HE W. II. ANDERSON COMPANY LAW PUBLISHERS, CINCINNATI, OHIO 4520

Know All Men by These Presents

That CHARLES A. ORWIG and ANITA B. ORWIG, husband and wife

of

County, Ohio,

XXXXXX

in consideration of Two Thousand Two Hundred Fifty Dollars (\$2,250.00)

Fountain Square, Columbus, Ohio

to them in hand paid by the State of Ohio, Department of Natural Resources

whose address is

hereby Grant, Bargain Sell and Convey

43224

to the said State of Ohio, Department of Natural Resources

its successors

and assigns forever, the following described Real Estate,"

Situated in the Northwest corner of Fractional Lot 6, Section 8, Township 14 North, Range 17 West, Falls Township, Hocking County, State of Ohio, and being described as follows:

Beginning at a corner post, said point being the Northwest corner of said Fractional Lot 6 and also the Northwest corner of the Southwest Quarter of said Section 8; thence South 5° 18' 00" West, along said Section line, a distance of 66.00 feet to a point; thence South 85? 28' 51" East, a distance of 0.36 feet to an iron pipe, the true place of beginning; thence South 85° 28' 51" East, a distance of 20.00 feet to an iron pipe; thence South 4° 44' 47" West, a distance of 1145.81 feet to an iron pipe, said point being on the Grantors' southerly property line; thence North 41° 03' 52" West along the Grantors' southerly property line, a distance of 27.89 feet to a concrete monument, said point being on a North-South fence line; thence North 4° 44' 47" East along said fence line, a distance of 1126.29 feet to the place of beginning, containing 0.522 acres, more or less.

Surveyed by William R. Garner April 7, 1977, Surveyor No. 5610

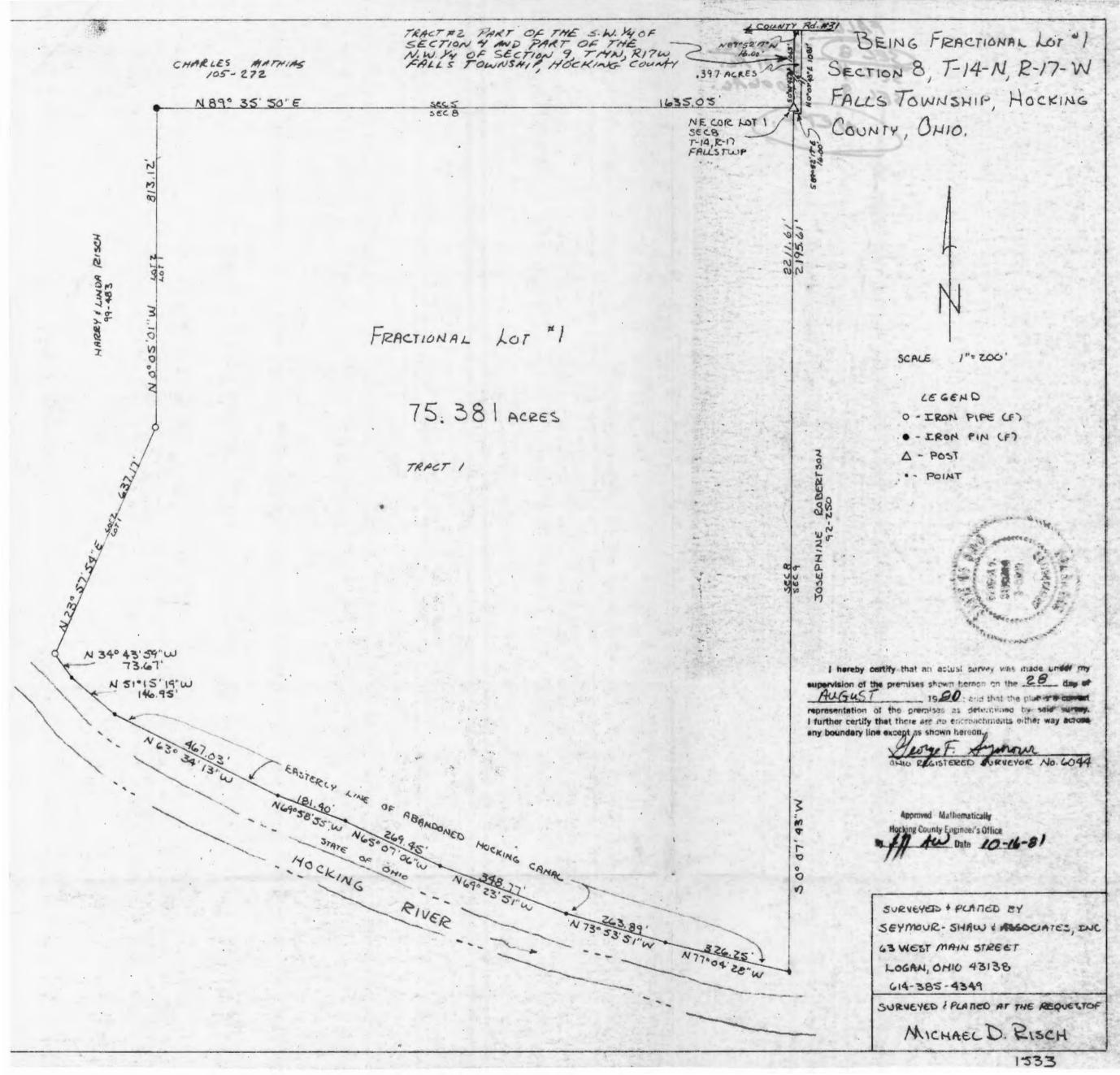
LAST TRANSFER DEED RECORD: Volume 119, Page 233.

end all the Estate, Right, Title and Interest of the said grantors in and to said premises; To have and to hold the same, with all the privileges and appurtenances thereunto belonging, to said grantee ,

its successors webs and assigns forever. And the said GRANTORS

 $d\phi$

hereby Covenant and Warrant that the title so conveyed is Clear, Free and Unin-



Seymour-Shaw & Associates, Inc.

Consulting Engineers & Surveyors

WILLIAM R. SHAW, P.E., P.S. GEORGE F. SEYMOUR, P.S. PHONE 614 - 385-4349 615 WALHONDING AVE.

Description of Survey for Michael Risch

Tract 1:

Being that tract of land transferred to Michael Risch as recorded in Deed Book 163 at page 540, Hocking County Recorder's Office, known as Fractional Lot 1 in Section 8, T14N, R17W, Falls Township, Hocking County, State of Ohio, and more particularly described as follows:

Beginning at a post found on the northeast corner of Fractional Lot 1 in Section 8, T14N, R17W;

Thence with the east line of Section 8, South 0° 07' 43" West a distance of 2211.61 feet to a point on the northeasterly right of way line of the abandoned Hocking Canal;

Thence leaving said section line of with said right of way line the following eight courses:

(1)North 77° 04' 28" West a distance of 326.25 feet to a point,
(2)North 73° 53' 51" West a distance of 263.89 feet to a point,
(3)North 69° 23' 51" West a distance of 348.77 feet to a point,
(4)North 65° 07' 06" West a distance of 269.45 feet to a point,
(5)North 69° 58' 55" West a distance of 181.40 feet to a point,
(6)North 63° 34' 13" West a distance of 467.03 feet to a point,
(7)North 51° 15' 19" West a distance of 146.95 feet to a point, and
(8)North 34° 43' 59" West a distance of 73.67 feet to an iron pipe found on the west line of Fractional Lot 1;

Thence with the west line of Fractional Lot 1, North 23° 57' 54" East a distance of 637.17 feet to an iron pipe found;

Thence continuing with said lot line, North 0° 05' 01" West a distance of 813.12 feet to an iron pin found on the north line of Section 8;

Thence with the north line of said section, North 89° 35' 50" East a distance of 1635.05 feet to the place of beginning, containing 75.381 acres, more or less.

The above described tract was surveyed by George F. Seymour, Ohio Pegistered Surveyor No. 6044, August 28, 1980₉

Approved Mathematically Harring County Engineer's Offica BENTEN Data 10-16-8

Seymour-Shaw & Associates, Inc.

Consulting Engineers & Surveyors

WILLIAM R. SHAW, P.E., P.S. GEORGE F. SEYMOUR, P.S. PHONE 614 - 385-4349 615 WALHONDING AVE. LOGAN, OHIO 43138

Description of Survey for Michael Risch

Tract 2:

Being that tract of land transferred to Michael Risch as recorded in Deed Book 163 at page 540, Hocking County Recorder's Office, situated in the southwest quarter of Section 4 and the northwest quarter of Section 9, T14N, R17W, Falls Township, Hocking County, State of Ohio, and more particularly described as follows:

Beginning at the northeast corner of Fractional Lot 1 in Section 8, ~14N, R17W;

Thence with the east line of Section 8, South 0° 07' 43" West a distance of 16.00 feet to a point;

Thence South 89° 52' 17" East a distance of 16.00 feet to a point;

"hence North 0° 07' 43" East a distance of 1081.00 feet to a point in the center of County Road 31; North

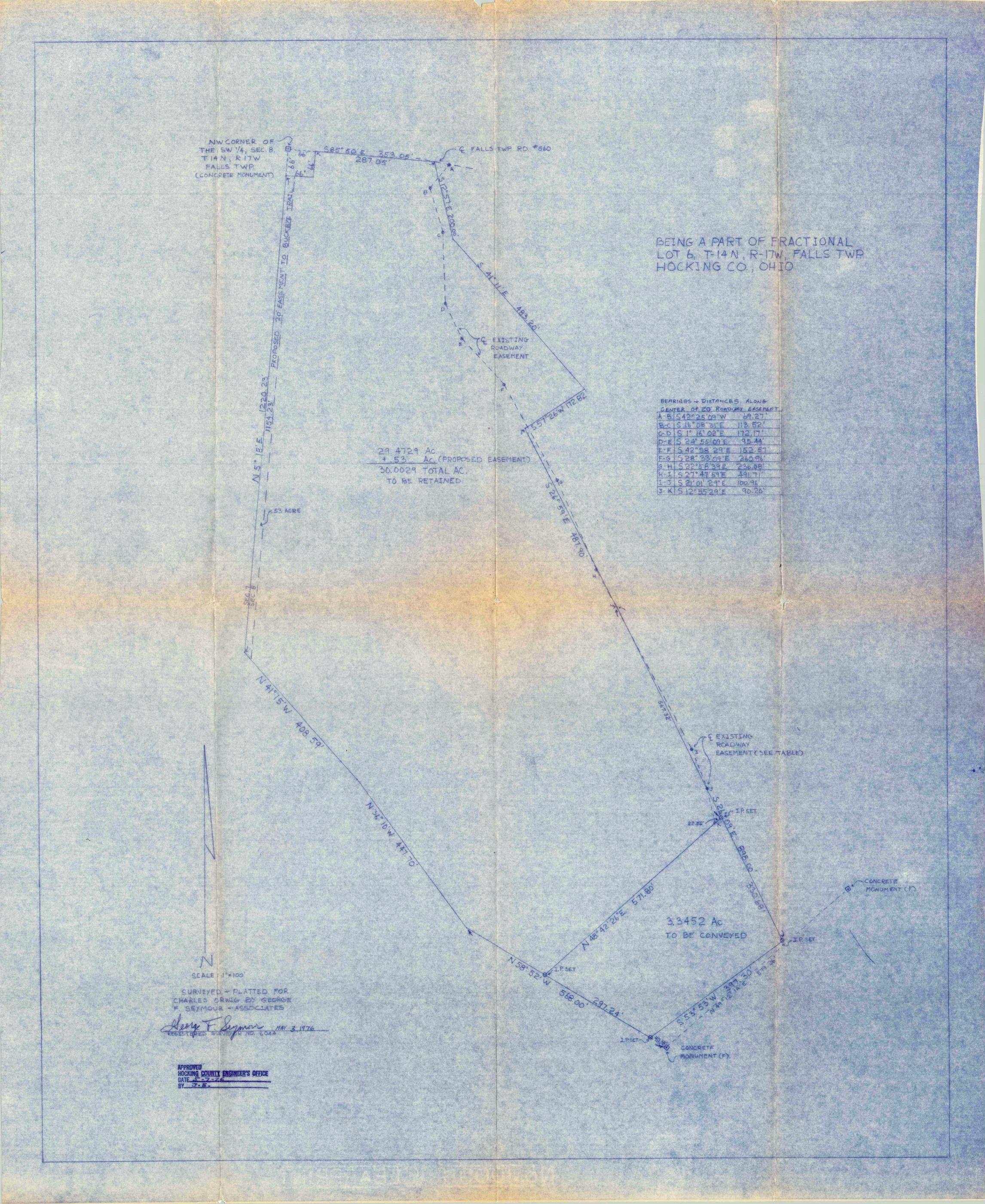
Thence with the center of said road, South 89° 52' 17" West a distance of 16.00 feet to a point on the east line of Section 5;

Thence with the east line of Section 5, South 0° 07' 43" West a distance of 1065.00 feet to the place of beginning, containing .006 acre in Section 9 and .391 acre in Section 4 making a total of .397 acre, more or less.

The above described tract was surveyed by George F. Seymour, Ohio Registered Surveyor No. 6044, August 28, 1980.

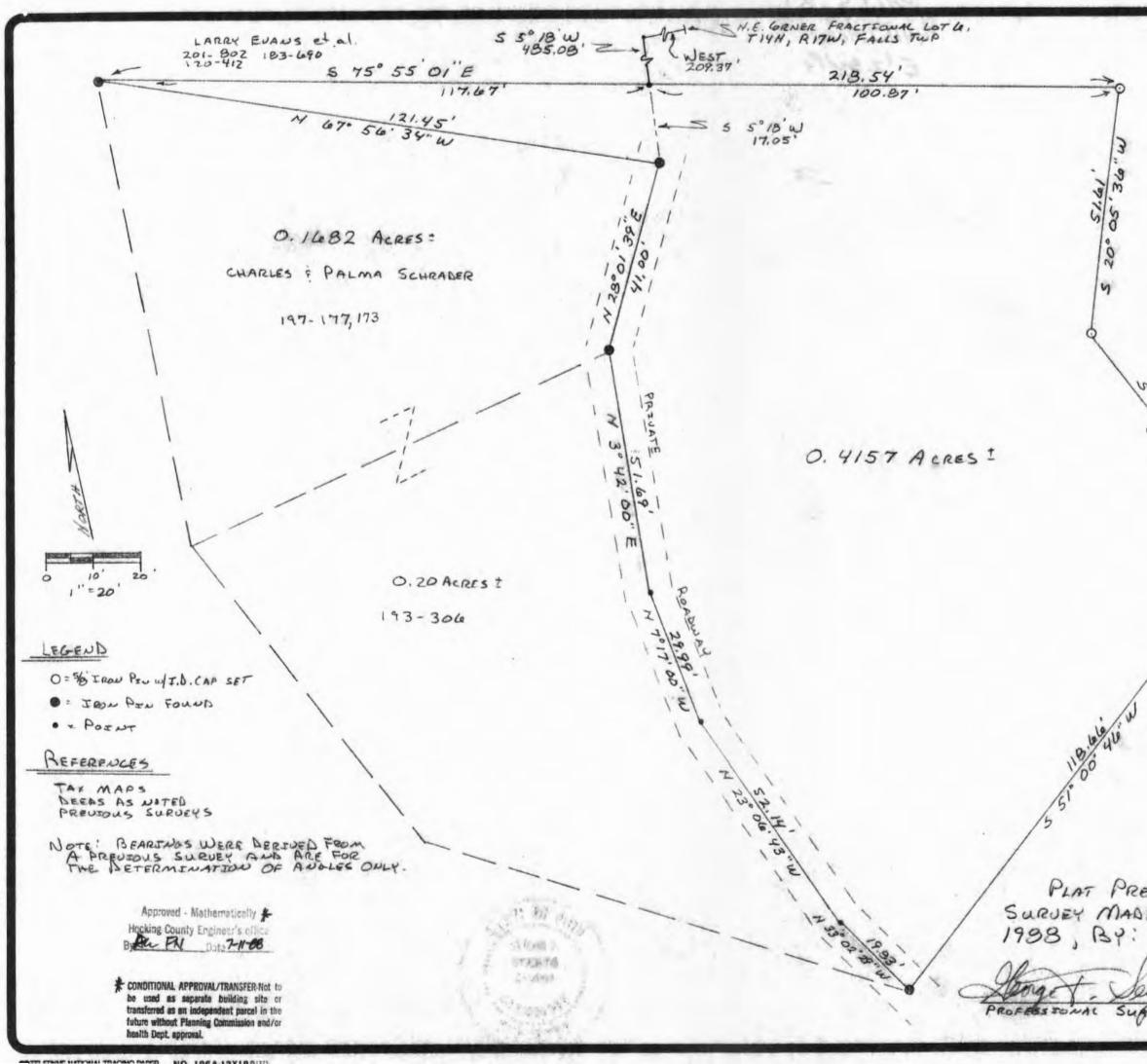
Very F. Segmen

Approved - Mathematically ocking County Engineer's Office 31 Em-FAL Date 10-16-81



Traut Variou M.E. Con. FRAC LIOT 6. HOMER EVANS Et. al. 1000/ 10.5 AC 6 2 * 24 E 86 81 27.45 5-HIO 10 313 01 0.12 3106 CUTH 51 Z 0 21.0 30 5 0.13 0.20 TWP ALLS SCALE 1"= 50' 30 JURY. OCT. 13 " 28, 1959 Glem a allen Reg Sorv # 2582

Soci 8 Thalle Y.E CAR. FRAC isor 6. HOMER EVANS Et. al. 410 10.5 AC 0 m 0 51 24 5 8 27.45 - 5 () 10 10 10 0.12 3106 SCUTH 57.90 Z 82.0 Nº NC 30 51 30 11 0.13 0.20 TWP ALLSNG 0 100 si 125 SCALE 1"= 50' JURY. OLT. 13 14 28, 1959 Glem a. allen Reg Sors 2582 0 0084



REVISIONS BY 8 S 0 ALL 0 11 212-412 NAC (m-11-120-120-478 IC. Ed. 5 4 N7 3 0 201-Q 11-0 3 20 ~ PARI 8,7 10 HOCKING BERNO A SECTON 9 DRAWN CHECKED DATE PLAT PREPARED FROM A SCALE SURVEY MADE ON JUNE 29th, 1938, BY: JOB NO. SHEET PROFESSIONAL SURVEYOR NO. 6044 SHEETS

Description of Survey for Charles Schrader

Being a part of a tract of land last transferred to Larry Evans et. al. as recorded in Deed Book 201 at page 802, Hocking County Recorder's Office, said tract being a part of Fractional Lot 6 situated in Section 8, T-14-N, R-17-W, Falls Township, Hocking County, State of Ohio, and being more particularly described as follows:

Beginning at an iron pin found in a private roadway at the northeast corner of a 0.1682 acre tract recorded in Deed Book 197 at pages 177 and **/73**, the northeast corner of Fractional Lot 6 bears North 5° 18' 00" East a distance of 502.13 feet and East a distance of 209.37 feet;

Thence with the north line of said 0.1682 acre tract, North 67° 56' 34" West a distance of 121.45 feet to an iron pin found;

Thence South 75° 55' 01" East a distance of 218.54 feet to a 5/8" iron pin with I.D. cap set;

Thence South 20° 05' 36" West a distance of 51.61 feet to a 5/8" iron pin with I.D. cap set;

Thence South 24° 07' 41" East a distance of 56.32 feet to a 5/8" iron pin with I.D. cap set;


Thence South 51° 00' 46" West a distance of 118.66 feet to an iron pin found in a private roadway at the southeast corner of a 0.20 acre tract recorded in Deed Book 193 at page 306;

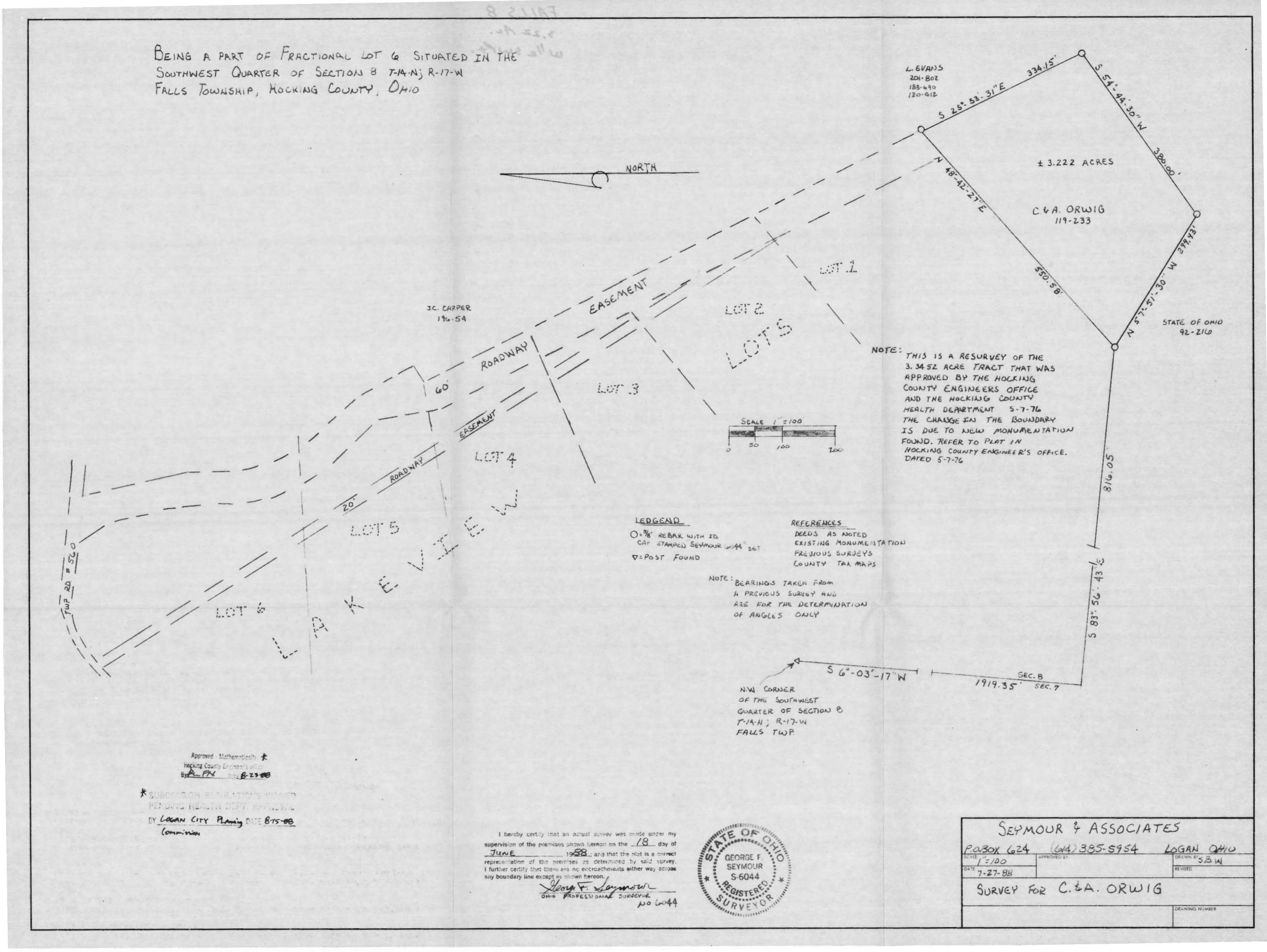
Thence with the east line of said 0.20 acre tract, the following four courses: 1) North 33° 02' 29" West a distance of 19.83 feet to a point, 2) North 23° 06' 43" West a distance of 52.14 feet to a point, 3) North 7° 17' 00" West a distance of 29.99 feet to a point, and 4) North 3° 42' 00" East a distance of 51.69 feet to an iron pin found at the northeast corner of said 0.20 acre tract;

Thence North 28° 01' 39" East a distance of 41.00 feet to the place of beginning, containing 0.4157 acres, more or less, subject to all legal easements of record.

The bearings used were derived from a previous survey and are for the determination of angles only.

The above description was prepared from a survey made on June 28th, 1988, by George F. Seymour, Ohio Professional Surveyor No. 6044.





SEYMOUR and ASSOCIATES PROFESSIONAL LAND SURVEYORS P.O. Box 624 Logan, Ohio 43138 614-385-5954

STATE of OHIO COMMONWEALTH of PENNSYLVANIA STATE of WEST VIRGINIA

Description of Survey for Charles Orwig

Being a part of the tract of land in the name of Charles and Anita Orwig as recorded in Deed Book 119 at page 233, Hocking County Recorder's Office, said tract being situated in Fractional Lot 6 in the Southwest quarter of Section 8, T14N, R17W, Falls Township, Hocking County, State of Ohio, and more particularly described as follows:

Beginning, for reference, at a post marking the northwest corner of the southwest quarter of Section 8, Tl4N, Rl7W;

Thence with the west line of Section 8, South 6° 03' 17" West a distance of 1919.35 feet to a point;

Thence leaving said section line, South 83° 56' 43" East a distance of 816.05 feet to a 5/8" re-bar with a plastic identification cap set for the principal place of beginning;

Thence North 48° 42' 27'' East a distance of 550.58 feet to a 5/8'' re-bar with a plastic identification cap set;

Thence South 25° 53' 31" East a distance of 334.15 feet to a 5/8" re-bar with a plastic identification cap set;

Thence South 54° 44' 30'' West a distance of 380.00 feet to a 5/8'' re-bar with a plastic identification cap set;

Thence North 57° 51' 30" West a distance of 2.94.43 feet to the principal place of beginning, containing 3.222 acres, more or less, subject to all easements of record.

The bearings used in the above described tract were derived from a previous survey and are for the determination of angles only.

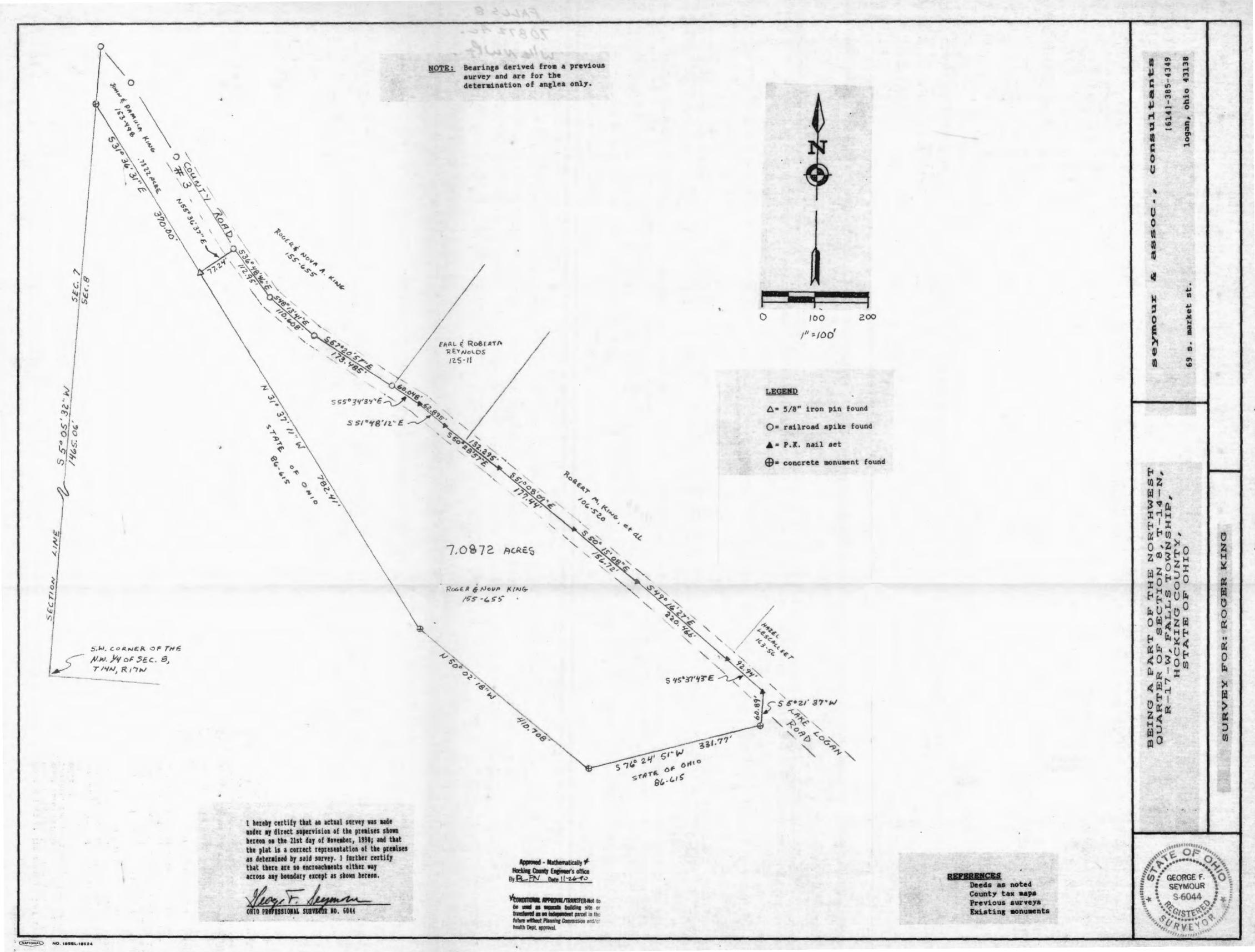
The above described tract was suveyed by George F. Seymour, Ohio and a Registered Surveyor No. 6044, June 17, 1988.

leonges Agmour

Approved - Mathematically * Hocking County Light And By R.F.K. Dit **B-23-BB**

★SUBDIVISION REGULATIONS WAIVED PENDING HEALTH DEPT. APPROVAL

BY Logan City PLAnning DATE B-15-08 (omminision



Being a part of the tract of land in the name of Roger and Nova A. King as recorded in Deed Book 155 at page 655, Hocking County Recorder's Office, said tract being situated in the northwest quarter of Section 8, T14N, R17W, Falls Township, Hocking County, State of Ohio, and more particularly described as follows:

Beginning, for reference, at a concrete monument found on the west line of Section 8, T14N, R17W, from which the southwest corner of the northwest quarter of Section 8 bears South 5 degrees 05 minutes 32 seconds West a distance of 1465.06 feet (by a previous deed).

Thence leaving the west line of Section 8 and along the southwesterly line of a 0.7322 acre tract as recorded in Deed Book 153 at page 498, South 31 degrees 36 minutes 31 seconds East a distance of 370.00 feet to a 5/8" iron pin found on the most southerly corner of said tract said corner being the principal place of beginning of the tract herein described;

Thence along the southeasterly line of said 0.7322 acre tract, North 55 degrees 36 minutes 37 seconds East a distance of 77.24 feet to a railroad spike found in the center of County Road #3;

Thence along the center of County Road #3 the following ten courses:

- [1] South 36 degrees 48 minutes 46 seconds East a distance of 112.95 feet to a railroad spike found,
- [2] South 48 degrees 13 minutes 41 seconds East a distance of 110.608 feet to a railroad spike found,
- [3] South 57 degrees 20 minutes 57 seconds East a distance of 173.485 feet to a

P.K. nail set, P.K. nail set, [6] South 51 degrees 48 minutes 12 seconds East a distance of 62.895 feet to a P.K. nail set, [6] South 50 degrees 28 minutes 57 seconds East a distance of 132.295 feet to a P.K. nail set, [7] South 51 degrees 08 minutes 09 seconds East a distance of 177.44 feet to a P.K. nail set, [8] South 50 degrees 15 minutes 08 seconds East a distance of 156.72 feet to a P.K. nail set, [9] South 49 degrees 16 minutes 27 seconds East a distance of 220.466 feet to a P.K. nail set, and [10] South 45 degrees 27 minutes 17 minutes 18 for the set of 10 minutes 19 minutes 10 minutes 10

- - [10] South 45 degrees 37 minutes 43 seconds East a distance of 92.94 feet to a P.K. nail set;

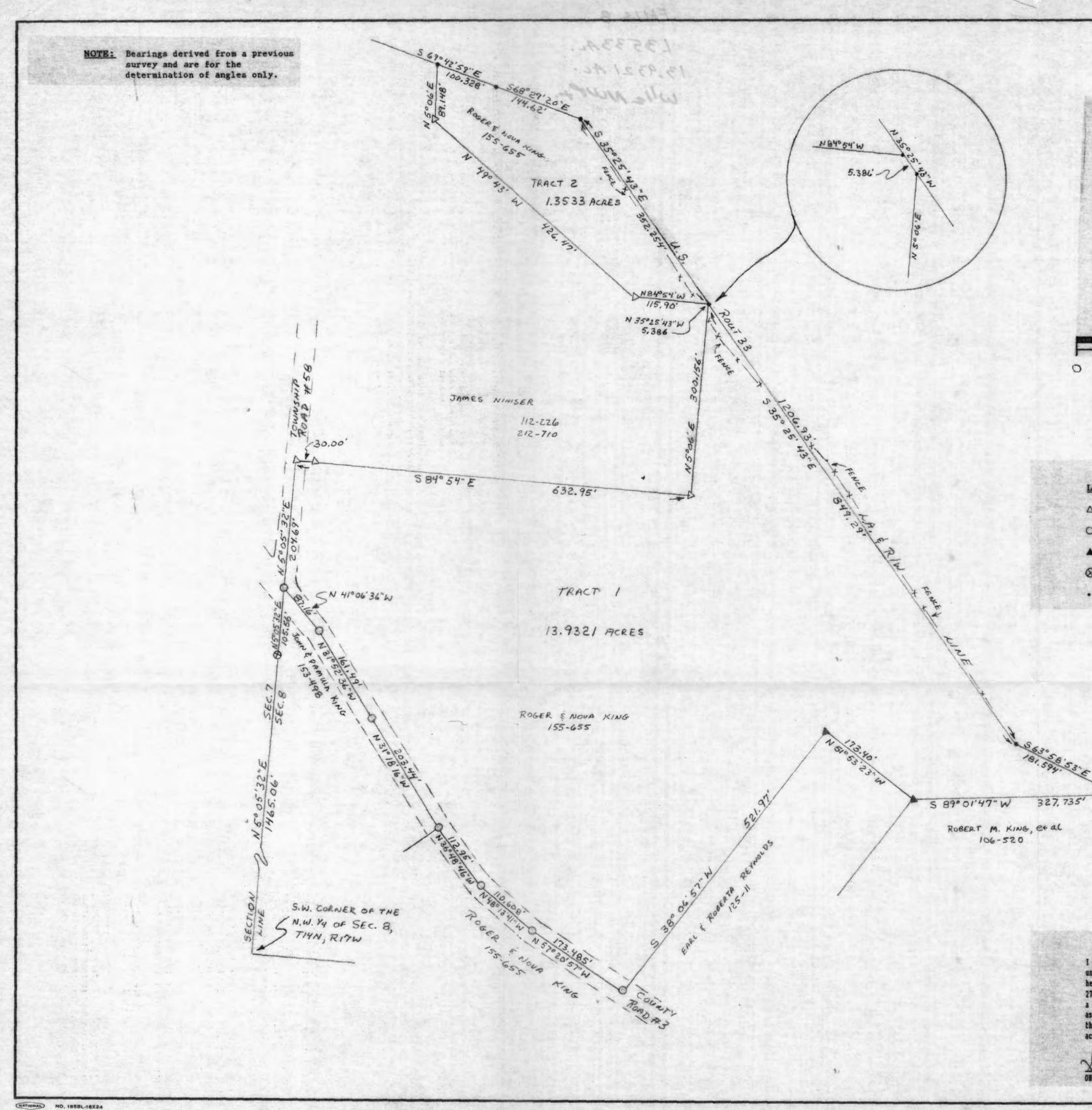
Thence leaving the center of said road and along the property line of the State of Ohio as recorded in deed book 86 at page 615 the following four courses: [1] South 5 degrees 21 minutes 37 seconds West a distance of 60.89 feet to a concrete monument found,

- [2] South 76 degrees 24 minutes 51 seconds West a distance of 331.77 feet to a concrete monument found,
- [3] North 50 degrees 02 minutes 18 seconds West a distance of 410.708 feet to a concrete monument found, and
- [4] North 31 degrees 37 minutes 11 seconds West a distance of 782.41 feet to the principal place of beginning, containing 7.0872 acres, more or less, subject to the right of way of County Road #3 and all easements of record.

The bearings used in the above described tract were derived from a previous survey and are for the determination of angles only.

The above described tract was surveyed by George F. Seymour, Ohio Professional Surveyor No. 6044, November 21, 1990.

Approved - Mathematically Hocking County Engineer's office hyle_FN_Date 11-26-90





LEGEND Δ = iron pin found O = railroad spike found A = 3" iron pipe found Ø= concrete monument found · = point

REFERENCES Deeds as noted County tax maps Previous surveys Existing monuments

327, 735' ROBERT M. KING, et al

Approved - Mathematically * Hocking County Engineer's office By A R Date 11-30-90 * TEART 2: EXISTING TEACT

I hereby certify that an actual survey was made under my direct supervision of the premises shown hereon on the 6th day of October 1973 and on the 27th day of November, 1990; and that the plat is a correct representation of the premises as determined by said surveys. I further certify that there are no encroachments either way across any boundary except as shown hereon.

yet. Degmon OBIO PROFESSIONAL SURVEYOR NO. 5044

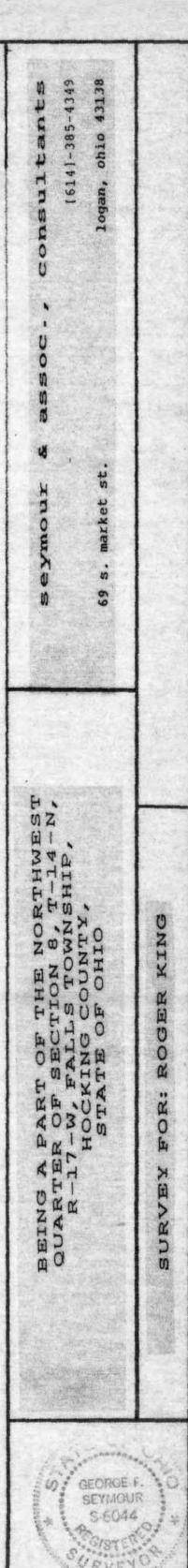


EXHIBIT "B"

Being a part of the tract of land in the name of Roger and Nova A. King as recorded in Deed Book 155 at page 655, Hocking County Recorder's Office, said tract being situated in the northwest quarter of Section 8, T14N, R17W, Falls Township, Hocking County, State of Ohio, and more particularly described as follows:

Beginning, for reference, the southwest corner of the northwest quarter of Section 8, T14N, R17W;

Thence along the west line of Section 8, North 5 degrees 05 minutes 32 seconds East a distance of 1465.06 feet (by a previous deed) to a concrete monument found:

Thence continuing along the west line of Section 8, North 5 degrees 05 minutes 32 seconds East a distance of 105.56 feet to a railroad spike found in the junction of County Road No. 3 and Township Road no. 58, said railroad spike being the principal place of beginning of the tract herein described;

Thence continuing along the west line of Section 8, North 5 degrees 05 minutes 32 seconds East a distance of 204.69 feet to an iron pin found in Township Road #58 on the southwest corner of a 1.616 acre tract as recorded in Deed Book 112 at page 226 and Deed Book 212 at page 710;

Thence leaving the west line of Section 8 and along the south line of said 1.616 acre tract South 84 degrees 54 minutes East, passing through an iron pin found at 30.00 feet, going a total distance of 632.95 feet to an iron pin found on the southeast corner of a 0.834 acre tract as recorded in Deed Book 112 at page 226 and Deed Book 212 at page 710;

Thence along the east line of said 0.834 acre tract, North 5 degrees 06 minutes East a distance of 300.156 feet to a point on the L.A. & R/W line of U.S. Route #33;

Thence along the L.A. & R/W line of U.S. Route #33 the following two courses: [1] South 35 degrees 25 minutes 43 seconds East a distance of 849.29 feet to a

point, and [2] South 63 degrees 58 minutes 53 seconds East a distance of 181.594 feet to a

point;

Thence leaving said L.A. & R/W line and along the north line of an 8.28 acre tract as recorded in Deed Book 106 at page 520, South 89 degrees 01 minute 47 seconds West a distance of 327.735 feet to a 3" iron pipe found on the northeast corner of a 2.0354 acre tract as recorded in Deed Book 125 at page 11;

Thence along the north line of said 2.0354 acre tract, North 51 degrees 53 minutes 23 seconds West a distance of 173.40 feet to a 3" iron pipe found on the northwest corner of said tract;

Thence along the west line of said 2.0354 acre tract, South 38 degrees 06 minutes 57 seconds West a distance of 521.97 feet to a railroad spike found in the center of County Road #3;

[continued on page 2]

EXHIBIT "B"

[continued from page 1]

Thence along the center of County Road #3 the following six courses:

- North 57 degrees 20 minutes 57 seconds West a distance of 173.485 feet to a railroad spike found,
- [2] North 48 degrees 13 minutes 41 seconds West a distance of 110.608 feet to a railroad spike found,
- [3] North 36 degrees 48 minutes 46 seconds West a distance of 112.95 feet to a railroad spike found,
- [4] North 31 degrees 18 minutes 16 seconds West a distance of 203.44 feet to a railroad spike found,
- [5] North 31 degrees 52 minutes 36 seconds West a distance of 161.49 feet to a railroad spike found, and
- [6] North 41 degrees 06 minutes 36 seconds West a distance of 87.16 feet to the principal place of beginning, containing 13.9321 acres, more or less, subject to the right of way of County Road #3 and Township Road # 58 and all easements of record.

The bearings used in the above described tract were derived from a previous survey and are for the determination of angles only.

The above described tract was surveyed by George F. Seymour, Ohio Professional Surveyor No. 6044, October 6, 1973 and November 27, 1990.

> Approved - Mathematically Hocking County Engineer's office By Par FM Date 11-30-40

PAGE 2 OF 2

EXHIBIT "C"

Being a part of the tract of land in the name of Roger and Nova A. King as recorded in Deed Book 155 at page 655, Hocking County Recorder's Office, said tract being situated in the northwest quarter of Section 8, T14N, R17W, Falls Township, Hocking County, State of Ohio, and more particularly described as follows:

Beginning, for reference, the southwest corner of the northwest quarter of Section 8, T14N, R17W;

Thence along the west line of Section 8, North 5 degrees 05 minutes 32 seconds East a distance of 1465.06 feet (by a previous deed) to a concrete monument found:

Thence continuing along the west line of Section 8, North 5 degrees 05 minutes 32 seconds East a distance of 105.56 feet to a railroad spike found in the junction of County Road No. 3 and Township Road no. 58;

Thence continuing along the west line of Section 8, North 5 degrees 05 minutes 32 seconds East a distance of 204.69 feet to an iron pin found in Township Road No. 58 on the southwest corner of a 1.616 acre tract as recorded in Deed Book 112 at page 226 and Deed Book 212 at page 710;

Thence leaving the west line of Section 8 and along the south line of said 1.616 acre tract South 84 degrees 54 minutes East, passing through an iron pin found at 30.00 feet, going a total distance of 632.95 feet to an iron pin found on the southeast corner of a 0.834 acre tract as recorded in Deed Book 112 at page 226 and Deed Book 212 at page 710;

Thence along the east line of said 0.834 acre tract, North 5 degrees 06 minutes East a distance of 300.156 feet to a point on the L.A. & R/W line of U.S. Route #33;

Thence along the L.A. & R/W line of U.S. Route #33, North 35 degrees 25 minutes 43 seconds West a distance of 5.386 feet to a point, said point being the principal place of beginning of the tract herein described;

Thence leaving said L.A. & R/W line and along the north line of a 0.834 acre tract as recorded in Deed Book 112 at page 226 and Deed Book 212 at page 710, North 84 degrees 54 minutes West a distance of 115.90 feet to an iron pin found on the east corner of a 0.498 acre tract as recorded in Deed Book 112 at page 226 and Deed Book 212 at page 710;

Thence along the north line of said 0.498 acre tract, North 49 degrees 43 minutes West a distance of 426.47 feet to an iron pin found on the southeast corner of a 0.568 acre tract as recorded in Deed Book 110 at page 462 and Deed Book 212 at page 710;

Thence along the east line of said 0.568 acre tract, North 5 degrees 06 minutes East a distance of 89.148 feet to a point on the L.A. & R/W line of U.S. Route #33;

Thence along said L.A. & R/W line the following three courses: [1] South 69 degrees 42 minutes 59 seconds East a distance of 100.328 feet to a point,

[continued on page 2]

EXHIBIT "C"

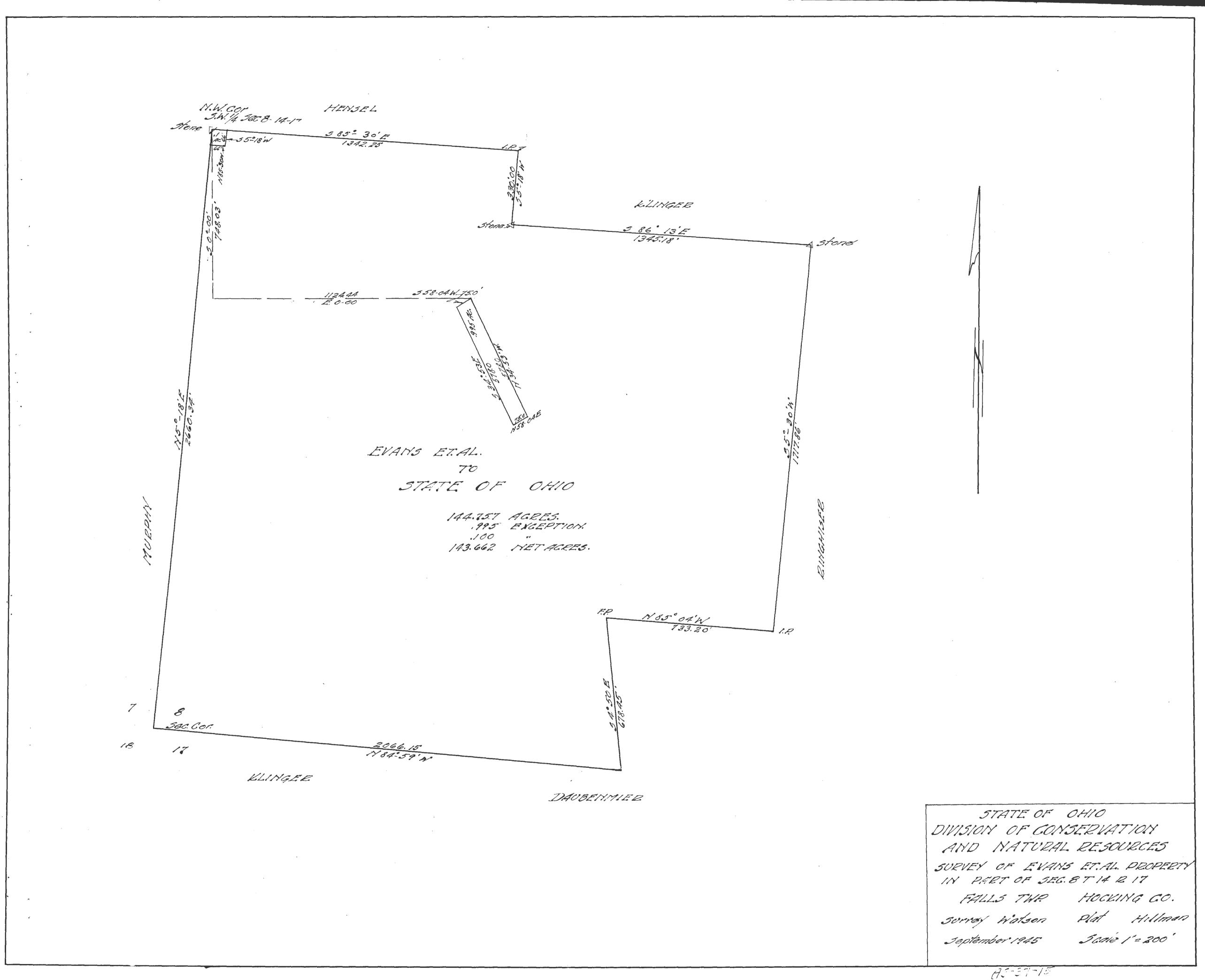
[continued from page 1]

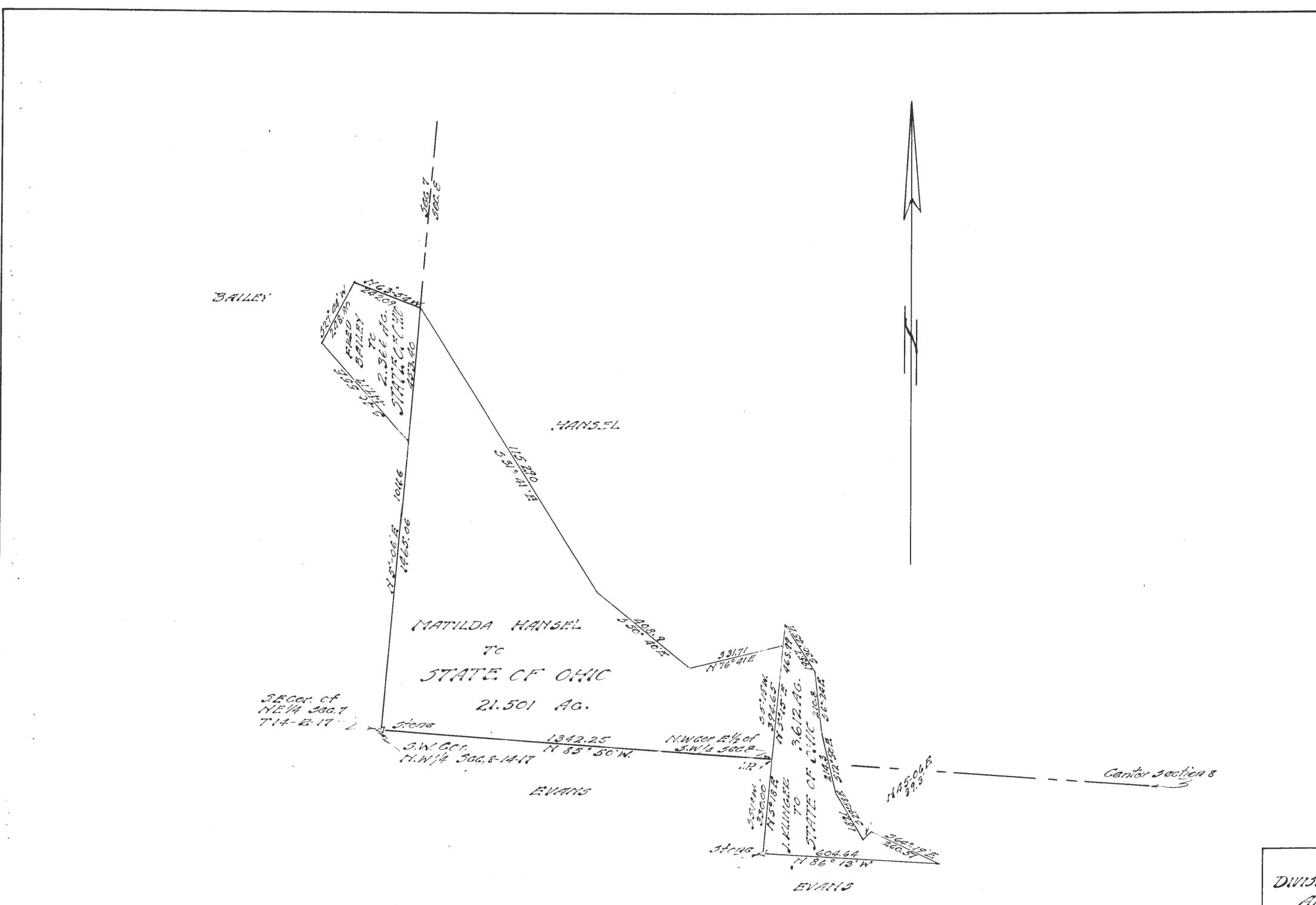
- [2] South 68 degrees 29 minutes 20 seconds East a distance of 144.62 feet to a point, and
- [3] South 35 degrees 25 minutes 43 seconds East a distance of 352.254 feet to principal place of beginning, containing 1.3533 acres, more or less, subject to all easements of record.

The bearings used in the above described tract were derived from a previous survey and are for the determination of angles only.

The above described tract was surveyed by George F. Seymour, Ohio Professional Surveyor No. 6044, October 6, 1973 and November 27, 1990.


> Approved - Mathematically * Hocking County Engineer's office By <u>P. F.N.</u> Date <u>11-30-90</u> * Existing TRACT

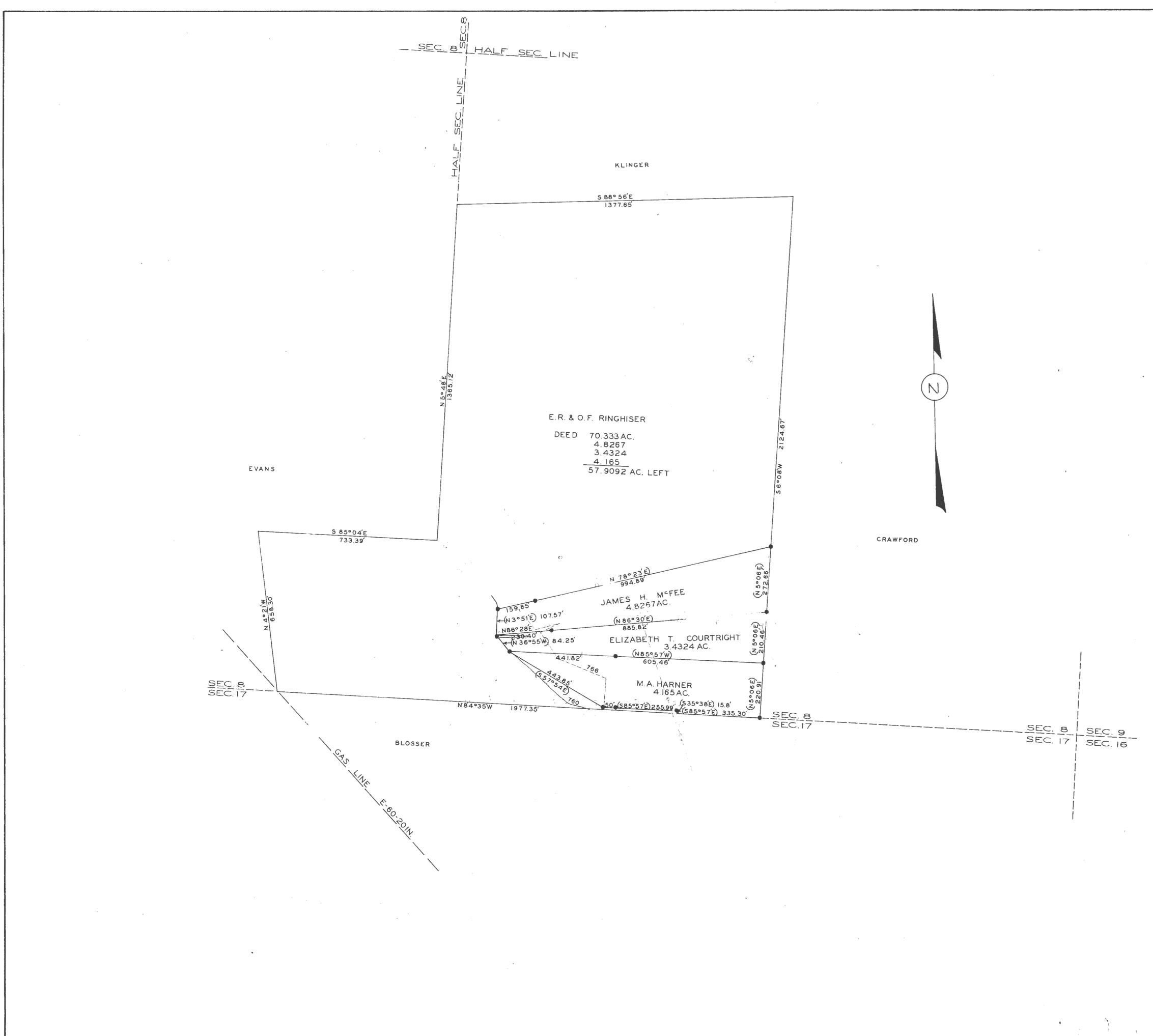




FALLS TWP. Jorran Watson September 1945

A3137 13



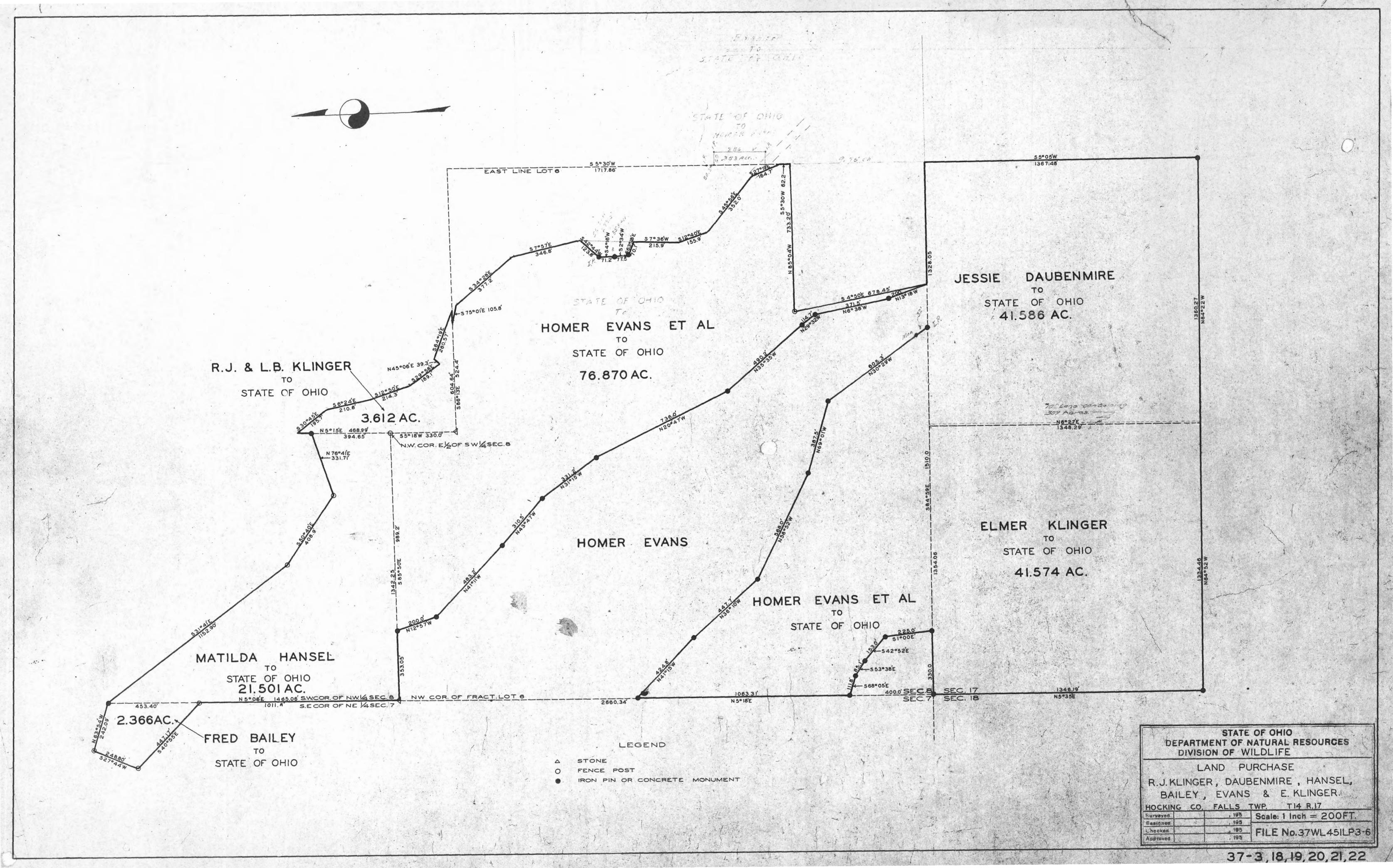


1



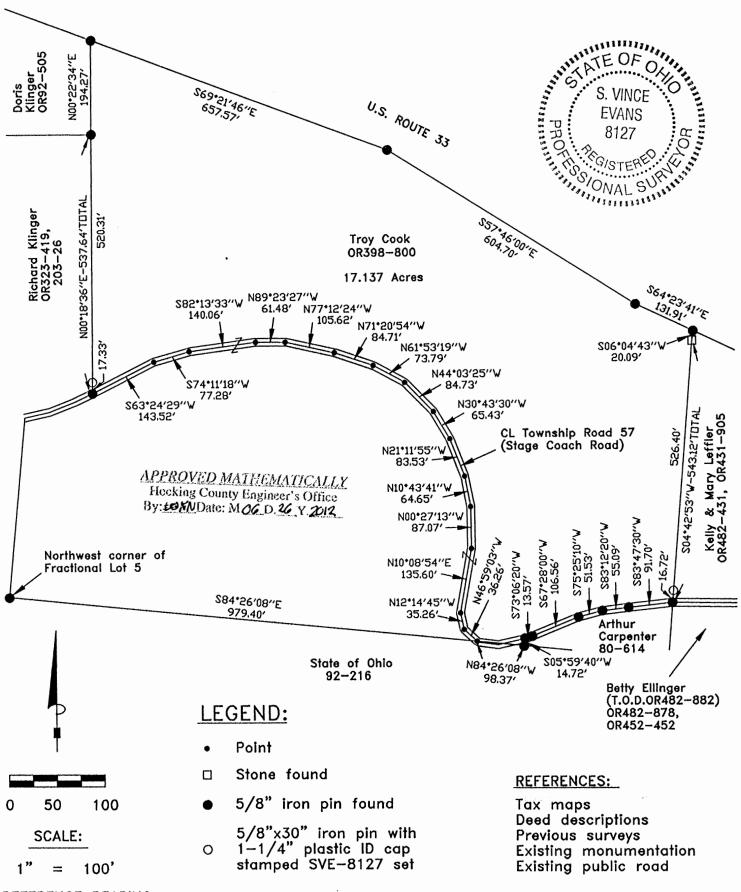
DEPARTMENT OF NATURAL RESOURCES DIVISION OF WILDLIFE						
LAND PURCHASE E.R.& O.F. RINGHISER						
						HOCKING CO. FALLS TWP. T.14 R.17
<u>i gives sat</u> , 105 Scale: 1 inch - 200FT.						
HIDDIOVED . 115 FILE NO.37WL451LP2-6						

.



PLAT OF A 17.137 ACRE TRACT

Situated in Falls Township, Hocking County, Ohio; being part of Fractional Lot 4 and part of the east half of the Southeast quarter of Section 8, Township 14, Range 17.



REFERENCE BEARING:

The north line of Fractional Lot 5 as South 84 degrees 26 minutes 08 seconds East. Bearings are based upon an assumed meridian and are to denote angles only.

CERTIFICATION:

I hereby certify that an actual survey was made under my supervision of the premises shown hereon on the 20th day of June, 2012 and that the plat is a correct representation of the premises as described by said survey.

Registered Surveyor No. 8127

Survey by:

S. Vince Evans Surveying — S. Vince Evans P.S. 8127 64103 Woodgeard Road, Creola, Ohio 45622 Phone (740) 380—3884 FAX (740) 596—5831

SURVEY DESCRIPTION OF A 17.137 ACRE TRACT

Situated in Falls Township, Hocking County, Ohio; being part of Fractional Lot 4 and part of the east half of the Southeast quarter of Section 8, Township 14, Range 17; and being more particularly described as follows:

Being part of a 28.079 acre tract as described in Volume OR398, Page 800, to Troy Cook.

Commencing at a 5/8" iron pin found at the Northwest corner of Fractional Lot 5;

Thence with the north line of Fractional Lot 5, South 84 degrees 26 minutes 08 seconds East a distance of 979.40 feet to a Point in the centerline of Township Road 57 (Stage Coach Road) and being the point of **Beginning** of the tract of land to be described;

Thence with the centerline of Township Road 57 (Stage Coach Road), the following bearings and distances:

1) North 46 degrees 59 minutes 03 seconds West a distance of 36.26 feet to a Point;

2) North 12 degrees 14 minutes 45 seconds West a distance of 35.26 feet to a Point;

3) North 10 degrees 08 minutes 54 seconds East a distance of 135.60 feet to a Point;

4) North 00 degrees 27 minutes 13 seconds West a distance of 87.07 feet to a Point;

5) North 10 degrees 43 minutes 41 seconds West a distance of 64.65 feet to a Point;

6) North 21 degrees 11 minutes 55 seconds West a distance of 83.53 feet to a Point;

7) North 30 degrees 43 minutes 30 seconds West a distance of 65.43 feet to a Point;8) North 44 degrees 03 minutes 25 seconds West a distance of 84.73 feet to a Point;

9) North 61 degrees 53 minutes 19 seconds West a distance of 73.79 feet to a Point;

10) North 71 degrees 20 minutes 54 seconds West a distance of 84.71 feet to a Point;

11) North 77 degrees 12 minutes 24 seconds West a distance of 105.62 feet to a Point;

12) North 89 degrees 23 minutes 27 seconds West a distance of 61.48 feet to a Point;

13) South 82 degrees 13 minutes 33 seconds West a distance of 140.06 feet to a Point;

14) South 74 degrees 11 minutes 18 seconds West a distance of 77.28 feet to a Point;

15) South 63 degrees 24 minutes 29 seconds West a distance of 143.52 feet to a 5/8" iron pin found; Thence leaving the centerline of Township Road 57 (Stage Coach Road), North 00 degrees 18 minutes 36 seconds East a distance of 537.64 feet to a 5/8" iron pin found, passing a 5/8" iron pin set at a distance of 17.33 feet;

Thence North 00 degrees 22 minutes 34 seconds East a distance of 194.27 feet to a 5/8" iron pin found on the south line of U.S. Route 33;

Thence with the south line of U.S. Route 33, South 69 degrees 21 minutes 46 seconds East a distance of 657.57 feet to a 5/8" iron pin found;

Thence with the south line of U.S. Route 33, South 57 degrees 46 minutes 00 seconds East a distance of 604.70 feet to a 5/8" iron pin found;

Thence with the south line of U.S. Route 33, South 64 degrees 23 minutes 41 seconds East a distance of 131.91 feet to a 5/8" iron pin found;

Thence leaving the south line of U.S. Route 33, South 06 degrees 04 minutes 43 seconds West a distance of 20.09 feet to a Stone found;

Thence South 04 degrees 42 minutes 53 seconds West a distance of 543.12 feet to a 5/8" iron pin found in the centerline of Township Road 57 (Stage Coach Road), passing a 5/8" iron pin set at a distance of 526.40 feet;

Thence with the centerline of Township Road 57 (Stage Coach Road), the following bearings and distances:

1) South 83 degrees 47 minutes 30 seconds West a distance of 91.70 feet to a 5/8" iron pin found;

2) South 83 degrees 12 minutes 20 seconds West a distance of 55.09 feet to a 5/8" iron pin found;

3) South 75 degrees 25 minutes 10 seconds West a distance of 51.53 feet to a 5/8" iron pin found;
4) South 67 degrees 28 minutes 00 seconds West a distance of 106.56 feet to a 5/8" iron pin found;

5) South 73 degrees 06 minutes 00 seconds West a distance of 100.50 feet to a 5/8" from pin found; Thence leaving the centerline of Township Road 57 (Stage Coach Road), South 05 degrees 59 minutes 40 seconds West a distance of 14.72 feet to a 5/8" iron pin found on the north line of Fractional Lot 5;

Thence with the north line of Fractional Lot 5, North 84 degrees 26 minutes 08 seconds West a distance of 98.37 feet to the point of beginning and containing 17.137 acres, more or less, subject to any public or private easements of record.

The above 17.137 acre survey was based upon information obtained from tax maps, deed descriptions, previous surveys, existing monumentation, and an existing public road. The reference bearing for this survey is the north line of Fractional Lot 5 as South 84 degrees 26 minutes 08 seconds East. Bearings are based upon an assumed meridian and are to denote angles only.

All iron pins set by this survey are 5/8" by 30" and are capped by a 1-1/4" plastic identification cap stamped "SVE-8127".

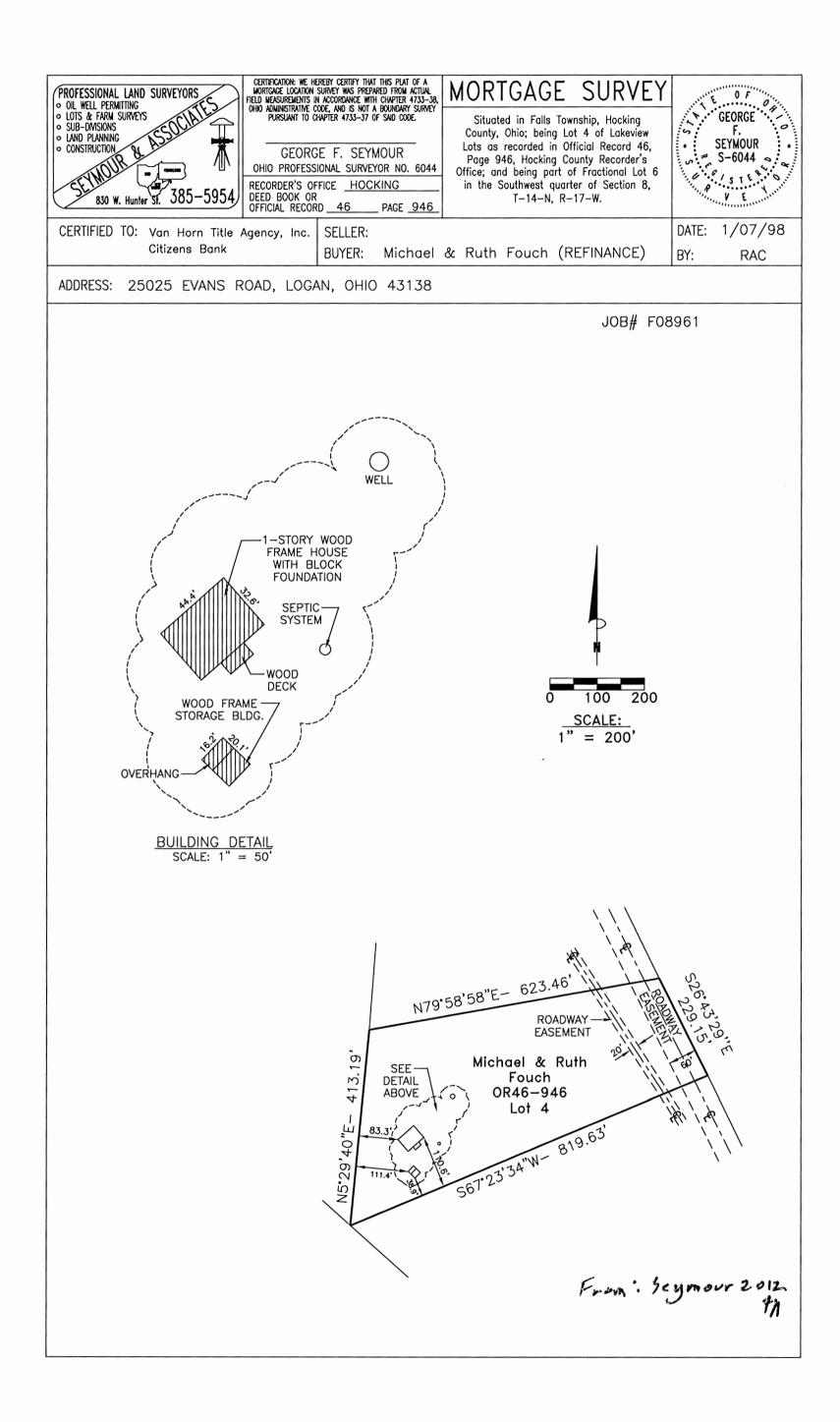
The above described property was surveyed by S. Vince Evans, Ohio Registered Surveyor No. 8127, on June 20, 2012.

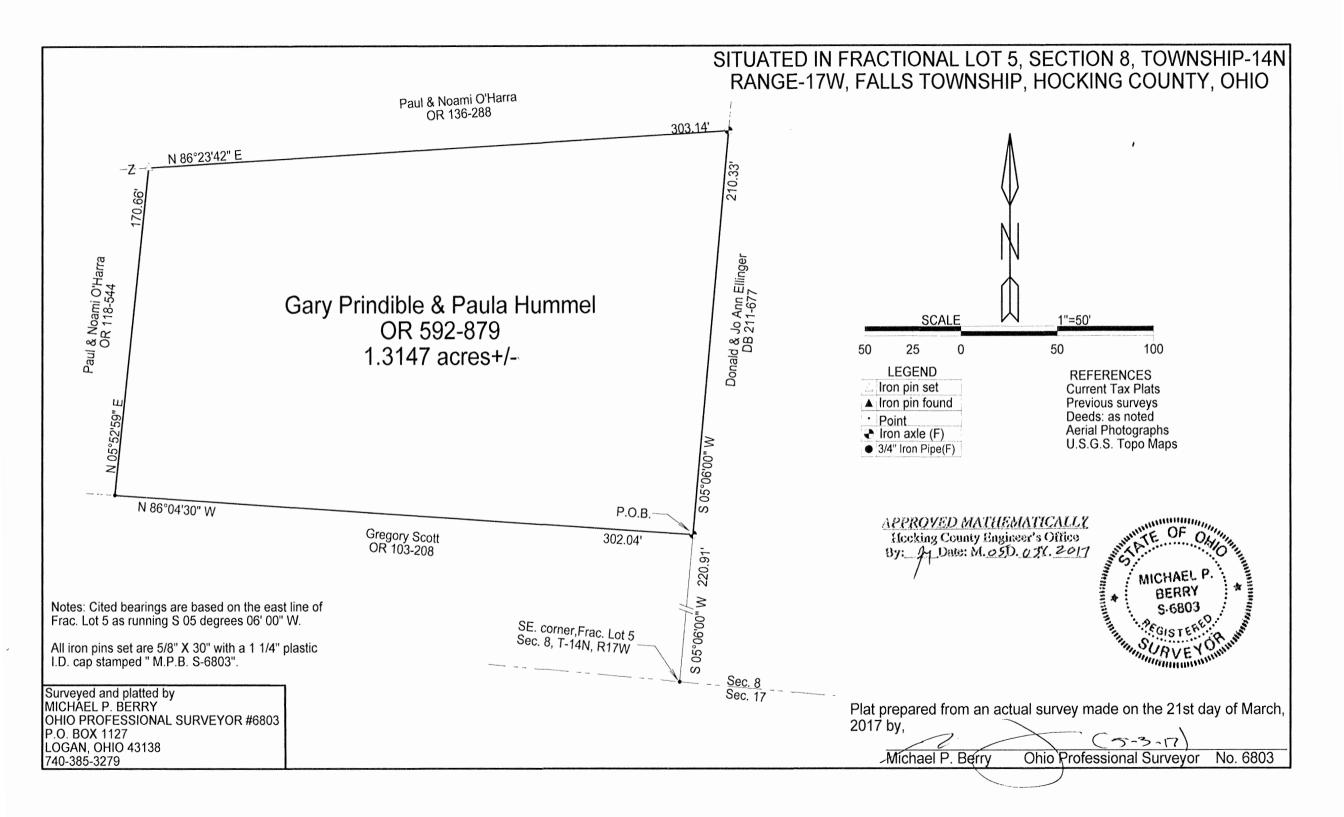
5 115 hrp . S. Vince Evans, P. S. 8127

Survey by: S. Vince Evans Surveying S. Vince Evans, P. S. 8127 64103 Woodgeard Road Creola, Ohio 45622 Phone (740) 380-3884 FAX (740) 596-5831



APPROVED MATHEMATICALLY Hocking County Engineer's Office By: FN Date: M C6 D. 26 Y. 2012





DESCRIPTION OF SURVEY FOR PAULA HUMMEL AND GARY PRINDIBLE

Being the tract of land described in Vol. 592, Pg. 879, Hocking County Official Records, situated in Frac. Lot No. 5 of Sec. 8, Falls Twp., T-14N, R-17W, Hocking County, Ohio, and being more particularly described as follows:

Beginning at an iron axle found on the SE corner of the 3.4324 Ac. tract one of said O.R. Vol. 592, Pg. 879, said axle being referenced by the SE corner of said Frac. Lot 5 which bears, by previous survey, S 5 degrees 06' 00" W a distance of 220.91 ft.;

Thence, with the south line of said 3.4324 Ac. tract, N 86 degrees 04' 30" W a distance of 302.04 ft. to a $\frac{3}{4}$ " iron pipe found on the SE corner of the 1.50 Ac. tract described as exception two said O.R. 592, Pg. 879;

Thence, with east line of said 1.50 Ac. tract and along a boundary line as agreed to in Misc. Vol. 4, Pg. 163, N 5 degrees 52' 59" E a distance of 170.66 ft. to an iron pin set on the north line of the previously cited 3.4324 Ac. tract;

Thence, with said north line N 86 degrees 23' 42" E a distance of 303.14 ft. to an iron axle found on the east line of Frac. Lot No. 5;

Thence, with said east line, S 5 degrees 06' 00" W a distance of 210.33 ft. to the place of beginning, containing 1.3147 acres, more or less, and being subject to all valid easements.

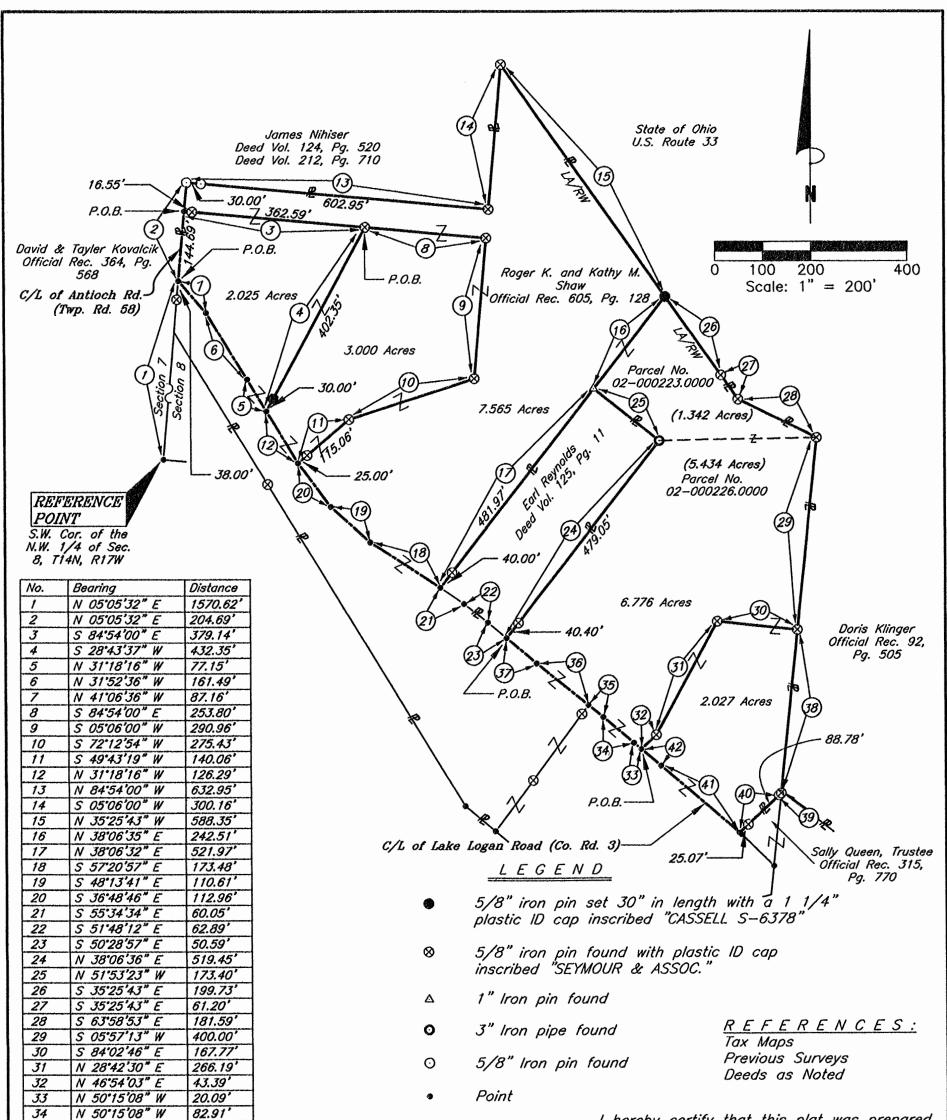
Cited bearings are based on the east line of Frac. Lot 5 as running S 5 degrees 06' 00" W. All iron pins described as being set are 5/8" X 30" with a 1 ¼" plastic I.D. cap stamped "M.P.B. S-6803".

The above description is the result of an actual survey made by Michael P. Berry, Ohio Registered Surveyor NO. 6803, on March 21, 2017.



CA-19-17 Michael P. Berry #6803

JECKOYED MALHEMATICALLY Hocking County Engineer's Office By: A Date: M.OJD.07,Y.2017



35	N 51'08'09" W	39.89'
36	N 51'06'18" W	137.60'
37	N 50°28'57" W	81.70'
38	S 05'57'13" W	339.88'
39	S 46°42'52" W	6.15'
40	S 46°41'07" W	113.85'
41	N 49°11'54" W	214.73'
42	N 50°15'08" W	53.71'

the determination of angles only.

The bearing system for this plat is based on evidence found on the WEST line of Section 8 and bears N 05" 05' 32" E and is for

NOTE:

APPROVED MATHEMATICALLY Hocking County Engineer's Office 8y: ω\$ Date: M. J. D. J.Y. 2018 I hereby certify that this plat was prepared from an actual field survey of the premises in $\underline{\mathcal{Kov}}$ of 20 $\underline{\mathcal{I}}$ and from existing public records and that said plat correctly shows the limits of the parcel to be conveyed.

This certification was made by me on this 11th day of 112, 2018.

Jalry L. Cassell Ohio Professional Surveyor No. 6378

	PLAT OF SURVEY	^{FOR:} <i>Roger Shaw</i>		CASSELL &
	Situated in the State of Ohio, County of Hocking, Township of Falls, and being parts	BY: Jerry Cassell		ASSOCIATES, LLC
 S-6378	of a parcel of land conveyed to Roger K. and Kathy M. Shaw as recorded in Official Record 605 Page 128 and being further	DATE: Dec. 14, 2017	ST TO THE PARTY	PROFESSIONAL LAND SURVEYING
P. V. E. W. I.	located in the Northwest Quarter of Section 8, Township 14, Range 17.	PROJ. NO.: HO100417	20525 Bueno	v Vista Road Rockbridge, Ohio 43149 (740) 969-0024

Rev. 01/05/18 Rev. 01/11/18

DESCRIPTION OF A 2.025 ACRE PARCEL

Situated in the State of Ohio, County of Hocking, Township of Falls, and being part of a parcel of land conveyed to Roger K. and Kathy M. Shaw (hereinafter referred to as "Grantor") in Official Record 605, Page 128 and further located in the Northwest quarter of Section 8, Township 14, Range 17 and being more particularly described as follows:

<u>Commencing for Reference</u> at a point at the Southwest corner of the Northwest quarter of Section 8, N 05° 05' 32" E along the West line of Section 8 a total distance of 1,570.62 feet (passing a Seymour pin found at 1,532.62 feet) to a point in the center of Lake Logan Road (Co. Rd. 3) and Antioch Road (Twp. Rd. 58), said point being the Southeast property corner of a parcel of land conveyed to David & Tayler Kovalcik as recorded in Official Record 364, Page 568, and the <u>True Point of Beginning</u> for the parcel described herein;

Thence with the centerline of Antioch Road, N 05°05' 32" E along the West line of Section 8, the Grantor's Westerly property line, and the Easterly property line of the aforementioned Kovalcik parcel a distance of 144.69 feet to a point in the centerline of Antioch Road;

Thence leaving the centerline of Antioch Road, and going the following five (5) courses through the Grantor's Lands:


- 1) S 84° 54' 00" E a total distance of 379.14 feet (passing a Seymour pin found at 16.55 feet) to a Seymour pin found;
- 2) S 28° 43' 37" W a total distance of 432.35 feet (passing an iron pin set at 402.35 feet) to a point in the centerline of Lake Logan Road;
- 3) With the centerline of Lake Logan Road, N 31° 18' 16" W a distance of 77.15 feet to a point;
- 4) With the centerline of Lake Logan Road, N 31° 52' 36" W a distance of 161.49 feet to a point;
- 5) With the centerline of Lake Logan Road, N 41° 06' 36" W a distance of 87.16 feet back to the <u>TRUE POINT OF BEGINNING</u>, containing 2.025 Acres, more or less, and subject to all legal easements and rights of way of record.

All iron pins set are 5/8-inch iron pins 30" in length with 1¹/₄" plastic identification caps inscribed "CASSELL S-6378."

All pins referenced as "Seymour pins" are 5/8-inch iron pins found with a plastic identification cap inscribed "SEYMOUR & ASSOC."

The bearing system for this description is based on evidence found on the West line of Section 8 and bears N 05° 05' 32" E and is for the determination of angles only.

This description was prepared on January 5, 2018 by Jerry L. Cassell, Ohio Professional Surveyor No. 6378 and is based on an actual field survey of the premises in November of 2017 and existing public records.



IPS

APPROVED MATHEMATICALLY Hocking County Engineer's Office By: U.F. Date: M. L.D. IL.Y. 2018

DESCRIPTION OF A 3.000 ACRE PARCEL

Situated in the State of Ohio, County of Hocking, Township of Falls, and being part of a parcel of land conveyed to Roger K. and Kathy M. Shaw (hereinafter referred to as "Grantor") in Official Record 605, Page 128 and further located in the Northwest quarter of Section 8, Township 14, Range 17 and being more particularly described as follows:

<u>Commencing for Reference</u> at a point at the Southwest corner of the Northwest quarter of Section 8, N 05° 05' 32" E along the West line of Section 8 a total distance of 1,570.62 feet (passing a Seymour pin found at 1,532.62 feet) to a point in the center of Lake Logan Road (Co. Rd. 3) and Antioch Road (Twp. Rd. 58), said point being the Southeast property corner of a parcel of land conveyed to David & Tayler Kovalcik as recorded in Official Record 364, Page 568, and on the Grantor's Westerly property line;

Thence with the centerline of Antioch Road, N 05°05' 32" E along the West line of Section 8, the Grantor's Westerly property line, and the Easterly property line of the aforementioned Kovalcik parcel a distance of 144.69 feet to a point in the centerline of Antioch Road;

Thence leaving the centerline of Antioch Road, and going the following seven (7) courses through the Grantor's Lands:


- S 84° 54' 00" E a total distance of 379.14 feet (passing a Seymour pin found at 16.55 feet) to a Seymour pin found, said pin being the <u>True Point of</u> <u>Beginning</u> for the parcel described herein;
- 2) S 84° 54' 00" E a distance of 253.80 feet to a Seymour pin;
- 3) S 05° 06' 00" W a distance of 290.96 feet to a Seymour pin;
- 4) S 72° 12' 54" W a distance of 275.43 feet to a Seymour pin;
- 5) S 49° 43' 19" W a total distance of 140.06 feet (passing a Seymour pin at 115.06 feet) to a point in the centerline of Lake Logan Road;
- 6) With the centerline of Lake Logan Road, N 31° 18' 16" W a distance of 126.29 feet to a point;
- 7) Leaving the centerline of Lake Logan Road, N 28° 43' 37" E a total distance of 432.35 feet (passing an iron pin set at 30.00 feet) back to the <u>TRUE POINT</u> <u>OF BEGINNING</u>, containing 3.000 Acres, more or less, and subject to all legal easements and rights of way of record.

All iron pins set are 5/8-inch iron pins 30" in length with 1¼" plastic identification caps inscribed "CASSELL S-6378."

All pins referenced as "Seymour pins" are 5/8-inch iron pins found with a plastic identification cap inscribed "SEYMOUR & ASSOC."

The bearing system for this description is based on evidence found on the West line of Section 8 and bears N 05° 05' 32" E and is for the determination of angles only.

This description was prepared on January 5, 2018 by Jerry L. Cassell, Ohio Professional Surveyor No. 6378 and is based on an actual field survey of the premises in November of 2017 and existing public records.



APPROVED MATHEMATICALLY Hocking County Engineer's Office By: WB Date: M. (D. 1) Y. 2018

DESCRIPTION OF A 7.565 ACRE PARCEL

Situated in the State of Ohio, County of Hocking, Township of Falls, and being part of a parcel of land conveyed to Roger K. and Kathy M. Shaw (hereinafter referred to as "Grantor") in Official Record 605, Page 128 and further located in the Northwest quarter of Section 8, Township 14, Range 17 and being more particularly described as follows:

<u>Commencing for Reference</u> at a point at the Southwest corner of the Northwest quarter of Section 8, N 05° 05' 32" E along the West line of Section 8 a total distance of 1,570.62 feet (passing a Seymour pin found at 1,532.62 feet) to a point in the center of Lake Logan Road (Co. Rd. 3) and Antioch Road (Twp. Rd. 58), said point being the Southeast property corner of a parcel of land conveyed to David & Tayler Kovalcik as recorded in Official Record 364, Page 568, and on the Grantor's Westerly property line;

Thence with the centerline of Antioch Road, N 05°05' 32" E along the West line of Section 8, the Grantor's Westerly property line, and the Easterly property line of the aforementioned Kovalcik parcel a distance of 144.69 feet to a point in the centerline of Antioch Road, said point being the <u>**True Point of Beginning**</u> for the parcel described herein;

Thence leaving the centerline of Antioch Road, and going the following eight (8) courses through the Grantor's Lands:

- 1) S 84° 54' 00" E a total distance of 379.14 feet (passing a Seymour pin found at 16.55 feet) to a Seymour pin found;
- 2) S 84° 54' 00" E a distance of 253.80 feet to a Seymour pin;
- 3) S 05° 06' 00" W a distance of 290.96 feet to a Seymour pin;
- 4) S 72° 12' 54" W a distance of 275.43 feet to a Seymour pin;
- 5) S 49° 43' 19" W a total distance of 140.06 feet (passing a Seymour pin at 115.06 feet) to a point in the centerline of Lake Logan Road;
- 6) With the centerline of Lake Logan Road, S 36° 48' 46" W a distance of 112.96 feet to a point;
- 7) With the centerline of Lake Logan Road, S 48° 13' 41" E a distance of 110.61 feet to a point;
- 8) With the centerline of Lake Logan Road, S 57° 20' 57" E a distance of 173.48 feet to a point, said point being the Southwest property corner of a parcel of land conveyed to Earl Reynolds as recorded in Deed Volume 125, Page 11;

Thence leaving the centerline of Lake Logan Road, N 38° 06' 32" E along the Westerly property line of the aforementioned Reynolds parcel a total distance of 521.97 feet (passing a Seymour pin at 40.00 feet) to a 1" iron pin found, said being the Northwesterly property corner of the aforementioned Reynolds parcel;

Thence N 38° 06' 35" E through the Grantor's lands a distance of 242.51 feet to an iron pin set, said pin being on the limited access right-of-way for U.S. Route 33;

Thence along the limited access right-of-way for U.S. Route 33, N 35° 25' 43" W a distance of 588.35 feet to a Seymour pin, said pin being the Northeasterly property corner for a parcel of land conveyed to James Nihiser as recorded in Deed Volume 124, Page 520 and Deed Volume 212, Page 710;

Thence S 05° 06' 00" W along the Grantor's property line and the Easterly property line of the aforementioned Nihiser parcel a distance of 300.16 feet to a Seymour pin;

Thence N 84° 54' 00" W along the grantor's Northerly property line and the Southerly property line of the aforementioned Nihiser parcel a total distance of 632.95 feet (passing a 5/8" iron pin found at 602.95 feet) to a 5/8" iron pin found, said pin being on the Westerly line of Section 8, the Easterly property line of the aforementioned Kovalcik parcel, and in the centerline of Antioch Road;

Thence with the centerline of Antioch Road, S 05° 05' 32" W along the Grantor's Westerly property line and the Easterly property line of the aforementioned Kovalcik parcel a distance of 60.00 feet back to the <u>**TRUE POINT OF BEGINNING**</u>, containing 7.565 Acres, more or less, and subject to all legal easements and rights of way of record.


All iron pins set are 5/8-inch iron pins 30" in length with 1¹/₄" plastic identification caps inscribed "CASSELL S-6378."

All pins referenced as "Seymour pins" are 5/8-inch iron pins found with a plastic identification cap inscribed "SEYMOUR & ASSOC."

The bearing system for this description is based on evidence found on the West line of Section 8 and bears N 05° 05' 32" E and is for the determination of angles only.

This description was prepared on January 5, 2018 by Jerry L. Cassell, Ohio Professional Surveyor No. 6378 and is based on an actual field survey of the premises in November of 2017 and existing public records.

APPROVED MATHEMATICALLY Hocking County Engineer's Office By: WB_Date: M. 1 D. 11 Y. 2018



Jerry L. Cassell, P.S.

DESCRIPTION OF A 6.776 ACRE PARCEL

Situated in the State of Ohio, County of Hocking, Township of Falls, and being part of a parcel of land conveyed to Roger K. and Kathy M. Shaw (hereinafter referred to as "Grantor") in Official Record 605, Page 128 and further located in the Northwest quarter of Section 8, Township 14, Range 17 and being more particularly described as follows:

Commencing for Reference at a point at the Southwest corner of the Northwest quarter of Section 8, N 05° 05' 32" E along the West line of Section 8 a total distance of 1,570.62 feet (passing a Seymour pin found at 1,532.62 feet) to a point in the center of Lake Logan Road (Co. Rd. 3) and Antioch Road (Twp. Rd. 58), said point being the Southeast property corner of a parcel of land conveyed to David & Tayler Kovalcik as recorded in Official Record 364, Page 568, and on the Grantor's Westerly property line;

Thence with the centerline of Lake Logan Road and going through the Grantor's land the following seven (7) courses are made:

- 1) S 41° 06' 36" E a distance of 87.16 feet to a point;
- 2) S 31° 52' 36" E a distance of 161.49 feet to a point;
- 3) S 31° 18' 16" E a distance of 77.15 feet to a point;
- 4) S 31° 18' 16" E a distance of 126.29 feet to a point;
- 5) S 36° 48' 46" E a distance of 112.96 feet to a point;
- 6) S 48° 13' 41" E a distance of 110.61 feet to a point;
- 7) S 57° 20' 57" E a distance of 173.48 feet to a point, said point being the Southwesterly property corner of a parcel of land conveyed to Earl Reynolds as recorded in Deed Volume 125, Page 11;

Thence with the centerline of Lake Logan Road, the Grantor's Northerly property line, and the Southerly property line of the aforementioned Reynolds parcel the following three (3) courses:

- 1) S 55° 34' 34" E a distance of 60.05 feet to a point;
- 2) S 51° 48' 12" E a distance of 62.89 feet to a point;
- 3) S 50° 28' 57" E a distance of 50.59 feet to a point, said point being the Southeasterly property corner of the aforementioned Reynolds parcel and the <u>True Point of Beginning</u> for the parcel described herein;

Thence leaving the centerline of Lake Logan Road, N 38° 06' 36" E a total distance of 519.45 feet (passing a Seymour pin at 40.40 feet) to a 3" iron pipe found, said pipe being the Northeasterly property corner of the aforementioned Reynolds parcel;

Thence N 51° 53' 23" W along the Grantor's property line and the Northerly property line of the aforementioned Reynolds parcel a distance of 173.40 feet to a 1" iron pin found, said pin being the Northwesterly property corner of the aforementioned Reynolds parcel;

Thence N 38° 06' 35" E through the Grantor's land a distance of 242.51 feet to an iron pin set, said pin being on the Southerly limited access right-of-way of U.S. Route 33;

Thence the following three (3) courses are made with the grantor's Northerly property line and the Southerly limited access right-of-way of U.S. Route 33:

- 1) S 35° 25' 43" E a distance of 199.73 feet to a Seymour pin;
- 2) S 35° 25' 43" E a distance of 61.20 feet to a Seymour pin;
- 3) S 63° 58' 53" E a distance of 181.59 feet to a Seymour pin, said pin being a Northwesterly property corner of a parcel of land conveyed to Doris Klinger as recorded in Official Record 92, Page 505;

Thence S 05° 57' 13" W along the Grantor's Easterly property line and the Westerly property line of the aforementioned Klinger parcel a distance of 400.00 feet to a Seymour pin;

Thence the following three (3) courses are made through the Grantor's lands:

- 1) N 84° 02' 46" W a distance of 167.77 feet to a Seymour pin;
- 2) S 28° 42' 30" W a distance of 266.19 feet to a Seymour pin;
- 3) S 46° 54' 03" W a distance of 43.39 feet to a point in the centerline of Lake Logan Road;

Thence with the centerline of Lake Logan Road, the following five (5) courses are made through the Grantor's lands:

- 1) N 50° 15' 08" W a distance of 20.09 feet to a point;
- 2) N 50° 15' 08" W a distance of 82.91 feet to a point;
- 3) N 51° 08' 09" W a distance of 39.89 feet to a point;


- 4) N 51° 06' 18" W a distance of 137.60 feet to a point;
- 5) N 50° 28' 57" W a distance of 81.70 feet back to the <u>TRUE POINT OF</u> <u>BEGINNING</u>, containing 6.776 Acres (1.342 Acres out of (Parcel No. 02-000223.0000) and 5.434 Acres out of (Parcel No. 02-000226.0000), more or less, and subject to all legal easements and rights of way of record.

All iron pins set are 5/8-inch iron pins 30" in length with 1¹/₄" plastic identification caps inscribed "CASSELL S-6378."

All pins referenced as "Seymour pins" are 5/8-inch iron pins found with a plastic identification cap inscribed "SEYMOUR & ASSOC."

The bearing system for this description is based on evidence found on the West line of Section 8 and bears N 05° 05' 32" E and is for the determination of angles only.

This description was prepared on January 5, 2018 by Jerry L. Cassell, Ohio Professional Surveyor No. 6378 and is based on an actual field survey of the premises in November of 2017 and existing public records.



APPROVED MATHEMATICALLY Hocking County Engineer's Office By: W & Date: M. D. D. J. Y. 2017

DESCRIPTION OF A 2.027 ACRE PARCEL

Situated in the State of Ohio, County of Hocking, Township of Falls, and being part of a parcel of land conveyed to Roger K. and Kathy M. Shaw (hereinafter referred to as "Grantor") in Official Record 605, Page 128 and further located in the Northwest quarter of Section 8, Township 14, Range 17 and being more particularly described as follows:

<u>Commencing for Reference</u> at a point at the Southwest corner of the Northwest quarter of Section 8, N 05° 05' 32" E along the West line of Section 8 a total distance of 1,570.62 feet (passing a Seymour pin found at 1,532.62 feet) to a point in the center of Lake Logan Road (Co. Rd. 3) and Antioch Road (Twp. Rd. 58), said point being the Southeast property corner of a parcel of land conveyed to David & Tayler Kovalcik as recorded in Official Record 364, Page 568, and on the Grantor's Westerly property line;

Thence with the centerline of Lake Logan Road and going through the Grantor's land the following seven (7) courses are made:

- 1) S 41° 06' 36" E a distance of 87.16 feet to a point;
- 2) S 31° 52' 36" E a distance of 161.49 feet to a point;
- 3) S 31° 18' 16" E a distance of 77.15 feet to a point;
- 4) S 31° 18' 16" E a distance of 126.29 feet to a point;
- 5) S 36° 48' 46" *E* a distance of 112.96 feet to a point;
- 6) S 48° 13' 41" *E* a distance of 110.61 feet to a point;
- 7) S 57° 20' 57" E a distance of 173.48 feet to a point, said point being the Southwesterly property corner of a parcel of land conveyed to Earl Reynolds as recorded in Deed Volume 125, Page 11;

Thence with the centerline of Lake Logan Road, the Grantor's Northerly property line, and the Southerly property line of the aforementioned Reynolds parcel the following three (3) courses:

- 1) S 55° 34' 34" E a distance of 60.05 feet to a point;
- 2) S 51° 48' 12" E a distance of 62.89 feet to a point;
- 3) S 50° 28' 57" E a distance of 50.59 feet to a point, said point being the Southeasterly property corner of the aforementioned Reynolds parcel;

Thence with the centerline of Lake Logan Road, the following five (5) courses are made through the Grantor's lands:

- 1) S 50° 28' 57" E a distance of 81.70 feet to a point
- 2) S 51° 06' 18" E a distance of 137.60 feet to a point;
- 3) S 51° 08' 09" E a distance of 39.89 feet to a point;
- 4) S 50° 15' 08" E a distance of 82.91 feet to a point;
- 5) S 50° 15' 08" E a distance of 20.09 feet to a point, said point being the <u>True</u> <u>Point of Beginning</u> for the parcel described herein;

Thence the following three (3) courses are made through the Grantor's lands:

- 1) Leaving the centerline of Lake Logan Road, N 46° 54' 03" E a distance of 43.39 feet to a Seymour pin;
- 2) N 28° 42' 30" E a distance of 266.19 feet to a Seymour pin;
- 3) S 84° 02' 46" E a distance of 167.77 feet to a Seymour pin, said pin being on the Westerly property line of a parcel of land conveyed to Doris Klinger as recorded in Official Record 92, Pg. 505;

Thence S 05° 57' 13" W along the Grantor's Easterly property line and the Westerly property line of the aforementioned Klinger parcel a distance of 339.88 feet to a Seymour pin;

Thence S 46° 42' 52" W a distance of 6.15 feet to a 5/8" iron pin found, said pin being a property corner of a parcel of land conveyed to sally Queen, trustee as recorded in Official record 315, Page 770;

Thence S 46° 41' 07" W along the grantor's property line and the property line of the aforementioned Queen parcel a total distance of 113.85 feet (passing a Seymour pin at 88.78 feet) to a point in the centerline of Lake Logan Road;

Thence following the centerline of Lake Logan Road, the following two (2) courses are made through the Grantor's lands:

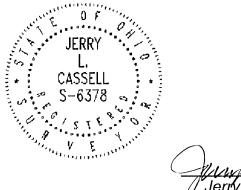
- 1) N 49° 11' 54" W a distance of 214.73 feet to point;
- N 50° 15' 08" W a distance of 53.71 feet back to the <u>TRUE POINT OF</u> <u>BEGINNING</u>, containing 2.027 Acres, more or less, and subject to all legal easements and rights of way of record.

All iron pins set are 5/8-inch iron pins 30" in length with 1¹/₄" plastic identification caps inscribed "CASSELL S-6378."

All pins referenced as "Seymour pins" are 5/8-inch iron pins found with a plastic identification cap inscribed "SEYMOUR & ASSOC."

The bearing system for this description is based on evidence found on the West line of Section 8 and bears N 05° 05' 32" E and is for the determination of angles only.

This description was prepared on January 5, 2018 by Jerry L. Cassell, Ohio Professional Surveyor No. 6378 and is based on an actual field survey of the premises in November of 2017 and existing public records.




Jerrv L.

APPROVED MAILLAMATICALLY Hocking County Engineer's Office By: (22 Date: M. [D. ILY. L]

PLAT OF A 0.039 ACRE TRACT AND A 0.099 ACRE TRACT

Situated in Falls Township, Hocking County, Ohio; being part of Lot 6 of Lakeview Lots Subdivision as recorded in Plat Cabinet 1, Pages 165 A—B, Hocking County Recorders Office; being part of the Southwest quarter of Section 8, Township 14, Range 17;



The west line of Lot 6 of Lakeview Lots Subdivision as North 05 degrees 29 minutes 40 seconds West. Bearings are based upon an assumed meridian and are to denote angles only.

CERTIFICATION:

I hereby certify that an actual survey was made under my supervision of the premises shown hereon on the 19th day of November, 2019 and that the plat is a correct representation of the premises as described by said survey.

5 Color

Registered Surveyor No. 8127

Survey by:

S. Vince Evans Surveying - S. Vince Evans P.S. 8127 64103 Woodgeard Road, Creola, Ohio 45622 Phone (740) 380-3884 FAX (740) 596-5831

SURVEY DESCRIPTION OF A 0.099 ACRE TRACT

Situated in Falls Township, Hocking County, Ohio; being part of Lot 6 of Lakeview Lots Subdivision as recorded in Plat Cabinet 1, Pages 165 A-B, Hocking County Recorders Office; being part of the Southwest quarter of Section 8, Township 14, Range 17, and being more particularly described as follows:

Being part of a 1.9316 acre tract as described in Volume OR506, Page 126 to Billy and Linda King.

Commencing at a 5/8" iron pin with 1-1/4" plastic ID cap stamped SEYMOUR-6044 found at the Southwest corner of Lot 6 of Lakeview Lots Subdivision;

Thence with the west line of said Lot 6, North 05 degrees 29 minutes 40 seconds East a distance of 133.79 feet to a 5/8" iron pin set;

Thence North 61 degrees 12 minutes 02 seconds East a distance of 97.94 feet to a 5/8" iron pin set, and being the point of **Beginning** of the tract of land to be described;

Thence North 61 degrees 12 minutes 02 seconds East a distance of 98.88 feet to a 5/8" iron pin set;

Thence North 82 degrees 57 minutes 36 seconds East a distance of 98.41 feet to a 5/8" iron pin with 1-1/4" plastic ID cap stamped BORING-8017 found;

Thence South 55 degrees 54 minutes 54 seconds West a distance of 92.59 feet to a 5/8" iron pin with 1-1/4" plastic ID cap stamped BORING-8017 found;

Thence South 85 degrees 51 minutes 08 seconds West a distance of 107.91 feet to the point of beginning and containing 0.099 acres, more or less, and subject to any public or private easements of record.

The above 0.099 acre survey was based upon information obtained from tax maps, deed descriptions, previous surveys, existing monumentation, an existing public road. The reference bearing for this survey is the west line of Lot 6 of Lakeview Lots Subdivision as North 05 degrees 29 minutes 40 seconds West. Bearings are based upon an assumed meridian and are to denote angles only.

All iron pins set by this survey are $5/8" \times 30"$ and are capped by a 1-1/4" plastic identification cap stamped "SVE - 8127".

The above described property was surveyed by S. Vince Evans, Ohio Registered Surveyor No. 8127, on November 19, 2019.

Sho

S. Vince Evans, P. S. 8127 Survey by: S. Vince Evans Surveying S. Vince Evans, P. S. 8127 64103 Woodgeard Road Creola, Ohio 45622 Phone (740) 380-3884 FAX (740) 596-5831



APPROVED MATHEMATICALLY Hocking County Engineer's Office By: FN Date: M. 12 D. 2 Y. 2019 CW

SURVEY DESCRIPTION OF A 0.039 ACRE TRACT

Situated in Falls Township, Hocking County, Ohio; being part of Lot 6 of Lakeview Lots Subdivision as recorded in Plat Cabinet 1, Pages 165 A-B, Hocking County Recorders Office; being part of the Southwest quarter of Section 8, Township 14, Range 17, and being more particularly described as follows:

Being part of a 1.8951 acre tract as described in Volume OR241, Page 599 to Scott King.

Commencing at a 5/8" iron pin with 1-1/4" plastic ID cap stamped SEYMOUR-6044 found at the Southwest corner of Lot 6 of Lakeview Lots Subdivision;

Thence with the west line of said Lot 6, North 05 degrees 29 minutes 40 seconds East a distance of 133.79 feet to a 5/8" iron pin set, and being the point of **Beginning** of the tract of land to be described;

Thence with the west line of said Lot 6, North 05 degrees 29 minutes 40 seconds East a distance of 41.44 feet to a 5/8" iron pin with 1-1/4" plastic ID cap stamped SEYMOUR-6044 found;

Thence leaving the west line of said Lot 6, North 85 degrees 51 minutes 08 seconds East a distance of 82.08 feet to a 5/8" iron pin set;

Thence South 61 degrees 12 minutes 02 seconds West a distance of 97.94 feet to the point of beginning and containing 0.039 acres, more or less, and subject to any public or private easements of record.

The above 0.039 acre survey was based upon information obtained from tax maps, deed descriptions, previous surveys, existing monumentation, an existing public road. The reference bearing for this survey is the west line of Lot 6 of Lakeview Lots Subdivision as North 05 degrees 29 minutes 40 seconds West. Bearings are based upon an assumed meridian and are to denote angles only.

All iron pins set by this survey are 5/8" X 30" and are capped by a 1-1/4" plastic identification cap stamped "SVE - 8127".

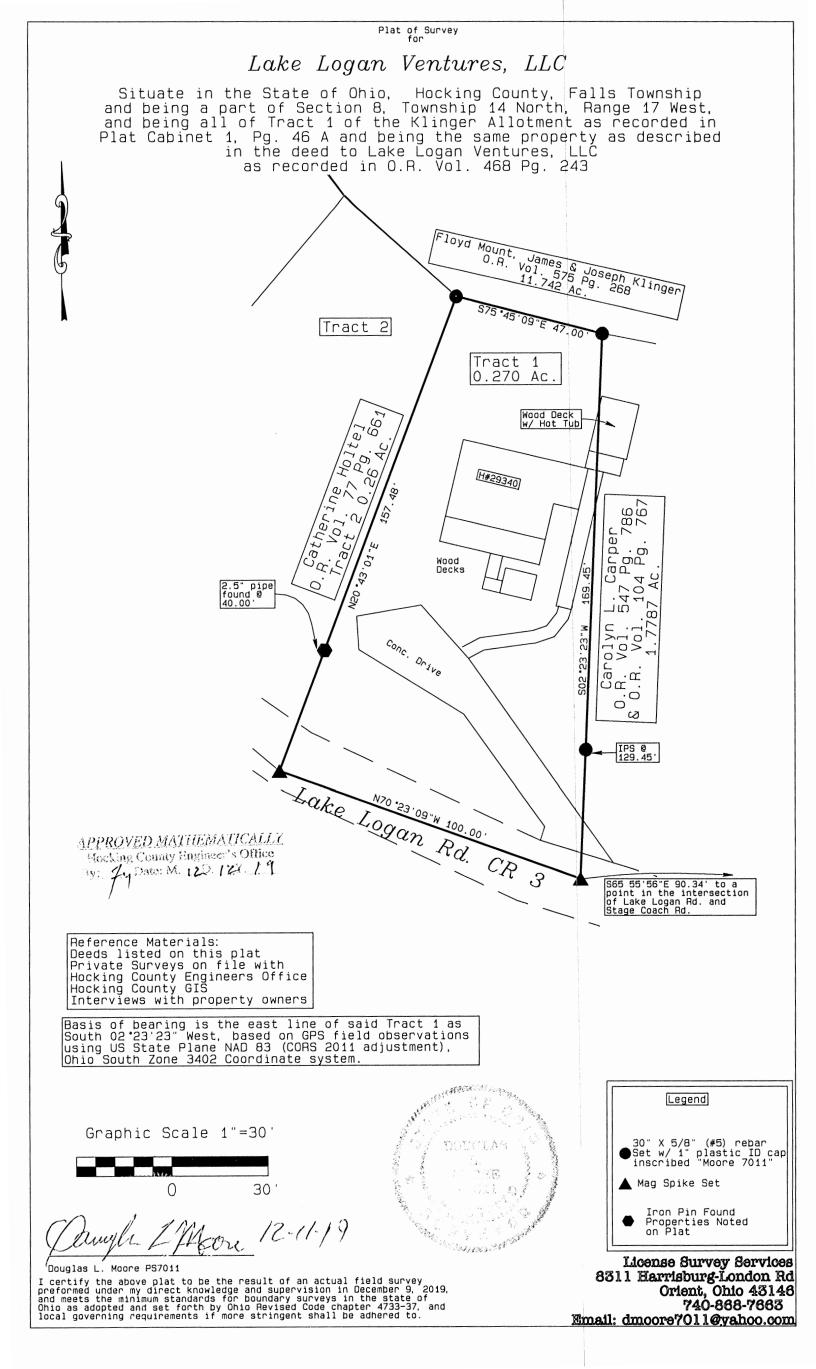
The above described property was surveyed by S. Vince Evans, Ohio Registered Surveyor No. 8127, on November 19, 2019.

S. Vince Evans, P. S. 8127

S. Vince Evans, P. S. 8127 Survey by: S. Vince Evans Surveying S. Vince Evans, P. S. 8127 64103 Woodgeard Road Creola, Ohio 45622 Phone (740) 380-3884 FAX (740) 596-5831

> APPROVED MATHEMATICALLY Hocking County Bugineer's Office By: FN_Date: M. 12 D. 2 Y. 2019 CW





Douglas L. Moore Professional Land Surveyor Ohio Registration 7011 8311 Harrisburg & London Rd Orient, Ohio 43146 740-868-7663

Description of 0.270 Acre Tract

Situate in the State of Ohio, Hocking County, Falls Township and being a part of Section 8, Township 14 North, Range 17 West, and being all of Tract 1 of the Klinger Allotment as recorded in Plat Cabinet 1, Pg. 46 A and being the same property as described in the deed to Lake Logan Ventures, LLC as recorded in O.R. Vol. 468 Pg. 243 and being more particularly described as follows:

Beginning at a "mag spike" set at the southeast corner of said Tract 1 and at the southwest corner of an 1.7787 acre tract as described in the deed to Carolyn L. Carper recorded in OR. Vol. 547 Pg. 786, and in the pavement of Lake Logan Road, said spike being North 65°55'56"West, 90.34 feet from the intersection of Lake Logan Road and Stage Coach Road and being the true point of beginning;

thence, along the south line of said Tract 1 and in the pavement of Lake Logan Road, North 70°23'09" West, a distance of 100.00 feet to a "mag spike" set at the south east corner of a 0.26 acre tract (Tract 2) as described in the deed to Catherine Holtel recorded in O.R. Vol. 77 Pg. 661

thence, leaving said road, North 20°43'01" East, and passing a 2.5" pipe found at 40.00 feet a total distance of 157.48 feet to an iron pin set at the northeast corner of said Tract 2 and in the south line of a 11.742 acre tract as described in the deed to Floyd Mount, James & Joseph Klinger recorded in O.R. Vol. 575 Pg. 268;

thence, along the south line of said 11.742 acre tract, South 75°45'09" East, a distance of 47.00 feet to an iron pin set at the northwest corner of a 1.7787 acre tract as described in the deed to Carolyn L. Carper recorded in O.R. Vol. 547 Pg. 786;

thence, along the west line of said 1.7787 acre tract, South 02°23'23" West, passing an iron pin set at 129.45 feet a total distance of 169.45 feet to the Point of Beginning and Containing 0.270 ACRES, more or less.

This description was prepared from an actual field survey of the property in December 9 2019. Basis of bearing is the east line of said Tract 1 as South 02°23'23" West, based on GPS field observations using US State Plane NAD 83 (CORS 2011 adjustment), Ohio South Zone 3402 Coordinate system. All iron pins set are 30" #5 rebars with plastic I.D. caps inscribed "Moore 7011". Subject to all legal rights of way, restrictions and easements of record.



[]Hove 12.11-19

Douglas L/Moore Professional Surveyor 7011

PPROVED MATHEMATICALLA No.king County Engineer's Office 24 Date: M12 D. 124 19

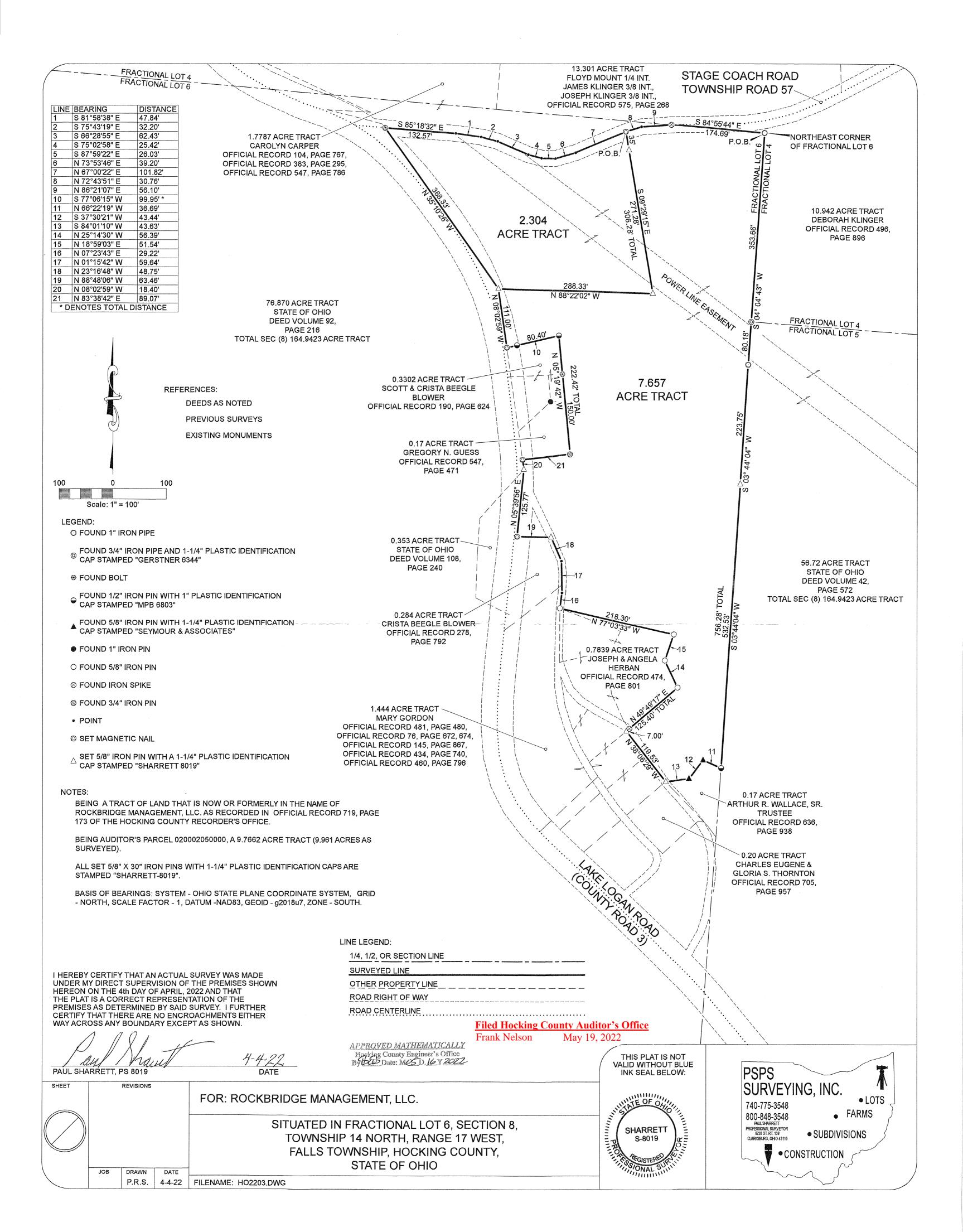


EXHIBIT "A" (2.304 ACRE TRACT)

Being a part of a tract of land that is now or formerly in the name of Rockbridge Management, LLC. as recorded in Official Record 719, Page 173 of the Hocking County Recorder's Office, said tract being situated in the Fractional Lot 6 of Section 8, Township 14 North, Range 17 West, Falls Township, Hocking County, State of Ohio and being more particularly described as follows:

Beginning for reference on a found 1" iron pipe located on the northeast corner of Fractional Lot 6 of Section 8;

Thence along the north line of Fractional Lot 6 of Section 8, North 84° 55' 44" West a distance of 174.69 feet to an iron spike found in the center of Stage Coach Road (Township Road 57);

Thence leaving the north line of Fractional Lot 6 of Section 8 and along the center of Stage Coach Road the following two (2) courses:

- 1. South 86° 21' 07" West a distance of 56.10 feet to a point, and;
- 2. South 72° 43' 51" West a distance of 30.76 feet to a magnetic nail set being the principal place of beginning of the tract herein described;

Thence leaving the center of Stage Coach Road and with a line through the grantor's property the following two (2) courses:

- 1. South 09° 29' 15" East, passing a 5/8" iron pin with a 1-1/4" plastic identification cap set at 35.00 feet, going a total distance of 306.28 feet to a 5/8" iron pin with a 1-1/4" plastic identification cap set, and;
- 2. North 88° 22' 02" West a distance of 288.33 feet to a 5/8" iron pin with a 1-1/4" plastic identification cap set on the property line of a 76.870 acre tract (Deed Volume 92, Page 216 / State of Ohio), said iron pin being in the right of way of Lake Logan Road (County *Road 3);*

Thence along the property line of the 76.870 acre tract being in the right of way of Lake Logan Road, North 35° 10' 26" West a distance of 368.33 feet to a magnetic nail in the center of Stage Coach Road;

Thence along the center of Stage Coach Road the following eight (8) courses:

- 1. South 85° 18' 32" East a distance of 132.57 feet to a point,
- 2. South 81° 58' 38" East a distance of 47.84 feet to a point,
- 3. South 75° 43' 19" East a distance of 32.20 feet to a point,
- 4. South 66° 28' 55" East a distance of 62.43 feet to a point,
- 5. South 75° 02' 58" East a distance of 25.42 feet to a point,
- South 87° 59' 22" East a distance of 26.03 feet to a point, 6
- North 73° 53' 46" East a distance of 39.20 feet to a point, and;
 North 67° 00' 22" East a distance of 101.82 feet to the principal place of beginning, containing 2.304 acres more or less and being subject to the right of way of Stage Coach Road (Township Road 57) and Lake Logan Road (County Road 3) and all other legal easements of record.

Having 2.304 acres out of Auditor's Parcel 020002050000.

All 5/8" x 30" iron pins with 1-1/4" plastic identification caps set are stamped, "SHARRETT -8019".

Basis of bearings: SYSTEM – OHIO STATE PLANE COORDINATE SYSTEM, GRID – NORTH, SCALE FACTOR - 1, DATUM - NAD83, GEOID - g2018u7, ZONE - SOUTH.

The above described tract was surveyed by Paul R. Sharrett, Ohio Professional Surveyor No. 8019, April 4, 2022 [HO2203].

Paul Sharrett, PS 8019

annunde. OF E 0 HARRET S-8019

ounty Engineer Date: MOSD.16

County Auditor's Office Hocking 'rank Nelson May 19, 2022

EXHIBIT "A" (7.657 ACRE TRACT)

Being a part of a tract of land that is now or formerly in the name of Rockbridge Management, LLC. as recorded in Official Record 719, Page 173 of the Hocking County Recorder's Office, said tract being situated in the Fractional Lot 6 of Section 8, Township 14 North, Range 17 West, Falls Township, Hocking County, State of Ohio and being more particularly described as follows:

Beginning on a found 1" iron pipe located on the northeast corner of Fractional Lot 6 of Section 8, said iron pipe being on the westerly property line of a 10.942 acre tract (Official Record 496, Page 896 / Deborah Klinger);

Thence along the east line of Fractional Lot 6 of Section 8 being the property line of the 10.942 acre tract, South 04° 04' 43" West a distance of 353.66 feet to a 3/4" iron pipe with a 1-1/4" plastic identification cap found stamped "GERSTNER 6344" on the northwest corner of Fractional Lot 5 of Section 8, said iron pipe being the northwesterly corner of a 56.72 acre tract (Deed Volume 42, Page 572 / State of Ohio);

Thence continuing along the east line of Fractional Lot 6 of Section 8 being the property line of the 56.72 acre tract the following two (2) courses:

- 1. South 04° 04' 43" West a distance of 80.18 feet to a 1" iron pipe found, and;
- South 03° 44' 04" West, passing a 5/8" iron pin with a 1-1/4" plastic identification cap set at 223.75 feet, going a total distance of 756.28 feet to a 1/2" iron pin found on the northeasterly corner of a 0.71 acre tract (Official Record 636, Page 938 / Arthur R. Wallace, Sr. Trustee);

Thence leaving the easterly line of Fractional Lot 6 of Section 8, the property line of the 56.72 acre tract and along the property line of the 0.17 acre tract the following three (3) courses:

- 1. North 66° 22' 19" West a distance of 36.69 feet to a 5/8" iron pin with a 1-1/4" plastic identification cap found stamped "SEYMOUR & ASSOCIATES",
- 2. South 37° 30' 21" West a distance of 43.44 feet to a 5/8" iron pin with a 1-1/4" plastic identification cap found stamped "SEYMOUR & ASSOCIATES", and;
- 3. South 84° 01' 10" West a distance of 43.63 feet to a 5/8" iron pin with a 1-1/4" plastic identification cap set in an existing 14' wide drive, being the easterly corner of a 1.444 acre tract (Official Record 481, Page 480, Official Record 76, Page 672, 674, Official Record 145, Page 867, Official Record 434, Page 740 and Official Record 460, Page 796 / Mary Gordon);

Thence along the property line of the 1.444 acre tract, North $38^{\circ} 06' 29''$ West a distance of 119.53 feet to a 5/8'' iron pin with a 1-1/4'' plastic identification cap set on the southerly corner of a 0.7839 acre tract (Official Record 474, Page 801 / Joseph and Angela Herban);

Thence along the property line of the 0.7839 acre tract the following four (4) courses:

- 1. North 49° 49' 17" East, passing an iron spike found at 7.00 feet, going a total distance of 125.40 feet to a 5/8" iron pin found,
- 2. North 25° 14' 30" West a distance of 56.39 feet to a 5/8" iron pin found,
- 3. North 18° 59' 03" East a distance of 51.54 feet to a 5/8" iron pin found, and;
- 4. North 77° 03' 33" West a distance of 218.30 feet to a 5/8" iron pin found on the property line of the above mentioned 1.444 acre tract (Official Record 481, Page 480, Official Record 76, Page 672, 674, Official Record 145, Page 867, Official Record 434, Page 740 and Official Record 460, Page 796 / Mary Gordon), said iron pin being in the center of an existing driveway; [continued on page 2]

Page 1 of 3

EXHIBIT "A"

Thence along the property line of the 1.444 acre tract and a 0.284 acre tract (Official Record 278, Page 792 / Crista Beegle Blower) being along the center of the existing driveway the following three (3) courses:

- 1. North 07° 23' 43" East a distance of 29.22 feet to a point,
- 2. North 01° 15' 42" West a distance of 59.64 feet to a point, and;
- 3. North 23° 16' 48" West a distance of 48.75 feet to a 5/8" iron pin with a 1-1/4" plastic identification cap set;

Thence leaving the center of the existing driveway and continuing along the property line of the 0.284 acre tract, North 88° 48' 06" West a distance of 63.46 feet to a magnetic nail set in Lake Logan Road (County Road 3), said magnetic nail being on the easterly property line of a 0.353 acre tract (Deed Volume 108, Page 240 / State of Ohio);

Thence along the easterly property line of the 0.353 acre tract being in the right of way of Lake Logan Road, North 05° 39' 56" East a distance of 125.77 feet to a 5/8" iron pin with a 1-1/4" plastic identification cap set on the easterly property line of a 76.870 acre tract (Deed Volume 92, Page 216 / State of Ohio);

Thence along the property line of the 76.870 acre tract being in the right of way of Lake Logan Road, North 08° 02' 59" West a distance of 18.40 feet to a magnetic nail set on the southwesterly corner of a 0.17 acre tract (Official Record 547, Page 471 / Gregory N. Guess);

Thence leaving the property line of the 76.870 acre tract, the right of way of Lake Logan Road and along the property line of the 0.17 acre tract and also a 0.3302 acre tract (Official Record 190, Page 624) the following three (3) courses:

- 1. North 83° 38' 42" East a distance of 89.07 feet to a 3/4" iron pin found,
- North 05° 19' 42" West, passing a bolt found at 150.00 feet, going a total distance of 222.42 feet to a 1/2" iron pin with a 1" plastic identification cap found stamped "MPB 6803", and;
- 3. South 77° 06' 15" West, passing a 1/2" iron pin with a 1" plastic identification cap found stamped "MPB 6803" at 80.40 feet, going a total distance of 99.95 feet to a magnetic nail set in Lake Logan Road (County Road 3), said magnetic nail being the easterly property line of a 76.870 acre tract (Deed Volume 92, Page 216 / State of Ohio);

Thence along the easterly property line of the 76.870 acre tract being in the right of way of Lake Logan Road, North $08^{\circ} 02' 59"$ West a distance of 111.00 feet to a 5/8" iron pin with a 1-1/4" plastic identification cap set;

Thence leaving the property line of the 76.870 acre tract, the right of way of Lake Logan Road and with a line through the grantor's property the following two (2) courses:

- 1. South 88° 22' 02" East a distance of 288.33 feet to a 5/8" iron pin with a 1-1/4" plastic identification cap set, and;
- 2. North 09° 29' 15" West, passing a 5/8" iron pin with a 1-1/4" plastic identification cap set at 271.28 feet, going a total distance of 306.28 feet to a magnetic nail set in the center of Stage Coach Road (Township Road 57);

Thence along the center of Stage Coach Road the following two (2) courses:

- 1. North 72° 43' 51" East a distance of 30.76 feet to a point, and;
- 2. North 86° 21' 07" East a distance of 56.10 feet to a iron spike found on the north line of Fractional Lot 6 of Section 8;

[continued on page 3]

EXHIBIT "A"

Thence leaving the center of Stage Coach Road and along the north line of Fractional Lot 6 of Section 8, South 84° 55' 44" East a distance of 174.69 feet to the place of beginning, containing 7.657 acres more or less and being subject to the right of way of Lake Logan Road (County Road 3), Stage Coach Road (Township Road 57) and all other legal easements of record.

Having 7.657 acres out of Auditor's Parcel 020002050000.

All 5/8" x 30" iron pins with 1-1/4" plastic identification caps set are stamped, "SHARRETT - 8019".

Basis of bearings: SYSTEM - OHIO STATE PLANE COORDINATE SYSTEM, GRID -NORTH, SCALE FACTOR - 1, DATUM - NAD83, GEOID - g2018u7, ZONE - SOUTH.

The above described tract was surveyed by Paul R. Sharrett, Ohio Professional Surveyor No. 8019, April 4, 2022 [HO2203].

Paul Sharrett, PS 8019

Date



PPROVED MATHEMATICALLY **County Engine** Date: MOSD.16 Y.202

Filed Hocking County Auditor's Office May 19, 2022 Frank Nelson