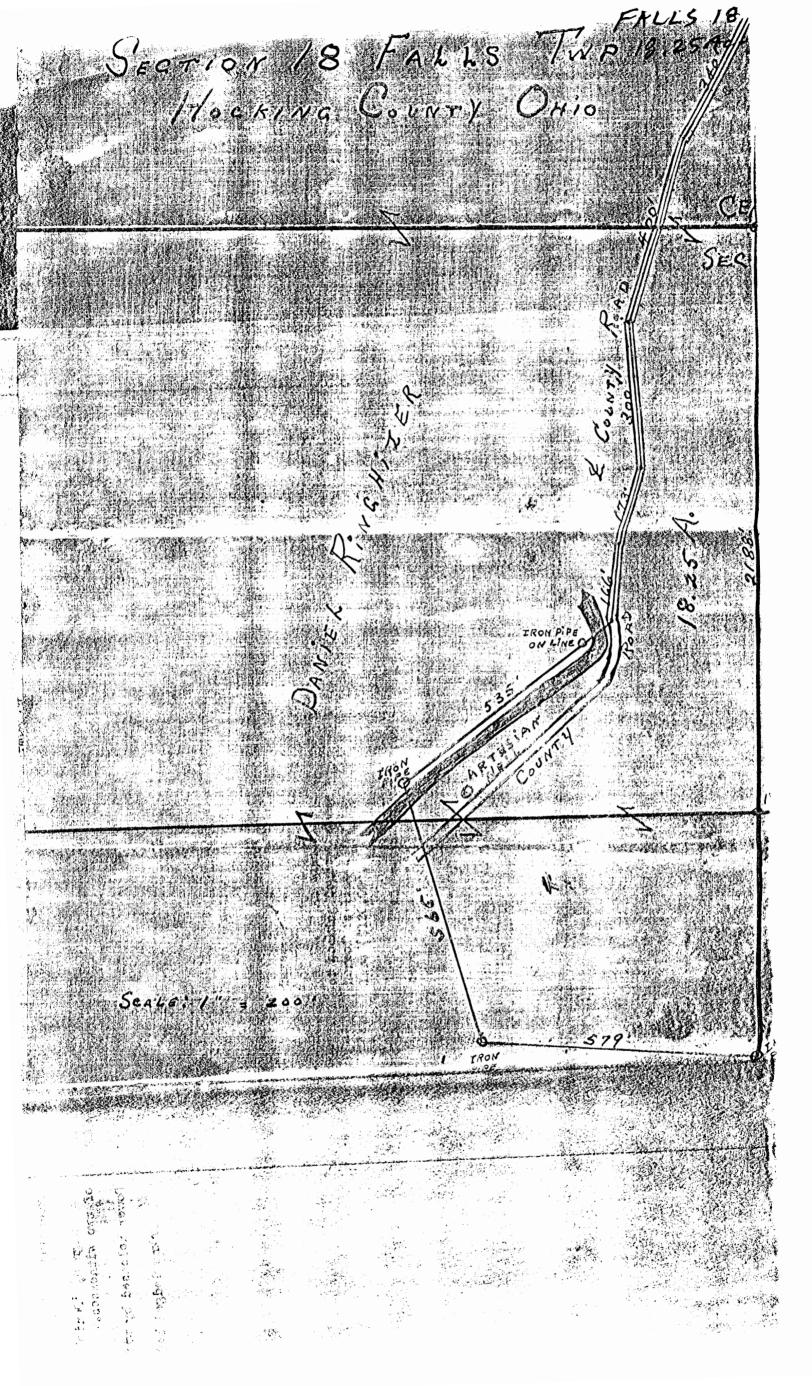


100	1		S
-----	---	--	---

Se	es 188-19 Tp14 F	7.17		a managang sa
Survey made Jan 22nd				rt of his
land in Sec 18 From t		,		
N.W. quarter of N.E. & of Sec				
Missed old stone at C. 49				
Gave AB half overplus	From Bran line EG	N& variation WWitness_	trees at E hick 14" N10"W	33 3 hick S 4 m + 6
From Aran line AD 30 rds	Lurned Rt L ran DF 20 c			
		Ja	mes Bebout S	H. C.
	FROM RECORD			
	OF SURVEYS BOOK		-	14 
-	#1 PAGE 158+159 HOCKING COUNTY			
	HOCKING COUNTY ENGINEERS			
	OFFICE			•
** · · ·				
		· · · · · · · · · · · · · · · · · · ·		
	1			•••
			•	
		· · · · · · · · · · · · · · · · · · ·	· · · · · · · · · · · · · · · · · · ·	· · · · · · · · · · · · · · · · · · ·
		ж. ж.		

.



FALLS 18 . 6583Ac.

O.D Bell Pt E'2 SINI 1/4 Sec 18 Falls From Chas Ring hisson 50000 529'20 v 1340.1 GW. Seabight Cuy 61954 IE SNI 114 1.0 1 5 100,00 1.13. Jan ASHEL' A 8.18 Donated, June 1982, by ALBERT W. SEABRIGHT, P.E., P.S. NoX4 0.2013 COUNTY ENGINEER 1949 - 1964 Long chord N680.08'W 101.37'

SESWIE

# 0. D. Bell Pt. 3 SW: Sec. 18, Falls from Chas. Ringhiser

96.9

Donated, June 1982, by ALBERT W. SEABRIGHT, P.E., COUNTY ENGINEER 1949 - 1 Being a part of the East half of the Southwest quarter, Section 18, Falls Township, T14N, R17W, Hocking County and State of Ohio, and further described as follows: Commencing at an iron pin which bears South  $29^{\circ} - 30^{\circ}$  West 1348.61 feet from the center of said Section 18; thence South  $31^{\circ} - 02^{\circ}$  West 278.64 feet to a spike in the township road and passing an iron pin at 246.75 feet; thence with the curve in said township road, the long chord being North 68° - 08' West 101.37 feet to a second spike in the said center line; thence leaving said township road North  $31^{\circ} - 07^{\circ}$  East 294.93 feet to an iron pin and passing an iron pin at 48.18 feet; thence South  $58^{\circ} - 53^{\circ}$  East 100 feet to the place of beginning, containing 0.6583 Acres, of which there is 0.4511 Acres in the north half and 0.2073 Acres in the south half of said East half of the southwest quarter.

حە ا 5 0004000 ٠ 4 4 000 .066 ST 🔹 . 000 0 0  $\circ$ 10 9  $\sim$ O • • OMMO ω 00 0 0 Ý • 5 V M С ٠ 000 . 100 ٠ Ο 0 0 ٠ 5 0 0 3 ٠ 0 0 \*\*\*\* 5 4 4 З 9 00000 . 0 . ٠ 50 ----0  $\mathbf{O}$ 5 . 450 • 0 000 4 . 5 ω 9 U • • 00-M NMO 4 0 ٠  $^{\circ}$ 0 0 00 ٠ OM . 5m ٠ m • 0 0 9 0 0 O 00 9 . 2 . ٠ . • . . ٠ . . . . . . . . . ٠ • 8 9 . . . . ۲ ۲ . . • • 2 3 . . . . • - // 8// 000000 0 4 O . ۲ 7 4 0 0 4000 ----. MN4 c മ . 0 Ö M - $\sim$  $\circ$ . r- -+ + 5-2 00 m 9 00 • ٠ 0 . 6 00 M ~ ٠ . 5 ~ . 00 ٠ 00 ۲ 0 O . • (1 ထ v 5 5 4 5 ۲ • 45 . 8 • 2 I 1

BEING A PART OF THE W/2 OF THE NW/4 OF SEC. 18, FALLS TWP, T-141, RHITW, HOCKING CO., OHIO NOTE CETTED DEALENCE ARE BASED ON THE WEST LINE OF SEC. 18 AD SUMMERIC ALC 37 00%. NON COZ. SEC. 18. FALLS TWP, THIAN. R-JTW T. C.P. TRIAP T.M. TURNER YOL. 170, 94.571 YOL, 175, 96.433 R. LB. MCBEIDE S 81 AZ-013 906.67 J. BEACHEZ 190-160 λ P.E.S. Machine 15.000 Acres N 133-102, 189-586 (PT. OF VOL.118, PG. 212) Ŋ N) RECENT N Ľ. n 200 200 A00 9.7 I ä  $\mathcal{N}$ viî Reduced ,0 D 4 Á ð 0 = 5/8' JEON PIN(S) M/ID CAP = IRON PIN(FD.) ٠ 1(81'09' - EXISTING WIRE FRANCE (IP(5) 3525 181'09'29'W Approved - Mathematically 18.26 From coz.) Hecking Coupty Engineer's office In 69 Dute 6-16-88 D. ED. BLOURS VOL. 118, PG. 212 I ANDEBY DECLASE THAT THIS PLAT IS A TRUE AND REFIZENCES ACCUBATE REPERSENTATION OF THE PREMISES WEDERLY AS DETREMENTED BY AN ACTUAL Sign COUNTY TAX SUNTS 33 LUZZVERUS THERE WY SECT SUPERVISED WENEVE OF RECEND OU THE JSH DAY OF JULIE, ABB. 1800 FLAT RECORDS MILLON DA CONTRACTOR DREEDE (AGROVED)

### DESCRIPTION OF SURVEY FOR MR. & MRS. DANIEL BROOKS

Being a part of a tract of land last transferred in Vol. 118, Pg. 212, Hocking Co. Deed Records, situated in the W½ of the NW½ of Sec. 18, Falls Twp., T-14N, R-17W, Hocking Co., Ohio, and being more particularly described as follows:

Beginning at an iron pin found on the west line of said Sec. 18, said pin being the SW corner of a 4.53 acre tract described in Vol. 170, Pg. 571, and being referenced by the NW corner of said section which bears, by previous survey, N  $6^{\circ}$  37' 00" E a distance of 1325.40 ft.;

Thence, leaving said section line and with the south line of said 4.53 acre tract and along a portion of the south line of a 13.63 acre tract described in Vol. 175, Pg. 433. S  $81^{\circ}$  09 29" E a distance of 906.67 ft. to an iron pin set;

Thence, with a new line, S 6° 37' 00" W a distance of 721.20 ft. to an iron pin set; Thence, N 81° 09' 29" W a distance of 906.67 ft. to a point on the west line of Sec. 18, said point being referenced by an iron pin set in an existing fence which bears N 81° 09' 29" W a distance of 18.26 ft.;

Thence, with said west section line, N  $6^{\circ}$  37' 00" E a distance of 721.20 ft. to the place of beginning, containing 15.000 acres, more or less, and being subject to the right-of-way of Twp. Rd. No. 77 and all valid easements.

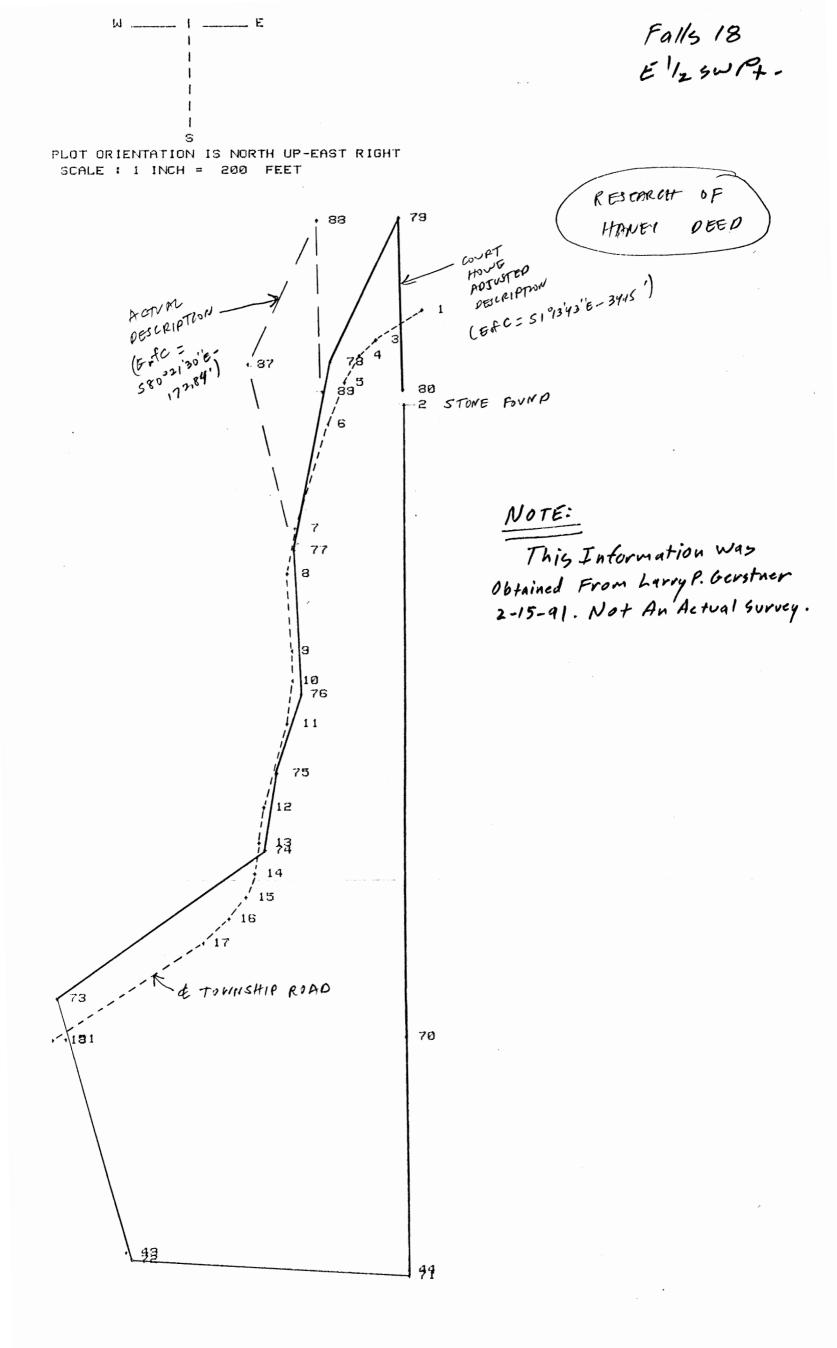
Cited bearings are based on the west line of Sec. 18 as running N  $6^{\circ}$  37' 00" E.

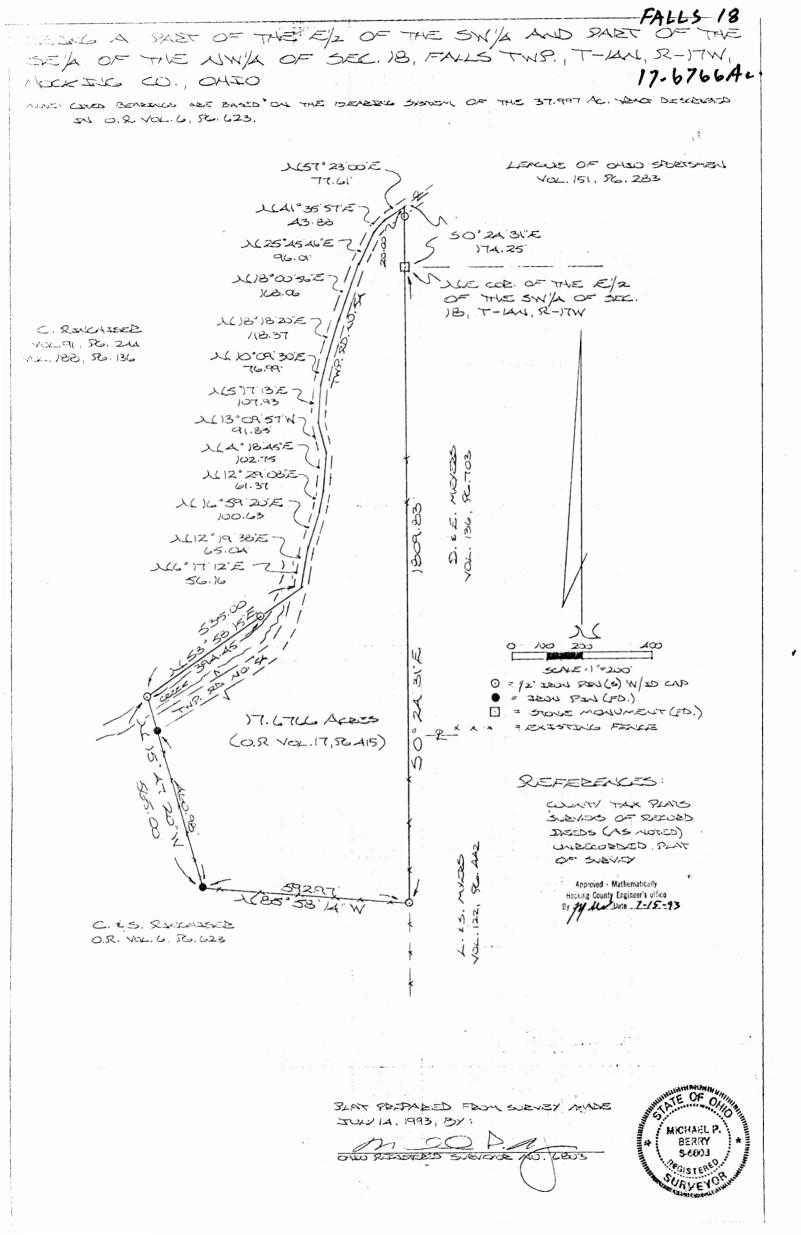
All iron pins described as being set are  $5/8" \ge 30"$  with an attached plastic identification cap.

The above description is the result of an actual survey made by Michael P. Berry, Ohio Registered Surveyor No. 6803, on June 15, 1988.

Approved - Mathematically Hocking County Engineer's official By # Att Dite 6-16-80

2003





### DESCRIPTION OF SURVEY FOR MR, MERRILL HANEY

Being the premises last transferred in O.R. VCL. 17, FLANS, Hocking Co. Deed Records, situated in the E<sup>1</sup><sub>2</sub> of the SW<sup>1</sup><sub>4</sub> and in the SE<sup>1</sup><sub>4</sub> of the NW<sup>1</sup><sub>4</sub> of Sec. 18, Falls Twp., T-14N, R-17W, Hocking Co., Ohio, and being more particularly described as follows:

Beginning at a stone monument found on the NE corner of said  $E_{2}^{1}$  of the SW4; Thence, with the east line of said  $E_{2}^{1}$ , S 0<sup>°</sup> 24' 31" E a distance of 1809.83 ft. to an iron pin set in an existing fence corner;

Thence with part of the north-easterly boundary of a 37,997 acre tract described in O.R. Vol. 6, Pg. 623, and along an existing fence the following two (2) courses:

1) N 85° 58' 14" W a distance of 592.97 ft, to an iron pin found;

N 15<sup>o</sup> 47<sup>t</sup> 20<sup>w</sup> W, passing an iron pin found at 460.98 ft., going a total distance of 565.00 ft. to an iron pin set;

Thence N 53 58' 15" E, passing an iron pin set at 394.45 ft., going a total distance of 535.00 ft. to a point in the center of Twp. Rd. No. 54;

Thence with the center of Twp. Rd. No. 54 the following thirteen (13) courses:

1) N  $6^{\circ}$  17' 12" E a distance of 56.16 ft, to a point;

2) N 12<sup>°</sup> 19' 38" E a distance of 65.04 ft, to a point;

3) N 16<sup>0</sup> 59<sup>k</sup> 20" E a distance of 100.63 ft, to a point;

4) N  $12^{\circ}$  29 ° 08" E a distance of 61,37 ft, to a point;

5) N 4<sup> $\circ$ </sup> 18<sup>i</sup> 45<sup>ii</sup> E a distance of 102.75 ft. to a point;

6) N 13° 09' 57" W a distance of 91.85 ft. to a point;

7) N 5  $^{\circ}$  17  $^{\rm h}$  13  $^{\rm u}$  E a distance of 107.93 ft, to a point;

8) N  $10^{\circ}$  09 \* 30 \* E a distance of 76.99 ft, to a point;

9) N 18<sup>0</sup> 18' 20" E a distance of 118.37 ft. to a point;

10) N 18° 00' 56" E a distance of 168.06 ft, to a point;

11) N  $25^{\circ}$  45' 46" E a distance of 96.01 ft. to a point;

12) N  $41^{\circ}$  35' 57" E a distance of 43.88 ft. to a point;

13) N 57° 23' 00" E a distance of 77.61 ft. to a point on the east line of the SE½ of the NW½;

Thence, with said east line, S  $0^{\circ}$  24' 31" E, passing an iron pin set at 20.00 ft., going a total distance of 174.25 ft. to the place of beginning, containing 17.6766 acres, more or less, and being subject to the right-of-way of Twp. Rd. No. 54 and all valid easements.

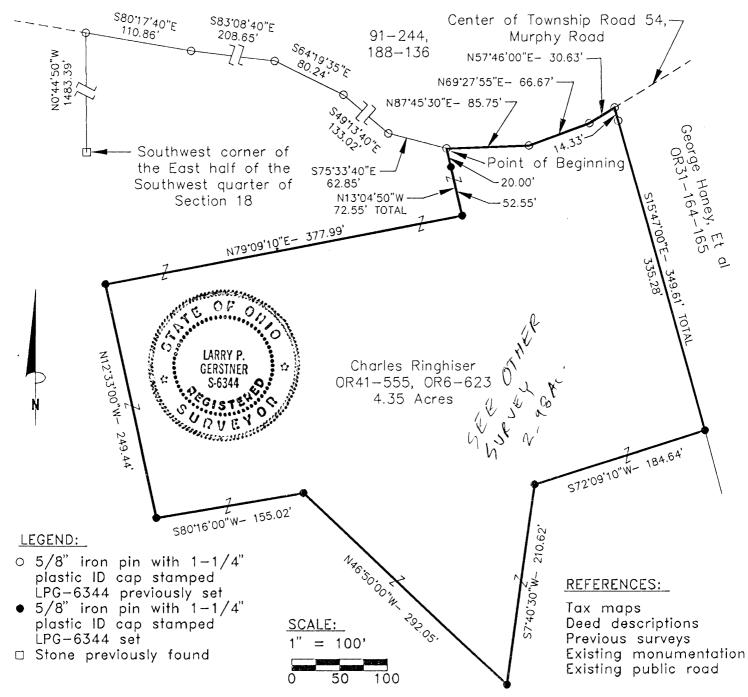
Cited bearings are based on the bearing system of the 37.997 acre tract described in O.R. Vol. 6, Pg. 623.

All iron pins described as being set are  $1/2^{\prime\prime}$  X 30" with an attached plastic identification cap.

The above description is the result of an actual survey made by Michael P. Berry, Ohio Registered Surveyor No. 6803, on July 14, 1993.

16803 Ber

 Situated in Falls Township, Hocking County, Ohio; being part of the East half of the Southwest quarter of Section 18, Township 14, Range 17.



## REFERENCE BEARING:

The South line of Section 18 as North 90 degrees 00 minutes 00 seconds West.

### **CERTIFICATION:**

I hereby certify that an actual survey was made under my supervision of the premises shown hereon on the 17th day of October, 1995 and that the plat is a correct prepresentation of the premises was described by **SUBDIVISION REGULATIONS WAIVED** 

Hocking County Engineers office By KFK Dair 10-19-95	PENDING	The second s	Registered Surveyor N	
By 6 FN Uair 13-14-45	h_	10-19-95	Registered Surveyor N	o. 6344
Survey by:	Larry <sup>BY</sup> . Gerstner - Eng	gineering and Su	rveying	
119	West Main Street, Logan,	Ohio 43138	(614) 385-4260	

Situated in Falls Township, Hocking County, Ohio; being part of the East half of the Southwest quarter of Section 18, Township 14, Range 17; and being more particularly described as follows:

Commencing for reference at a stone previously found at the Southwest corner of the East half of the Southwest quarter of Section 18; the thence North 0 degrees 44 minutes 50 seconds West a distance of 1483.39 feet to a 5/8" iron pin previously set in the center of Township Road 54, Murphy Road, thence with the center of said Township Road 54 the following five bearings and distances:

1) South 80 degrees 17 minutes 40 seconds East a distance of 110.86 feet to a 5/8" iron pin previously set;
2) South 83 degrees 08 minutes 40 seconds East a distance of 208.65

feet to a 5/8" iron pin previously set;

3) South 64 degrees 19 minutes 35 seconds East a distance of 80.24 feet to a 5/8" iron pin previously set;

4) South 49 degrees 13 minutes 40 seconds East a distance of 133.02 feet to a 5/8" iron pin previously set;

5) South 75 degrees 33 minutes 40 seconds East a distance of 62.85 feet to a 5/8" iron pin previously set and being the point of Beginning of the tract of land to be described;

thence continuing with the center of said Township Road 54 the following three bearings and distances:

1) North 87 degrees 45 minutes 30 seconds East a distance of 85.75 feet to a 5/8" iron pin previously set;

2) North 69 degrees 27 minutes 55 seconds East a distance of 66.67 feet to a 5/8" iron pin previously set;

3) North 57 degrees 46 minutes 00 seconds East a distance of 30.63 feet to a 5/8" iron pin previously set; thence leaving the center of said Township Road 54 South 15 degrees

47 minutes 00 seconds East a distance of 349.61 feet to a 5/8" iron pin set and passing a 5/8" iron pin previously set at a distance of 14.33 feet;

thence South 72 degrees 09 minutes 10 seconds West a distance of 184.64 feet to a 5/8" iron pin set;

thence South 7 degrees 40 minutes 30 seconds West a distance of 210.62 feet to a 5/8" iron pin set;

thence North 46 degrees 50 minutes 00 seconds West a distance of 292.05 feet to a 5/8" iron pin set;

thence South 80 degrees 16 minutes 00 seconds West a distance of 155.02 feet to a 5/8" iron pin set;

thence North 12 degrees 33 minutes 00 seconds West a distance of 249.44 feet to a 5/8" iron pin set;

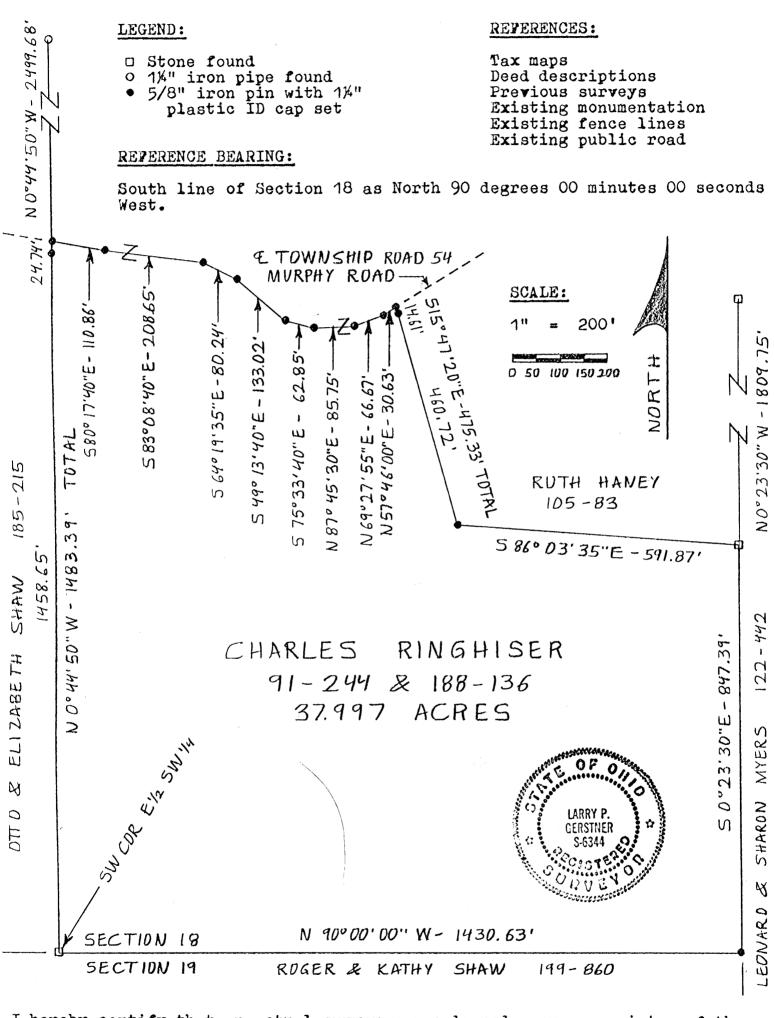
thence North 79 degrees 09 minutes 10 seconds East a distance of 377.99 feet to a 5/8" iron pin set;

thence North 13 degrees 04 minutes 50 seconds West a distance of 72.55 feet to the point of beginning, passing a 5/8" iron pin set at a distance of 52.55 feet and containing 4.35 acres more or less, subject to the public easement of said Township Road 54 and any private easements of record.

The above 4.35 acre survey is intended to describe part of the 37.997 acre surveyed tract as deeded to Charles Ringhiser, deed references Volume OR 6, Page 623 and Volume OR 41, Page 555, Hocking County Recorder's Office. This survey was based upon information obtained from tax maps, deed descriptions, previous surveys, existing monumentation, and an existing public road. The reference bearing for this survey is the South line of Section 18 as North 90 degrees 00 minutes 00 seconds West. All iron pins set by this survey or previously set are capped by a 1-1/4" plastic identification cap stamped LPG-6344. The above described property was surveyed by Larry P. Gerstner, Ohio Registered Surveyor No. 6344, on October 17, 1995. 

LARRY P. GERSTNER S-6344	Approved Mathematica Hocking County Engineers By Commentation SUBDIVISION REGUL PENDING HEALTER BY	lly office	Jamy P. Nasta	
	S arry P. Gerstner - West Main Street,			

FALLS 18 PLAT OF 37.997 ACRE TRACT FOR CHARLES AND SUE RINGHISER 57.997 ACRE TRACT FOR CHARLES AND FOR CHA



I hereby certify that an actual survey was made under my supervision of the premises shown hereon on the 8th day of February, 1991 and that the plat is a correct representation of the premises as described by said survey.

Approved - Mathematically
Hocking County Engineer's office
Hocking County Engineer's office By $\frac{1}{2}$ $\frac{1}{2}$ $\frac{1}{2}$ $\frac{1}{2}$ $\frac{1}{2}$

Survey by:

Larry P. Gerstner - Engineering and Surveying 119 West Main St., Logan, Ohio 43138 385-4260

ann

Registered Surveyor No.

6344

# SURVEY DESCRIPTION OF 37.997 ACRE TRACT FOR CHARLES AND SUE RINGHISER

Situated in Falls Township, Hocking County, Ohio: being part of the East half of the Southwest quarter of Section 18, Township 14, Range 17; and being more particularly described as follows:

Beginning at a stone found at the Southwest corner of the East half of the Southwest quarter of Section 18;

thence North 0 degrees 44 minutes 50 seconds West a distance of 1483.39 feet to a 5/8" iron pin set in the center of Township Road 54, Murphy Road, from which a 1-1/4" iron pipe found bears North 0 degrees 44 minutes 50 seconds West at a distance of 2499.68 feet, and passing a 5/8" iron pin set at a distance of 1458.65 feet;

thence with the center of said Township Road 54 the following eight bearings and distances:

1) South 80 degrees 17 minutes 40 seconds East a distance of 110.86 feet to a 5/8" iron pin set:

2) South 83 degrees 08 minutes 40 seconds East a distance of 208.65 feet to a 5/8" iron pin set;

3) South 64 degrees 19 minutes 35 seconds East a distance of 80.24 feet to a 5/8" iron pin set;

4) South 49 degrees 13 minutes 40 seconds East a distance of 133.02 feet to a 5/8" iron pin set:

5) South 75 degrees 33 minutes 40 seconds East a distance of 62.85 feet to a 5/8" iron pin set;

6) North 87 degrees 45 minutes 30 seconds East a distance of 85.75 feet to a 5/8" iron pin set;

7) North 69 degrees 27 minutes 55 seconds East a distance of 66.67 feet to a 5/8" iron pin set;

8) North 57 degrees 46 minutes 00 seconds East a distance of 30.63 feet to a 5/8" iron pin set;

thence leaving the center of said Township Road 54 South 15 degrees 47 minutes 20 seconds East a distance of 475.33 feet to a 5/8" iron pin set and passing a 5/8" iron pin set at a distance of 14.61 feet:

thence South 86 degrees 03 minutes 35 seconds East a distance of 591.87 feet to a stone found, from which a stone found bears North 0 degrees 23 minutes 30 seconds West at a distance of 1809.75 feet;

thence South 0 degrees 23 minutes 30 seconds East a distance or 847.39 feet to a 5/8" iron pin set on the South line of Section 18;

thence with the South line of Section 18 North 90 degrees 00 minutes 00 seconds West a distance of 1430.63 feet to the point of beginning containing 37.997 acres more or less, subject to the public easement of said Township Road 54 and any private easements of record.

said Township Road 54 and any private easements of record. The above 37.997 acre survey is intended to describe part of the first part of Tract I as deeded to Charles O. Ringhiser, deed references Volumes 91 and 183, Pages 244 and 136, Hocking County Recorder's Office. This survey was based upon information obtained from tax maps, deed descriptions, previous surveys, existing monumentation, existing fence lines, and an existing public road. The reference bearing for this survey is the South line of Section 18 as North 90 degrees 00 minutes 00 seconds West. All iron pins set by this survey are capped by a 1-1/4" plastic identification cap. The above described property was surveyed by Larry P. Gerstner, Ohio Registered Surveyor No. 6344, on February 8.

₹: CISTER. .? NVEV O

Approved - Mathematically Hocking County Engineer's office Ey\_<u>771\_9\_\$4</u>Date\_<u>2-11-91</u>

 $, \alpha$ lang entre

Larry P. Gerstner - Engineering and Surveying 119 West Main Street, Logan, Ohio 43138 385-4260

512 51 1914.62 Peterster .282.8A 13.53 d James Coakley Q 1. ... 5 58-572 290+6 Lake Logan Lots. 95.00 Pf NE1/4 Section 18 Logan Falls Twp. Hocking Co. O. Scale. 1"= 50 < 910-24 W 1552.32 Lake 95.00 Note Lit 56pt 3 1951 0.5199 de ゴビ 3 37.68 U.5183 Ge 1 18:01 5010 Dinner Lot 0.5158 62 2767 N50 0.4824 ac N \*0-028 95.70 Men. 6. Evad. j. E County Engineer's office 5153 13,98 ETrys Rear Donated, June 1982, by 55.41 55.44 SNGU

### LOT A Lake Logan James Coakley Pt. NNT, Sec. 18, Valls Twp.

Being a part of the Northeast Quarter, Section 18, Falls Township, TIAN, R17V, Hocking County and State of Ohio, and further described as follows: Beginning at an iron pin which bears South 73° - 53' West 1282.84 feet from the Northeast corner, said Section 18; thence on the property line of Lake Logan North 58° - 57' Kast 95 feet to an iron pin marking a corner on said property line; thence continuing on said property line South 32° - 43° East 237.68 feet to a pin set in the center line of the township road; thence leaving said property line, along the said center line South 60° - 01' West 95.07 feet to an iron pin; thence North 32° - 43' West 235.92 feet to the place of beginning, containing 0.5177 Acres.

### LOT B Lake Logan James Coakley Pt. NS, 600. 18, Falle Twp.

Being a part of the Northeast Quarter, Section 18, Falls Township, TIAN, RITW, Hooking County and State of Ohio, and further described as follows: Beginning at an iron pin which bears South 73° - 53' West 1282.84 feet from the Northeast corner of said Section 18; thence on the property line of Lake Logan South 58° - 57' West 95 feet to an iron pin; thence leaving said property line South 32° - 43' East 243.67 feet to an iron pin in the center line of the Township Road; thence on the said center line of the township road North 50° - 08' East 55.31 feet to a point; thence North 60° - 01' East 40.11 feet on the said center line to an iron pin; thence leaving said center line North 32° - 43' West 235.92 feet to the place of beginning, containing 0.5183 Acres.

Approved - Mathematically Hocking County Engineer's office Y

٩

P.S. 964

தய்

Donated, June 1982, I ALBERT W. SEABRIGHT, P. COUNTY ENGINEER 1949.

### JAMES COAKLEY Part NET Sec. 18, Falls Township The middle lot of 3 lots

Being a part of the North East Quarter of Section 18, Falls Township, TIAN, RI7W, Ecoking County and State of Ohio, and further described as follows:

Beginning at an iron pin on the property line of Lake Logan, the recorded course for the said property line being South  $58^{\circ} = 57^{\circ}$ West 390.63 feet, the said iron pin bears both South  $58^{\circ} = 57^{\circ}$  West 190 feet from an iron pin normer of said property line of Lake Logan, and South  $73^{\circ} = 05^{\circ}$  West 1374.82 feet from a concrete monumert (Lake Logan) marking the northeast corner of said Section 18; thence from said iron pin beginning point and on said property line of Lake Logan South  $58^{\circ} = 57^{\circ}$  West 95 feet to an iron pin; thence leaving said property line of Lake Logan South  $32^{\circ} = 43^{\circ}$  East 258.29 feet to an iron pin buried in the township road; thence along said township road, North  $50^{\circ} = 08^{\circ}$  East 95.73 feet to an iron pin buried in the road; thence North  $32^{\circ} = 43^{\circ}$  West 243.67 feet to the place of beginning, containing .5472 Acres.

Donated, June 1982, by ALBERT W. SEABRIGHT, P.E., P.S. COUNTY ENGINEER 1949 - 1964

1 <u>0</u>

1

and - Mathematury Junity Essences office 1

Approved - Mathematically Hocking County Engineer's office By\_\_\_\_\_\_Date

### LOT D Lake Logan James Coakley Pt. NET, Section 18, Falls Typ.

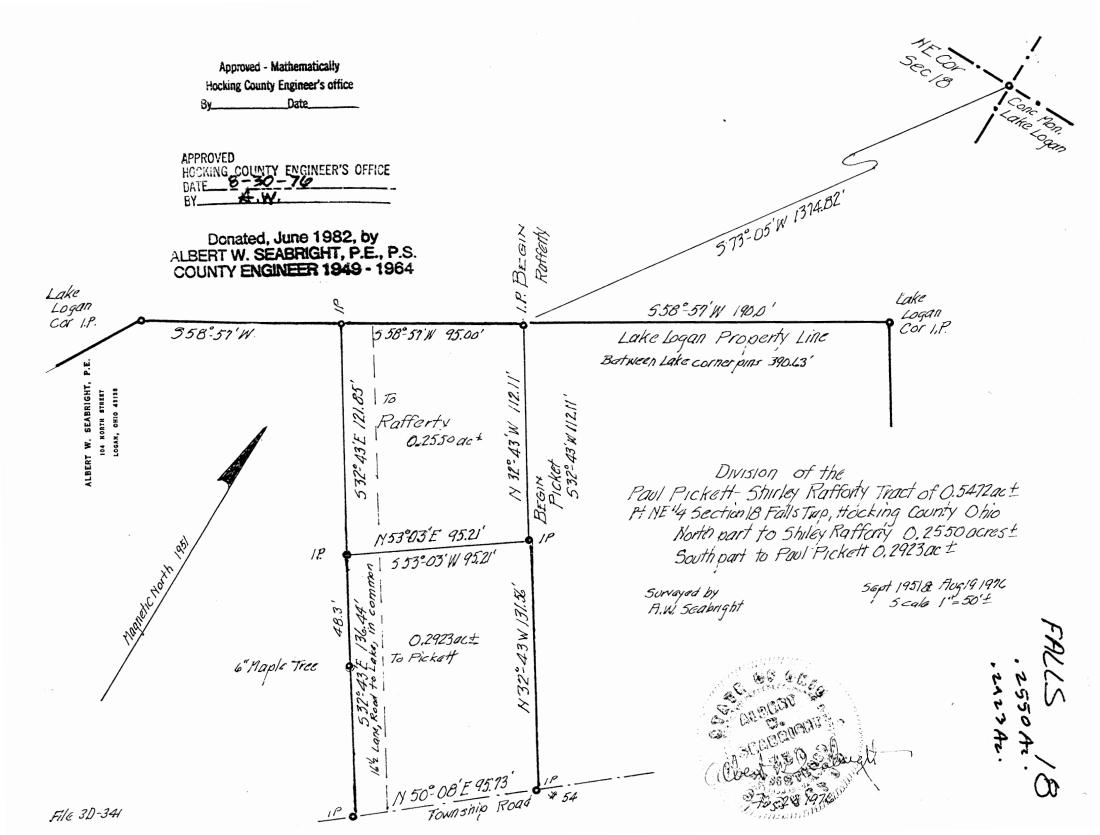
Being a part of the Northeast Quarter of Section 18, Falls Township, TIAN, R17V, Hocking County and State of Ohio, and further described as follows: Beginning at an iron pin which bears South 71° - 28' West 1552.32 feet from the Northeast corner of said Section 18; thence on the property line of Lake Logan North 58° - 57' East 87.25 feet to an iron pin; thence leaving said property line, South 32° - 43' East 258.29 feet to an iron pin set in the center line of the township road; thence on the said center line of the township road Scuth 50° - 08' West 35.32 feet to a point; thence South 76° - 53' West 55.41 feet to an iron pin; thence leaving said center line North 32° -43' West 246.74 feet to the place of beginning, containing 0.5158 Acres.

### LOT B Lake Logan James Coakley Pt. NET, Section 18, Falls Typ.

Being a part of the Northeast Quarter of Section 18, Falls Township, TIAN, R17W, Hooking County and State of Ohio, and further described as follows: Beginning at an iron pin which bears South 71° - 28' West 1552.32 feet from the Northeast corner, said Section 18; thence on the property line of Lake Logan, South 58° - 57' West 18.07 feet to an iron pin and a corner on the said property line; thence continuing on said property line South 11° -51' West 183.59 feet to a point in the center of Township Road: thence on the center line of the Township Road, the two following courses, South 76° - 45' East 136.21 feet, and North 76° -53' East 55.44 feet to an iron pin; thence North 32° - 43' West 246.74 to the place of beginning, containing 0.4824 Acres.

Approved - Mathematically Hocking County Engineer's office

> Donated, June 1982, by ALBERT W. SEABRIGHT, P.E., P.S. COUNTY ENGINEER 1949 - 1964



Approved - Mathematically Hocking County Engineer's office By\_\_\_\_\_\_Date\_\_\_\_\_

**,** ,

#### ALBERT W. SEABRIGHT, P.E. 104 HORTH STREET LOGAN, ONIO 43135

2 1

DIVISION:- PAUL PICKETT & SHIRLEY RAFFERTY - LAKE LOGAN TRACT Pt. NEL, Section 18, Falls Twp. South part to Pickett

Being a part of the Northeast Quarter of Section 18, Falls Township, T14N, R17W, Hocking County and State of Ohio, and further described as follows: Commencing at an iron pin on the property line of Lake Logan, the recorded course for said property line being South 58 degrees - 57 minutes West 390.63 feet. The said iron pin bears South 58 degrees - 57 minutes West 190 feet from an iron pin corner for said property line of Lake Logan, and South 73 degrees - 05 minutes West 1374.82 feet from a concrete monument (Lake Logan) marking the northeast corner of said Section 18; thence from said iron pin commencing point and on the east line of the Pickett-Rafferty 0.5472 acre tract recorded in Volume , Pabe South 32 degrees - 43 minutes East 112.11 feet to an iron pin set as the division point for said 0.5472 acre tract, and the place of beginning for the parcel of land herein conveyed; thence on the division line, South 53 degrees - 03 minutes West 95.21 feet to an iron pin; thence on the west line of the 0.5472 acre tract, South 32 degrees - 43 minutes East 136.44 feet to a buried iron pin in Township Road No. 54 and passing through a 6-inch Maple at 48.3 feet; thence on said road North 50 degrees - 08 minutes East 95.73 feet to a second buried iron pin; thence leaving said road and on said east line of said 0.5472 acre tract, North 32 degrees - 43 minutes West 131.56 feet to the place of beginning, containing 0.2923 acres, more or less, and being the south part of said 0.5472 acre tract.

The lane (16.5 feet wide) along the west boundary line of said 0.5472 acre tract, from Township Road #54 to the said Lake Logan property line to be held in common between the Grantees and Grantors herein, their heirs and assigns, for ingress and egress.

Further, the toilet on the south part of said 0.5472 acre tract to be held in common by the grantees and grantors herein, their heirs and assigns, for the first five years following the date of signature of this conveyance.

This description was prepared by Albert Seabright, P.E., from surveys made by him September 5, 1951, and August 19, 1976.

NOTE TO ATTORNEY - Please make any changes to the wording of the two given conditions.

Also see Pickett deed for restrictions.

Donated, June 1982, by ALBERT W. SEABRIGHT, P.E., P.S. COUNTY ENGINEER 1949 - 1964 Approved - Mathematically Hocking County Engineer's office

Br\_\_\_\_

Date

ALBERT W. SEABRIGHT, P.E. 104 NORTH STREET LOGAN, ONIO 43135 Donated, June 1982, by ALBERT W. SEABRIGHT, P.E., P.S. COUNTY ENGINEER 1949 - 1964

# DIVISION:- PAUL PICKETT & SHIRLEY RAFFERTY - LAKE LOGAN TRACT Pt. NEl Sec. 18, Falls Twp. North part to Rafferty

Being a part of the Northeast Quarter, Section 18, Falls Township, T14N, R17W, Hocking County and State of Ohio, and further described as follows: Beginning at an iron pin on the property line of Lake Logan, the recorded course for said property line being South 58 degrees - 57 minutes West 390.63 feet. The said iron pin bears both South 58 degrees -57 minutes West 190 feet from an iron pin corner for said property line of Lake Logan and South 73 degrees - 05 minutes West 1374.82 feet from a concrete monument (Lake Logan) marking the northeast corner of said Section 18; thence from said iron pin beginning point and on said property line of Lake Logan South 58 degrees - 57 minutes West 95 feet to an iron pin; thence leaving said property line of Lake Logan South 32 degrees - 43 minutes East 121.85 feet to an iron pin, a 6-inch Maple on line bears South 32 degrees -43 minutes East 48.3 feet; thence North 53 degrees - 18 minutes East 95.21 feet to an iron pin; thence North 32 degrees - 43 minutes West 112.11 feet to the place of beginning, containing 0.2550 acres, more or less, and being the north part of the 0.5472 acre Pickett-Rafferty tract recorded in Volume

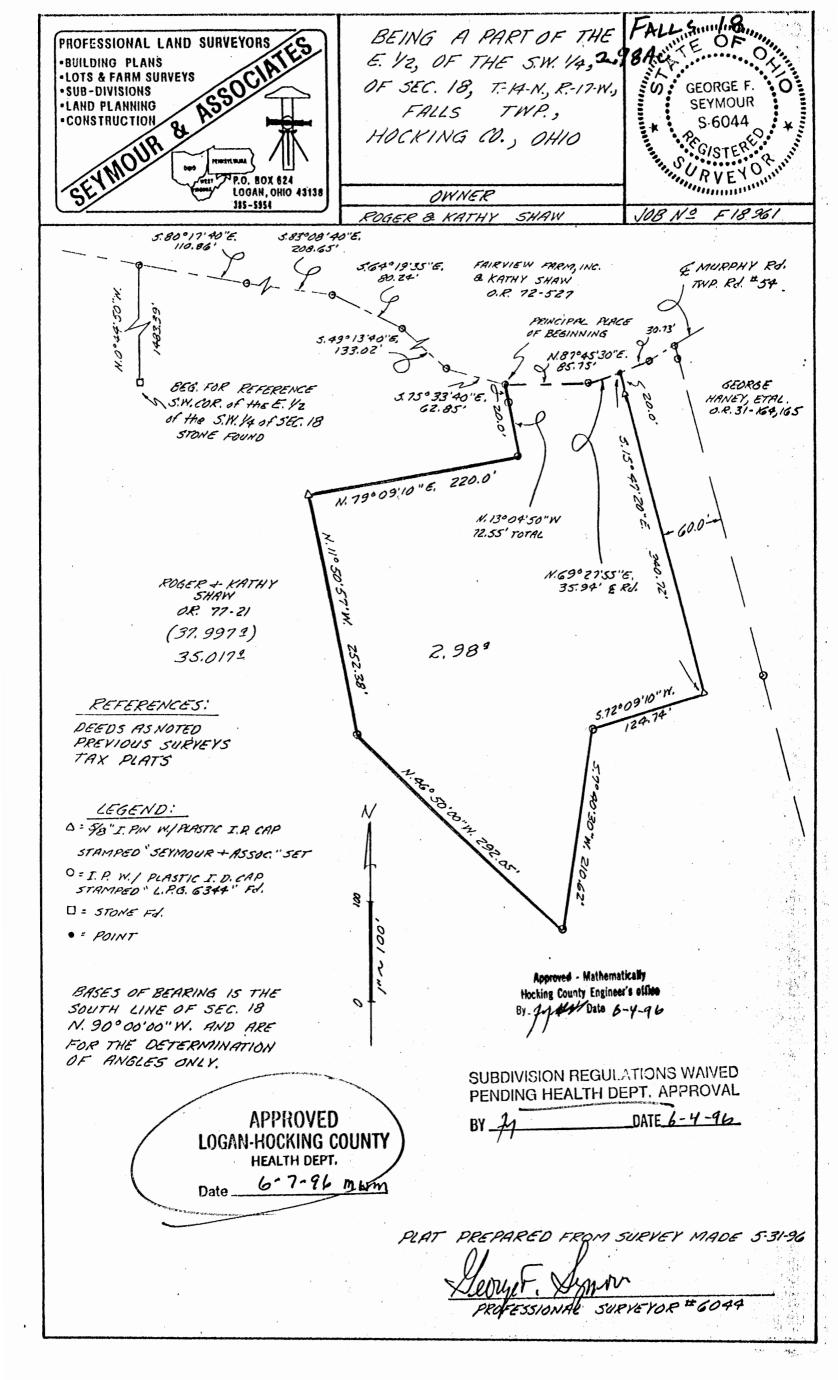
\_\_\_\_, Page \_\_\_\_.

The lane (16.5 feet wide) along the west boundary line of said 0.5472 acre tract, from Township Road #54 to the said Lake Logan property line to be held in common between the Grantees and Grantors herein, their heirs and assigns, for ingress and egress.

Further, the toilet on the south part of said 0.5472 acre tract to be held in common by the Grantees and Grantors herein, and their heirs and assigns, for the first five years following the date of signature of this conveyance.

This description was prepared by Albert Seabright, P.E., from surveys made by him September 5, 1951, and August 19, 1976.

. . .



# THIS PAGE LEFT BLANK INTENTIONALLY

Being a part of the tract of land that is now or formerly in the name of Roger and Kathy Shaw as recorded in Official Record 77 at page 21, Hocking County Recorder's Office, said tract being part of the east half of the southwest quarter of Section 18, T14N, R17W, Falls Township, Hocking County, State of Ohio and being more particularly described as follows:

Beginning, for reference, at a stone found on the southwest corner of the east half of the southwest quarter of Section 18;

Thence along the west line of the east half of the southwest quarter, North 00 degrees 44 minutes 50 seconds West a distance of 1483.39 feet to a 5/8" iron pin with a plastic identification cap stamped "L.P.G." found in the center of Township Road 54;

Thence leaving the west line of the east half of the southwest quarter and along the center of said road the following five courses:

- South 80 degrees 17 minutes 40 seconds East a distance of 110.86 feet to a 5/8" iron pin with a plastic identification cap stamped "L.P.G." found;
- 2. South 83 degrees 08 minutes 40 seconds East a distance of 208.65 feet to a 5/8" iron pin with a plastic identification cap stamped "L.P.G." found;
- 3. South 64 degrees 19 minutes 35 seconds East a distance of 80.24 feet to a 5/8" iron pin with a plastic identification cap stamped "L.P.G." found;
- South 49 degrees 13 minutes 40 seconds East a distance of 133.02 feet to a 5/8" iron pin with a plastic identification cap stamped "L.P.G." found, and;
   South 75 degrees 33 minutes 40 seconds East a distance
- 5. South 75 degrees 33 minutes 40 seconds East a distance of 62.85 feet to a 5/8" iron pin with a plastic identification cap stamped "L.P.G." found and the principal place of beginning for the tract herein described;

Thence continuing along the center of said road and along a line to the grantor the following two courses:

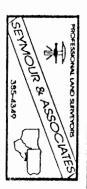
- North 87 degrees 45 minutes 30 seconds East a distance of 85.75 feet to a 5/8" iron pin with a plastic identification cap stamped "L.P.G." found, and;
- 2. North 69 degrees 27 minutes 55 seconds East a distance of 35.94 feet to a point;

Thence leaving the center of said road and with a new line through the grantor's land the following seven courses:

- 1. South 15 degrees 47 minutes 20 seconds East, passing through a 5/8" X 30" iron pin with a plastic identification cap set at 20.00 feet, going a total distance of 340.72 feet to a 5/8" X 30" iron pin with a plastic identification cap set;
- 2. South 72 degrees 09 minutes 10 seconds West a distance of 124.74 feet to a 5/8" iron pin with a plastic identification cap stamped "L.P.G." found;

[continued on page 2] Page 1 of 2

÷ 2



- 3. South 07 degrees 40 minutes 30 seconds West a distance of 210.62 feet to a 5/8" iron pin with a plastic identification cap stamped "L.P.G." found;
- 4. North 46 degrees 50 minutes 00 seconds West a distance of 292.05 feet to a 5/8" iron pin with a plastic identification cap stamped "L.P.G." found;
- 5. North 11 degrees 50 minutes 57 seconds West a distance of 252.38 feet to a 5/8" X 30" iron pin with a plastic identification cap set;
- 6. North 79 degrees 09 minutes 10 seconds East a distance of 220.00 feet to a 5/8" iron pin with a plastic identification cap stamped "L.P.G." found, and;
- 7. North 13 degrees 04 minutes 50 seconds West, passing through a 5/8" X 30" iron pin with a plastic identification cap set at 52.55 feet, going a total distance of 72.55 feet to the principal place of beginning, containing 2.98 acres, more or less, and subject to the right of way of Township Road 54 and all easements of record.

All 5/8" X 30" iron pins with plastic identification caps set are stamped "Seymour & Associates".

The bearings used in the above described tract were based on the south line of Section 18 as bearing North 90 degrees 00 minutes 00 seconds West and are for the determination of angles only.

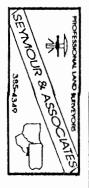
The above described tract was surveyed by George F. Seymour, Ohio Professional Surveyor No. 6044, May 31, 1996.

George F. Seymour, P.S. #6044

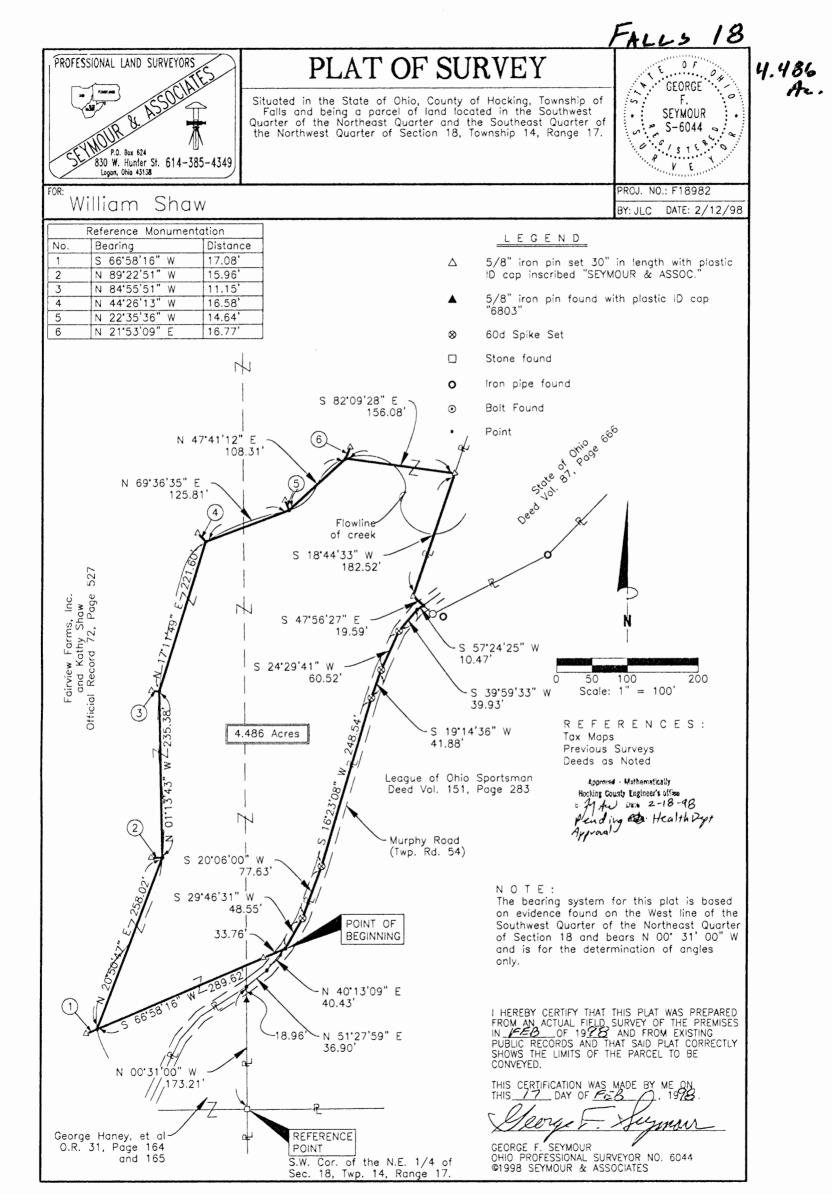
Approved - Mathematically Hocking County Engineer's office By M Date 6476

SUBDIVISION REGULATIONS WAIVED PENDING HEALTH DEPT. APPROVAL

DATE 6-4-96



Page 2 of 2



Being a part of the tract of land that is now or formerly in the name of Fairview Farms, Inc. & Kathy Shaw as recorded in Official Record 72 at page 527, Hocking County Recorder's Office, said tract being part of the southwest quarter of the northeast quarter and the southeast quarter of the northwest quarter of Section 18, T14N, R17W, Falls Township, Hocking County, State of Ohio, and being more particularly described as follows:

Beginning, for reference, at a stone found on the southwest corner of the northeast quarter of Section 18;

Thence along the west line of the southwest quarter of the northeast quarter, North 00 degrees 31 minutes 00 seconds West, passing through a 5/8" iron pin with a plastic identification cap stamped "6803" found at 154.25 feet, going a total distance of 173.21 feet to a point in the center of Township Road 54;

Thence leaving the west line of the southwest quarter of the northeast quarter and along the center of said road the following two courses:

- 1. North 51 degrees 27 minutes 59 seconds East a distance of 36.90 feet to a point, and;
- 2. North 40 degrees 13 minutes 09 seconds East a distance of 40.43 feet to a point on a grantor's line and the principal place of beginning for the tract herein described;

Thence leaving the center of said road and with a new line through the grantor's land, South 66 degrees 58 minutes 16 seconds West, passing through a  $5/8" \times 30"$  iron pin with a plastic identification cap set at 33.76 feet, going a total distance of 289.62 feet to a point in an existing stream, said point being referenced by a  $5/8" \times 30"$  iron pin with a plastic identification cap set which bears South 66 degrees 58 minutes 16 seconds West a distance of 17.08 feet;

Thence continuing with a new line within said creek the following six courses:

- North 20 degrees 50 minutes 47 seconds East a distance of 258.02 feet to a point being referenced by a 5/8" X 30" iron pin with a plastic identification cap set which bears North 89 degrees 22 minutes 51 seconds West a distance of 15.96 feet;
- North 01 degree 13 minutes 43 seconds West a distance of 235.38 feet to a point being referenced by a 5/8" X 30" iron pin with a plastic identification cap set which bears North 84 degrees 55 minutes 51 seconds West a distance of 11.15 feet;
- 3. North 17 degrees 11 minutes 49 seconds East a distance of 221.60 feet to a point being referenced by a 5/8" X 30" iron pin with a plastic identification cap set which bears North 44 degrees 26 minutes 13 seconds West a distance of 16.58 feet;
- 4. North 69 degrees 36 minutes 35 seconds East a distance of 125.81 feet to a point being referenced by a 5/8" X 30" iron pin with a plastic identification cap set which bears North 22 degrees 35 minutes 36 seconds West a distance of 14.64 feet;
- 5. North 47 degrees 41 minutes 12 seconds East a distance of 108.31 feet to a point being referenced by a 5/8" X 30" iron pin with a plastic identification cap set which bears North 21 degrees 53 minutes 09 seconds East a distance of 16.77 feet, and;
- 6. South 82 degrees 09 minutes 28 seconds East a distance of 156.08 feet to a 5/8" X 30" iron pin with a plastic identification cap set on the grantor's east line;

Thence along the grantor's east line the following two courses:

- 1. South 18 degrees 44 minutes 33 seconds West a distance of 182.52 feet to a 5/8" X 30" iron pin with a plastic identification cap set, and;
- 2. South 47 degrees 56 minutes 27 seconds East a distance of 19.59 feet to a point in the center of Township Road 54;

[continued on page 2]

Page 1 of 2

Thence continuing along the grantor's east line and along the center of said road the following seven courses:

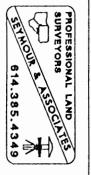
- 1. South 57 degrees 24 minutes 25 seconds West a distance of 10.47 feet to a point;
- 2. South 39 degrees 59 minutes 33 minutes West a distance of 39.93 feet to a 60d spike set;
- 3. South 24 degrees 29 minutes 41 seconds West a distance of 60.52 feet to a 60d spike set;
- 4. South 19 degrees 14 minutes 36 seconds West a distance of 41.88 feet to a 60d spike set;
- 5. South 16 degrees 23 minutes 08 seconds West a distance of 248.54 feet to a 60d spike set;
- 6. South 20 degrees 06 minutes 00 seconds West a distance of 77.63 feet to a 60d spike set, and;
- 7. South 29 degrees 46 minutes 31 seconds West a distance of 48.55 feet to the principal point of beginning, containing 4.486 acres, more or less, and subject to the right-of-way of Township Road 54 and all easements of record.

All 5/8" X 30" iron pins with plastic identification caps set are stamped "Seymour & Associates".

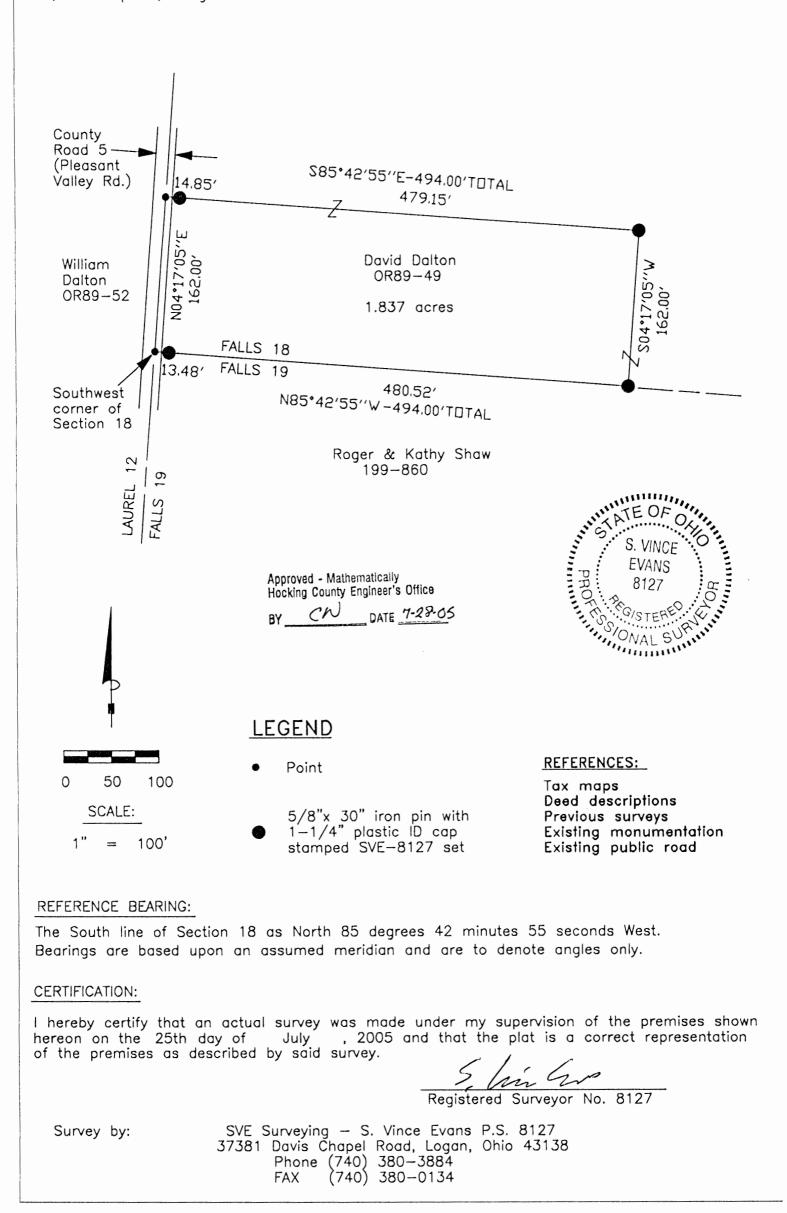
The bearings used in the above described tract were based on the west line of the southwest quarter of the northeast quarter of Section 18 as bearing North 00 degrees 31 minutes 00 seconds West and are for the determination of angles only.

The above described tract was surveyed by George F. Seymour, Ohio Professional Surveyor No. 6044, in February of 1998.

Approved - Mathematically Hocking County Engineer's office E. M. A. Dave 2-18-18 Pending Health Dys Approval



1,837 Ac. Situated in Falls Township, Hocking County, Ohio; being part of Fractional Lot 9 of Section 18, Township 14, Range 17.



Falls Twp. Sec. 18

# SURVEY DESCRIPTION OF A 1.837 ACRE TRACT FOR MINDY DAVIS

Situated in Falls Township, Hocking County, Ohio; being part of Fractional Lot 9 of Section 18, Township 14, Range 17; and being more particularly described as follows:

Being part of a 10 acre tract as described in deed book Volume OR89, Page 49 to David Dalton.

Beginning at a Point in the east lane of County Road 5 (Pleasant Valley Road), said Point being the Southwest corner of Section 18;

Thence with the west line of Section 18, North 04 degrees 17 minutes 05 seconds East a distance of 162.00 feet to a Point in the east lane of said County Road 5 (Pleasant Valley Road).

Thence leaving the west line of Section 18, South 85 degrees 42 minutes 55 seconds East a distance of 494.00 feet to a 5/8" iron pin set, passing a 5/8" iron pin set at a distance of 14.85 feet;

Thence South 04 degrees 17 minutes 05 seconds West a distance of 162.00 feet to a 5/8" iron pin set on the south line of Section 18;

Thence with the south line of Section 18, North 85 degrees 42 minutes 55 seconds West a distance of 494.00 feet, passing a 5/8" iron pin set at a distance of 480.52 feet, to the point of beginning and containing 1.837 acres, more or less, subject to the public easement of said County Road 5 (Pleasant Valley Road) and any other public or private easements of record.

The above 1.837 acre survey was based upon information obtained from tax maps, deed descriptions, previous surveys, existing monumentation, and an existing public road. The reference bearing for this survey is the South line of Section 18 as North 85 degrees 42 minutes 55 seconds West. Bearings are based upon an assumed meridian and are to denote angles only.

All iron pins set by this survey are 5/8" by 30" and are capped by a 1-1/4" plastic identification cap stamped "SVE-8127".

The above described property was surveyed by S. Vince Evans, Ohio Registered Surveyor No. 8127, on July 25, 2005.


5. hin him


S. Vince Evans, P. S. 8127

Survey by: SVE Surveying S. Vince Evans, P. S. 8127 37381 Davis Chapel Road Logan, Ohio 43138 Phone (740) 380-3884 FAX (740) 380-0134



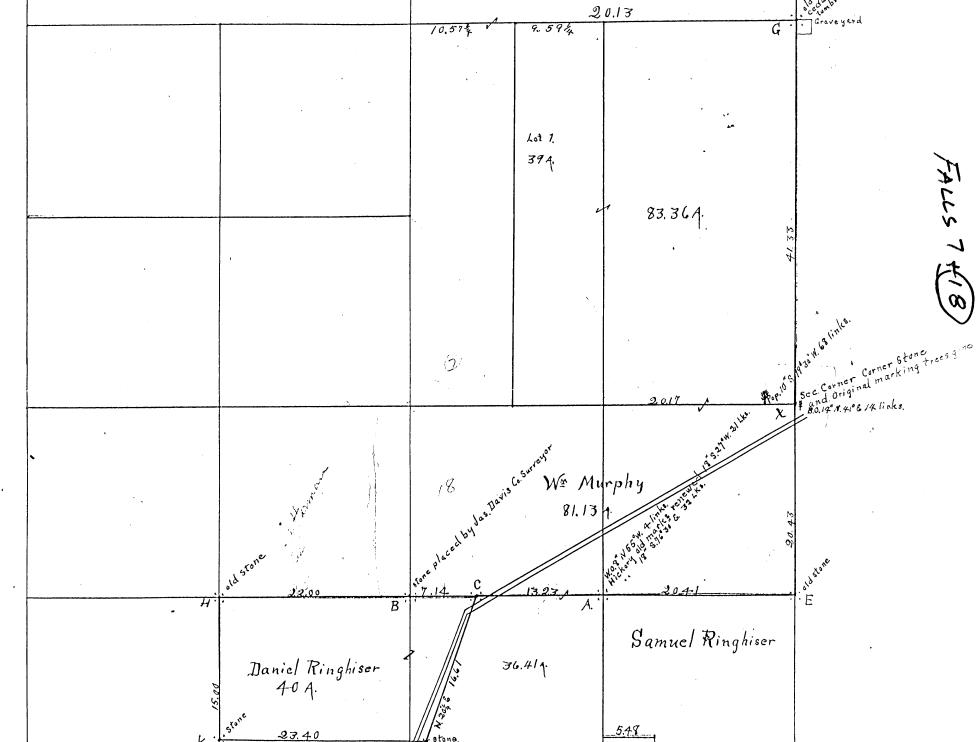
Approved - Mathematically Hocking County Engineer's Office BY CM DATE 7-28-05



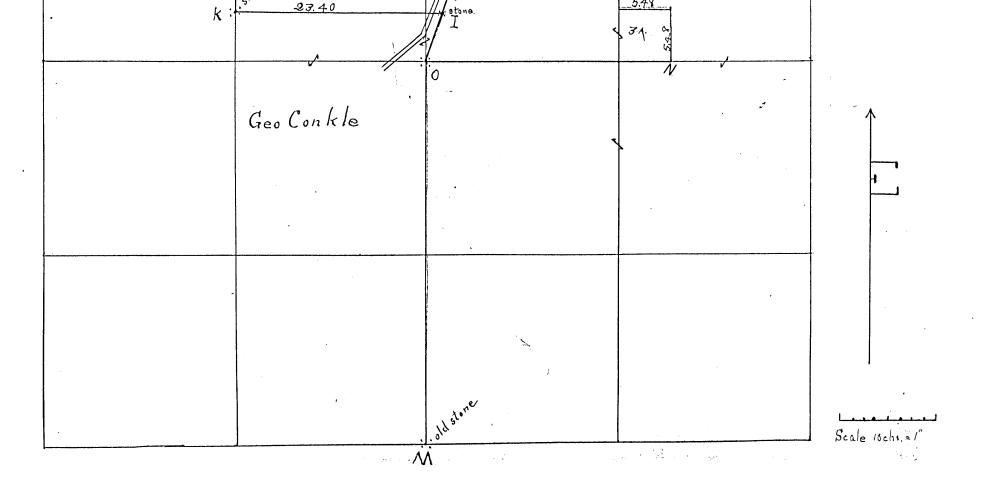


# Geo Blum

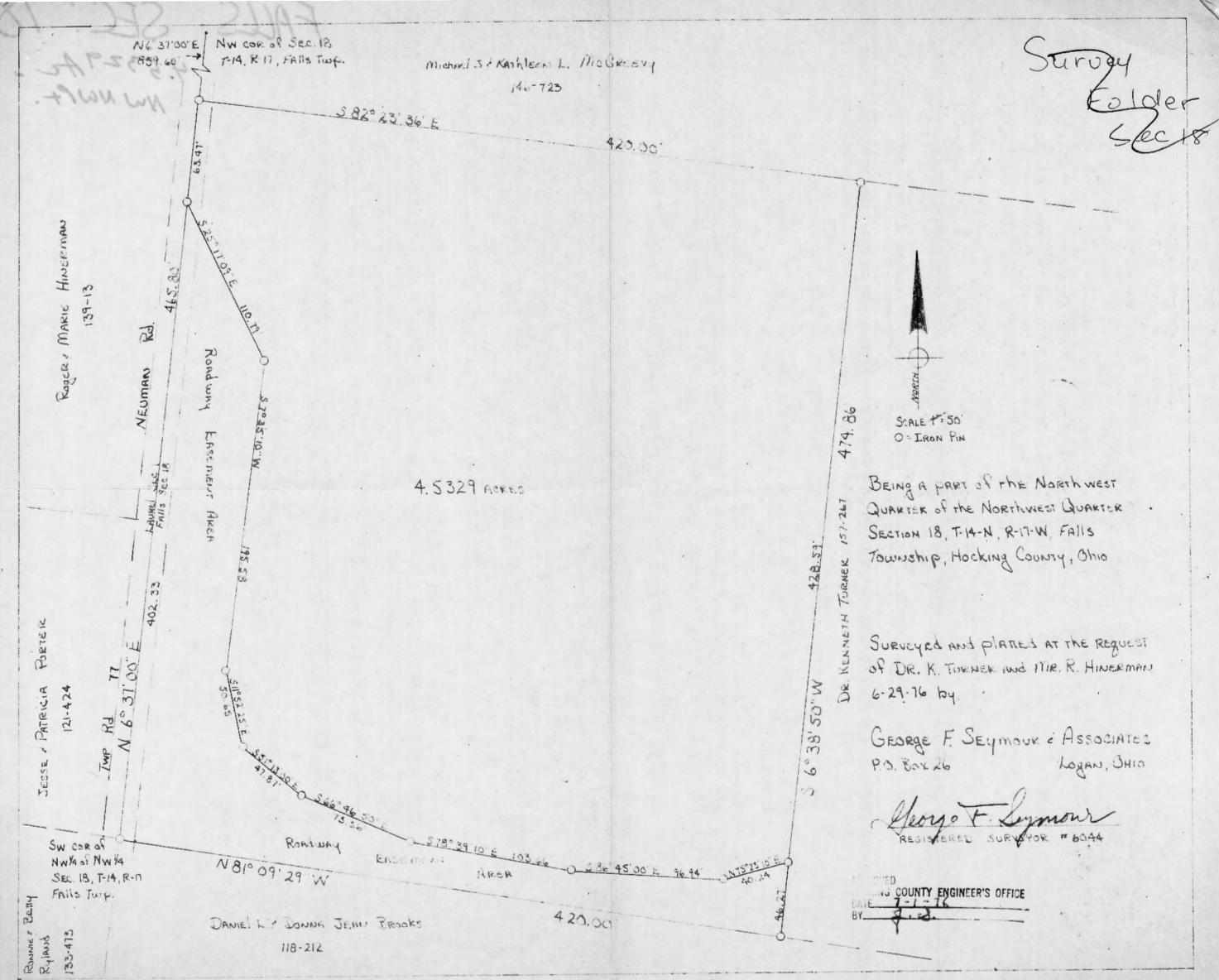
ton tree by the



9.34 3Thinks



134 Secs 7 & 18 Tp 14 A 17 Survey made Jan 12th 1907 at request of W= Murphy Found old stone at E Ran line EB Missed stone at Bix" Corrected line at A and placed tile 4" on end with stone ontop. Began at E. ran line EXG Found Sec corner at X unmarked Missed old stone at G 4/22Ks. Corrected line marked witness trees at X James Bebout S.H.C. Made Survey HBCINMK at request of Geo Konkle Aug. 1906 Found ald stone at H. Ran line HBC Found stone at B. Placed stone at C on line HB extended at distance as given by deeds and plat book A in file in Recorders office of Hocking Co. Ran line CIO distance called forin plat Nomarks at O Found old stone at M. Ran MO. Ran NO. Placed stone at O at intersection of lines CO. MO " NO Took Kat distance from H to make KHCI contain 40 acres Ran KI parallel to HC Placed Stone on KI hear I in public road FROM RECORD OF SURVEYS BOOK #1 PAGE 154+155 HOCKING COUNTY ENGINEERS OFFICE • • ...... -----



FALLS #

P 44, Box 26.

GEORGE F. SEYMOUR & ASSOCIATES Engineering, Surveying & Mapping Service 1013 West Hunter Street Logan, Ohio 43138

Phone: 614/385-6150

5 16

Being a part of the Northwest Quarter of the Northwest Quarter of Section 18, T14N, R17W, Falls Township, Hocking County, State of Ohio, and more particularly described as follows:

Beginning at an iron pin found on the west line of Section 18, T14N R17W, at the southwest corner of an 8.0193 acre tract as recorded in Deed Book 146, page 723, Hocking County Recorder's Office, said iron pin being further referenced to the northwest corner of Section 18 which bears North 6° 37' East 859.60 feet;

Thence leaving the west line of Section 18 and along the south line of said 8.0193 acre tract South 82° 23' 36" East a distance of 420.00 feet to an iron pin;

Thence leaving said south line of the 8.0193 acre tract South 6° 38' 50" West a distance of 474.86 feet to an iron pin in the south line of the north half of the west half of the northwest quarter of Section 18;

Thence along said south line North 81° 09' 29" West a distance of 420.00 feet to an iron pin set on the west line of Section 18 in Township Road No. 77;

Thence with said township road and along the west line of Section 18 North 6° 37' East a distance of 465.80 feet to the place of beginning, containing 4.5329 acres, more or less, subject to all legal highways and easements of record.

The above described tract was surveyed by George F. Seymour, Registered Surveyor No. 6044, June 29, 1976.

Heorget Auguraus

**P.O.** Box 26

Description of easement retained by grantor.

Beginning at the iron pin set at the southwest corner of the above described tract;

Thence along the west line of the above described tract North 6° 37' East a distance of 402.33 feet to an iron pin;

Thence leaving said west line South 25° 17' 09" East a distance of 110.79 feet to an iron pin;

Thence South 7° 35' 10" West a distance of 195.58 feet to an iron pin;

Thence South 11° 52' 25" East a distance of 50.65 feet to an iron pin;

Thence South 51° 13' East a distance of 47.87 feet to an iron pin; Thence South 66° 46' 50" East a distance of 73.36 feet to an iron

pin;

Thence South 78° 39' 10" East a distance of 103.66 feet to an iron pin;

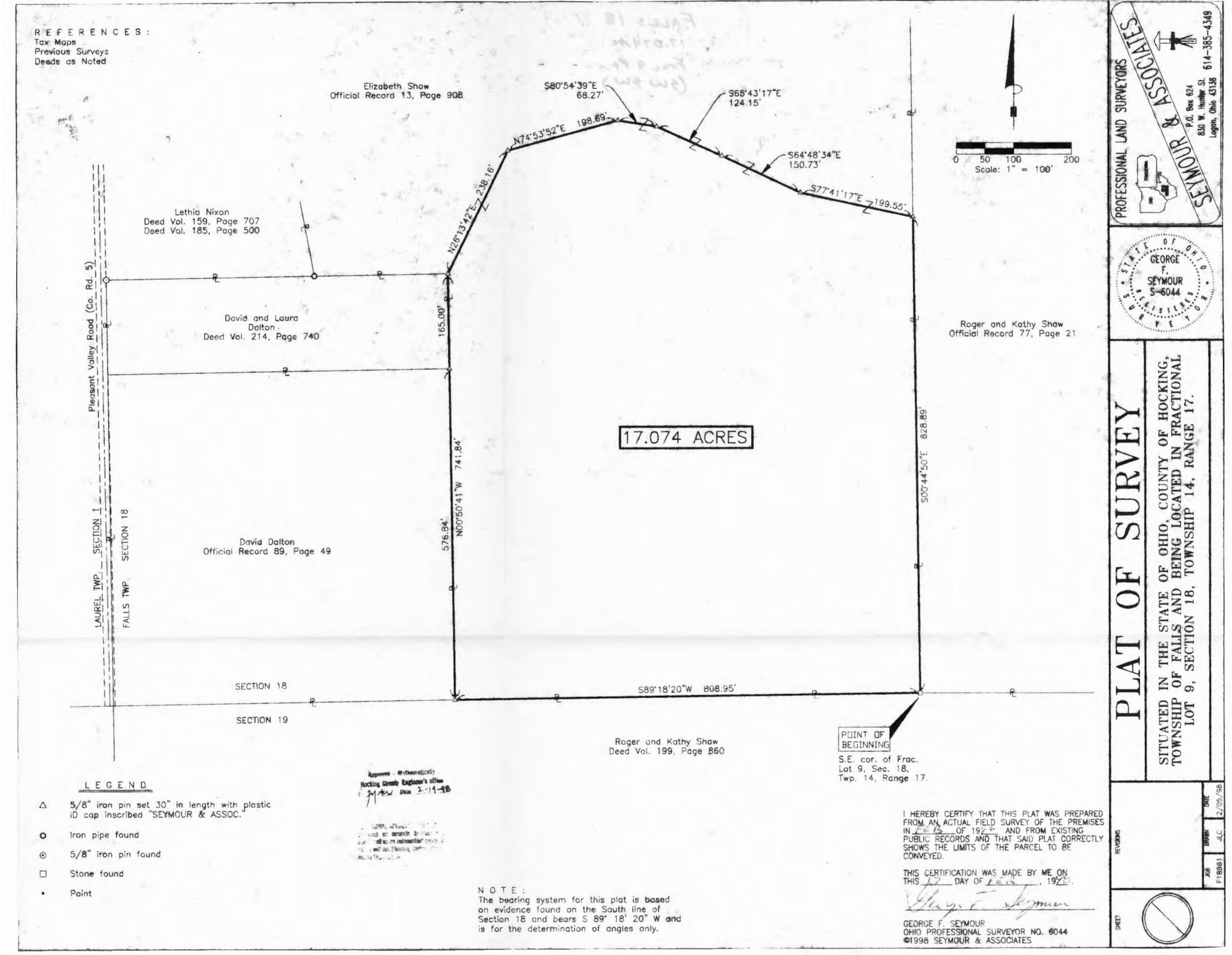
Thence South 86° 45' East a distance of 96.94 feet to an iron pin; Thence North 75° 23' 10" East a distance of 40.24 feet to an iron pin on the east line of the above described tract;

Thence along the east line South 6° 38' 50" West a distance of 46.27 feet to the iron pin at the southeast corner of the above described tract;

Thence along the south line of said tract North 81° 09' 29" Wester distance of 420.00 feet to the place of beginning.

,

APPROVED HOCKING COUNTY ENGINEER'S OFFICE DATE



Being a part of the tract of land that is now or formerly in the name of Elizabeth Shaw as recorded in Official Record 13 at page 908, Hocking County Recorder's Office, said tract being part of Fractional Lot 9 in Section 18, T14N, R17W, Falls Township, Hocking County, State of Ohio, and being more particularly described as follows:

Beginning at a stone found on the southeast corner of Fractional Lot 9 and a grantor's corner and the south line of Section 18;

Thence along the south line of Fractional Lot 9, South 89 degrees 18 minutes 20 seconds West a distance of 808.95 feet to a 5/8" X 30" iron pin with a plastic identification cap set;

Thence leaving the south line of Fractional Lot 9 and along a line to the grantor, North 00 degrees 50 minutes 41 seconds West, passing through a  $5/8" \times 30"$  iron pin with a plastic identification cap set at 576.84 feet, going a total distance of 741.84 feet to a  $5/8" \times 30"$  iron pin with a plastic identification cap set on a grantor's corner;

Thence with a new line through the grantor's land the following six courses:

- 1. North 26 degrees 13 minutes 42 seconds East a distance of 238.16 feet to a 5/8" X 30" iron pin with a plastic identification cap set;
- 2. North 74 degrees 53 minutes 52 seconds East a distance of 198.69 feet to a 5/8" X 30" iron pin with a plastic identification cap set;
- 3. South 80 degrees 54 minutes 39 seconds East a distance of 68.27 feet to a 5/8" X 30" iron pin with a plastic identification cap set;
- 4. South 65 degrees 43 minutes 17 seconds East a distance of 124.15 feet to a 5/8" X 30" iron pin with a plastic identification cap set;
- 5. South 64 degrees 48 minutes 34 seconds East a distance of 150.73 feet to a 5/8" X 30" iron pin with a plastic identification cap set, and;
- 6. South 77 degrees 41 minutes 17 seconds East a distance of 199.55 feet to a 5/8" X 30" iron pin with a plastic identification cap set on the grantor's east line;

Thence along the grantor's east line, South 00 degrees 44 minutes 50 seconds East a distance of 828.89 feet to the point of beginning, containing 17.074 acres, more or less, and subject to all easements of record.

All 5/8" X 30" iron pins with plastic identification caps set are stamped "Seymour & Associates".

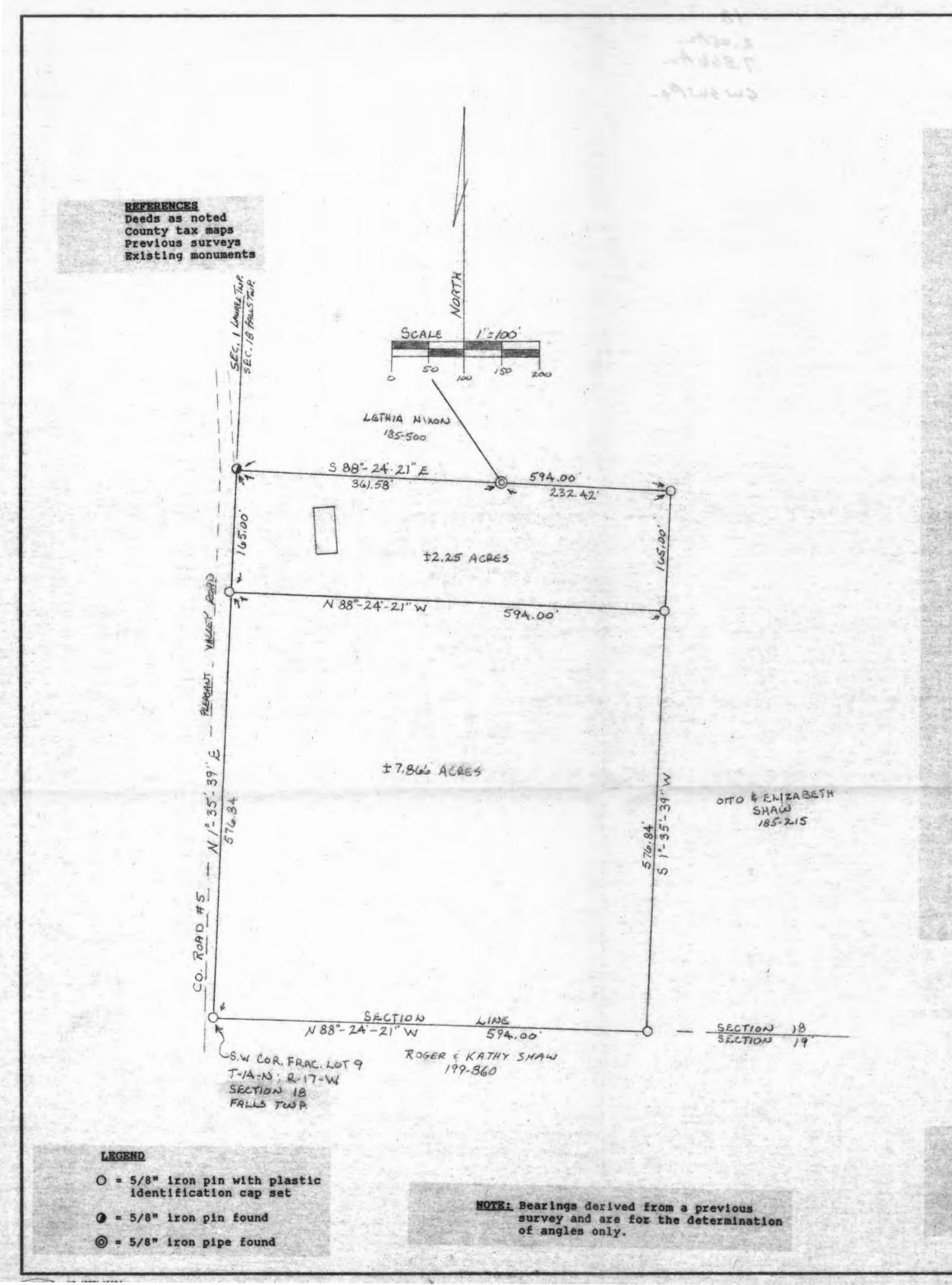
The bearings used in the above described tract were based on the south line of Section 18 as bearing South 89 degrees 18 minutes 20 seconds West and are for the determination of angles only.

The above described tract was surveyed by George F. Seymour, Ohio Professional Surveyor No. 6044, in February of 1998.

Hocking County Engineer's office - MALL Usie 2-19-98

the first and the britting since an experience of the britting since an experience of the britting since and the britting without Planning Commission at the britting begin by a since the britting britting based on the britting begin by a since th





DESCRIPTION OF SURVEY FOR EDWARD DALTON

4349

-385-

[614]

tan

E 5

5

1.0

3

HA AH

003Z 1 1 D

Rr0

1440

ZARO

OA ZO

HD NHH

FOZYI

0 100

AH40

ROULT

FEI O

3H . HI LH

OH NHH

HOHOH

KO ZO 4 Z3

Un

ATE

6

OF

GEORGE F.

SEYMOUR

\$-6044

00HA THH AHH

OZEJ ZHOJ

6

. .

DOIA

431

ohio

TRACT 1

Being a part of the tract of land in the name of Bdward and Maxime Dalton as recorded in Deed Book 210 at page 234, Nocking County Recorder's Office, said tract being situated in Practional Lot 9 in the southwest quarter of Section 18, 7148, R178, Falls Township, Hocking County, State of Ohio, and more particularly described as follows:

Beginning at a 5/8" iron pin with a plastic identification cap set on the southwest corner of Practional Lot 9 in Section 18, 1148, 8178;

Thence with the west line of said fractional lot, North 1 degree 35 minutes 39 seconds East a distance of 576.44 feet to a 5/8" iron pin with a plastic identification cap set;

Thence leaving said west line, South 88 degrees 24 minutes 21 seconds Rast a distance of 594.00 feet to a 5/8" iron pin with a plastic identification cap set on the grantor's east line;

Thence along said east line, South 1 degree 35 minutes 39 seconds West a distance of 576.84 feet to a 5/8" iron pin with a plastic identification cap set on the grantor's southeast corner;

Thence along the grantor's south line, North 88 degrees 24 minutes 21 seconds West a distance of 594.00 feet to the place of beginning, containing 7.866 acres, more or less, subject to the right of way of County Road 5 and all easements of record.

The bearings used in the above described tract were based on a previous survey and are for the determination of angles only.

The above described tract was surveyed by George F. Seymour, Ohio Registered Surveyor No. 6044, Hay 23, 1990.

TRACT 2

Being a part of the tract of land in the name of Bdward and Maxime Dalton as recorded in Deed Book 210 at page 234, Nocking County Recorder's Office, said tract being situated in Practional Lot 9 in the southwest guarter of Section 18, 1148, R17W, Falls Township, Nocking County, State of Ohio, and more particularly described as follows:

Beginning at a 5/8" iron pin with a plastic identification cap set on the west line of Practional Lot 9 in Section 16, 7148, 8178, from which a 5/8" iron pin with a plastic identification cap set on the southwest corner of said fractional lot bears South 1 degree 35 minutes 39 seconds West a distance of 576.84 feet;

Thence along the west line of said fractional lot, North 1 degree 35 minutes 39 seconds Rast a distance of 165.00 feet to a 5/8" iron pin found on the grantor's northwest corner;

Theace leaving said west line and along the grantor's north line, South 88 degrees 24 minutes 21 seconds East, passing through a 5/8" from pipe found at 361.58 feet, going a total distance of 594.00 feet to a 5/8" iron pin with a plastic identification cap set on the grantor's northeast corner;

Thence along the grantor's east line, South 1 degree 35 minutes 39 seconds West a distance of 165.00 feet to a 5/8" iron pin with a plastic identification cap set;

Thence leaving the grantor's east line, North 88 degrees 24 minutes 21 seconds West a distance of 594.00 feet to the place of beginning, containing 2.25 acres, more or less, subject to the right of way of County Road 5 and all easements of record.

The bearings used in the above described tract were based on a previous survey and are for the determination of angles only.

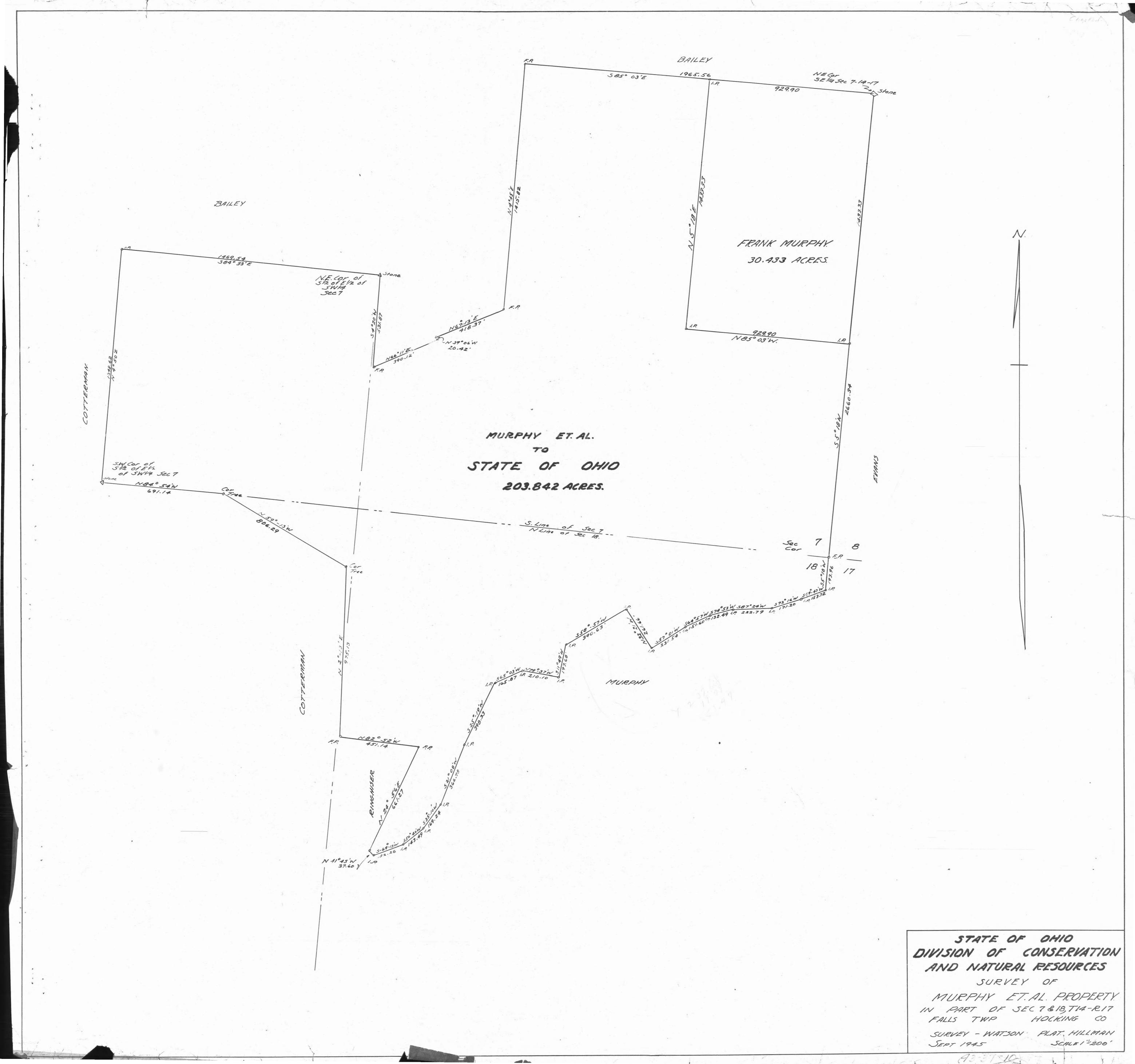
The above described tract was surveyed by George F. Seymour, Ohio Registered Surveyor No. 6011, May 23, 1990.

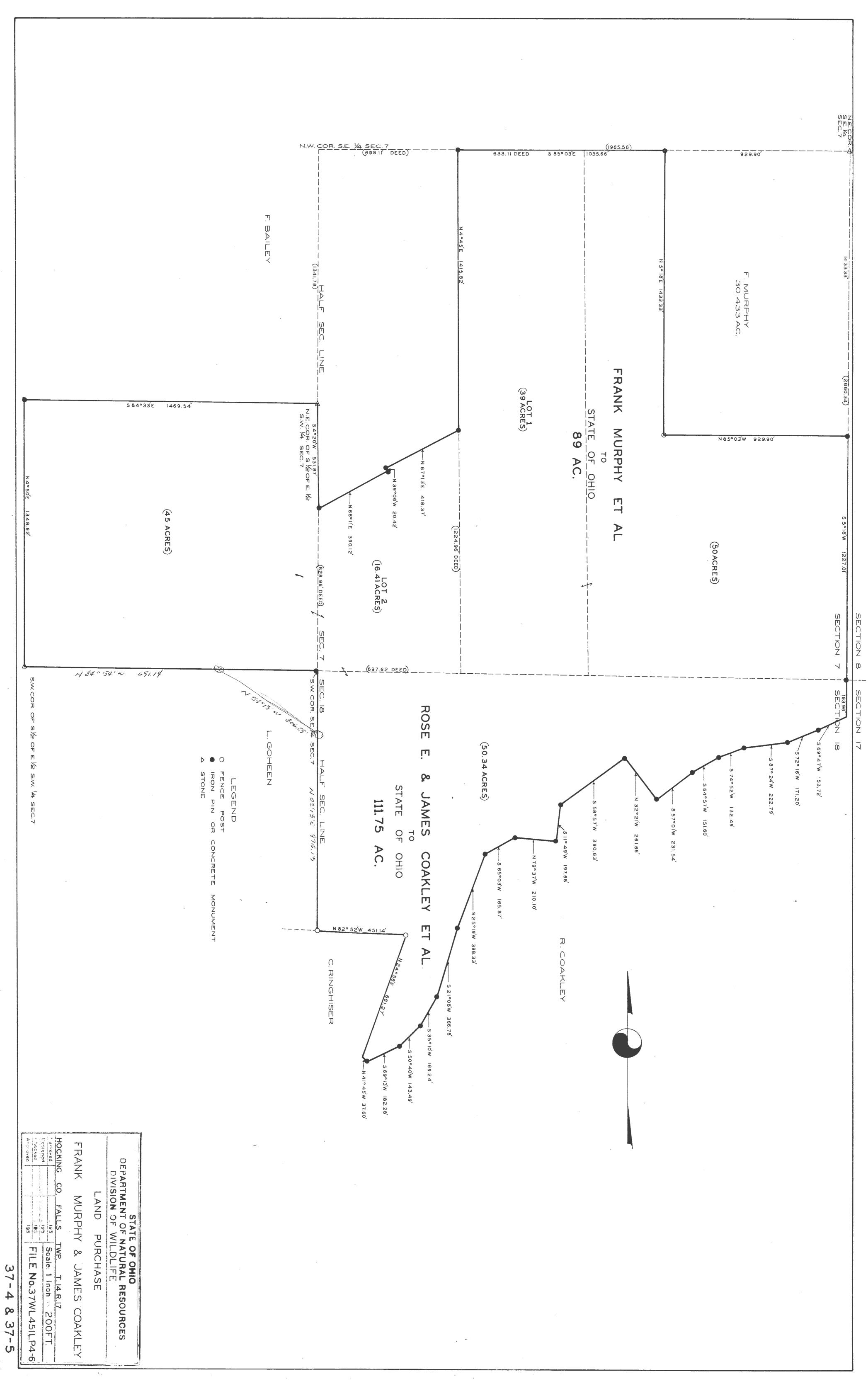
nd - Mathematical g County Engineer's office Ry P.F.N Date 5-25-90

SUBDIVISION REGULATIONS WAIVED PENDING HEALTH DEPT APPROVAL - See Deep BY R FN 5-2590

I hereby certify that an actual survey was made under my direct supervision of the premises shown hereon on the 23rd day of May 1990; and that the plat is a correct representation of the premises as determined by said survey. I further certify that there are no encroachments either way across any boundary except as shown hereon.



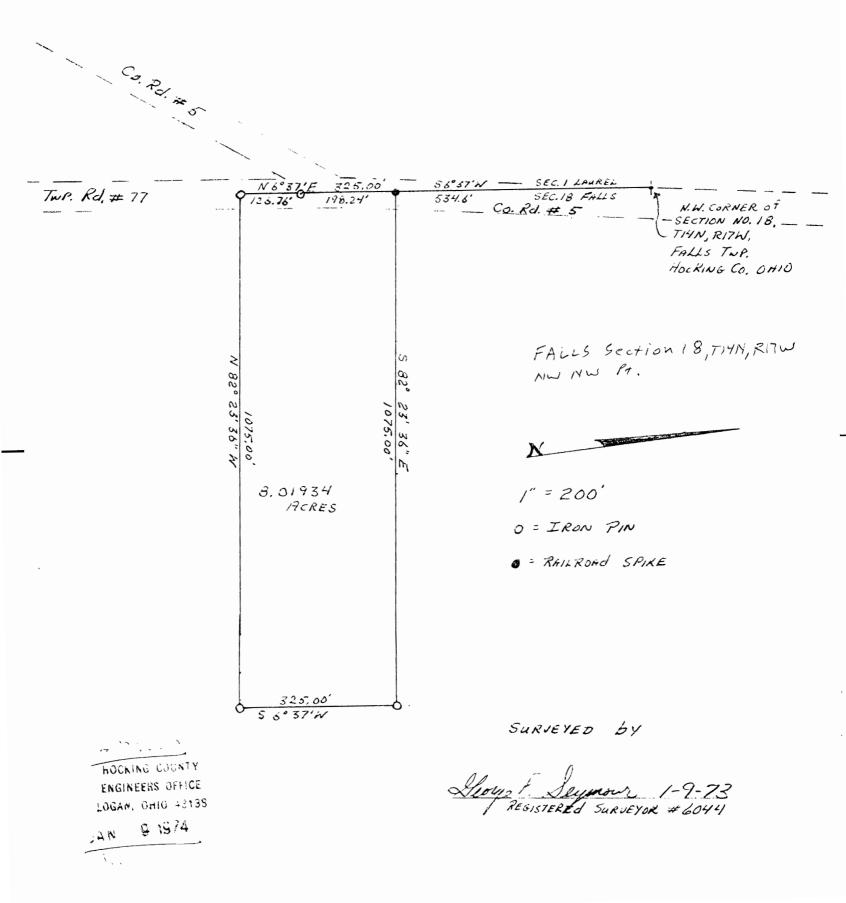






GEORGE F. SEYMOUR & ASSOCIATES Engineering, Surveying & Mapping Service 1013 West Hunter Street Logan, Ohio 43138

Phone: 614/385-6150



## **EXHIBIT A - DESCRIPTION**

Being a part of the Northwest Quarter of the Northwest Quarter of Section 18, T14N, R17W, Falls Township, Hocking County, Ohio and more particularly described as follows:

Beginning at a railroad spike in the center of County Road No. 5 said spike being on the West line of Section No. 18, South 6° 37' West 534.6 feet of the Northwest corner of said Section No. 18, T14N, R17W;

Thence leaving said county road, South 82° 23' 36" East 1075.00 feet to an iron pin;

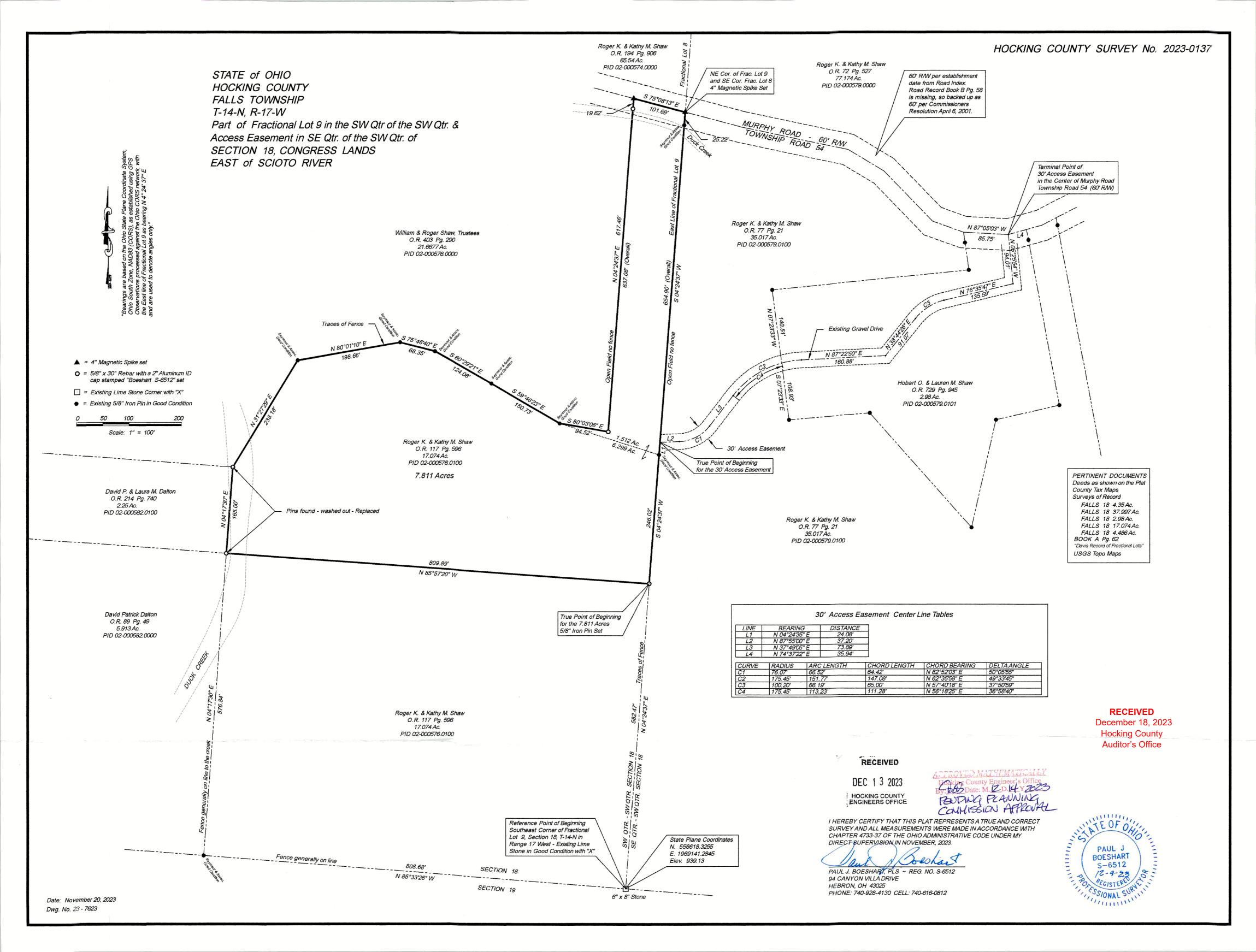
Thence South 6' 37' West 325.00 fect to an iron pin;

Thence North 82° 23' 36" West 1075.00 feet to an iron pin in the center of Township Rd. No. 77;

Thence with the center of said township road North 6<sup>•</sup> 37' East 325.00 feet to the place of beginning, containing 8.01934 acres, more or less, and subject to all legal highways, rights of way and leases of record, if any.

The description for the tract of land herein conveyed was prepared from a survey by George F. Seymour, Ohio Registered Surveyor Number 6044, on January 9, 1974.

APPROVED MATHEMATICALLY Hocking County Engineer's Office By: <u>JE</u> Date: M. <u>[D. 1. Y. 1979</u> Description Taken From Deed 01-9-2019 Jil



# PAUL J. BOESHART, PLS Email: pjboeshart@hotmail.com

# 94 CANYON VILLA DRIVE HEBRON, OH 43025

Ph: 740-928-4130

November 21, 2023

Job No. 23-7623

HOCKING COUNTY SURVEY No. 2023 - 0137

Surveyor's Description ~ 7.811 ACRES

Situated in and part of Fractional Lot 9 in the Southwest Quarter of the Southwest Quarter of Section 18 in Falls Township, Township 14 North in Range 17 West in the Congress Lands East of the Scioto River in Hocking County, Ohio. The parcel herein described is known as being a part of the lands conveyed to **Roger K. & Kathy M. Shaw** as described in Official Record 117 on Page 596 (17.074 acres by deed) and part of the lands conveyed to **William & Roger Shaw, Trustees** as described in Official Record 403 on Page 290 (21.6677 Acres by deed) and is better described as follows:

**Commencing** for a reference at an existing Lime stone corner (Approx. 6" x 8") with an "X" at the Southeast corner of Fractional Lot 9 in the Southwest Quarter of the Southwest Quarter of Section 18 on the Northline of Section 19;

**Thence**, leaving the said Section line and with the east line of the said Fractional Lot 9 and the west line of Roger K. & Kathy M. Shaw (O.R. 77 Pg. 21 – 35.017 ac. by deed), North 4 degrees 24 minutes 37 seconds East, 582.47 feet to a set 5/8" iron pin and the True Point of Beginning for the 7.811 acres;

**Thence**, through the Roger K. & Kathy M. Shaw 17.074 acres parcel on a new line, **North 85 degrees 57 minutes 20 seconds West, 809.89 feet** to a set 5/8" iron pin on the bank of Duck Creek at the southwest corner of David P. & Laura M. Dalton (O.R. 214 Pg. 740 – 2.25 Ac. by deed);

Thence, with the east line of the said Dalton parcel, North 4 degrees 17 minutes 30 seconds East, 165.00 feet to a set 5/8" iron pin on the bank of said Duck Creek;

**Thence**, leaving the said Dalton parcel and with the lines of William & Roger Shaw, Trustees (O.R. 403 Pg. 290 - 21.6677 Ac. by deed) and generally following an existing fence, the following (5) five courses:

- 1.) North 31 degrees 27 minutes 29 seconds East, 238.18 feet to an existing 5/8" iron pin (Seymour and Assoc good condition);
- 2.) Thence, North 80 degrees 01 minutes 10 seconds East, 198.66 feet to an existing 5/8" iron pin (Seymour and Assoc good condition);
- 3.) Thence, South 75 degrees 46 minutes 40 seconds East, 68.35 feet to an existing 5/8" iron pin (Seymour and Assoc good condition);
- 4.) Thence, South 60 degrees 29 minutes 21 seconds East, 124.08 feet an existing 5/8" iron pin (Seymour and Assoc good condition);
- 5.) Thence, South 59 degrees 46 minutes 23 seconds East, 150.73 feet to an existing 5/8" iron pin (Seymour and Assoc good condition);

**Thence,** on new lines through the William & Roger Shaw 21.6677 acres parcel, the following (2) two courses:

- 1.) South 80 degrees 03 minutes 06 seconds East, 94.52 feet to a set 5/8" iron pin;
- Thence, North 4 degrees 24 minutes 37 seconds East, passing a set 5/8" iron pin on the north side of Duck Creek at 617.46 feet, a total distance of 637.08 feet to a set 4" Magnetic Spike on the south line of Roger K. & Kathy M. Shaw (O.R. 194 Pg. 906 – 65.54 Acres), in the center of Murphy Road (Township Road 54 – 60' R/W);

**Thence**, with the center of the said road and the south line of the said 65.54 acres, **South 75 degrees 08 minutes 13 seconds East, 101.69 feet** to a set 4" Magnetic Spike at the northeast corner of Fractional Lot 9, the same being the southeast corner of Fractional Lot 8 and the northwest corner of Roger K. & Kathy M. Shaw (O.R. 77 Pg. 21 – 35.017 acres – by deed);

**Thence**, leaving the said road and with the west line of the said Shaw 35.017 acres parcel, the same being the east line of Fractional Lot 9, **South 4 degrees 24 minutes 37 seconds West**, passing an existing 5/8" iron pin (Seymour & Assoc. – good condition) at 25.22 feet, a total distance of **654.90 feet** to an existing 5/8" iron pin (Seymour & Assoc. good condition) on the northeast corner of the Roger K. & Kathy M. Shaw (O.R. 117 Pg. 596 – 17.074 Ac by deed) on the east line of said Fractional Lot 9;

Thence, with the east line of the said Fractional Lot 9, South 4 degrees 24 minutes 37 seconds West, 246.02 feet to the True Point of Beginning.

**Containing 7.811 Acres,** of which, 1.512 acres is out of the William & Roger Shaw, Trustees 21.6677 acres, 6.299 acres are out of Roger K. & Kathy M. Shaw's 17.074 acres, and being subject to all legal roads, easements, and restrictions of record.

ALSO, an ACCESS EASEMENT, 30 feet in width with the center line of the easement described as follows:

Situated in and part of Fractional Lot 9 in the Southwest Quarter of the Southwest Quarter of Section 18 in Falls Township, Township 14 North in Range 17 West in the Congress Lands East of the Scioto River in Hocking County, Ohio. The Access Easement herein described is known as being a part of the lands conveyed to **Roger K. & Kathy M. Shaw** as described in Official Record 77 on Page 21 (35.017 acres by deed) and part of the lands conveyed to **Hobart O. & Lauren M. Shaw** as described in Official Record 729 on Page 945 (2.98 Acres by deed) and the center line of said easement (being 15 feet on either side of said center line) is better described as follows:

**Commencing** for a reference at an existing stone corner at the Southeast corner of Fractional Lot 9 in the Southwest Quarter of the Southwest Quarter of Section 18 on the Northline of Section 19;

**Thence**, leaving the said Section line and with the east line of the said Fractional Lot 9 and the west line of Roger K. & Kathy M. Shaw (O.R. 77 Pg. 21 – 35.017 ac. by deed), North 4 degrees 24 minutes 37 seconds East, passing a set 5/8" iron pin at 582.47 feet and an existing 5/8" iron pin at 828.49 feet, a total distance of 852.57 feet to the True Point of Beginning of the center line of the Access Easement in the center of a gravel drive;

**Thence**, through the Roger K. & Kathy M. Shaw parcel (O.R. 77 Pg. 21 - 35.017 acres by deed) and Hobart O. & Lauren M. Shaw parcel (O.R. 729 Pg. 945 – 2.98 acres by deed) the following (9) courses:

- 1.) North 87 degrees 55 minutes 00 seconds East, 37.20 feet to a point of curve;
- 2.) Thence, along a curve to the left, Curve Data: Delta = 50 degrees 05 minutes 55 seconds, Radius = 76.07 feet, Arc = 66.52feet, North 62 degrees 52 minutes 03 seconds East, 64.42 feet along the chord to a point;
- 3.) Thence, North 37 degrees 49 minutes 05 seconds East, 73.89 feet to a point of curve;
- 4.) Thence, along a curve to the right, Curve Data: Delta = 49 degrees 33 minutes 45 seconds, Radius = 175.45 feet, passing the west line of Hobart O. & Lauren M. Shaw at 113.23 feet along the arc, Arc = 151.77 feet, North 62 degrees 35 minutes 58 seconds East, 147.08 feet along the chord to a point;
- 5.) Thence, North 87 degrees 22 minutes 50 seconds East, 160.88 feet to a point;
- 6.) Thence, North 38 degrees 44 minutes 26 seconds East, 91.07 feet to a point of curve;
- 7.) Thence, along a curve to the right, Curve Data: Delta = 37 degrees 50 minutes 59 seconds, Radius = 100.20 feet, Arc = 66.19 feet, North 57 degrees 40 minutes 18

seconds East, 65.00 feet along the chord to a point;

- 8.) Thence, North 76 degrees 35 minutes 47 seconds East, 135.59 feet to a point;
- Thence, North 5 degrees 25 minutes 54 seconds West, 94.01 feet to a terminal point in the center of Murphy Road (Township Road 54 – 40' R/W);

The above describe easement is subject to all legal roads, easements, and restrictions of record.

All iron pins set are 5/8" x 30" Rebar with a 2" Aluminum ID cap stamped Paul J. Boeshart, S-6512.

"Bearings are based on the Ohio State Plane Coordinate System, Ohio South Zone, NAD83 (CORS), as established using GPS Observations processed against the Ohio CORS network, with the east line of Fractional Lot 9 as bearing North 4 degrees 24 minutes 37 seconds East, and are used to denote angles only.

I, Paul J. Boeshart, hereby certify that the above description represents a true and correct survey and all measurements were made under my direct supervision in accordance with Chapter 4733-37 of the Ohio Administration Code in November, 2023.

Does hast

Paul J. Boeshart, Professional Land Surveyor Registration No. S-6512

# RECEIVED

DEC 1 3 2023 HOCKING COUNTY ENGINEERS OFFICE

EOFOR "The protection PAUL J BOESHART 6512 -9-23 ESSIONAL SUR

OVED MATHEMATICALLY BUDING PLANNING COMMISSION APPROVAC

RECEIVED December 18, 2023 Hocking County Auditor's Office