

Situated in the Township of Goodhope, County of Hocking, State of Ohio and being a part of Section 15, Township 13, Range 18 and bounded and described as follows:

Beginning at an iron pin in the East right-of-way line of the Hocking Canal S 13°E 1357.36 feet distant from its intersection with the North line of Goodhope Township; thence N 82° 30'E 918.45 feet to an iron pin; thence N 51° 15'E 264.75 feet to an iron pin; thence N 66° 03'E 73.30 feet to an iron pin in the centerline of Township Road 118 [passing an iron pin at 58.20 feet]; thence with said centerline S 34° 48'E 446.12 feet to an iron pin; thence continuing with said centerline S 10° 57'E 658.03 feet to an iron pin; thence leaving said centerline S 70° 21'W 492.27 feet to an iron pin [passing an iron pin at 14.90 feet]; thence S 36° 42'W 559.15 feet to an iron pin; thence N 83° 44' 30'W 821.43 feet to an iron pin in the East right-of-way line of the Hocking Canal; thence with said Canal right-of-way N 5° 45'E 746.20 feet to an iron pin; thence continuing with said right-of-way N 2° 53'W 479.49 feet to the place of beginning.

Containing 41.418 acres more or less,

This tract is intended to lie directly adjacent to the Canal Lands and includes or excepts any land omitted or included by line along Canal when said Canal line is established.

APPROVED HOCKING COUNTY ENGINEER'S OFFICE DATE

Being a part of Section 15 Township of Goodhope County of Hocking Dumond-Sifford & Associates Circleville-Lancaster, Ohio For: Margot Folgate Date: May 27, 1976 Scale: 1" = 2001

at the second of the second

TUTBLANX REGISTERED U S PAT OFFICE

# Know all Men by these Hresents

Ultit Francis M. Sycks and Florence J. Sycks, husband and wife,

of the Township of Good Hope ,County of Hocking, and State of Ohio, Grantor, in consideration of the sum of One Dollar and other good and valuable considerations to them paid by James A. Pickett,

of the 1718 BaltimorexeckRoad, Lancaster (County of Fairfield, and State of Ohio Grantee the receipt whereof is hereby acknowledged, do hereby grant, bargain, sell and route pto the said Grantee

James A. Pickett, his heirs and assigns forever, the following Real Estate situated in the County of in the State of Ohio and in the Good Hope, and bounded and described as follows:

Being a part of Section 15, Township 13, Range 18, Hocking County, State of Ohio and being known as Fractional Lot # 12, and bounded as follows:

Beginning at the Southeast corner of said Fractional Lot; thence West 1372.80 feet to an Iron Pin passing through an Iron Pin at 1203.00 feet; thence North 0 degrees 37 minutes, East 1591.26 feet to an Iron Pin; thence East 1094.15 feet to an Iron Pin in the Right of Way Line of U. S. Route 33; thence with the Right of Way Line South 26 degrees 27 minutes East 600.69 feet to an Iron Pin; thence leaving said Right of Way Line South 0 degrees 20 minutes, West 1053.42 feet to the place of beginning, containing 48.3276 acres, more or less, and being subject to all legal roads.

A survey of this Fractional Lot # 12 was made by G. F. Seymour and checked by J. A. Mathias, Registered Surveyor.

Said premises are conveyed subject to existing legal highways, easements and rights of way, and the right of Amanda Buchanan or her heirs and assigns, if any, in and to one-half of the oil and gas in and underlying said land as reserved by said Amanda Buchanan in her deed of the above land to John Bell bearing date of February 5, 1903, and of record in Deed Book 32, at Page 27, Records of Deeds, Hocking County, Ohio, to which reference is made.

Grantors also convey Grantees the right to the use of a spring located upon land of Paul Hahn contiguous to the premises hereinabove described.

Last Transfer: Deed Record Volume 79, , Page 333, Records of Deeds, Hocking County, Ohio.

The light with the half and amended

Description of small tract conveyed to Ralph Kilbarger and Lloyd Kilbarger by Charles H. Mathias Jr. for the purpose of creating a Drive to their Land from Clear Creek Road.

Being a part of Fractional Lot 11, Section 15, Township 13, Range 18, Goodhope Township, Hocking County Ohio and described as follows: From the point of beginning of a 3.06 Acre tract conveyed to Rolland Bailey by Charles Mathias Jr. and recorded in Record of Deeds Book 125, Page 968 Hocking County Recorders Office; North 86 degrees West 166.1 feet to a nail in the center of Clear Creek Road, the place of beginning for this tract; thence South O degrees 34 minutes # East 405.3 feet to the Center of Clear Fork Creek, passing iron pins at 50 feet and 360.3 feet; thence South 61 degrees 34 minutes West 22.5 feet; thence North O degrees 34 minutes West 417.3 feet to the center of Said Clear Creed Road, passing iron pins at 57 feet and 367.3 feet; thence with center of said Road South 86 degrees Fest 20 feet to the place of beginning containing 0.2 Acre more or less and being subject to all Legsl Highways. Highways.

Highways.

Mathias 5/4/74 subject to all Legsl Highways.

Survey by J.A. Mathias

HITTCUED HOCKING COUNTY ENGINEERS OFFICE LOGAN, OHIO 43138

8 YAM 1974

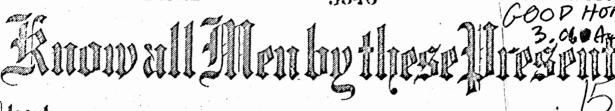
Description of Lot to be conveyed to Rolland F. Bailey by 1.40A.

Charles H. Mathias Jr.

Being a part of Fractional Lot 11, Section 15, Township 13, Range 18, Goodhope Township, Hocking County, Ohio and described as follows: Beginning at the Northwest Corner of a tract of 3.06 Acres conveyed to said Rolland Bailey by said Charles H. Mathias Jr. and recorded in Record of Deeds book 125 Page 968, Hocking County Recorders Office. The beginning point being the same as that referred to for said tract above; thence North 86 degrees West 166.1 feet to a nail in the Center of Clear Creek Road; thence leaving said road, South O degrees 34 minutes East 405.3 feet to the center of Clear Fork Creek, passing iron pins at 50 feet and 360.3 feet; thence with the center of said creek, North 60 degrees 08 minutes East 177.3 feet to the Southwest corner of above tract; thence North 1 degree 30 minutes East 305.5 feet to the place of beginning, containing 1.4 Acre more or less and being subject to all Legal Highways.

Survey by J.A. Mathias 5/4/74 ENGINEERS OF 10.

HEN



Ulrat.

CHARLES H. MATHTAS, JR.

NESWPT

Route 2

of the City of Logan County of Hocking

and State of Ohio, Grantor in consideration of the sum of

one Dollar and other good and valuable considerations

to him paid by

ROLLAND F. BAILEY,

Route 2
of the Village of Rockbridge ,County of Hocking
and State of Ohio, Grantee the receipt whereof is hereby
ucknowledged, does hereby grant, bargain, sell and contrept the said Grantes,

\* ROLLAND F. BAILEY,

following Kril Estite situated in the County of in the State of Ohio and in the Goodhope.

his heirs and assigns forever, the Hocking
Township of and bounded and described as follows:

Being a part of Fractional Lot 11, Section 15, Township 13, Range 18, Goodhope Township, Hocking County, Ohio and described as follows: From the Northwest Corner of the East half of the Southwest Quarter of Section 15, Township 13, Range 18, South 98.34 feet to the Northwest corner of said Fractional Lot 11, Section 15, Township 13, Range 18; thence with the Fractional Lot line, South 43 degrees 15 minutes East 146.52 feet; thence South 88 degrees 30 minutes East 305.48 feet to the place of beginning for this conveyance; thence continuing South 88 degrees 30 minutes East 475.9 feet to the center of the East bound lane of U. S. Highway 33; thence with said center of the East bound lane U. S. 33, South 16 degrees 15 minutes East 218 feet; the same being the center of Clear Fork Creek; thence with the center of said Clear Fork Creek South 81 degrees 34 minutes West 550.62 feet; thence North 1 degree 30 minutes East 305.5 feet, passing iron pins at 40 feet and 280.5 feet, to the place of beginning, containing 3:06 Acres more or less and being subject to all Legal Highways.

Said description was prepared from a survey made March 14, 1969, by J. A. Mathias, Registered Surveyor No. S-3259.

Last Transfer: Deed Record Volume 87, Page 87, Records of Deeds, Hocking County, Ohio.

Un have and to hold said premises, with all the privileges and appurtenances thereunto belonging, to the said Grantee, Rolland F. Balley,

And the said Grantor, CHARLES H. MATHIAS, JR.,

does hereby covenant with the said Grantee, ROLLAND F. BAILEY,

his heirs and assigns, that he is lawfully seized of the premises aforesaid; that the said premises are Greenin Clearfron all Innumbrances what such a secept accrued undetermined taxes for the year 1969, which shall be prorated between the parties to the date hereof with grantor paying all that portion thereof prior thereto and grantee assuming and agreeing to pay all that portion accruing there-

## Vista Surveying Services, Inc.

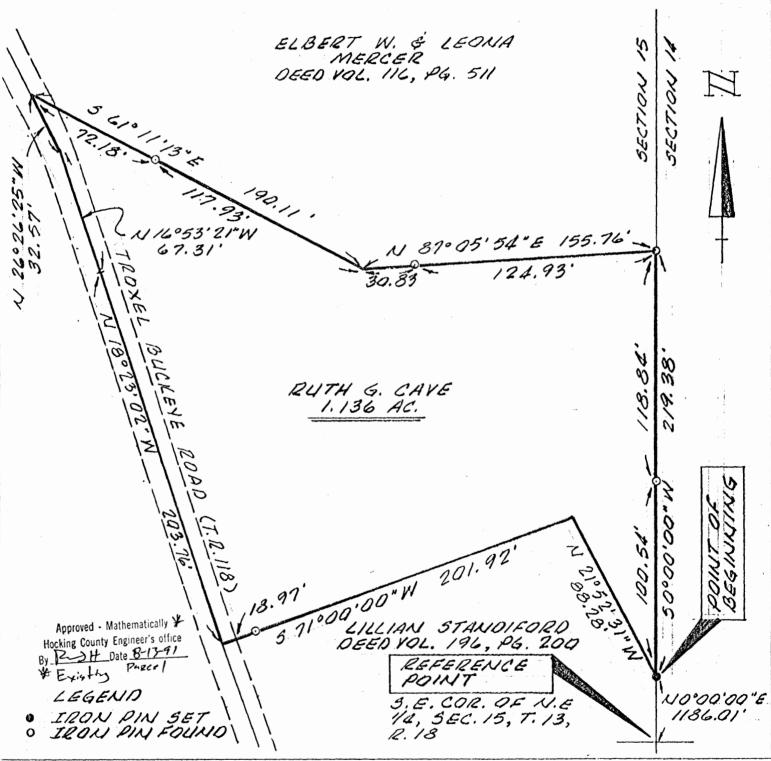
PROFESSIONAL LAND SURVEYORS

20525 Buena Vista Road Rockbridge, Ohio 43149

(614) 969-4101

#### PLAT OF SURVEY

SITUATED IN THE STATE OF OHIO, COUNTY OF HOCKING, TOWNSHIP OF GOOD HOPE, AND BEING ALL OF A 0.75 ACRE PARCEL OF LAND LOCATED IN THE EAST HALF OF THE NORTHEAST QUARTER OF SECTION 15, TOWNSHIP 13, RANGE 18 AS CONVEYED TO RUTH G. CAVE IN DEED VOLUME 215, PAGE 349, ALL RECORDS OF THE RECORDER'S OFFICE, HOCKING COUNTY, OHIO.



The bearing system for this plat is based on the east line of Section 15, Township 13, Range 18 as being N 0° 00' 00" E.

I hereby certify that this plat was prepared from an actual field survey of the premises in August of 1991 and from existing public records and that said plat correctly defines the limits of the parcel shown hereon.

All iron pins set are 3/4 inch diameter iron pipe 30 inches in length with plastic idens. This certification was made by me on this tification caps.

1991.

Jerry L. Cassell, Reg. Sur. 6378

3CALE: 1"= 50

#### DESCRIPTION OF A 1.136 ACRE PARCEL OF LAND

Situated in the State of Ohio, County of Hocking, Township of Good Hope, and being all of a 0.75 acre parcel of land located in the east half of the northeast quarter of Section 15, Township 13, Range 18 as conveyed to Ruth G. Cave (hereinafter referred to as "Grantor") in Deed Volume 215, Page 349, all records of the Recorder's Office, Hocking County, Ohio and being more particularly described as follows:

Commencing for reference at the southeast corner of the northeast quarter of Section 15, Township 13, Rangel8;

Thence N 0° 00' 00" E along the east line of Section 15 a distance of 1186.01 feet to an iron pin set, said iron pin being the Grantor's southeasterly property corner and a property corner of a 1.074 acre parcel of land as conveyed to Lillian Standiford in Deed Volume 196, Page 200;

Thence N  $21^{\circ}$  52' 31" W along the Grantor's southerly property line and the northerly property line of the aforementioned Standiford parcel a distance of 88.28 feet to a point;

Thence S 71° 00' 00" W continuing along the Grantor's southerly property line and the northerly property line of the aforementioned Standiford parcel a distance of 201.92 feet to a point (passing an iron pin found at 182.95 feet), said point being the Grantor's southwesterly property corner, the northwesterly property corner of the aforementioned Standiford parcel and in the center of Troxel Buckeye Road (Township Road 118);

Thence along the Grantor's westerly property line and the center of Troxel Buckeye Road the following three (3) courses:

- 1) N 18° 23' 02" W a distance of 203.76 feet to a point;
- 2) N 16° 53' 21" W a distance of 67.31 feet to a point;
- 3) N 26° 26' 25" W a distance of 32.57 feet to a point, said point being the Grantor's northwesterly property corner and the southwesterly property corner of a 19.0 acre parcel of land as conveyed to Elbert W. and Leona Mercer in Deed Volume 116, Page 511;

Thence S 61° 11' 13" E along the Grantor's northerly property line and the southerly property line of the aforementioned Mercer parcel a distance of 190.11 feet to a point (passing an iron pin found at 72.18 feet);

Thence N 87° 05' 54" E continuing along the Grantor's northerly property line and the southerly property line of the aforementioned Mercer parcel a distance of 155.76 feet to an iron pin found (passing an iron pin found at 30.83 feet), said iron pin being the Grantor's northeasterly property corner, the southeasterly property corner of the aforementioned Mercer parcel and on the east line of Section 15:

Thence S 0° 00' 00" W along the Grantor's easterly property line and the east line of Section 15 a distance of 219.38 feet (passing an iron pin found at 118.84 feet) to the point of beginning, containing 1.136 acres, more or less, and subject to all legal easements and rights of way of record.

The bearing system for this description is based on the east line of Section 15, Township 13, Range 18 as being N 0° 00' 00" E.

All iron pins set are 3/4 inch diameter iron pipe, 30 inches in length, with plastic identification caps.

This description was prepared on August 15, 1991 by Jerry L. Cassell, Registered Surveyor No. 6378 for Vista Surveying Services, Inc. and is based on an actual field survey of the premises and existing public records.

BEILL A PART OF FRAC. LOT NO. 11 AND A PART OF THE NW/L OF THE SW/L OF SEC. 15, GOOD ADPE TWP, T-134, R-18W, MOCKING CO., ONIO NOTE: CITED BEARINGS ARE BASED ON A DREVIOUS SURVEY AND ARE FOR THE DETERMINATION OF ANCHES ONLY. XIN COZ. OF THE NWILL TOF THE SWILL OF SEC. 15, GOOD HOPE TWP. P. ES. HAM COLS. 4 FRANKLEN CO. YOL. 17, 56, 423 METEO PASK DESTRICT YOL. 187, PG. 435 VOL. 187, PG. 541 (IP(F) BEARS 521° 19 37 E 561 FT. FROM COR.) cous. & FRANKLIM CO. METED. PARK DISTATET CCAS WELL)~ VOL. 157, 96.3! (STEEL FRACE SOST(F) 25.5873 ACRES BEARS NBOALOTE 123.77 FT. FROM COE.) (Val. 199, 96.757) 0 = /2 ERON PEN (5)/W/ ED CAP [ = R)R SPECE (FD.) · = IRON PIN (FD.) A = STEEL FELKE 9057 (FD.) REFERENCES CLEAD CREEK COUNTY TAX SLATS SURVEYS OF RECUED Approved - Mathematically 1880 DLAT RECORDS Hocking County Engineer's office DEEDS (AS NOVED) Ey 77 CB Date 2-28-89 PLAT PREPARED FROM SURVEY MADE MICHAEL FEB. 22, 1989, BY: ONTO RELISTEDED SURVEYOR NOI 6803 COLS. E FEANICIAN CO. MICTED. PACK DESTRECT YOL. 157, 56.3

Being a tract of land last transferred in Vol. 199, Pg. 757, Hocking Co. Deed Records, situated in the NW% of the SW% and in Frac. Lot No. 11 of Sec. 15, Good Hope Twp., T-13N, R-18W, Hocking Co., Ohio, and being more particularly described as follows:

Beginning at a R/R spike found at the intersection of the centerline of Co. Rd. No. 116 with the west line of said Sec. 15, said spike being referenced by the NW corner of said NW $\frac{1}{2}$  of the SW $\frac{1}{2}$  of Sec. 15 which bears N 0 $^{\circ}$  56' 30" E a distance of 535.43 ft.;

Thence with the center of said Co. Rd. No. 116 the following six (6) courses:

- 1) N  $79^{\circ}$  34' 10" E a distance of 174.16 ft. to a R/R spike found;
- 2) N 72° 30' 50" E a distance of 298.32 ft. to a R/R spike found;
- 3) N  $74^{\circ}$  23' 50" E a distance of 731.29 ft. to a R/R spike found;
- 4) N  $83^{\circ}$  06' 10" E a distance of 112.75 ft. to a R/R spike found;
- 5) S  $85^{\circ}$  52' 40" E a distance of 113.94 ft. to a R/R spike found;
- 6) S 84° 06' 03" E a distance of 221.08 ft. to a point, said point being the NW corner of an 0.20 acre tract described in Vol. 157, Pg. 3, and being referenced by an iron pin found which bears S 21° 19' 37" E a distance of 56.11 ft.;

Thence, with the west line of said 0.20 acre tract, S  $0^{\circ}$  33' 47" E a distance of 450.38 ft. to a point on the south bank of Clear Creek, said point being referenced by a steel fence post found which bears N  $8^{\circ}$  41' 07" E a distance of 123.77 ft.;

Thence with the south bank of Clear Creek the following eight (8) courses:

- 1) S 60° 29' 41" W a distance of 118.65 ft. to a point;
- 2) S 52° 30' 02" W a distance of 224.50 ft. to a point;
- 3) S 69° 17' 12" W a distance of 382.28 ft. to a point;
- 4) S 89° 41' 51" W a distance of 243.35 ft. to a point;
- 5) S 55° 45' 08" W a distance of 120.19 ft. to a point;
- 6) S 52° 04' 40" W a distance of 160.95 ft. to a point;
- 7) S 76<sup>o</sup> 32' 20" W a distance of 173.68 ft. to a point;
- 8) N  $79^{\circ}$  12' 57" W a distance of 347.79 ft. to a point on the west line of Sec. 15;

Thence, with said west line, N  $0^{\circ}$  56' 30" E, passing an iron pin set at 96.38 ft., going a total distance of 621.98 ft. to the place of beginning, containing 25.5873 acres, more or less, and being subject to the right-of-way of Co. Rd. No. 116 and all valid easements.

Cited bearings are based on a previous survey and are for the determination of angles only.

All iron pins described as being set are  $1/2"\ X\ 30"$  with an attached plastic identification cap.

The above description is the result of an actual survey made by Michael P. Berry, Ohio Registered Surveyor No. 6803, on February 22, 1989.

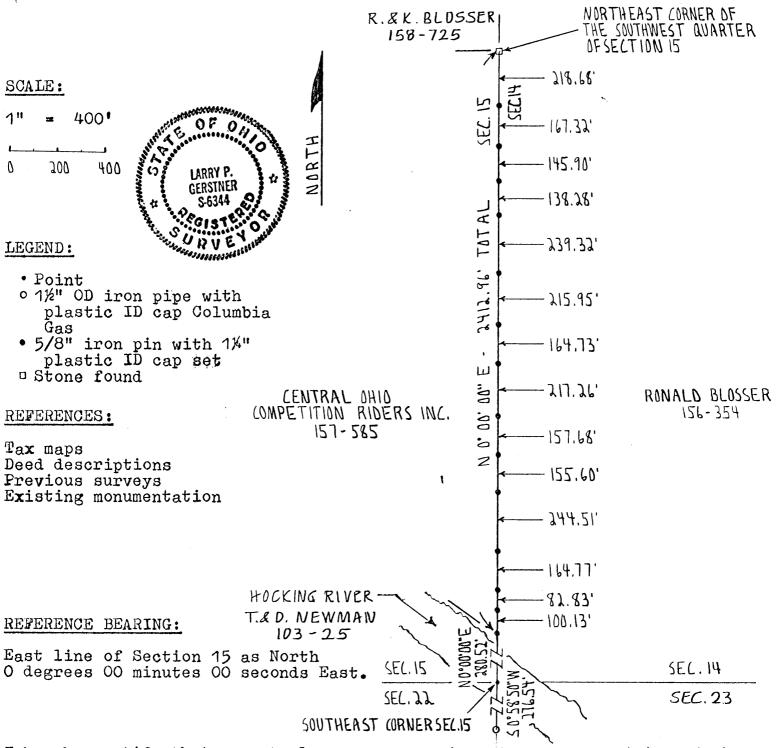
Approved - Mathematically
Hincking County Engineer's office
By 11 CB Date 2-28-89

Michael P. Berry #6803

PLAT OF 2412.96 FEET OF PROPERTY LINE FOR GOOD HOPE THE CENTRAL OHIO COMPETITION RIDERS INC.

line Survey 22

Situated in Good Hope Township, Hocking County, Ohio; being part of the East line of Section 15, Township 13, Range 18.



I hereby certify that an actual survey was made under my supervision of the premises shown hereon on the 28th day of April, 1992 and that the plat is a correct representation of the premises as described by said survey.

> Approved - Mathematically Hocking County Engineer's office
> By DJH Date 5-1-92

Registered Surveyor No.

Survey by:

Larry P. Gerstner - Engineering and Surveying 119 West Main St., Logan, Ohio 43138 385-4260

## SURVEY DESCRIPTION OF 2412.96 FEET OF PROPERTY LINE FOR THE CENTRAL OHIO COMPETITION RIDERS INC.

Situated in Good Hope Township, Hocking County, Ohio; being part of the East line of Section 15, Township 13, Range 18; and being more particularly described as follows:

Commencing for reference at a point in the Hocking River at the Southeast corner of Section 15 from which a 1-1/2" OD iron pipe with plastic ID cap Columbia Gas found bears South 0 degrees 58 minutes 50 seconds West at a distance of 276.54 feet; thence with the East line of Section 15 North 0 degrees 00 minutes 00 seconds East a distance of 280.52 feet to a 5/8" iron pin set and being the point of Beginning of the property line to be described;

thence continuing with the East line of Section 15 North 00 degrees 00 minutes 00 seconds East a distance of 2412.96 feet to a stone found at the Northeast corner of the Southwest quarter of Section 15, passing 5/8" iron pins set at distances of 100.13 feet, 182.96 feet, 347.73 feet, 592.24 feet, 747.84 feet, 905.52 feet, 1122.78 feet, 1287.51 feet, 1503.46 feet, 1742.78 feet, 1881.06 feet, 2026.96 feet, and 2194.28 feet and being the end of the property line to be described.

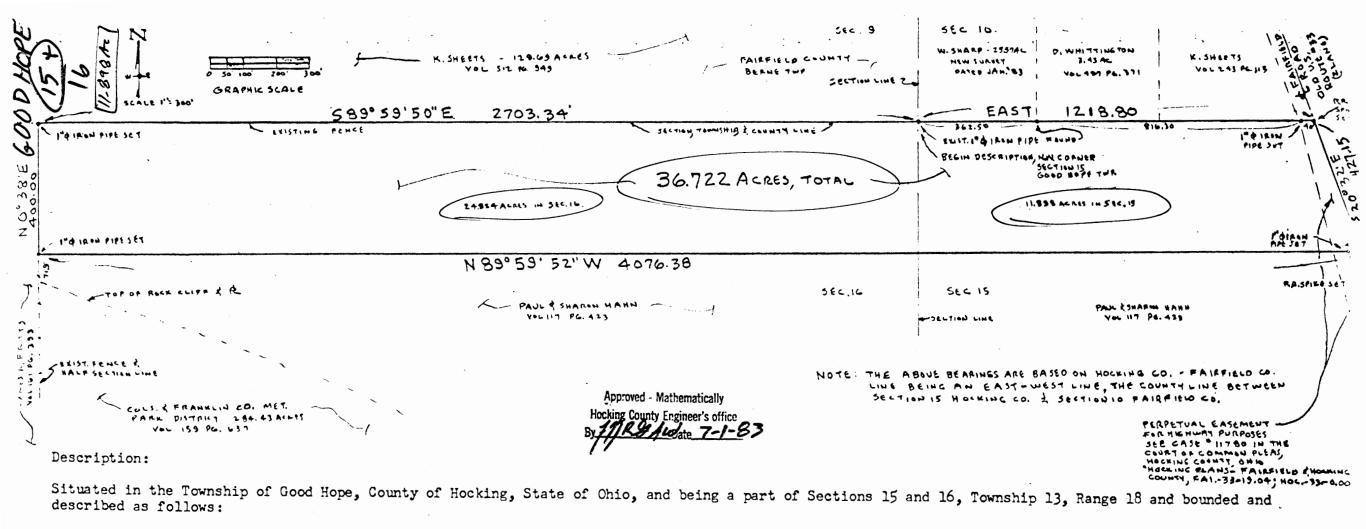
The above 2412.96 foot long property line survey is intended to describe part of the boundary of a tract of land as deeded to the Central Ohio Competition Riders Inc.. deed reference Volume 157, Page 585, Hocking County Recorder's Office. This survey was based upon information obtained from tax maps, deed descriptions, previous surveys, and existing monumentation. The reference bearing for this survey is the East line of Section 15 as North 0 degrees 00 minutes 00 seconds East. All iron pins set by this survey are capped by a 1-1/4" plastic identification cap. The above described property was surveyed by Larry P. Gerstner, Ohio Registered Surveyor No. 6344, on April 28, 1992.

LARRY P.
GERSINER
S-6344
LARRY P.
S-644
LARRY P.
S-645
LARRY P.
S-65
LARRY P.
S-

Approved - Mathematically
Hocking County Engineer's office
By 2-) H Date 57-92

Survey by:

Larry P. Gerstner - Engineering and Surveying 119 West Main Street, Logan, Ohio 43138 385-4260



Beginning at a 1" diameter steel pipe found (marked with a plastic plug labeled Tobin-McFarland) at the Northwest Corner of said Section 15; thence with the north line of said Section 15, East 1218.80 feet to a railroad spike set in the center of FairfieldRoad (passing a 1" diameter steel pipe found at 362.50 feet and marked with a plastic plug labeled Tobin-McFarland and also passing 1" diameter steel pipe set at 1178.80 feet and marked with a plastic plug labeled P.L.S. #5348); thence with the center of said Fairfield Road South 20032'00" East 427.15 feet to a railroad spike set; thence leaving said road North 89059'52" West 4076.38 feet to a 1" diameter steel pipe set on half section line and marked with plastic plug labeled P.L.S. #5348 (passing a 1" diameter steel pipe set at 40.00 feet and marked with a plastic plug labeled P.L.S. #5348); thence North 0038'00" East 40.00 feet to a 1" diameter steel pipe set on the north line of said Section 16 and marked with a plastic plug labeled P.L.S. #5348; thence with the north line of said Section 16, South 89059'50" East 2703.34 feet to the place of beginning containing 36.722 acres and subject to all legal rights-of-way and easements of record. See for highway easement "Hocking Plans-Fairfield & Hocking County, FAI.-33-19.04; HOC.-33-0.00".

NOTE: The above described tract of land contains 11.898 acres in Section 15, leaving 24.824 acres in Section 16.

The above bearings are based on Hocking Co.-Fairfield Co. line being an East-West. line, the county line between Section 15 Hocking Co. & Section 10 Fairfield Co.

I do hereby certify that the plat shown hereon is correct as surveyed by me.

March 1, 1983 PATED:

REVISED DATE: March 22, 1983

SIGNED:

BEITER

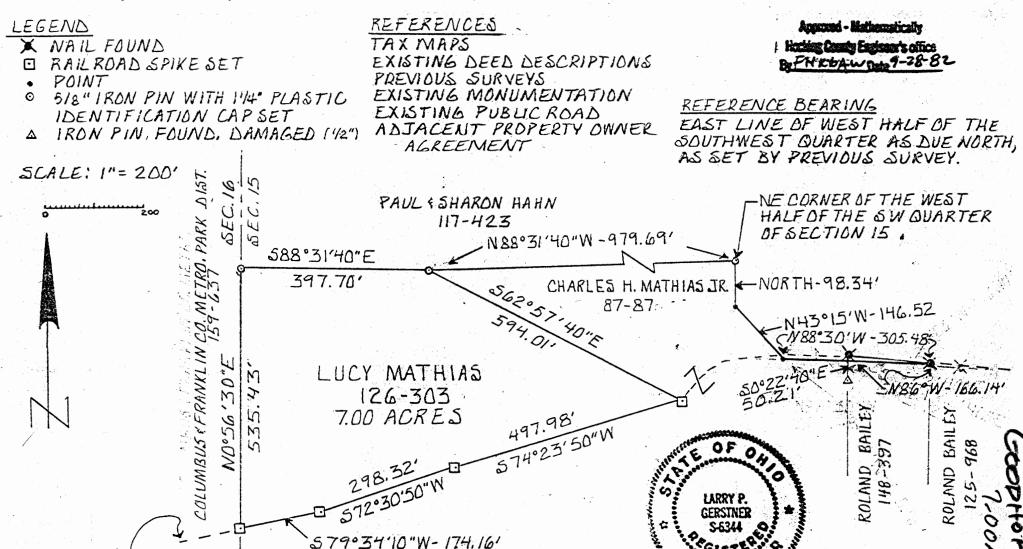
PLAT OF SURVEY

for

Mr. & Mrs. Paul Hahn, Landowners Mr. Thomas Hahn In Sections 15 & 16 Good Hope Township Hocking County, Ohio

385-4260 SEP 26,198

BEING A PART OF THE WEST HALF OF THE SOUTHWEST QUARTER OF SECTION IS, TOWNSHIP 13, RANGE 18, TOWNSHIP OF GOOD HOPE, COUNTY OF HOCKING, STATE OF OHIO.



I HEREBY CERTIFY THAT AN ACTUAL SURVEY WAS MADE UNDER MY SUPERVISION OF THE PREMISES SHOWN HEREDN ON THE 24th DAY OF SEPTEMBER, 1982, AND THAT THE PLATIS A CORRECT REPRESENTATION OF THE PREMISES AS DESCRIBED BY SAID SURVEY.

COUNTY ROAD 116 (CLEAR CREEK ROAD)

J

#### EARTH WORKS

119 W. Main St. Logan, Ohio 385-4260 September 26, 1982

## DESCRIPTION OF 7.00 ACRE SURVEY FOR COLUMBUS AND FRANKLIN COUNTY METROPOLITAN PARK DISTRICT

Situated in the Township of Good Hope, County of Hocking and State of Ohio; being a part of the West Half of the Southwest Quarter of Section 15, Township 13, Range 18; and being more particularly described as follows:

Commencing for reference at a 5/8" iron pin set at the Northeast Corner of the West Half of the Southwest Quarter of said Section 15 which is further referenced as being the following three bearings and distances from a nail found in the center of County Road 116, Clear Creek Road, as set as the beginning point of a March 14, 1969 3.06 acre survey done by J.A. Mathias for Rolland F. Bailey, deed reference Volume 125, 2 Page 968 Hocking County Recorder's Office, North 88030' West 305.48 feet: thence North 43015' West 146.52 feet; thence North 98.34 feet to said commencing point: thence North 88031'40" West 979.69 feet to a 5/8" iron pin set and the point of Beginning for this survey; thence South 62057'40" East 594.01 feet to a railroad spike set in the center of said County Road 116; thence along the center of said County Road 116 the following three bearings and distances. South 74023'50" West 497.98 feet to a railroad spike set; thence South 72030'50" West 298.32 feet to a railroad spike set; thence South 79034'10" West 174.16 feet to a railroad spike set; thence leaving said County Road 116 center North 0°56'30" East 535.43 feet to a 5/8" iron pin set in the Northwest

-- Page 2, 7.00 acre survey for Cols. and Fran. Co. Metro Park -- corner of the Southwest Quarter of said Section 15; thence South 88°31'40" East 397.70 feet to the point of beginning containing 7.00 acres more or less, subject to the public easement of said County Road 116 and any private easements of record.

The above 7.00 acre survey description is intended to be all of a tract of land belonging to Lucy Mathias, deed reference Volume 126, Page 303, Hocking County Recorder's Office. This survey was based upon information obtained from tax maps, existing deed descriptions, previous surveys, existing monumentation, an existing public road, and as agreed upon by adjacent property owners. The reference bearing for this survey is one set by a previous survey making the East line of West Half of the Southwest Quarter as due North, All iron pins set by this survey are capped by a 11% plastic identification cap. The above described property was surveyed by Larry P. Gerstner, Ohio Registered Surveyor No. 6344, on September 24, 1982.

Approved - Mathematically
Hocking County Engineer's office
ByAwFN P6 Date 9-28-82



#### SURVEY FOR COLUMBUS AND FRANKLIN COUNTY METROPOLITAN PARK DISTRICT

BEING A PART OF THE WEST HALF OF THE SOUTHWEST QUARTER OF SECTION 15, TOWN-SHIP 13, RANGE 18; TOWNSHIP OF GOOD HOPE, COUNTY OF HOCKING, STATE OF OHIO.

#### LEGEND

- X NAIL FOUND
- O RAILROAD SPIKE SET
- · POINT
- 5/8" IRON PIN WITH 11/4" PLASTIC IDENTIFICATION CAP SET

LUCY MATHIAS

126-303

A IRON PIN FOUND, DAMAGED (1/2")

#### REFERENCE BEARING

EAST LINE OF WEST HALF OF THE SOUTH WEST QUARTER AS DUE NORTH, AS SET BY PREVIOUS SURVEY.

COUNTY ROAD 116

(CLEAR CREEK ROAD)

REFERENCES

TAX MAPS EXISTING DEED DESCRIPTIONS PREVIOUS SURVEYS EXISTING MONUMENTATION EXISTING PUBLIC ROAD ADJACENT PROPERTY OWNER AGREEMENT

SCALE: 1" = 200'

Approved - Mathematically Hocking County Engineer's office BULLINES 13409-28

PAUL & SHARON HAHN 117-423

\$88°31'40"E

979.691

CHARLES H. MATHIAS JR.

87-87

3.62 ACRES

N88°30′W-305.48

N85°52'40"W-113.941.4

583°06'10" W - 112.75'

574°23′50"W-233.31'

ROLAND

I HEREBY CERTIFY THAT AN ACTUAL SURVEY WAS MADE UNDER MY SUPERVISION OF THE SHOWN HEREON ON THE 24th DAY OF SEPTEMBER, 1982, AND THAT THE PLAT IS A CORRECT RESENTATION OF THE PREMISES AS DESCRIBED BY SAID SURVEY.

REGISTERED SURVEYOR NO. 6344

#### EARTH WORKS

119 W. Main St. Logan, Ohio 385-4260 September 26, 1982

## DESCRIPTION OF 3.62 ACRE SURVEY FOR COLUMBUS AND FRANKLIN COUNTY METROPOLITAN PARK DISTRICT

Situated in the Township of Good Hope, County of Hocking, and State of Ohio; being a part of the West Half of the Southwest Quarter of Section 15, Township 13, Range 18; and being more particularly described as follows:

Beginning at a 5/8" iron pin set at the Northeast Corner of the west Half of the Southwest Quarter of said Section 15 which is referenced as being the following three bearings and distances from a nail found in the center of County Road 116, Clear Creek Road, as set as the beginning point of a March 14. 1969 3.06 acre survey done by J.A. Mathias for Rolland F. Bailey, deed reference Volume 125. Page 968 Hocking County Recorder's Office. North 88030' West 305.48 feet; thence North 43015' West 146.52 feet; thence North 98.34 feet to said Beginning point for this survey; thence South 000000" East 176.78 feet to a railroad spike set in the center of said County Road 116; thence along the center of said County Road 116 the following three bearings and distances. North 85052 40" West 113.94 feet to a railroad spike set; thence South 83006'10" West 112.75 feet to a railroad spike set; thence South 74023.50 West 233.31 feet to a railroad spike set; thence leaving said County Road 116 center North 62°57'40" West 594.01 feet to a 5/8" iron pin set; thence South 88031'40" East 979.69 feet to the point of beginning containing 3.62 acres more or less, subject to the public easement

-- Page 2, survey for Columbus and Franklin County Metro Farks -- of said County Hoad 116 and any private easements of record.

The above 3.62 acre survey description is intended to be all of an exception of land as described in a deed to Lucy Mathias, deed reference Volume 126, Page 303, Hocking County Recorder's Office and retained by George W. Mathias, deed reference Volume 87, Page 87, Hocking County Recorder's Office. This survey was based upon information obtained from tax maps, existing deed descriptions, previous surveys, existing monumentation, an existing public road, and as agreed upon by adjacent property owners. The reference bearing for this survey is one set by a previous survey making the East line of West Half of the Southwest Quarter as due North. All iron pins set by this survey are capped by a 1 ½" plastic identification cap. The above described property was surveyed by Larry P. Gerstner, Ohio Registered Surveyor No. 6344, on September 24, 1982.

Registered Surveyor No. 6344

Approved - Mathematically
Hocking County Engineer's office
BAWFACE Date 7 - 28 - 8 2

Den 9-28-82



## Seymour & Associates

Logan, Ohio 43138 740-385-4349 FAX: 740-395-5954

SURVEYING ENGINEERING

email: seysurv@hocking.net

#### PLAT OF SURVEY

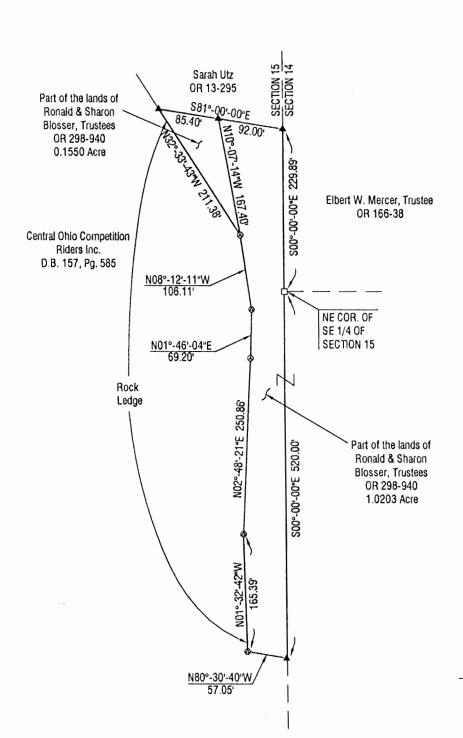
Being A Part Of The East Half Of Section 15, Township 13, North; Range 18, West 1,0203 Ac. Good Hope Township, Hocking County, 0.1550 Ac. State Of Ohio



DATE: DRAWN BY

NA E

FOR: Ron Blosser



#### **REFERENCES:**

SCALE:

County tax maps Deeds as noted Previous surveys

#### BASIS OF BEARINGS:

Bearings derived from monumentation found on the East line of Section 15 as bearing South 00 degrees 00 minutes 00 seconds East and are for the determination of angles only.

#### LEGEND

- Point
- 5/8" iron pin with 1-1/4" plastic ID cap stamped Walton-S-7675" set
- MAG nail set
- MAG nail found
- ☐ Stone found

This survey is an agreement between C.O.C.R. and Ronald & Sharon Blosser to clear up any and all discrepancies in OR 298-940 and D.B. 157, Pg. 585.

I HEREBY CERTIFY THAT THIS PLAT WAS PREPARED FROM AN ACTUAL FIELD SURVEY OF THE PREMISES IN <u>December</u> OF 2004 AND FROM EXISTING PUBLIC RECORDS AND THAT SAID PLAT CORRECTLY SHOWS THE LIMITS OF THE PARCEL TO BE CONVEYED.

THIS CERTIFICATION WAS MADE BY ME ON THIS 15 DAY OF DE. , 2004.

Steven B. Walton OHIO PROFESSIONAL SURVEYOR NO. S7675

©2004 SEYMOUR & ASSOCIATES

Approved - Mathematically Hocking County Engineer's Office

BY 4/13 DATE 1-04-05

## EXHIBIT "A" 1.0203 ACRE TRACT

Being a part of the tract of land that is now or formerly in the name of Ronald & Sharon Blosser, Trustees, as recorded in Official Record 298 at page 940, Hocking County Recorder's Office, said tract being a part of the East half of Section 15, T13N, R18W, Good Hope Township, Hocking County, State of Ohio, and being more particularly described as follows:

Beginning at a stone found on the Northeast corner of the Southeast quarter of Section 15, thence along the East line of Section 15, South 00 degrees 00 minutes 00 seconds East a distance of 520.00 feet to a 5/8" X 30" iron pin with a 1 1/4" plastic identification cap stamped "Walton-S-7675" set;

Thence leaving said section line and along the Grantor's South line, North 80 degrees 30 minutes 40 seconds West a distance of 57.05 feet to a mag nail found;

Thence along the Grantor's West line the following four courses:

- 1) North 01 degrees 32 minutes 42 seconds West a distance of 165.39 feet to a mag nail found;
- 2) North 02 degrees 48 minutes 21 seconds East a distance of 250.86 feet to a mag nail set;
- 3) North 01 degrees 46 minutes 04 seconds East a distance of 69.20 feet to a mag nail found and
- 4) North 08 degrees 12 minutes 11 seconds West a distance of 106.11 feet to a mag nail set;

Thence with a new line through the Grantor's land, North 10 degrees 07 minutes 14 seconds West a distance of 167.40 feet to a 5/8" X 30" iron pin with a 1 1/4" plastic identification cap stamped "Walton-S-7675" set on the North line of the Grantor's land;

Thence South 81 degrees 00 minutes 00 seconds East a distance of 92.00 feet to a 5/8" X 30" iron pin with a 1 1/4" plastic identification cap stamped "Walton-S-7675" set on the East line of Section 15;

Thence along said East Section line, South 00 degrees 00 minutes 00 seconds East a distance of 229.89 feet to the point of beginning containing 1.0203 acres, more or less, and subject to all easements of record.

The bearings used in the above described tract were derived from monumentation found on the East line of Section 15 as bearing, South 00 degrees 00 minutes 00 seconds East and are for the determination of angles only.

The above described tract was surveyed by Steve B. Walton, Ohio Professional Surveyor No. S-7675, in October of 2004.

Steven B. Walton, S-7618

Dated

Approved Mathematically Hocking County Engineer's Office

BY WB DATE 01-04-05

Seymour & Associa 830 W. Hunter St. Logan, Ohio 43138 (740) 385-4349

## EXHIBIT "A" 0.1550 ACRE TRACT

Being a part of the tract of land that is now or formerly in the name of Ronald & Sharon Blosser, Trustees, as recorded in Official Record 298 at page 940, Hocking County Recorder's Office, said tract being a part of the East half of Section 15, T13N, R18W, Good Hope Township, Hocking County, State of Ohio, and being more particularly described as follows:

Beginning at a 5/8" X 30" iron pin with a 1 1/4" plastic identification cap stamped "Walton-S-7675" set on the Grantor's North line, said pin being referenced by a 5/8" X 30" iron pin with a 1 1/4" plastic identification cap stamped "Walton-S-7675" set on the East line of Section 15 which is 229.89 feet due North of a stone found on the Northeast corner of the Southeast quarter of Section 15;

Thence South 10 degrees 07 minutes 14 seconds East a distance of 167.40 feet to a mag nail set on the Grantor's West line;

Thence along said West line, North 32 degrees 33 minutes 43 seconds West a distance of 211.38 feet to a 5/8" X 30" iron pin with a 1 1/4" plastic identification cap stamped "Walton-S-7675" set on the Grantor's North line;

Thence South 81 degrees 00 minutes 00 seconds East a distance of 85.40 feet to the point of beginning containing 0.1550 acre, more or less, and subject to all easements of record.

The bearings used in the above described tract were derived from monumentation found on the East line of Section 15 as bearing, South 00 degrees 00 minutes 00 seconds East and are for the determination of angles only.

The above described tract was surveyed by Steve B. Walton, Ohio Professional Surveyor No. S-7675, in October of 2004.

Steven B. Walton, S-7675

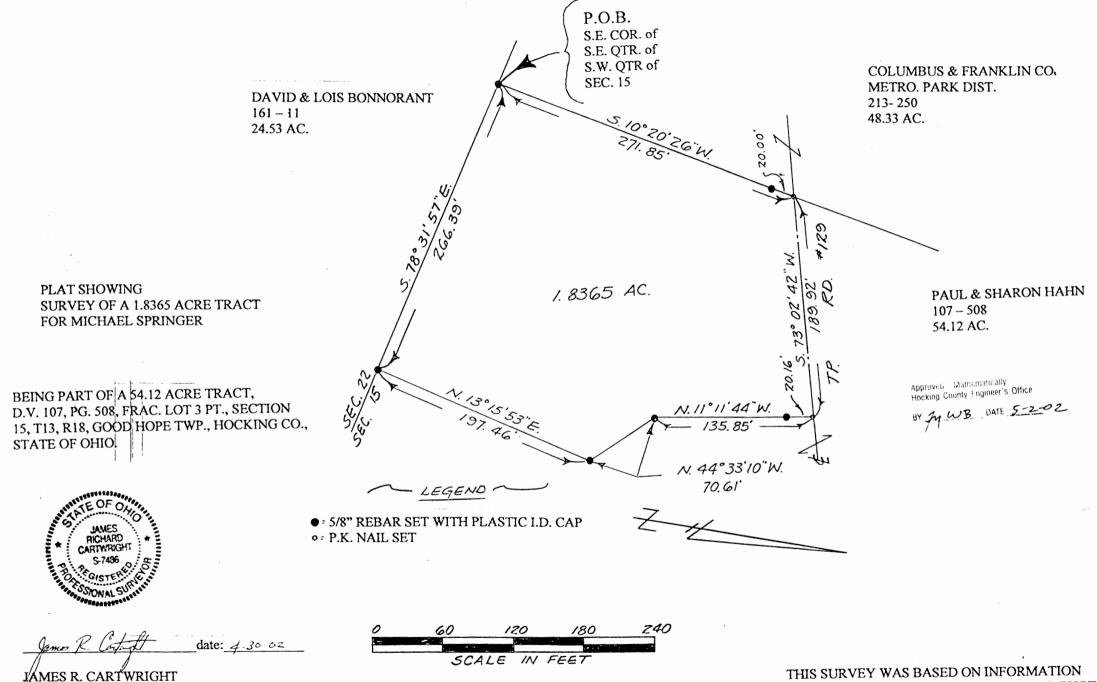
Dated Dated

Approved - Mathematically Hocking County Engineer's Office

BY <u>WP</u> DATE <u>01-04-05</u>

**BASIS OF BEARINGS: MARCH 2002 MAGNETIC** 

OHIO REGISTERED SURVEYOR #7486



THIS SURVEY WAS BASED ON INFORMATION
TAKEN FROM DEEDS, TAX MAPS, AERIAL PHOTOS,
TOPO MAPS AND EXISTING MONUMENTATION FOUND.

#### REAL ESTATE DESCRIPTION

FROM: Paul and Sharon Hahn

TO: Michael Springer

The following REAL ESTATE situated in the County of Hocking in the State of Ohio and in the Township of Good Hope and being bounded and described as follows; Being part of a 54.12 acre tract, D.V. 107, page 508, Fractional Lot 3, Section 15, T13, R18, Congress Lands, and being more particularly described as follows;

Beginning at a 5/8" rebar set with plastic I.D. said rebar marking the Southeast corner of the Southeast quarter of the Southwest quarter of said Section 15, said rebar also marking the principal place of beginning of the tract herein to be described;

Thence South 78 degrees 31 minutes 57 seconds East 266.39 feet in the South Section 15 line to a 5/8" rebar set with plastic I.D. cap;

Thence North 13 degrees 15 minutes 53 seconds East 197.46 feet leaving said Section 15 line to a 5/8" rebar set with plastic I.D. cap;

Thence North 44 degrees 33 minutes 10 seconds West 70.61 feet to a 5/8" rebar set with plastic I.D. cap;

Thence North 11 degrees 11 minutes 44 seconds West 135.85 feet to a P.K. nail set in the centerline of Township Road #129, passing a 5/8" rebar set with plastic I.D. cap at 115.69 feet;

Thence South 73 degrees 02 minutes 42 seconds West 189.92 feet with the centerline of said Township Road #129 to a P.K. nail set;

Thence South 10 degrees 20 minutes 26 seconds West 271.85 feet leaving the

centerline of said Township Road #129 to the principal place of beginning, containing 1.8365 acres.

Basis of Bearings: March 2002 Magnetic	
--	--

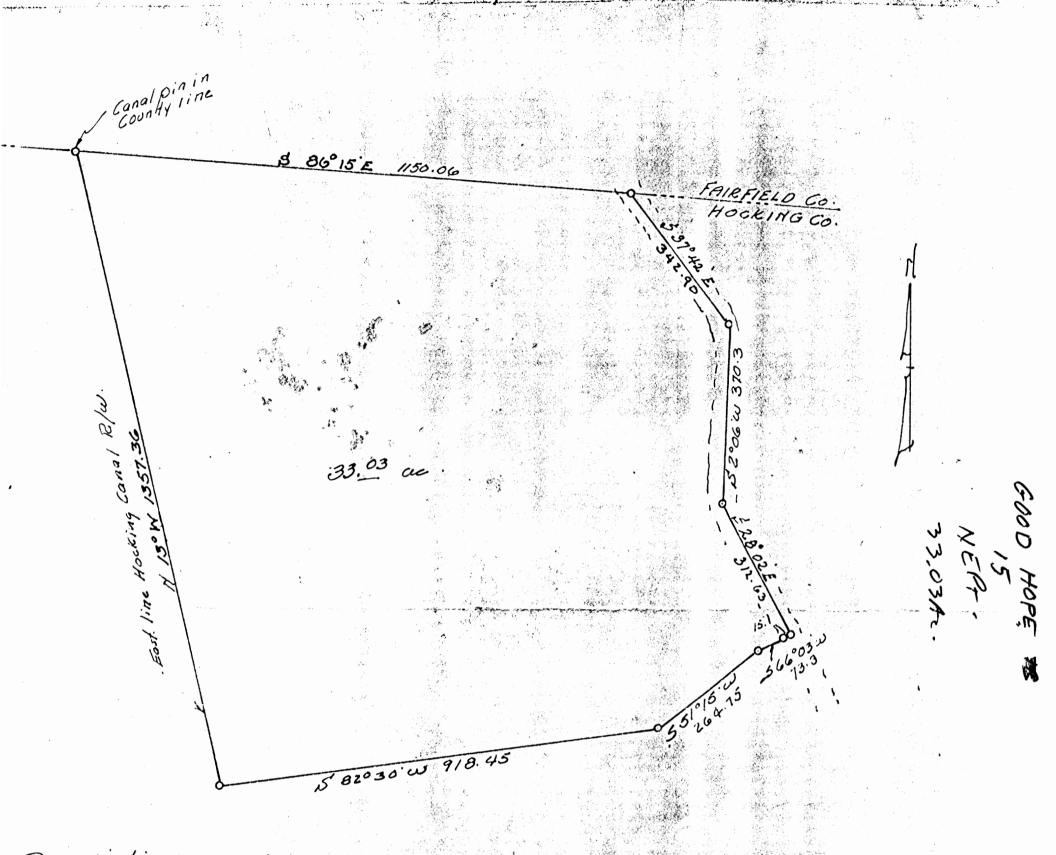
This description was prepared from an actual survey performed by James R. Cartwright, Ohio Registered Surveyor #7486.

Approved - Mathematically Hocking County Engineer's Office

BY JUB DATE 5-2-02

James R. Cartwright

Ohio Registered Surveyor #7486



Description:

Being a part of sec. 15 T 13 R 18, Hocking County Ohio, and Bound as follows:
Beginning at an iron pin monument set of the intersection of the fair field-Hocking Co.
line by the east line of Canal. ( See Bruce Daughton's Survey. Hocking Canal sheet Ho 12):
thence with said County line 5 86° 15 E 1150.06 fl. to an iron pin in coad: thence
5 37° 42' E 342.90 fl. to an iron pin in road! thence 5 2° 06 w 3703 fl. to an iron pin
in road! thence 5 28° 02' E 312.63 fl. to an iron pin in road; thence passing an iron pin
16 1 fl. 566° 03 W 133/1 to an iron pin; thence 5 51° 15 w 264.75 fl. to an iron pin; thence 5 82° 30 w
918.45 fl. to an iron pin; thence with east line of canal Right of way 1113° w 1357.36 fl. to an
100 pin, the place of beginning, containing 33° 03 acre

FROM RECORD

OF SURVEYS BOOK

# 1 PAGE 395

HOCKING COUNTY

FNGINEERS

OFFICE

PLAT OF SURVEY.
PART OF SEC. 15 GOODHOPE TWP.
HOCKING COUNTY.O.

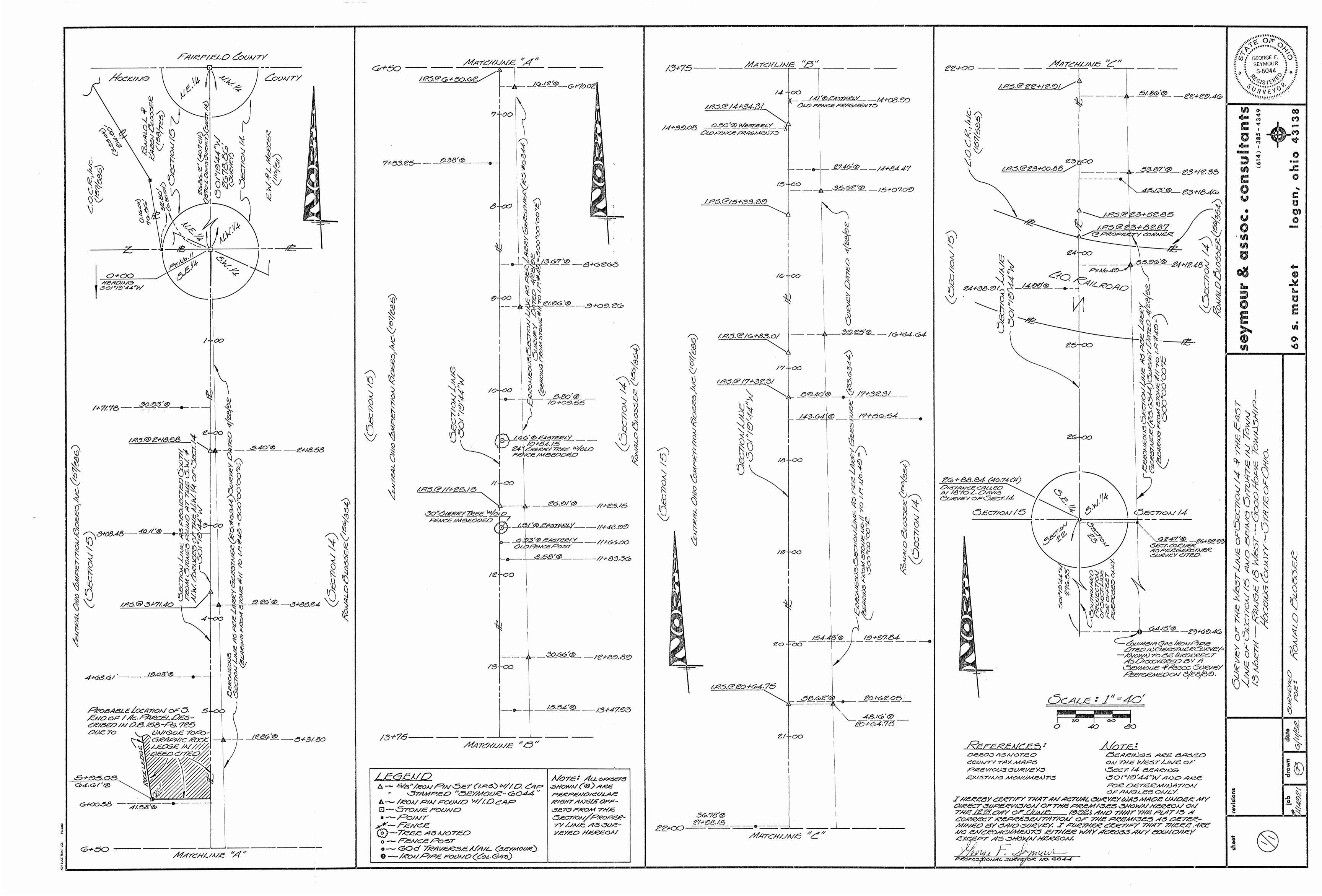
for Lloyd Tackson Sugardaeove 21.

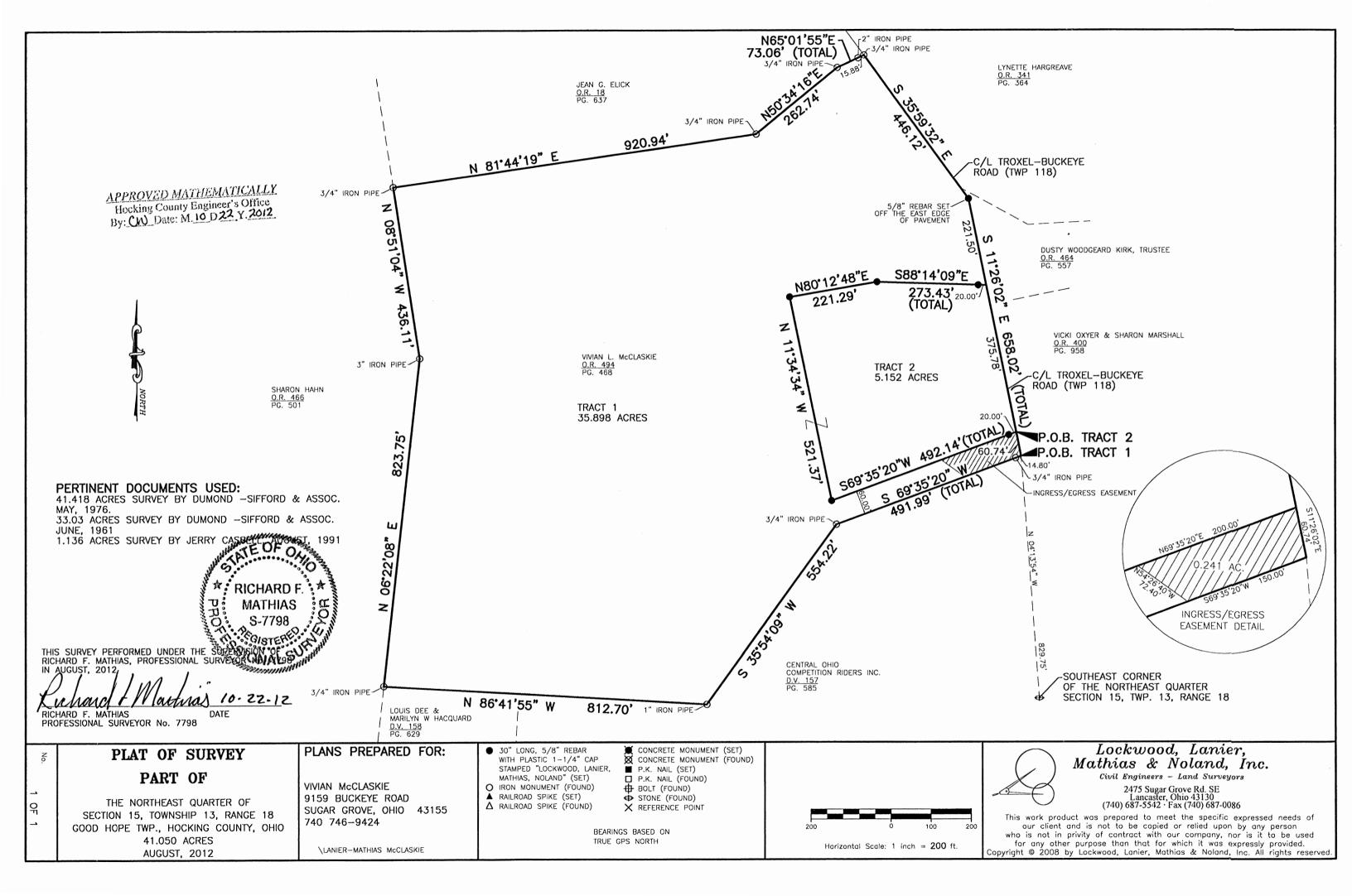
Scale 1'= 200 Domond-Sifford & Assoc

Tone 1961

Lancaster, O

Plat of the Survey of lot No 4 & Part of lot No 5 of Section No 15 TP 13 R 18 Hock co o Scare 6th 1" vair 3 W the Plat Shows and distance in che links with Notes to Corners Witness trees and the original oblects found no the accrage Calculated by lat & Dept A is the N.E. cor SE\$ Sec No. 15 I certify the foregoing Plat and disscription to be & true copy of the survey made by me 18399W124 Pine 12'S 82 E. 57 L June 14-15-1917 Eph Shaw Co, Surpeyor ye Told & see line Stone original FROM RECORD OF SURVEYS BOOK HOCKING COUNTY ENGINEERS OFFICE





## APPROVED MATHEMATICALLY Hocking County Engineer's Office By: (W) Date: M. 10, D.22, Y. 2012

Page 1 of 2 10/22/2012

### Legal Description Tract "1"

Situated in the State of Ohio, County of Hocking, Good Hope Township, being part of the Northeast Quarter of Section 15, Township 13, Range 18, being part of the 41.418 acres conveyed to Vivian McClaskie in Deed Book 191, Page 459 and Official Record Book 494, Page 468 in the records of the Hocking County Recorder's Office, and being more particularly described as follows:

Commencing for reference at a stone with a chiseled "X" found at the Southeast corner of the Northeast Quarter of said Section 15, Thence, North 04 degrees 13 minutes 54 seconds West 829.75 feet to a point in the centerline of Troxel-Buckeye Road (Twp. Road No. 118), said point being the grantor's southeast corner and being the TRUE POINT OF BEGINNING of the Tract herein described:

Thence, along the grantor's south line, South 69 degrees 35 minutes 20 seconds West, 491.99 feet to a ¼ inch iron pipe (found), passing a 3/4 inch pipe (found) at 14.80 feet;

Thence, along the grantor's south line, South 35 degrees 54 minutes 09 seconds West, 554.22 feet to a 1 inch iron pipe (found);

Thence, along the grantor's south line, North 86 degrees 41 minutes 55 seconds West, 812.70 feet to a ¾ inch iron pipe (found) at the grantor's southwest corner said iron pipe being on the east line of the abandon Hocking Canal;

Thence, along the grantor's west line and east line of said Hocking Canal, North 06 degrees 22 minutes 08 seconds East, 823.75 feet to a 3" iron pipe (found);

Thence, along the grantor's west line and east line of said Hocking Canal, North 08 degrees 51 minutes 04 seconds West 436.11 feet to a ¾ inch iron pipe (found), said iron pipe being the grantor's northwest corner;

Thence, along the grantor's north line, North 81 degrees 44 minutes 19 seconds East, 920.94 feet to a ¾ inch iron pipe (found);

Thence, along the grantor's north line, North 50 degrees 34 minutes 16 seconds East, 262.74 feet to a ¾ inch iron pipe (found);

Thence, along the grantor's north line, North 65 degrees 01 minutes 55 seconds East, 73.06 feet to a ¾ inch iron pipe (found) in the centerline of Troxel-Buckeye Road, said iron pipe being the grantor's north east corner, passing a 2" iron pipe (found) at 57.18 feet;

Thence, along the grantor's east line and the centerline of Troxel-Buckeye Road, South 35 degrees 59 minutes 32 seconds East, 446.12 feet to a 5/8 inch rebar (set) off the East edge of pavement of Troxel-Buckeye Road;

Thence, along the grantor's east line and the centerline of Troxel-Buckeye Road, South 11 degrees 26 minutes 02 seconds East, 221.50 feet to a point;

Thence, leaving said centerline and across the grantor's tract, North 88 degrees 14 minutes 09 seconds West, 273.43 feet to a 5/8 inch rebar (set), passing a 5/8 inch rebar (set) at 20.00 feet;

Thence, across the grantor's tract, South 80 degrees 12 minutes 48 seconds West, 221.29 feet to a 5/8 inch rebar (set);

Thence, across the grantor's tract, South 11 degrees 34 minutes 34 seconds East, 521.37 feet to a 5/8 inch rebar (set);

Thence, across the grantor's tract, North 69 degrees 35 minutes 20 seconds East, 492.14 feet to a point in the centerline of Troxel-Buckeye Road, said point being on the grantor's east line, passing a 5/8 inch rebar (set) at 472.14 feet;

Thence, along the grantor's east line and the centerline of Troxel-Buckeye Road, South 11 degrees 26 minutes 02 seconds East, 60.74 feet, to the **POINT OF BEGINNING**, containing <u>35.898</u> acres.

All 5/8 inch rebar (set) are 30 inches long and have 1-1/4 inch plastic identification caps stamped "Lockwood, Lanier, Mathias & Noland"

This description was prepared from an actual field survey by Lockwood, Lanier, Mathias & Noland, Inc. under the supervision of Richard F. Mathias, P.S. #7798, August, 2012.

A Plat of Survey was prepared with and is considered an integral part of this description.

Bearings are based on true GPS North.

Ohio Registered Surveyor S-7798

0-22-12



APPROVED MAINEMATICALLY
Hocking County Engineer's Office
By: CW Date: M.16 D.19 Y.2012

Page 1 of 1 10/17/2012

## Legal Description Tract "2"

Situated in the State of Ohio, County of Hocking, Good Hope Township, being part of the Northeast Quarter of Section 15, Township 13, Range 18, being part of the 41.418 acres conveyed to Vivian McClaskie in Deed Book 191, Page 459 and Official Record Book 494, Page 468 in the records of the Hocking County Recorder's Office, and being more particularly described as follows:

Commencing for reference at a stone with a chiseled "X" found at the Southeast corner of the Northeast Quarter of said Section 15, Thence, North 04 degrees 13 minutes 54 seconds West 829.75 feet to a point in the centerline of Troxel-Buckeye Road (Twp. Road No. 118), said point being the grantor's southeast corner; Thence, along the grantor's east line and the centerline of Troxel-Buckeye Road, North 11 degrees 26 minutes 02 seconds West, 60.74 feet to a point, said point being the TRUE POINT OF BEGINNING of the Tract herein described:

Thence, leaving said centerline and across the grantor's tract, South 69 degrees 35 minutes 20 seconds West, 492.14 feet to a 5/8 inch rebar (set), passing a 5/8 inch rebar (set) at 20.00 feet;

Thence, across the grantor's tract, North 11 degrees 34 minutes 34 seconds West, 521.37 feet to a 5/8 inch rebar (set);

Thence, across the grantor's tract, North 80 degrees 12 minutes 48 seconds East, 221.29 feet to a 5/8 inch rebar (set);

Thence, across the grantor's tract, South 88 degrees 14 minutes 09 seconds East, 273.43 feet to a point in the centerline of Troxel-Buckeye Road, said point being on the grantor's east line, passing a 5/8 inch rebar (set) at 253.43 feet;

Thence, along the grantor's east line and the centerline of Troxel-Buckeye Road, South 11 degrees 26 minutes 02 seconds East, 375.78 feet, to the **POINT OF BEGINNING**, containing <u>5.152</u> acres.

All 5/8 inch rebar (set) are 30 inches long and have 1-1/4 inch plastic identification caps stamped "Lockwood, Lanier, Mathias & Noland"

This description was prepared from an actual field survey by Lockwood, Lanier, Mathias & Noland, Inc. under the supervision of Richard F. Mathias, P.S. #7798, August, 2012.

A Plat of Survey was prepared with and is considered an integral part of this description.

Bearings are based on true GPS North.

Richard F. Mathias

Ohio Registered Surveyor S-7798

10-18-12

RICHARD F. \*

RICHARD F. \*

MATHIAS C.

S-7798 O.

ONAL SURMAN

APPROVED MATHEMATICALLY Hocking County Engineer's Office By: CW Date: M. 10 D. 19 Y. 2012

> Page 1 of 1 10/18/2012

#### Legal Description INGRESS/EGRESS EASEMENT

Situated in the State of Ohio, County of Hocking, Good Hope Township, being part of the Northeast Quarter of Section 15, Township 13, Range 18, being part of the 41.418 acres conveyed to Vivian McClaskie in Deed Book 191, Page 459 and Official Record Book 494, Page 468 in the records of the Hocking County Recorder's Office, and being more particularly described as follows:

Commencing for reference at a stone with a chiseled "X" found at the Southeast corner of the Northeast Quarter of said Section 15, Thence, North 04 degrees 13 minutes 54 seconds West 829.75 feet to a point in the centerline of Troxel-Buckeye Road (Twp. Road No. 118), said point being the grantor's southeast corner and being the TRUE POINT OF BEGINNING of the Easement Tract herein described:

Thence, along the grantor's south line, South 69 degrees 35 minutes 20 seconds West, 150.00 feet to point;

Thence, across the grantor's tract, North 54 degrees 26 minutes 40 seconds West, 72.40 feet to a point;

Thence, across the grantor's tract, North 69 degrees 35 minutes 20 seconds East, 200.00 feet to a point in the centerline of Troxel-Buckeye Road, said point being on the grantor's east line;

Thence, along the grantor's east line and the centerline of Troxel-Buckeye Road, South 11 degrees 26 minutes 02 seconds East, 60.74 feet to the POINT OF BEGINNING, containing 0.241 acres.

This description was prepared from an actual field survey by Lockwood, Lanier, Mathias & Noland, Inc. under the supervision of Richard F. Mathias, P.S. #7798, August, 2012.

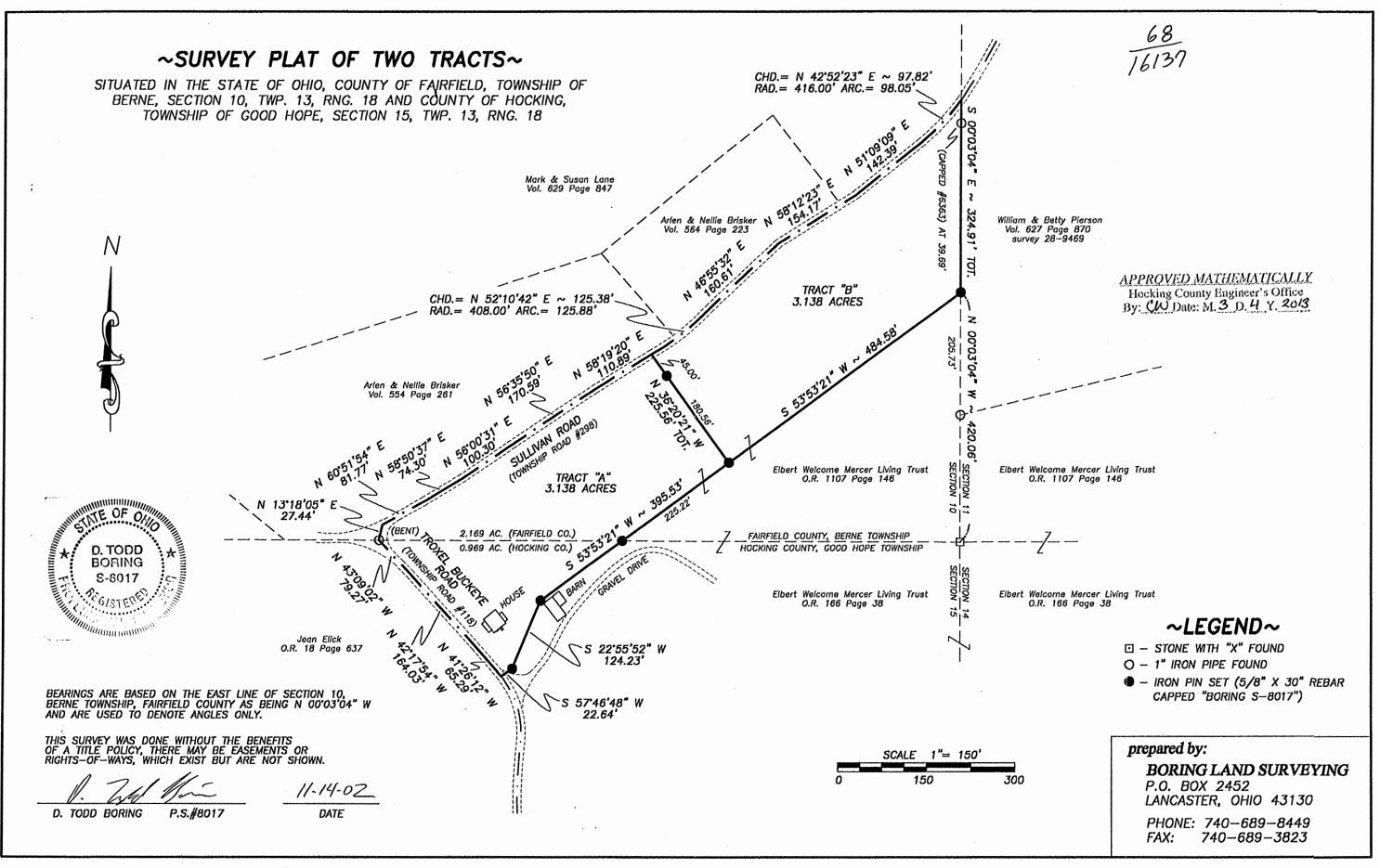
A Plat of Survey was prepared with and is considered an integral part of this description.

Bearings are based on true GPS North.

Richard F. Mathias

Ohio Registered Surveyor S-7798

<u>/0 - /3 - /</u>こ Date



#### **BORING LAND SURVEYING**

16137

P.O. Box 2452 Lancaster, Ohio 43130

Phone: 740-689-8449 Fax: 740-689-3823

## Tract "A" Deed Description of 3.138 Acres

Situated in the State of Ohio, County of Fairfield, Township of Berne, southeast quarter of Section 10, Twp. 13, Rng. 18 and County of Hocking, Township of Good Hope, northeast quarter of Section 15, Twp. 13, Rng. 18. Being a portion of the lands conveyed to the Elbert Welcome Mercer Trust in Official Record 1107 Page 146 (Fairfield County Recorder's Office) and Official Record 166 Page 38 (Hocking County Recorder's Office) and being further described as follows:

Commencing for reference at a stone found with an "x" marking the southeast corner of said Section 10 also being the northeast corner of said Section 15. Thence, with the east line of Section 10, N 00°03'04" W 420.06 feet to an iron pin set, passing over a 1" iron pipe found at 214.33 feet.

Thence, S 53°53'21" W 484.58 feet to an iron pin set marking the true place of beginning of the tract herein to be described:

Thence, with a new lines the following three (3) courses and distances:

- 1) S 53°53'21" W 395.53 feet to an iron pin set, passing over an iron pin set on the Fairfield-Hocking County Line at 225.22 feet.
- 2) S 22°55'52" W 124.23 feet to an iron pin set.
- 3) S 57°46'48" W 22.64 feet to a point in Troxel Buckeye Road (Township Road #118).

Thence, with Troxel Buckeye Road the following Three (3) courses and distances:

- 1) N 41°26'12" W 65.29 feet to a point.
- 2) N 42°17'54" W 164.03 feet to a point.
- 3) N 43°09'02" W 79.27 feet to a 1" iron pipe (bent) found on the Fairfield-Hocking County Line.

Thence, with Sullivan Road (Township Road #298) the following six (6) courses and distances to points:

- 1) N 13°18'05" E 27.44 feet.
- 2) N 60°51'54" E 81.77 feet.
- 3) N 58°50'37" E 74.30 feet.
- 4) N 56°00'31" E 100.30 feet.
- 5) N 56°35'50" E 170.59 feet.
- 6) N 58°19'20" E 110.89 feet.

Thence, with new line, S 36°20'21" E 225.56 feet to the true place of beginning, passing over an iron pin set at 45.00 feet.

The parcel as surveyed contains a total of 3.138 acres, more or less of which approximately 2.169 acres lie in Section 10, Berne Township, Fairfield County and approximately 0.969 acres lie in Section 15, Good Hope Township, Hocking County.

All iron pins set are 5/8" x 30" rebar with orange plastic caps labeled "Boring S-8017".

Subject to all legal easements, right-of-ways, setbacks, restrictions, & reservations of record.

Bearings are based on the east line of Section 10, Berne Township, Fairfield County as being N 00°03'04" W and are used to denote angles only.

The above description was prepared from an actual field survey in November 2002 by D. Todd Boring, Ohio Professional Surveyor #8017.

Date: 11-14-0Z

D. Todd Boring, Surveyor #8017

LEUAL DESURIT IN AND ARDS FOR MEETS MINIMUM STANDARDS FOR BOUNDARY SURVEYS. FAIRFIELD OUNTY ENGINEER.

- DATE 11-15-02

APPROVED MATHEMATICALLY Hocking County Engineer's Office By: CW Date: M. 3 D. 4 Y. 2013

#### **BORING LAND SURVEYING**

16137

P.O. Box 2452 Lancaster, Ohio 43130

Phone: 740-689-8449 Fax: 740-689-3823

APPROVED MATHEMATICALLY
Hocking County Engineer's Office
By: W Date: M. 3 D. 4 Y. 2013

## Tract "B" Deed Description of 3.138 Acres

Situated in the State of Ohio, County of Fairfield, Township of Berne, southeast quarter of Section 10, Twp. 13, Rng. 18. Being a portion of the lands conveyed to the Elbert Welcome Mercer Trust in Official Record 1107 Page 146 and being further described as follows:

Commencing for reference at a stone found with an "x" marking the southeast corner of Section 10. Thence, with the east line of Section 10, N 00°03'04" W 420.06 feet to an iron pin set marking the true place of beginning of the tract herein to be described, passing over a 1" iron pipe found at 214.33 feet.

Thence, with two (2) new lines the following courses and distances:

- 1) S 53°53'21" W 484.58 feet to an iron pin set.
- 2) N 36°20'21" W 225.56 feet to a point in the center of Sullivan Road (Township Road #298), passing over an iron pin set at 180.56 feet.

Thence, with Sullivan Road the following five (5) courses and distances to points:

- 1) with a curve to the left having a radius= 408.00 feet, arc length= 125.88 feet, and a chord bearing= N 52°10'42" E 125.38 feet.
- 2) N 46°55'32" E 160.61 feet.
- 3) N 58°12'23" E 154.17 feet.
- 4) N 51°09'09" E 142.39 feet.
- 5) with a curve to the left having a radius= 416.00 feet, arc length= 98.05 feet, and a chord bearing= N 42°52'23" E 97.82 feet.

Thence, with the east line of Section 10 and the west line of lands conveyed to William & Betty Pierson in Deed Volume 627 Page 870, S 00°03'04" E 324.91 feet to the true place of beginning, passing over a 1" iron pipe capped #6363 at 39.69 feet.

The parcel as surveyed contains a total of 3.138 acres, more or less.

All iron pins set are 5/8" x 30" rebar with orange plastic caps labeled "Boring S-8017".

Subject to all legal easements, right-of-ways, setbacks, restrictions, & reservations of record.

Bearings are based on the east line of Section 10, Berne Township, Fairfield County as being N 00°03'04" W and are used to denote angles only.

The above description was prepared from an actual field survey in November 2002 by D. Todd Boring, Ohio Professional Surveyor #8017.

Date:

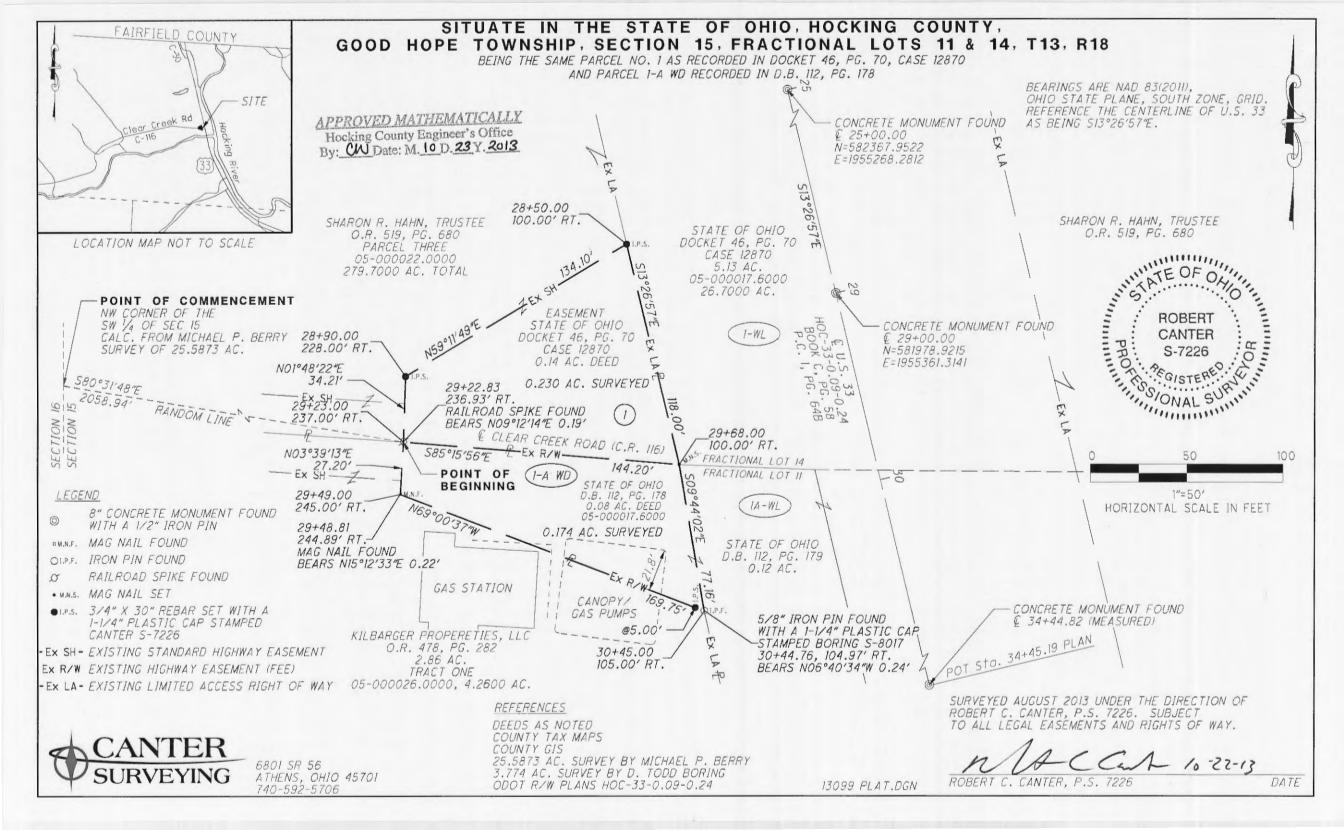
11-14-02

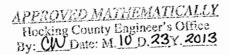
LEGAL DESCRIPTION AND PLAT MEETS MINIMUM STANDARDS FOR BOUNDARY SURVEYS. FAIRFIELD COUNTY ENGINEER.

BY 11 DATE 11-18.02



D. Todd Boring, Surveyor #8017





### Exhibit A 0.174 Acres

Situate in the State of Ohio, Hocking County, Good Hope Township, Section 15, Fractional Lot 11, T13, R18 and being the same as Parcel 1-A WD recorded in Deed Book 112, Page 178 and being more particularly described as follows:

Commencing at the northwest corner of the southwest quarter of Section 15 (calculated from a 25.5873 acre survey by Michael P. Berry);

Thence South 80 Degrees 31 Minutes 48 Seconds East 2058.94 feet along a random line to a point in the center of Clear Creek Road (C.R. 116) at centerline station 29+23.00, 237.00 feet right where a railroad spike found bears North 09 Degrees 12 Minutes 14 Seconds East 0.19 feet, being a point on the north line of Fractional Lot 11, the south line of Fractional Lot 14, the north line of a 2.86 acre parcel conveyed to Kilbarger Properties, LLC recorded in Official Record 478, Page 282 a point on the south line of Sharon R. Hahn, Trustee recorded in Official Record 519, Page 680, the northwest corner of a 0.08 acre parcel conveyed to the State of Ohio recorded in Deed Book 112, Page 178 and the southwest corner of a 0.14 acre highway easement to the State of Ohio recorded in Hocking County Court of Common Pleas Docket 46, Page 70, Case 12870, said point being the **Point of Beginning** for the parcel herein described;

Thence from the **Point of Beginning** South 85 Degrees 15 Minutes 56 Seconds East 144.20 feet along the north line of the subject parcel 1-A WD, the centerline of Clear Creek Road (C.R. 116), the south line of Fractional Lot 14, the north line of Fractional Lot 11 and the south line of Sharon R. Hahn, Trustee recorded in Official Record 519, Page 680 to a mag nail set at the southeast corner of a highway easement conveyed to State of Ohio recorded in Hocking County Court of Common Pleas Docket 46, Page 70, Case 12870, the northeast corner of subject parcel 1-A WD and the northwest corner of a 0.12 acre parcel conveyed to the State of Ohio recorded in Deed Book 112, Page 179 at centerline station 29+68.00, 100.00 feet right;

Thence South 09 Degrees 44 Minutes 02 Seconds East 77.16 feet along the east line of subject parcel 1-A WD the existing west limited access right of way of U.S. 33 and the west line of said 0.12 acre parcel to a point on the east line of a 2.86 acre parcel conveyed to Kilbarger Properties, LLC recorded in Official Record 478, Page 282 at centerline station 30+45.00, 105.00 feet right where a 5/8 inch iron pin found with a 1-1/4 inch plastic cap stamped Boring S-8017 bears North 06 Degrees 40 Minutes 34 Seconds West 0.24 feet:

Thence North 69 Degrees 00 Minutes 37 Seconds West 169.75 feet along the south line of subject parcel 1-A WD being the south right of way of Clear Creek Road and a northerly line of said 2.86 acre parcel passing an iron pin set at 5.00 feet to a point at centerline station 29+49.00, 245.00 feet right where a mag nail found bears North 15 Degrees 12 Minutes 33 Seconds East 0.22 feet;

Thence North 03 Degrees 39 Minutes 13 Seconds East 27.20 feet along the west line of subject parcel 1-A WD and a northerly line of said 2.86 acre parcel to the **Point of Beginning.** 

The above described contains **0.174** acres more or less and in contained in Auditor's Permanent Parcel Number 05-000017.6000 which presently shows 26.7000 acres.

Subject to all legal easements and rights of way.

All iron pins set are ¾ inch diameter by 30 inch long rebar with a 1-1/4 inch plastic cap stamped Canter S-7226.

Prior Instrument Reference: Deed Book 112, Page 178 of the Hocking County Recorder's office.

This description was prepared under the direction and supervision of Robert C. Canter, Registered Surveyor No. 7226 and is based on a field survey made by Canter Surveying/GPS Services, Inc. completed September 2013.

All stations and offsets are based on the ODOT right of way plans HOC-33-0.09-0.24.

Bearings are NAD 83(2011), Ohio State Plane, South Zone Grid. Based on GPS observations. Reference the centerline of U.S. 33 being South 13 Degrees 26 Minutes 57 Seconds East.

Robert C. Canter, P.S. 7226

APPROVED MATHEMATICALLY
Hocking County Engineer's Office
By: CW Date: M. 10 D. 23 Y. 2013

### Exhibit A 0.230 Acres

Situate in the State of Ohio, Hocking County, Good Hope Township, Section 15, Fractional Lot 14, T13, R18 and being the same as Parcel No. 1 recorded in Hocking County Court of Common Pleas Docket 46, Page 70, Case 12870 and being more particularly described as follows:

Commencing at the northwest corner of the southwest quarter of Section 15 (calculated from a 25.5873 acre survey by Michael P. Berry);

Thence South 80 Degrees 31 Minutes 48 Seconds East 2058.94 feet along a random line to a point in the center of Clear Creek Road (C.R. 116) at centerline station 29+23.00, 237.00 feet right where a railroad spike found bears North 09 Degrees 12 Minutes 14 Seconds East 0.19 feet, being a point on the north line of Fractional Lot 11, the south line of Fractional Lot 14, the north line of a 2.86 acre parcel conveyed to Kilbarger Properties, LLC recorded in Official Record 478, Page 282 a point on the south line of Sharon R. Hahn, Trustee recorded in Official Record 519, Page 680, the northwest corner of a 0.08 acre parcel conveyed to the State of Ohio recorded in Deed Book 112, Page 178 and the southwest corner of a 0.14 acre highway easement to the State of Ohio recorded in Hocking County Court of Common Pleas Docket 46, Page 70, Case 12870, said point being the **Point of Beginning** for the parcel herein described;

Thence from the **Point of Beginning** North 01 Degrees 48 Minutes 22 Seconds East 34.21 feet along the west line of subject easement to an iron pin set at centerline station 28+90.00, 228.00 feet right;

Thence North 59 Degrees 11 Minutes 49 Seconds East 134.10 feet along the north line of subject easement to an iron pin set on the existing west limited access right of way of U.S. 33 being the west line of a 5.13 acre parcel conveyed to the State of Ohio recorded in Hocking County Court of Common Pleas Docket 46, Page 70, Case 12870 at centerline station 28+50.00, 100.00 feet right;

Thence South 13 Degrees 26 Minutes 57 Seconds East 118.00 feet along the east line of subject easement, existing west limited access right of way of U.S. 33 and the west line of said 5.13 acre parcel to a mag nail set at the southeast corner of subject easement, the northeast corner of a 0.08 acre parcel conveyed to the State of Ohio recorded in Deed Book 112, Page 178 and the northwest corner of a 0.12 acre parcel conveyed to the State of Ohio recorded in Deed Book 112, Page 179, the center of Clear Creek Road (C.R. 116), the north line of Fractional Lot 11 and the south line of Fractional Lot 14 at centerline station 29+68.00, 100.00 feet right;

Thence North 85 Degrees 15 Minutes 56 Seconds West 144.20 feet along the south line of subject parcel, the center of Clear Creek Road (C.R. 116), the south line of Fractional Lot 14, the north line of Fractional Lot 11 and the north line of said 0.08 acre parcel to the **Point of Beginning.** 

The above described contains **0.230** acres more or less and is contained in Auditor's Permanent Parcel Number 05-000022.0000 which presently shows 279.7000 acres.

Subject to all legal easements and rights of way.

All iron pins set are ¾ inch diameter by 30 inch long rebar with a 1-1/4 inch plastic cap stamped Canter S-7226.

Prior Instrument Reference: Docket 46, Page 70, Case 12870 of the Hocking County Court of Common Pleas.

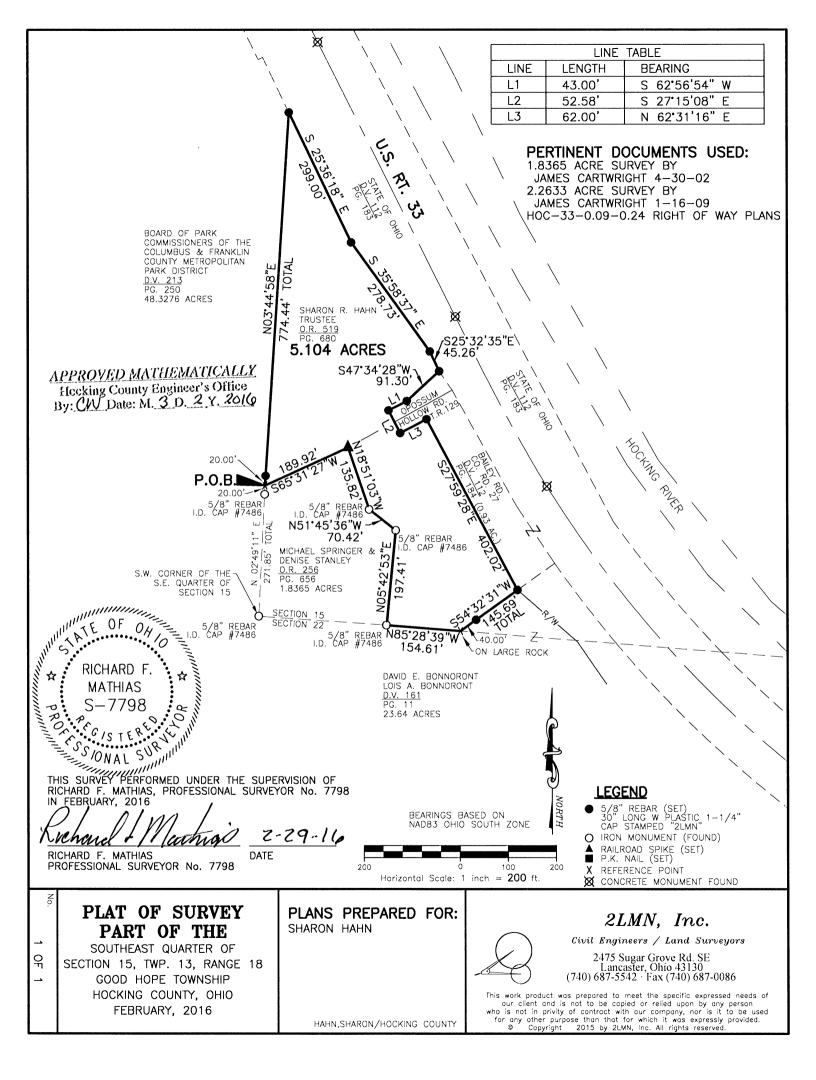
This description was prepared under the direction and supervision of Robert C. Canter, Registered Surveyor No. 7226 and is based on a field survey made by Canter Surveying/GPS Services, Inc. completed September 2013.

All stations and offsets are based on the ODOT right of way plans HOC-33-0.09-0.24.

Bearings are NAD 83(2011), Ohio State Plane, South Zone Grid. Based on GPS observations. Reference the centerline of U.S. 33 being South 13 Degrees 26 Minutes 57 Seconds East.

Robert C. Canter, P.S. 7226

ROBERT Date



### HAHN Opossum Hollow 5.104 acre

Situated in the State of Ohio, Hocking County, Good Hope Township, being part of the southeast quarter of Section 15, Township 13, Range 18, and being part of Fraction 3 of Section 15 conveyed to Sharon R. Hahn, Trustee in Official Record 519, page 680 in the Hocking County Recorder's Office and being more particularly described as follows:

COMMENCING at a 5/8 inch rebar (found) with I.D. cap 7486 the southwest corner of the southeast quarter of section 15, said point being the southwest corner of a 1.8365 acre tract conveyed to Michael Springer and Denise Stanley in Official Record 256, page 656 in the Hocking County Recorder's Office; Thence along the west line of the southeast quarter and the west line of said 1.8365 acre tract, North 02 degrees 49 minutes 11 seconds East, 271.85 feet to a point in the pavement of Opossum Hollow Road (T.R. 129), passing a 5/8 inch rebar (found) with I.D. cap 7486 at 251.85 feet, said point being at the northwest corner of said 1.8365 acre tract and being the **TRUE POINT OF BEGINNING** for the parcel herein described:

Thence, along the west line of said quarter section and the grantor's west line, North 03 degrees 44 minutes 58 seconds East, 774.44 feet to an iron pin set on the L/A line for U.S. RT. 33, passing an iron pin set at 20.00 feet;

Thence, with the L/A line of said U.S. RT. 33 the following three call:

South 25 degrees 36 minutes 18 seconds East, 299.00 feet to an iron pin (set);

South 35 degrees 58 minutes 37 seconds East, 278.73 feet to an iron pin (set);

South 25 degrees 32 minutes 35 seconds East, 45.26 feet to an iron pin (set) on the north right of way of Opossum Hollow Road (T.R. 129);

Thence, with the R/W line of said Opossum Hollow Road (T.R. 129) and Bailey Road (C.R. 27) the following five call:

South 47 degrees 34 minutes 28 seconds West, 91.30 feet to an iron pin (set);

South 62 degrees 56 minutes 54 seconds West, 43.00 feet to an iron pin (set);

South 27 degrees 15 minutes 08 seconds East, 52.58 feet to an iron pin (set);

North 62 degrees 31 minutes 16 seconds East, 62.00 feet to an iron pin (set);

South 27 degrees 59 minutes 28 seconds East, 402.02 feet to an iron pin (set) on the north line of a 23.64 acre tract conveyed to David E. Bonnoront and Lois A. Bonnoront in Deed Volume 161, page 11 in the Hocking County Recorder's office;

#### Legal Description

Thence, leaving the R/W line of Bailey Road (C.R. 27) and along the north line of said 23.64 acre tract, South 54 degrees 32 minutes 31 seconds West, 145.69 feet to a point on a large rock outcropping, passing an iron pin (set) at 105.69 feet, said point being on the south line of said Section 15;

Thence, along the south line of said Section 15 and the grantor's south line, North 85 degrees 28 minutes 39 seconds West, 154.61 feet to a 5/8 inch rebar (found) with I.D. cap 7486 marking the southeast corner of said 1.8365 acre tract;

Thence, along the east line of said 1.8365 acre tract, North 05 degrees 42 minutes 53 seconds East, 197.41 feet to a 5/8 inch rebar (found) with I.D. cap 7486;

Thence, along the east line of said 1.8365 acre tract, North 51 degrees 45 minutes 36 seconds West, 70.42 feet to a 5/8 inch rebar (found) with I.D. cap 7486;

Thence, along the east line of said 1.8365 acre tract, North 18 degrees 51 minutes 03 seconds West, 135.82 feet to a railroad spike (set) in the pavement of Opossum Hollow Road T.R. 129 at the northeast corner of said 1.8365 acre tract;

Thence, with the north line of said 1.8365 acre tract and the pavement of Opossum Hollow Road T.R. 129, South 65 degrees 31 minutes 27 seconds West, 189.92 feet to the TRUE POINT OF BEGINNING, containing 5.104 acres.

It is understood that the parcel of land described contains, 5.104 acres, more or less, part of Hocking County Auditor's Parcel No. 050000220000.

All iron pins set are 5/8 inch x 30 inch rebar with a 1 1/4 inch orange plastic cap stamped "2LMN".

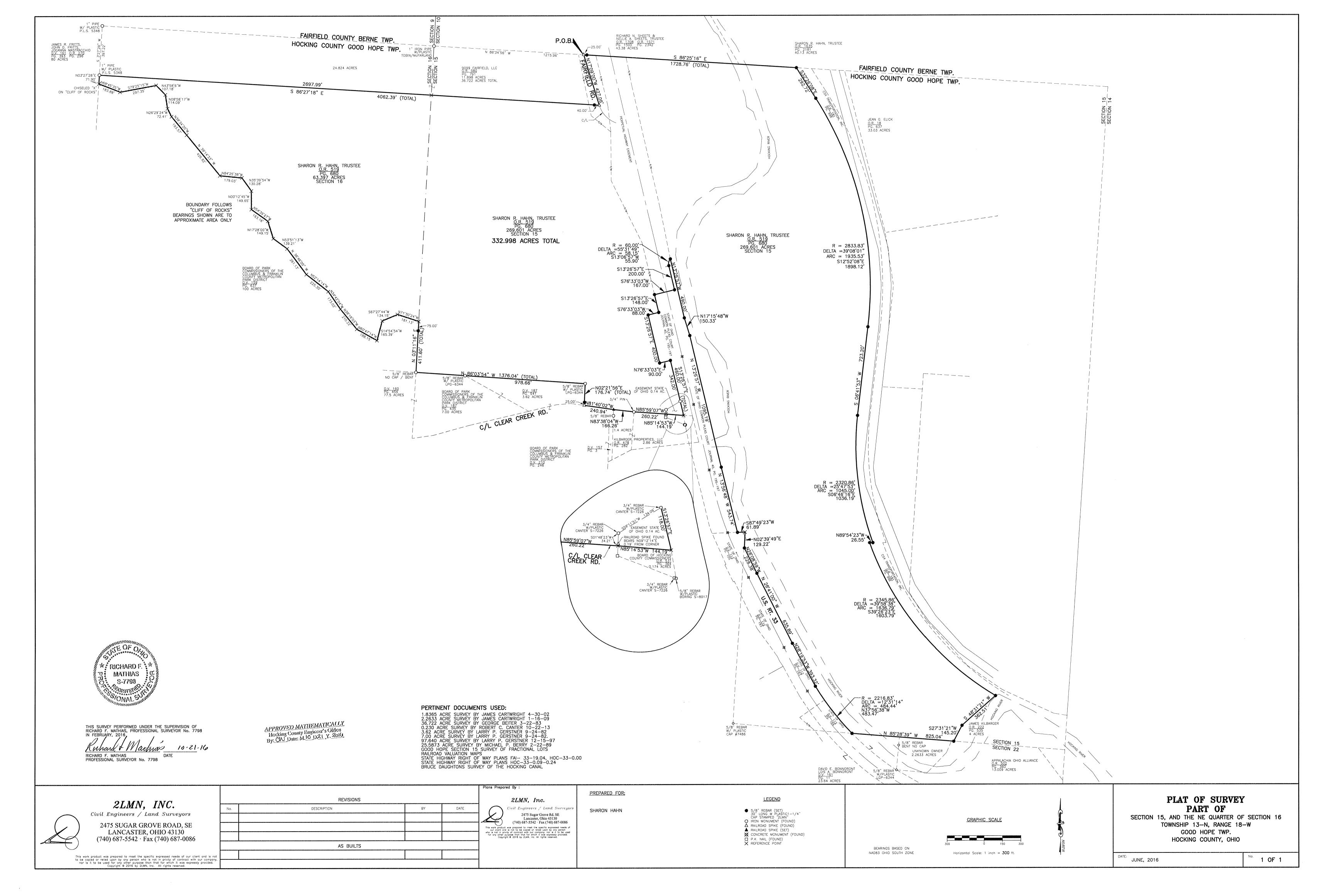
Description prepared from an actual field survey by 2LMN, Inc. under the supervision of Richard F. Mathias, P.S. #7798, February, 2016.

Bearings based on NAD83 Ohio South zone.

Richard F. Mathias, P.S.

Professional Land Surveyor No. 7798

APPROVED MATHEMATICALLY Hocking County Engineer's Office By: CW Date: M. 3. D. 2. Y. 2016



#### HAHN 332.998 acre

Situated in the State of Ohio, Hocking County, Good Hope Township, being part of the northeast quarter of Section 16 and part of Section 15, Township 13, Range 18, and being part of Tract One and all of Tract Two as conveyed to Sharon R. Hahn, Trustee of the Sharon R. Hahn Trust in Official Record 519, page 680 in the Hocking County Recorder's Office and being more particularly described as follows:

COMMENCING at a 1 inch iron pipe (found) with plastic I.D. cap Tobin-McFarland at the northwest corner of said Section 15; Thence, with the north line of said Section 15, South 86 degrees 34 minutes 56 seconds East 1215.96 feet to a railroad spike (found) in the centerline pavement of Fairfield Road, at the northeast corner of a 36.722 acre tract conveyed to 9099 Fairfield, LLC in Official Record 580, page 791 in the Hocking County Recorder's Office and being the **TRUE POINT OF BEGINNING** for the parcel herein described: c

Thence, along the north line of said Section 15, South 86 degrees 25 minutes 16 seconds East 1728.76 feet to an iron pin set on the west line of the CSX Transportation, Inc. tract conveyed in Official Record 181, page 998 in the Hocking County Recorder's Office and shown on Valuation Map V5-HV/32 and V5-HV/33, passing an iron pin set at 25.00 feet;

Thence, with the west line of said CSX Transportation, Inc. tract the following six call:

South 32 degrees 26 minutes 08 seconds East, 292.72 feet to an iron pin (set);

Thence, with a curve to the right having a radius of 2833.83 feet, a central angle of 39 degrees 08 minutes 01 seconds, an arc length of 1935.53 feet, and a chord that bears South 12 degrees 52 minutes 08 seconds East, 1898.12 feet to an iron pin set,

Thence, South 06 degrees 41 minutes 53 seconds West, 723.20 feet to an iron pin (set);

Thence, with a curve to the left having a radius of 2320.86 feet, a central angle of 25 degrees 47 minutes 53 seconds, an arc length of 1045.00 feet, and a chord that bears South 06 degrees 46 minutes 16 seconds East, 1036.19 feet to an iron pin set,

Thence, North 89 degrees 54 minutes 23 seconds West, 26.55 feet to an iron pin (set);

Thence, with a curve to the left having a radius of 2345.86 feet, a central angle of 39 degrees 58 minutes 38 seconds, an arc length of 1636.79 feet, and a chord that bears South 39 degrees 26 minutes 23 seconds East, 1603.79 feet to an iron pin set on the north line of a 4 acre tract conveyed to James Kilbarger in Official Record 222, page 535 in the Hocking County Recorder's Office

Thence, leaving the west line of the CSX Transportation, Inc. tract and with the west line of the said Kilbarger tract, South 48 degrees 31 minutes 21 seconds West, 362.51 feet to an iron pin set:

### HAHN 332,998 acres

Thence, with the west line of said Kilbarger tract, South 27 degrees 31 minutes 21 Seconds West, 145.20 feet to an iron pin set on the south line of said Section 15;

Thence, along the south line of said Section 15, North 85 degrees 28 minutes 39 seconds West, 825.04 feet to an iron pin set on the east L/A Line of U.S. Rt. 33;

Thence with the L/A line of U.S. Rt. 33 the following eighteen calls:

Thence, with a curve to the right having a radius of 2216.83 feet, a central angle of 12 degrees 31 minutes 14 seconds, an arc length of 484.44 feet, and a chord that bears North 37 degrees 56 minutes 38 seconds West 483.47 feet to an iron pin set;

Thence, North 28 degrees 19 minutes 53 seconds West, 393.32 feet to an iron pin (set);

Thence, North 26 degrees 41 minutes 00 seconds West, 635.89 feet to an iron pin (set);

Thence, North 26 degrees 08 minutes 59 seconds West, 228.38 feet to an iron pin (set);

Thence, North 02 degrees 39 minutes 49 seconds East, 129.22 feet to a point in the Hocking River;

Thence, South 87 degrees 49 minutes 23 seconds West, 61.89 feet to an iron pin (set);

Thence, North 13 degrees 56 minutes 48 seconds West, 543.74 feet to an iron pin (set);

Thence, North 13 degrees 26 minutes 57 seconds West, 1095.19 feet to an iron pin (set);

Thence, North 17 degrees 15 minutes 48 seconds West, 150.33 feet to an iron pin set;

Thence, North 13 degrees 26 minutes 57 seconds West, 490.00 feet to an iron pin set;

Thence, with a curve to the left having a radius of 60.00 feet, a central angle of 55 degrees 31 minutes 49 seconds, an arc length of 58.15 feet, and a chord that bears South 13 degrees 06 minutes 57 seconds West 55.90 feet to an iron pin set;

Thence, South 13 degrees 26 minutes 57 seconds East, 200.00 feet to an iron pin set;

Thence, South 76 degrees 33 minutes 03 seconds West, 167.00 feet to an iron pin set;

Thence, South 13 degrees 26 minutes 57 seconds East, 148.00 feet to an iron pin set;

Thence, South 76 degrees 33 minutes 03 seconds West, 88.00 feet to an iron pin set;

Thence, South 13 degrees 26 minutes 57 seconds East, 400.00 feet to an iron pin set;

Thence, North 76 degrees 33 minutes 03 seconds East, 90.00 feet to an iron pin set,

Thence, South 13 degrees 26 minutes 57 seconds East, 460.00 feet to a point in the centerline of pavement of Clear Creek Road, passing a ¾ inch rebar found at 342.00 feet with a Canter S-7226 I.D. plastic cap;

Thence, with the centerline of pavement of Clear Creek Road, North 85 degrees 14 minutes 53 seconds West, 144.19 feet to a point in the centerline of pavement of Clear Creek Road witnessed by a railroad spike found which bears North 09 degrees 12 minutes 14 seconds East 0.19 feet

Thence, with the centerline of pavement of Clear Creek Road, North 85 degrees 59 minutes 07 seconds West, 260.22 feet to a ¾ inch iron pin found in the centerline of pavement of Clear Creek Road;

Thence, with the centerline of pavement of Clear Creek Road, North 83 degrees 38 minutes 04 seconds West, 166.26 feet to a railroad spike set in the centerline of pavement of Clear Creek Road;

### HAHN 332,998 acres

Thence, with the centerline of pavement of Clear Creek Road, North 81 degrees 40 minutes 02 seconds West, 240.94 feet to a railroad spike found in the centerline of pavement of Clear Creek Road at the south east corner of a 3.62 acre tract surveyed by Larry P. Gerstner September 24, 1982;

Thence with the east line of said 3.62 acre tract, North 02 degrees 21 minutes 56 seconds East, 176.74 feet to a 5/8 inch rebar found with I.D. plastic cap LPG-6344, passing an iron pin set at 25.00 feet;

Thence, with the north line of said 3.62 acre tract and the north line of a 7.00 acre tract also surveyed by Larry P. Gerstner, North 86 degrees 03 minutes 54 seconds West, 1376.04 feet to a bent 5/8 inch rebar found with no cap on the west line of said section 15, passing a 5/8 inch rebar found with I. D. plastic cap LPG-6344 at 978.66 feet;

Thence with the west line of section 15, North 03 degrees 11 minutes 16 seconds East, 411.60 feet to a point at the top of the cliff rock, passing an iron pin set at 336.60 feet;

Thence, with the windings of the top of the cliff rock to where the cliff rock hits the west line of the northeast quarter of section 16 generally following the following 21 courses;

```
North 71 degrees 30 minutes 24 seconds West 181.13 feet to a point;
South 67 degrees 27 minutes 44 seconds West 134.15 feet to a point;
South 14 degrees 54 minutes 54 seconds West 165.39 feet to a point;
North 60 degrees 47 minutes 14 seconds West 188.15 feet to a point;
North 39 degrees 19 minutes 03 seconds West 210.22 feet to a point;
North 34 degrees 42 minutes 04 seconds West 173.02 feet to a point;
North 52 degrees 14 minutes 14 seconds West 225.30 feet to a point;
North 36 degrees 46 minutes 05 seconds West 261.13 feet to a point;
North 53 degrees 51 minutes 13 seconds West 139.21 feet to a point;
North 17 degrees 28 minutes 00 seconds West 149.15 feet to a point;
North 54 degrees 39 minutes 27 seconds West 163.16 feet to a point;
North 00 degrees 12 minutes 45 seconds West 149.65 feet to a point;
North 35 degrees 39 minutes 54 seconds West 130.28 feet to a point;
North 84 degrees 25 minutes 38 seconds West 179.03 feet to a point;
North 39 degrees 14 minutes 33 seconds West 426.82 feet to a point;
North 39 degrees 34 minutes 20 seconds West 193.57 feet to a point;
North 26 degrees 29 minutes 24 seconds West 72.41 feet to a point;
North 08 degrees 58 minutes 17 seconds West 114.09 feet to a point;
North 43 degrees 58 minutes 06 seconds West 107.18 feet to a point;
South 79 degrees 25 minutes 15 seconds West 297.35 feet to a point;
North 68 degrees 45 minutes 35 seconds West 183.88 feet to a chiseled "X" in the cliff rock;
```

Thence, leaving the cliff rock and along the said west line of the northeast quarter of section 16, North 03 degrees 27 minutes 28 seconds East, 71.90 feet to a 1 inch iron pipe found with a I.D. plastic cap P.L.S.-5348 at the southwest corner of a 36.722 acre tract surveyed by George Beiter March 22, 1983;

### HAHN 332.998 acres

Thence, with the south line of the said 36.722 acre tract, South 86 degrees 27 minutes 18 seconds East, 4062.39 feet to a railroad spike found in the centerline of pavement of Fairfield Road at the southeast corner of said 36.722 acre tract, passing an iron pin set at 4022.39 feet and passing a point on the east line of Section 16 at 2697.99 feet;

Thence, with the east line of said 36.722 acre tract and the centerline of pavement of Fairfield Road, North 17 degrees 09 minutes 00 seconds West, 427.06 feet to the **TRUE POINT OF BEGINNING**, containing 332.998 acres of which 63.397 acres is located in section 16 and 269.601 acres in section 15.

It is understood that the parcel of land described contains, 332.998 acres, more or less, part of Hocking County Auditor's Parcel No. 050000220000, and all of Parcel No. 050000420000.

All iron pins set are 5/8 inch x 30 inch rebar with a 1 1/4 inch orange plastic cap stamped "2LMN".

Description prepared from an actual field survey by 2LMN, Inc. under the supervision of Richard F. Mathias, P.S. #7798, February, 2016.

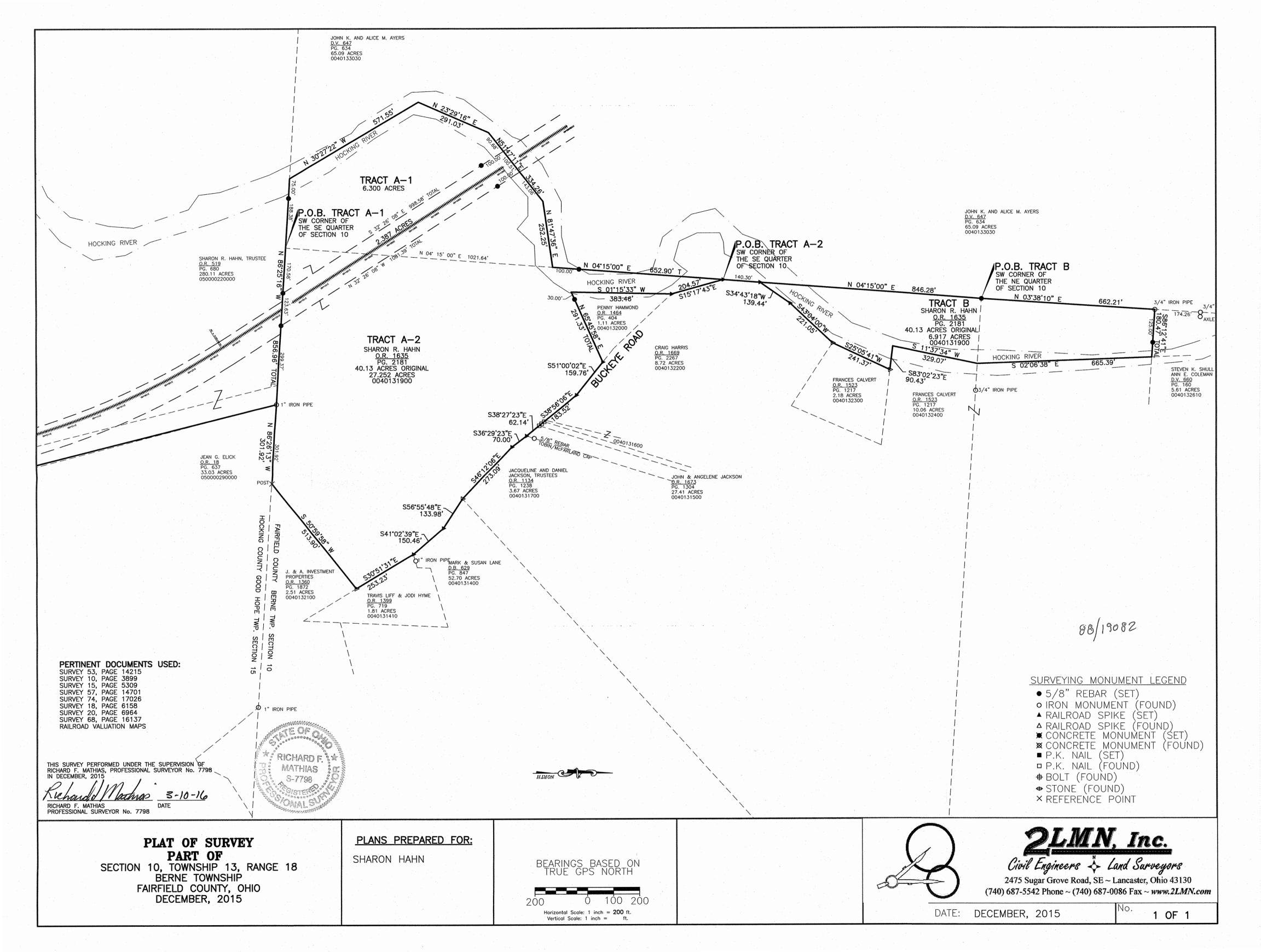
Bearings based on NAD83 Ohio South zone.

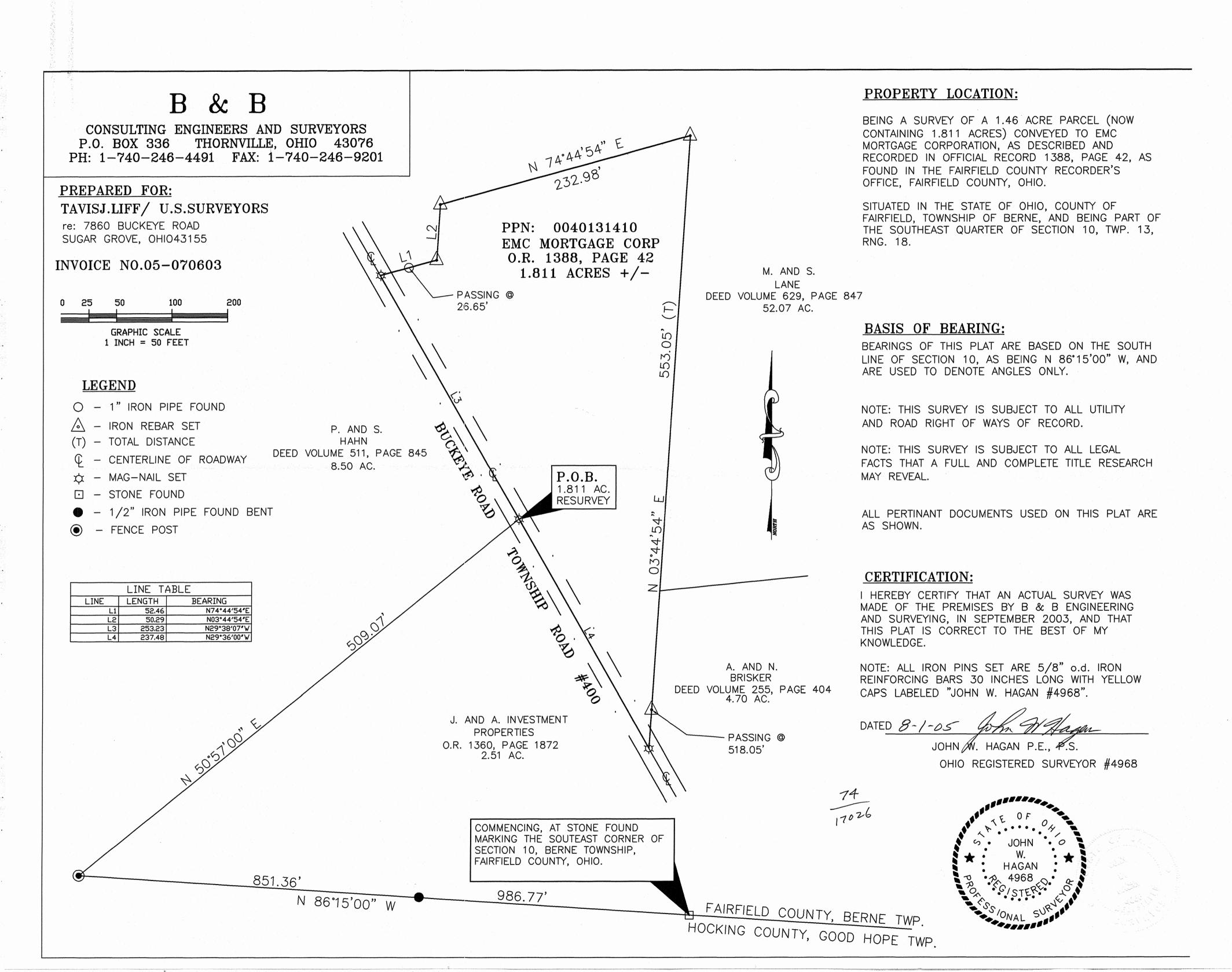
Richard F. Mathias, P.S.

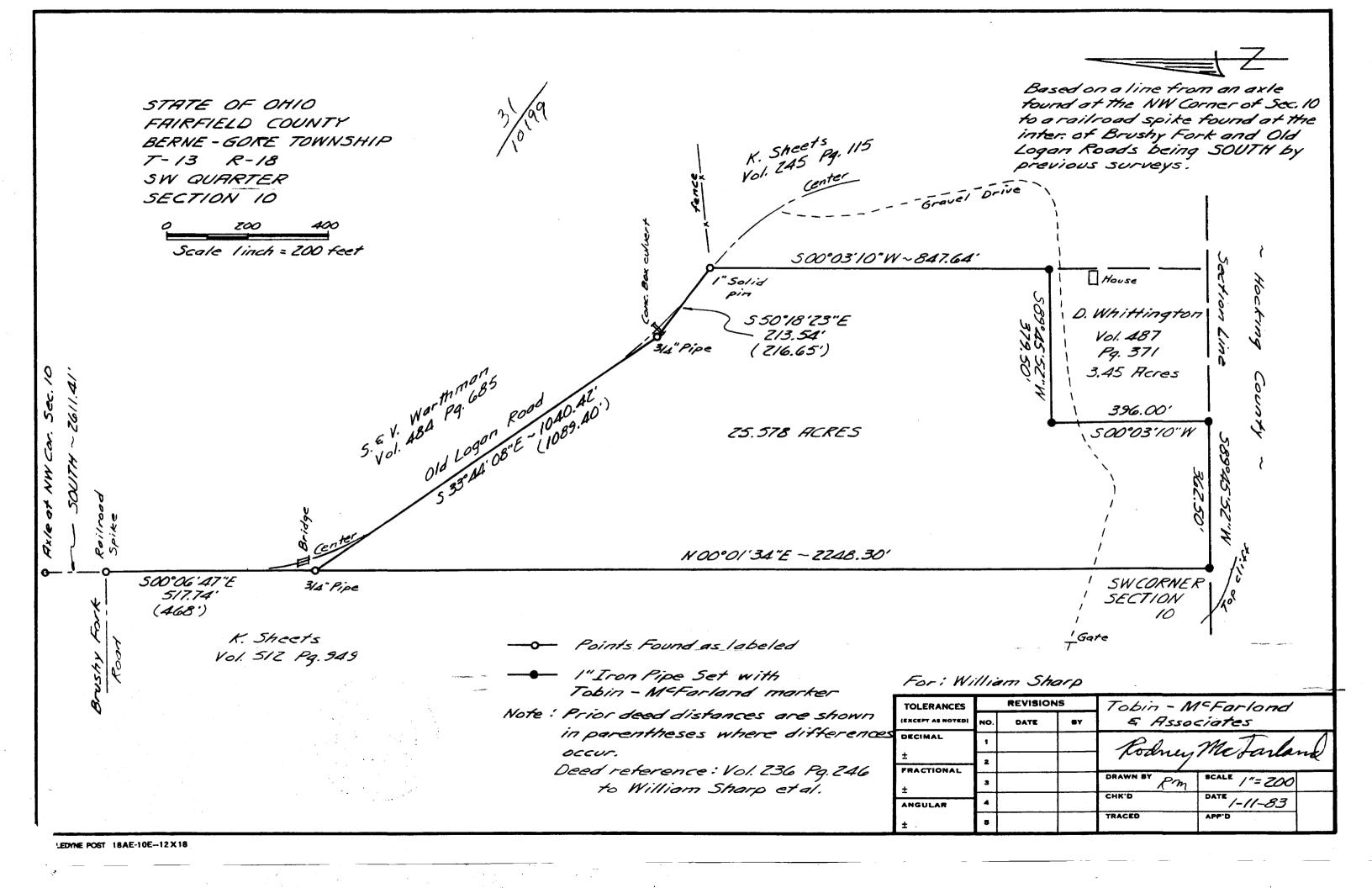
Professional Land Surveyor No. 7798

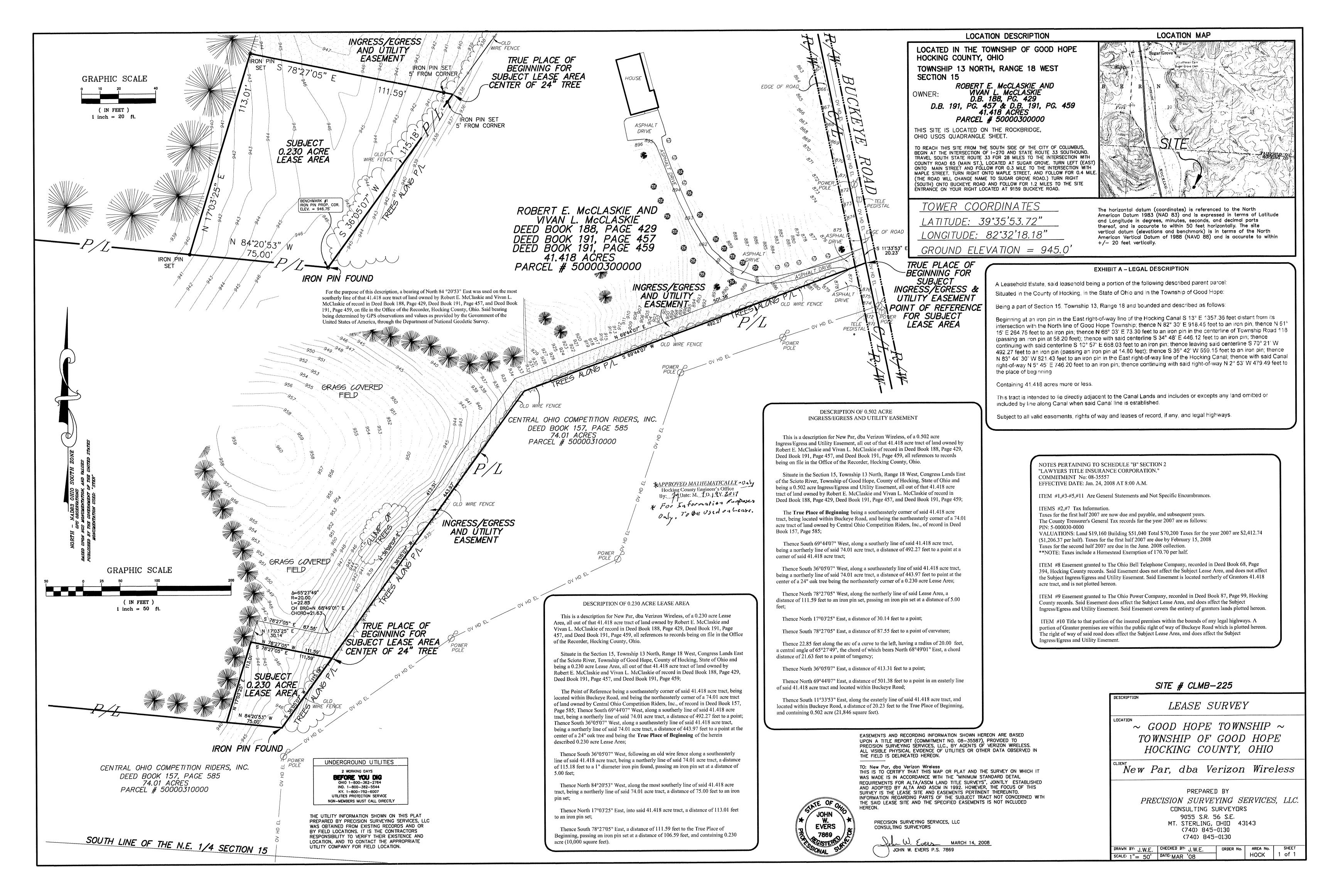
10.21-16 Date

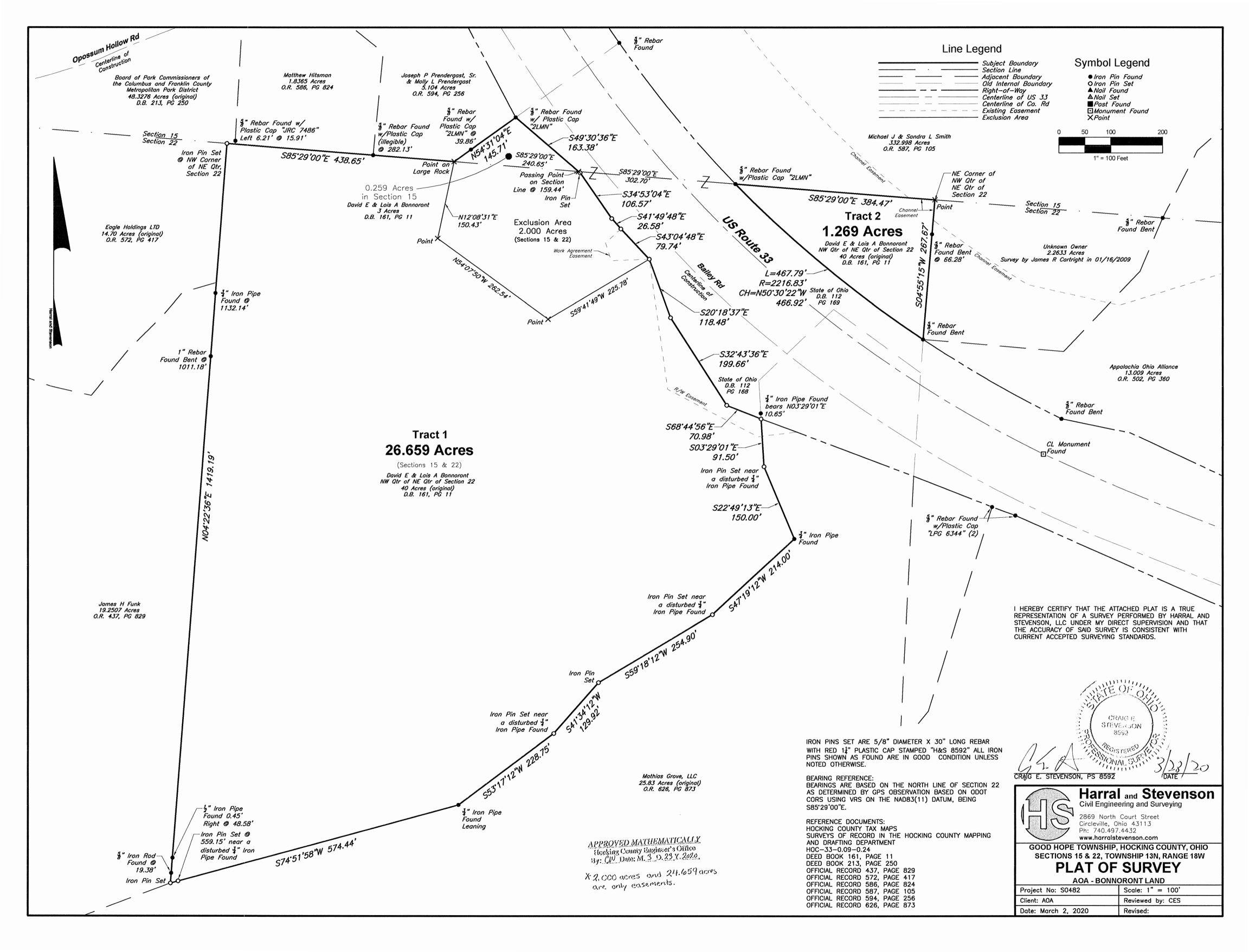
APPROVED MATHEMATICALLY
Hecking County Engineer's Office
By: CW Date: M. 10 D.21 Y. 2010











# Legal Description Good Hope Township, Hocking County, Ohio Section 22, Township 13N, Range 18W AOA Bonnoront – Tract 2 – 1.269 Acres

Situated in the Township of Good Hope, County of Hocking, and State of Ohio and in the Congress Lands East of the Scioto River Section 22, Township 13N, Range 18W being more particularly bounded and described as follows:

Being a part of the north west quarter of the north east quarter of Section 22 in Deed Book 161, Page 11, in the Hocking County Recorder's Office;

Beginning at a point at the north east corner of the north west quarter of the north east quarter of Section 22, being the TRUE POINT OF BEGINNING;

Thence with the east line of the north west quarter of the north east quarter of Section 22 S04°55′15″W (passing a 5/8″ Rebar Found Bent at 66.28 feet) 267.67 feet to a 5/8″ Rebar Found Bent in the Right-of-Way line of US Route 33;

Thence with the Right-of-Way line of US Route 33 on a curve to the Right having a Length of 467.79 feet, a Radius of 2216.83 feet and a Chord Bearing N50°30'22"W 466.92 feet to a 5/8" Rebar Found with a Plastic Cap Stamped "2LMN" in the north line of Section 22;

Thence with the north line of Section 22 S85°29'00"E 384.47 feet to the **TRUE POINT OF BEGINNING**;

Containing 1.269 Acres, more or less;

Subject to all existing rights-of-way and easements of record.

Bearings are based on the north line of Section 22 as determined by GPS observation based on ODOT CORS using VRS on the NAD83(11) datum, being S85°29'00"E.

Iron Pins Set are 5/8" diameter x 30" long rebar with 1¼" diameter red plastic cap stamped "H&S 8592"

I, Craig E. Stevenson P.S. 8592, hereby certify that the foregoing legal description is a true representation of the conditions as they existed on March 4, 2020 and that the accuracy of same is consistent with accepted surveying standards.

CRAIG E STEVENSON 8592

CISTERED

Craig E. Stevenson P.S. 85927

Harral and Stevenson

APPROVED MATHEMATICALLY

Hocking County Engineer's Office

By: CV Date: M.3 D.23 Y. 2020

Dáte

# Legal Description Good Hope Township, Hocking County, Ohio Sections 15 & 22, Township 13N, Range 18W AOA Bonnoront – Tract 1 – 26.659 Acres

Situated in the Township of Good Hope, County of Hocking, and State of Ohio and in the Congress Lands East of the Scioto River Sections 15 and 22, Township 13N, Range 18W being more particularly bounded and described as follows:

Being a part of the north west quarter of the north east quarter of Section 22 and all of the remainder of a 3 acre tract in Section 15 and described in Deed Book 161, Page 11, in the Hocking County Recorder's Office;

Beginning at an Iron Pin Set at the north west corner of the north east quarter of Section 22, being the TRUE POINT OF BEGINNING;

Thence with the north line of Section 22 S85°29'00"E (passing a 5/8" Rebar Found with a Plastic Cap Stamped "JRC 7486" Left 6.21 feet at 15.91 feet, also passing a 5/8" Rebar Found with a Plastic Cap [illegible] at 282.13 feet) 438.65 feet to a point on a large rock at the south west corner of said 3 acre tract;

Thence with the north line of said 3 acre tract and with the south line of a 5.104 acre tract described in Official Record 594, Page 256 N54°31'04"E (passing a 5/8" Rebar Found with a Plastic Cap Stamped "2LMN" at 39.86 feet) 145.71 feet to a 5/8" Rebar Found with a Plastic Cap Stamped "2LMN" at the south east corner of said 5.104 acre tract, also being in the Right-of-Way line of Bailey Road and US Route 33;

Thence with the Right-of-Way line of Bailey Road and US Route 33 the following seven calls:

S49°30'36"E (passing a point on the north line of Section 22 at 159.44 feet) 163.38 feet to an Iron Pin Set:

S34°53'04"E 106.57 feet to an Iron Pin Set;

S41°49'48"E 26.58 feet to an Iron Pin Set;

S43°04'48"E 79.74 feet to an Iron Pin Set;

S20°18'37"E 118.48 feet to an Iron Pin Set;

S32°43'36"E 199.66 feet to an Iron Pin Set;

S68°44'56"E 70.98 feet to an Iron Pin Set where Right-of-Way line of Bailey Road and US Route 33 intersects the west line of a 25.83 acre tract (original) described in Official Record 626, Page 873 (from which a ¾" Iron Pipe Found bears N03°29'01"E 10.65 feet);

Thence following lines common to said 25.83 acre tract the following seven calls:

S03°29'01"E 91.50 feet to an Iron Pin Set near a disturbed 3/4" Iron Pipe Found;

S22°49'13"E 150.00 feet to a 3/4" Iron Pipe Found;

S47°19'12"W 214.00 feet to an Iron Pin Set near a disturbed 3/4" Iron Pipe Found;

S59°18'12"W 254.90 feet to an Iron Pin Set;

S41°34'12"W 129.92 feet to an Iron Pin Set near a disturbed 3/4" Iron Pipe Found;

S53°17'12"W 228.75 feet to a 3/4" Iron Pipe Found Leaning;

S74°51'58"W (passing an Iron Pin Set at 559.15 feet near a disturbed ¾" Iron Pipe Found) 574.44 feet to an Iron Pin Set in the west line of the north east quarter of Section 22 at the base of a cliff;

Thence with the west line of the north east quarter of Section 22 N04°22'36"E (passing a 5/8" Iron Rod Found at the top of a cliff at 19.38 feet, passing a ½" Iron Pipe Found 0.45 feet Right at 48.58 feet, passing a 1" Rebar Found Bent at 1011.18 feet, and passing a ¾" Iron Pipe Found at 1132.14 feet) 1419.19 feet to the **TRUE POINT OF BEGINNING**;

Containing 0.259 acres in Section 15 and 26.400 acres in Section 22, a total of 26.659 Acres, more or less:

Subject to all existing rights-of-way and easements of record.

Bearings are based on the north line of Section 22 as determined by GPS observation based on ODOT CORS using VRS on the NAD83(11) datum, being S85°29'00"E.

Iron Pins Set are 5/8" diameter x 30" long rebar with 11/4" diameter red plastic cap stamped "H&S 8592"

I, Craig E. Stevenson P.S. 8592, hereby certify that the foregoing legal description is a true representation of the conditions as they existed on March 4, 2020 and that the accuracy of same is consistent with accepted surveying standards.

CRAIG E TEVENSON 8592 APPROVED MATHEMATICALLY
Hocking County Engineer's Office
By: CW Date: M. 3 D.23 Y. 2020

Craig E. Stevenson P.S. 8592

Harral and Stevenson

 $\frac{3/23/20}{20}$ 

# Legal Description Good Hope Township, Hocking County, Ohio Section 22, Township 13N, Range 18W AOA Bonnoront – Tract 1 Less Exclusion Area – 24.659 Acres

Situated in the Township of Good Hope, County of Hocking, and State of Ohio and in the Congress Lands East of the Scioto River Section 22, Township 13N, Range 18W being more particularly bounded and described as follows:

Being a part of the north west quarter of the north east quarter of Section 22;

Beginning at an Iron Pin Set at the north west corner of the north east quarter of Section 22, being the **TRUE POINT OF BEGINNING**;

Thence with the north line of Section 22 S85°29'00"E (passing a 5/8" Rebar Found with a Plastic Cap Stamped "JRC 7486" Left 6.21 feet at 15.91 feet, also passing a 5/8" Rebar Found with a Plastic Cap [illegible] at 282.13 feet) 438.65 feet to a point on a large rock at the south west corner of a 3 acre tract described in Deed Book 161, Page 11;

Thence through the north west quarter of the north east quarter of Section 22 the following three calls:

S12°08'31"W 150.43 feet to a point;

S54°07'50"E 262.54 feet to a point;

N59°41'49"E 225.78 feet to an Iron Pin Set in the Right-of-Way of Bailey Road and US Route 33:

Thence with the Right-of-Way line of Bailey Road and US Route 33 the following three calls:

S20°18'37"E 118.48 feet to an Iron Pin Set;

S32°43'36"E 199.66 feet to an Iron Pin Set;

S68°44′56″E 70.98 feet to an Iron Pin Set where Right-of-Way line of Bailey Road and US Route 33 intersects the west line of a 25.83 acre tract (original) described in Official Record 626, Page 873 (from which a ¾" Iron Pipe Found bears N03°29′01″E 10.65 feet);

Thence following lines common to said 25.83 acre tract the following seven calls:

S03°29'01"E 91.50 feet to an Iron Pin Set near a disturbed 3/4" Iron Pipe Found;

S22°49'13"E 150.00 feet to a 3/4" Iron Pipe Found;

S47°19'12"W 214.00 feet to an Iron Pin Set near a disturbed 3/4" Iron Pipe Found;

S59°18'12"W 254.90 feet to an Iron Pin Set:

S41°34'12"W 129.92 feet to an Iron Pin Set near a disturbed 3/4" Iron Pipe Found;

S53°17'12"W 228.75 feet to a 3/4" Iron Pipe Found Leaning;

S74°51'58"W (passing an Iron Pin Set at 559.15 feet near a disturbed ¾" Iron Pipe Found) 574.44 feet to an Iron Pin Set in the west line of the north east quarter of Section 22 at the base of a cliff;

Thence with the west line of the north east quarter of Section 22 N04°22'36"E (passing a 5/8" Iron Rod Found at the top of a cliff at 19.38 feet, passing a ½" Iron Pipe Found 0.45 feet Right at 48.58 feet, passing a 1" Rebar Found Bent at 1011.18 feet, and passing a ¾" Iron Pipe Found at 1132.14 feet) 1419.19 feet to the **TRUE POINT OF BEGINNING**;

Containing, a total of 24.659 Acres, more or less;

Subject to all existing rights-of-way and easements of record.

Bearings are based on the north line of Section 22 as determined by GPS observation based on ODOT CORS using VRS on the NAD83(11) datum, being S85°29'00"E.

Iron Pins Set are 5/8" diameter x 30" long rebar with  $1\frac{1}{4}$ " diameter red plastic cap stamped "H&S 8592"

I, Craig E. Stevenson P.S. 8592, hereby certify that the foregoing legal description is a true representation of the conditions as they existed on March 4, 2020 and that the accuracy of same is consistent with accepted surveying standards.

CRAIG E STEVENSON 8532 Easement Only APPROVED MATHEMATICALLY Hocking County Bugineer's Office By: CW Date: M. 3 D.23 Y. 2020

Crafg E. Stevenson P.S. 8592

Harral and Stevenson

Date

# Legal Description Good Hope Township, Hocking County, Ohio Sections 15 & 22, Township 13N, Range 18W AOA Bonnoront – Exclusion Area – 2.000 Acres

Situated in the Township of Good Hope, County of Hocking, and State of Ohio and in the Congress Lands East of the Scioto River Sections 15 and 22, Township 13N, Range 18W being more particularly bounded and described as follows:

Being a part of the north west quarter of the north east quarter of Section 22 and all of the remainder of a 3 acre tract in Section 15 and described in Deed Book 161, Page 11, in the Hocking County Recorder's Office;

Beginning for reference at an Iron Pin Set at the north west corner of the north east quarter of Section 22;

Thence with the north line of Section 22 S85°29'00"E (passing a 5/8" Rebar Found with a Plastic Cap Stamped "JRC 7486" Left 6.21 feet at 15.91 feet, also passing a 5/8" Rebar Found with a Plastic Cap [illegible] at 282.13 feet) 438.65 feet to a point on a large rock at the south west corner of said 3 acre tract, being the **TRUE POINT OF BEGINNING**;

Thence with the north line of said 3 acre tract and with the south line of a 5.104 acre tract described in Official Record 594, Page 256 N54°31'04"E (passing a 5/8" Rebar Found with a Plastic Cap Stamped "2LMN" at 39.86 feet) 145.71 feet to a 5/8" Rebar Found with a Plastic Cap Stamped "2LMN" at the south east corner of said 5.104 acre tract, also being in the Right-of-Way line of Bailey Road and US Route 33;

Thence with the Right-of-Way line of Bailey Road and US Route 33 the following four calls:

S49°30'36"E (passing a point on the north line of Section 22 at 159.44 feet) 163.38 feet to an Iron Pin Set;

S34°53'04"E 106.57 feet to an Iron Pin Set;

S41°49'48"E 26.58 feet to an Iron Pin Set;

S43°04'48"E 79.74 feet to an Iron Pin Set;

Thence through the north west quarter of the north east quarter of Section 22 the following three calls:

S59°41'49"W 225.78 feet to a point;

N54°07'50"W 262.54 feet to a point;

N12°08'31"E 150.43 feet to the TRUE POINT OF BEGINNING;

Containing 0.259 acres in Section 15 and 1.741 acres in Section 22, a total of 2.000 Acres, more or less;

Subject to all existing rights-of-way and easements of record.

Bearings are based on the north line of Section 22 as determined by GPS observation based on ODOT CORS using VRS on the NAD83(11) datum, being S85°29'00"E.

Iron Pins Set are 5/8" diameter x 30" long rebar with 1¼" diameter red plastic cap stamped "H&S 8592"

I, Craig E. Stevenson P.S. 8592, hereby certify that the foregoing legal description is a true representation of the conditions as they existed on March 4, 2020 and that the accuracy of same is consistent with accepted surveying standards.

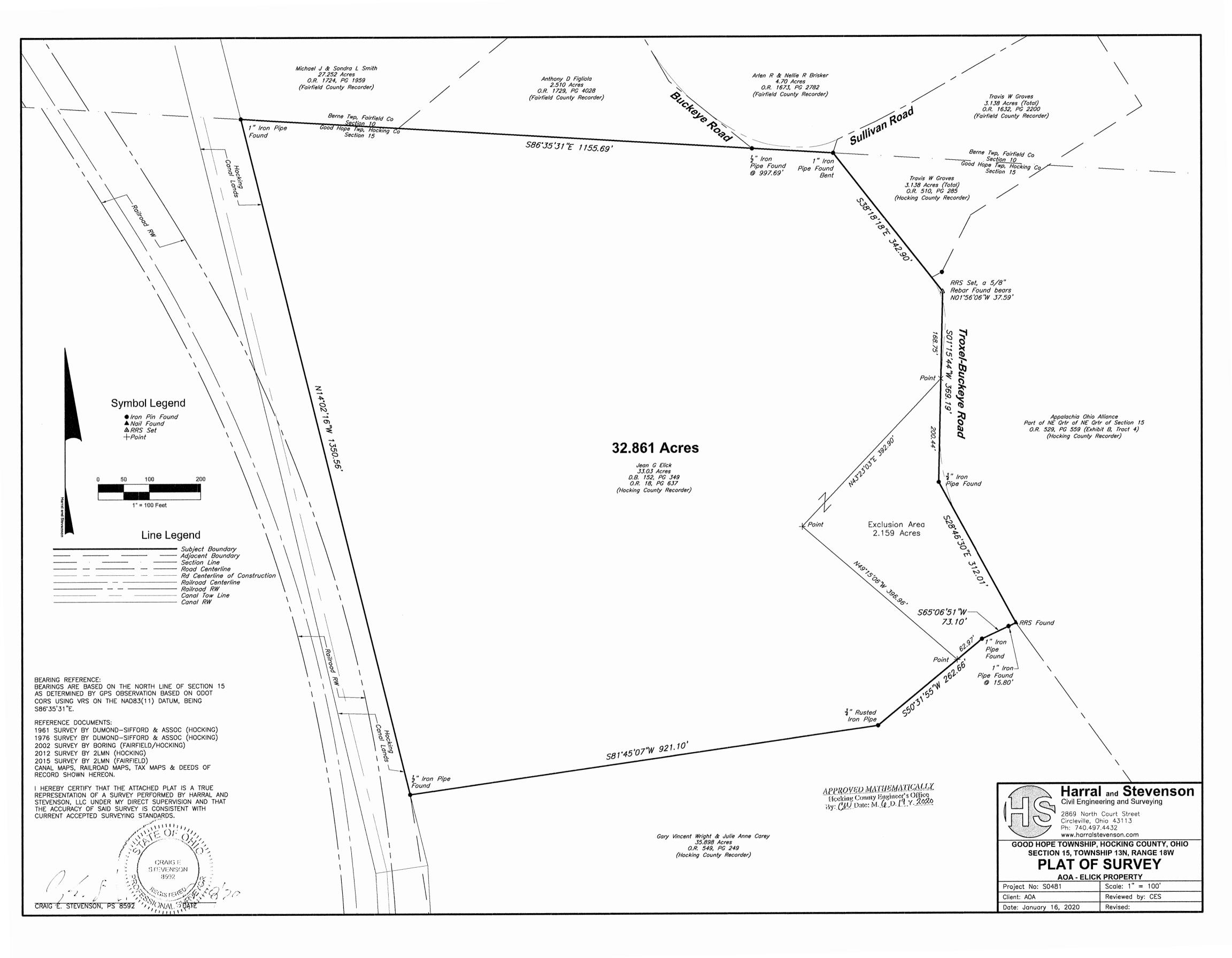
Craig E. Stevenson P.S. 88

Harral and Stevenson

3/23/20 Date

Easement Only
<u>APPROVED MATHEMATICALLY</u>
Hocking County Engineer's Office
By: CV Date: M. 3 D.23 Y. 2020

CRAIG E STEVENSON



# Legal Description Good Hope Township, Hocking County, Ohio Section 15, Township 13N, Range 18W AOA Elick – Exclusion Area – 2.159 Acres

Situated in the Township of Good Hope, County of Hocking, and State of Ohio and in the Congress Lands East of the Scioto River Section 15, Township 13N, Range 18W being more particularly bounded and described as follows:

Being located on a 33.03 acre tract described in Deed Book 152, Page 349 and Official Record 18, Page 637, in the Hocking County Recorder's Office;

Beginning for reference at a 1" Iron Pipe Found where the north line of Section 15 intersects the east line of the Hocking Canal, also being on the line between Fairfield County and Hocking County and being the north west corner of said 33.03 acre tract;

Thence with the north line of said 33.03 acre tract and with said Section and County line S86°35'31"E (passing a ½" Iron Pipe Found at 997.69 feet) 1155.69 feet to a 1" Iron Pipe Found Bent where Buckeye Road, Sullivan Road and Troxel-Buckeye Road meet, also being the north east corner of said 33.03 acre tract;

Thence with the east line of said 33.03 acre tract and generally following a tangent of the construction of Troxel-Buckeye Road S38°18'18"E 342.90 feet to a Railroad Spike Set in Troxel-Buckeye Road (from which a 5/8" Rebar Found bears N01°56'06"W 37.59 feet);

Thence continuing with the east line of said 33.03 acre tract and generally following a tangent of the construction of Troxel-Buckeye Road S01°15'44"W 168.75 feet to a point in Troxel-Buckeye Road, being the **TRUE POINT OF BEGINNING**;

Thence continuing with the east line of said 33.03 acre tract and generally following a tangent of the construction of Troxel-Buckeye Road S01°15'44"W 200.44 feet to a 3/4" Iron Pipe Found near the west edge of pavement of Troxel-Buckeye Road;

Thence continuing with the centerline of Troxel-Buckeye Road and the east line of said 33.03 acre tract S28°46'30"E 312.01 feet to a Railroad Spike Found in Troxel-Buckeye Road, and at the south east corner of said 33.03 acre tract:

Thence with the south line of said 33.03 acre tract S65°06'51"W (passing a 1" Iron Pipe Found at 15.80 feet) 73.10 feet to a 1" Iron Pipe Found;

Thence continuing with the south line of said 33.03 acre tract S50°31'55"W 62.97 feet to a point;

Thence through said 33.03 acre tract N49°15'06"W 396.96 feet to a point;

Thence continuing through said 33.03 acre tract N43°23'03"E 392.90 feet to the **TRUE POINT OF BEGINNING**;

Containing 2.159 Acres, more or less;

Subject to all existing rights-of-way and easements of record.

Bearings are based on the north line of Section 15 as determined by GPS observation based on ODOT CORS using VRS on the NAD83(11) datum, being S86°35'31"E.

I, Craig E. Stevenson P.S. 8592, hereby certify that the foregoing legal description is a true representation of the conditions as they existed on January 16, 2020 and that the accuracy of same is consistent with accepted surveying standards.

CRAIG E STEVENSON 8592

Craig E. Stevenson P.S. 8592

Harral and Stevenson

Date

APPROVED MATHEMATICALLY Hocking County Brainser's Office By: CW Date: M. G. D. 19 y AcRo

# Legal Description Good Hope Township, Hocking County, Ohio Section 15, Township 13N, Range 18W AOA Elick – 32.861 Acres

Situated in the Township of Good Hope, County of Hocking, and State of Ohio and in the Congress Lands East of the Scioto River Section 15, Township 13N, Range 18W being more particularly bounded and described as follows:

Being all of a 33.03 acre tract described in Deed Book 152, Page 349 and Official Record 18, Page 637, in the Hocking County Recorder's Office;

Beginning at a 1" Iron Pipe Found where the north line of Section 15 intersects the east line of the Hocking Canal, also being on the line between Fairfield County and Hocking County and being the north west corner of said 33.03 acre tract, being the **TRUE POINT OF BEGINNING**;

Thence with the north line of said 33.03 acre tract and with said Section and County line S86°35'31"E (passing a ½" Iron Pipe Found at 997.69 feet) 1155.69 feet to a 1" Iron Pipe Found Bent where Buckeye Road, Sullivan Road and Troxel-Buckeye Road meet, also being the north east corner of said 33.03 acre tract;

Thence with the east line of said 33.03 acre tract and generally following the tangents of the construction of Troxel-Buckeye Road the following three calls:

S38°18'18"E 342.90 feet to a Railroad Spike Set in Troxel-Buckeye Road (from which a 5/8" Rebar Found bears N01°56'06"W 37.59 feet);

S01°15'44"W 369.19 feet to a 3/4" Iron Pipe Found near the west edge of pavement of Troxel-Buckeye Road;

S28°46'30"E 312.01 feet to a Railroad Spike Found in Troxel-Buckeye Road and at the south east corner of said 33.03 acre tract;

Thence with the south line of said 33.03 acre tract the following three calls:

S65°06'51"W (passing a 1" Iron Pipe Found at 15.80 feet) 73.10 feet to a 1" Iron Pipe Found;

S50°31'55"W 262.66 feet to a 3/4" Rusted Iron Pipe Found;

S81°45'07"W 921.10 feet to a  $\frac{1}{2}$ " Iron Pipe Found at the south west corner of said 33.03 acre tract, also being in the east line of the Hocking Canal;

Thence with the east line of the Hocking Canal and the west line of said 33.03 acre tract N14°02'16"W 1350.56 feet to the **TRUE POINT OF BEGINNING**;

Containing 32.861 Acres, more or less;

Subject to all existing rights-of-way and easements of record.

Bearings are based on the north line of Section 15 as determined by GPS observation based on ODOT CORS using VRS on the NAD83(11) datum, being S86°35'31"E.


I, Craig E. Stevenson P.S. 8592, hereby certify that the foregoing legal description is a true representation of the conditions as they existed on January 16, 2020 and that the accuracy of same is consistent with accepted surveying standards.

Craig E. Stevenson P.S. 8592

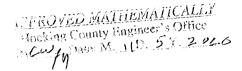
Harral and Stevenson

APPROVED MATHEMATICALLY
Hocking County Engineer's Office
By: Chu Date: M. 6 D. 19, Y. 2020

CRAIG E STEVENSON 8592



Page 1 of 1 11/5/2020



### HAHN CANAL to RAILROAD 0.684 ACRES

Situated in the State of Ohio, Hocking County, Good Hope Township, being part of the Northeast quarter of Section 15, Township 13, Range 18, and being part of Fraction 9 of Section 15 conveyed to Sharon R. Hahn, Trustee in Official Record 519, page 680 in the Hocking County Recorder's Office and being more particularly described as follows:

COMMENCING at a 5/8 inch rebar (set) at the northwest corner of the northeast quarter of section 15, Thence along the north line of said section 15, South 86 degrees 25 minutes 16 seconds East, 325.12 feet to an iron pin set on the east line of the CSX transportation tract as conveyed in Official Record 181, page 998, passing set iron pins at 170.58 feet and 294.21 feet and being the **TRUE POINT OF BEGINNING** for the parcel herein described:

Thence, along the north line of said Section 15, South 86 degrees 25 minutes 16 seconds East, 147.07 feet to an iron pin set on the west line of the Hocking Valley Canal tract, said pin being the northeast corner of said Fraction Lot 9;

Thence, along the west line of said Hocking Valley Canal, South 15 degrees 02 minutes 28 seconds East, 456.69 feet to an iron pin set, said pin being also being on the east line of said CSX Transportation tract;

Thence, along the east line of said CSX Transportation tract with a curve to the left having a radius of 2933.80 feet, a central angle of 05 degrees 56 minutes 21 seconds, an arc length of 304.41 feet, and a chord that bears **North 29 degrees 27 minutes 58 seconds West, 303.97 feet** to an iron pin set;

Thence, along the east line of said CSX Transportation tract, North 32 degrees 26 minutes 08 seconds West, 220.03 feet to the TRUE POINT OF BEGINNING, containing 0.684 acres.

All iron pins set are 5/8 inch x 30 inch rebar with a 1 1/4 inch orange plastic cap stamped "2LMN".

Description prepared from an actual field survey by 2LMN, Inc. under the supervision of Richard F. Mathias, P.S. #7798, October, 2020.

Bearings based on NAD83 Ohio South zone.

Richard F. Mathias, P.S.

Professional Land Surveyor No. 7798

//-4-2020 Date