

CSTOFOR VUL. 322 RE. 6() (32.4297 Ac. SEC. 14) 530°2571'E 696.27 KILBARGER CONST. INC. (T.4602AC., 555 20) 520'22'58 W 1(7.)8 SO°DT'ATW 126.98 (2.9328 AE., SEE. 14 385°2632,E a. 2ª 330.85 (322.20) (322.19) (352.12) (372.13) (1: 4007 A., SEC. (Sce. 12) 97 C1. 4936 Ac., 500. 5 ( R) TRACT B .: ( dought the think due house) 200 A.EJ. JOHUSON OR. VOL. 44. 56.775 20.6212 Ades (total) (Pr. 0= 0.R. VOL. 362, PG.G() SAL'00'15'W F. SATTON! 0, 25.13 VOL. 195, 55.837 (8.8275 Ac., S.E. 13) (DRIDGE) 55°1600"W COREES 120.00 REFERENCES" 1486 30 33 W G CTANS XAT YOUCOS 26971 SURVEYS OF RECORD 1000 PLAT RECORDS U.S. 33 SR/W PLANS: LECKACE. E3. A 0 M (AOC. 33-1050 E HOC. 33-D O.R. VOL. 44, 76, 775 12.BT). DEEDS (AS NOTED) APPROVED MATHEMATICALLY Hocking County Engineer's Office By: <u>WB</u> Date: M.OT D. OB Y. 2009 PLAT ON LAND FROM ON THE PLAN MICHAEL JUSE , PCCE , 25, 2017 1 = 2017 1 = 2017 1 = 2017 BERRY 5-6603 PROTECTER 7-8-09 0420 20625752 KID 6207 AN

#### **DESCRIPTION OF SURVEY FOR KILBARGER CONSTRUCTION, INC.**

#### **TRACT "A":**

Being the portion of the tracts described in Vol. 362, Pg. 61, Hocking Co. Deed Records, lying north and east of the Hocking Valley Scenic Railway, situated in Frac. Lot No. 2 of Sec. 20, T-13N, R-16W, and Frac. Lot No. 9 of Sec. 14, T-13N, R-16W, and in Frac. Lot No. 4 of Sec. 13, Green Twp., T-13N, R-16W, Hocking Co., Ohio, and being more particularly described as follows:

Beginning at an iron pin previously set on the northeasterly line of said Hocking Valley Scenic Railway, said pin being the southern-most corner of the 5.2354 Ac. tract described in O.R. Vol. 56, Pg. 86;

Thence, with easterly line of said tract, N 38 degrees 08' 03" E, passing the east line of Sec. 14 at 817.87 ft., passing an iron pin previously set at 851.71 ft., going a total distance of 856.30 ft. to an iron pin set 102.43 ft. right of sta. 545+44.69 of U.S. Rt. 33 sec. 10.50;

Thence with said U.S. Rt. 33 R/W the following 7 (seven) courses:

1) S 54 degrees 55' 42" E a distance of 4.13 ft. to an iron pin set;

2) N 36 degrees 06' 48" E a distance of 3.77 ft. to an O.D.O.T. (Ohio Dept. of

Transportation) pin found 93.59 ft. right of sta. 807+34.95 (Hoc. 33 Sec. 14.87);

3) S 51 degrees 40' 47" E a distance of 815.66 ft. to an iron pin set 130.00 ft. right of sta. 815+50.0;

4) S 38 degrees 14' 40" E a distance of 259.62 ft. to an iron pin set 200.00 ft. right of sta. 818+00;

5) S 30 degrees 25' 11" E a distance of 696.27 ft. to an O.D.O.T. pin found;

6) S 20 degrees 22' 58" W a distance of 117.18 ft. to a n iron pin set;

7) S 0 degrees 07' 47" W a distance of 186.98 ft. to an iron pin set;

Thence, leaving said U.S. Rt. 33 R/W and with the southeasterly line of the tract of which this survey is a part, S 46 degrees 00' 15" W, passing iron pins set at 79.99 ft. and 574.68 ft., going a total distance of 652.05 ft. to a point on the northeasterly line of the Hocking Valley Scenic Railway, said point being referenced by a P.K. nail set in the center of a railroad bridge which bears S 46 degrees 00' 15" W a distance of 25.13 ft.;

Thence, with the northeasterly line of said railroad, N 40 degrees 21' 07" W, passing a point on the south line of Sec. 14 at 371.44 ft. and a point on the east line of Sec. 20 at 1184.31 ft., going a total distance of 1818.18 ft. to the place of beginning, containing 32.4297 acres in Sec. 14, 1.4936 acres in Sec. 13, and 5.8309 acres in Sec. 20, making a total of 39.7542 acres, more or less, and being subject to all valid easements.

Cited bearings are based on the bearing system of the 2.848 Ac. tract described in O.R. Vol. 5, Pg. 141.

All iron pins described as being set are 5/8" X 30" with a 1 <sup>1</sup>/<sub>4</sub>" plastic I.D. cap stamped "M.P.B. S-6803".

All iron pins described as being previously set are 1/2" X 30" with a 1" plastic I.D. cap stamped "M.P.B. S-6803".

All O.D.O.T. pins described as being found are 5/8" with a 1 <sup>1</sup>/<sub>4</sub>" plastic I.D. cap stamped "Ohio District 10".

The above description is the result of an actual survey made by Michael P. Berry, Ohio Registered Surveyor No. 6803, from June 1 to June 25, 2009.

APPROVED MATHEMATICALLY Hocking County Engineer's Office By: <u>WB</u>\_Date: MQ7\_D.08.Y.209\_\_\_\_

Michael P. Berry #6803

#### DESCRIPTION OF SURVEY FOR KILBARGER CONSTRUCTION, INC.

#### TRACT "B":

Being the portion of the tracts described in Vol. 362, Pg. 61, Hocking co. Official Records, lying south and west of Hocking Valley Scenic Railway, situated in Frac. Lot No. 1 of Sec. 20, T-13N, R-16W, Frac. Lot No 9 of Sec. 14, T-13N, R-16W, Frac. Lots No. 4 and No. 5 of Sec. 13, T-13N, R-16W, and in the NE ¼ of Sec. 19, Green Twp., T-13N, R-16W, Hocking Co., Ohio, and being more particularly described as follows:

Beginning at a point in the Hocking River from which the SE corner of Sec. 20 bears S 85 degrees 26' 52" E a distance of 330.85 ft.;

Thence, with the approximate center of said Hocking River, N 36 degrees 54' 26" W a distance of 194.98 ft. to a point on the west line of said Frac. Lot No. 1;

Thence leaving said river and with said west line, N 5 degrees 31' 44" E, passing an iron pin set at 141.75 ft., going a total distance of 809.06 ft. to an iron pin set on the southwesterly line of the Hocking Valley Scenic Railway;

Thence, with said southwesterly line, S 40 degrees 21' 07" E, passing a point on the west line of Sec. 14 at 635.12 ft. and a point on the north line Sec. 13 at 1348.42 ft., going a total distance of 1708.42 ft. to an iron pin set;

Thence leaving said railroad and with part of the westerly boundary of tracts described in O.R. Vol. 44, Pg. 775, the following three (3) courses:

- 1) S 5 degrees 16' 00" W a distance of 180.00 ft. to an iron pin set;
- 2) N 86 degrees 30' 33" W a distance of 269.71 ft. to an iron pin set on the east line of Frac. Lot No. 5;
- 3) with said east line, S 5 degrees 16' 00" W, passing an iron pin set at 244.71 ft., gong a total distance of 341.81 ft. to a point in the approximate center of the Hocking River;

Thence, with the approximate centerline of said Hocking River the following two (2) courses:

- 1) N 53 degrees 59' 37" W a distance of 316.01 ft. to a point;
- 2) N 36 degrees 54' 26" W, passing a point on the east line of Sec. 19 at 330.96 ft., going a total distance of 823.09 ft. to the place of beginning, containing 7.4602 acres, more or less in Sec. 20, 2.9328 acres in Sec. 14, 8.8275 acres in Sec. 13, and 1.4007 acres in Sec. 19, making a total of 20.6212 acres, more or less, and being subject to all valid easements.

Cited bearings are based on the bearing system of the 2.848 Ac. tract described in O.R. Vol. 5, Pg. 141.

All iron pins described as being set are 5/8" X 30" with a 1 <sup>1</sup>/<sub>4</sub>" plastic I.D. cap stamped "M.P.B. S-6803".

The above description is the result of an actual survey made by Michael P. Berry, Ohio Registered Surveyor No. 6803, from June 1 to June 25, 2009.

APPROVED MATHEMATICALLY Hocking County Engineer's Office By: <u>WB</u> Date: M.<u>07</u> D.08 Y. 2609

Michael P. Berry #**ð**803

Green 19 2-0741Ac. Approved - Mathematically Hocking County Engineer's office Date SURVEY for John Bond Residue Vol 117 pg 100 PHNW'4 & Pt Lots By\_ Donated, June 1982, by ALBERT W. SEABRIGHT, P.E., P. COUNTY ENGINEER 1949 - 196. SEC 19 Green Twp Q Hocking County Ohio by AWSEAbrisht 11 43'-16'W 64.95' 1 July 9-11 1968 Bolt Seres 24" Maple 558-30'W 75.4" 10. 135 nut N49W 19.8. 1.0741 au + NW14 July 121968 50019

Residue Acreage John W. Bond Part NW% and part of Lot 5, Section 19, Green Twp. Vol. 117/100

Being a part of the Northwest Quarter and a part of Lot 5, Section 19. Green Township, T13N, R16W, Hocking County and State of Ohio, and being the residue of the tract of land conveyed to John W. Bond as recorded in Volume 117, Page 100, Hocking County Deed Record, and further described as commencing at an iron pin driven in the center line of the Township Road which said iron pin from Canter said Section bears North 4 degrees - 21 minutes West 388.36 feet and which said iron pin also bears South 50 degrees - 56 minutes Bast 99.98 feet from a bolt in said Township Road; thence on said center line of the Township Road South 50 degrees - 56 minutes East 395.02 feet to an iron pin set at the southeast corner of Tract No. 1 recorded in said Volume 117, Page 100, and passing into said Lot 5 at 65.02 feet: thence leaving said road, North 10 degrees - 34 minutes Bast 264 feet to an iron pin, a 24" Maple bears South 58 degrees - 30 minutes West 75.4 feet, and a 10" Pignut bears North 49 degrees West 19.8 feet: thence North 52 degrees - 13 minutes - 15 seconds West 330.47 feet to an iron pin; thence North 48 degrees - 16 minutes West 64.95 feet to an iron pin; thence South 10 degrees - 04 minutes West 260.25 feet to the place of beginning, containing 2.0741 acres, 前有14313 more or less, but subject to the fights of said Township Road. The description for the tract of land above conveyed was prepared from survey by Albert Seabright July 9-11, 1968.

Approved - Mathematically Hocking County Engineer's office By\_\_\_\_\_\_ Date

14

Donated, June 1982, by ALBERT W. SEABRIGHT, P.E., P.C. COUNTY ENGINEER 1949 - 1964

PART of the N. N. 4 of Section 19 GREEN Twp., Hocking Go., OHIO 2-684640 CREEN 468.0' WEST N. M. CORNER SEC. 19, TISN, RIGN, GREEN Tup 2 57 TWP: Ronom 52 5710 35'20'E 116.28" 5 550 38 500 E 113.88" P 2.6846 ACRES 412 93 /" = 60' Ś Λ O = IRON PIN ? . = NAIL 6 @ = Rail Road SPIKE 412 22 10 10 SURVEYED by HOCKING COUNTY ENGINEERS OFFICE Tuberd D. Maring 10 aug 1972 LOGAN, OHIO 43138 177,581 67 2:1072 10 caned

GREEN Q	, 08 34 ALC. DERON PIN AT N. CORNER CT SEC 9 GREEN F.OP HOCKING CO.
<u>5 3° 13' 50" W</u> 145: 95'	CNAIL M HOCKING CO,
.0834 ACRE	389 N Y
1 South	1113.26
RAIL Road SPIKE	<i> " = 30'</i>

Being a part of the Northwest Quarter of Section 19, T13N, R16W, Green Township, Hocking County, Ohio.

Beginning at a Railroad Spike set in the center of Township Road No. 354, said spike is East 389.92 feet and South 413.26 feet of the Norhtwest corner of said Section 19, thence North  $47^{\circ}22'10"$  West 60.32 feet along the center of said road to a nail; thence South  $8^{\circ}13'50"$  West 145.95 feet to a point; thence North  $32^{\circ}$  12' 50" East 122.45 feet to the place of beginning.

The above tract contains .0834 acres and being subject to all legal highways.

The above as surveyed by Richard D. Marang, Registered Surveyor No. 5882, on August 10, 1972.

alang 10 Auf 1972 Richard D. Marang

HOCKING COUNTY ENGINEERS OFFICE LOGAN, OHIO 43138

007 2 1972 potect

# HOCKING VALLEY CO. LTD.

ENGINEERING & SURVEYING

ROOM 201 BLOSSER BUILDING LOGAN, OHIO 43138 GEORGE F. SEYMOUR TELEPHONE OFFICE 385-6150 Home 385-6194

5209 AL. By my the Survey for Raymond Bond West 100' off Trait Owner by AN 450 John Bond 10/ 11199100 Hocking Co Deart Received J10:34 W 262.26 RENWILS Sec 19 Green Twp Hexterry Co Ohio by AW scabosht July 9.11 1968 Het Tret 2 R ps1 Frei 500 1' 111/100 Green Try Bolt M 99.0 121968 I. Twp Russel Donated, June 1982, by ALBERT W. SEABRIGHT, P.E., P.S. COUNTY ENGINEER 1949 - 1964 SEE THPE ATTACHED Con 15th NW'U

#### Raymond Bond Pt. NW<sup>1</sup>, Sec. 19, Green Twp.

Being a part of the Northwest Quarter of Section 19, Green Township, T13N, R16W, Hocking County and State of Ohio, and being the west 100 feet of the Second Tract of land conveyed to John W. Bond as recorded in Volume 117, Page 100, Hocking County Deed Record, and further described as commencing at a bolt driven in the center line of the Township Road, which said bolt bears North 13 degrees - 07 minutes - 30 seconds West 462.33 feet from the stone defining the center of said Section 19; thence from said bolt, South 50 degrees - 56 minutes East 99.98 feet to an iron pin driven in the center line of said Township Road; thence leaving said Road North 10 degrees - 04 minutes East 260.25 feet to 16 aL TS E 487 an iron pin; thence North 48 degrees - 46 minutes West 100 feet to an iron pin; thence South 10 degrees - 34 minutes West 264.28 feet to the place of beginning, containing 0.5208 acres, more or less, but subject to the rights of said road.

14 1

1. 19

The description for the tract of land herein conveyed was prepared from survey by Albert Seabright July 9-11, 1968.

> Donated, June 1982, by ALBERT W. SEABRIGHT, P.E., P.S COUNTY ENGINEER 1949 - 1964

SEE THPE ATTACHED

5077 . 6257 63.0098 77 . 6257 1 . . . . . 10.0000 4936 • 9901 4.0000 5077 • 6257 0.0000 1 . . . . . 260 • 2500 10.0000 . . . . . 4 • 0 0 0 0 256 • 2434 0.0000 45.4901 260 • 2500 5193 . 2336 5123 • 1159 256 • 2434 4 . . . . . 45.4901 5193 . 2336 48.0000 5123.1159 16.0000 0.0000 4 • • • • • 48.0000 100.0000 46.0000 . . . . 66 • 5664 0.0000 74 • 6251 100.0000 5259 . 8001 . . . . 65 • 9127 5048 • 4908 75 • 2031 3 . . . . . 5259 . 1463 10.0000 5047 • 9127 34.0000 3 . . . . . 0.0000 10.0000 264 • 2800 34.0000 . . . . . 0.0000 259 • 7983 264 • 2800 48 • 4635 . . . .  $5000 \cdot 0017$ 259 • 7983 5000 0272 48 • 4635 4999•3479 . . . 4999 • 4492 5000 • 0000 5000.0000  $0 \cdot 0017$ 0.0272 5000.0000 5000.0000 0.0000 0.6520 . . . . 1 A  $0 \cdot 5507$ 86.0000  $0 \cdot 0011$ 24.0000 3 . . . . . 26 • 6997 40.0000 0.0273 11.0000 724 • 5100 14 • 6979 22682 • 9462 0 • 8535 0•5207 724 • 5100 22758 • 5173 0 • 5 2 2 4 26538 • 8278 848 • 8693

GREEN 19 . 51668 Ac. P.O. Box 26 GEORGE F. SEYMOUR & ASSOCIATES Engineering, Surveying & Mapping Service 1013 West Hunter Street Phone: 614/385-6150 Logan, Ohio 43138 PART of Lot #5 SITUATED IN THE NORTHEAST QUARTER OF SECTION 19, GREEN TWP., HOCKING CO., OHIO STONE Nr NORTHWEST CORNER OF APPROVED Lot # 5 IN THE NORTHEAST QUARTER OF SECTION NO. 19, TI3N, RIGN HOCKING COUNTY ENGINEERS OFFICE 584°45'24"W 100.00' LOGAN, OHIO 43138 MAR 4 1974 JE 80 4 .51668 ACRE = 40' Iron Pin & Twp. Rd. # 354 \$ 73° 09' 47"E 107.77 EAST 450.40 SURVEYEd by eorge ; SURVEY OF NI. 6044 REGISTERER 副称应高度 

19

Phone: 614/385-6150

P.O. Box 26

A MARTINE STATE STATES

GEORGE F. SEYMOUR & ASSOCIATES Engineering, Surveying & Mapping Service 1013 West Hunter Street Logan, Ohio 43138

Being a part of Fractional Lot no. 5 situated in the Northeast Quarter of Section no. 19, T13N, R16W, Green Township, Hocking County, Ohio, and more particularly described as follows:

Beginning at an iron pin set in the center of Township Road No. 354 from which a stone at the Northwest corner of Fractional Lot no. 5 in Section no. 19, T13N, R16W, bears West 450.40 feet and North 742.62 feet; thence with the center of said road South 73 degrees 09 minutes 47 seconds East 107.91 feet to an iron pin; thence leaving said road and with an existing fence North 5 degrees 14 minutes 36 seconds West 245.36 feet to an iron pin; thence South 84 degrees 45 minutes 24 seconds West 100.00 feet to an iron pin; thence South 5 degrees 14 minutes 36 seconds East 204.80 feet to the place of beginning, containing .51668 acre, more or less, and subject to all legal highways.

The above described tract was surveyed by George F. Seymour, Registered Surveyor no. 6044, March 1, 1974.

A CONTRACTOR OF THE PARTY OF

Gleorge F.

APPROVEd HOCKING COUNTY ENGINEERS OFFICE LOGAN, OHIO 43138 MAR 4 1974 JE

		EMM	VOL. 106 PJ. 441 A BELLE KEPLAR		
IRON PIN (P)	SECTION LINE	EAST 468.0	co'	SECTION	22
		XISTING FENCE	A	SECTION	19
Sec. N	CRIM WEST CURNER	NISHNG TENCE			/*
SECTION SECTION	SECTION 19, TISN, RIGN				[
SECTION SECTION					
					/
× • • • • • • • • • • • • • • • • • • •		·			/
E E					
j"=60'					/
D ERO	N PIN				ž
2 10		2.	6846 ACRES		Ň
63					2
TWR RCRO NAIL					<u> </u> ي،
-354CAD LNAIL					/
					/
	35.				/
	16.2 80 W	-14	•	-	) in
PART OF THE		- NAIL			a
11 mart Charter of					412
NORTHWEST QUARTER OF					
SECTION 19, TI3N, RIGW,	Ĩ.	1. 183			ERON PIN 0
SECTION IT, TION, KIEWS	U,	4 ) Yes			
GREEN TOWNSHIP,		~~~~~~~~~~~~~~~~~~~~~~~~~~~~~~~~~~~~~~			2.88
-		Secon ton	×~		110 110 110 110 110 110 110 110
focking County, OHIO		0	NAIL		US R
<i></i>					
			) X		166
APPPOVED					POL , IN
HOCKING COUNTY ENGINEER'S OFFICE			· FE		00)
DATE 1- 12- 76			したい	* .	2
BY			1	<i>»</i> ,	
			1.3	101	· · /
7	CHEREBY CERTIFY THAT AN AC	TUAL SURVEY WAS MA	DE UNDER MY SUPERVISION OF	121	/
71	HE PREMISES SHOWN HEREON	ON THE IT POTT OF	AC DEFERMINED BY SAID SURVEY	$\sim$	IRON PIN
GEORGE F. SEYMOUR AND RESC. 2	FURTHER CERTIFY THAT THAT THAT THAT THAT THAT THAT THA				
FO.BCX 26 LOGAN, OHIO A 385-4349	A A A A A A A A A A A A A A A A A A A				、 <u>/</u> / ¾
365-7377	Ungot Ve	Guerel			
SURVEY FOR LAWRENCE REEVES	RECUSIELED SUK	DEYOR NO. 604	7	RAILROAD SPIKE	
	₽				
and the second					

5 6 6

Description of Survey for Lawrence Reeves

Being a part of the Northwest Quarter of Section 19, T13N, R16W, of the Ohio Company Purchase, Green Township, Hocking County, State of Ohio, and more particularly described as follows:

Beginning at an iron pin found to be the northwest corner of Section 19, TI3N, R16W;

Thence with the north line of Section 19,East a distance of 468.00 feet to a point;

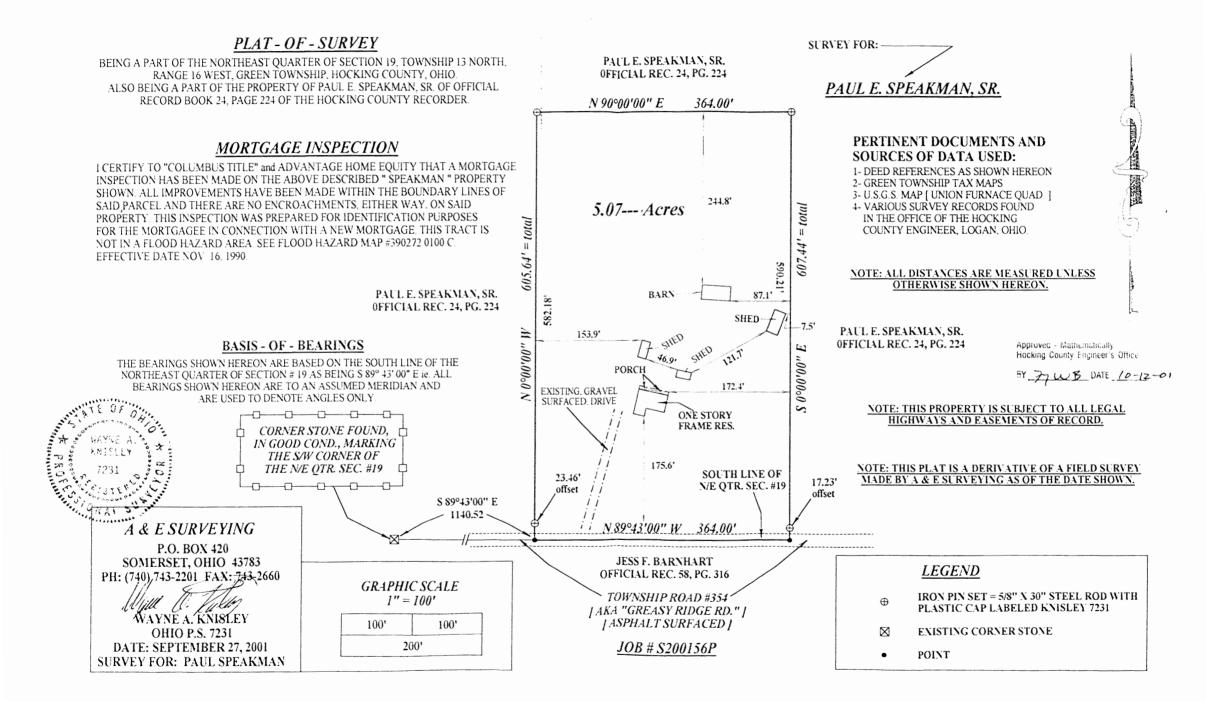
Thence leaving said section line South 11° 17' West, passing through an iron pin at 227.76 feet and another iron pin at 395.78 feet, going a total distance of 417.93 feet to a railroad spike found in the center of Township Road 354;

Thence with the center of said road the following three courses: (1) North 47° 22' 10" West a distance of 177.58 feet to a nail, (2) North 56° 38' 50" West a distance of 173.88 feet to a nail, and (3) North 71° 35' 20" West a distance of 116.28 feet to a nail on the west line of Section 19;

Thence leaving the center of said township road and with the west line of Section 19, North, passing through an iron pin set at 53.69 feet, going a total distance of 157.26 feet to the place of beginning, containing 2.6846 acres, more or less, subject to all legal highways and easements of record.

The above described tract was surveyed by George F. Seymour, Registered Surveyor No. 6044, November 11, 1976.

APPROVED. HOCKING COUNTY ENGINEER'S OFFICE DATE\_11-12-16\_



# DEED DESCRIPTION 5.07 ACRES SPEAKMAN PROPERTY [ PART ]

BEING A PART OF THE NORTHEAST QUARTER OF SECTION #19, TOWNSHIP 13 NORTH, RANGE 16 WEST, GREEN TOWNSHIP, HOCKING COUNTY, OHIO [ ALSO BEING A **PART** OF THE PROPERTY OF <u>PAUL E. SPEAKMAN, SR</u>. OF OFFICIAL RECORD BOOK 24, PAGE 224 OF THE HOCKING COUNTY RECORDER ] AND BEING MORE PARTICULARLY DESCRIBED AS FOLLOWS:

BEGINNING, FOR REFERENCE, AT AN EXISTING CORNER STONE, IN GOOD CONDITION, MARKING THE SOUTHWEST CORNER OF THE NORTHEAST QUARTER OF SECTION #19;

THENCE **S 89° 43' 00" E 1140.52 FEET**, ALONG THE SOUTH LINE OF THE NORTHEAST QUARTER OF SECTION #19, TO A POINT IN *TOWNSHIP ROAD* #354 AND THE <u>PRINCIPLE PLACE OF BEGINNING</u> OF THE PARCEL HEREIN TO BE DESCRIBED;

[ THE FOLLOWING 5.01 ACRES PARCEL TO BE DESCRIBED IS BOUNDED ON THE NORTH, EAST AND WEST BY THE AFORESAID "*SPEAKMAN*" PROPERTY AND IS BOUNDED ON THE SOUTH BY THE PROPERTY OF *JESS F. BARNHART* OF OFFICIAL RECORD BOOK 58, PAGE 316, ALL OF THE HOCKING COUNTY RECORDER ]

THENCE, FROM THE "*PRINCIPLE PLACE OF BEGINNING*" AND **LEAVING** "*TOWNSHIP ROAD* #354", N 0° 00' 00" W 605.64 FEET TO AN IRON PIN SET, PASSING AN IRON PIN SET AT 23.46 FEET;

THENCE N 90° 00' 00" E 364.00 FEET TO AN IRON PIN SET;

THENCE S 0° 00' 00" E 607.44 FEET TO A POINT IN "*TOWNSHIP ROAD* #354", IN THE SOUTH LINE OF THE NORTHEAST QUARTER OF SECTION #19 AND IN THE NORTH BOUNDARY OF SAID "*BARNHART*" PROPERTY, PASSING AN IRON PIN SET AT 590.21 FEET;

THENCE N 89° 43' 00" W 364 FEET, ALONG "*TOWNSHIP ROAD* #354", IN THE SOUTH LINE OF THE NORTHEAST QUARTER OF SECTION #19 AND IN THE NORTH BOUNDARY OF SAID "*BARNHART*" PROPERTY, TO A "*POINT*" AND THE "*PRINCIPLE PLACE OF BEGINNING*" OF THIS 5.07 ACRES PARCEL.

# THE PARCEL AS DESCRIBED CONTAINS <u>5.07 ACRES</u>, MORE OR LESS, SUBJECT TO ALL LEGAL HIGHWAYS AND EASEMENTS OF RECORD.

ALL IRON PINS SET ARE 5/8" INCH BY 30" INCH STEEL ROD WITH PLASTIC IDENTIFICATION CAPS MARKED KNISLEY 7231.

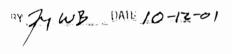
THE BEARINGS IN THE ABOVE DESCRIPTION ARE BASED ON <u>THE SOUTH</u> <u>LINE OF THE NORTHEAST QUARTER OF SECTION # 19</u> AS BEING S 89° 43' 00" E ie. ALL BEARINGS DESCRIBED HEREIN ARE TO AN ASSUMED MERIDIAN AND ARE USED TO DENOTE ANGLES ONLY.

THE ABOVE DESCRIPTION IS BASED ON A FIELD SURVEY MADE BY A & E SURVEYING ON SEPTEMBER 27, 2001. SEE THE PLAT ATTACHED.

THE RIGHT OF WAY WIDTH OF "*TOWNSHIP ROAD* # 35.4" IS ASSUMED TO BE 40' FEET, BUT IS UP TO THE HOCKING COUNTY ENGINEER TO DETERMINE SAID RIGHT OF WAY.

A & E SURVEYING P. O. BOX 420, SOMERSET, OHIO 43783, PH - 740- 743- 2201, FAX 743- 2660 NE A. KŃISLEÝ **OHIO REGISTERED SURVEYOR # 7231** DATE: SEPTEMBER 27, 2001

Approved - Mathematically Hocking County Engineer's Office



Green 19 Iron Pipe N 690- 59- 30"W 255.49 5 33° 30'W 35.54 . 4302A. . 4936Ac Pt NW 16 SEC 19 Green Begin for Trat B 1100 Pipes Note Lane is Easement to Trait B and begins Tract A Ptomily Sec 19 Green 0.4936a. NAB-53'41 216,51 (Typ Road Besinfor Tract Donated, June 1982, by ALBERT W. SEABRIGHT, P.E., P.L. COUNTY ENGINEER 1949 - 1964 Server for William Window, 2 Tracts / A - 0.493600 B - 0.430200 Pt NW14 Sec 19 Green Twp. Haking County Ohio by AW Seabrisht Logan Ohio Apr 8- Jone 1 1968 Approved - Mathematically \* Hocking County Engineer's office By\_ Date\_ \* with ABOVE (HANGE in . 4302 AC. Cent

Ind Will am Widnes Jacan Sur 19 Trad "A" ١ lo Ţ. ١. Auth We 19 (Dia ۵ p BA pe  $\boldsymbol{\Sigma}$ 7.23 62 D Real 6 0 e on this pavel, K Donated, June 1982, by ALBERT W. SEABRIGHT, P.E., P.S. COUNTY ENGINEER 1949 - 1964 Approved - Mathematically Hocking County Engineer's office Date By\_ 

#### WILLIAM WINDER Green, Sec. 19 One of two tracts: Tract "B"

தய

June

Donated, J

୍କୁ ବ୍

Fr T

Car

<u>X</u>

₩U

WITH

\*

\*

County

E.

271

Y

Being a part of the Northwest Quarter of Section 19. Green 964 964 Township, T13N, R16W, Hocking County and State of Ohio, and further described as commencing at the stone marking the center of said Section 19; thence North 26 degrees - 46 minutes West 698.33 feet to a point in the center of the Township Road, and North 33 degrees -30 minutes East 127.23 feet to a pipe and the place of beginning for the tract of land herein conveyed; thence North 53 degrees - 14 minutes East 109.84 feet to an iron pipe; thence North 69 degrees -59 minutes - 30 seconds West 255.49 feet to an iron pipe; thence South 31 degrees - 32 minutes East 66.79 feet to an iron pipe; thence South 62 degrees - 46 minutes Bast 210.34 feet to the place of beginning, containing 0.4302 acres, more or less.

Also the right of ingress and egress over a 12 ft. lane described as follows: Beginning at the point in the center line of the township road above cited; thence on the west side or line of said 12 ft. lane, North 33 degrees - 30 minutes East 127.23 feet to a pipe and passing an iron pin at 14.72 feet; thence North 53 degrees -14 minutes East 109.84 feet on the east line of the above described tract to the iron pipe at the eastmost corner of said tract; thence South 33 degrees - 30 minutes West 35.54 feet to the point defining the east line of said 12 ft. lane; thence southwestward parallel to the west line of said 12 ft. lane, maintaining the 12 ft. width to the said township road.

The description for the tract of land herein conveyed was prepared from survey by Albert Seabright April 8-June 1, 1968. NOTE TO ATTORNEY - There may be oil lease on this parcel.

PART OF LOT 3 SF THE NORTHWEST QUARTER OF SECTION 19, T-13-N, R-16-W, GREENTOWNSHIP, HOCKING COUNTY, OHIO.

SEC. 20 329.94' 468.00`~ - EAST SEC. 19 THWEST CORNER 5EC.19 WARREN EJEANNE KIRK DY. 160 P. 50% 2 GREASY RIDGE ROAD ----5.46° 38' 37"E 8.1847 ACRES SCALE / =100 56.13 O [RON PIN. · R.R. SPIKE [] POST two Road X-X FENCE WM. C. WINDER, ET AL D.V. 76 P. 456 6... FELIX PRITON D.V. 123 P.800 E GRENSY RIDGE RA I HEREBY CERTIFY THAT AN ACTUAL SURVEY WAS MADE UNDER MY SUPERVISION OF THE PREMISES SHOWN HEREON ON THE 5th DAY OF OCTOBER 1978; AND THAT THE PLAT IS A CORRECT REPRESENTATION OF THE PREMISES AS DETERMINED BY SAID SURVEY. ennow 76044 GEORGE F. SEYMOUR & ASSOCIATES KING COUNTY ENGINEER'S OFFICE P.O.B. 26 385-13-4 LOGAN, OHIO SUBVED FAR: COPPRIAL

Areen 17

P. O. Box 26

GEORGE F. SEYMOUR & ASSOCIATES Engineering, Surveying & Mapping Service Logan, Ohio 43138

Phone: 614/385-4349 8.1847A NW NWP+

Description of Survey for Mr. Cottrill

Being a part of Fractional Lot 3 situate in Section 19, T13N, R16W, Green Township, Hocking County, State of Ohio, and more particularly described as follows:

Beginning at the northeast corner of a 2.68 acre tract as recorded in Deed Book 160 at page 507, Hocking County Recorder's Office, from which the northwest corner of Section 19 bears West a distance of 468.00 feet;

Thence with the north line of Section 19, East a distance of 329.94 feet to a 5/8" iron pin;

Thence with the east line of Fractional Lot 3, South 1° 44' 34" East a distance of 956.89 feet to a corner post;

Thence with an existing fence, North 61° 16' 49" West a distance of 592.07 feet to a corner post;


Thence with the east line of a 20.00 acre tract as recorded in Deed Book 123 at page 800, North 7° 07' 52" East a distance of 302.96 feet to a railroad spike set in the center of Township Road 354;

Thence with the center of said road, South 46° 38' 37" East a distance of 56.13 feet to a railroad spike found on the southeast corner of the previously mentioned 2.68 acre tract;

Thence with the east line of said 2.68 acre tract, North 11° 17' East, passing through a 5/8" iron pin found at 22.16 feet and another 5/8" iron pin found at 190.17 feet, going a total distance of 417.93 feet to the place of beginning, containing 8.1847 acres, more or less, subject to all legal highways and easements of record.

The above described tract was surveyed by George F. Seymour, Ohio Registered Surveyor No. 6044, October 5, 1978.

APPROVED BOCKING COUNTY ENGINEER'S OFFICE



BEING PART OF A 10.4017 ACRE TRACT, OR 312 – 676, IN THE SOUTHWEST QUARTER OF SECTION 19, T13, R16, GREEN TWP., HOCKING CO., STATE OF OHIO

THIS SURVEY WAS BASED ON INFORMATION TAKEN FROM DEEDS, TAX MAPS, AERIAL PHOTOS, AND EXISTING MONUMENTATION FOUND.

LEGEND

O = 5/8" REBAR FOUND

@ - 5/8" X 30" REBAR SET WITH 1 1/4" PLASTIC I.D. CAP STAMPED "JRC - 7486" • POINT

PLAT SHOWING SURVEY OF A 2.000 ACRE TRACT FOR KRIS & CARLY BEGLEY

> Approved - Mathematically Hocking County Engineer's Office

ey 2 DATE 11-30-07

WENDEL & SELMA PHILLIPS OR 164 - 679

DATE: 11- 30. 07



Green Тшр. Sec. 19 2.0000 Ас. 11-30-07

#### REAL ESTATE DESCRIPTION

FROM: Thomas Thrush

TO: Kris and Cayla Begley

The following REAL ESTATE situated in the County of Hocking and in the State of Ohio and in the Township of Green and being bounded and described as follows;

Being part of a 10.4017 acre tract, O.R. 312, page 676, in the Southwest quarter of Section 19, T13, R16, and more particularly described as follows;

Beginning at a 5/8" rebar found marking the Southwest corner of Section 19;

Thence North 00 degrees 14 minutes 00 seconds West 990.35 feet in the West line of said Section 19 to a 5/8" rebar set, said rebar marking the principal place of beginning of the tract herein to be described;

Thence continuing North 00 degrees 14 minutes 00 seconds West 302.98 feet in the West line of said Section 19 to a 5/8" rebar found;

Thence leaving the West line of said Section 19 North 79 degrees 37 minutes 48 seconds East 235.96 feet to a point in the centerline of State Route 328, passing a 5/8 rebar found at 205.96 feet;

Thence South 16 degrees 08 minutes 14 seconds East 15.62 feet in the centerline of said State Route 328 to a point;

Thence South 14 degrees 51 minutes 07 seconds East 52.60 feet in the centerline of said State Route 328 to a point;

Thence South 13 degrees 25 minutes 46 seconds East 56.47 feet in the centerline of said State Route 328 to a point;

Thence South 10 degrees 41 minutes 30 seconds East 175.54 feet in the centerline of said State Route 328 to a point;

Thence South 08 degrees 36 minutes 39 seconds East 42.43 feet in the centerline of said State Route 328 to a point;

Thence leaving the centerline of said State Route 328 South 88 degrees 03 minutes 02 seconds West 300.90 feet to the principal place of beginning, passing a 5/8" rebar set at 30.00 feet, containing 2.0000 acres.

Basis of bearings: previous survey by George Seymour.

All rebars set are 5/8" x 30" with 1 ¼" plastic I.D. cap stamped "JRC – 7486" This description was prepared from the results of a actual survey performed by James R. Cartwright, Ohio Professional Surveyor #7486.

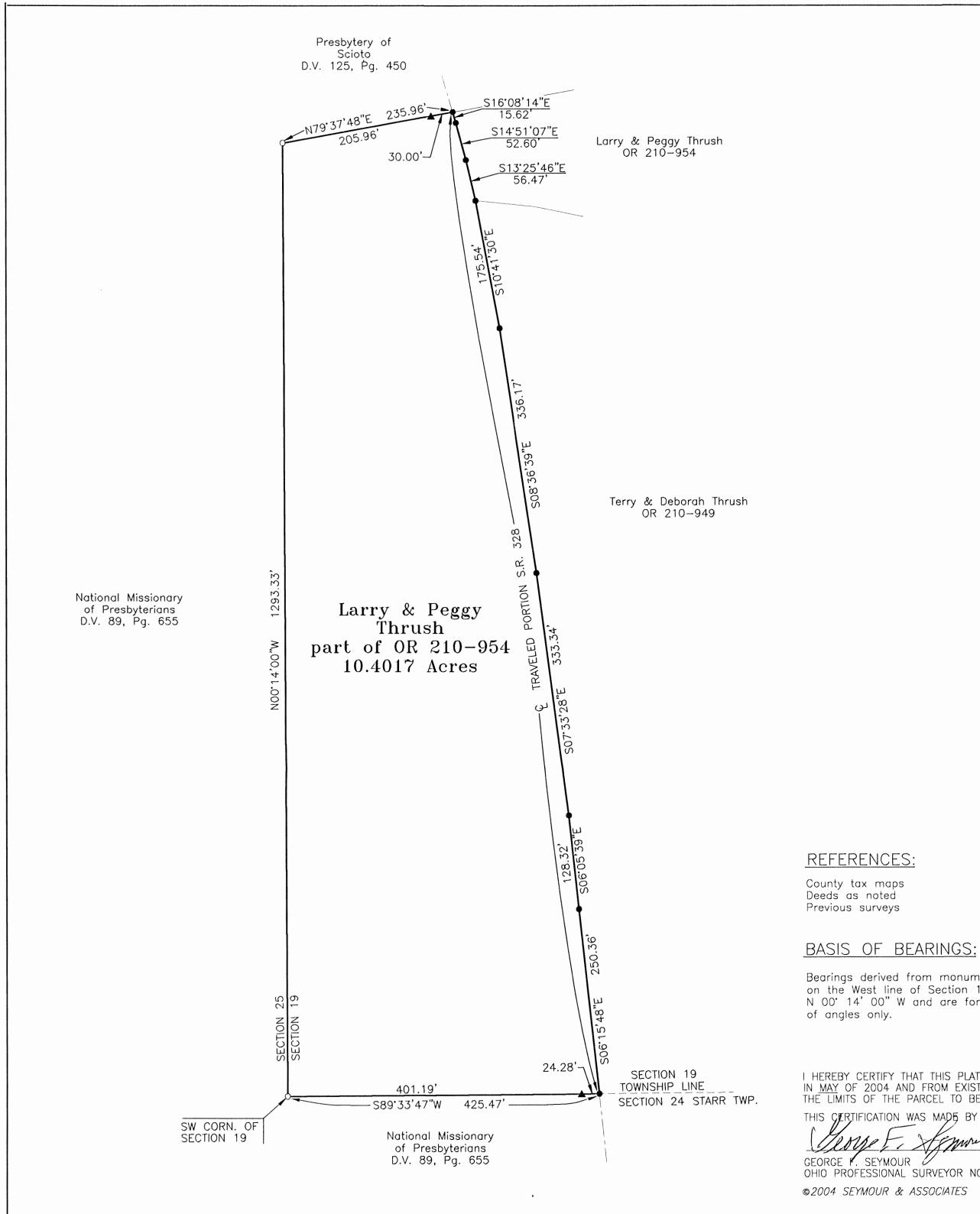
James R. Cartund date: 11.30.07

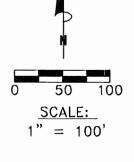
James R. Cartwright Ohio Professional Surveyor #7486

Approved Mathematically Hocking County Engineer's Office

DATE 11-30-07







# LEGEND

- Point
- ▲ 5/8" x 30" iron pin with 1-1/4" plastic ID\_cap\_stamped\_SEYMOUR & ASSOC. set
- $\Delta$  5/8" iron pin with 1-1/4" plastic ID cap stamped SEYMOUR & ASSOC. found
- 5/8" iron pin with a plastic ID cap stamped MPB-6803 found



Approved - Mathematically Hocking County Engineer's Office BY CW DATE 05-17-04

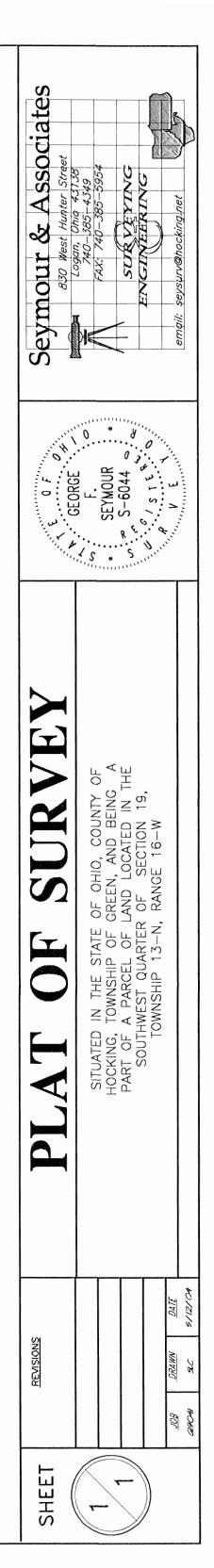
Bearings derived from monumentation found on the West line of Section 19 as bearing N 00' 14' 00" W and are for the determination

I HEREBY CERTIFY THAT THIS PLAT WAS PREPARED FROM AN ACTUAL FIELD SURVEY OF THE PREMISES IN <u>MAY</u> OF 2004 AND FROM EXISTING PUBLIC RECORDS AND THAT SAID PLAT CORRECTLY SHOWS THE LIMITS OF THE PARCEL TO BE CONVEYED.

THIS CERTIFICATION WAS MADE BY ME ON THIS 13 DAY OF \_, 2004.

mon

OHIO PROFESSIONAL SURVEYOR NO. 6044



# EXHIBIT "A" 10.4017 ACRE TRACT

Being a part of the tract of land that is now or formerly in the name of Larry and Peggy Thrush, as recorded in Official Record 210 at page 954, Hocking County Recorder's Office, said tract being part of the Southwest quarter of Section 19, T13N, R16W, Green Township, Hocking County, State of Ohio, and being more particularly described as follows:

Beginning at a 5/8" iron pin with a plastic identification cap stamped "MPB-6803" found and taken to be on the Southwest corner of Section 19, T13N, R16W;

Thence along the West line of Section 19, and the Grantor's West line, North 00 degrees 14 minutes 00 seconds West a distance of 1,293.33 feet to a 5/8" iron pin with a plastic identification cap stamped "MPB-6803" found;

Thence along the Grantor's North line, North 79 degrees 37 minutes 48 seconds East, passing through a 5/8" X 30" iron pin with a 1 1/4" plastic identification cap stamped "Seymour & Associates" set at 205.96 feet, going a total distance of 235.96 feet to a point in the centerline of the traveled portion of State Route 328;


Thence along the center of the traveled portion of said road, the following eight courses:

- 1. South 16 degrees 08 minutes 14 seconds East a distance of 15.62 feet to a point;
- 2. South 14 degrees 51 minutes 07 seconds East a distance of 52.60 feet to a point;
- 3. South 13 degrees 25 minutes 46 seconds East a distance of 56.47 feet to a point;
- 4. South 10 degrees 41 minutes 30 seconds East a distance of 175.54 feet to a point;
- 5. South 08 degrees 36 minutes 39 seconds East a distance of 336.17 feet to a point;
- 6. South 07 degrees 33 minutes 28 seconds East a distance of 333.34 feet to a point;
- 7. South 06 degrees 05 minutes 39 seconds East a distance of 128.32 feet to a point, and;
- 8. South 06 degrees 15 minutes 48 seconds East a distance of 250.36 feet to a point on the township line and the South line of Section 19;

Thence leaving the center of the traveled portion of said road, along the South line of Section 19 and the township line, South 89 degrees 33 minutes 47 seconds West, passing through a 5/8" X 30" iron pin with a 1 1/4" plastic identification cap stamped "Seymour & Associates" set at 24.28 feet, going a total distance of 425.47 feet to the point of beginning containing 10.4017 acres, more or less, and subject to the right-of-way of State Route 328 and all easements of record.

The bearings used in the above described tract were based on monumentation found on the West line of Section 19 as bearing, North 00 degrees 14 minutes 00 seconds West and are for the determination of angles only.

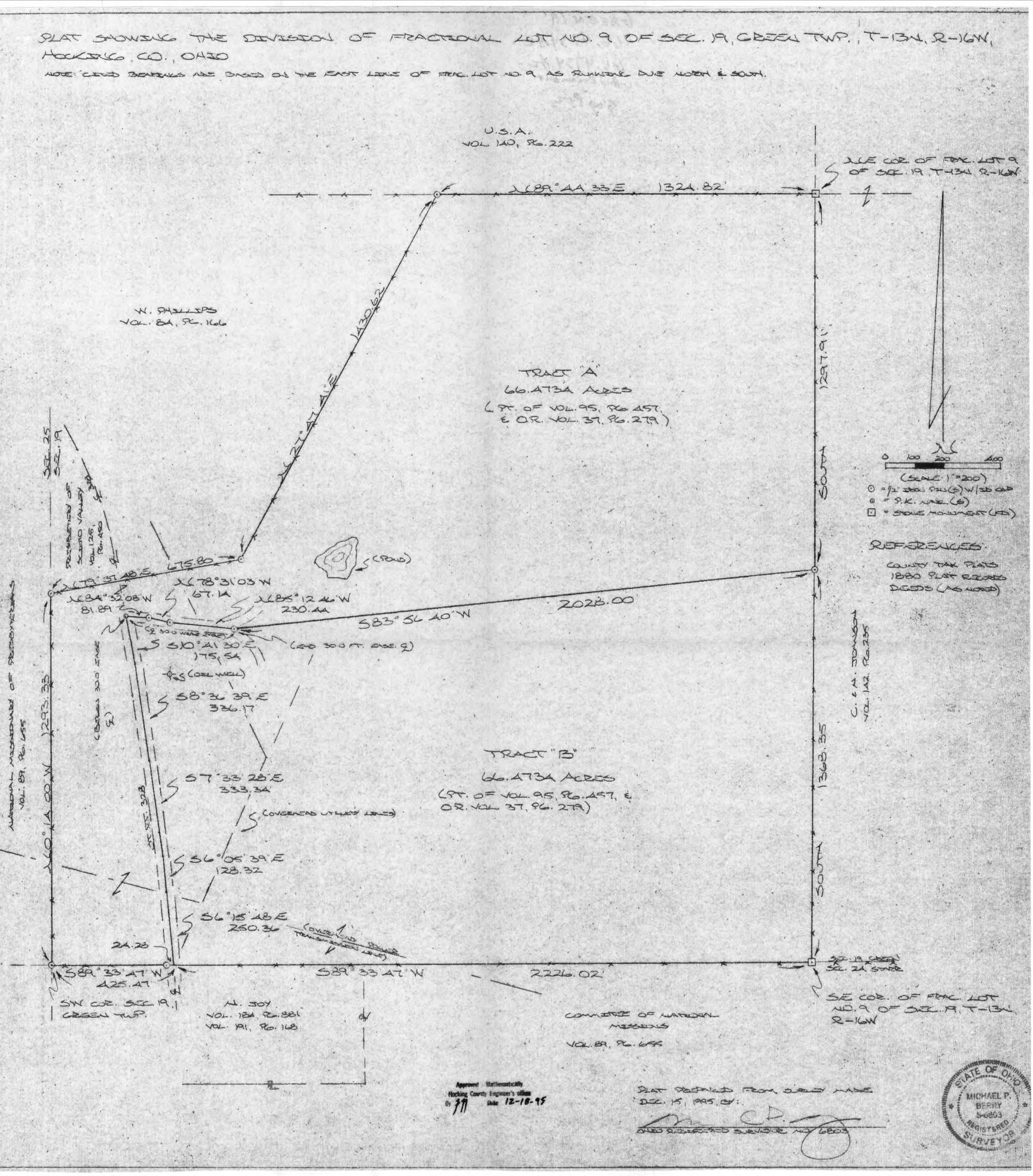
The above described tract was surveyed by George F. Seymour, Ohio Professional Surveyor No. 6044, in May of 2004.



May 13-04 Dated

Approved - Mathematically Hocking County Engineer's Office BY <u>CW</u> DATE 03-17-04

830 W. Hunter St. Logan, Ohio 43138 (740) 385-4349 Seymour & Associates



#### DESCRIPTION OF 66.4734 AC. TRACT

TRACT "A": Being a part of a tract of land described in Vol. 37, Pg. 279, Hocking Co. Official Records, situated in Frac. Lot No. 9 of Sec. 19, Green Twp., T-13N, R-16W, Hocking Co., Ohio, and being more particularly described as follows: Beginning at a stone monument found on the NE corner of said Frac. Lot No. 9; Thence, with the east line of said Fractional Lot, South a distance of 1297.91 ft. to an iron pin set; Thence, with a new line, S 83 degrees 56' 40" W a distance of 2028.00 ft. to an iron pin set; Thence with the center of an existing private roadway the following three (3) courses: 1) N 85 degrees 12' 46" W a distance of 230.44 ft. to an iron pin set; 2) N 78 degrees 31'03" W a distance of 67.14 ft. to an iron pin set; 3) N 84 degrees 32' 08" W a distance of 81.89 ft. to a P.K. nail set in the center of St. Rt. No. 328; Thence, with the center of said state route the following five (5) courses: 1) S 10 degrees 41' 30" E a distance of 175.54 ft. to a point; 2) S 8 degrees 36' 39" E a distance of 336.17 ft. to a point; 3) S 7 degrees 33' 28" E a distance of 333.34 ft. to a point;

4) S 6 degrees 05' 39" E a distance of 128.32 ft. to a point;

5) S 6 degrees 15' 48" E a distance of 250.36 ft. to a point on the south line of Sec. 19;

Thence, with said south line, S 89 degrees 33' 47" W, passing an iron pin set at 24.28 ft., going a total distance of 425.47 ft. to an iron pin set on the SW corner of said Sec. 19;

Thence, with the west line of Sec. 19, N O degrees 14' 00" W a distance of 1293.33 ft. to an iron pin set;

Thence with the northerly boundary of Frac. Lot No. 9 the following three (3) courses:

1) N 79 degrees 37' 48" E a distance of 675.80 ft. to an iron pin set;

2) N 27 degrees 47' 41" E a distance of 1430.62 ft. to an iron pin set;

3) N 89 degrees 44' 33" E a distance of 1324.82 ft. to the place of beginning, containing 66.4734 acres, more or less, and being subject to the rightof-way of St. Rt. No. 328 and all valid easements.

Cited bearings are based on the east line of Frac. Lot No. 9 as running due North & South.

All iron pins described as being set are 1/2" X 30" with an attached plastic identification cap.

The above description is the result of an actual survey made by Michael P. Berry, Ohio Registered Surveyor No. 6803, on December 15, 1995.

Approved - Mathematically Maching County Engineer's office Sr JA AN Date 12-20-95

#6803

### DESCRIPTION OF 66.4734 AC. TRACT

TRACT "B":

Being a part of a tract of land described in Vol. 37, Pg. 279, Hocking Co. Official Records, situated in Frac. Lot No. 9 of Sec. 19, Green Twp., T-13N, R-16W, Hocking Co., Ohio, and being more particularly described as follows:

Beginning at a stone monument found on the SE corner of said Frac. Lot No. 9;

Thence, with the south line of Sec. 19, S 89 degrees 33' 47" W a distance of 2226.02 ft. to a point in the center of St. Rt. No. 328, said point being referenced by an iron pixset which bears S 89 degrees 33' 47" W a distance of 24.28 ft.;

Thence, with the center of said St. Rt. 328 the following five (5) courses:

1) N 6 degrees 15' 48" W a distance of 250.36 ft. to a point;

2) N 6 degrees 05' 39" W a distance of 128.32 ft. to a point;

3) N 7 degrees 33' 28" W a distance of 333.34 ft. to a point;

4) N 8 degrees 36' 39" W a distance of 336.17 ft. to a point;

5) N 10 degrees 41' 30" W a distance of 175.54 ft. to a P.K. nail set;

Thence, leaving St. Rt. 328 and with the center of an existing private roadway the following three (3) courses:

1) S 84 degrees 32' 08" E a distance of 81.89 ft. to an iron pin set;

2) S 78 degrees 31' 03" E a distance of 67.14 ft. to an iron pin set;

3) S 85 degrees 12' 46" E a distance of 230.44 ft. to an iron pin set;

Thence, leaving said roadway, N 83 degrees 56' 40" E a distance of 2028.00 ft. to an iron pin set on the east line of Frac. Lot No. 9;

Thence, with said east line, South a distance of 1368.35 ft. to the place of beginning, containing 66.4734 acres, more or less, and being subject to the right-of-way of St. Rt. 328 and all valid easements.

Cited bearings are based on the east line of Frac. Lot No. 9 as running due North & South.

All iron pins described as being set are  $1/2" \ge 30"$  with an attached plastic identification cap.

The above description is the result of an actual survey made by Michael P. Berry, Ohio Registered Surveyor No. 6803, on December 15, 1995.

Approved Nathematically Hocking Course Engineer's office By Jy Ann Deter 12-20-95

.

Being a non-exclusive 30.0 ft. wide easement for the purpose of ingress & egress across part of Frac. Lot No. 9 of Sec. 19, Green Twp., T-13N, R-16W, Hocking Co., Ohio. The centerline of said easement is described as follows:

Beginning at a P.K. nail set at the intersection of the centerline of St. Rt. 328 with the centerline of an existing private roadway, said nail being referenced by the intersection of the south line of Sec. 19 with the centerline of said St. Rt. 328 which bears S 10 degrees 41' 30" E a distance of 175.54 ft., S 8 degrees 36' 39" E a distance of 336.17 ft., S 7 degrees 33' 28" E a distance of 333.34 ft., S 6 degrees 05' 39" E a distance of 128.32 ft., and S 6 degrees 15' 48" E a distance of 250.36 ft.;

Thence with the center of said private roadway the following three (3) courses:

1) S 84 degrees 32' 08" E a distance of 81.89 ft. to an iron pin set;

2) S 78 degrees 31' 03" E a distance of 67.14 ft. to an iron pin set;

3) S 85 degrees 12' 46" E a distance of 230.44 ft. to an iron pin set at the point of termination of the easement centerline described herein:

The above description is the result of an actual survey made by Michael P. Berry, Ohio Registered Surveyor No. 6803, on December 15, 1995.

Approved - Mathematically-Hocking County Engineer's office By Ay Aw Date 12-20-95

Michael P. #6803

BEIKE A PAPET OF THE SWA OF SEE. 19 GREEN TUP, T-13N, R-KW, MOCKERS CO., OHIO METRIC SMERT 34 10 CERES 34A ESMERIAS GATES : 3101X OF THE NO. 4017 AC. TRACT DESCENDED IN O.R. VUL. 312, 12.676. REFAZERCES: COUNTY YAX DUNTS SURVEYS OF RECORD Caster 24) acter ( 50 100 HELSINT. T O` 200 TP O.R. 312 R. GIG (SCALE 1'=ND) 0 = 5/3"×30" 3200 PD1 (G) / 14" A ANAC SEASTIC TO OR STAND 5.58 3712.30 "2142E (251 "MAPB 5-6803" 342.60 = JEN PSU (SEV. SET AS DESERVES ABOVE 57°33'28'E (\_\_\_\_ 01 (h)110.52. H = 70' 200 PISCED W 1/2 CONSIGNATION STORE STORE " 5-GORA" j SZ-OVISON 56°05'39 E And Bar 123.32 2 A. AOM AC. SGOKABE (PT. OF O.R. VOL. 312 250.36 JG. (TC) Kells. C.s. T 0.2.20,80.949 +24.23 Ý (SEC. 19 Columna) 589° 33'AT W 425.47 ( FEC. 24 STARE) SW COR. 55.19, Glanders tul? APPROVED MATHEMATICALLY MATSOURL MISSION. OF Hecking County Engineer's Office By: 71-Date: M. OYD. 03Y. 12 CARE AVEREDO VOL. 89, R. 655 Vall will dedred they Michael, P. 126-8 Mappen 19, 2012, 13X: XXXDE 8-8-52 -(-A-3-12 12.113 19 200 The Present a starter Lo. 6803

# **DESCRIPTION OF SURVEY FOR MR. THOMAS THRUSH**

Being a part of the 10.4017 Ac. tract described in Vol. 312, Pg. 676, Hocking Co. Official Records, situated in the SW ¼ of Sec. 19 Green Twp., T-13N, R-16W, Hocking Co., Ohio, and being more particularly described as follows:

Beginning at an iron pin previously set on the SW corner of Sec. 19;

Thence, with the west line of said section, N 0 degrees 14' 00" W a distance of 472.13 ft. to an iron pin set;

Thence, with a new line, N 87 degrees 21' 42" E, passing an iron pin set at 342.60 ft., going a total distance of 372.30 ft. to a point in the centerline of St. Rt. 328;

Thence with the centerline of said state route the following three (3) courses:

- 1) S 7 degrees 33' 28" E a distance of 110.52 ft. to a point;
- 2) S 6 degrees 05' 39" E a distance of 128.32 ft. to a point;
- 3) S 6 degrees 15' 48" E a distance of 250.36 ft. to a point on the south line of Sec. 19;

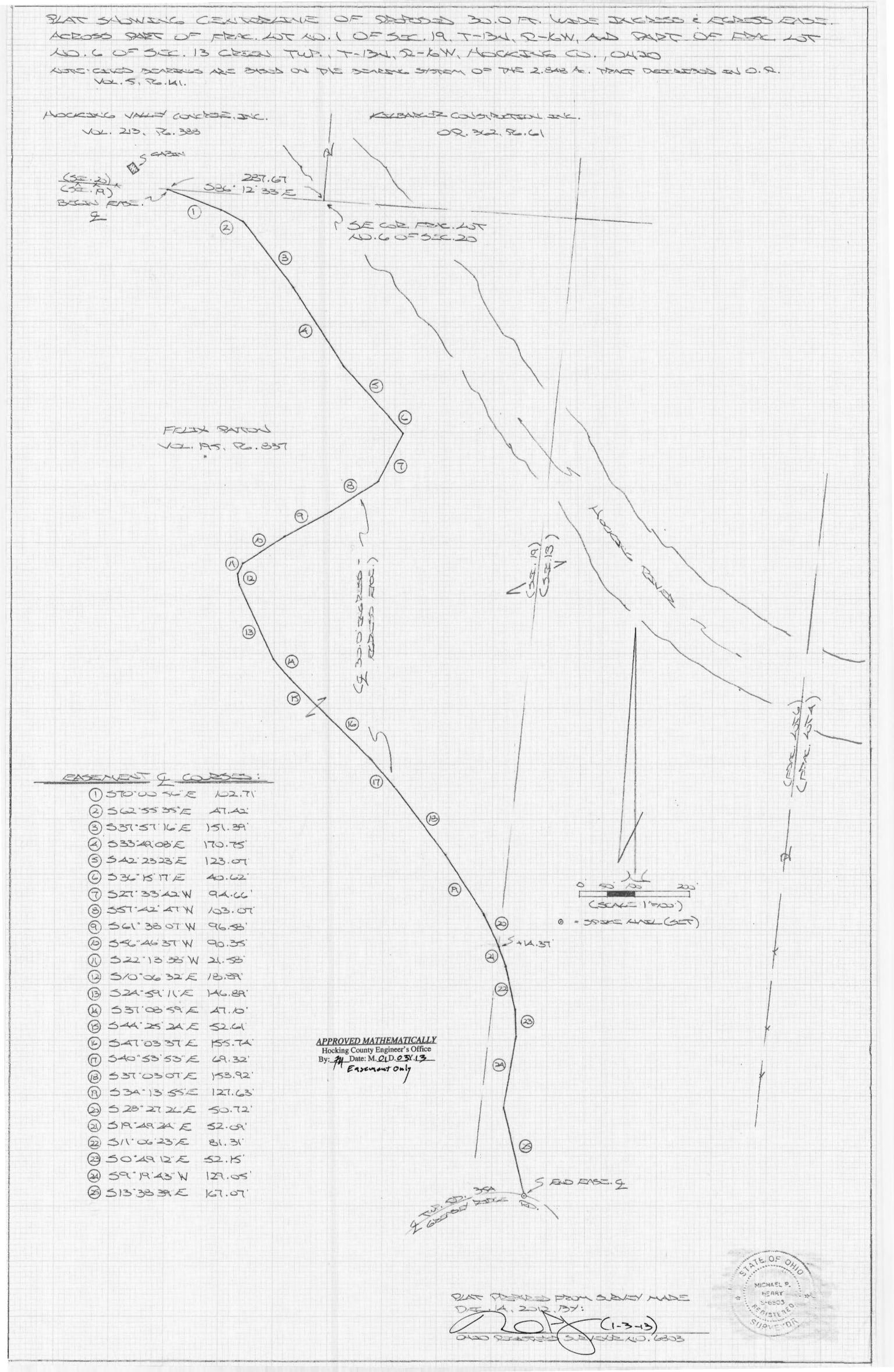
Thence, leaving St. Rt. 328 and with said south line, S 89 degrees 33' 47" W, passing a 5/8" iron pin with a 1 <sup>1</sup>/<sub>4</sub>" plastic I.D. cap stamped "S-6044" found at 24.28 ft., going a total distance of 425.47 ft. to the place of beginning, containing 4.4017 acres, more or less, and being subject to the right-of-way of St. Rt. 328 and all valid easements.

Cited bearings are based on the bearing system of the 10.4017 Ac. tract described in O.R. Vol. 312, Pg. 676.

All iron pins described as being set or previously set are 5/8" X 30" with a 1 <sup>1</sup>/<sub>4</sub>" plastic I.D. cap stamped "M.P.B. S-6803".

The above description is the result of an actual survey made by Michael P. Berry, Ohio Registered Surveyor No. 6803, on March 19, 2012.

APPROVED MATHEMATICALLY Hocking County Engineer's Office By: 14 Date: M.0 4D 03Y.12 Michael P. Berry #6803 (A-B-12)



# **DISCRIPTION OF EASEMENT CENTERLINE**

Being a 30.0 ft. wide easement for the purpose of ingress and egress across part of the tracts of land described in Vol. 195, Pg. 837, Hocking Co. Deed Records, situated in Frac. Lot No. 1 of Sec. 19, T-13N, R-16W, and in Frac. Lot No. 6 of Sec. 13 Green Twp., T-13N, R-16W, Hocking Co., Ohio. The centerline of said easement is described as follows:

Beginning at a point on the north line of Sec. 19 from which the SE corner of Frac. Lot No. 6 of Sec. 20 Green Twp. bears S 86 degrees 12' 33" E a distance of 287.67 ft.;

Thence with said easement centerline the following twenty-five courses:

- 1) S 70 degrees 00' 56" E a distance of 102.71 ft. to a point;
- 2) S 62 degrees 55' 35" E a distance of 47.42 ft. to a point;
- 3) S 37 degrees 57' 16" E a distance of 151.39 ft. to a point;
- 4) S 33 degrees 49' 08" E a distance of 170.75 ft. to a point;
- 5) S 42 degrees 23' 23" E a distance of 123.07 ft. to a point;
- 6) S 36 degrees 15' 17" E a distance of 40.62 ft. to a point;
- 7) S 27 degrees 33' 42" W a distance of 94.66 ft. to a point;
- 8) S 57 degrees 42' 47" W a distance of 103.07 ft. to a point;
- 9) S 61 degrees 38' 07" W a distance of 96.58 ft. to a point;
- 10) S 56 degrees 46' 37" W a distance of 90.35 ft. to a point;

11) S 22 degrees 13' 38" W a distance of 21.58 ft. to a point;

- 12) S 10 degrees 06' 32" E a distance of 18.89 ft. to a point;
- 13) S 24 degrees 59' 11" E a distance of 146.89 ft. to a point;
- 14) S 37 degrees 08' 59" E a distance of 47.10 ft. to a point;
- 15) S 44 degrees 25' 24" E a distance of 52.61 ft. to a point;
- 16) S 47 degrees 03' 37" E a distance of 155.74 ft. to a point;
- 17) S 40 degrees 53' 53" E a distance of 69.32 ft. to a point;
- 18) S 37 degrees 03' 07" E a distance of 153.92 ft. to a point;
- 19) S 34 degrees 13' 55" E a distance of 127.63 ft. to a point;
- 20) S 28 degrees 37' 26" E a distance of 50.72 ft. to a point;
- 21) S 19 degrees 49' 24" E, passing a point on the west line of Sec. 13 at 14.37 ft., going a total distance of 52.09 ft. to a point;
- 22) S 11 degrees 06' 23" E a distance of 81.31 ft. to a point;
- 23) S 0 degrees 49' 12" E a distance of 52.15 ft. to a point;
- 24) S 9 degrees 19' 43" W a distance of 129.05 ft. to a point;
- 25) S 13 degrees 38' 39" E a distance of 167.07 ft. to a spike nail set in the centerline of Twp. Rd. No. 354 (Greasey Ridge Rd.), said nail being the point of

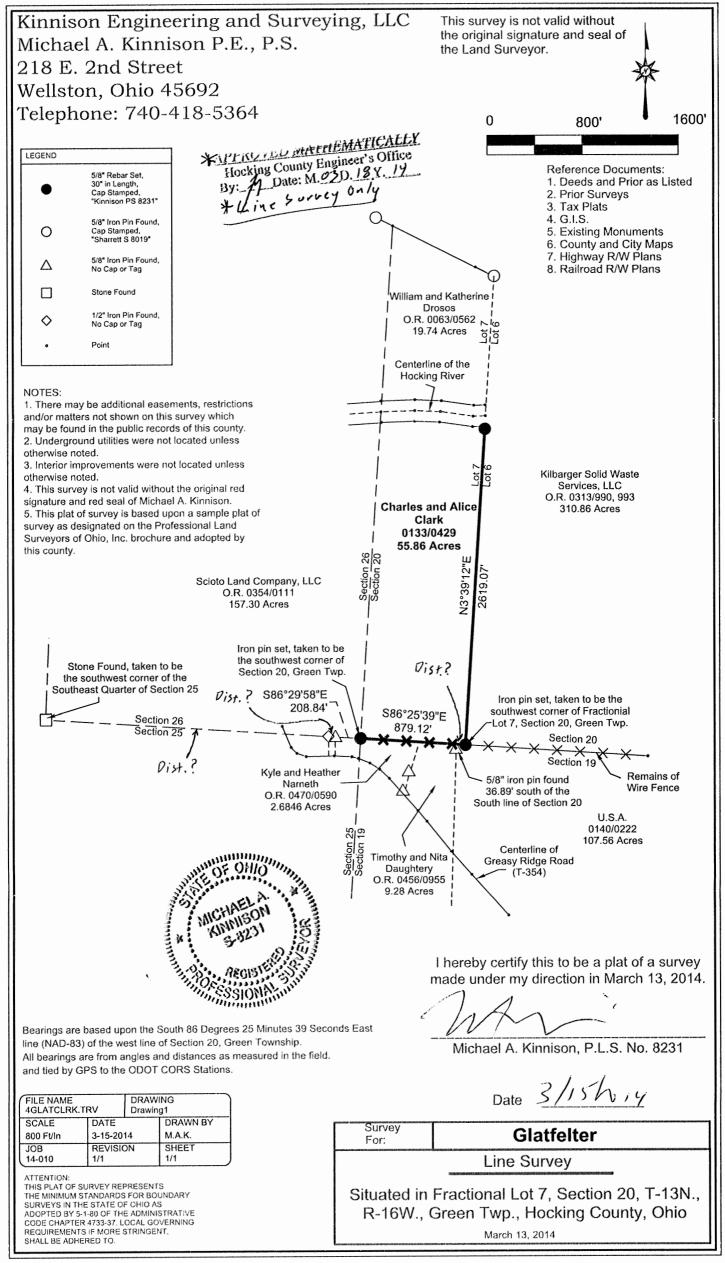
termination for the easement centerline described herein.

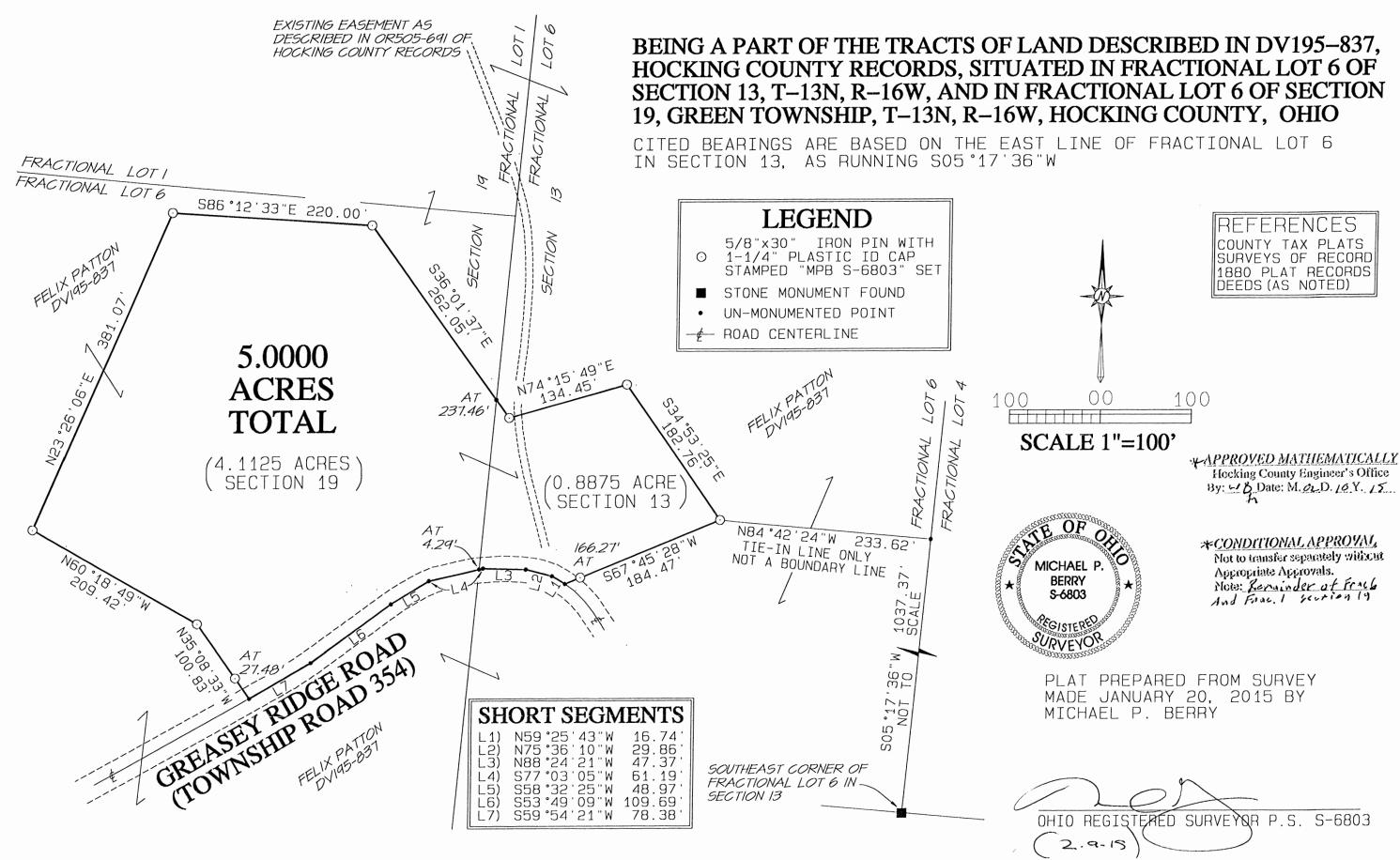
Cited bearings are based on the bearing system of the 2.848 Ac. tract described in O.R. Vol. 5, Pg. 141.

The above description is the result of an actual survey made by Michael P. Berry, Ohio Registered Surveyor No. 6803, on Dec. 14, 2012.

APPROVED MATHEMATICALLY Hocking County Engineer's Office By: M. Date: M&LD.02Y.12 Easconcut Ouly

Michael P. Berry #6803 1-3-1





# DESCRIPTION OF SURVEY FOR MR. MARK VAUGN 5.0000 ACRES

Being a part of the tracts of land described in DV195-837. Hocking County Records, situated in Fractional Lot 6 of Section 13, T-13N, R-16W, and in Fractional Lot 6 of Section 19, Green Township, T-13N, R-16W, Hocking County, Ohio, and being more particularly described as follows:

Beginning, for reference, at a point on the east line of Fractional Lot 6 of Section 13, said point bearing referenced by a stone monument found on the southeast corner of said fractional lot which bears South 05°17'36" West, a distance of 1037.37 feet;

Thence North 84°42'24" West, a distance of 233.62 feet to an iron pin set, said pin being the principle place of beginning for the tract herein described;

Thence, with a new line South 67°45'28" West, passing an iron pin set at 166.27 feet, going a total distance of 184.47 feet to a point in the center of Township Road 354(Greasey Ridge Road);

Thence, with the centerline of Township Road 354, the following seven(7), courses:

- 1) North 59°25'43" West, a distance of 16.74 feet to a point;
- 2) North 75°36'10" West, a distance of 29.86 feet to a point;
- 3) North 88°24'21" West, a distance of 47.37 feet to a point;
- 4) South 77°03'05" West, passing a point on the east line of Section 19 at 4.29 feet, going a total distance of 61.19 feet to a point;
- 5) South 58°32'25" West, a distance of 48.97 feet to a point;
- 6) South 53°49'09" West, a distance of 109.69 feet to a point;
- 7) South 59°54'21" West, a distance of 78.38 feet to a point;

Thence leaving Township Road 354 and with new lines, the following seven(7) courses:

- 1) North 35°08'33" West, passing an iron pin set at 27.48 feet, going a total distance of 100.83 feet to an iron pin set;
- 2) North 60°18'49" West, a distance of 209.42 feet to an iron pin set;
- 3) North 23°26'06" East, a distance of 381.07 feet to an iron pin set;
- 4) South 86°12'33" East, a distance of 220.00 feet to an iron pin set;
- 5) South 36°01'37" East, passing a point on the west line of Section 13 at 237.46 feet, going a total distance of 262.05 feet to an iron pin set;
- 6) North 74°15'49" East, a distance of 134.45 feet;
- 7) South 34°53'25" East, a distance of 182.76 feet to the place of beginning, containing 0.8875 acre in Section 13 and 4.1125 acres in Section 19, making a total of 5.0000 acres, more or less, and being subject to the right-of-way of Township Road 354 and all valid easements.

Cited bearings are based on the east line of Fractional Lot 6 of Section 13, as running South 05°17'36" West.

All iron pins described as being set are 5/8 inch by 30 inches with a 1-1/4 inch plastic ID cap stamped "MPB S-6803".

The above description is the result of an actual made by Michael P. Berry, Ohio Registered Surveyor P.S. 6803 on January 20, 2015.

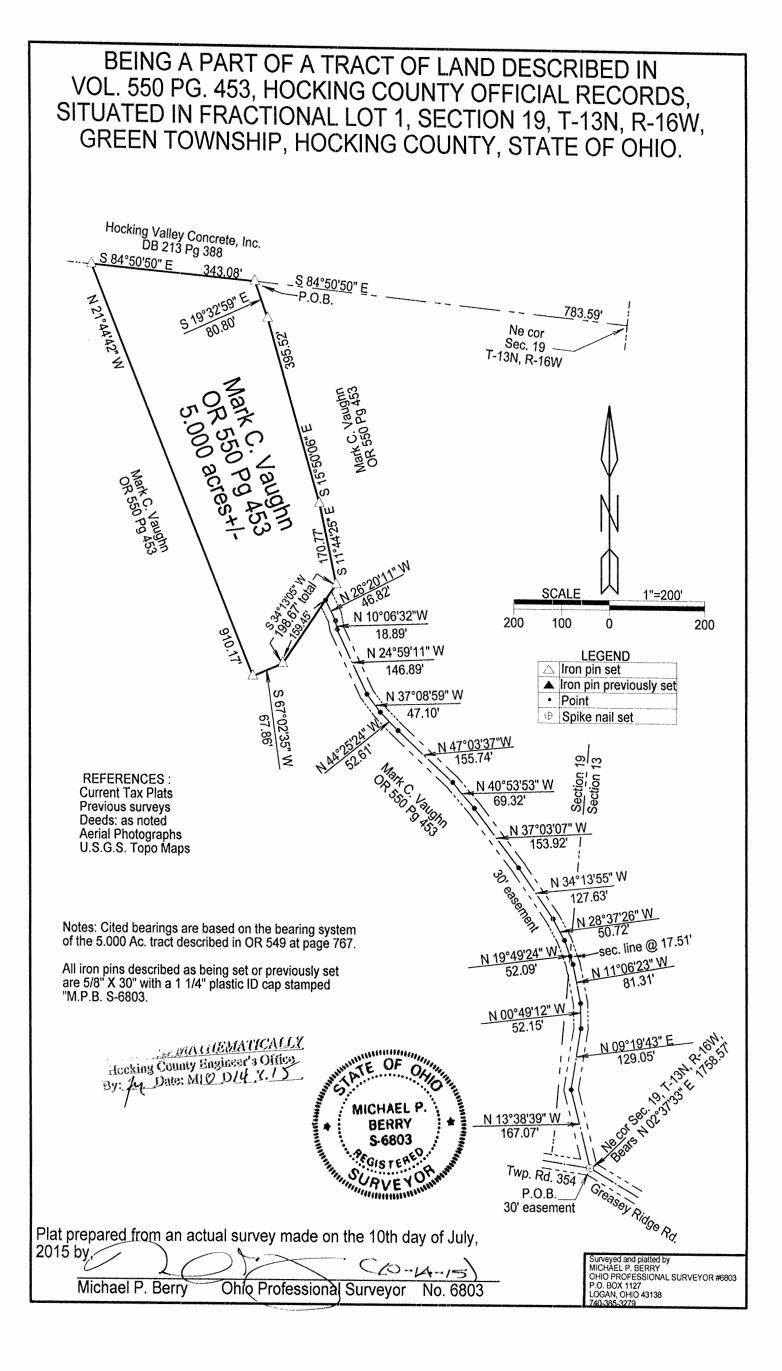
Michael P. Berry Ohio Registered Surveyor P.S. 6803



\*APPROVED MATHEMATICALLY Hocking County Engineer's Office By: UB Date: M. 02D. 10N. 15 M

> KCONDITIONAL APPROVAL Not to transfer separately without Appropriate Approvals. Note:\_\_\_\_\_\_ Romain der of Frace (An)

Prav. 1 Section 19



## **DESCRIPTION OF SURVEY FOR MR. MARK VAUGN**

Being a part of a tract of land described in Vol. 550, Pg. 453, Hocking County Official Records, situated in fractional Lot No. 1 of Section 19, Green Township, T-13N, R-16W, Hocking County, Ohio, and being more particularly described as follows:

Beginning at an iron pin set on the north line of said Sec. 19 from which the NE corner of said section bears S 84 degrees 50' 50" E a distance of 783.59 ft.;

Thence with new lines the following six (6) courses:

- 1) S 19 degrees 32' 59" E a distance of 80.80 ft. to an iron pin set;
- 2) S 15 degrees 50' 06" E a distance of 395.52 ft. to an iron pin set;
- 3) S 11 degrees 44' 25" E a distance of 170.77 ft. to an iron pin set;
- 4) S 34 degrees 13' 05' W a distance of 198.67 ft. to an iron pin set;
- 5) S 67 degrees 02' 35" W a distance of 67.86 ft. to an iron pin set;
- 6) N 21 degrees 44' 42" W a distance of 910.17 ft. to an iron pin set on the north line of said Sec. 19;

Thence, with said north line, S 84 degrees 50' 50" E a distance of 343.08 ft. to the place of beginning, containing 5.000 acres, more or less, and being subject to all valid easements.

Cited bearings are based on the bearing system of the 5.000 Ac. tract described in O.R. Vol. 549, Pg. 767.

All iron pins described as being set are 5/8" X 30" with a 1 1/4" plastic I.D. cap stamped "M.P.B. S-6803".

The above description is the result of an actual survey made by Michael P. Berry, Ohio Registered Surveyor No. 6803, on July 10, 2015.

APPROVED MATHEMATICALLY flocking County Engineer's Office A Date: M. IQD. LY.Y. - 45 OF (0-14-15) RERRY s.6803 VE

Michael P. Berry **#6803** 

#### **DESCRIPTION OF EASEMENT CENTERLINE**

Being a 30.0 ft. wide easement for the purpose of ingress and egress across part of a tract described in O.R. Vol. 549, Pg. 767, and O.R. Vol. 550, Pg. 453, situated in Frac. Lot No. 6 of Sec. 13, T-13N, R-16W, and in Frac. Lot No. 1 of Sec. 19, Green Township, T-13N, R-16W, Hocking County, Ohio. The centerline of said easement is described as follows:

Beginning at a spike nail set in the centerline of Township Rd. 354 (Greasey Ridge Rd.), in Sec. 13 said spike being referenced by the NE corner of Sec. 19 which bears N 2 degrees 37' 33" E a distance of 1758.57 ft.

Thence with part of the easement centerline described in O.R. Vol. 505, Pg. 692, the following fourteen (14) courses:

- 1) N 13 degrees 38' 39" W a distance of 167.07 ft. to a point;
- 2) N 9 degrees 19' 43" E a distance of 129.05 ft. to a point;
- 3) N 0 degrees 49' 12" W a distance of 52.15 ft. to a point;
- 4) N 11 degrees 06' 23" W a distance of 81.31 ft. to a point;
- 5) N 19 degrees 49' 24" W passing a point on the east line of Sec. 19 at 17.51 ft., going a total distance of 52.09 ft. to a point;
- 6) N 28 degrees 37' 26" W a distance of 50.72 ft. to a point;
- 7) N 34 degrees 13' 55" W a distance of 127.63 ft. to a point;
- 8) N 37 degrees 03' 07" W a distance of 153.92 ft. to a point;
- 9) N 40 degrees 53' 53" W a distance of 69.32 ft. to a point;
- 10) N 47 degrees 03' 37" W a distance of 155.74 ft. to a point;
- 11) N 44 degrees 25' 24" W a distance of 52.61 ft. to a point;
- 12) N 37 degrees 08' 59" W a distance of 47.10 ft. to a point;
- 13) N 24 degrees 59' 11" W a distance of 146.89 ft. to a point;
- 14) N 10 degrees 06' 32" W a distance of 18.89 ft. to a point;

Thence with an additional easement centerline course, N 26 degrees 20' 11" W a distance of 46.82 ft. to a point of termination on the southerly boundary of the previously described 5.000 Ac. tract.

Cited bearings are based on the bearing system of the 5.000 Ac. tract described in O.R. Vol. 549, Pg. 767.

The above description is the result of an actual survey made by Michael P. Berry, Ohio Registered Surveyor No. 6803, on July 10, 2015.

APPROVED MATHEMATICALLY Hocking County Engineer's Office By:\_\_\_\_\_\_Date: M.\_\_\_O.\_\_Y.Y.\_\_\_\_\_



#6803 Michael P. Berry (10-1A-15)

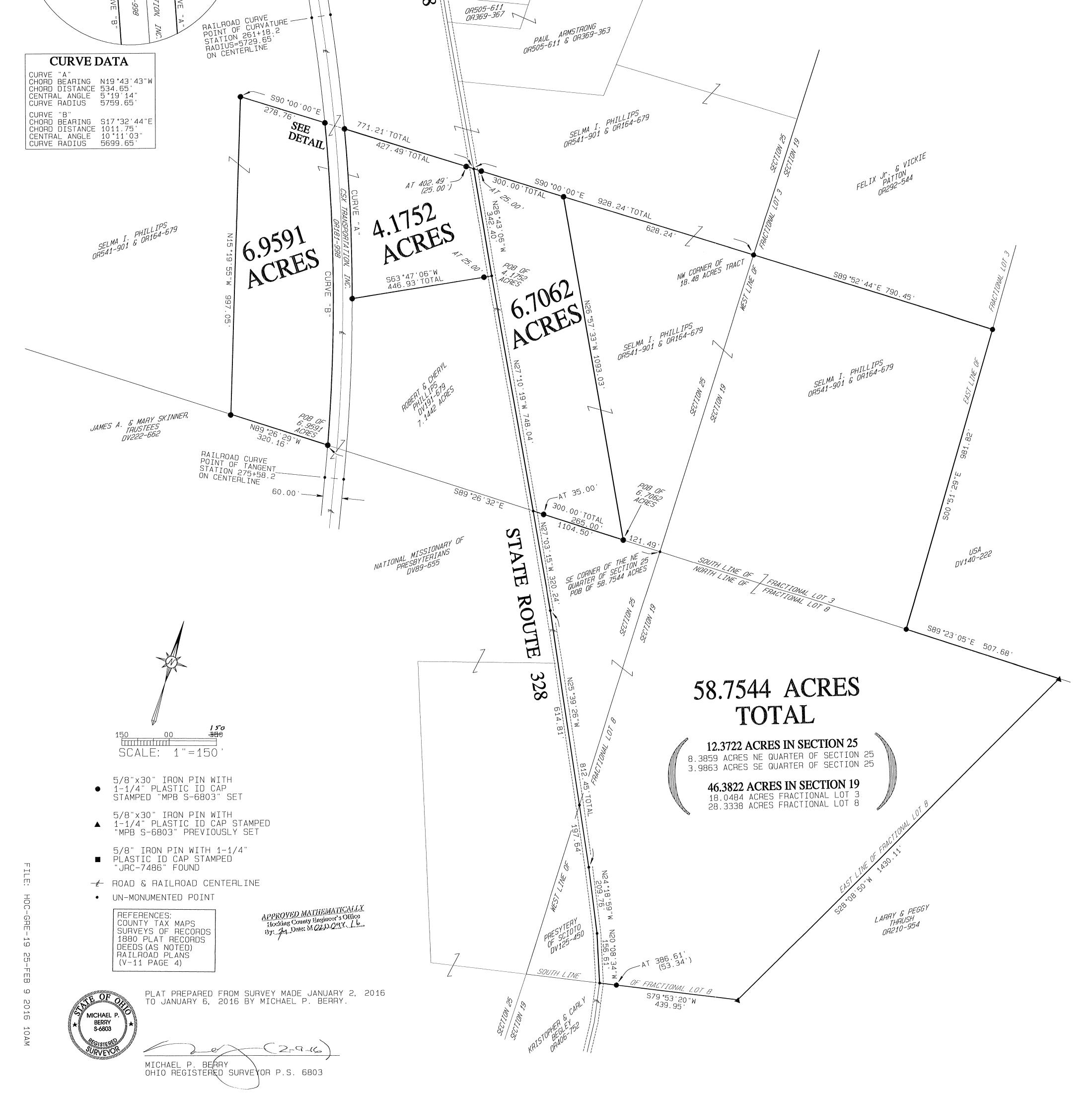
N90 °00 ' 00 ''W SECTION , 841.38. 26 SECTION 25 54,41,501 6 HUB 6 HO POB OF 2.5349 ACP549 2.5349 STATE 315°30/ 152 DETAIL 1"=50' S74 °35 '42"W 427.61 'TOTAL 0R369-359 0R538-163 2.0940 ACRES ROU S I HUNG S OR538-163 ACRES THE 60.00 4.1752 ACRES 6.9591 ACRES 328 60.00

PART OF TRACTS OF LAND DESCRIBED IN OR541–901 AND OR164–679 OF HOCKING COUNTY OFFICIAL RECORDS

SITUATED IN THE NORTHEAST QUARTER & THE SOUTHEAST QUARTER OF SECTION 25 AND THE WEST HALF OF SECTION 19, GREEN TOWNSHIP, T-13N, R-16W, HOCKING COUNTY, OHIO

CITED BEARINGS ARE BASED ON THE BEARING SYSTEM OF THE 2.7715 ACRES **TRACT DESCRIBED IN OR538–163** 

SELMA I. PHILLIPS OR541-901 & OR164-679



## **58.7544 ACRES TRACT**

Being a part of the tracts of land described in OR164-679 and OR541-901, Hocking County Official records. Situated in the west half of Section 19 and the northeast and the southeast quarter of Section 25, and being all of the 18.48 acres tract in Fractional lot 3 and part of the 32.52 acres tract in Fractional Lot 8, both in Section 19 of Green Township, T-13N, R-16W, and part of the northeast quarter, and all of the 4.106 acres tract in southeast quarter of Section 25, Green Township, T-13N, R-16W, Hocking County, Ohio, and being more particularly described as follows:

Beginning at an iron pin set on the south line of the northeast quarter of Section 25, from which the southeast corner of said northeast quarter bears South 89°26'32" East, a distance of 121.49 feet;

Thence with new lines, the following two(2) courses:

- 1) North 26°57'33" West, a distance of 1093.03 feet to an iron pin set;
- 2) South 90°00'00" East, a distance of 628.24 feet to an iron pin set on the northwest corner of said 18.48 acres tract, said pin being on the west line of Section 19;

Thence with the north and east lines of said tract the following two(2) courses:

- 1) South 89°52'44" East, a distance of 790.45 feet to an iron pin set;
- 2) South 00°51'29" East, a distance of 981.82 feet to an iron pin set;

Thence with part of the boundary of said 32.52 acres tract the following three(3) courses:

- 1) South 89°23'05" East, a distance of 507.68 feet to an iron pin previously set;
- 2) South 28°08'50" West, a distance of 1430.11 feet to an iron pin previously set;
- 3) South 79°53'20" West, passing an iron pin set at 386.61 feet, going a total distance of 439.95 feet to a point in the center of State Route 328;

Thence with the centerline of said state route the following four(4) courses:

- 1) North 20°08'34" West, a distance of 156.61 feet to a point;
- 2) North 24°18'59" West, a distance of 209.76 feet to a point;
- North 25°39'26" West, passing a point on the east line of Section 25 at a distance of 197.64 feet, 3) going a total distance of 812.45 feet to a point;
- 4) North 27°03'15" West, a distance of 320.24 feet to a point;

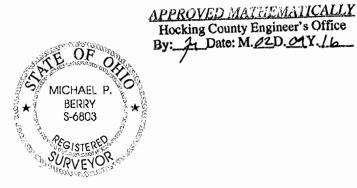
Thence leaving said State route 328 and with a new line, South 89°26'32" East, passing an iron pin set at 35.00 feet, going a total distance of 300.00 feet to the place of beginning, containing 12.3722 acres in Section 25, of which 8.3859 acres are out of the northeast quarter and 3.9863 acres are out of the southeast quarter of Section 25 and 46.3822 acres in Section 19, of which 18.0484 acres are out of Fractional Lot 3 and 28.3338 acres are out of the 32.52 acres tract in Fractional Lot 8, making a total of 58.7544 acres, more or less, and being subject to the right-of-way of State Route 328 and all valid easements.

Cited bearings are based on the bearing system of the 2.7715 acres tract described in OR538-163.

All iron pins described as being set or previously set are 5/8 inch by 30 inches with a 1-1/4 inch plastic ID cap stamped "MPB S-6803".

The above description is the result of an actual survey made by Michael P. Berry, Ohio Registered Surveyor P.S. 6803, from January 2, 2016 to January 6, 2016.

Michael P. Berry P.S. 6803 Ohio Registered Survey



2 Date: M. 02D. 01Y. 1.6

## 6.7062 ACRES

Being a part of a tract of land described in OR164-679 and OR541-901, Hocking County Official Records. Situated in the northeast quarter of Section 25, Green Township, T-13N, R-16W, Hocking County, Ohio, and being more particularly described as follows:

Beginning at an iron pin set on the south line of said northeast quarter of Section 25, from which the southeast corner of said quarter section bears South 89°26'32" East, a distance of 121.49 feet;

Thence with said south line, North 89°26'32" West, passing an iron pin set at 265.00 feet, going a total distance of 300.00 feet to a point in the center of State Route 328;

Thence with the centerline of State Route 328 the following two(2) courses:

- 1) North 27°10'19" West, a distance of 748.04 feet to a point;
- 2) North 26°43'06" West, a distance of 342.40 feet to a point;

Thence with new lines the following two(2) courses:

- 1) South 90°00'00" East, passing an iron pin set at 25.00 feet, going a total distance of 300.00 feet to an iron pin set;
- South 26°57'33" East, a distance of 1093.03 feet to the place of beginning, containing 6.7062 acres, more or less, and being subject to the right-of-way of State Route 328 and all valid easements.

Cited bearings are based on the bearing system of the 2.7715 acres tract described in OR538-163.

All iron pins described as being set are 5/8 inch by 30 inches with a 1-1/4 inch plastic ID cap stamped "MPB S-6803".

The above description is the result of an actual survey made by Michael P. Berry, Ohio Registered Surveyor P.S. 6803, from January 2, 2016 to January 6, 2016



APPROVED MATHEMATICALLY Hocking County Engineer's Office By:\_\_\_\_\_Date: M.ozD.ogY.\_\_\_\_

Michael P. Berry Ohio Registered Surveyor P. \$. 6803

## 4.1752 ACRES

Being a part of a tract of land described in OR164-679 and OR541-901, Hocking County Official Records. Situated in the northeast quarter of Section 25, Green Township, T-13N, R-16W, Hocking County, Ohio, and being more particularly described as follows:

Beginning, for reference, at the intersection of the south line of said northeast quarter with the centerline of State Route 328, said point being referenced by the southeast corner of said quarter of Section 25, which bears South 89°26'32" East, a distance of 421.49 feet;

Thence with the centerline of State Route 328, North 27°10'19" West, a distance of 748.04 feet to a point at the principle place of beginning for the tract herein described and being the northeasterly corner of the 7.1442 acres tract described in DV191-679;

Thence leaving State Route 328 and with the north line of said 7.1442 acres tract, South 63°47'06" West, passing an iron pin set at 25.00 feet, going a total distance of 446.93 feet to an iron pin set on the easterly right-of-way of the CSX Transportation, Inc., railroad property as transferred in OR181-998;

Thence with said railroad right-of-way and along a curve to the left, having a radius of 5759.65 feet, a central angle of 5°19'14", and a chord bearing of North 19°43'43" West, a distance of 534.65 feet to an iron pin set;

Thence with a new line, South 90°00'00" East, passing an iron pin set at 402.49 feet, going a total distance of 427.49 feet to a point in the centerline of State Route 328;

Thence with the centerline of State Route 328, South 26°43'06" East, a distance of 342.40 feet to the place of beginning containing 4.1752 acres, more or less and being subject to the right-of-way of Sate Route 328 and all valid easements.

Cited bearings are based on the bearing system of the 2.7715 acres tract described in OR538-163.

All iron pins described as being set are 5/8 inch by 30 inches with a 1-1/4 inch plastic ID cap stamped "MPB S-6803".

The above description is the result of an actual survey made by Michael P. Berry, Ohio Registered Surveyor P.S. 6803, from January 2, 2016 to January 6, 2016

Michael P. Berry Ohio Registered Surveyor P.\$. 6803



APPROVED MAIHEMATICALLY Hocking County Engineer's Office By:\_\_\_\_\_\_Date: M.\_\_\_\_D.\_\_QY.\_\_\_\_

## 6.9591 ACRES

Being a part of a tract of land described in OR164-679 and OR541-901, Hocking County Official Records. Situated in the northeast quarter of Section 25, Green Township, T-13N, R-16W, Hocking County, Ohio, and being more particularly described as follows:

Beginning at an iron pin set at the intersection of the south line of said northeast quarter with the westerly rightof-way line of the CSX Transportation, Inc., railroad property as transferred in OR181-998, said pin being referenced by the southeast corner of said northeast quarter of Section 25, which bears South 89°26'29" East, a distance of 1104.50 feet;

Thence with the south line of said northeast quarter, North 89°26'29" West, a distance of 320.16 feet to an iron pin set;

Thence with new lines, the following two(2) courses:

- 1) North 15°19'55" West, a distance of 997.05 feet to an iron pin set
- South 90°00'00" East, a distance of 278.76 feet to an iron pin set on the westerly right-of-way 2) line of said CSX Transportation, Inc. railroad property;

Thence with said right-of-way and along a curve to the right, having a radius of 5699.65 feet, a central angle of 10°11'03" and a chord bearing of South 17°32'44" East, a distance of 1011.75 feet to the place of beginning, containing 6.9591 acres, more or less and being subject to all valid easements.

Cited bearings are based on the bearing system of the 2.7715 acres tract described in OR538-163.

All iron pins described as being set are 5/8 inch by 30 inches with a 1-1/4 inch plastic ID cap stamped "MPB S-6803".

The above description is the result of an actual survey made by Michael P. Berry, Ohio Registered Surveyor P.S. 6803, from January 2, 2016 to January 6, 2016

Michael P. Berr Ohio Registered 6803

urveyor P 2.9.



APPROVED MATHEMATICALLY Hocking County Engineer's Office Date: M.02D.09Y.16 24 By:

## 2.5349 ACRES

Being a part of the 12.4398 acres tract described in OR164-679 and OR541-901, Hocking County Official Records. Situated in the northeast quarter of Section 25, Green Township, T-13N, R-16W, Hocking County, Ohio, and being more particularly described as follows:

Beginning for reference, at the intersection of the north line of Section 25 with the centerline of State Route 328, from which, by a previous survey, the northwest corner of said northeast quarter bears North 90°00'00" West, a distance of 841.38 feet;

Thence with the centerline of State Route 328 the following two(2) courses:

- 1) South 26°43'30" East, a distance of 358.22 feet to a point:
- South 26°30'22" East, a distance of 341.08 feet to a point at the principle place of beginning for the tract herein described;

Thence leaving State Route 328 and with a new line, South 86°37'15" East, passing an iron pin set at 22.00 feet, going a total distance of 519.69 feet to a 5/8 inch iron pin with a 1-1/4 inch plastic ID cap stamped "JRC-7486", found on the northwest corner of a 2.0940 acres tract described in OR538-163;

Thence with the west line of said tract, South 15°30'39" East, a distance of 162.39 feet to an iron pin previously set on the northeasterly corner of the 2.7715 acres tract described in OR538-163;

Thence with the north line of said tract, South 74°35'42" West, passing an iron pin previously set at 405.98 feet, going a total distance of 427.61 feet to a point in the centerline of State Route 328;

Thence with the centerline of State Route 328, North 26°30'22" West, a distance of 336.01 feet to the place of beginning, containing 2.5349 acres, more or less and being subject to the right-of-way of State Route 328 and all valid easements.

Cited bearings are based on the bearing system of the 2.7715 acres tract described in OR538-163.

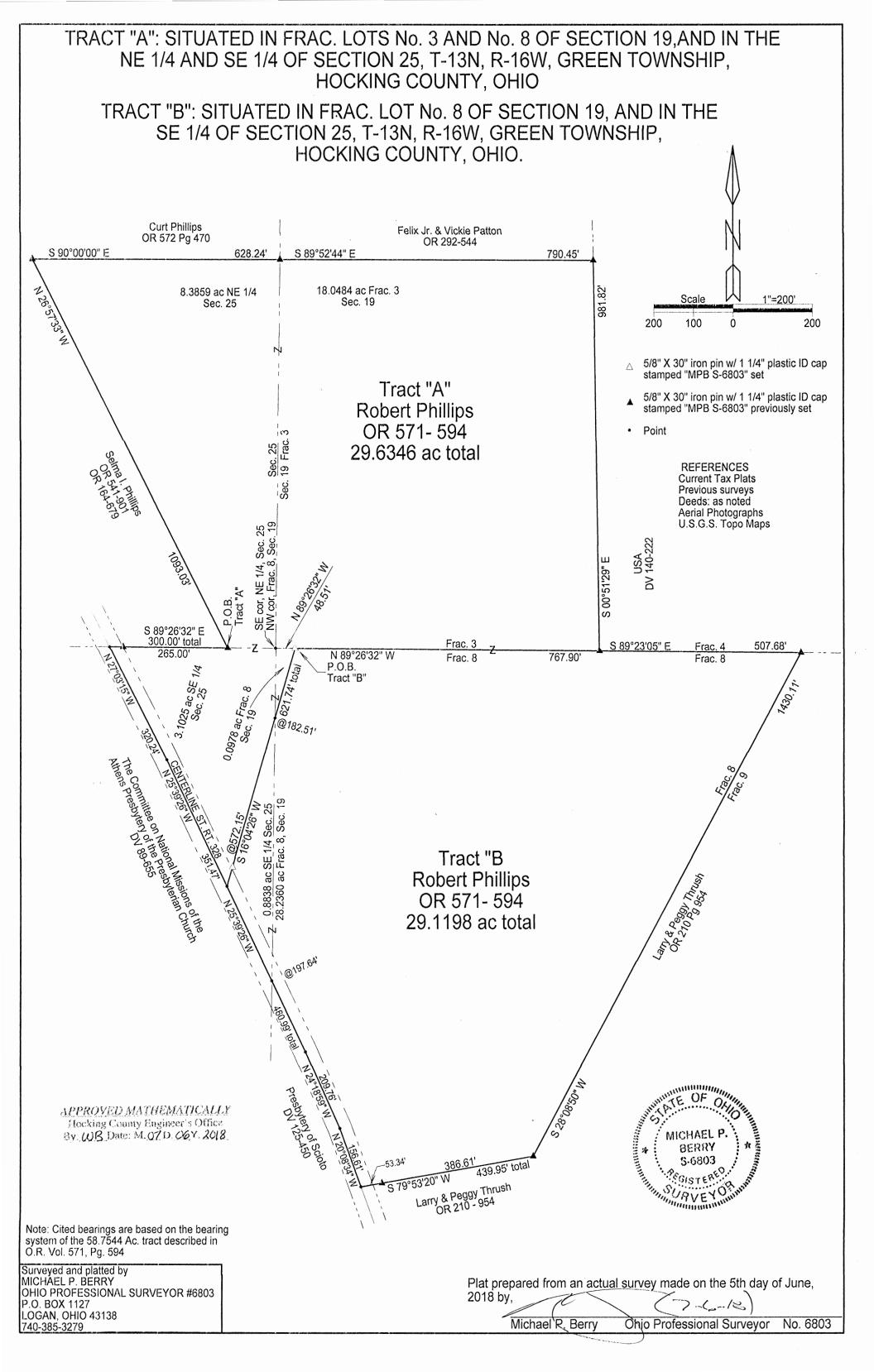
All iron pins described as being set or previously set are 5/8 inch by 30 inches with a 1-1/4 inch plastic ID cap stamped "MPB S6803"

The above description is the result of an actual survey made by Michael P. Berry, Ohio Registered Surveyor P.S. 6803, from January 2, 2016 to January 6, 2016

APPROVED MATHEMATICALLY Hocking County Engineer's Office 1 Date: M. 02 D. 09Y. 16 By:

Michael P. Berry Ohio Registered Surveyor P.S. 6803





### DESCRIPTION OF SURVEY FOR SHAWN BENNINGTON

#### TRACT "A"

Being a part of the 58.7544 Ac. tract described in Vol. 571, Pg. 594, Hocking County Official Records, situated in Frac. Lots No. 3 and No. 8 of Sec. 19, T-13N, R-16W, and in the NE ¼ and SE ¼ of Sec. 25, Green Twp., T-13N, R-16W, Hocking County, Ohio, and being more particularly described as follows:

Beginning at an iron pin previously set on the SE corner of the 6.7062 Ac. tract described in O.R. Vol. 572, Pg. 470;

Thence, with the east line of said tract, N 26 degrees 57' 33" W a distance of 1093.03 ft. to an iron pin previously set on the NE corner of said tract;

Thence with part of the north and east boundaries of the present 58.7544 Ac. Parent tract the following three (3) courses:

- 1) S 90 degrees 00' 00" E a distance of 628.24 ft. to an iron pin previously set on the west line of Sec. 19;
- 2) S 89 degrees 52' 44" E a distance of 790.45 ft. to an iron pin previously set on the east line of Frac. Lot No.3;
- 3) S 0 degrees 51' 29" E a distance of 981.82 ft. to an iron pin previously set on the north line of Frac. Lot No.8;

Thence, with said north line, N 89 degrees 26' 32" W a distance of 767.90 ft. to an iron pin set from which a point on the SE corner of the NE ¼ of Sec. 25 bears N 89 degrees 26' 32" W a distance of 48.51 ft.;

Thence, with a new line, S 16 degrees 04' 26" W, passing a point on the east line of Sec. 25 at 182.51 ft. and passing an iron pin set at 572.15 ft., going a total distance of 621.74 ft. to a point in the centerline of St. Rt. 328;

Thence with the centerline of said State route the following two (2) courses:

- 1) N 25 degrees 39' 26" W a distance of 351.47 ft. to a point;
- 2) N 27 degrees 03' 15" W a distance of 320.24 ft. to a point on the south line of the NE <sup>1</sup>/<sub>4</sub> of Sec. 25;

Thence leaving St. Rt. 328 and with the south line of the previously cited 6.7062 Ac. tract, S 89 degrees 26' 32" E, passing an iron pin previously set at 35.00 ft., going a total distance of 300.00 ft. to the place of beginning, containing 3.1025 Ac. in the SE ¼ of Sec. 25, 8.3859 Ac, in the NE ¼ of Sec. 25, 0.0978 Ac. in Frac. Lot No. 8 of Sec. 19, and 18.0484 Ac. in Frac. Lot No. 3 of Sec. 19, making a total of 29.6346 acres, more or less, and being subject to the right-of-way of St. Rt. 328 and all valid easements.

Cited bearings are based on the bearing system of the 58.7544 Ac. tract described in O.R. Vol. 571, Pg. 594.

All iron pins described as being set or previously set are 5/8" X 30" with a 1 ¼" plastic I.D. cap stamped "M.P.B. S-6803".

The above description is the result of an actual survey made by Michael P. Berry, Ohio Registered Surveyor No. 6803, on June 5, 2018.

APPROVED MATHEMATICALLY Hocking County Engineer's Office By: <u>WB</u> Date: M.<u>07</u>D.06Y. 2018

OF MICHAEL THE PARTY BERRY 34 5-6803 RVEY The manner w

#6803 Michael P. Berry

### DESCRIPTION OF SURVEY FOR MR. SHAWN BENNINGTON

#### TRACT "B"

Being a part of the 58.7544 Ac. tract described in Vol. 571, Pg. 594, Hocking County Official Records, situated in Frac. Lot No. 8 of Sec. 19, T-13N, R-16W, and in the SE ¼ of Sec. 25, Green Twp., T-13N, R-16W, Hocking County, Ohio, and being more particularly described as follows:

Beginning at an iron pin set on the north line of Frac. Lot No. 8 from which a point on the NW corner of said Frac. lot bears N 89 degrees 26' 32" W a distance of 48.51 ft.;

- Thence with the north, east, and south lines of Frac. Lot No. 8 the following four (4) courses:
  - 1) S 89 degrees 26' 32" E a distance of 767.90 ft. to an iron pin previously set;
  - 2) S 89 degrees 23' 05" E a distance of 507.68 ft. to an iron pin previously set;
  - 3) S 28 degrees 08' 50" W a distance of 1430.11 ft. to an iron pin previously set;
  - 4) S 79 degrees 53' 20" W, passing an iron pin previously set at 386.61 ft., going a total distance of 439.95 ft. to a point in the centerline of St. Rt. 328;

Thence leaving the south line of Frac. Lot No. 8 and with said St. Rt. 328 centerline the following three (3) courses:

- 1) N 20 degrees 08' 34" W a distance of 156.61 ft. to a point;
- 2) N 24 degrees 18' 59" W a distance of 209.76 ft. to a point;
- 3) N 25 degrees 39' 26" W, passing a point on the east line of Sec. 25 at 197.64 ft., going a total distance of 460.99 ft. to a point;

Thence, leaving St. Rt. 328 and with a new line, N 16 degrees 04' 26" E, passing an iron pin set at 49.59 ft. and passing a point on the west line of Sec. 19 at 439.23 ft., going a total distance of 621.74 ft. to the place of beginning, containing 28.2360 acres in Frac. Lot No. 8 of Sec. 19 and 0.8838 acre in the SE ¼ of Sec. 25, making a total of 29.1198 acres, more or less, and being subject to the right-of-way of St. Rt. 328 and all valid easements.

Cited bearings are based on the bearing system of the 58.7544 Ac. tract described in O.R. Vol. 571, Pg. 594.

All iron pins described as being set or previously set are 5/8" X 30" with a 1 ¼" plastic I.D. cap stamped "M.P.B. S-6803".

The above description is the result of an actual survey made by Michael P. Berry, Ohio Registered Surveyor No. 6803, on June 5, 2018.



#6803 Michael P. Berry

APFROVED MATHEMATICALLY Hocking County Engineer's Office By: WB Date: M. UTD. 06Y. 2018