

• 0 نع 40

n Nm

ex

he Company TCW

Engineering • Surveying Resource Development

1218 State Route 93 NE • New Lexington, Ohio 43764 • 614-342-5131 • FAX: 614-342-4832

DEED DESCRIPTION

Larry R. & Sharon J. Babbs

Being a part of the east half of the Northeast Quarter of Section 24, Township 13 North, Range 16 West of the Ohio Company Purchase, Green Township, Hocking County, Ohio and being a part of the lands of Pearley M. Smith and Delica G. Smith, Volume 169, Page 727 and Volume 201, Page 853 and being more particularly described as follows:

Beginning, for reference, at an iron pin found at the southwest corner of the east half of the Northeast Quarter of Section 24; thence North 00° 00' 00" East 168.370 feet along the west line of the east half of the Northeast Quarter of Section 24 to a railroad spike found in County Road 17 and the principal place of beginning of the tract herein to be described; thence North 90° 00' 00" East 218.000 feet to an iron pin found, passing a railroad spike found at 9.860 feet and an iron pin found at 23.800 feet; thence South 00° 00' 00" East 6.000 feet to an iron pin set; thence South 90° 00' 00" West 218.000 feet to a point on the west line of the east half of the Northeast Quarter of Section 24, passing an iron pin set at 193.896 feet; thence North 00° 00' 00" East 6.000 feet to the principal place of beginning. The tract as surveyed contains 0.030 acres, more or less, subject to all highways and easements of record.

Bearings in the above description are based on the west line of the east half of the Northeast Quarter of Section 24 bearing North 00° 00' 00" East.

Iron pins set are 5/8 inch rebar, 30 inches long with plastic identification caps set flush with the ground.

*Approved - Mathematically Hocking County Engineer's office M. A. Date 5-21-9>

CONDITIONAL APPROVAL/TRANSFER-Not to be used as separate building site or consistence as an independent parcel in the refere without Planning Commission and/or rescha Cept. approval.

Koneld	n moule	
Ronald M.	Merckle	•
Ohio Reg.	Surveyor No. 6473	
Date:	May 18, 1993	

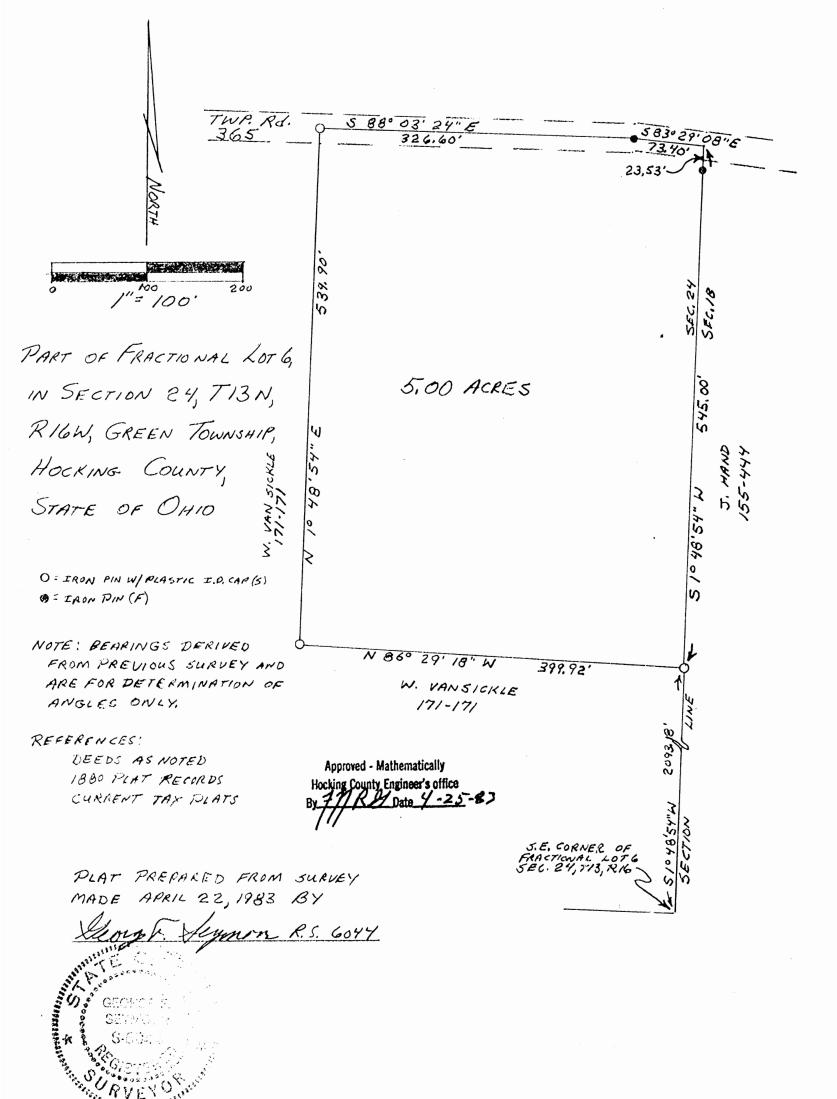
GREEN 24 5,00 Ac.

Seymour-Shaw & Associates, Inc.

Consulting Engineers & Surveyors

WILLIAM R. SHAW, P.E., P.S. GEORGE F. SEYMOUR, P.S. PHONE 614 - 385-4349

615 WALHONDING AVE. LOGAN, OHIO 43138



Seymour-Shaw & Associates, Inc.

Consulting Engineers & Surveyors

WILLIAM R. SHAW, P.E., P.S. GEORGE F. SEYMOUR, P.S. -----

P.S. PHONE 61 P.S. 614-385-4349 1 Description of Survey for William Van Sickle

615 WALHONDING AVE. LOGAN, OHIO 45138

Being a part of the tract of land transferred to William and Vera Van Sickle recorded in Deed Book 171 at page 171, Hocking County Recorder's Office, said tract being situated in Fractional Lot 6 in Section 24, T13N, R16W, Green Township, Hocking County, State of Ohio, and more particularly described as follows:

Beginning at a 5/8" iron pin with a plastic identification cap set on the east line of Section 24, Tl3N, Rl6W, from which the southeast corner of Fractional Lot 6 in said section bears South 1° 48' 54" West a distance of 2093.18 feet;

Thence with a bearing derived from a previous survey, leaving the east line of said section, North 86° 29' 18" West a distance of 399.92 feet to a 5/8" iron pin with a plastic identification cap set;

Thence North 1° 48' 54" East a distance of 539.90 feet to a 5/8" iron pin with a plastic identification cap set in the center of Township Road 365;

Thence with the center of said road the following two courses: (1)South 88° 03' 24" East a distance of 326.60 feet to an iron pin found, and

(2)South 83° 29' 08" East a distance of 73.40 feet to a point on the east line of Section 24;

Thence leaving the center of said road and with the east line of Section 24, South 1° 48' 54" West, passing through an iron pin found at 23.53 feet, going a total distance of 545.00 feet to the place of of beginning, containing 5.00 acres, more or less, subject to the right of way of Township Road 365.

The above described tract was surveyed by George F. Seymour, Ohio Registered Surveyor No. 6044, April 22, 1983.

Approved - Mathematically Hocking County Engineer's office

GREEN 2.4 5.4525Ac. William R. Shaw & Associates, Inc. Consulting Engineers & Surveyors 63 WEST MAIN ST. PHONE LOGAN, OHIO 43138 WILLIAM R. SHAW, P.E., P.S. 614 · 385 · 4349 R. SPENCER 178-524 E # 365 TWP. RD 5 88°-03'-24"E -۳. 465.16 A BEING A PART OF FRACTIONAL LOT "G IN SECTION 24, T-13-N R-16-W, GREEN TOWNSHIP HOCKING COUNTY ONIO. ± 5,4525 ACRES 0 200 539, 529.03 S / ° 48. 54" W .. SHAW SICKLE Ż 3 33 171-171 VAN 32. ,' ?' 200 100 ż 1"= 100 2 NORTH**EAST** CORNER FLOT 10 OF THE PINE GROVE SUBDIUISSON DF 2 N 86-27-15 W 425.11' • = 48" IRON PIN SET WITH I"ID CAP. N 86-29-18"W 399,92' # = RAIL ROAD SPIKE SET W, VAN SICKLE O = I RON PIN FOUND 171-171 ω NOTE: BEARINGS DERIVED FROM A PREVIOUS SURVEY AND ARE FOR THE DETERMINATION OF ANGLES ONCY. **5** 00 1-48:5 2093. SE COR OF FRACTIONAL LOT \$6, SEC. 24, F-13.N; R-16-W GREEN TWP 5 REFERENCES : DEEDS AS NOTED 1880 PLAT RECORDS CURRENT TAX PLATS SURVEYS OF RECORD

PLAT PREPADED FROM A SURVEY MADE JULY 30" 198 BY: il Ø -1 de OHIO REGISTERED SURVEYOR NO 6650

Approved - Mathematically Hocking County Auditor's Office By ______Date______

William R. Shaw & Associates, Inc.

Consulting Engineers & Surveyors

WILLIAM R. SHAW, P.E., P.S.

PHONE 614 - 385-4349

63 WEST MAIN ST. LOGAN, OHIO 43138

Description of Survey for Bob Van Sickle

Being a part of the tract of land last transferred to William and Vera Van Sickle as recorded in Deed Book 171 at page 171, Hocking County Recorder's Office, said tract being situated in Fractional Lot 6 in Section 24, T13N, R16W, Green Township, Hocking County, State of Ohio, and more particularly described as follows:

Beginning for reference at the southeast corner of Fractional Lot 6 in Section 24, T13N, R16W;

Thence with the east line of said section, North 1° 48' 54" East a distance of 2093.18 feet to an iron pin found;

Thence North 86° 29' 18" West a distance of 399.92 feet to an iron pin found at the southwest corner of a 5.00 acre tract recorded in Deed Book 188 at page 188, said iron pin being the principal place of beginning for the tract herein described;

Thence North 86° 27' 15" West a distance of 425.11 feet to a 5/8" iron pin with I.D. cap set at the northeast corner of Lot 10 of the Pine Grove Subdivision as recorded in Plat Book G', at page 29";

Thence North 2° 32' 32" West, passing a 5/8" iron pin with I.D. cap set at 508.01 feet, going a total distance of 529.63 feet to a railroad spike set in the centerline of Township Road 365;

Thence with the centerline of said road, South 88° 03' 24" East a distance of 465.16 feet to an iron pin found at the northwest corner of said 5.00 acre tract;

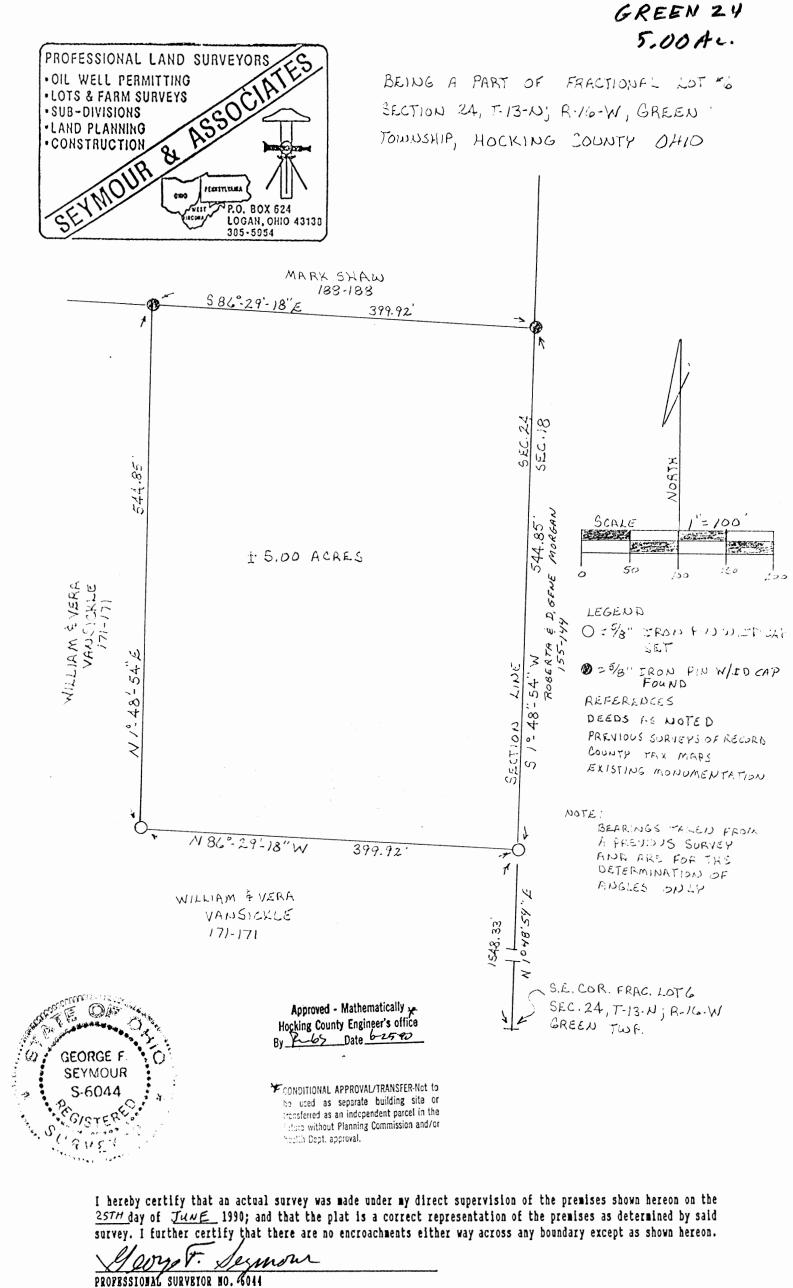
Thence leaving the centerline of said road and with the west line of said 5.00 acre tract, South 1° 48' 54" West a distance of 539.90 feet to the principal place of beginning, containing 5.4525 acres, more or less, subject to the right of way of Township Road 365 and all easements of record.

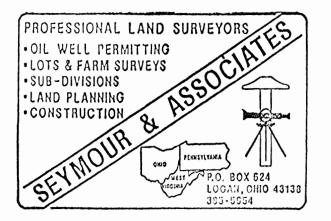
The bearings used in the above description were derived from a previous survey and are for the determination of angles only. \land

The above description was prepared from a survey made on July 30, 1984, by William R. Shaw, Ohio Registered Surveyor No. 6650.

William

Approved - Mathematically Hocking County Auditor's Office By ______Date_____





DESCRIPTION OF SURVEY FOR

WILLIAM VANSICKLE

Being a part of the tract of land in the name of William and Vera VanSickle as recorded in Deed Book 171 at page 171, Hocking County Recorder's Office, said tract being situated in Fractional Lot 6 in Section 24, T13N, R16W, Green Township, Hocking County, State of Ohio, and more particularly described as follows:

Beginning at a 5/8" iron pin with a plastic identification cap set on the east line of Section 24, T13N, R16W, from which the southeast corner of Fractional Lot 6 bears South 1 degree 48 minutes 54 seconds West a distance of 1548.33 feet;

Thence leaving said section line, North 86 degrees 29 minutes 18 seconds West a distance of 399.92 feet to a 5/8" iron pin with a plastic identification cap set;

Thence North 1 degree 48 minutes 54 seconds East a distance of 544.85 feet to a 5/8" iron pin with a plastic identification cap found on the southwest corner of a 5.00 acre tract as recorded in Deed Book 188 at page 188;

Thence along the south line of said 5.00 acre tract, South 86 degrees 29 minutes 18 seconds East a distance of 399.92 feet to a 5/8" iron pin with a plastic identification cap found on the southeast corner of said 5.00 acre tract on the east line of Section 24;

Thence along the east line of Section 24, South 1 degree 48 minutes 54 seconds West a distance of 544.85 feet to the place of beginning, containing 5.00 acres, more or less, subject to all easements of record.

The bearings used in the above described tract were derived from a previous survey and are for the determination of angles only.

The above described tract was surveyed by George F. Seymour, Ohio Professional Surveyor No. 6044, June 25, 1990. \bigcirc

num

Approved - Mathematically X Hocking County Engineer's office By C.C. Date 6-25-90

CONDITIONAL APPROVAL/TRANSFER-Nct to be used as separate building site cr transferred as an independent parcel in the future without Planning Commission and/cr health Dept. approval. Form 673-OHIO WARRANTY DEED-WITHOUT DOWER CLAUSE



GREEN 244

1-33A

That,

Bessie E. Linton, widow and unmarried,

, who claims title by or through the Grantor instrument recorded in Volume 118, Page 245 Hocking , County Recorder's Office, for the consideration of One Dollar and other valuable considerations received to her full satisfaction of

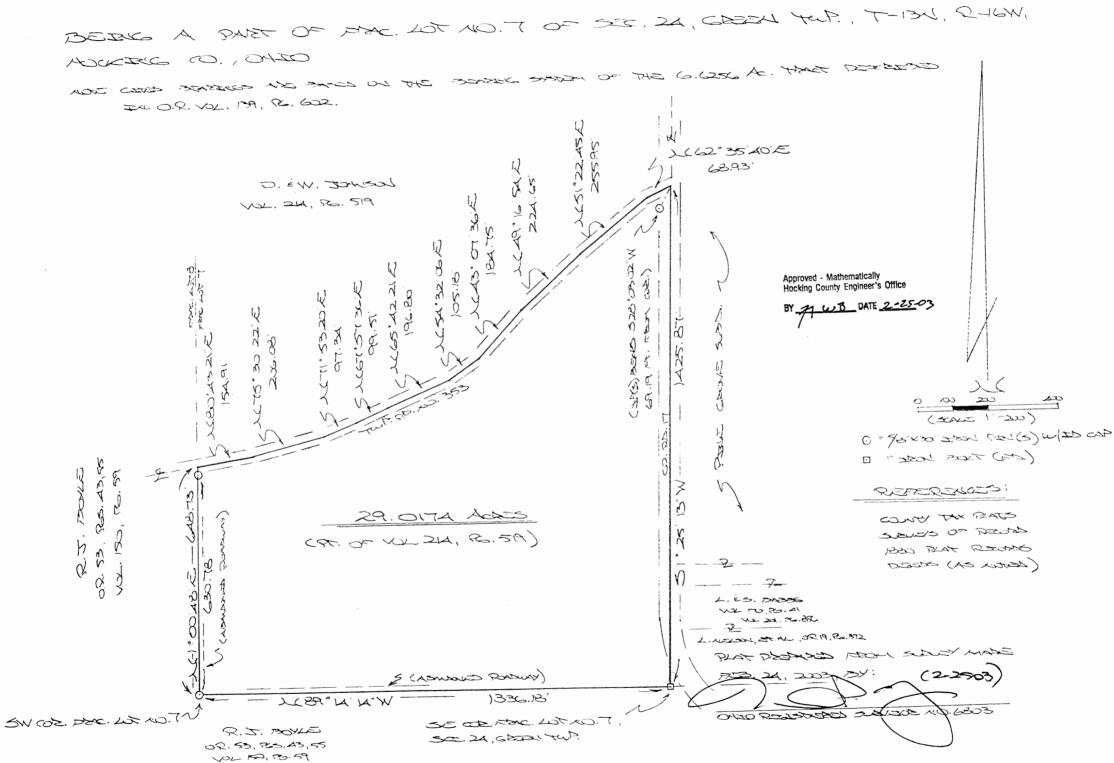
Leslie G. Linton and Jean E. Linton the Grantees, whose TAX MAILING ADDRESS will be Rt. I, Gore, Ohio

, does Give, Grant, Baryain, Sell and Convey unto the said Grantees their heirs and assigns, the following described premises, situated in the Township and State of Ohio: , County of Hocking Green of

Being a part of Fractional Lot No. 5, Section 24, Township 13, Range 16, Hocking County, Ohio, beginning in the center of Williams Road where the said center of Williams Road intersects the center of Maysville Road; thence Northerly along the center of Williams Road a distance of 330 feet to a point and the place of beginning for the tract hereby conveyed; thence continuing along the center line of said Williams Road Northerly a distance of 300 feet; thence East 210 feet; thence South 300 feet; thence West 210 feet to the place of beginning, containing one and one-third (1 1/3) acres, more or less.

Reference: Volume 118, Page 245.

GREEN 322-A



102.152,16.59

DESCRIPTION OF SURVEY FOR MR. JERRY JOHNSON

Being a part of a tract of land described in Vol. 214, Pg. 519, Hocking Co. Deed Records, situated in Frac. Lot No. 7 of Sec 24, Green Twp., T-13N, R-16W, Hocking Co., Ohio, and being more particularly described as follows:

Beginning at an iron bolt found on the SE corner of said Frac. Lot No. 4;

Thence, with the south line of said Frac. Lot, N 89 degrees 14' 14" W a distance of

1336.18 ft. to an iron pin set on the SW corner of Frac. Lot No. 7;

Thence, with the west line of said Frac. Lot, N 1 degree 00' 48" E, passing an iron pin set at 630.78 ft., going a total distance of 648.73 ft. to a point in the center of Twp. Rd. No. 353;

Thence with the center of said Twp. road the following ten (10) courses:

1) N 80 degrees 43' 21" E a distance of 154.91 ft. to a point;

2) N 75 degrees 30' 22" E a distance of 206.08 ft. to a point;

3) N 71 degrees 53' 20" E a distance of 97.34 ft. to a point;

4) N 67 degrees 57' 36" E a distance of 99.51 ft. to a point;

5) N 65 degrees 42' 21" E a distance of 196.80 ft. to a point;

6) N 54 degrees 32' 06" E a distance of 105.18 ft. to a point;

7) N 43 degrees 07' 36" E a distance of 184.75 ft. to a point;

8) N 49 degrees 16' 54" E a distance of 224.65 ft. to a point;

9) N 51 degrees 22' 45" E a distance of 255.95 ft. to a point;

10) N 62 degrees 35' 40" E a distance of 68.93 ft. to a point on the east line of Frac. Lot No. 7, said point being referenced by an iron pin set which bears S 28 degrees 03' 02" W a distance of 69.19 ft.;

Thence, with said east line and along the centerline of Co. Rd. No. 17, S 1 degree 25' 13" W a distance of 1425.87 ft. to the place of beginning, containing 29.0174 acres, more or less, and being subject to the rights-of-way of Twp. Rd. No. 353, Co. Rd. No. 17, and all valid easements.

Cited bearings are based on the bearing system of the 6.6256 Ac. tract described in O. R. Vol. 139, Pg. 602.

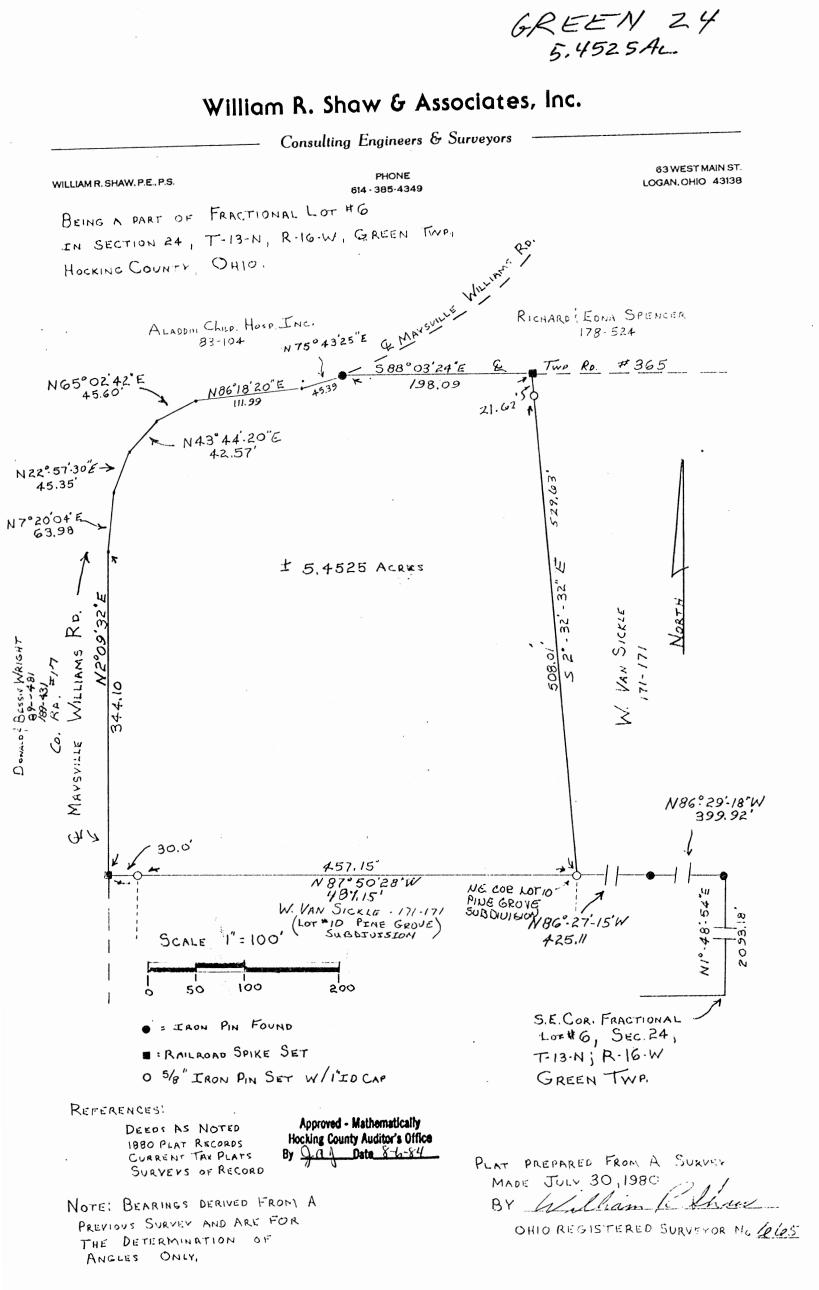
All iron pins described as being set are 5/8" X 30" with an attached plastic identification cap.

The above description is the result of an actual survey made by Michael P. Berry, Ohio Registered Surveyor No. 6803, on Feb 24, 2003.

Approved - Mathematically Hocking County Engineer's Office

UB DATE 2-85-03

(2.23-55) #6803 Michael P. Berry



DRW 8-3-84 L.W.M. Consulting Engineers & Surveyors

WILLIAM R. SHAW, P.E., P.S.

PHONE 614 - 385-4349 63 WEST MAIN ST. LOGAN, OHIO 43138

Description of Survey for Bob Van Sickle

Being a part of the tract of land last transferred to William and Vera Van Sickle as recorded in Deed Book 171 at page 171, Hocking County Recorder's Office, said tract being situated in Fractional Lot 6 in Section 24, T13N, R16W, Green Township, Hocking County, State of Ohio, and more particularly described as follows:

Beginning for reference at the southeast corner of Fractional Lot 6 in Section 24, T13N, R16W;

Thence with the east line of said section, North 1° 48' 54" East a distance of 2093.18 feet to an iron pin found;

Thence North 86° 29' 18" West a distance of 399.92 feet to an iron pin found;

Thence North 86° 27' 15" West a distance of 425.11 feet to a 5/8" iron pin with I.D. cap set at the northeast corner of Lot 10 of the Pine Grove Subdivision as recorded in Plat Book G'', at page 29'', said iron pin being the principal place of beginning for the tract herein described;

Thence with the north line of said Lot 10, North 87° 50° 28" West, passing a 5/8" iron pin with I.D. cap set at the northwest corner of Lot 10 at 457.15 feet, going a total distance of 487.15 feet to a railroad spike set in the centerline of County Road 17;

Thence with the centerline of said road, the following seven courses: (1) North 2° 09' 32" East a distance of 344.10 feet to a point, (2) North 7° 20' 04" East a distance of 63.98 feet to a point, (3) North 22° 57' 30" East a distance of 45.35 feet to a point, (4) North 43° 44' 20" East a distance of 42.57 feet to a point, (5) North 65° 02' 42" East a distance of 45.60 feet to a point, (6) North 86° 18' 20" East a distance of 111.99 feet to a point, and (7) North 75° 43' 25" East a distance of 45.39 feet to an iron pin found in the centerline of the intersection of County Road 17 and Township Road 365;

Thence with the centerline of Township Road 365, South 88° 03' 24" East a distance of 198.09 feet to a railroad spike set;

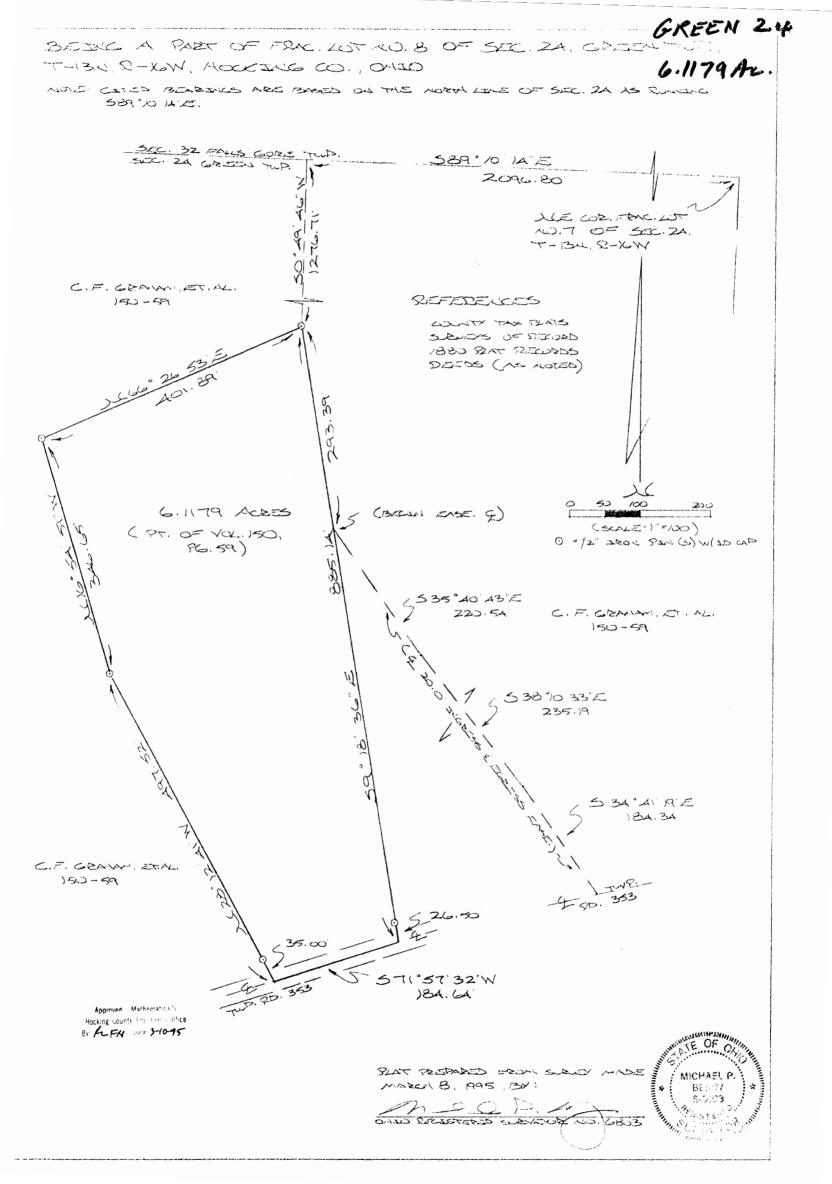
Thence leaving the centerline of said road, South 2° 32' 32" East, passing a 5/8" iron pin with I.D. cap set at 21.62 feet, going a total distance of 529.63 feet to the principal place of beginning, containing 5.4525 acres, more or less, subject to the right of way of County Road 17 and Township Road 365, and all easements of record.

The bearings used in the above description were derived from a previous survey and are for the determination of angles only.

The above description was prepared from a survey made on July 30, 1984, by William R. Shaw, Ohio Registered Surveyor No. 6650.

Approved - Mathematically Hocking County Auditor's Office Date 8-6-84

,ll [1]



DESCRIPTION OF SURVEY FOR MR. & MRS. JERRY DOWNS

Being a part of a tract of land last transferred in Vol. 150, Pg. 59, Hocking Co. Deed Records, situated in Frac. Lot No. 8 of Sec. 24, Green Twp., T-13N, R-16W, Hocking Co., Ohio, and being more particularly described as follows: Beginning, for reference, at a point on the north line of Sec. 24, said point being referenced by the NE corner of Frac. Lot No. 7 of said Sec. 24 which bears S 89° 10' 24" E a distance of 2096.80 ft.; Thence, S 0° 49' 46" W a distance of 1276.71 ft. to an iron pin set, said pin being the principal place of beginning for the tract herein described; Thence, with a new line, S 9° 18' 36" E, passing an iron pin set at 858.64 ft., going a total distance of 885.14 ft. to a point in the center of Two Rd No 252Twp. Rd. No. 353; Thence, with the center of said Twp. road, S 71° 57' 32" W a distance of 184.64 ft. to a point; Thence, leaving Twp. Rd. 353 and with a new line, N 28° 12' 41" W, passing an iron pin set at 35.00 ft., going a total distance of 497.52 ft. to an iron pin set; Thence N 16° 54' 51" W a distance of 346.65 ft. to an iron pin set; Thence N 66° 26' 53" E a distance of 401.89 ft. to the principal place of beginning, containing 6.1179 acres, more or less, and being subject to the right-of-way of Twp. Rd. No. 353 and all valid easements. Cited bearings are based on the north line of Sec. 24 as running S≈89° 10' 14" E. All iron pins described as being set are $1/2" \ge 30"$ with an attached plastic identification cap. The above description is the result of an actual survey made by Michael P. Berry, Ohio Registered Surveyor No. 6803, on March 8, 1995.

> Approved Mathematically Hocking County Engineers affice By A-FN Date 3-10-15

Michael P. Berry #6/803

EASEMENT DESCRIPTION

Being a 20.0 ft. wide easement for the purpose of ingress & egress across part of Frac. Lot No. 8 of Sec. 24, Green Twp., T-13N, R-16W, Hocking Co., Ohio. The centerline of said easement is described as follows: Beginning at a point on the east line of the previously described 6.1179 Ac. tract, said point being referenced by the NE corner of said tract which bears N 9° 18' 36" W a distance of 293.39 ft.;

Thence, with said easement centerline the following three (3) courses: 1) S 35° 40' 43" E a distance of 220.54 ft. to a point; 2) S 38° 10' 33" E a distance of 235.19 ft. to a point: 3) S 34° 41' 19" E a distance of 184.34 ft. to a point of termination

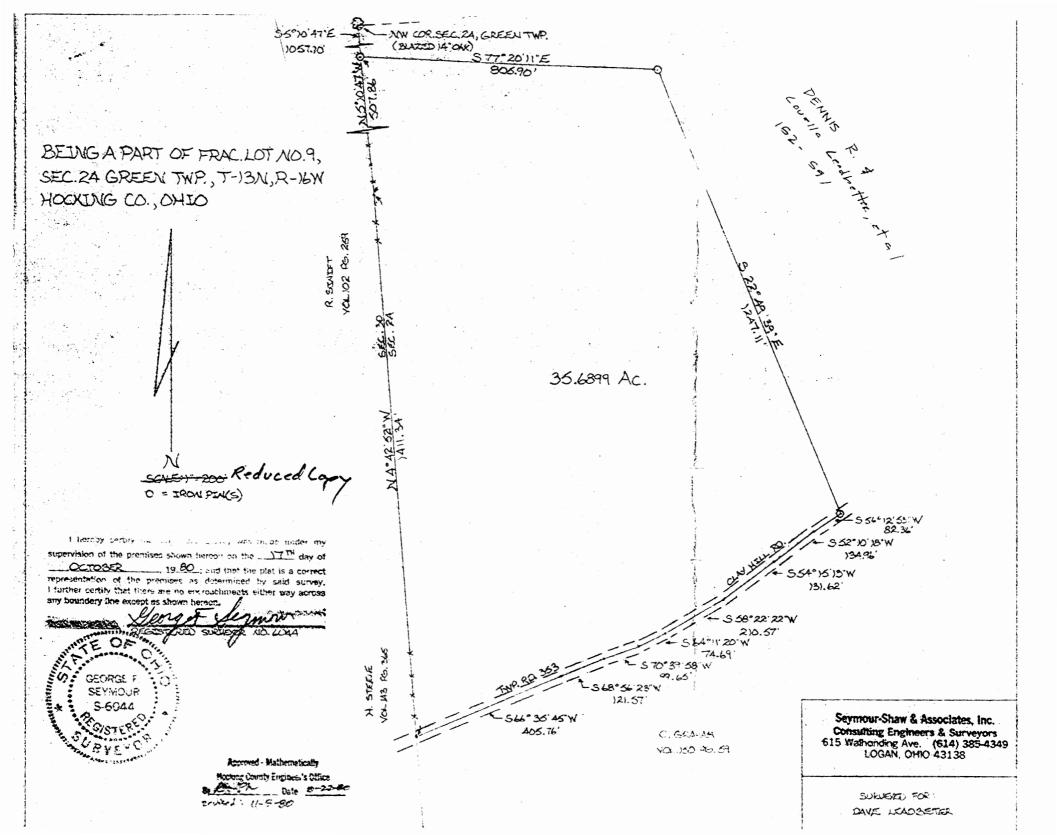
in the centerline of Twp. Rd. No. 353. The above description is the result of an actual survey made by Michael

P. Berry, Ohio Registered Surveyor No. 6803, on March 8, 1995.

Approved Mathematically Hocking County Engineer's office By fr. FN Vale 3-10-45

Michael P. Berry #6803

> N 31.32058 ハーシン Phone: 614/385-6150 GREEN TWP. HOCKING CO. OHID PART of Lot#4, in SEC. 24 24 - Co. Rond # 17 = Ruil Road Spike HIHAI M., OH, 98, 69 S 19.11, Walt 82.988 O = IRON P.N દે 1":300' 576' 52'10"N 244.28' **GEORGE F. SEYMOUR & ASSOCIATES** Engineering, Surveying & Mapping Service 1013 West Hunter Street N 0° 41 61 Logan, Ohio 43138 / Ensr Live of «Lot#4 Z 604 \$ 51, 25.10"W 249.72' ACRES Surveyed levera 1 31.32058 5 5 02 30" N 220.43' 5^{9.} 9-25-73 2009.80' SEC. # 24, TIJN, RIGN N 89-23 41"E S.E. CURNER OF Lot #4 IN 7.0 P.O. Box 26 1) Å . N 16:35 GF5'6210'17 18 Sec.



Concer Toop	
Sector	

Seymour-Shaw & Associates, Inc.

Consulting Engineers & Surveyors

WILLIAM R. SHAW. P.E. P.S. GEORGE F. SEYMOUR, P.S. PHONE 614 - 385-4349 615 WALHONDING AVE. LOGAN, OHIO 43138

Description of Survey for David Leadbetter

Being a part of Fractional Lot 9 situate in Section 24, T13N, R16W, Green Township, Hocking County, State of Ohio, and more particularly described as follows:

Beginning at a 5/8" iron pin set on the west line of Section 24, T13N, R16W, from which a 14 inch blazed oak tree found on the northwest corner of Section 24 bears North 5° 10' 47" West a distance of 1057.10 feet;

Thence leaving the west line of Section 24, South 77° 20' 11" East a distance of 805.90 feet to a 5/8" iron pin;

Thence South 22° 49' 39" East a distance of 1247.11 feet to a 5/8" iron pin set in the center of Township Road 353;

Thence with the center of said road the following eight courses:

(1)South 56° 12' 53" West a distance of 82.36 feet to a point,
(2)South 52° 10' 18" West a distance of 134.96 feet to a point,
(3)South 54° 15' 13" West a distance of 131.62 feet to a point,
(4)South 58° 22' 22" West a distance of 210.57 feet to a point,
(5)South 64° 11' 20" West a distance of 74.69 feet to a point,
(6)South 70° 39' 58" West a distance of 99.65 feet to a point,
(7)South 68° 56' 23" West a distance of 121.57 feet to a point, and
(8)South 66° 35' 45" West a distance of 405.76 feet to a point on

Thence with the west line of said section, North 4° 42' 52" West a distance of 1411.34 feet to a point;

Thence continuing with said west line, North 5° 10' 47" West a distance of 507.86 feet to the place of beginning, containing 35. 199 acres, more or less, subject to the right of way of Tourship Road 353.

The above described tract was surveyed by George F. Seymour, Ohio Registered Surveyor No. 6044, October 17, 1980.

internetically Cod's Aniny Line Units 11-5-80

GREEN 24 CERTIFICATION: WE HEREBY CERTIFY THAT THIS PLAT OF A WORTCAGE LOCATION SURVEY WAS PREPARED FROM ACTUAL FIELD MESSUREMENTS IN ACCORDANCE WITH CHAPTER 4733-38. OHO ADMINISTRATIME CODE, AND IS NOT A BOUNDARY SURVEY PURSUANT TO CHAPTER 4733-37 OF SAD CODE. 6899A SURVĚ PROFESSIONAL LAND SURVEYORS OIL WELL PERMITING LOTS & FARM SURVEYS MORTGAGE · · · · PART OF FRACTION LOT 9 Ð ø GEORGE SUB-DIVISIONS
 LAND PLANNING F. IN SECTION 24 SEYMOUR • CONSTRUCTION GEORGE F. SEYMOUR H GREEN TOWNSHIP, TI3N, ø S-6044 -1.0 OHIO PROFESSIONAL SURVEYOR NO. 6044 P.O. Box 524 Logon, Ohio 43138 ...s RIGW, HOCKING COUNTY 15 RECORDER'S OFFICE HOCKING DEED BOOK OR OFFICIAL RECORD 179 PAGE 434 ۵ 830 W. HUNTER ST. (740) 385-4349 ···· ¥ E OHIO SELLER: DAVID LEADBETTER DATE: 4-10-00 CERTIFIED TO CENTURY NATIONAL BANK BUYER: MATHEN & STEPHANIC NIHISER BY: G. F.S. ADDRESS: 1" = 100' 1012501 Y 100 \$ 35010. N.W. CORNER LEGEN D SEC. 24 GREEN TWP, (BLAZED 14"OAK) O= IRON PIN FOLNO D= 50*x30" I. PIN W/PLASTIC С I, P, CAP STAMPED "SEYMOUR & ASSOC" SET 12020 II in · = POINT 3 √ √ SEC L'EL KEFERENCES 005.00 DEEDS AS NOTED TAX MAPS PREVIOUS SURVEYS ç., BEARINGS DERIVED FROM EVIDENCE FOUND ON THE WEST LINE OF SEC. 24 AS BEARING N 5º10'474W AND AREFOR DEFERMINATION OF ANGLES ONLY 996.54' 7.68,64 Approved - Mathematically DAVID LEAD BETTER Hocking County Engineer's Office DALTON BY 11 tw DATE 4-17-00 129-431 20 \sim SUBDIVISION REGULATIONS WAIVED 6 BY 24 SEDATE 4-12-00 GARY P.O.B. 322.96' N61º 10'ZI'E Δ 1 P.O. 3. SELLER: DAVID LEADBEITER D.B. 179 - 434 PLAT FREPARED FROM SURVEY 3 MADE OCT 1980 & APRIL 2000 Ш 50. 20 PROFESSIONAL BULVEYON #6044 360, 39 n 364.00% PROPOSED 49 26.5 HOUSE LOCATION 022 2.6399 ACRES 28. 56 5 EXISTING. 556012'46"W HILL Rd. DSEPTIC 134.96 552°10 18"W 300) 131.62 RITA JO BOYLE D. R. 53-43,55 D.B. 150-59 11 354°15'13"W 40 132.71 .0 558°22'18"W TWP. F.Rd, 353

EXHIBIT "A"

Being a part of the tract of land that is now or formerly in the name of David Ledbetter, as recorded in Deed Book 179 at page 434, Hocking County Recorder's Office, said tract being part of Fraction Lot 9 in Section 24, T13N, R16W, Green Township, Hocking County, State of Ohio, and being more particularly described as follows:

Beginning, for reference, at a 14" Blazed Oak tree taken to be the northwest corner of Section 24, Green Township;

Thence along the west line of Section 24, South 05 degrees 10 minutes 47 seconds East a distance of 1,057.10 feet to an iron pin found;

Thence South 77 degrees 20 minutes 11 seconds East a distance of 805.90 feet to an iron pin found;

Thence South 22 degrees 49 minutes 39 seconds East a distance of 996.54 feet to a 5/8" X 30" iron pin with a plastic identification cap set on the grantor's east line, said iron pin being the principle place of beginning of the tract herein described;

Thence along the grantor's east line, South 22 degrees 49 minutes 39 seconds East a distance of 250.56 feet to an iron pin found in the center of Clay Hill Road, Township Road 353;

Thence along the center of Township Road 353, the following four courses:

- 1. South 56 degrees 12 minutes 46 seconds West a distance of 82.36 feet to a point;
- 2. South 52 degrees 10 minutes 18 seconds West a distance of 134.96 feet to a point;
- 3. South 54 degrees 15 minutes 13 seconds West a distance of 131.62 feet to a point, and,
- 4. South 58 degrees 22 minutes 18 seconds West a distance of 132.71 feet to a point;

Thence leaving the center of Township Road 353, North 00 degrees 00 minutes 00 seconds East passing through a $5/8" \times 30"$ iron pin with a plastic identification cap set at 16.64 feet, going a total distance of 380.70 feet to a $5/8" \times 30"$ iron pin with a plastic identification cap set;

Thence North 67 degrees 10 minutes 21 seconds East a distance of 322.96 feet to the principle place of beginning containing 2.6899 acres, more or less, and subject to the right-of-way of Township Road 353 and all easements of record.

All 5/8" X 30" iron pins with plastic identification caps set are stamped "Seymour & Associates".

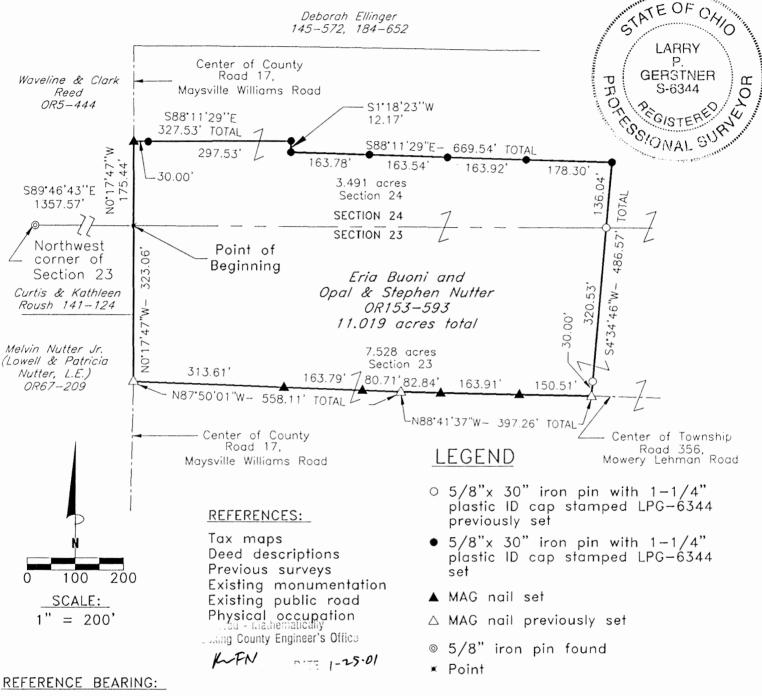
The bearings used in the above described tract were based on evidence found on the west line of Section 24 as bearing, North 05 degrees 10 minutes 47 seconds West and are for the determination of angles only.

The above described tract was surveyed by George F. Seymour, Ohio Professional Surveyor No. 6044, in October of 1980 and April of 2000.

Approved - Mathematically OPPRESIDE PEGULATIONS WAIVED Hocking County Engineer's Office FENDING HEALTH DEPT. APPROVAL 1th DATE 4-17-00 11Y 17 DATE 4-17-00 Existing driveway 15 approved 2.4 12/28/01 APPROVED LOGAN-HOCKING COUNTY HEALTH DEPT 4-17.00 KRM Date

614.385.434

Situated in Green Township, Hocking County, Ohio; being part of the North half of Section 23 and part of Fractional Lot 4 of Section 24, both of Township 13, Range 16.



North line of Section 23 as South 89 degrees 46 minutes 43 seconds East. Bearings are based upon an assumed meridian and are to denote angles only.

CERTIFICATION:

I hereby certify that an actual survey was made under my supervision of the premises shown hereon on the 8th day of January, 2001 and that the plat is a correct representation of the premises as described by said survey.

am

Registered Surveyor No. 6344

Survey by:

Larry P. Gerstner — Engineering and Surveying 9 East Second Street, Suite A, Logan, Ohio 43138 (740) 385-4260

SURVEY DESCRIPTION OF A 11.019 ACRE TRACT FOR OPAL NUTTER

Situated in Green Township, Hocking County, Ohio; being part of the North half of Section 23 and part of Fractional Lot 4 of Section 24, both of Township 13, Range 16; and being more particularly described as follows:

Commencing for reference at a 5/8" iron pin found at the Northwest corner of Section 23; thence with the North line of Section 23 South 89 degrees 46 minutes 43 seconds East a distance of 1357.57 feet to a point in the pavement of County Road 17, Maysville Williams Road, and being the point of **Beginning** of the tract of land to be described;

thence leaving the North line of Section 23, going into Section 24, and with the pavement of said County Road 17 North 0 degrees 17 minutes 47 seconds West a distance of 175.44 feet to a MAG nail set;

thence leaving the pavement of said County Road 17 South 88 degrees 11 minutes 29 seconds East a distance of 327.53 feet to a 5/8" iron pin set and passing a 5/8" iron pin set at a distance of 30.00 feet;

thence South 1 degree 18 minutes 23 seconds West a distance of 12.17 feet to a 5/8" iron pin set; thence South 88 degrees 11 minutes 29 seconds East a distance of 669.54 feet to a 5/8" iron pin set and passing 5/8" iron pins set at distances of 163.78 feet, 327.32 feet, and 491.24 feet;

thence South 4 degrees 34 minutes 46 seconds West a distance of 486.57 feet to a MAG nail previously set in the center of Township Road 356, Mowery Lehman Road, passing a 5/8" iron pin previously set on the North line of Section 23 at a distance of 136.04 feet and passing a 5/8" iron pin previously set at a distance of 456.57 feet;

thence with the center of said Township Road 356 the following two bearings and distances:

1) North 88 degrees 41 minutes 37 seconds West a distance of 397.26 feet to a MAG nail previously set and passing MAG nails set at distances of 150.51 feet and 314.42 feet;

2) North 87 degrees 50 minutes 01 second West a distance of 558.11 feet to a MAG nail previously set in the intersection of said County Road 17 and passing 5/8" iron pins set at distances of 80.71 feet and 244.50 feet;

thence leaving the center of said Township Road 356 and with the pavement of said County Road 17 North 0 degrees 17 minutes 47 seconds West a distance of 323.06 feet to the point of beginning, containing 11.019 acres more or less with 3.491 acres more or less being in Section 24 and 7.528 acres more or less being in Section 23, and subject to the public easements of said County Road 17 and Township Road 356 and any other public or private easements of record.

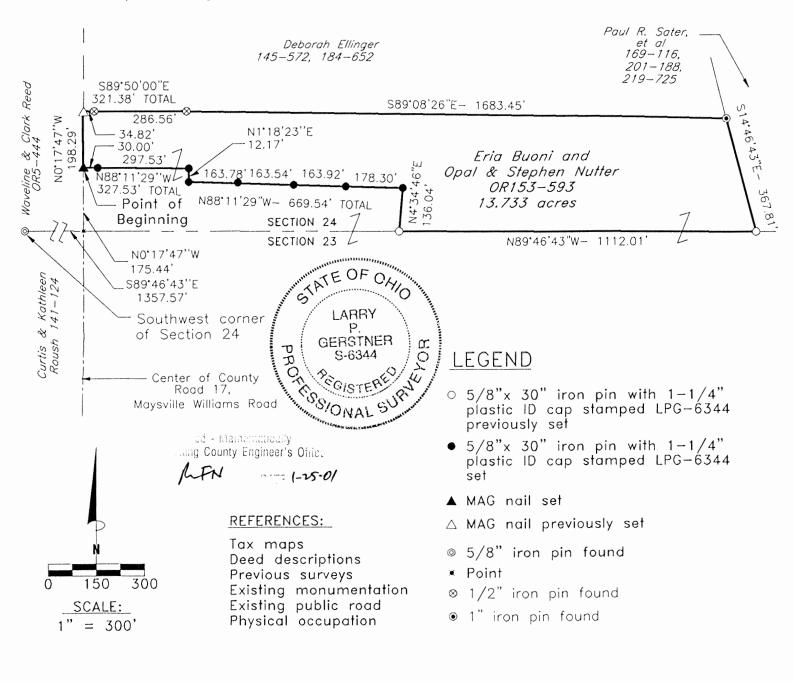
The above 11.019 acre survey is intended to describe part of the property belonging to Eria Buoni and Opal and Stephen Nutter, deed reference Volume OR153, Page 593, Hocking County Recorder's Office. This survey was based upon information obtained from tax maps, deed descriptions, previous surveys, existing monumentation, existing public roads, and physical occupation. The reference bearing for this survey is the North line of Section 23 as South 89 degrees 46 minutes 43 seconds East. Bearings are based upon an assumed meridian and are to denote angles only. All iron pins set by this survey or previously set are 5/8" by 30" and are capped by a 1-1/4" plastic identification cap stamped LPG-6344. The above described property was surveyed by Larry P. Gerstner, Ohio Registered Surveyor No. 6344, on January 8, 2001.



Tany P. Jeante vod - Mathem Lung County Engineer's Office

1-25.01

Survey by: Larry P. Gerstner - Engineering and Surveying 9 East Second Street, Suite A, Logan, Ohio 43138 385-4260 Situated in Green Township, Hocking County, Ohio; being part of Fractional Lot 4 of Section 24, Township 13, Range 16.



REFERENCE BEARING:

South line of Section 24 as South 89 degrees 46 minutes 43 seconds East. Bearings are based upon an assumed meridian and are to denote angles only.

CERTIFICATION:

I hereby certify that an actual survey was made under my supervision of the premises shown hereon on the 8th day of January, 2001 and that the plat is a correct representation of the premises as described by said survey.

No. 6344 Registered Surveyor

GREEN 24 13.733AC-

Survey by:

Larry P. Gerstner — Engineering and Surveying 9 East Second Street, Suite A, Logan, Ohio 43138 (740) 385—4260

SURVEY DESCRIPTION OF A 13.733 ACRE TRACT FOR OPAL NUTTER

Situated in Green Township, Hocking County, Ohio; being part of Fractional Lot 4 of Section 24, Township 13, Range 16; and being more particularly described as follows:

Commencing for reference at a 5/8" iron pin found at the Southwest corner of Section 24; thence with the South line of Section 24 South 89 degrees 46 minutes 43 seconds East a distance of 1357.57 feet to a point in the pavement of County Road 17, Maysville Williams Road; thence leaving the South line of Section 24 and with the pavement of said County Road 17 North 0 degrees 17 minutes 47 seconds West a distance of 175.44 feet to a MAG nail set and being the point of **Beginning** of the tract of land to be described;;

thence continuing with the pavement of said County Road 17 North 0 degrees 17 minutes 47 seconds West a distance of 198.29 feet to a MAG nail previously set;

thence leaving the pavement of said County Road 17 South 89 degrees 50 minutes 00 seconds East a distance of 321.38 feet to a $\frac{1}{2}$ " iron pin found and passing a $\frac{1}{2}$ " iron pin found at a distance of 34.82 feet;

thence South 89 degrees 08 minutes 26 seconds East a distance of 1683.45 feet to a 1" iron pin found;

thence South 14 degrees 46 minutes 43 seconds East a distance of 367.81 feet to a 5/8" iron pin previously set on the South line of Section 24;

thence with the South line of Section 24 North 89 degrees 46 minutes 43 seconds West a distance of 1112.01 feet to a 5/8" iron pin previously set;

thence leaving the South line of Section 24 North 4 degrees 34 minutes 46 seconds East a distance of 136.04 feet to a 5/8" iron pin set;

thence North 88 degrees 11 minutes 29 seconds West a distance of 669.54 feet to a 5/8" iron pin set and passing 5/8" iron pins set at distances of 178.30 feet, 342.22 feet and 505.76 feet;

thence North 1 degree 18 minutes 23 seconds East a distance of 12.17 feet to a 5/8" iron pin set; thence North 88 degrees 11 minutes 29 seconds West a distance of 327.53 feet to the point of beginning, passing a 5/8" iron pin set at a distance of 297.53 feet, containing 13.733 acres more or less, and subject to the public easement of said County Road 17 and any other public or private easements of record.

The above 13.733 acre survey is intended to describe part of the property belonging to Eria Buoni and Opal and Stephen Nutter, deed reference Volume OR153, Page 593, Hocking County Recorder's Office. This survey was based upon information obtained from tax maps, deed descriptions, previous surveys, existing monumentation, existing public roads, and physical occupation. The reference bearing for this survey is the South line of Section 24 as South 89 degrees 46 minutes 43 seconds East. Bearings are based upon an assumed meridian and are to denote angles only. All iron pins set by this survey or previously set are 5/8" by 30" and are capped by a 1-1/4" plastic identification cap stamped LPG-6344. The above described property was surveyed by Larry P. Gerstner, Ohio Registered Surveyor No. 6344, on January 8, 2001.



my P. Senter Liking County Engineer's Offic -= 1-25-01

Survey by: Larry P. Gerstner - Engineering and Surveying 9 East Second Street, Suite A, Logan, Ohio 43138 385-4260

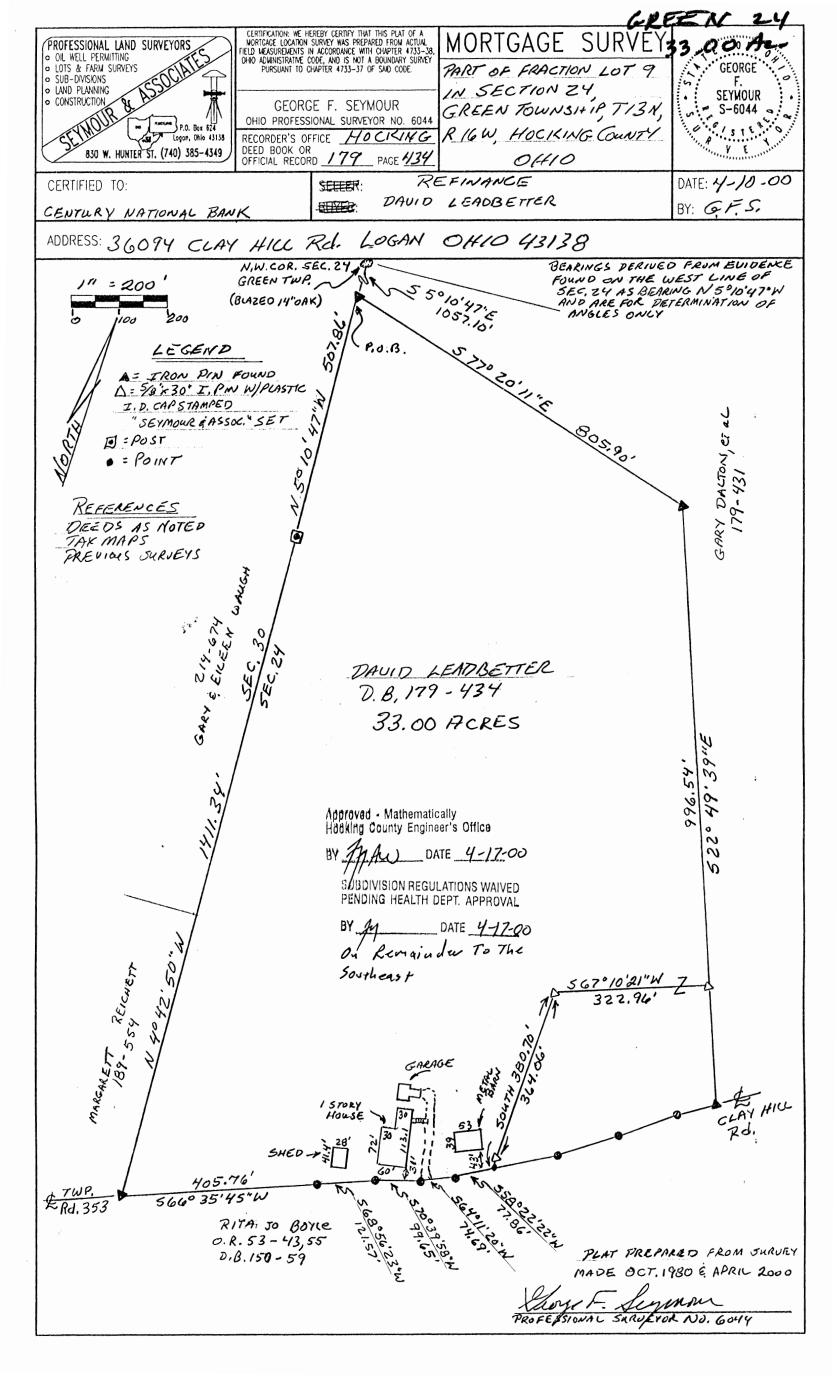


EXHIBIT "A"

Being a part of the tract of land that is now or formerly in the name of David Ledbetter, as recorded in Deed Book 179 at page 434, Hocking County Recorder's Office, said tract being part of Fraction Lot 9 in Section 24, T13N, R16W, Green Township, Hocking County, State of Ohio, and being more particularly described as follows:

Beginning at an iron pin found on the grantor's northwest corner, from which a 14" Blazed Oak tree taken to be the northwest corner of Section 24 bears, North 05 degrees 10 minutes 47 seconds West a distance of 1,057.10 feet;

Thence along the grantor's north line, South 77 degrees 20 minutes 11 seconds East a distance of 805.90 feet to an iron pin found on the grantor's northeast corner;

Thence along the grantor's east line, South 22 degrees 49 minutes 39 seconds East a distance of 996.54 feet to a 5/8" X 30" iron pin with a plastic identification cap set;

Thence leaving the grantor's east line, and with a new line through the grantor's land, South 67 degrees 10 minutes 21 seconds West a distance of 322.96 feet to a $5/8" \times 30"$ iron pin with a plastic identification cap set;

Thence continuing with a new line through the grantor's land, South 00 degrees 00 minutes 00 seconds West passing through a $5/8" \times 30"$ iron pin with a plastic identification cap set at 364.06 feet, going a total distance of 380.70 feet to a point in the center of Clay Hill Road, Township Road 353;

Thence along the center of Township Road 353, the following five courses:

- 1. South 58 degrees 22 minutes 22 seconds West a distance of 77.86 feet to a point;
- 2. South 64 degrees 11 minutes 20 seconds West a distance of 74.69 feet to a point;
- 3. South 70 degrees 39 minutes 58 seconds West a distance of 99.65 feet to a point;
- 4. South 68 degrees 56 minutes 23 seconds West a distance of 121.57 feet to a point, and;
- 5. South 66 degrees 35 minutes 45 seconds West a distance of 405.76 feet to an iron pin found on the grantor's southwest corner;

Thence along the grantor's west line, North 04 degrees 42 minutes 50 seconds West a distance of 1,411.34 feet to a fence post;

Thence continuing along the grantor's west line, North 05 degrees 10 minutes 47 seconds West a distance of 507.86 feet to the point of beginning containing 33.00 acres, more or less, and subject to the right-of-way of Township Road 353 and all easements of record.

All 5/8" X 30" iron pins with plastic identification caps set are stamped "Seymour & Associates".

The bearings used in the above described tract were based on evidence found on the west line of Section 24 as bearing, North 05 degrees 10 minutes 47 seconds West and are for the determination of angles only.

The above described tract was surveyed by George F. Seymour, Ohio Professional Surveyor No. 6044, in October of 1980 and April of 2000.

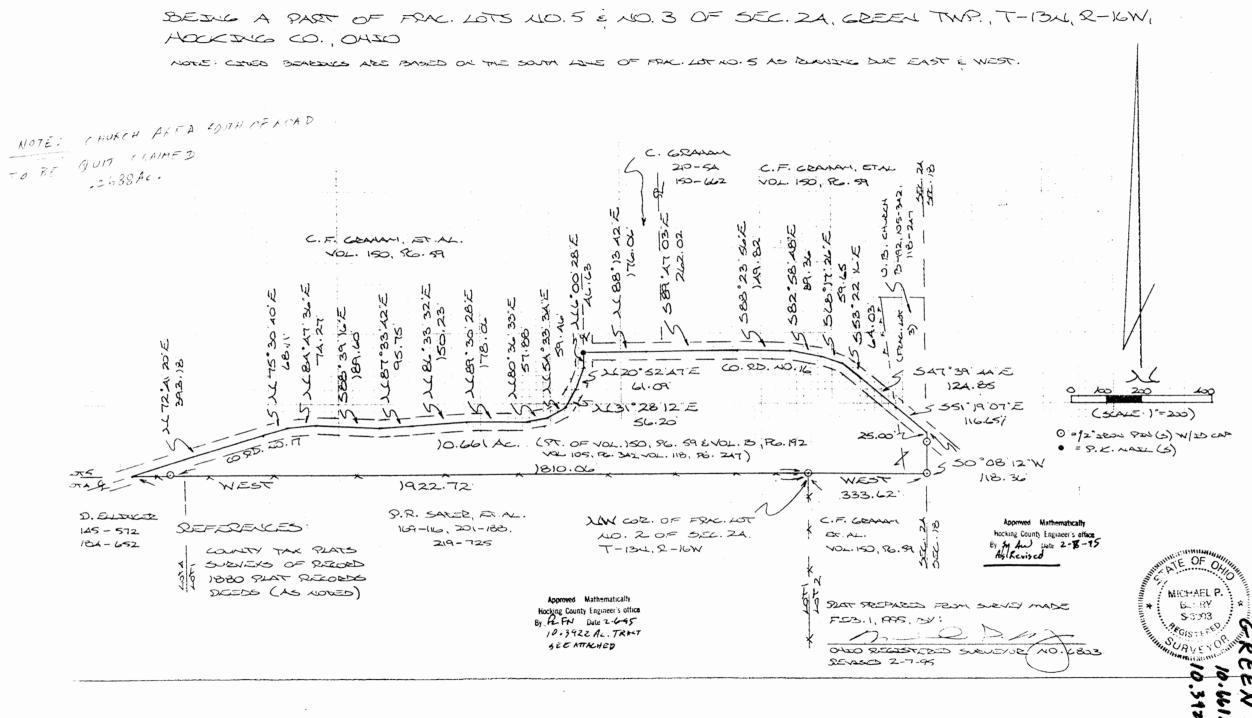
Approved - Mathematically Hocking County Engineer's Office

14.385.434

tu DATE 4-17-00

SUBDIVISION REGULATIONS WAIVED PENDING HEALTH DEPT. APPROVAL

BY ty DATE 4-17-00 On Remainder To The Goutheast



Being a part of tracts of land described in Vol. 150, Pg. 59, and Vol. "B" Pg. 192, Hocking Co. Deed Records, situated in Frac. Lots No. 5 & No. 3 of Sec. 24, Green Twp., T-13N, R-16W, Hocking Co., Ohio, and being more particularly described as follows:

Beginning at an iron pin set on the south line of Frac. Lot No. 5, said pin being the NW corner of Frac. Lot No. 2 of Sec. 24;

Thence, with said south line of Frac. Lot No. 5, West, passing an iron pin set at 1810.06 ft., going a total distance of 1922.72 ft. to a point in the center of Co. Rd. No. 17;

Thence, with the center of Co. Rd. No. 17 the following twelve (12) courses: 1) N 72[°]41' 20" E a distance of 393.18 ft. to a point; 2) N 75[°]30' 40" E a distance of 68.11 ft. to a point; 3) N 84[°]47' 36" E a distance of 74.27 ft. to a point; 4) S 88[°]39' 16" E a distance of 189.60 ft. to a point; 5) N 87[°]33' 42" E a distance of 95.75 ft. to a point; 6) N 86[°]33' 32" E a distance of 150.23 ft. to a point; 7) N 89[°]30' 28" E a distance of 178.06 ft. to a point; 8) N 80[°]36' 33" E a distance of 57.88 ft. to a point; 9) N 54[°]33' 34" E a distance of 59.46 ft. to a point; 10) N 31[°]28' 12" E a distance of 56.20 ft. to a point; 11) N 20[°]52' 47" E a distance of 61.09 ft. to a point; 12) N 6[°]00' 28" E a distance of 46.63 ft. to a P.K. nail set in the center of

Co. Rd. No. 16;

Thence, leaving Co. Rd. No. 17 and with the center of said Co. Rd. No. 16 the following eight (8) courses:

1) N 88[°]13' 42" E a distance of 176.06 ft. to a point;

2) S 89[°]47' 03" E a distance of 262.02 ft. to a point;

3) S 88°23' 56" E a distance of 149.82 ft. to a point;

4) S 82°58' 48" E a distance of 89.36 ft. to a point;

5) S $68^{\circ}17'$ 26" E a distance of 59.65 ft. to a point;

6) S 53'22' 16" E a distance of 64.03 ft. to a point;

7) S 47[°]39' 44" E a distance of 124.85 ft. to a point;

8) S 51°19" σ_7 " E a distance of 116.65 ft. to a point on the east line of Sec. 24;

Thence, leaving Co. Rd. No. 16 and with said east section line, S $0^{\circ}08'$ 12" W, passing an iron pin set at 25.00 ft., going a total distance of 118.36 ft. to an iron pin set on the north line of said Frac. Lot No. 2;

Thence, with said north line, West a distance of 336.62 ft. to the place of beginning, containing 10.661 acres, more or less, and being subject to the right-ofway of Co. Rd. No. 17, CO, RD. JO. 16, AND ALL VALLE EXCENTED.

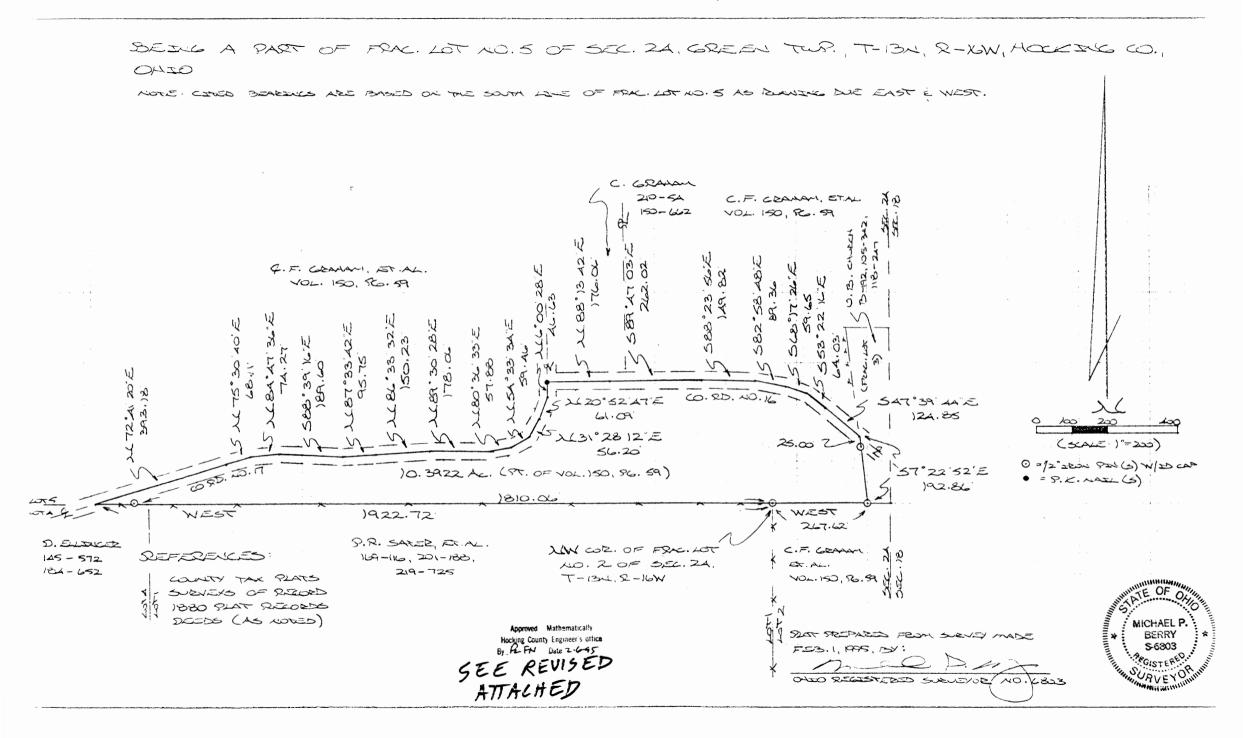
Cited bearings are based on the south line of Frac. Lot No. 5 as running due East & West.

All iron pins described as being set are $1/2" \ge 30"$ with an attached plastic identification cap.

The above description is the result of an actual survey made by Michael P. Berry, Ohio Registered Surveyor No. 6803, on February 1, 1995.

Approved Mathematically Hocking County Engineer's office By MTP Date 2-7-95

#6803 Michael P. Berry



Being a part of a tract of land last transferred in Vol. 150, Pg. 59, Hocking Co. Deed Records, situated in Frac. Lot No. 5 of Sec. 24, Green Twp., T-13N, R-16W, Hocking Co., Ohio, and being more particularly described as follows: Beginning at an iron pin set on the south line of Frac. Lot No. 5, said pin being the NW corner of Frac. Lot No. 2 of Sec. 24; Thence, with said south line of Frac. Lot No. 5, West, passing an iron pin set at 1810.06 ft., going a total distance of 1922.72 ft. to a point in the center of Co. Rd. No. 17; Thence, with the center of Co. Rd. No. 17 the following twelve (12) courses: 1) N 72 41' 20" E a distance of 393.18 ft. to a point; 2) N 75°30' 40" E a distance of 68.11 ft. to a point; 3) N 84 47' 36" E a distance of 74.27 ft. to a point; 4) S 88 39' 16" E a distance of 189.60 ft. to a point; 5) N 87[°]33' 42" E a distance of 95.75 ft. to a point; 6) N 86°33' 32" E a distance of 150.23 ft. to a point; 7) N 89 30' 28" E a distance of 178.06 ft. to a point; 8) N 80 36' 33" E a distance of 57.88 ft. to a point; 9) N 54³3' 34" E a distance of 59.46 ft. to a point; 10) N 31°28' 12" E a distance of 56.20 ft. to a point; 11) N 20 52' 47" E a distance of 61.09 ft. to a point; 12) N 6°00' 28" E a distance of 46.63 ft. to a p.k. nail set in the center of Co. Rd. No. 16; Thence, leaving Co. Rd. No. 17 and with the center of said Co. Rd. No. 16 the following seven (7) courses: 1) N 88 13' 42" E a distance of 176.06 ft. to a point; 2) S 89 47' 03" E a distance of 262.02 ft. to a point; 3) S 88°23' 56" E a distance of 149.82 ft. torappoint; 4) S 82°58' 48" E a distance of 89.36 ft. to a point; 5) S 68 17' 26" E a distance of 59.65 ft. to a point; 6) S 53 22' 16" E a distance of 64.03 ft. to a point; 7) S 47°39' 44" E a distance of 124.85 ft. to a point on the west line of Frac. Lot No. 3 of Sec. 24; Thence, leaving Co. Rd. No. 16 and with said west line of Frac. Lot No. 3, S 7° 22' 52" E, passing an iron pin set at 25.00 ft., going a total distance of 192.86 ft. to an iron pin set on the north line of said Frac. Lot No. 2; Thence, with said north line, Was a distance of 267.62 ft. to the place of beginning, containing 10.3922 acres, more or less, and being subject to the right-of-way of Co. Rd. No. 16, Co. Rd. No. 17, and all valid easements. Cited bearings are based on the south line of Frac. Lot No. 5 as running due East & West. All iron pins described as being set are 1/2" X 30" with an attached plastic identification cap. The above description is the result of an actual survey made by Michael P. Berry, Ohio Registered Surveyor No. 6803, on February 1, 1995.

Approved Mathematically working County Engineer's office CR-FN Date 2-6-75 SEE REVISED ATTACHED

Michael P. Berry #6803

APPROVED ING COUNTY ENGINEER'S OFFICE Lowell Notter Jr Sollout PHLOTA SEC24 & PHINN 20023 Green Twp. Hocking - Shio Survay by AW Seabrisht Logan Okio Oct 161970 Logan Okio Stomp 583-31'E 1363.57' SW Cor Lot 4 Joc 24 Lota 566 24 100 NWCor Sec 23 1.2 c31. Р.Е Greentwp SEABRIGHT, 43138 OHIO NORTH N 88-39 W 110 Iron Pin in LOGAN. 1P ALBERT W. Roots CorTree 141.05 53:30"11 NW145@23 0.01559 c 10+ 4-24 17 9592ac 00 0 NW'S Ser 23 10 0.97 47ac Total Enlargement NECor of Sollout ۰0 53 584°-52'E 264.04 032.09 231.95 IP 53.0.01 1 18. 583-31E 18.53 1363.57 0.959290 1.00 62-02 ,et 51.07 18. lear 26.47 Tila Dida COTA

ALBERT W. SEABRIGHT. P.E. 104 NORTH STREET LOGAN. OHIO 43138

Hrun 23+24 Tot . 97474. . Gult. .01554-.

LOWELL NUTTER, Jr. Pt. NW Sec. 23 and Pt. Lot 4, Sec. 24, Green Twp.

Being a part of the Northwest Quarter of Section 23 and also a part of Lot 4 of Section 24, Green Township, Tl3N, R16W, Hocking County and State of Ohio, and more particularly described as commencing at the northwest corner of said Section 23, marked by an iron pin driven through the roots of the stump of the section corner tree and presently witnessed by an 8-inch Beech tree North 56 degrees -30 minutes West 13.4 feet and a 20-inch Walnut tree South 4 degrees -50 minutes East 22.6 feet; thence at right angle with the west line of said Section 23, South 83 degrees - 31 minutes East 1363.57 feet to a point; thence North 6 degrees - 29 minutes East 30.44 feet to a point (situate said Lot 4) in the center line of the Maysville -Williams County Road for the place of beginning for the tract of land herein conveyed; thence South 61 degrees - 55 minutes West 155.58 feet to an iron pin and passing an iron pin at 37.00 feet and crossing the south line of said Lot 4 at 53.61 feet (the north corner of a tile building is 51.07 feet distant, and the west corner of a corn crib is 26.47 feet distant from first cited iron pin); thence North 88 degrees - 39 minutes West 141.05 feet to an iron pin; thence South 3 degrees - 53 minutes - 30 seconds West 131.77 feet to an iron pin/ change Houch BA degrees . 63 minutes Want 264.04 feels to gaid conter

ALBERT W. SEABRIGHT, P.E. 104 North Street Logan, Ohio 43138

Lowell Nutter, Jr.

line of the County Road, and passing an iron pin at 231.95 feet; thence North 6 degrees - 08 minutes - 45 seconds East 226.31 feet to the place of beginning and passing into said Lot 4 at 30.44 feet, containing 0.9747 acres, there being 0.0155 acres in said Lot 4 of Section 24, and 0.9592 acres in said Section 23, all more or less.

The description for the tract of land herein conveyed was prepared by Albert Seabright from survey made October 16, 1970.

> APPROVED HOMMING COUNTY ENGINEER'S OFFICE DATE ______

-2-

BEING A PART OF FRAC. LOT NO. 4 OF SEC. 24 AND A PART OF THE NW/A OF SEC. 23, GREEN TWP., T-13N, R-16W, MOCKING CO., OAIO NOTE: GETED BEARENGS ARE PAGED ON THE NORTH LENE OF SEC. 23 AS RUNNING S89"37 59"W.

D. ELLINCER YOL. 145. PG. 572 à. VOL.)BA PG.652 26 321.26 2189°36'24'E 10 12 34.82 (2.734 Ac., SEC. 24) 581 1 X を見たつ ã 408 R. 007 373. 2 0 3 C. C. • 0 FM P. . SW CORNER SEC. 24, GREEN TWP. SEC. 24 589.37.59 W ----SEC. 23 1357.53 NW CORNER SEC. 23, GEERI TWP. 9.699 Acres (TOTAL) C. ROUSH (PT. OF VOL. 113, PG. 612, VOL. 141, Pm. 124 E VOL. 131, PG. 738) (6.965 Ac., SEC. 23) R 3 9 -& TWE PD. NO. 35 AB R. Y MONKEY RUN FARMS. W VOL. 200, PG. 709 8 5 ñ W

0 50 100 200 SCALE: J" = 100' 0 = 1/2" SEON PSA(S) W/SD CAP = SEON PSA(F) = P.K. MASL (F) = P.K. MASL (F) * * * * * EXISTING FEALE

REFERENCES:

'n

COUNTY TAX PLATS SURVEYS OF RECORD 1880 PLAT RECORDS DEEDS (AS NOTED)

> Approved - Mathematically Hocking County Engineer's office By #11 Date 10-16-86

53.82 92.09 213 40. BD 2 2 30 N 13 VOL. TON X65°22'10'W 67.65 (4. 20.0 EASEMENT) 32

587° 24'53 WN

Q

6

NOL. 113, PG. 612 VOL. 131, PG. 612

I LEREBY DECLARE THAT THIS PLAT IS A TRUE AND ACCURATE REPRESENTATION OF THE PREMISES SHOWN ARREND AS DETERMINED BY AN ACTUAL SURVEY MADE UNDER MY DIRECT SUPERVISION ON THE JOT DAY OF OCTOBER, 1966.

, P. 65.

OUSD RECISTERED SURVEYER MA. 6803

(X161245E

80

°

N

43

Por

マ

0

2

ais

DESCRIPTION OF SURVEY FOR MR. LOWELL NUTTER

Being a part of a tract of land last transferred in Vol. 113, Pg. 612, and Vol. 131, Pg. 738, Hocking Co. Deed Records, situated in the NW¹₄ of Sec. 23 and in Frac. Lot No. 4 of Sec. 24, Green Twp., T-13N, R-16W, Hocking Co., Ohio, and being more particularly described as follows:

Beginning at the intersection of the north line of said Sec. 23 with the center of Co. Rd. No. 17 (Maysville-Williams Rd.) said beginning point being referenced by an iron pin found on the NW corner of Sec. 23 which bears S 89^o 37' 59" W a distance of 1357.53 ft.;

Thence, with the center of Co. Rd. No. 17, N 0° 52' 09" W a distance of 373.40 ft. to a point on the north line of the present grantor's property;

Thence, with the present grantor's north and east boundaries the following two (2) courses:

- N 89^o 36' 24" E, passing an iron pin set at 34.82 ft., going a total distance of 321.26 ft. to an iron pin set;
- S 0⁰ 08' 44" E, passing a point on the north line of Sec. 23 at 373.54 ft., going a total distance of 1448.63 ft. to an iron pin set;

Thence, with a new line, N 66° 26' 17" W a distance of 321.13 ft. to an iron pin set;

Thence, N 4^o 42' 12" E a distance of 264.48 ft. to an iron pin set; Thence, N 6^o 12' 45" E a distance of 92.09 ft. to an iron pin set;

Thence, S 87° 24' 53" W a distance of 53.82 ft. to a P.K. nail found in the center of Co. Rd. No. 17, said P.K. nail being the SE corner of a 1.977 acre tract described in Vol. 200, Pg. 709;

Thence, with the center of said Co. Rd. No. 17 the following two (2) courses:

- 1) N 0° 32' 27" E a distance of 251.56 ft. to a P.K. nail found;
- 2) N 0^o 52' 09" W a distance of 340.48 ft. to the place of beginning, containing 9.699 total acres, more or less, of which 2.734 acres lie in Sec. 24 and 6.965 acres lie in Sec. 23.

The above described tract is subject to the rights-of-way of Co. Rd. No. 17, Twp. Rd. No. 356, and all valid easements.

Cited bearings are based on the north line of Sec. 23 as running S 89° 37' 59" W. All iron pins described as being set are 1/2" X 30" with an attached plastic identification cap.

The above description is the result of an actual survey made by Michael P. Berry, Ohio Registered Surveyor No. 6803, on October 10, 1986.

Approved - Mathematically coking County Engineer's office Monto 10-16-86

\$6803

DESCRIPTION OF 20.0 FT. EASEMENT

Being a 20.0 ft. wipz easement for the purpose of ingress & egress across a portion of the premises last transferred in Vol. 113, Pg. 612, and Vol. 131, Pg. 738, situated in the NW¼ of Sec. 23, Green Twp., T-13N, R-16W. The centerline of said easement is described as follows:

Beginning at a point on the westerly boundary of the above described 9.699 acre tract, said point being referenced by the SW corner of said tract which bears S 4° 42' 12" W a distance of 32.91 ft.;

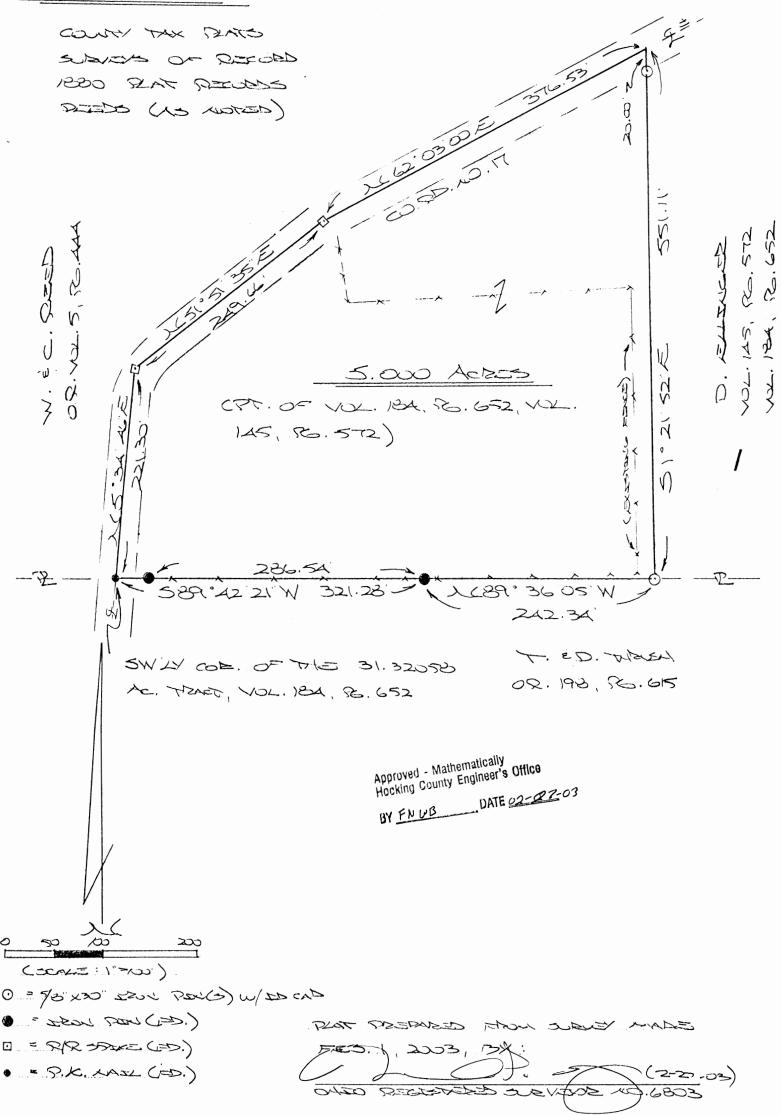
Thence, N 65° 22' 10" W a distance of 67.65 ft. to a point of termination in the center of Co. Rd. No. 17;

The above description is the result of an actual survey made by Michael P. Berry, Ohio Registered Surveyor No. 6803, on October 10, 1986.

1. 1 Se-#6893

5.000 Ac Green Sec 24 PART OF FRAC. LOT NO. A OF BEIC A SEC. DA, -1321, R-16W, MOCKIELS CD., OHTO GRIEEN ENTON CERES BEAZZNES Thereas 125 FINIS ON A an version ADE FOZ マイミ Lastenander 07 AUCHES OYY.

REFERENCES:



DESCRIPTION OF SURVEY FOR MR. & MRS. TERRY THRUSH

Being a part of the tract of land described in Vol. 145, Pg. 572, and Vol. 184, Pg. 652, Hocking Co. Deed Records, situated in Frac. Lot No. 4 of Sec. 24, Green Twp., T-13N, R-16W, Hocking Co., Ohio, and being more particularly described as follows:

Beginning at a P.K. nail found in the center of Co. Rd. 17, said nail being the southwesterly corner of the 31.32058 Ac. tract described in Vol. 184, Pg. 652;

Thence with the northwesterly boundary of said 31.32058 Ac. tract and along the approximate centerline of Co. Rd. No. 17 the following three (3) courses:

1) N 5 degrees 34' 46" E a distance of 221.30 ft. to a R/R spike found;

2) N 51 degrees 51' 35" E a distance of 249.66 ft. to a R/R spike found;

3) N 62 degrees 03' 00" E a distance of 376.53 ft. to a point;

Thence, with a new line, S 1 degree 21' 52" E, passing an iron pin set at 20.00 ft., going a total distance of 551.11 ft. to an iron pin set on the south line of the tract of which this survey is a part;

Thence with said south line the following two (2) courses:

1) N 89 degrees 36' 05" W a distance of 242.34 ft. to an iron pin found;

2) S 89 degrees 42' 21" W, passing an iron pin found at 286.54 ft., going a total distance of 321.28 ft. to the place of beginning, containing 5.000 acres, more or less, and being subject to the right-of-way of Co. Rd. No. 17 and all valid easements.

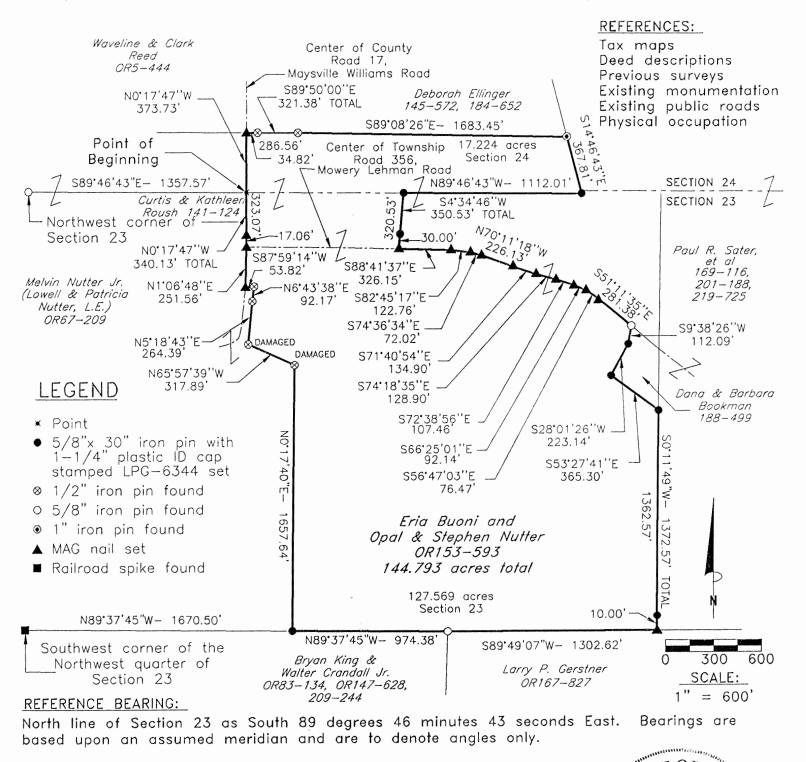
Cited bearings are based on a previous survey and are for the determination of angles only. All iron pins described as being set are 5/8" X 30" with an attached plastic identification

cap.

The above description is the result of an actual survey made by Michael P. Berry, Ohio Registered Surveyor No. 6803, on Feb. 1 2003.

Approved - Mathematically Hocking County Engineer's Office	A04.	(2-27-03)
BY FNUP DATE 02-27	Michael P Kerry /	#6803

Situated in Green Township, Hocking County, Ohio; being part of the North half of Section 23 and part of Fractional Lot 4 of Section 24, both of Township 13, Range 16.



LEKTIFICATION: I hereby certify that an actual survey was made under my supervision of the premises soown hereon on the 27th day of November 2000 and that the state hereon on the 27th day of November, 2000 and thatentakealplat is a correct representation of $\overline{\mathbf{U}}$ α act MAN DATE 12-7-00 Registered Larry P. Gerstner - Engineering and Surveying Survey by: 9 East Second Street, Suite A, Logan, Ohio 43138 (740) 385-4260

thence North 0 degrees 17 minutes 40 seconds East a distance of 1657.64 feet to a damaged $\frac{1}{2}$ " iron pin found;

thence North 65 degrees 57 minutes 39 seconds West a distance of 317.89 feet to a damaged $\frac{1}{2}$ " iron pin found;

thence North 5 degrees 18 minutes 43 seconds East a distance of 264.39 feet to a ¹/₂" iron pin found; thence North 6 degrees 43 minutes 38 seconds East a distance of 92.17 feet to a ¹/₂" iron pin found; thence South 87 degrees 59 minutes 14 seconds West a distance of 53.82 feet to a MAG nail set in the pavement of said County Road 17;

thence with the pavement of said County Road 17 the following two bearings and distances:

1) North 1 degree 06 minutes 48 seconds East a distance of 251.56 feet to a MAG nail set;

2) North 0 degrees 17 minutes 47 seconds West a distance of 340.13 feet to the point of beginning, passing a MAG nail set at the intersection of said Township Road 356 at a distance of 17.06 feet, containing 144.793 acres more or less with 17.224 acres more or less being in Section 24 and 127.569 acres more or less being in Section 23, and subject to the public easements of said County Road 17 and Township Road 356 and any other public or private easements of record.

The above 144.793 acre survey is intended to describe part of the property belonging to Eria Buoni and Opal and Stephen Nutter, deed reference Volume OR153, Page 593, Hocking County Recorder's Office. This survey was based upon information obtained from tax maps, deed descriptions, previous surveys, existing monumentation, existing public roads, and physical occupation. The reference bearing for this survey is the North line of Section 23 as South 89 degrees 46 minutes 43 seconds East. Bearings are based upon an assumed meridian and are to denote angles only. All iron pins set by this survey are 5/8" by 30" and are capped by a 1-1/4" plastic identification cap stamped LPG-6344. The above described property was surveyed by Larry P. Gerstner, Ohio Registered Surveyor No. 6344, on November 27, 2000.

Jood - Mathematically Joking County Engineer's Office

AU_____ DATE___ 12-7-00

Jany P. Senter



Survey by: Larry P. Gerstner - Engineering and Surveying 9 East Second Street, Suite A, Logan, Ohio 43138 385-4260

SURVEY DESCRIPTION OF A 144.793 ACRE TRACT FOR OPAL NUTTER

Situated in Green Township, Hocking County, Ohio; being part of the North half of Section 23 and part of Fractional Lot 4 of Section 24, both of Township 13, Range 16; and being more particularly described as follows:

Commencing for reference at a 5/8" iron pin found at the Northwest corner of Section 23; thence with the North line of Section 23 South 89 degrees 46 minutes 43 seconds East a distance of 1357.57 feet to a point in the pavement of County Road 17, Maysville Williams Road, and being the point of **Beginning** of the tract of land to be described;

thence leaving the North line of Section 23, going into Section 24, and with the pavement of said County Road 17 North 0 degrees 17 minutes 47 seconds West a distance of 373.73 feet to a MAG nail set;

thence leaving the pavement of said County Road 17 South 89 degrees 50 minutes 00 seconds East a distance of 321.38 feet to a $\frac{1}{2}$ " iron pin found and passing a $\frac{1}{2}$ " iron pin found at a distance of 34.82 feet;

thence South 89 degrees 08 minutes 26 seconds East a distance of 1683.45 feet to a 1" iron pin found;

thence South 14 degrees 46 minutes 43 seconds East a distance of 367.81 feet to a 5/8" iron pin set on the North line of Section 23;

thence with the North line of Section 23 North 89 degrees 46 minutes 43 seconds West a distance of 1112.01 feet to a 5/8" iron pin set;

thence leaving the North line of Section 23 and going into Section 23 South 4 degrees 34 minutes 46 seconds West a distance of 350.53 feet to a MAG nail set in the center of Township Road 356, Mowery Lehman Road, and passing a 5/8" iron pin set at a distance of 320.53 feet;

thence with the center of said Township Road 356 the following 10 bearings and distances:

1) South 88 degrees 41 minutes 37 seconds East a distance of 326.15 feet to a MAG nail set;

2) South 82 degrees 45 minutes 17 seconds East a distance of 122.76 feet to a MAG nail set;

3) South 74 degrees 36 minutes 34 seconds East a distance of 72.02 feet to a MAG nail set;

- 4) South 70 degrees 11 minutes 18 seconds East a distance of 226.13 feet to a MAG nail set;
- 5) South 71 degrees 40 minutes 54 seconds East a distance of 134.90 feet to a MAG nail set;

6) South 74 degrees 18 minutes 35 seconds East a distance of 128.90 feet to a MAG nail set;

7) South 72 degrees 38 minutes 56 seconds East a distance of 107.46 feet to a MAG nail set;

8) South 66 degrees 25 minutes 01 second East a distance of 92.14 feet to a MAG nail set;

9) South 56 degrees 47 minutes 03 seconds East a distance of 76.47 feet to a MAG nail set;

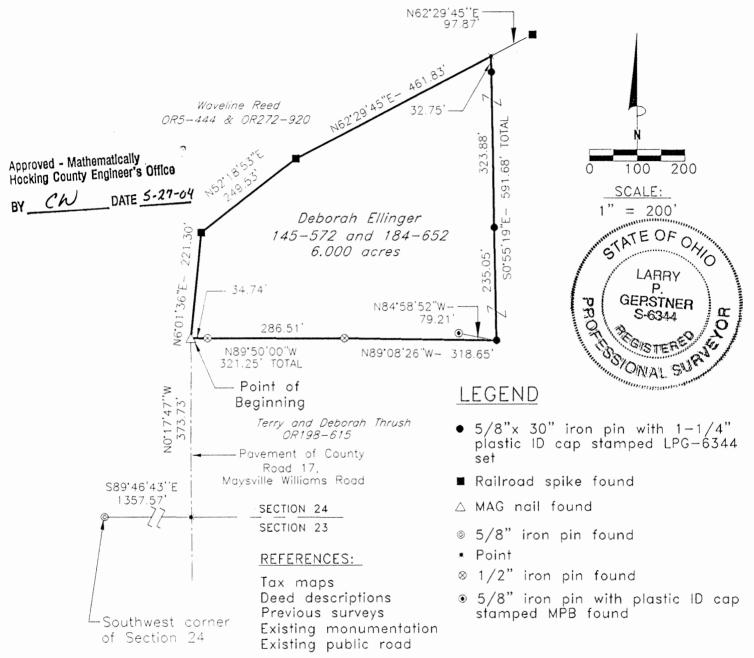
10) South 51 degrees 11 minutes 35 seconds East a distance of 281.38 feet to a 5/8" iron pin found; thence leaving the center of said Township Road 356 South 9 degrees 38 minutes 26 seconds West a distance of 112.09 feet to a 5/8" iron pin set;

thence South 28 degrees 01 minute 26 seconds West a distance of 223.14 feet to a 5/8" iron pin set; thence South 53 degrees 27 minutes 41 seconds East a distance of 365.30 feet to a 5/8" iron pin set; thence South 0 degrees 11 minutes 49 seconds West a distance of 1372.57 feet to a MAG nail set and passing a 5/8" iron pin set at a distance of 1362.57 feet;

thence South 89 degrees 49 minutes 07 seconds West a distance of 1302.62 feet to a 5/8" iron pin found;

thence North 89 degrees 37 minutes 45 seconds West a distance of 974.38 feet to a 5/8" iron pin set, from which a railroad spike found at the Southwest corner of the Northwest quarter of Section 23 bears North 89 degrees 37 minutes 45 seconds West at a distance of 1670.50 feet;

Situated in Green Township, Hocking County, Ohio; being part of Fractional Lot 4 of Section 24, Township 13, Range 16.



REFERENCE BEARING:

South line of Section 24 as South 89 degrees 46 minutes 43 seconds East. Bearings are based upon an assumed meridian and are to denote angles only.

CERTIFICATION:

I hereby certify that an actual survey was made under my supervision of the premises shown hereon on the 24th day of May, 2004 and that the plat is a correct representation of the premises as described by said survey.

am No. 6344 Registere Surveyor

Survey by:

Larry P. Gerstner - Engineering and Surveying 9 East Second Street, Suite A, Logan, Ohio 43138 (740) 385-4260

SURVEY DESCRIPTION OF A 6.000 ACRE TRACT FOR DEBORAH THRUSH

Situated in Green Township, Hocking County, Ohio; being part of Fractional Lot 4 of Section 24, Township 13, Range 16; and being more particularly described as follows:

Commencing for reference at a 5/8" iron pin found at the Southwest corner of Section 24; thence with the South line of Section 24 South 89 degrees 46 minutes 43 seconds East a distance of 1357.57 feet to a point in the pavement of County Road 17, Maysville Williams Road; thence leaving the South line of Section 24 and with the pavement of said County Road 17 North 0 degrees 17 minutes 47 seconds West a distance of 373.73 feet to a MAG nail found and being the point of **Beginning** of the tract of land to be described;

thence continuing with the pavement of said County Road 17 the following three bearings and distances:

1) North 6 degrees 01 minute 36 seconds East a distance of 221.30 feet to a Railroad spike found;

2) North 52 degrees 18 minutes 53 seconds East a distance of 249.53 feet to a Railroad spike found;
3) North 62 degrees 29 minutes 45 seconds East a distance of 461.83 feet to a point from which

a Railroad spike found bears North 62 degrees 29 minutes 45 seconds East at a distance of 97.87 feet; thence leaving the pavement of said County Road 17 South 0 degrees 55 minutes 19 seconds East

a distance of 591.68 feet to a 5/8" iron pin set, passing 5/8" iron pins set at distances of 32.75 feet and 356.63 feet and from which a 5/8" iron pin with 1-1/4" plastic ID cap stamped MPB found bears North 84 degrees 58 minutes 52 seconds West at a distance of 79.21 feet;

thence North 89 degrees 08 minutes 26 seconds West a distance of 318.65 feet to a $\frac{1}{2}$ " iron pin found;

thence North 89 degrees 50 minutes 00 seconds West a distance of 321.25 feet to the point of beginning, passing a ¹/₂" iron pin found at a distance of 286.51 feet, containing 6.000 acres more or less, and subject to the public easement of said County Road 17 and any other public or private easements of record.

The above 6.000 acre survey is intended to describe part of the property belonging to Deborah Ellinger, deed reference Volume 145, Page 572, and Volume 184, Page 652, both of the Hocking County Recorder's Office. This survey was based upon information obtained from tax maps, deed descriptions, previous surveys, existing monumentation, and an existing public road. The reference bearing for this survey is the South line of Section 24 as South 89 degrees 46 minutes 43 seconds East. Bearings are based upon an assumed meridian and are to denote angles only. All iron pins set by this survey are 5/8" by 30" and are capped by a 1-1/4" plastic identification cap stamped LPG-6344. The above described property was surveyed by Larry P. Gerstner, Ohio Registered Surveyor No. 6344, on May 24, 2004.

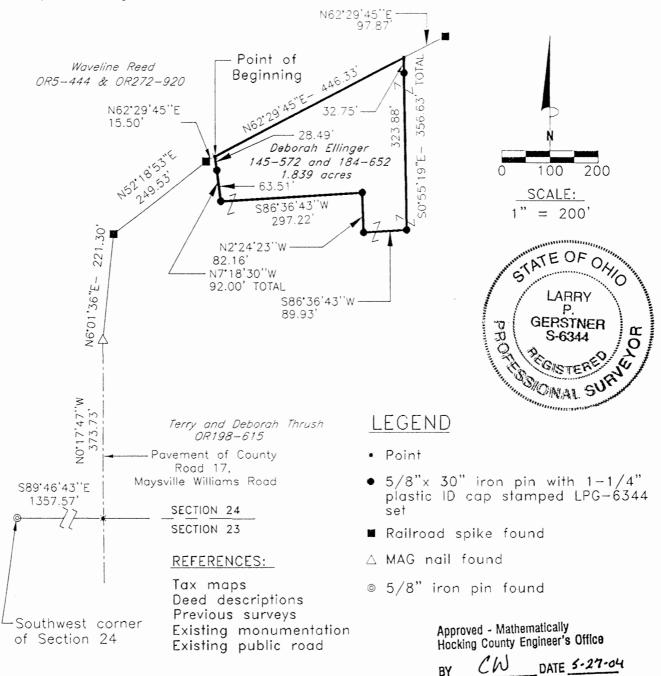


Lawy P. Dasta

Approved - Mathematically Hocking County Engineer's Office BY ______ DATE <u>5-27-04</u>

Survey by: Larry P. Gerstner - Engineering and Surveying 9 East Second Street, Suite A, Logan, Ohio 43138 385-4260

Situated in Green Township, Hocking County, Ohio; being part of Fractional Lot 4 of Section 24, Township 13, Range 16.



REFERENCE BEARING:

South line of Section 24 as South 89 degrees 46 minutes 43 seconds East. Bearings are based upon an assumed meridian and are to denote angles only.

CERTIFICATION:

I hereby certify that an actual survey was made under my supervision of the premises shown hereon on the 24th day of May, 2004 and that the plat is a correct representation of the premises as described by said survey.

au No. 6344 Registere uŕveyor

Survey by:

Larry P. Gerstner - Engineering and Surveying 9 East Second Street, Suite A, Logan, Ohio 43138 (740) 385-4260

SURVEY DESCRIPTION OF A 1.839 ACRE TRACT FOR DEBORAH THRUSH

Situated in Green Township, Hocking County, Ohio; being part of Fractional Lot 4 of Section 24, Township 13, Range 16; and being more particularly described as follows:

Commencing for reference at a 5/8" iron pin found at the Southwest corner of Section 24; thence with the South line of Section 24 South 89 degrees 46 minutes 43 seconds East a distance of 1357.57 feet to a point in the pavement of County Road 17, Maysville Williams Road; thence leaving the South line of Section 24 and with the pavement of said County Road 17 the following four bearings and distances:

1) North 0 degrees 17 minutes 47 seconds West a distance of 373.73 feet to a MAG nail found;

2) North 6 degrees 01 minute 36 seconds East a distance of 221.30 feet to a Railroad spike found;

3) North 52 degrees 18 minutes 53 seconds East a distance of 249.53 feet to a Railroad spike found;

4) North 62 degrees 29 minutes 45 seconds East a distance of 15.50 feet to a point and being the point of **Beginning** of the tract of land to be described;

thence continuing with the pavement of said County Road 17 North 62 degrees 29 minutes 45 seconds East a distance of 446.33 feet to a point from which a Railroad spike found bears North 62 degrees 29 minutes 45 seconds East at a distance of 97.87 feet;

thence leaving the pavement of said County Road 17 South 0 degrees 55 minutes 19 seconds East a distance of 356.63 feet to a 5/8" iron pin set and passing a 5/8" iron pin set at a distance of 32.75 feet; thence South 86 degrees 36 minutes 43 seconds West a distance of 89.93 feet to a 5/8" iron pin set; thence North 2 degrees 24 minutes 23 seconds West a distance of 82.16 feet to a 5/8" iron pin set; thence South 86 degrees 36 minutes 43 seconds West a distance of 297.22 feet to a 5/8" iron pin

set;

thence North 7 degrees 18 minutes 30 seconds West a distance of 92.00 feet to the point of beginning, passing a 5/8" iron pin set at a distance of 63.51 feet, containing 1.839 acres more or less, and subject to the public easement of said County Road 17 and any other public or private easements of record.

The above 1.839 acre survey is intended to describe part of the property belonging to Deborah Ellinger, deed reference Volume 145, Page 572, and Volume 184, Page 652, both of the Hocking County Recorder's Office. This survey was based upon information obtained from tax maps, deed descriptions, previous surveys, existing monumentation, and an existing public road. The reference bearing for this survey is the South line of Section 24 as South 89 degrees 46 minutes 43 seconds East. Bearings are based upon an assumed meridian and are to denote angles only. All iron pins set by this survey are 5/8" by 30" and are capped by a 1-1/4" plastic identification cap stamped LPG-6344. The above described property was surveyed by Larry P. Gerstner, Ohio Registered Surveyor No. 6344, on May 24, 2004.



Lauy P. Lestry

Approved - Mathematically Hocking County Engineer's Office

DATE 5-27-04 (h)

Survey by: Larry P. Gerstner - Engineering and Surveying 9 East Second Street, Suite A, Logan, Ohio 43138 385-4260

GREEN TOT. 2-95264A **GEORGE F. SEYMOUR & ASSOCIATES** Fee 24 2. 463 Phone: 614/385-615 463 P.O. Box 26 Engineering, Surveying & Mapping Service 1013 West Hunter Street Logan, Ohio 43138 N 83º 39' NORTH LINE LOT NO. Y & MAYSVILLE WILLAMS ROAD CO. Rd. # 17 274.58 Lot 4 SEC. 24 2.46355 N.M. 4 SEC. 23 . 48909 TOTAL 2. 95264 AFRES = 100 IRON PIN los. y E 1363.571 PART OF Lot No.4 IN Sec. 24 N 6°29'A 30.44 RARTIOS the MN 4 of Sec. 23 88 39 8 141.05 TISN , RIGH , GREEN TWP. Hacking Co. , OHIO SURVEYED by Heorge F. Seymour Dec. 3, 1973 5-6044 APPROVED HOCKING COUNTY ENGINEERS OFFICE LOGAN, OHIO 43138 DEC 4 1973. JE

P.O. Box 26

GEORGE F. SEYMOUR & ASSOCIATES Engineering, Surveying & Mapping Service 1013 West Hunter Street Logan, Ohio 43138

Phone: 61.4/385-6150

Being a part of the Northwest Quarter of Section 23 and also a part of Lot 4 of Section 24, Tl3N, Rl6W, Green Township, Hocking County, Ohio, and more particularly described as follows:

Beginning, for reference, at the Northwest corner of said Section 23. T13N, R16W, marked by an iron pin driven through the roots of the stump of the section corner tree and presently witnessed by an 8 inch beech tree North 56°30" West 13.4 feet and a 20 inch walnut tree South 4°50' East 22.6 feet: thence at right angle with the West line of said Section 23, South 83°311 East 1363.57 feet to a point; thence North 6°29' East 30.44 feet to a point, situated in Lot 4 of Section 24 in the center line of County Road No. 17 also said point being the Northwest corner of a .97 acre tract as recorded in Volume 131 at page 736 Hocking County Recorders Office, for the place of beginning for the tract of land herein conveyed; thence with the center of said County Road No. 17 North 5022'05" East 343.65 feet to a point on the North line of Lot No. 4: thence leaving said road and with said North line North 83⁰39'16" West 274.58 feet to a post; thence leaving said North line, South 9[°]47'35" West crossing the Section Line into Section No. 23 at 373.96 feet and going a total distance of 602.08 feet to an iron pin; thence South 83°28'25" East 54.55 feet to an iron pin; thence North 3°53'30" East passing an iron pin at 25.70 feet said pin being the Southwest corner of a .9747 acre tract as recorded in Volume 131 at page 736, Hocking County Recorders Office, and going a total distance of 157.47 feet to an iron pin at the Northwest corner of said .9747 acre tract; thence with the North line of said .9747 acre tract the following two courses: South 88°39' East 141.05 feet to an iron pin, and North 61°55' East crossing the Section line into Section No. 24 at 101.97 feet and passing and iron pin at 118,58 feet and going a total distance of 155.58 feet to the place of beginning, containing 2.46355 acres in Section 24 and .48909 acre in Section 23 making a total of 2.95264 acres more or less, and subject to all legal highways.

The above described tract was surveyed by George F. Seymour, Registered Surveyor No. 6044, December 3, 1973.

rge F Seymour

Registered Surveyor No. 6044

APPROVED HOCKING COUNTY ENGINEERS OFFICE LOGAN, OHIO 43138

DEC 4 1973 5.0

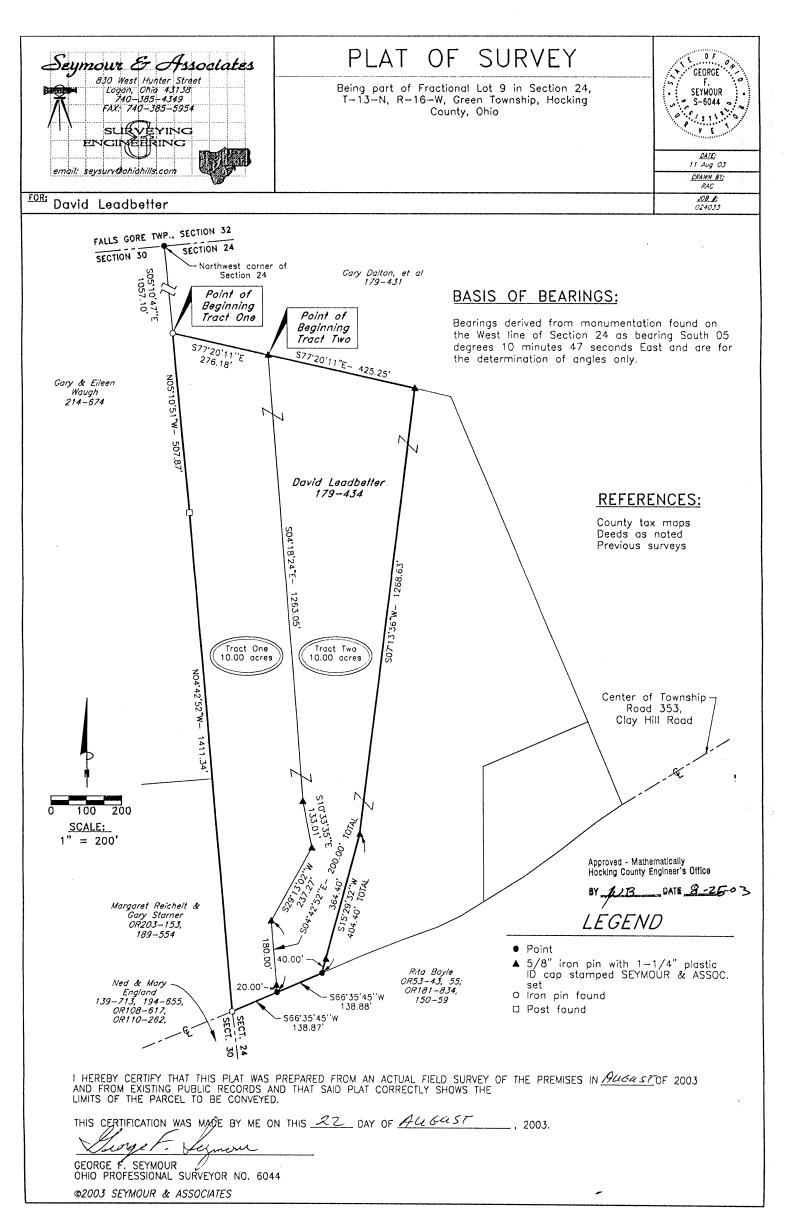


EXHIBIT "A" TRACT I – 10.00 ACRES

Being a part of the tract of land that is now or formerly in the name of David Ledbetter, as recorded in Deed Book 179 at page 434, Hocking County Recorder's Office, said tract being part of Fraction Lot 9 in Section 24, T13N, R16W, Green Township, Hocking County, State of Ohio, and being more particularly described as follows:

Beginning at a 5/8" iron pin found on the West line of Section 24, and the Grantor's Northwest corner, from which a point taken to be the Northwest corner of Section 24 bears, North 05 degrees 10 minutes 51 seconds West a distance of 1,057.10 feet;

Thence leaving the West line of Section 24, and along the Grantor's North line, South 77 degrees 20 minutes 11 seconds East a distance of 276.18 feet to a 5/8" X 30" iron pin with a plastic identification cap set;

Thence leaving the Grantor's North line, South 04 degrees 18 minutes 24 seconds East a distance of 1,263.05 feet to a 5/8" X 30" iron pin with a plastic identification cap set;

Thence South 10 degrees 33 minutes 35 seconds East a distance of 133.01 feet to a 5/8" X 30" iron pin with a plastic identification cap set;

Thence South 29 degrees 13 minutes 02 seconds West a distance of 237.27 feet to a 5/8" X 30" iron pin with a plastic identification cap set;

Thence South 04 degrees 42 minutes 52 seconds East, passing through a 5/8" X 30" iron pin with a plastic identification cap set at 180.00 feet, going a total distance of 200.00 feet to a point in the center of Clay Hill Road (Township Road 353);

Thence along the centerline of Clay Hill Road (Township Road 353), South 66 degrees 35 minutes 45 seconds West a distance of 138.87 feet to a 5/8" iron pin found on the Grantor's Southwest corner and the West line of Section 24;

Thence leaving the center of said road, and along the Grantor's West line, and the West line of Section 24, North 04 degrees 42 minutes 52 seconds West a distance of 1,411.34 feet to a post found;

Thence continuing along the Grantor's West line, and the West line of Section 24, North 05 degrees 10 minutes 51 seconds West a distance of 507.87 feet to the point of beginning containing 10.00 acres, more or less, and subject to the right-of-way of Clay Hill Road (Township Road 353) and all easements of record.

All 5/8" X 30" iron pins with plastic identification caps set are stamped "Seymour & Associates".

The bearings used in the above described tract were derived from monumentation found on the west line of Section 24 as bearing, South 05 degrees 10 minutes 47 seconds East and are for the determination of angles only.

The above described tract was surveyed by George F. Seymour, Ohio Professional Surveyor No. 6044, in August of 2003.

OF \cap 6 * GEORGE F 2-22-03 SEYMOUR George/F. Seymour, P.S. 6044 Date S-6044 SSIONAL SU SS/ONAL SUR Approved - Mathematically Hocking County Engineer's Office DATE 8-25-03 BYWB

Seymour & Associates 830 W. Hunter St. Logan, Ohio 43138

EXHIBIT "A" TRACT II – 10.00 ACRES

Being a part of the tract of land that is now or formerly in the name of David Ledbetter, as recorded in Deed Book 179 at page 434, Hocking County Recorder's Office, said tract being part of Fraction Lot 9 in Section 24, T13N, R16W, Green Township, Hocking County, State of Ohio, and being more particularly described as follows:

Beginning for reference at a point taken to be the Northwest corner of Section 24, T13N, R16W;

Thence along the West line of Section 24, South 05 degrees 10 minutes 47 seconds East a distance of 1,057.10 feet to a 5/8" iron pin found on the Grantor's Northwest corner;

Thence along the Grantor's North line, South 77 degrees 20 minutes 11 seconds East a distance of 276.18 feet to a 5/8" X 30" iron pin with a plastic identification cap set, said pin being the principle place of beginning of the tract herein described;

Thence continuing along the Grantor's North line, South 77 degrees 20 minutes 11 seconds East a distance of 425.25 feet to a 5/8" X 30" iron pin with a plastic identification cap set;

Thence leaving the Grantor's North line, South 07 degrees 13 minutes 36 seconds West a distance of 1,268.63 feet to a $5/8" \times 30"$ iron pin with a plastic identification cap set;

Thence South 15 degrees 29 minutes 32 seconds West, passing through a 5/8" X 30" iron pin with a plastic identification cap set at 364.40 feet, going a total distance of 404.40 feet to a point in the center Clay Hill Road (Township Road 353);

Thence along the centerline of Clay Hill Road (Township Road 353), South 66 degrees 35 minutes 45 seconds West a distance of 138.88 feet to a point;

Thence leaving the center of said road, North 04 degrees 42 minutes 52 seconds West, passing through a $5/8" \times 30"$ iron pin with a plastic identification cap set at 20.00 feet, going a total distance of 200.00 feet to a $5/8" \times 30"$ iron pin with a plastic identification cap set;

Thence North 29 degrees 13 minutes 02 seconds East a distance of 237.27 feet to a 5/8" X 30" iron pin with a plastic identification cap set;

Thence North 10 degrees 33 minutes 35 seconds West a distance of 133.01 feet to a 5/8" X 30" iron pin with a plastic identification cap set;

Thence North 04 degrees 18 minutes 24 seconds West a distance of 1,263.05 feet to the principle place of beginning containing 10.00 acres, more or less, and subject to the right-of-way of Clay Hill Road (Township 353) and all easements of record.

All 5/8" X 30" iron pins with plastic identification caps set are stamped "Seymour & Associates".

The bearings used in the above described tract were derived from monumentation found on the west line of Section 24 as bearing, South 05 degrees 10 minutes 47 seconds East and are for the determination of angles only.

The above described tract was surveyed by George F. Seymour, Ohio Professional Surveyor No. 6044, in August of 2003.

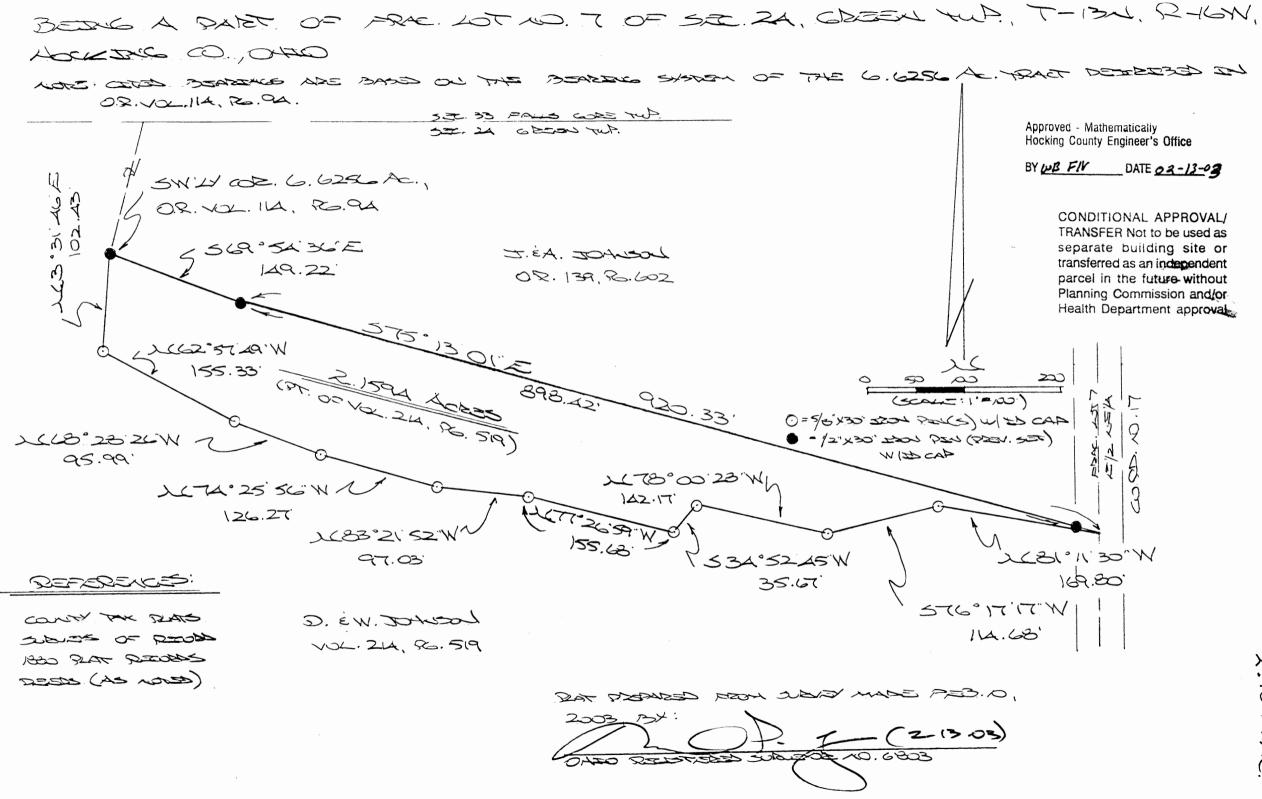
George F. Seymour, P.S. 6044

* GEON SEYMC S-6044 D, RG/STERED, K S'ONAL SURVIC

22-03 Date

Approved - Mathematically Hocking County Engineer's Office

BY WB DATE 08-25-03



2.1594 Ac.

0

DESCRIPTION OF SURVEY FOR MR. & MRS. JERRY JOHNSON

Being a part of the tract of land described in Vol. 214, Pg. 519, Hocking Co. Deed Records, situated in Frac. Lot No. 7 of Sec. 24, Green Twp., T-13N, R-16W, Hocking Co., Ohio, and being more particularly described as follows:

Beginning at an iron pin previously set on the southwesterly corner of the 6.6256 Ac. tract described in O. R. Vol. 139, Pg. 602;

Thence with the southerly boundary of said 6.6256 Ac. tract the following two (2) courses:

1) S 69 degrees 54' 36' E a distance of 149.22 ft. to an iron pin previously set;

2) S 75 degrees 13' 01" E, passing an iron pin previously set at 898.42 ft., going a total distance of 920.33 ft. to a point on the east line of Frac. Lot No. 7, said point being within the right-of-way of Co. Rd. No. 17;

Thence with new lines the following ten (10) courses:

1) N 81 degrees 11' 30" W a distance of 169.80 ft. to an iron pin set;

2) S 76 degrees 17' 17" W a distance of 114.68 ft. to an iron pin set;

3) N 78 degrees 00' 28" W a distance of 142.17 ft. to an iron pin set;

4) S 34 degrees 52' 45" W a distance of 35.67 ft. to an iron pin set;

5) N 77 degrees 26' 59" W a distance of 155.68 ft. to an iron pin set;

6) N 83 degrees 21' 52" W a distance of 97.08 ft. to an iron pin set;

7) N 74 degrees 25' 56" W a distance of 126.27 ft. to an iron pin set;

8) N 68 degrees 28' 26" W a distance of 95.99 ft. to an iron pin set;

9) N 62 degrees 57' 49" W a distance of 155.33 ft. to an iron pin set;

10) N 3 degrees 31' 46" E a distance of 102.43 ft. to the place of beginning, containing 2.1594 acres, more or less, and being subject to the right-of-way of Co. Rd. No. 17 and all valid easements.

Cited bearings are based on the bearing system of the 6.6256 Ac. tract described in O. R. Vol. 139, Pg. 602.

All iron pins described as being set are $5/8" \times 30"$ with an attached plastic identification cap.

The above description is the result of an actual survey made by Michael P. Berry, Ohio Registered Surveyor No. 6803, on Feb. 10, 2003.

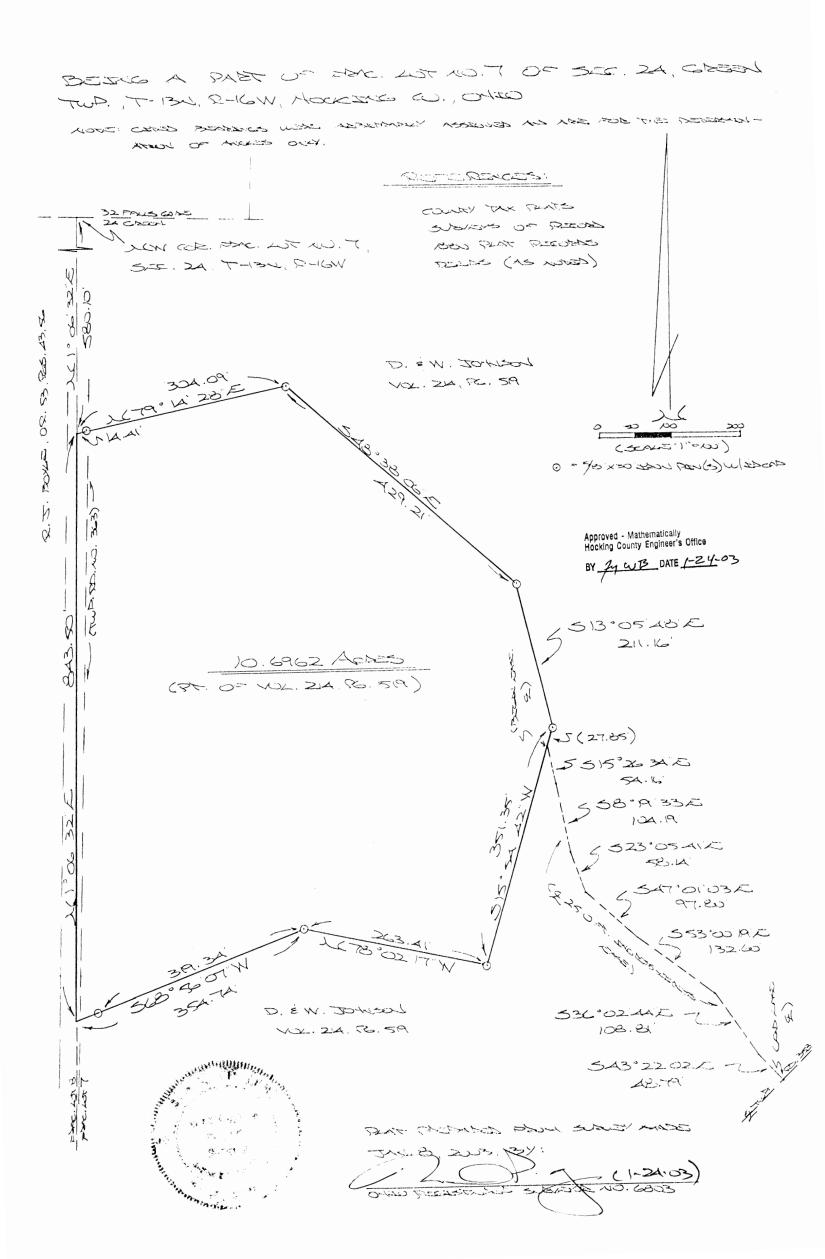
Approved - Mathematically Hocking County Engineer's Office

BY WB FN DATE 02-13-03

CONDITIONAL APPROVAL/ TRANSFER Not to be used as separate building site or transferred as an independent parcel in the future without Planning Commission, and/or Health Department approval

#ð803 Michael P. Berry

Green Ser. 24 10.6962 Ac



DESCRIPTION OF SURVEY FOR MR. & MRS. DONALD JOHNSON

Being a part of the tract of land described in Vol. 214, Pg. 519, Hocking Co. Deed Records, situated in Frac. Lot No. 7 of Sec. 24, Green Twp., T-13N, R-16W, Hocking Co., Ohio and being more particularly described as follows:

Beginning at a point on the west line of Frac. Lot No. 7, said point being referenced by the NW corner of said lot which bears N 1 degree 06' 32" E a distance of 580.10 ft.;

Thence leaving said west line and with new lines the following six (6) courses:

1) N 79 degrees 14' 28" E, passing an iron pin set at 14.41 ft., going a total distance of 304.09 ft. to an iron pin set;

2) S 48 degrees 38' 06" E a distance of 429.21 ft. to an iron pin set;

3) S 13 degrees 05' 48" E a distance of 211.16 ft. to an iron pin set;

4) S 15 degrees 54' 42" W a distance of 351.35 ft. to an iron pin set;

5) N 78 degrees 02' 17" W a distance of 263.41 ft. to an iron pin set;

6) S 68 degrees 56' 07" W, passing an iron pin set at 319.34 ft., going a total

distance of 354.74 ft. to a point on the west line of Frac. Lot No. 7;

Thence with said west line and within the right-of-way of Twp. Rd. No. 363, N 1 degree 06' 32" E a distance of 843.50 ft. to the place of beginning, containing 10.6962 acres, more or less, and being subject to the right-of-way of Twp. Rd. No. 363 and all valid easements.

Cited bearings were arbitrarily assigned and are for the determination of angles only.

All iron pins described as being set are $5/8" \times 30"$ with an attached plastic identification cap.

The above description is the result of an actual survey made by Michael P. Berry, Ohio Registered Surveyor No. 6803, on Jan. 8, 2003.

Approved - Mathematically Hocking County Engineer's Office

WB DATE (1-24-03

Michael P. Berry #6803



DESCRIPTION OF 25.0 FT. WIDE EASEMENTS

Being a 25.0 ft. wide easement for the purpose of ingress and egress across part of the tract of land described in Vol. 214, Pg. 519, situated in Frac. Lot No. 7 of Sec. 24, Green Twp., T-13N, R-16W, Hocking Co., Ohio. The centerline of said easement is described as follows:

Beginning at a point in the center of a private roadway from which the NW corner of said Frac. Lot No. 4 bears the following five (5) courses:

1) N 15 degrees 54' 42" E a distance of 27.85 ft.;

2) N 13 degrees 05' 48" W a distance of 211.16 ft.;

3) N 48 degrees 38' 06" W a distance of 429.09 ft.;

4) S 79 degrees 14' 28" W a distance of 304.09 ft.;

5) N 1 degree 06' 32" E a distance of 580.10 ft.;

Thence with the center of said private roadway the following seven (7) courses:

1) S 15 degrees 26' 34" E a distance of 54.16 ft. to a point;

2) S 8 degrees 19' 33" E a distance of 104.19 ft. to a point;

3) S 23 degrees 05' 41" E a distance of 58.14 ft. to a point;

4) S 47 degrees 01' 03" E a distance of 97.80 ft. to a point;

5) S 53 degrees 00' 19" E a distance of 132.60 ft. to a point;

6) S 36 degrees 02' 44" E a distance of 108.81 ft. to a point;

7) S 43 degrees 22' 02" E a distance of 48.79 ft. to a point of termination in the center of Twp. Rd. No. 353.

The above description is the result of an actual survey made by Michael P. Berry, Ohio Registered Surveyor No. 6803, on Jan. 8, 2003.

Approved - Mathematically Hocking County Engineer's Office

BY JAWB DATE 1-2403

Michael P. Berry #6803



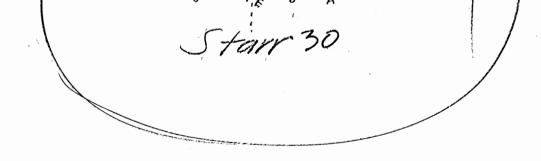
Surveys See 24. TP. 13. R. 16. Creen

State

A M Z

o stone

ş



Noces to surveys in Sec 24. TP. 13, R. 16. Survey Beening at A a Hic 24 " dia SII.W 2+2 ft 1/ B Woak 30" dia N32 W 12/2 ft B.ook 24 NSIE 12/2 pt 12. E Walnut 6 S 518 81. pt C Hie 20 N 4:16 W 41+2 ft D Buch 24. dia S 502 8 65+3 pt H Hie 18 22 W 20-9 Lyword 7" \$ 21, W, 10, 2 ft rain 421. W Sentity the preging is a true discription of The Surry mode by me Eth Shaw duft Surger Munch 25" 1894 H. M. Mckay SHCOO Begining at A a stone locus s" 19291 302W 292 pr vair 42 W B SW Con House N2828 462 pt 68. C locus s' sorte 9-2 1 D locus 9" W. yim E stone an distances one writer in ft lots contains from and to Baing part of let 4 I centify the foregoing to Be a true flat and disscription of Survey made By me april 9. 1900 Eth Show S.H.c. the preging lots Where Surveyed By order of anepiline Boy and Should how Bur platted in Section 24 of Starr T.P. Eph Shand SHCOO FROM RECORD OF SURVEYS BOOK #1 PAGE #24+#2 HOCKING COUNTY ENGINEERS OFFICE

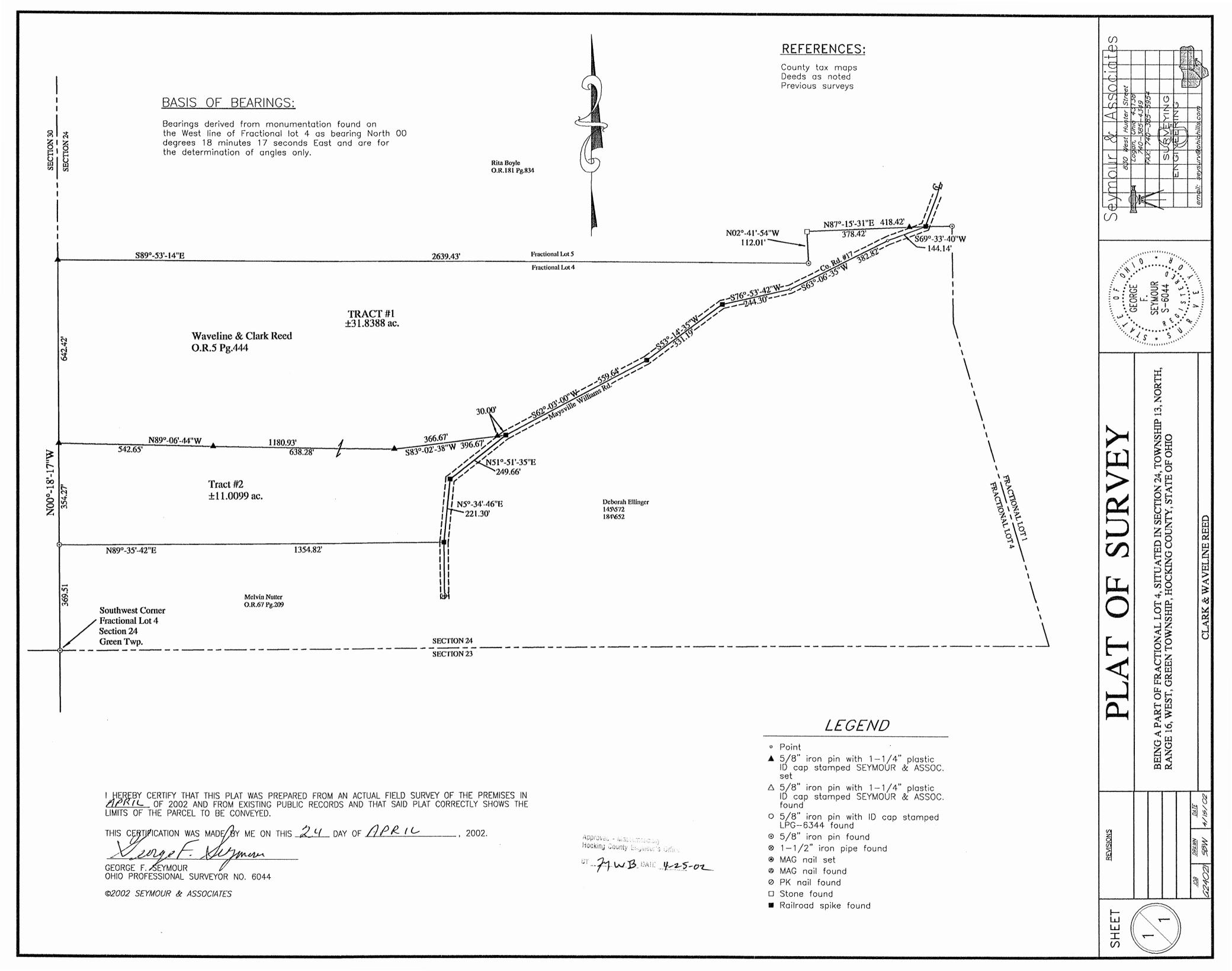


EXHIBIT "A" TRACT I – 31.8388 ACRES

Being a part of the tract of land that is now or formerly in the name of Clark and Waveline Reed, as recorded in Official Record 5 at page 444, Hocking County Recorder's Office, said tract being part of Fractional Lot 4 in Section 24, T13N, R16W, Green Township, Hocking County, State of Ohio, and being more particularly described as follows:

Beginning for reference at a 5/8" iron pin found on the Southwest corner of Fractional Lot 4;

Thence along the West line of Fractional Lot 4, and the West line of Section 24, North 00 degrees 18 minutes 17 seconds West a distance of 723.78 feet to a 5/8" X 30" iron pin with a plastic identification cap set said pin being the principle place of beginning of the tract herein described;

Thence continuing North along the West line of Section 24, and the West line of Fractional Lot 4, North 00 degrees 18 minutes 17 seconds West a distance of 642.42 feet to a 5/8" X 30" iron pin with a plastic identification cap set on the Northwest corner of Fractional Lot 4;

Thence leaving the West line of Section 24, and along the North line of Fractional Lot 4, South 89 degrees 53 minutes 14 seconds East a distance of 2,639.43 feet to a 5/8" iron pin found;

Thence North 02 degrees 41 minutes 54 seconds West a distance of 112.01 feet to a stone found;

Thence North 87 degrees 15 minutes 31 seconds East passing through a 5/8" X 30" iron pin with a plastic identification cap set at 378.42 feet, going a total distance of 418.42 feet to a Railroad Spike found in the center of Maysville Williams Road, County Road 17;

Thence along the centerline of County Road 17, the following five courses:

- 1. South 69 degrees 33 minutes 40 seconds West a distance of 144.14 feet to a point;
- 2. South 63 degrees 06 minutes 35 seconds West a distance of 382.82 feet to a point;
- 3. South 76 degrees 53 minutes 42 seconds West a distance of 244.30 feet to a Railroad Spike found;
- 4. South 53 degrees 14 minutes 35 seconds West a distance of 331.19 feet to a Railroad Spike found, and;
- 5. South 62 degrees 03 minutes 00 seconds West a distance of 559.64 feet to a Railroad Spike found;

Thence leaving the centerline of said road, and with a new line through the Grantor's land, South 83 degrees 02 minutes 38 seconds West passing through a $5/8" \times 30"$ iron pin with a plastic identification cap set at 30.00 feet, going a total distance of 396.67 feet to a $5/8" \times 30"$ fron pin with a plastic identification cap set;

Thence North 89 degrees 06 minutes 44 seconds West passing through a 5/8" iron pin found at 638.28 feet, going a total distance of 1,180.94 feet to a $5/8" \times 30"$ iron pin with a plastic identification cap set to the principle place of beginning containing 31.8388 acres, more or less, and subject to the right-of-way of County Road 17 and all easements of record.

All 5/8" X 30" iron pins with plastic identification caps set are stamped "Seymour & Associates".

The bearings used in the above described tract were based on monumentation found on the West line of Fractional Lot 4 as bearing, North 00 degrees 18 minutes 17 seconds East and are for the determination of angles only.

The above described tract was surveyed by George F. Seymour, Ohio Professional Surveyor No. 6044, in April of 2002.

Approved - Mathematically Hocking County Engineer's Office

MuB DATE 425-02

Seymour & Associates 830 W. Hunter St. Logan, Ohio 43138

EXHIBIT "A" TRACT II – 11.0099 ACRES

Being a part of the tract of land that is now or formerly in the name of Clark and Waveline Reed, as recorded in Official Record 5 at page 444, Hocking County Recorder's Office, said tract being part of Fractional Lot 4 in Section 24, T13N, R16W, Green Township, Hocking County, State of Ohio, and being more particularly described as follows:

Beginning for reference at a 5/8" iron pin found on the Southwest corner of Fractional Lot 4;

Thence along the West line of Fractional Lot 4, and the West line of Section 24, North 00 degrees 18 minutes 17 seconds West a distance of 369.51 feet to a 5/8" iron pin found said pin being the principle place of beginning of the tract herein described;

Thence leaving the West line of Section 24, and along the Grantor's South line, North 89 degrees 35 minutes 42 seconds East a distance of 1,354.82 feet to a Railroad Spike found in the center of Maysville Williams Road, County Road 17;

Thence North 05 degrees 34 minutes 46 seconds East a distance of 221.30 feet to a Railroad Spike found;

Thence North 51 degrees 51 minutes 35 seconds East a distance of 249.66 feet to a Railroad Spike found;

Thence leaving the centerline of said road, and with a new line through the Grantor's land, South 83 degrees 02 minutes 38 seconds West passing through a $5/8" \times 30"$ iron pin with a plastic identification cap set at 30.00 feet, going a total distance of 396.67 feet to a $5/8" \times 30"$ iron pin with a plastic identification cap set;

Thence North 89 degrees 06 minutes 44 seconds West passing through a $5/8" \times 30"$ iron pin with a plastic identification cap set at 638.28 feet, going a total distance of 1,180.93 feet to a $5/8" \times 30"$ iron pin with a plastic identification cap set on the West line of Section 24 and the West line of Fractional Lot 4;

Thence along said West line, South 00 degrees 18 minutes 17 seconds East a distance of 354.27 feet to the principle place of beginning containing 11.0099 acres, more or less, and subject to the right-of-way of County Road 17 and all easements of record.

All 5/8" X 30" iron pins with plastic identification caps set are stamped "Seymour & Associates".

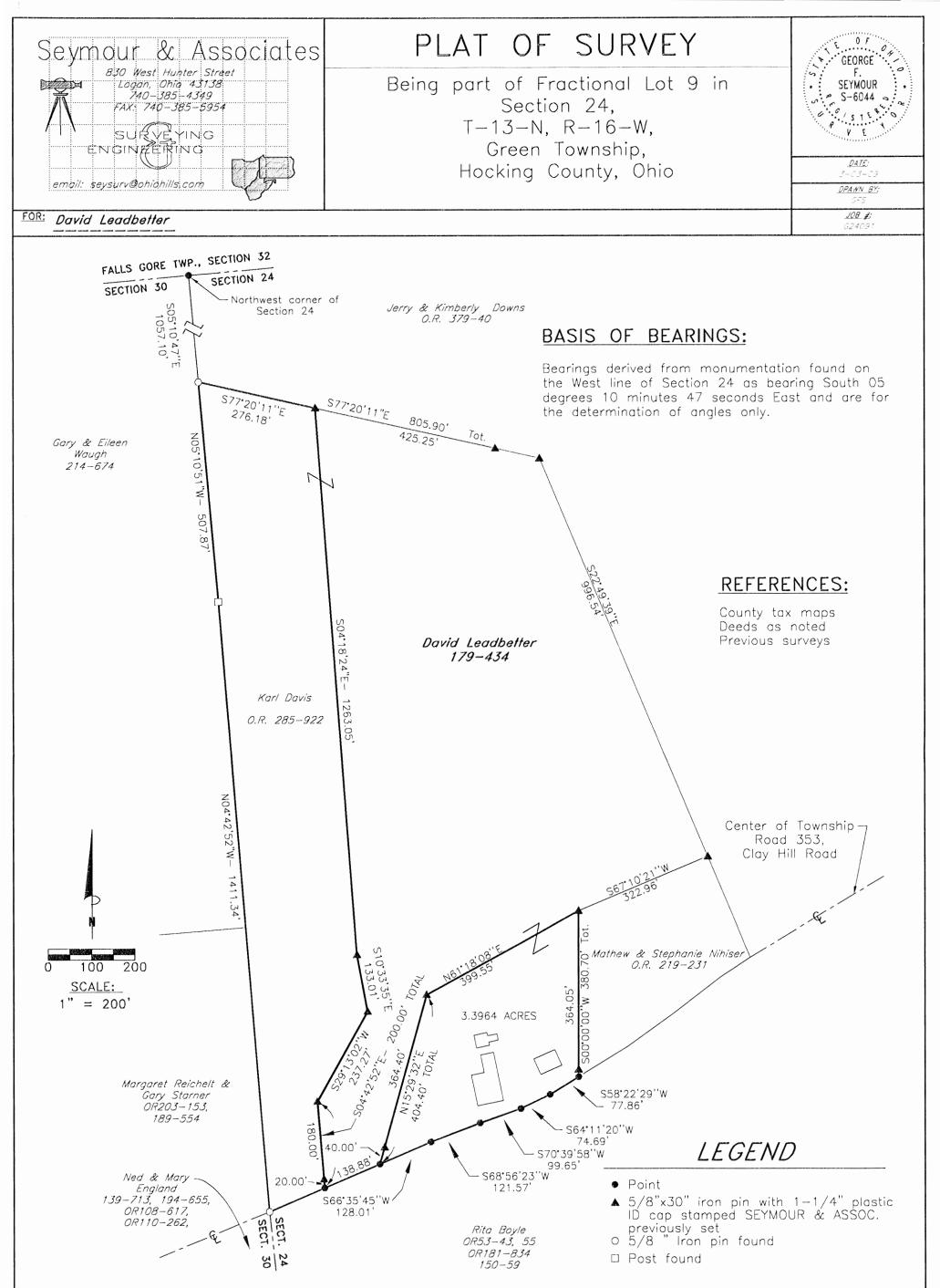
The bearings used in the above described tract were based on monumentation found on the West line of Fractional Lot 4 as bearing, North 00 degrees 18 minutes 17 seconds East and are for the determination of angles only.

The above described tract was surveyed by George F. Seymour, Ohio Professional Surveyor No. 6044, in April of 2002.

Approved - Mathematicaliy Hocking County Engineer's Office

7 w & DATE 4-25-02

Seymour & Associates 830 W. Hunter St. Logan, Ohio 43138



I HEREBY CERTIFY THAT THIS PLAT WAS PREPARED FROM AN ACTUAL FIELD SURVEY OF THE PREMISES IN <u>AUGUST OF</u> 2003 AND FROM EXISTING PUBLIC RECORDS AND THAT SAID PLAT CORRECTLY SHOWS THE LIMITS OF THE PARCEL TO BE CONVEYED.

THIS CERTIFICATION WAS MADE BY ME ON THIS _____ DAY OF MARCH , 2009.____

emener

GEORGE F. SEYMOUR OHIO PROFESSIONAL SURVEYOR NO. 6044

©2009 SEYMOUR & ASSOCIATES

APPROVED MATHEMATICALLY Hocking County Engineer's Office By: UB Date: M.03 D.04 Y. 2009

EXHIBIT "A" 3.3964 Acre Tract

Being a part of the tract of land that is now or formerly in the name of David Ledbetter, as recorded in Deed Book 179 at page 434, Hocking County Recorder's Office, said tract being part of Fraction Lot 9 in Section 24, T13N, R16W, Green Township, Hocking County, State of Ohio, and being more particularly described as follows:

Beginning for reference at a point taken to be the Northwest corner of Section 24, T13N, R16W;

Thence along the West line of Section 24, South 05 degrees 10 minutes 47 seconds East a distance of 1,057.10 feet to a 5/8" iron pin found;

Thence South 77 degrees 20 minutes 11 seconds East, passing through 5/8" iron pins previously set at 276.18 feet and at 701.43 feet, going a total distance of 805.90 feet to a 5/8" iron pin previously set on the northeast corner of the grantor;

Thence along the Grantor's East line, South 22 degrees 49 minutes 39 seconds East a distance of 996.54 feet to a 5/8" iron pin previously set;

Thence South 67 degrees 10 minutes 21 seconds West a distance of 322.96 feet to a 5/8" iron pin previously set and the principal point of beginning of the tract herein described;

Thence South 00 degrees 00 minutes 00 seconds West, passing through a 5/8" iron pin previously set at 364.05 feet, going a total distance of 380.70 feet to a point in the center Clay Hill Road (Township Road 353);

Thence along the centerline of Clay Hill Road (Township Road 353) the following five courses:

- 1. South 58 degrees 22 minutes 29 seconds West a distance of 77.86 feet to a point,
- 2. South 64 degrees 11 minutes 20 seconds West a distance of 74.69 feet to a point,
- 3. South 70 degrees 39 minutes 58 seconds West a distance of 99.65 feet to a point,
- 4. South 68 degrees 56 minutes 23 seconds West a distance of 121.57 feet to a point, and
- 5. South 66 degrees 35 minutes 45 seconds West a distance of 128.01 feet to a point;

Thence North 15 degrees 29 minutes 32 seconds East, passing through a previously set iron pin at 40.00 feet, going a total distance of 404.40 feet to a 5/8" iron pin previously set

Thence North 61 degrees 18 minutes 08 seconds East a distance of 399.55 feet to the principle place of beginning containing 3.3964 acres, more or less, and subject to the right-of-way of Clay Hill Road (Township 353) and all easements of record.

The iron pins previously set are 5/8" X 30" iron pins with plastic identification caps stamped "Seymour & Associates".

The bearings used in the this tract were derived from monumentation found on the west line of Section 24 as bearing, South 05 degrees 10 minutes 47 seconds East and are for the determination of angles only.

This description was prepared from a survey by George F. Seymour, Ohio Professional Surveyor No. 6044, in August of 2003.

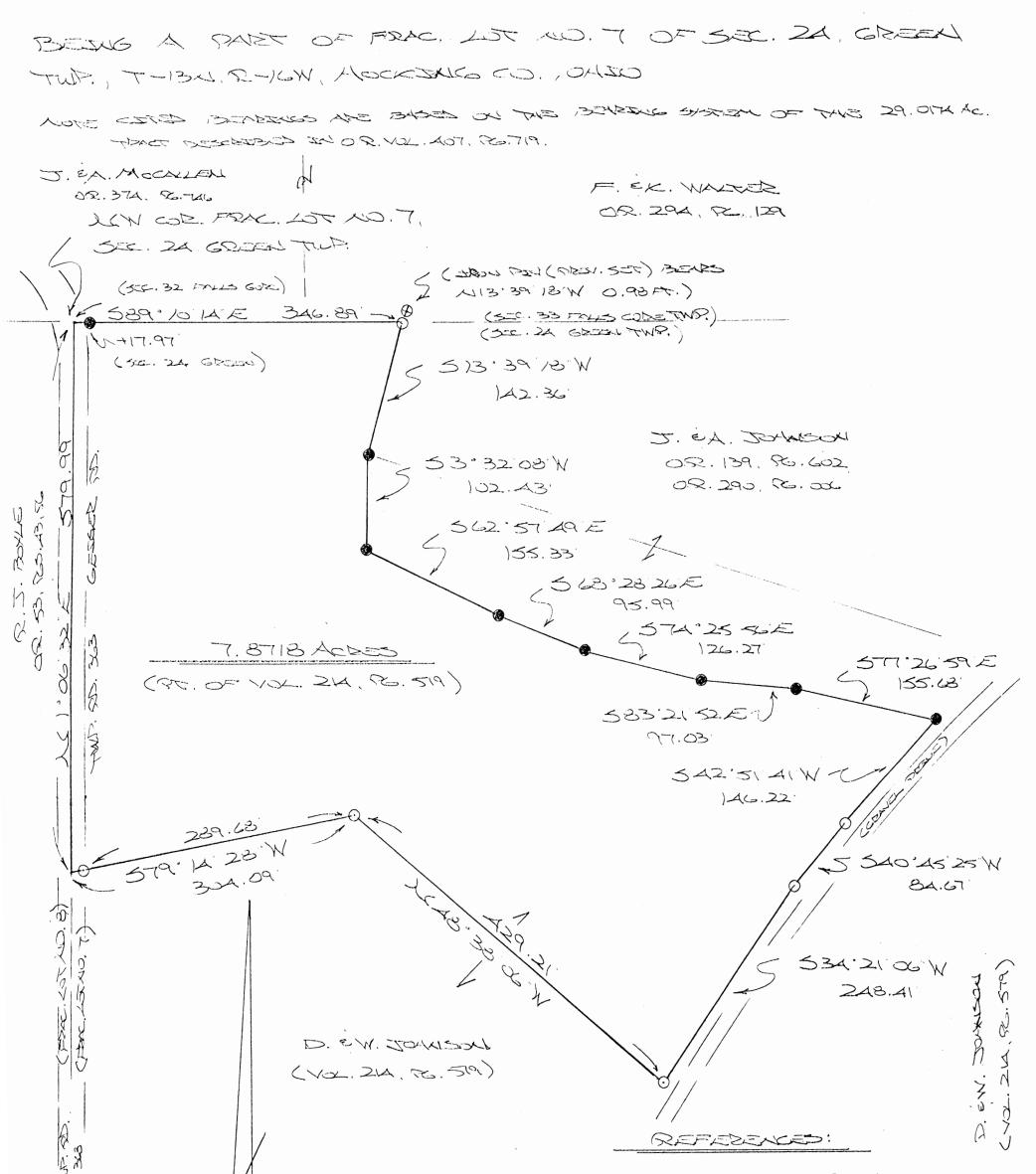
George F. Seymour, P.S. 6044



Date

APPROVED MATHEMATICALLY Hocking County Engineer's Office By: WB Date: M.03 D.04, Y.2009

Seymour & Associates 830 W. Hunter St. Logan, Ohio 43138



<u>APPROVED MATHEMATICALLY</u> Hecking County Engineer's Office By:<u>UB_Date: M.04_D.17_Y.2009</u>

APRE 3, 2009, 199X: A-17.09 X SORIALE CERTIFIED OF CENC 0.6303

Edwar Kensele meder certaged that

€ = 1/2" ×30" IDON PIN (325, 500) W/ (" PLASTIC ID OLD STATION "MOB STOCALS = 5/3"× 30" IRON PIN (BDEN.SET) W/1/A" PLASTIC DO CAP STAMPED "HUPB 3-6303"

(304/2 1/200) (304/2 200) (200) (2000-2004) (2000) (200) (2000-2004) (2000-2000) (2000-2004) (2000-2000)



COUNTY YAX PLANES SCALES TAR CER BOCOSER TAR CER (CENCUL CA) ECEST

FIE JE

Pric Call P.

1 1 69

10,4

C

1.1

DESCRIPTION OF SURVEY FOR MR. & MRS. DON JOHNSON

Being a part of the tract of land described in Vol. 214, Pg. 519, Hocking Co. Deed Records, situated in Frac. Lot No. 7 of Sec. 24, Green Twp., T-13N, R-16W, Hocking Co., Ohio, and being more particularly described as follows:

Beginning at the NW corner of said Frac. Lot No. 7, said point being within the rightof-way of Twp. Rd. 363 (Geiger Rd.);

Thence, with the north line of Sec. 24, and leaving said right-of-way, S 89 degrees 10' 14" E, passing a 5/8" iron pin previously set at 17.97 ft., going a total distance of 346.89 ft. to an iron pin set on the NW corner of the 6.6256 Ac. tract described in O.R. Vol. 139, Pg. 602, said pin being referenced by a $\frac{1}{2}$ " iron pin previously set which bears N 13 degrees 39' 18" W a distance of 0.98 ft.;

Thence with the west line of said 6.6256 Ac. tract, and leaving the north line of Sec. 24, S 13 degrees 39' 18" W a distance of 142.36 ft. to a 5/8" iron pin previously set on the NW corner of the 2.1594 Ac. tract described in O.R. Vol. 290, Pg. 006;

Thence, with the west and south boundaries of said 2.1594 Ac. tract the following six (6) courses:

- 1) S 3 degrees 32' 08" W a distance of 102.43 ft. to a 5/8" iron pin previously set;
- 2) S 62 degrees 57' 49" E a distance of 155.33 ft. to a 5/8" iron pin previously set;
- 3) S 68 degrees 28' 26" E a distance of 95.99 ft. to a 5/8" iron pin previously set;
- 4) S 74 degrees 25' 56" E a distance of 126.27 ft to a 5/8" iron pin previously set;
- 5) S 83 degrees 21' 52" E a distance of 97.03 ft. to a 5/8" iron pin previously set;
- 6) S 77 degrees 26' 59" E a distance of 155.68 ft. to a 5/8" iron pin previously set;

Thence with new lines northwesterly of and adjacent to a private drive the following three (3) courses:

- 1) S 42 degrees 51' 41" W a distance of 146.22 ft. to an iron pin set;
- 2) S 40 degrees 45' 25" W a distance of 84.67 ft. to an iron pin set;
- 3) S 34 degrees 21' 06" W a distance of 248.41 ft. to an iron pin set;

Thence leaving said drive and with new lines the following two (2) courses:

- 1) N 48 degrees 38' 06" W a distance of 429.21 ft. to an iron pin set;
- S 79 degrees 14' 28" W, passing an iron pin set at 289.68 ft., going a total distance of 304.09 ft. to a point on the west line of Frac. Lot 7 and being in the approximate center of Twp. Rd. 363;

Thence, with said west line and within the right-of-way of said Twp. Rd. 363, N 1 degrees 06' 32" E a distance of 579.99 ft. to the place of beginning, containing 7.8718 acres, more or less, and being subject to the right-of-way of Twp. Rd. 363 and all valid easements.

Cited bearings are based on the bearing system of the 29.0174 Ac. tract described in O.R. Vol. 407, Pg. 719.

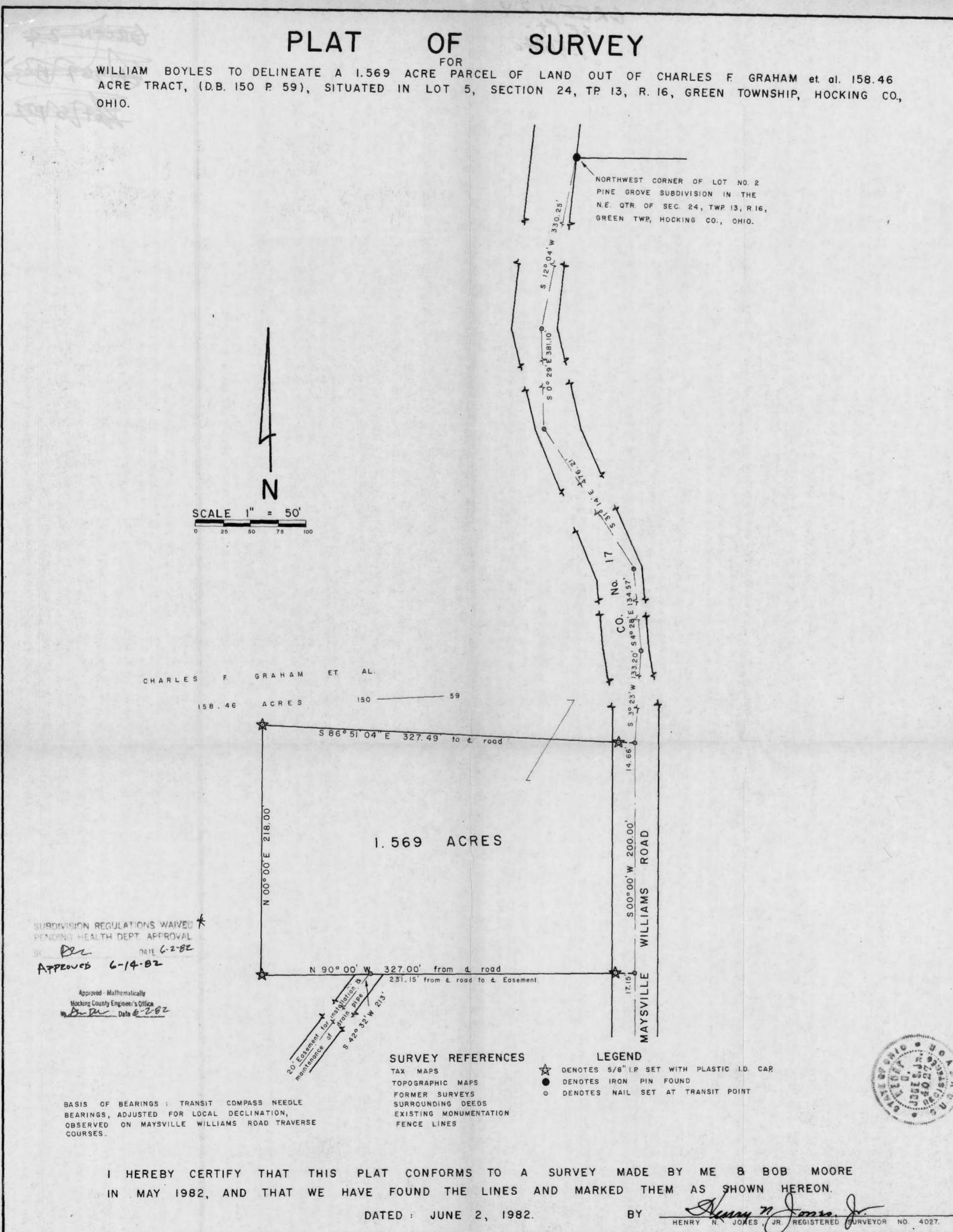
All 5/8" iron pins described as being set or previously set are 30" long with a 1 ¹/₄" plastic I.D. cap stamped "M.P.B. S-6803".

All ¹/₂" iron pins described as being previously set are 30" long with a 1" plastic I.D cap stamped "M.P.B. S-6803".

The above description is the result of an actual survey made by Michael P. Berry, Ohio Registered Surveyor No. 6803, on April 3, 2009.

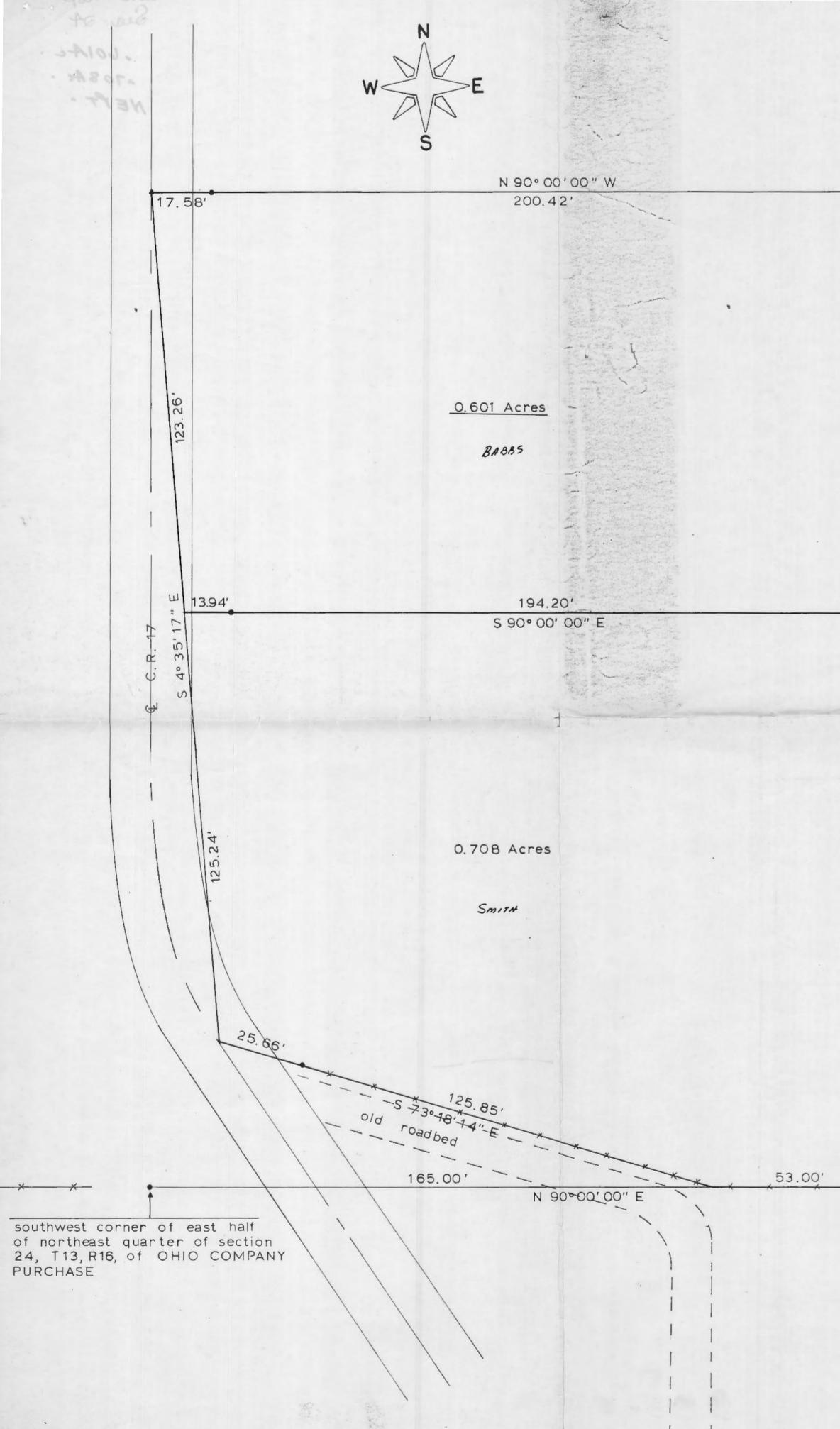
APPROVED MATHEMATICALLY Hocking County Engineer's Office By: W/3 Date: M Q4D. 17. Y. 2004

Michael P. Berry #6803



Liver. 1.569 Ac. le Easement for William Boyles, Sec. 24, Sheen Furp-Being a part of a certain 158.46 ocre tract of land transferred to Charles F. Graham et. al. as shown of record in Deed Book 150 page 59 situated in Lot 5, Section 24, Twp. 13, Range 16, Green Township, Hocking County, Ohio and more particularly described as follows; Beginning for a point of reference at an iron pin tound at the northwest corner of Lot No. 2, Pine Grove Subdivision in the abovesaid Section 24; Thence South 12° 04' West in Maysville Williams Road (Co. No 17) for a distance of 330.25 feet to a nail set; Thence South 0° 29' East in the road for a distance of 381. 10 feet to a nail set; Thence South 31° 14' East in the road for a distance of 476.21 feet to a nail set; Thence' South 4' 28' East in the road for a distance of 134.57 feet to a nail set; Thence South 3° 23' West in the road for a distance of 133.20 feet to a P.K. nail set in the centerline of Maysville Williams Road at the true place of beginning of this description; Thence South 0°00' West with and along the Centerline of Maysuille Williams Road for a distance of 200.00 tect to a P.K. nail driven in the center of the road; Thence North 90°00' West for a distance of 327.00 feet to a 5/8 inch iron pin set with a plastic Identification cap, passing a fy inch iron pin set on line with a plastic dentification cap at 17.15 test and passing a nail Set on line at 231.15 feet to mark the north end of -at the center line of a 20 foot easement to the south west for the purpose of installation and maintenance of a drain pipe Thence North O' 00' East for a distance of 218.00 teet to a 5/ inch iron pin set with a plastic identification cap; Thence South 86° 51' 04" East for a distance of 327. 49 test to the P.K. nail in the center of the road at

the true place of beginning of this description, passing a Is inch iron pin set on line with a plastic identification Cap at \$12.83 teet, containing 1. 569 acres, more or less, of land, subject to Highway and any other easements of record to the Grantee herein an easement for the installation and a future maintenance of a drain pipe. The center me of This to toot casement being described as tollows; Beginning at the P.K. rail in the center of Maysuille Williams Road at the Southeast corner of the above described 1.569 pere track, for a point of reference, Mence North 90°00' West for a distance of 231.15 teet to a nail set at the true place of beginning of this easement centerine description; passing a 3/8 inch iron pin set on line with a plastic identification cap at 17.15 fect; ence South 42° 32' West for a distance of 213.00 feet the south end of the 20 foot pipe easement. Surveyor No 4027 from a survey of the premises made in May 1982. The bearings used in this description are based on the Transit Compass Needle bearings, adjusted for local declination; observed on Maysville Williams Road traverse courses. Sury n. HENRY N. JONES, JR. PHONE 614-332-4353 14964 CLAPPER HOLLOW ROAD Reg. Surveyor 4027 LAURELVILLE, OH 43135 Approved - Mathematically Hocking County Engineer's Office Barry Date 6-2-82 SUBDIVISION REGULATIONS WAIVED PENDING HEALTH DEPT. APPROVAL BY Ber 6-2-82



The TEW Con	npany TOM ENGINEERING SURVEYING RESOURCE DEVELOPMENT
BOX 648 · NEW LEXINGTON, OHIO 43764 · 614/342 -3	nhany TEM ENGINEERING SURVEYING RESOURCE DEVELOPMENT
SURVEY FOR: LARRY BABBS	
	DATE: 28 July 1978
IRON PIN SET	RANGE: 16
 IRON PIN SET IRON PIN FOUND 	TOWNSHIP: 13
IRON PIN FOUND	TOWNSHIP: <u>13</u> SECTION : <u>24</u> POL. TOWNSHIP: <u>Green</u>
 IRON PIN FOUND POST 	TOWNSHIP: 13 SECTION : 24
 IRON PIN FOUND POST RAILROAD SPIKE SET 	TOWNSHIP: <u>13</u> SECTION : <u>24</u> POL. TOWNSHIP: <u>Green</u>
 IRON PIN FOUND POST RAILROAD SPIKE SET RAILROAD SPIKE FOUND X-X-FENCE Ronald M. Maille RONALD M. MERCKLE	TOWNSHIP: <u>13</u> SECTION : <u>24</u> POL. TOWNSHIP: <u>Green</u> COUNTY: <u>Hocking</u> SCALE : <u>1" = 20'</u> THOMAS C. WILSON
 IRON PIN FOUND POST RAILROAD SPIKE SET RAILROAD SPIKE FOUND X-X-FENCE Ronalel M Maules 	TOWNSHIP: <u>13</u> SECTION : <u>24</u> POL. TOWNSHIP: <u>Green</u> COUNTY: <u>Hocking</u> SCALE : <u>1" = 20'</u>

APPROVED Hocking County Engineer's Office Date 11-20-20 Engineering Surveying Resource Development 80/ Main St. • P.O. Box 648 • New Lexington Object

The

• New Lexington, Ohio 43764 • 614,342.3724

1 Company

DEED DESCRIPTION

Being a part of the East half of the Northeast Quarter of Section 24. Range 16. Township 13; of the Onio Company Purchase, Green Township, Hocking County, Onio, and being more particularly described as follows:

Pequinder for reference, at the Southwest domer of the East half of the Northeast Quipter of Section 24; thence North 90° 001 00" East 218,00 feet to an iron pin; thence North 0° 001 00" East 168.37 feet to an iron pin and the principal place of beginning of the tract here-in to be conveyed; thence, continuing, North 0° 003 00" East 122.86 feet to an iron pin; thence North 90° 001 00" West 218.00 feet to a railroad spike in the center of County Road 17, passing an iron pin at 200.42 feets thence South 90° 00' 00" East 208.10 feet to a point in County Road 17; thence South 90° 00' 00" East 208.10 feet to the principal place of beginning, Passing an iron pin at 13.94 feet. The tract as surveyed contains 0.601 acres, more or less, subject to all legal bighways and edsements of record.

SUBDIVISION REQUEATIONS WAIVED PENDING HEALTH DEPT. APPROVAL LOGAN-HOCKING CO. HEALTH DEPT. 605 STATE RT. 664 LOGAN, OHIO 43138 APPROVED

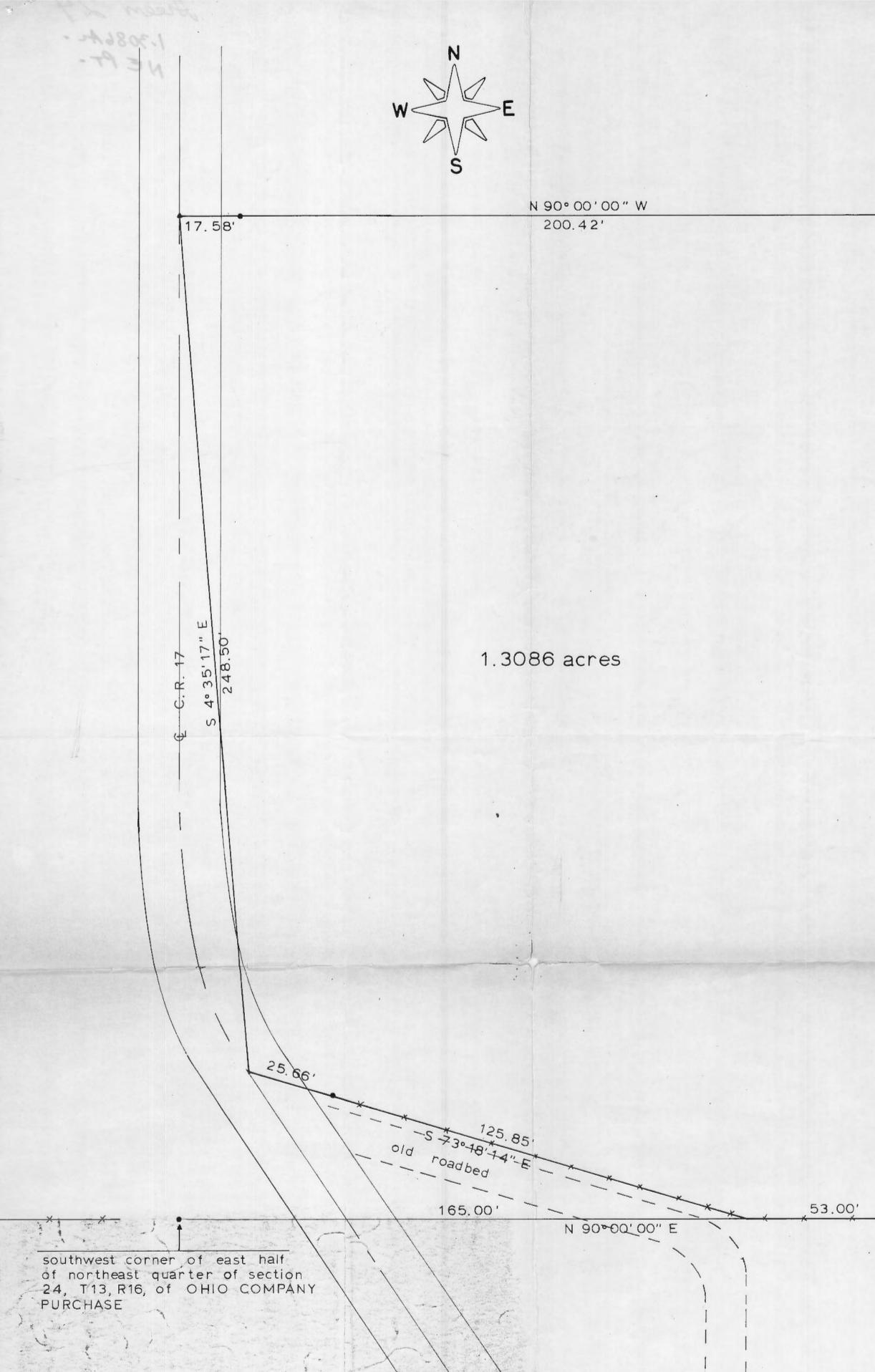
1-22-78

Santaria

KING COUNTY ENGINEER'S DIFICE

Ronald M. Marchie

Chio Reg. Surveyor No. 6473



-	
3	
00"	
00"	
291.23'	
00"	
291.23'	TO TOMICO ENGINEERING
291.23'	The TOW Company Town Engineering Surveying ESOURCE DEVELOPMENT
291.23'	The TOW Company BOX 648 · NEW LEXINGTON, OHIO 43764 · 614/342 - 3724
291.23'	
291.23'	BOX 648 • NEW LEXINGTON, OHIO 43764 • 614/342 - 3724
291.23'	BOX 648 • NEW LEXINGTON, OHIO 43764 • 614/342-3724 SURVEY FOR: Pearley Smith
291.23'	BOX 648 • NEW LEXINGTON, OHIO 43764 • 614/342-3724 SURVEY FOR: Pearley Smith DATE: 28 July 1978
291.23'	BOX 648 • NEW LEXINGTON, OHIO 43764 • 614/342 - 3724 SURVEY FOR: Pearley Smith DATE: 28 July 1978 IRON PIN SET RANGE: 16
291.23'	BOX 648 • NEW LEXINGTON, OHIO 43764 • 614/342 - 3724 SURVEY FOR: Pearley Survey Fore: Pearley
291.23'	BOX 648 • NEW LEXINGTON, OHIO 43764 • 614/342 - 3724 SURVEY FOR: Pearley Smith DATE: 28 July 1978 IRON PIN SET RANGE: 16
291.23	BOX 648 • NEW LEXINGTON, OHIO 43764 • 614/342 - 3724 SURVEY FOR: Pearley Survey for: Pearley
291.23'	BOX 648 • NEW LEXINGTON, OHIO 43764 • 614/342 • 3724 SURVEY FOR: <u>Pearley Smith</u> DATE: <u>· 28 July 1978</u> IRON PIN SET IRON PIN FOUND IRON PIN FOUND POST SECTION: <u>24</u>
291.23'	BOX 648 • NEW LEXINGTON. OHIO 43764 • 614/342-3724 SURVEY FOR: Pearley Smith DATE: 28 July 1978 IRON PIN SET RANGE: 16 IRON PIN FOUND TOWNSHIP: 13 POST SECTION: 24 RAILROAD SPIKE SET POL. TOWNSHIP: Green RAILROAD SPIKE FOUND COUNTY: Hocking
291.23'	BOX 648 • NEW LEXINGTON, OHIO 43764 • 614/342-3724 SURVEY FOR: Pearley Smith OATE: 28 July 1978 IRON PIN SET IRON PIN SET IRON PIN FOUND TOWNSHIP: 13 POST RAILROAD SPIKE SET POL. TOWNSHIP: Green
291.23'	BOX 648 • NEW LEXINGTON. OHIO 43764 • 614/342-3724 SURVEY FOR: Pearley Smith DATE: 28 July 1978 IRON PIN SET RANGE: 16 IRON PIN FOUND TOWNSHIP: 13 POST RAILROAD SPIKE SET RAILROAD SPIKE FOUND -x-x-FENCE
291.23'	BOX 648 • NEW LEXINGTON. OHIO 43764 • 614/342-3724 SURVEY FOR: Pearley_Smith DATE:
291.23'	BOX 648 • NEW LEXINGTON. OHIO 43764 • 614/342-3724 SURVEY FOR: Pearley Smith DATE: 28 July 1978 IRON PIN SET RANGE: 16 IRON PIN FOUND TOWNSHIP: 13 POST RAILROAD SPIKE SET RAILROAD SPIKE FOUND -x-x-FENCE
291.23'	BOX 648 • NEW LEXINGTON. OHIO 43764 • 614/342 - 3724 SURVEY FOR: Pearley Smith IRON PIN SET DATE: -28 July 1978 IRON PIN SET RANGE: 16 IRON PIN FOUND TOWNSHIP: 13 POST SECTION: 24 POST SECTION: 24 RAILROAD SPIKE SET POL. TOWNSHIP: Green RAILROAD SPIKE FOUND COUNTY: Hocking -x + FENCE SCALE: 1" = 20' RONALD M. MERCKLE OHIO REG. SURVEYOR NO. 6473
291.23'	BOX 648 • NEW LEXINGTON. OHIO 43764 • 614/342-3724 SURVEY FOR: Pearley_Smith O IRON PIN SET DATE: .: 28 July 1978 O IRON PIN SET RANGE: 16 O IRON PIN FOUND TOWNSHIP: 13 O POST SECTION : 24 A RAILROAD SPIKE SET POL. TOWNSHIP; Green A RAILROAD SPIKE FOUND COUNTY: Hocking -X - X-FENCE SCALE : 1" = 20' RONALD M. MERCKLE THOMAS C. WILSON OHIO REG. SURVEYOR NO. 6473 OHIO REG. SURVEYOR NO. 6465
291.23'	BOX 648 • NEW LEXINGTON. OHIO 43764 • 614/342-3724 SURVEY FOR: Pearley Smith DATE: 28 July 1978 IRON PIN SET IRON PIN FOUND IRON PIN FOUND POST RAILROAD SPIKE SET A RAILROAD SPIKE SET RAILROAD SPIKE FOUND X + FENCE BONALD M. MERCKLE OHIO REG. SURVEYOR No. 6473
291.23'	BOX 648 • NEW LEXINGTON. OHIO 43764 • 614/342-3724 SURVEY FOR: Pearley_Smith O IRON PIN SET DATE: .: 28 July 1978 O IRON PIN SET RANGE: 16 O IRON PIN FOUND TOWNSHIP: 13 O POST SECTION : 24 A RAILROAD SPIKE SET POL. TOWNSHIP; Green A RAILROAD SPIKE FOUND COUNTY: Hocking -X - X-FENCE SCALE : 1" = 20' RONALD M. MERCKLE THOMAS C. WILSON OHIO REG. SURVEYOR NO. 6473 OHIO REG. SURVEYOR NO. 6465
291.23'	BOX 648 • NEW LEXINGTON. OHIO 43764 • 614/342-3724 SURVEY FOR: Pearley_Smith O IRON PIN SET DATE: .: 28 July 1978 O IRON PIN SET RANGE: 16 O IRON PIN FOUND TOWNSHIP: 13 O POST SECTION : 24 A RAILROAD SPIKE SET POL. TOWNSHIP; Green A RAILROAD SPIKE FOUND COUNTY: Hocking -X - X-FENCE SCALE : 1" = 20' RONALD M. MERCKLE THOMAS C. WILSON OHIO REG. SURVEYOR NO. 6473 OHIO REG. SURVEYOR NO. 6465
291.23'	BOX 648 • NEW LEXINGTON. OHIO 43764 • 614/342-3724 SURVEY FOR: Pearley_Smith O IRON PIN SET DATE: .: 28 July 1978 O IRON PIN SET RANGE: 16 O IRON PIN FOUND TOWNSHIP: 13 O POST SECTION : 24 A RAILROAD SPIKE SET POL. TOWNSHIP; Green A RAILROAD SPIKE FOUND COUNTY: Hocking -X - X-FENCE SCALE : 1" = 20' RONALD M. MERCKLE THOMAS C. WILSON OHIO REG. SURVEYOR NO. 6473 OHIO REG. SURVEYOR NO. 6465
291.23'	BOX 648 • NEW LEXINGTON. OHIO 43764 • 614/342-3724 SURVEY FOR: Pearley_Smith O IRON PIN SET DATE: .: 28 July 1978 O IRON PIN SET RANGE: 16 O IRON PIN FOUND TOWNSHIP: 13 O POST SECTION : 24 A RAILROAD SPIKE SET POL. TOWNSHIP; Green A RAILROAD SPIKE FOUND COUNTY: Hocking -X - X-FENCE SCALE : 1" = 20' RONALD M. MERCKLE THOMAS C. WILSON OHIO REG. SURVEYOR NO. 6473 OHIO REG. SURVEYOR NO. 6465
291.23'	BOX 648 • NEW LEXINGTON. OHIO 43764 • 614/342-3724 SURVEY FOR: Pearley_Smith O IRON PIN SET DATE: .: 28 July 1978 O IRON PIN SET RANGE: 16 O IRON PIN FOUND TOWNSHIP: 13 O POST SECTION : 24 A RAILROAD SPIKE SET POL. TOWNSHIP; Green A RAILROAD SPIKE FOUND COUNTY: Hocking -X - X-FENCE SCALE : 1" = 20' RONALD M. MERCKLE THOMAS C. WILSON OHIO REG. SURVEYOR NO. 6473 OHIO REG. SURVEYOR NO. 6465
291.23'	BOX 648 • NEW LEXINGTON. OHIO 43764 • 614/342-3724 SURVEY FOR: Pearley_Smith O IRON PIN SET DATE: .: 28 July 1978 O IRON PIN SET RANGE: 16 O IRON PIN FOUND TOWNSHIP: 13 O POST SECTION : 24 A RAILROAD SPIKE SET POL. TOWNSHIP; Green A RAILROAD SPIKE FOUND COUNTY: Hocking -X - X-FENCE SCALE : 1" = 20' RONALD M. MERCKLE THOMAS C. WILSON OHIO REG. SURVEYOR NO. 6473 OHIO REG. SURVEYOR NO. 6465
291.23'	BOX 648 • NEW LEXINGTON. OHIO 43764 • 614/342-3724 SURVEY FOR: Pearley_Smith O IRON PIN SET DATE: .: 28 July 1978 O IRON PIN SET RANGE: 16 O IRON PIN FOUND TOWNSHIP: 13 O POST SECTION : 24 A RAILROAD SPIKE SET POL. TOWNSHIP; Green A RAILROAD SPIKE FOUND COUNTY: Hocking -X - X-FENCE SCALE : 1" = 20' RONALD M. MERCKLE THOMAS C. WILSON OHIO REG. SURVEYOR NO. 6473 OHIO REG. SURVEYOR NO. 6465
291.23' V 0°00'00"	BOX 648 • NEW LEXINGTON. OHIO 43764 • 614/342-3724 SURVEY FOR: Pearley_Smith O IRON PIN SET DATE: .: 28 July 1978 O IRON PIN SET RANGE: 16 O IRON PIN FOUND TOWNSHIP: 13 O POST SECTION : 24 A RAILROAD SPIKE SET POL. TOWNSHIP; Green A RAILROAD SPIKE FOUND COUNTY: Hocking -X - X-FENCE SCALE : 1" = 20' RONALD M. MERCKLE THOMAS C. WILSON OHIO REG. SURVEYOR NO. 6473 OHIO REG. SURVEYOR NO. 6465
291.23'	BOX 648 · NEW LEXINGTON, OHIO 43764 · 614/342 · 3724 SURVEY FOR: Pearley_Smith DATE : : 28 July 1978 IRON PIN SET RANGE: _16 O IRON PIN FOUND TOWNSHIP: 13 POST SECTION : 24 RAILROAD SPIKE SET POL. TOWNSHIP: Green
291.23 [°] N 0°00°0"	BOX666* NEW LEXINGTON, ONIO 43764 - 614/342 - 3724 SURVEY FOR: Pearley Smith DATE: .28 July 1978 IRON PIN SET RANGE: 16 IRON PIN FOUND TOWNSHIP: 13 POST SECTION: .24 RAILROAD SPIKE SET POL. TOWNSHIP: Green A RAILROAD SPIKE FOUND COUNTY: HOCKIng
291.23 [°]	BOX 648 · NEW LEXINGTON, OHIO 43764 · 614/342 · 3724 SURVEY FOR: Pearley_Smith DATE : : 28 July 1978 IRON PIN SET RANGE: _16 O IRON PIN FOUND TOWNSHIP: 13 POST SECTION : 24 RAILROAD SPIKE SET POL. TOWNSHIP: Green

213 05 34

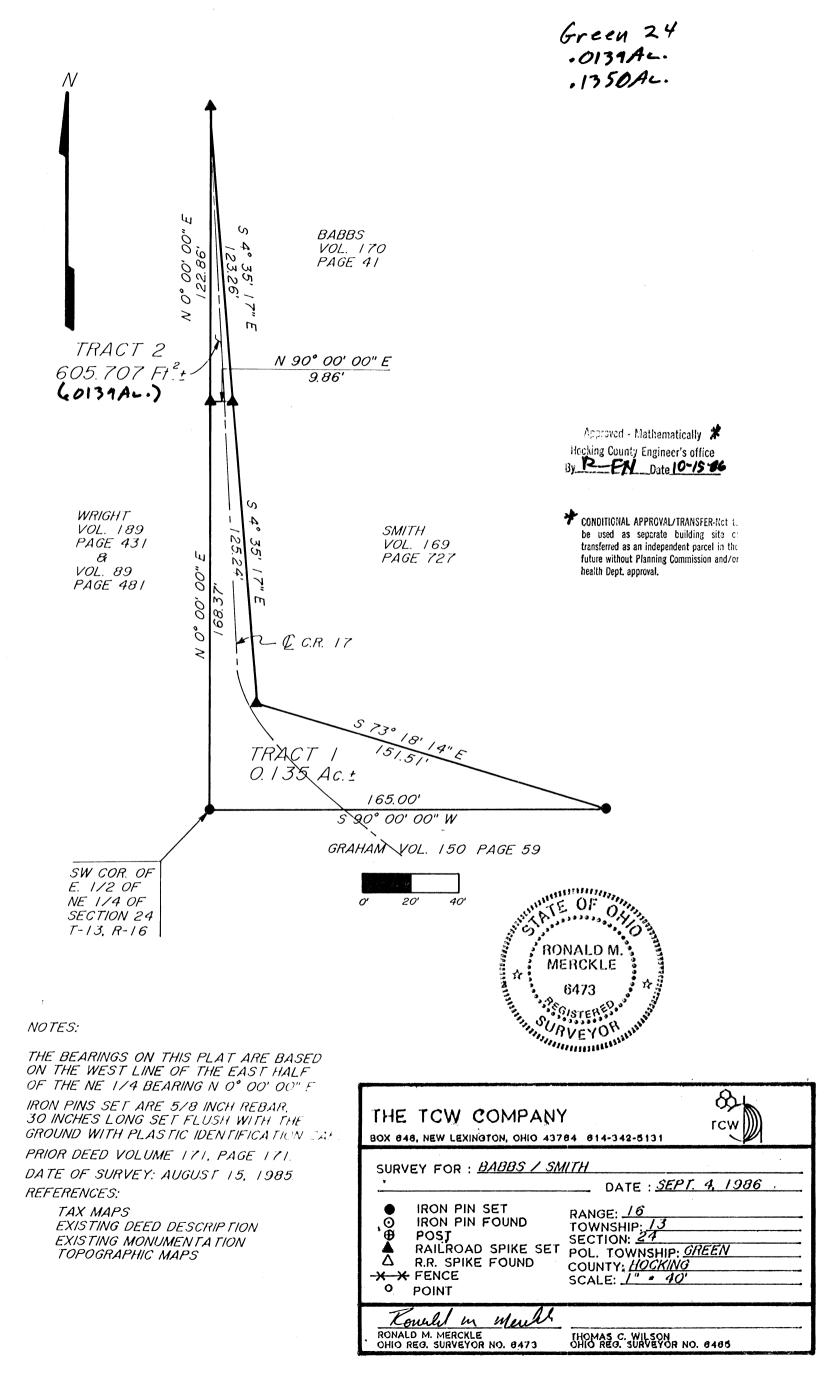
DEED DESCRIPTION

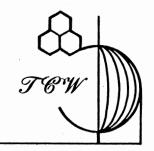
Being a part of the East half of the Northease Quarter of Section 24, Range 16, Township 13, of the Ohio Company Purchase, Green Township, Hocking County, Ohio.

Beginning, for reference, at the Southwest Corner of the East half of the Northeast Quarter of Section 24; thence North 90° 00; 00" East 218.00 feet to an iron pin and the principal place of beginning of the tract here-in to be convoyed; thence North 0° 00; 00" West 291.23 feet to an iron pin; thence North 90° 00; 00" West 218.00 feet to a railroad spike in the center of County Road 17, passing an iron pin at 200.42 feet; thence South 4° 35; 17" East 248.50 feet to a point in the center of County Road 17; thence South 73° 18; 14" East 151.51 feet to a point. passing an iron pin at 25.66 feet; thence North 90° 00; 00" East 53 feet to the principal place of beginning.

The tract as surveyed contains 1.3086 acres, more or less, subject to all legal highways and essements of record.

M. Moreklo Ronald Ohio Rog. Surveyor No. 6473 SUBDIVISION REGULATIONS WAIVED DATE 10-21-78





Company

Engineering • Surveying Resource Development

So. Main St.

P.O. Box 648

New Lexington, Ohio 43764 • 614-342-5131

Tract 1 - Smith

Being a part of the east half of the Northeast Quarter of Section 24, Township 13, Range 16, Ohio Company Purchase, Green Township, Hocking County, Ohio and being more particularly described as follows:


Beginning at an iron pin set at the southwest corner of the east half of the Northeast Quarter of Section 24; thence North 0° 00' 00" East 168.37 feet, along the west line of the east half of the Northeast Quarter to a railroad spike set in the pavement of County Road 17; thence North 90° 00' 00" East 9.86 feet to a railroad spike set in the pavement of County Road 17; thence South 4° 35' 17" East 125.24 feet to a railroad spike set in the pavement of County Road 17; thence South 73° 18' 14' East 151.51 feet to an iron pin set; thence South 90° 00' 00" West 165.00 feet to the place of beginning. The tract as surveyed contains 0.135 acres, more or less, subject to all legal highways and easements of record.

The bearings in the above description are based on the west line of the east half of the Northeast Quarter bearing North 0° 00' 00' East.

Iron pins set are 5/8 inch rebar, 30 inches long set flush with the ground with plastic identification caps.

Prior Deed Volume 171, Page 171.

The above description made from field survey on August 15, 1985. This survey was based upon existing deeds with tax maps and topographic maps used for reference.



Ronald M. Merckle Ohio Reg. Surveyor No. 6473

Date: September 4, 1986



614-342-5131

Engineering • Surveying Resource Development

So. Main St.

P.O. Box 648

New Lexington, Ohio 43764

Tract 2 - Babbs

Being a part of the east half of the Northeast Quarter of Section 24, Township 13, Range 16, Ohio Company Purchase, Green Township, Hocking County, Ohio and being more particularly described as follows:

Beginning, for reference, at an iron pin set at the southwest corner of the east half of the Northeast Quarter of Section 24; thence North 0° 00' 00" East 168.37 feet, along the west line of the east half of the Northwest Quarter to a railroad spike set in the pavement of County Road 17 and the principal place of beginning of the tract to be conveyed; thence continuing North 0° 00' 00" East 122.86 feet to a railroad spike set in the centerline of County Road 17; thence South 4° 35' 17" East 123.26 feet to a railroad spike set in the pavement of County Road 17; thence South 90° 00' 00" West 9.86 feet to the principal place of beginning. The tract as surveyed contains 605.707 square feet, more or less, subject to all legal highways and easements of record. (.0139A-.)

The bearings in the above description are based on the west line of the east half of the Northeast Quarter bearing North 0° 00' 00" East.

Iron pins set are 5/8 inch rebar, 30 inches long set flush with the ground with plastic identification caps.

Prior Deed Volume 171, Page 171.

The above description made from field survey on August 15, 1985. This survey was based upon existing deeds with tax maps and topographic maps used for reference.



Ronald in merch

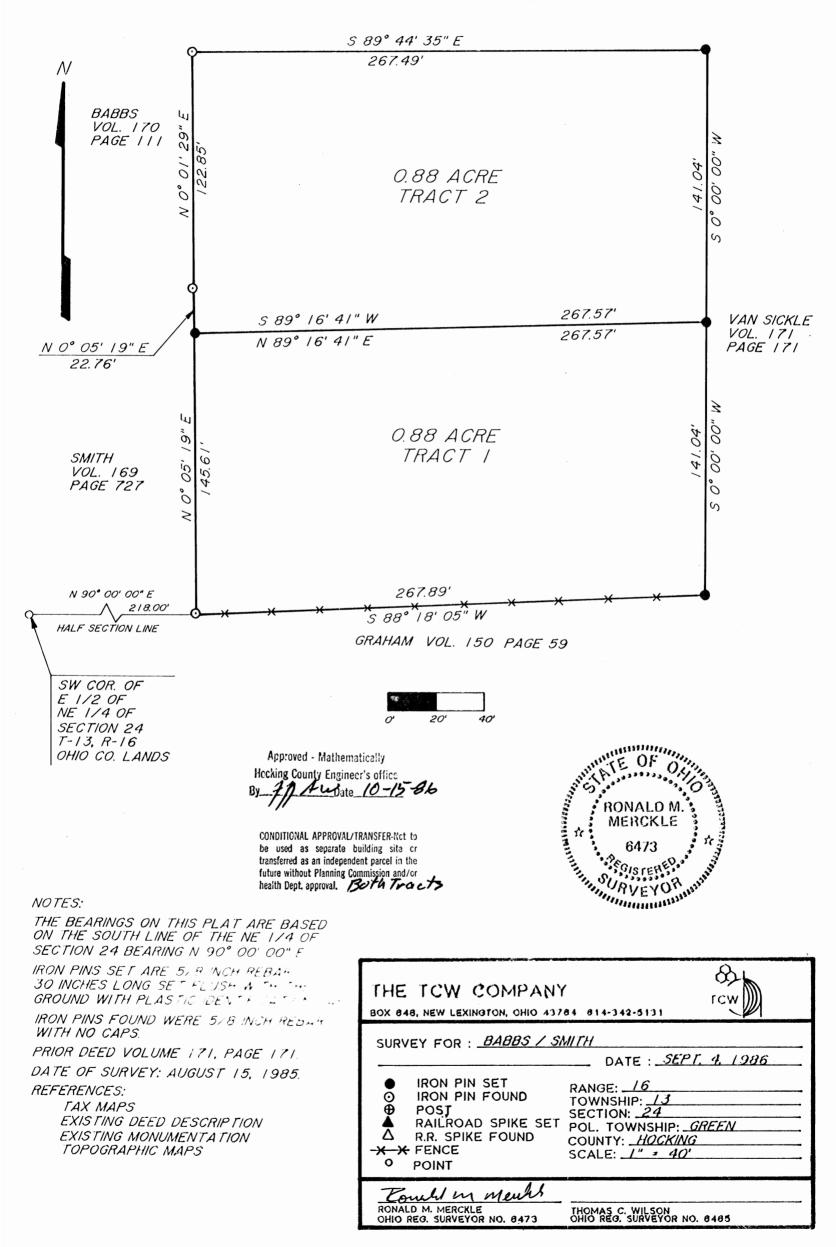
Ronald M. Merckle Ohio Reg. Surveyor No. 6473

Date: Septemberoudd - MAREmatically Hecking County Engineer's office By Date 10-15-84

> CONDITIONAL APPROVAL/TRANSFER-Not to be used as separate building site or transferred as an independent parcel in the future without Planning Commission and/or health Dept, approval.

Green 24 .88Ac. . 88AL.

VAN SICKLE VOL. 171 PAGE 171



The TEW Company

Engineering • Surveying Resource Development

So. Main St.

P.O. Box 648

New Lexington, Ohio 43764 • 614-342-5131

DEED DESCRIPTION - Tract One - Smith

Being a part of the east half of the Northeast quarter of Section 24, Township 13, Range 16 of the Ohio Company Purchase, Green Township, Hocking County, Ohio and more particularly described as follows:


Beginning, for reference, at the Southwest corner of the east half of the Northeast quarter of Section 24; thence North $90^{\circ}00^{\circ}00^{\circ}$ East 218.00 feet with the South line of the Northeast quarter of Section 24, to an iron pin found and the principal place of beginning of the tract herein to be conveyed; thence North $0^{\circ}05'19"$ East 145.61 feet to an iron pin set; thence North $89^{\circ}16'41"$ East 267.57 feet to an iron pin set; thence South $0^{\circ}00'00"$ West 141.04 feet to an iron pin set; thence South $88^{\circ}18'05"$ West 267.89 feet, along a fence to the principal place of beginning. The tract as surveyed contains 0.88 Acre, more or less, subject to all easements of record.

The bearings noted in the above description are based on the South line of the Northeast quarter of Section 24, as being North $90^{0}00'00"$ East.

Iron pins set are 5/8" rebar, 30 inches long, with plastic indentification caps set flush with the ground. Iron pins found were 5/8 inch rebar with no caps.

Prior Deed Volume 171, Page 171.

The above description made from field survey on August 15, 1985. This survey was based upon existing deeds with tax maps and topographic maps used for reference.



ould in Meiller

Ronald M. Merckle Ohio Reg. Surveyor No. 6473

Date: September 4, 1986

CONDITIONAL APPROVAL/TRANSFER-Not to be used as separate building site or transferred as an independent parcel in the future without Planning Commission and/or health Dept, approval.

Approved - Mathematically Hocking County Engineer's office 71 KW Date 10-15-86

Engineering • Surveying Resource Development

So. Main St.

P.O. Box 648

New Lexington, Ohio 43764 • 614-342-5131

DEED DESCRIPTION - Tract Two - Babbs

Company

Being a part of the east half of the Northeast quarter of Section 24, Township 13, Range 16 of the Ohio Company Purchase, Green Township, Hocking County, Ohio and more particularly described as follows:


Beginning, for reference, at the Southwest corner of the east half of the Northeast quarter of Section 24; thence North 90°00'00" East 218.00 feet, with the South line of the Northeast quarter of Section 24 to an iron pin found; thence North 0°05'19" East 145.61 feet to an iron pin set and the principal place of beginning of the tract herein to be conveyed; thence North 0°01'29" East 22.76 feet to an iron pin found; thence continuing North 0°01'29" East 122.85 feet to an iron pin found; thence South 89°44'35" East 267.49 feet to an iron pin set; thence South 0°00'00" West 141.04 feet to an iron pin set; thence South 89°16'41" West 267.57 feet to the principal place of beginning. The tract as surveyed contains 0.88 Acre, more or less, subject to all easements of record.

The bearings noted in the above description are based on the South line of the Northeast quarter of Section 24 as being North 90°00'00" East.

Iron pins set are 5/8 inch rebar, 30 inches long, with plastic identification caps set flush with the ground. Iron pins found were 5/8 inch rebar with no caps.

Prior Deed Volume 171, Page 171.

The above description made from field survey on August 15, 1985. This survey was based upon existing deeds with tax maps and topographic maps used for reference.

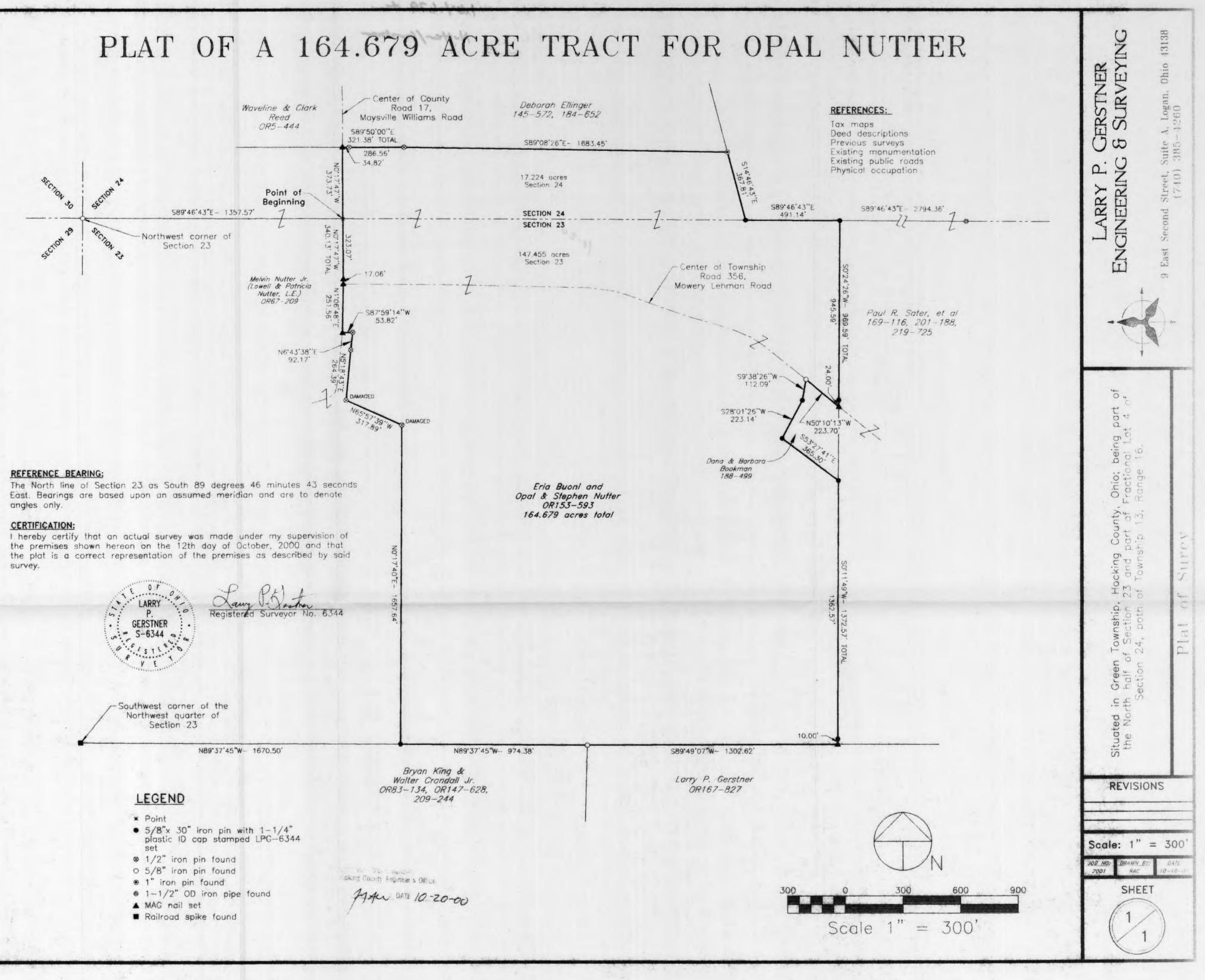


Konuld in

Ronald M. Merckle Ohio Reg. Surveyor No. 6473

Date: September 4, 1986

area



SURVEY DESCRIPTION OF A 164.679 ACRE TRACT FOR OPAL NUTTER

Situated in Green Township, Hocking County, Ohio; being part of the North half of Section 23 and part of Fractional Lot 4 of Section 24, both of Township 13, Range 16; and being more particularly described as follows:

Commencing for reference at a 5/8" iron pin found at the Northwest corner of Section 23; thence with the North line of Section 23 South 89 degrees 46 minutes 43 seconds East a distance of 1357.57 feet to a point in the pavement of County Road 17, Maysville Williams Road, and being the point of **Beginning** of the tract of land to be described;

thence leaving the North line of Section 23, going into Section 24, and with the pavement of said County Road 17 North 0 degrees 17 minutes 47 seconds West a distance of 373.73 feet to a MAG nail set;

thence leaving the pavement of said County Road 17 South 89 degrees 50 minutes 00 seconds East a distance of 321.38 feet to a $\frac{1}{2}$ " iron pin found and passing a $\frac{1}{2}$ " iron pin found at a distance of 34.82 feet;

thence South 89 degrees 08 minutes 26 seconds East a distance of 1683.45 feet to a 1" iron pin found; thence South 14 degrees 46 minutes 43 seconds East a distance of 367.81 feet to a 5/8" iron pin set on the North line of Section 23;

thence with the North line of Section 23 South 89 degrees 46 minutes 43 seconds East a distance of 491.14 feet to a 5/8" iron pin set, from which a 1-1/2" OD iron pipe found bears South 89 degrees 46 minutes 43 seconds East at a distance of 2794.36 feet;

thence leaving the North line of Section 23 and going into Section 23 South 0 degrees 24 minutes 26 seconds West a distance of 969.59 feet to a MAG nail set in the center of Township Road 356, Mowery Lehman Road, and passing a 5/8" iron pin set at a distance of 945.59 feet;

thence with the center of said Township Road 356 North 50 degrees 10 minutes 13 seconds West a distance of 223.70 feet to a 5/8" iron pin found;

thence leaving the center of said Township Road 356 South 9 degrees 38 minutes 26 seconds West a distance of 112.09 feet to a 5/8" iron pin set;

thence South 28 degrees 01 minute 26 seconds West a distance of 223.14 feet to a 5/8" iron pin set; thence South 53 degrees 27 minutes 41 seconds East a distance of 365.30 feet to a 5/8" iron pin set; thence South 0 degrees 11 minutes 49 seconds West a distance of 1372.57 feet to a MAG nail set and

passing a 5/8" iron pin set at a distance of 1362.57 feet; thence South 89 degrees 49 minutes 07 seconds West a distance of 1302.62 feet to a 5/8" iron pin found; thence North 89 degrees 37 minutes 45 seconds West a distance of 974.38 feet to a 5/8" iron pin set,

from which a railroad spike found at the Southwest corner of the Northwest quarter of Section 23 bears North 89 degrees 37 minutes 45 seconds West at a distance of 1670.50 feet;

thence North 0 degrees 17 minutes 40 seconds East a distance of 1657.64 feet to a damaged ¹/₂" iron pin found;

thence North 65 degrees 57 minutes 39 seconds West a distance of 317.89 feet to a damaged 1/2" iron pin found;

thence North 5 degrees 18 minutes 43 seconds East a distance of 264.39 feet to a 1/2" iron pin found;

thence North 6 degrees 43 minutes 38 seconds East a distance of 92.17 feet to a ¹/₂" iron pin found;

thence South 87 degrees 59 minutes 14 seconds West a distance of 53.82 feet to a MAG nail set in the pavement of said County Road 17;

thence with the pavement of said County Road 17 the following two bearings and distances:

1) North 1 degree 06 minutes 48 seconds East a distance of 251.56 feet to a MAG nail set;

2) North 0 degrees 17 minutes 47 seconds West a distance of 340.13 feet to the point of beginning, passing a MAG nail set at the intersection of said Township Road 356 at a distance of 17.06 feet, containing 164.679 acres more or less with 17.224 acres more or less being in Section 24 and 147.455 acres more or less being in Section 23, and subject to the public easements of said County Road 17 and Township Road 356 and any other public or private easements of record.

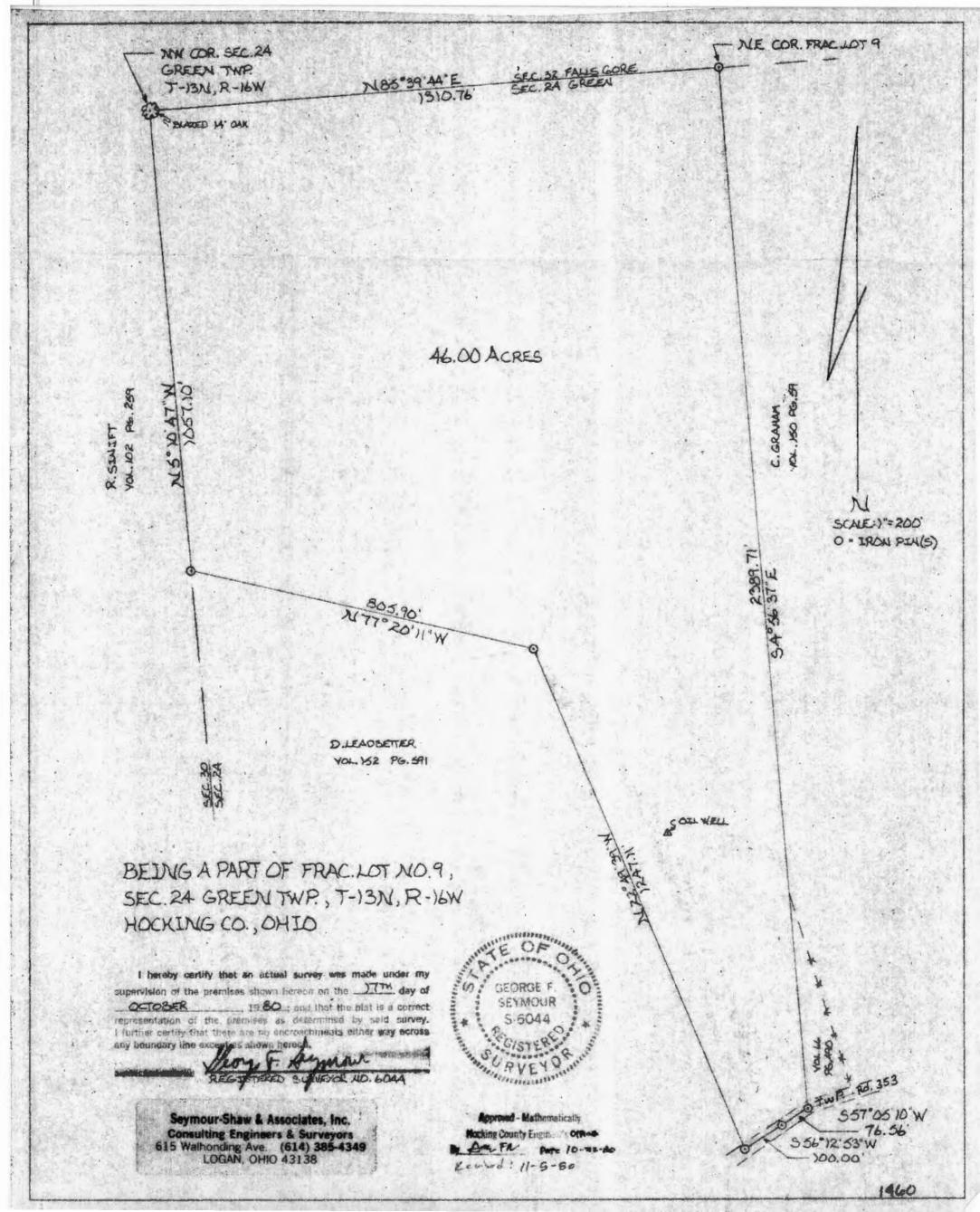
The above 164.679 acre survey is intended to describe all that property belonging to Eria Buoni and Opal and Stephen Nutter, deed reference Volume OR153, Page 593, Hocking County Recorder's Office. This survey was based upon information obtained from tax maps, deed descriptions, previous surveys, existing monumentation, existing public roads, and physical occupation. The reference bearing for this survey is the North line of Section 23 as South 89 degrees 46 minutes 43 seconds East. Bearings are based upon an assumed meridian and are to denote angles only. All iron pins set by this survey are 5/8" by 30" and are capped by a 1-1/4" plastic identification cap stamped LPG-6344. The above described property was surveyed by Larry P. Gerstner, Ohio Registered Surveyor No. 6344, on October 12, 2000.

Corroved - Mathematically Rocking County Engineer's Office

-77. fer DATE 10-20-00

Lawy P. Doctor

Survey by: Larry P. Gerstner - Engineering and Surveying 9 East Second Street, Suite A, Logan, Ohio 43138 385-4260



Seymour-Shaw & Associates, Inc.

Consulting Engineers & Surveyors

Bre. 24 ... 46Ac. NWPt.

Dover.

WILLIAM R. SHAW, P.E., P.S.FHONE615 WALHONDING AVE.GEORGE F. SEYMOUR, P.S.614: 385-4349LOGAN. OHIO 4.3138Description of Survey for David Leadbetter

Being a part of Fractional Lot 9 situate in Section 24, T13N, R16W, Green Township, Hocking County, State of Ohio, and more particularly described as follows:

Beginning at a 14 inch blazed oak tree found on the northwest corner of Section 24, T13N, R16W;

Thence with the north line of Section 24, North 85° 39' 44" East a distance of 1310.76 feet to a 5/8" iron pin set on the northeast corner of Fractional Lot 9;

Thence leaving said section line and with the east line of Fractional Lot 9, South 4° 56' 37" East a distance of 2389.71 feet to a 5/8" iron pin set in the center of Township Road 353;

Thence leaving the east line of said fractional lot and with the center of said road the following two courses: (1)South 57° 05' 10" West a distance of 76.56 feet to a 5/8" iron

pin, and

(2)South 56° 12' 53" West a distance of 100.00 feet to a 5/8" iron pin;

Thence leaving the center of said road, North 22° 49' 39" West a distance of 1247.11 feet to a 5/8" iron pin;

Thence North 77° 20' 11" West a distance of 805.90 feet to a 5/8" iron pin set on the west line of Section 24;

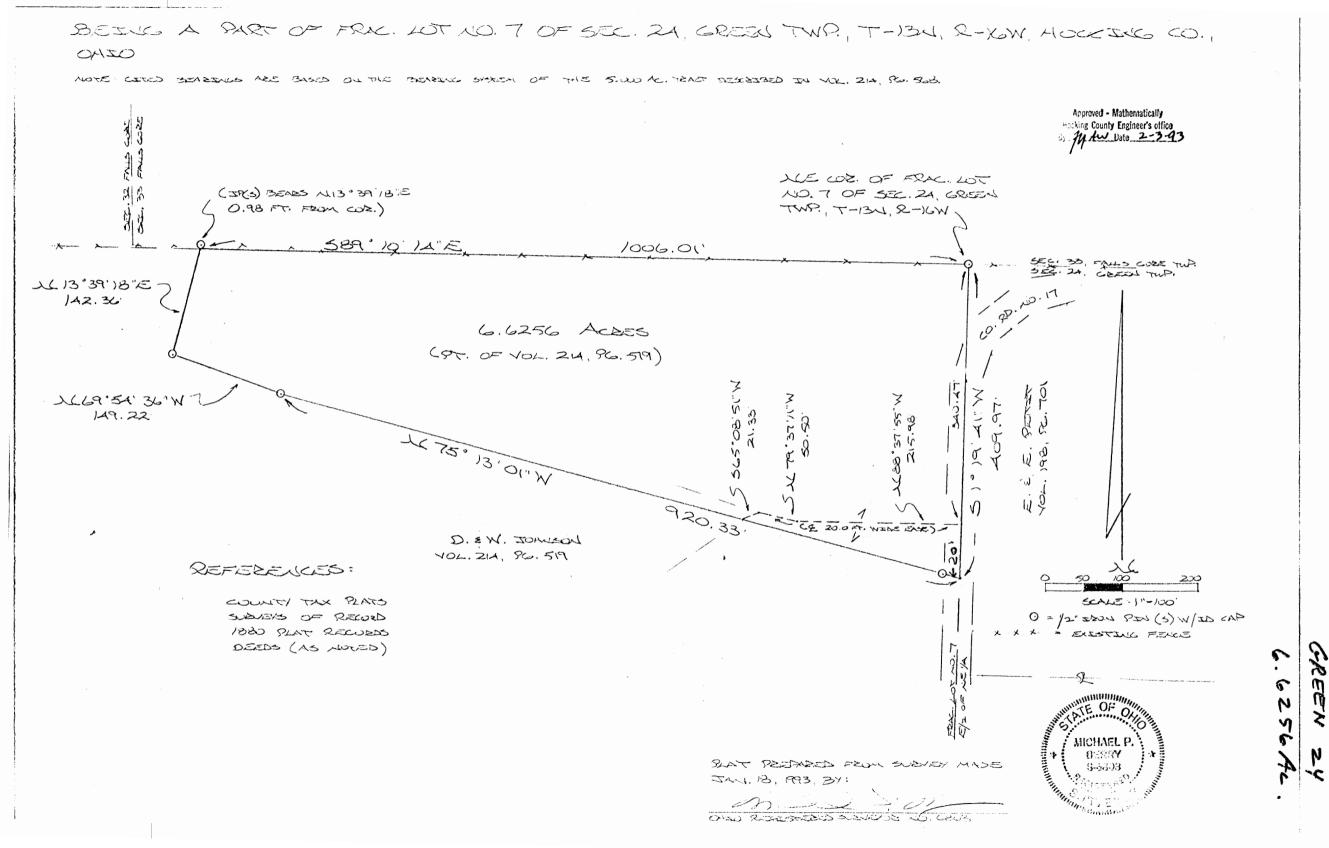
Thence with the west line of said section, North 5° 10' 47" West a distance of 1057.10 feet to the place of beginning, containing 46.00 acres, more or less, subject to the right of way of Township Road 351

The above described tract was surveyed by George F. Seymour, Ohis Registered Surveyor No. 6044, October 17, 1980.

Leorger Seymon

Approved - Mathematically Hocking County Engineer's Office 1 (m 2 Nor Dall dif- 5-00 -----BERT. Star

and the second



THIS PAGE LEFT BLANK INTENTIONALLY

DESCRIPTION OF SURVEY FOR MR, JERRY JOHNSON

Being a part of a tract of land last transferred in Vol. 214, Pg. 519, Hocking Co. Deed Records, situated in Frac. Lot No. 7 of Sec. 24, Green Twp., T-13N, R-16W, Hocking Co., Ohio, and being more particularly described as follows:

Beginning at an iron pin set on the NE corner of said Frac. Lot No. 7;

Thence, with the east line of said fractional lot, S 1 $^{
m o}$ 19' 41" W a distance of

409.97 ft. to a point, said point being in the center of Co. Rd. No. 17;

Thence, with a new line, N 75° 13' 01" W, passing an iron pin set at 21.91 ft., going a total distance of 920.33 ft. to an iron pin set;

Thence N 69° 54' 36" W a distance of 149,22 ft. to an iron pin set;

Thence N 13° 39' 18" E a distance of 142.36 ft. to a point on the north line of Sec. 24, said point being referenced by an iron pin set which bears N 13° 39' 18" E a distance of 0.98 ft.;

Thence, with said north section line, S 89° 10' 14" E a distance of 1006.01 ft. to the place of beginning, containing 6.6256 acres, more or less, and being subject to the right-of-way of Co. Rd. No. 17 and all valid easements.

Cited bearings are based on the bearing system of the 5.000 acre tract described in Vol. 214, Pg. 568.

All iron pins described as being set are $1/2" \ge 30"$ with an attached plastic identification cap.

The above description is the result of an actual survey made by Michael P. Berry, Ohio Registered Surveyor No. 6803, on January 18, 1993.

Approved - Mathematically Hocking County Engineer's office MACO Date 2 - 2-93

P. Berry #680

DESCRIPTION OF 20,0 FT. WIDE EASEMENT (TO BE RETAINED BY GRANTOR)

Being a non-exclusive 20.0 ft. wide easement for the purpose of ingress & egress across part of Frac. Lot No. 7 of Sec. 24, Green Twp., T-13N, R-16W, Hocking Co., Ohio. The centerline of said easement is described as follows:

Beginning at a point on the east line of said Frac. Lot No. 7, said point being in the center of Co. Rd. No. 17 and being referenced by an iron pin set on the NE corner of said Frac. Lot which bears N 1° 19' 41" E a distance of 340.47 ft.;

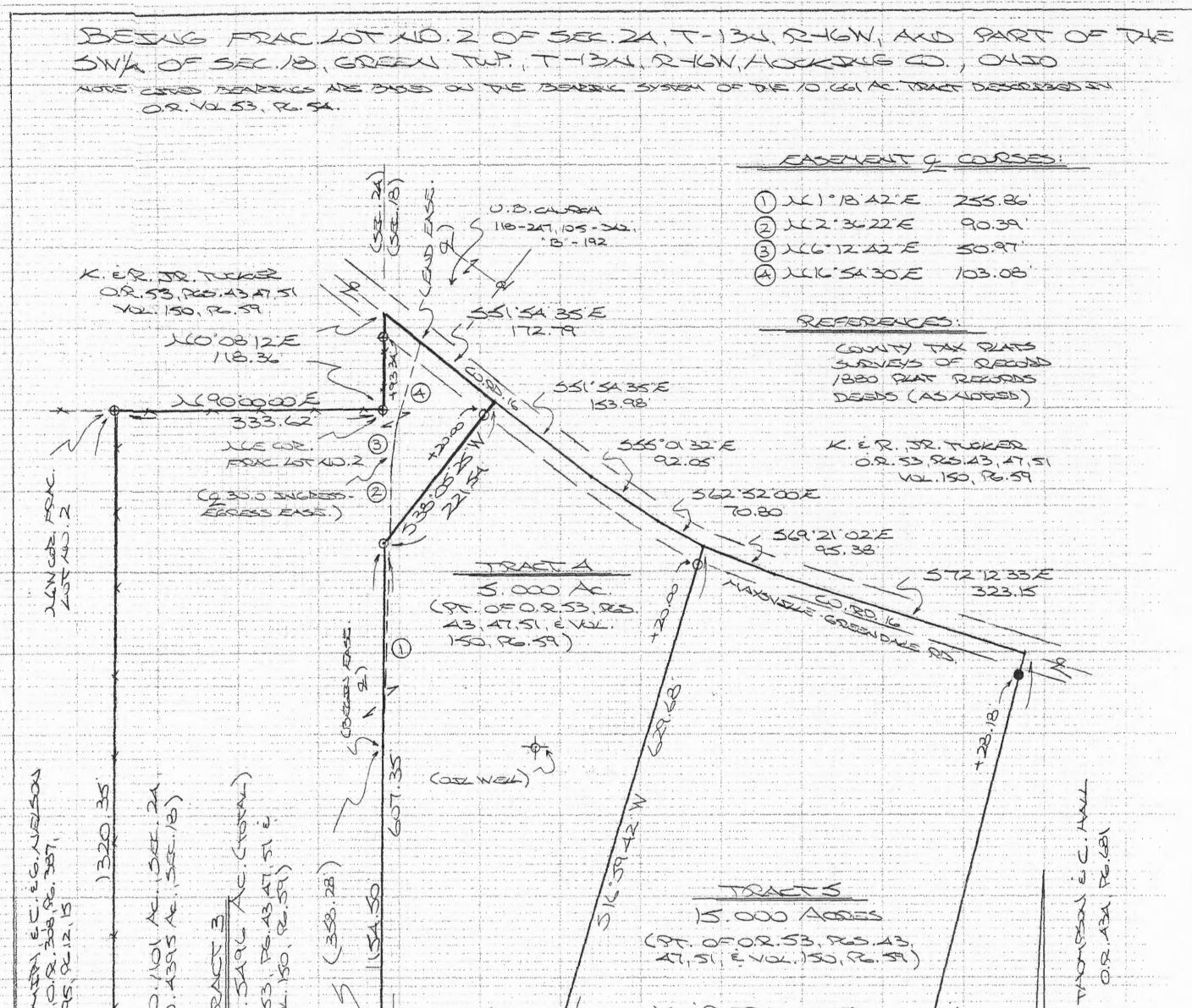
Thence leaving Co. Rd. No. 17 and with the center of an existing private drive the following three (3) courses:

- 1) N 88° 37' 55" W a distance of 215.98 ft. to a point;
- 2) N 79^o 37' 11" W a distance of 50,50 ft, to a point;
- 3) S 65^o 08' 57" W a distance of 21.33 ft. to a point of termination on the south line of the previously described 6.6256 acre tract.

The above description is the result of an actual survey made by Michael P. Berry, Ohio Registered Surveyor No. 6803, on January 18, 1993.

Earcman Approved - Mathematically-Hocking County Engineer's office 4 Aw Date 2-3-13

803



2.432, PL. 652,0 K. ER. JR. TUCKER U LL89 SIAB W. 0.62.432 ĉ 0.8 d d ----50 100 200 (SCALE)=100) 0 0 = 5/3 × 30 2001 521(5) W/4 Y COMPENDE JOS CAP STANDED "MSB 5-6803" = 5/3 × 30' IRON PIN (925). NB SER) AS DESCEIBED ABOVE € = 1/2 × 30" 52001 921 (9200. NY S SET) W/1" PASTE ID CAP STAMPED "MPBS-6803" 334.32 589-26 38 W APPROVED MATHEMATICALLY Hocking County Engineer's Office By: 7 Date: M. OBD. 28 Y. 10 SEGE, PRAC. 0 200,2 GEL 18 504.04 $\left(\begin{array}{c} 0 \\ 3 \\ 5 \\ 5 \\ \end{array}, 23 \right)$ (33.17) 589:33:43 W 5W COR.55.18, 5E COR. 53E. 24, R.T. GOFF GREEN TWP. GREEN TUP. YOL. 113, PE. 650 MICHAEL PLAT PREPARED FROM OURVEYS MADE BERRY JULY 25, 2007, AND JULE 10, 2010, BY: 5-0002 Barrent (6-23-0) SURVE 0460 REGISTERED (2001/2002 /40.6803

DESCRIPTION OF SURVEY FOR MR. & MRS. RAYMOND TUCKER, JR.

TRACT"3":

Being a part of the tracts of land described in Vol. 53, Pgs. 43, 47, & 51, Hocking Co. Official Records, and being all of Frac. Lot No. 2 of Sec. 24, T-13N, R-16W, and part of the SW ¼ of Sec. 18, Green Twp., T-13N, R-16W, Hocking Co., Ohio, and being more particularly described as follows:

Beginning at an iron pin set on the SE corner of said Frac. Lot No. 2 from which an iron pin set on the SE corner of Sec. 24 bears S 0 degrees 08' 12" W a distance of 155.81 ft.;

Thence S 89 degrees 26' 38" W a distance of 334.32 ft. to an iron pin set on the SW corner of Frac. Lot 2;

Thence N 0 degrees 09' 58" E a distance of 1320.35 ft. to a ¹/₂" iron pin previously set on the NW corner of Frac. Lot 2;

Thence N 90 degrees 00' 00" E a distance of 333.62 ft. to a $\frac{1}{2}$ " iron pin previously set on the NE corner of Frac. Lot 2;

Thence, with the west line of Sec. 18, N 0 degrees 08' 12" E, passing a ¹/₂" iron pin

previously set at 93.34, going a total distance of 118.36 ft. to a point in the center of Co. Rd. 16 (Maysville-Greendale Rd.);

Thence, leaving said section line and with the centerline of Co. Rd. 16, S 51 degrees 54' 35" E a distance of 172.79 ft. to a point;

Thence, leaving Co. Rd. 16 and with a new line, S 38 degrees 05' 25" W, passing an iron pin set at 20.00 ft., going a total distance of 221.54 ft. to an iron pin set on the east line of Sec. 24;

Thence, with said section line, S 0 degrees 08' 12" W, passing an iron pin set at 607.35 ft., going a total distance of 1154.50 ft. to the place of beginning, containing 0.4395 acre in Sec. 18

and 10.1101 acres in Sec. 24, making a total of 10.5496 acres, more or less, and being subject to the right-of-way of Co. Rd. 16 and all valid easements.

Cited bearings are based on the bearing system of the 10.661 Ac. tract described in O.R. Vol. 53, Pg. 54.

All iron pins described as being set are 5/8" X 30" with a 1 ¹/₄" plastic I.D. cap stamped "M.P.B. S-6803".

All ¹/₂" iron pins described as being previously set are ¹/₂" x 30" with a 1" plastic I.D. cap stamped "M.P.B. S-6803".

The above description is the result of an actual survey made by Michael P. Berry, Ohio Registered Surveyor No. 6803, on July 25, 2007 and June 10, 2010.

APPROVED MATHEMATICALLY Hocking County Engineer's Office By: 1/1 Date: M.06D 28 Y. 10

Michael P. Berry #6803 (6-23.10

DESCRIPTION OF SURVEY FOR MR. & MRS. RAYMOND TUCKER, JR.

FRACT

Being a part of a tract of land described in Vol. 53, Pgs. 43, 47, & 51, Hocking Co. Official Records, situated in the SW ¼ of Sec. 18, Green Twp., T-13N, R-16W, Hocking Co., Ohio, and being more particularly described as follows:

Beginning at an iron pin set on the west line of Sec. 18 from which an iron pin set on the SW corner of said section bears S 0 degrees 08' 12" W a distance of 702.96 ft.;

Thence, with said west section line, N 0 degrees 08' 12" E a distance of 607.35 ft. to an iron pin set;

Thence, with a new line, N 38 degrees 05' 25" E, passing an iron pin set at 201.54 ft., going a total distance of 221.54 ft. to a point in the center of Co. Rd. 16 (Maysville-Greendale Rd.);

Thence with the centerline of said Co. road the following three (3) courses:

1) S 51 degrees 54' 35" E a distance of 153.98 ft. to a point;

2) S 55 degrees 01' 32" E a distance of 92.05 ft. to a point;

3) S 62 degrees 52' 00" E a distance of 70.80 ft. to a point;

Thence leaving Co. Rd. 16 and with new lines the following two (2) courses:

- 1) S 16 degrees 59' 42" W, passing an iron pin set at 20.00 ft., going a total distance of 629.68 ft. to an iron pin set;
- N 89 degrees 51' 48" W a distance of 213.69 ft. to the place of beginning, containing 5.000 acres, more or less, and being subject to the right-of-way of Co. Rd. 16 and all valid easements.

Cited bearings are based on the bearing system of the 10.661 Ac. tract described in O.R. Vol. 53, Pg. 54.

All iron pins described as being set are 5/8" X 30" with a 1 ¹/₄" plastic I.D. cap stamped "M.P.B. S-6803".

The above description is the result of an actual survey made by Michael P. Berry, Ohio Registered Surveyor No. 6803, on July 25, 2007 and June 10, 2010.

APPROVED MATHEMATICALLY Hocking County Engineer's Office By: <u>7</u> Date: M. <u>06</u>D. <u>28</u>Y. <u>10</u>

Michael P. Berry #680 (6-28-0

DESCRIPTION OF SURVEY FOR MR. & MRS. RAYMOND TUCKER, JR.

TRACT"5":-

Being a part of a tract of land described in Vol. 53, Pgs. 43, 47, & 51, Hocking Co. Official Records, situated in the SW ¼ of Sec. 18, Green Twp., T-13N, R-16W, Hocking Co., Ohio, and being more particularly described as follows:

Beginning at an iron pin set on the SW corner of Sec. 18;

Thence, with the west line of said section, N 0 degrees 08' 12" E, passing an iron pin set on the SE corner of Frac. Lot No. 2 of Sec. 24 at 155.81 ft., going a total distance of 702.96 ft. to an iron pin set;

Thence with new lines the following two (2) courses:

- 1) S 89 degrees 51' 48" E a distance of 213.69 ft. to an iron pin set;
- 2) N 16 degrees 59' 42" E, passing an iron pin set at 609.68 ft., going a total distance of 629.68 ft. to a point in the center of Co. Rd. 16 (Maysville-Greendale Rd.);

Thence with the centerline of said Co. road the following two (2) courses:

1) S 69 degrees 21' 02" E a distance of 95.38 ft. to a point;

2) S 72 degrees 12' 33" E a distance of 323.15 ft. to a point;

Thence leaving Co Rd. 16 and with the west line of the 10.000 Ac. tract described in O.R. Vol. 434, Pg. 681, S 14 degrees 02' 48" W, passing an iron pin previously set at 28.18 ft., going a total distance of 1204.42 ft. to an iron pin previously set on the south line of Sec. 18;

Thence, with said south line, S 89 degrees 33' 43" W a distance of 504.04 ft. to the place of beginning, containing 15.000 acres, more or less, and being subject to the right-of-way of Co. Rd. 16 and all valid easements.

Cited bearings are based on the bearing system of the 10.661 Ac. tract described in O.R. Vol. 53, Pg. 54.

All iron pins described as being set or previously set are 5/8" X 30" with a 1 ¹/₄" plastic I.D. cap stamped "M.P.B. S-6803".

The above description is the result of an actual survey made by Michael P. Berry, Ohio Registered Surveyor No. 6803, on July 25, 2007 and June 10, 2010.

APPROVED MATHEMATICALLY Hocking County Engineer's Office Date: M.06 D.18Y.10

Michael P. Berry #6803

DESCRIPTION OF EASEMENT CENTERLINE

Being a 30.0 ft. wide easement for the purpose of ingress and egress across part of the tracts described in O.R. Vol. 53, Pgs. 43, 47, & 51, situated in Frac. Lot No. 2 of Sec. 24, T-13N, R-16W, and in the SW ¼ of Sec. 18, Green Twp., T-13N, R-16W, Hocking Co., Ohio. The centerline of said easement is described as follows:

Beginning at a point on the west line of Sec. 18 from which the SW corner of said section bears S 0 degrees 08' 12" W a distance of 1061.24 ft., said point being in the approximate centerline of an existing private roadway;

Thence with the approximate centerline of said roadway the following four (4) courses:

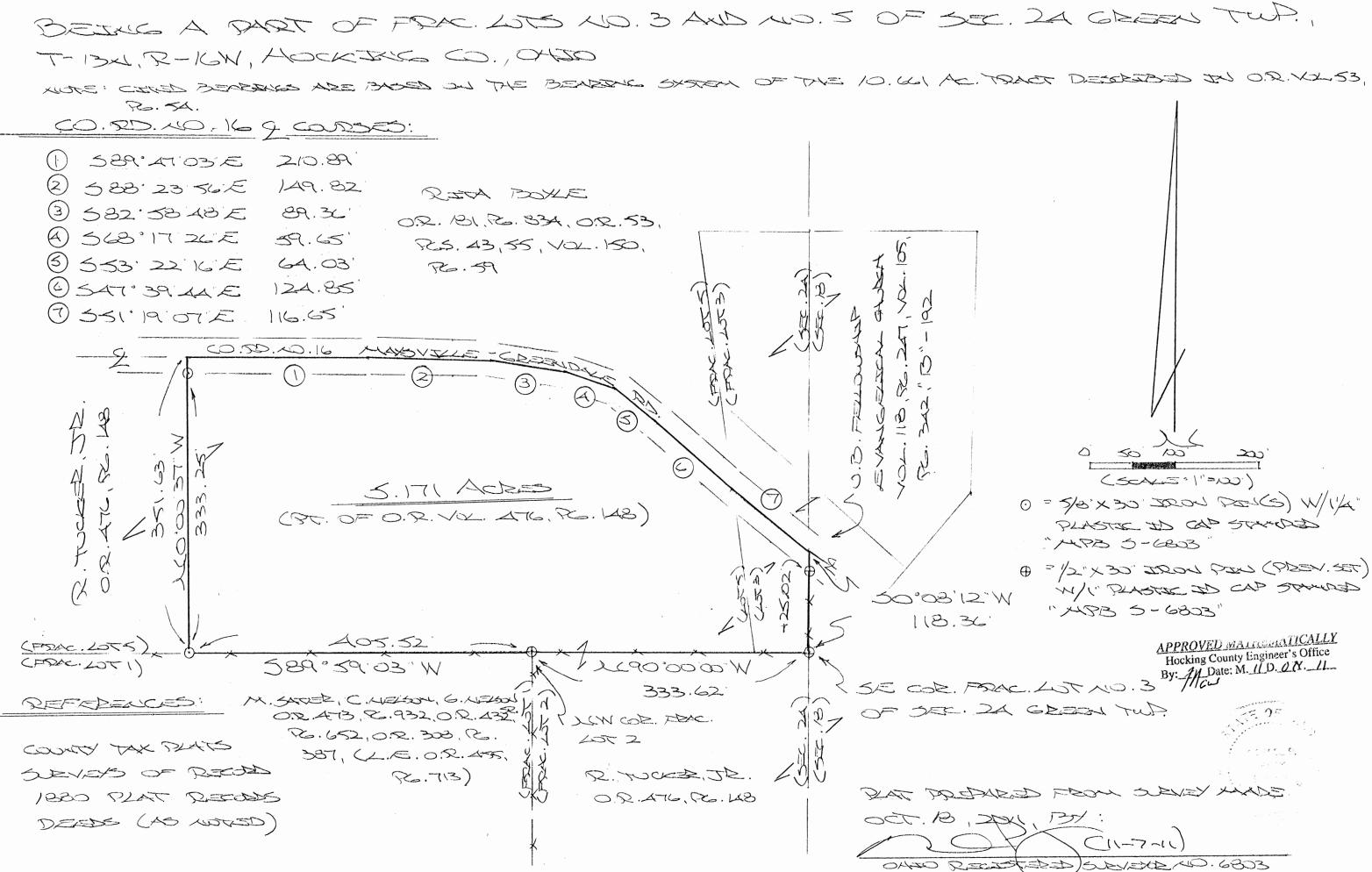
- 1) N 1 degrees 18' 42" E a distance of 255.86 ft. to a point;
- 2) N 2 degrees 36' 22" E a distance of 90.39 ft. to a point;'
- 3) N 6 degrees 12' 42" E a distance of 50.97 ft. to a point;
- 4) N 16 degrees 54' 30" E a distance of 103.08 ft. to a point of termination in the centerline of Co. Rd. 16 (Maysville-Greendale Rd.).

Cited bearings are based on the bearings system of the 10.661 Ac. tract described in O.R. Vol. 53, Pg. 54.

The above description is the result of an actual survey made by Michael P. Berry, Ohio Registered Surveyor No. 6803, on July 25, 2007 and June 10, 2010.

APPROVED MATHEMATICALLY Hocking County Engineer's Office By: 10 Date: M. 0bD. 28Y. 10 Ease ment Only

Michael P. Berry #6803



0 50 00 200 (SCAX==1"=200) 0 = 5/8' × 30' 2000 Davis) W/11/4" PLASTIC ID CAP STAND "MPB 5-6803 € = 1/2"×30" JRON FIN (PEN. 55T) W/1" PLASTER ID CAP STANDED "MSB 5-6803" APPROVED MAINEMATICALLY Hocking County Engineer's Office By: A Date: M. 11 D. O.N. 11 OF SEC. 24 GREEN TWP. PLAT PROPARED FROM SEVEN MADE C11-7-11 5 AVEXA NO. 6803

DESCRIPTION OF SURVEY FOR MR. GARY TUCKER

Being a part of a tract of land described in Vol. 476, Pg. 148, Hocking Co. Official Records, situated in Frac. Lots No. 3 and No. 5 of Sec. 24 Green Twp., T-13N, R-16W, Hocking Co., Ohio, and being more particularly described as follows:

Beginning at an iron pin previously set on the SE corner of Frac. Lot No. 3;

Thence, with the south line of Frac. Lots No. 3 and No. 5, N 90 degrees 00' 00" W a distance of 333.62 ft. to an iron pin previously set on the NW corner of Frac. Lot No. 2 of Sec. 24;

Thence, continuing with the south line of Frac. Lot No. 5, S 89 degrees 59' 03" W a distance of 405.52 ft. to an iron pin set;

Thence, with a new line, N 0 degrees 00' 37" W, passing an iron pin set at 333.25 ft., going a total distance of 351.63 ft. to a point in the center of Co. Rd. No. 16 (Maysville-Greendale Rd.);

Thence with the centerline of said Co. road the following seven (7) courses:

- 1) S 89 degrees 47' 03" E a distance of 210.89 ft. to a point;
- 2) S 88 degrees 23' 56" E a distance of 149.82 ft. to a point;
- 3) S 82 degrees 58' 48" E a distance of 89.36 ft. to a point;
- 4) S 68 degrees 17' 26" E a distance of 59.65 ft. to a point;
- 5) S 53 degrees 22' 16" E a distance of 64.03 ft. to a point;
- 6) S 47 degrees 39' 44" E a distance of 124.85 ft. to a point;
- S 51 degrees 19' 07" E a distance of 116.65 ft. to a point on the east line of Sec. 24;

Thence, leaving Co. Rd. 16 and with said section line, S 0 degrees 08' 12" W, passing an iron pin previously set at 25.02 ft., going a total distance of 118.36 ft. to the place of beginning, containing 5.171 acres, more or less, and being subject to the right-of-way of Co. Rd. 16 and all valid easements.

Cited bearings are based on the bearing system of the 10.661 Ac. tract described in O.R. Vol. 53, Pg. 54.

All iron pins described as being set are 5/8" X 30" with a 1 ¹/₄" plastic I.D. cap stamped "M.P.B. S-6803".

All iron pins described as being previously set are ½" X 30" with a 1" plastic I.D. cap stamped "M.P.B. S-6803".

The above description is the result of an actual survey made by Michael P. Berry, Ohio Registered Surveyor No. 6803, on October 18, 2011.

<u>APPROVED MATHEMATICALLY</u> Hocking County Engineer's Office By:<u>M____</u>Date: M.<u>|/_</u>D.<u>QTY._</u>[]

Michael P. Berry #6803 C11-7-11

BERGA PART OF FRAC. LOT NO.7 OF SEE. 24 GREERS TUP, T-13X, SR-KW, HOCKERS CD., 0450 KOTE CITED BEADERED ALE BASED ON THE BEADERS SARA OF THE 10.6962 AL. TRACT DESCRIBED JUO. 2. A55, PG. 626. DEPERACES. JE EP. MADERS COARTY TAX PLATS O.R. 455, 86.626 SLEVEKS OF RESUBL 1330 PLAT RECORDS SE CAR. 10.6962 DESTA (AS LODD) Ac., O.R. 455, 52. 626 DOCENTOE . W3. C. VOL. 214, 20.519 17 3.6676 Ac. (87. D= VUL. 214, PG. 519) A. CA. ST. ST. D. * W. HOLLES 212, 72.519 49.13'50"W 93.27 43'04'32"W 184.75 554,29°02,W 205 81.78 LOCHTOE . E 08.407, 85.719 O.R. 440, PG. 640 APPROVED MATHEMATICALLY Hocking County Engineer's Office By: CN Date: M. 1 D. 9 Y. 2012 (SCALE: 1=100) 0 = 5/3 × 30" IRON PEXS) W/(4" PLASTER JD CAP STANDED "MPB 5-6803" (T= Sox XO) JON Par (PEN. SET) AS DESCRIBED ABOVE SLAF PREDARED FROM JONEY MADE 5, 29, 2011 PSY: -9-12 REGISTED DENYEXE NO. 6803 OHSO

DESCRIPTION OF 3.6676 ACRE TRACT

Being a part of the tract of land described in Vol. 214, Pg. 519, Hocking Co. Deed Records, situated in Frac. Lot No. 7 of Sec. 24 Green Twp., T-13N, R-16W, Hocking Co., Ohio, and being more particularly described as follows:

Beginning at an iron pin previously set on the SE corner of the 10.6962 Ac. tract described in O.R. Vol. 455, Pg. 626;

Thence, with the easterly boundary of said 10.6962 Ac. tract, N 15 degrees 54' 42" E a distance of 172.77 ft. to an iron pin set;

Thence with new lines the following two (2) courses:

- 1) S 50 degrees 16' 38" E a distance of 344.24 ft. to an iron pin set;
- 2) S 35 degrees 49' 20" E, passing an iron pin set at 114.49 ft., going a total

distance of 154.80 ft. to a point in the center of Twp. Rd. 353 (Clay Hill Rd.); Thence with the centerline of said Twp. road the following three (3) courses:

- 1) S 49 degrees 13' 50" W a distance of 93.27 ft. to a point;
- 2) S 43 degrees 04' 32" W a distance of 184.75 ft. to a point;
- 3) S 54 degrees 29' 02" W a distance of 81.78 ft. to a point;

Thence leaving Twp. Rd. 353 and with new lines the following two (2) courses:

- 1) N 46 degrees 52' 45" W, passing an iron pin set at 27.34 ft., going a total distance of 392.50 ft. to iron pin set;
- N 43 degrees 36' 40" E a distance of 213.31 ft. to the place of beginning, containing 3.6676 acres, more or less, and being subject to the right-of-way of Twp. Rd. 353 and all valid easements.

Cited bearings are based on the bearing system of the 10.6962 Ac. tract described in O.R. Vol. 455, Pg. 626.

All iron pins described as being set or previously set are 5/8" X 30" with a 1 ¼" plastic I.D. cap stamped "M.P.B. S-6803".

The above description is the result of an actual survey made by Michael P. Berry, Ohio Registered Surveyor No. 6803, on Dec. 29, 2011.

APPROVED MATHEMATICALLY Hocking County Engineer's Office By: CU Date: M. 1 D. 9 Y. 2012

Michael P. Berry #6803 C_{1-q-12}

BERGA PART OF FRAC. 20T X10.7 OF SEC. 24 GREEN TUP, T-13N, R-KW, HOCKERS CO., 0450 KITE CITED BEADERIES ARE BASED ON THE BEADER YARA OF THE 10.6962 AL. TRACT DESCRIBED INO. 2. ASS, PG. 626. REPERCIS: Ģ J. EP.MACTEN CONTY TAX PLATS O.R. 455, No. 626 SLEVEKS OF RESID 1330 PLAT RECORDS SE CAR. 10.6962 DESELS (AS LODED) AC., O.R. A55, SL. Celly . 8. 2 626 D. EW. JOHNSON VOL. 214, (2.519 3 XD." 2 also 3.5432 Ac. (BT. OF VOL. 214, PE. 519) A. B. A. A. STOP Mai 212, 72.519 49-13:50 W 98.25' 543'04'32"W 184.75 554'29'02'W 5 81.78 LOCHOT. T 02.407, 80.719 O.R. AAO, PE. 640 APPROVED MATHEMATICALLY Hocking County Engineer's Office By: <u>CW</u> Date: M. <u>1</u> D. <u>9</u> Y. 2012 Revised CW 1 - 23 - 2012 22 /20 (SCALE: 1=100) 0 = 5/3. X 30. 2000 Dars) W/(1/4. PLASTER ID CAP STANDED "MPB 5-6803" (T=2.VESR) VER LOQUE (CX'6R = 0 AS DESCRIBED ABOVE SLAF PREMIRED FROM JEVEY MADE 29 2011, Der, 1-2-12 SAVE X2.10.68 SO DECISION REVIED: JAN. 18, 2012

DESCRIPTION OF 3.5432 ACRE TRACT

Being a part of the tract of land described in Vol. 214, Pg. 519, Hocking Co. Deed Records, situated in Frac. Lot No. 7 of Sec. 24 Green Twp., T-13N, R-16W, Hocking Co., Ohio, and being more particularly described as follows:

Beginning at an iron pin previously set on the SE corner of the 10.6962 Ac. tract described in O.R. Vol. 455, Pg. 626;

Thence, with the easterly boundary of said 10.6962 Ac. tract, N 15 degrees 54' 42" E a distance of 172.77 ft. to an iron pin set;

Thence with a new line, S 46 degrees 22' 45" E, passing an iron pin set at 456.19 ft., going a total distance of 496.11 ft. to a point in the center of Twp. Rd. 353 (Clay Hill Rd.);

Thence with the centerline of said Twp. road the following three (3) courses:

- 1) S 49 degrees 13' 50" W a distance of 98.25 ft. to a point;
- 2) S 43 degrees 04' 32" W a distance of 184.75 ft. to a point;

3) S 54 degrees 29' 02" W a distance of 81.78 ft. to a point;

Thence leaving Twp. Rd. 353 and with new lines the following two (2) courses:

- 1) N 46 degrees 52' 45" W, passing an iron pin set at 27.34 ft., going a total distance of 392.50 ft. to iron pin set;
- N 43 degrees 36' 40" E a distance of 213.31 ft. to the place of beginning, containing 3.5432 acres, more or less, and being subject to the right-of-way of Twp. Rd. 353 and all valid easements.

Cited bearings are based on the bearing system of the 10.6962 Ac. tract described in O.R. Vol. 455, Pg. 626.

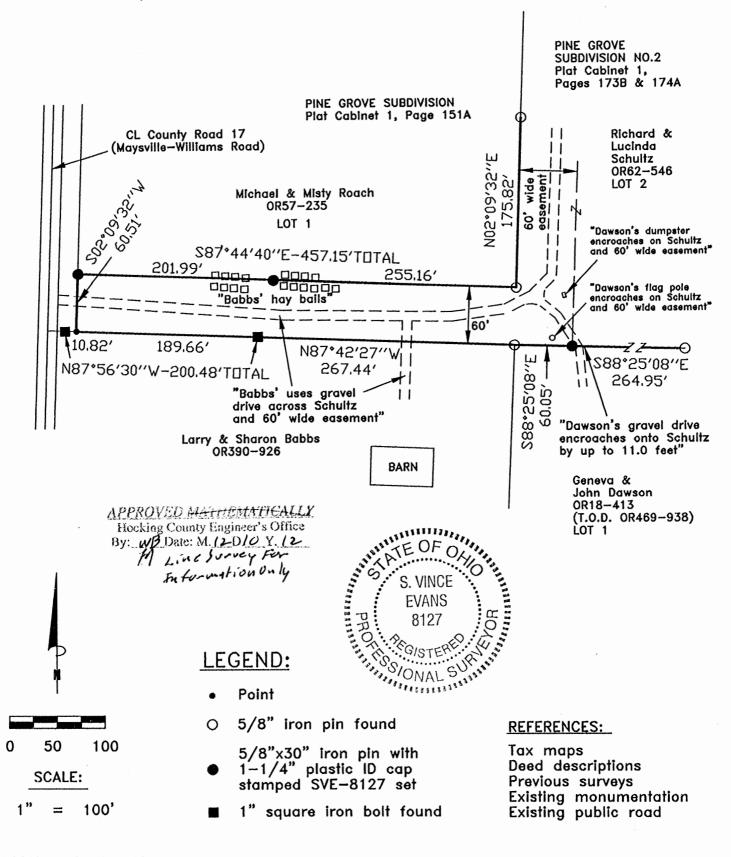
All iron pins described as being set or previously set are 5/8" X 30" with a 1 ¹/₄" plastic I.D. cap stamped "M.P.B. S-6803".

The above description is the result of an actual survey made by Michael P. Berry, Ohio Registered Surveyor No. 6803, on Dec. 29, 2011.

APPROVED MATHEMATICALLY Hocking County Engineer's Office By: CW_Date: M. 1_D 23 Y. 2012

Michael P. Berry #6803 (1-2x-12)

Situated in Green Township, Hocking County, Ohio; being part of the Northeast quarter of Section 24, Township 13, Range 16.



REFERENCE BEARING:

The south line of Lot 2 as South 88 degrees 25 minutes 08 seconds East. Bearings are based upon an assumed meridian and are to denote angles only.

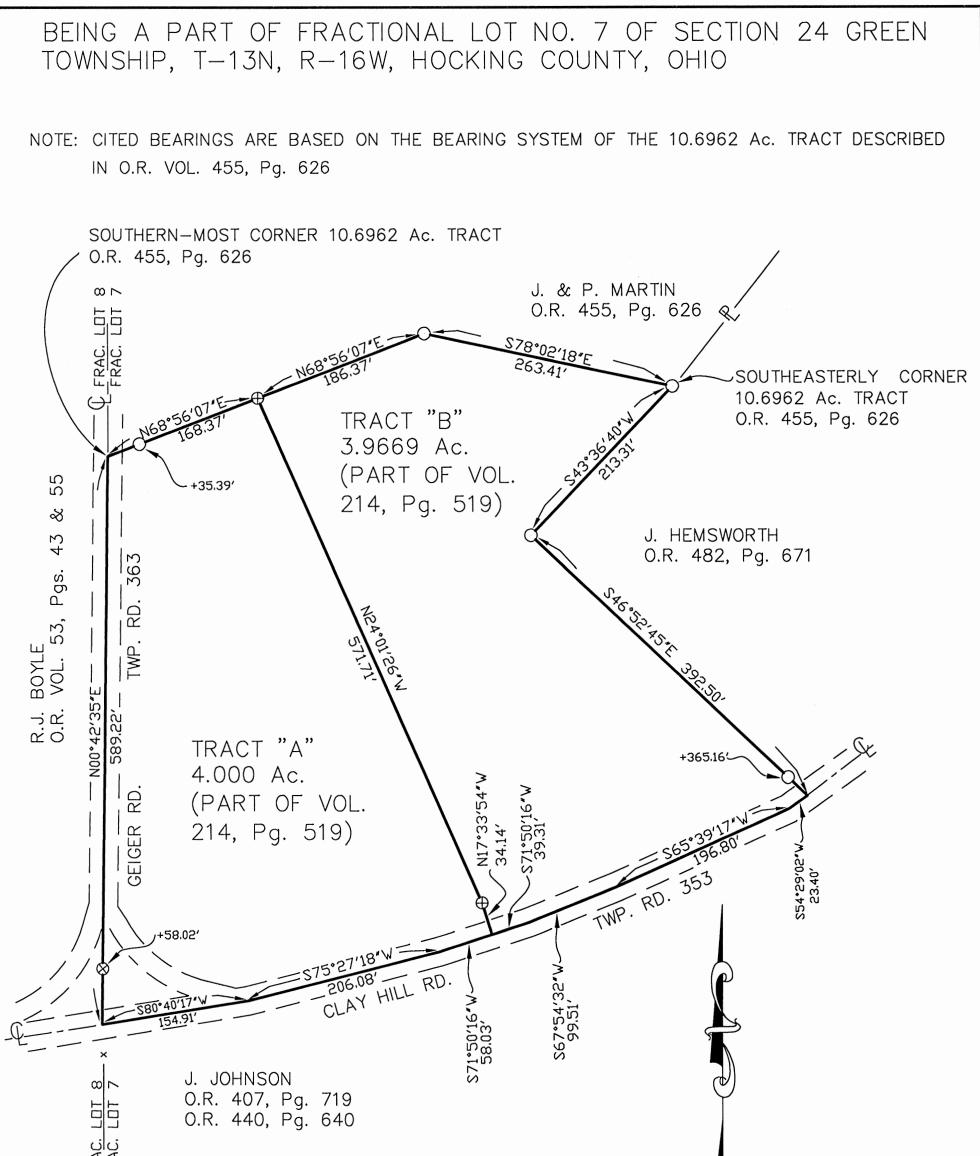
CERTIFICATION:

I hereby certify that an actual survey was made under my supervision of the premises shown hereon on the 4th day of December, 2012 and that the plat is a correct representation of the premises as described by said survey.

Surveyor No. 8127 Registered

Survey by:

S. Vince Evans Surveying — S. Vince Evans P.S. 8127 64103 Woodgeard Road, Creola, Ohio 45622 Phone (740) 380—3884 FAX (740) 596—5831



× <u>APPROVED MAINEMATICALLY</u> (IN FEET) Hocking County Engineer's Office 1 inch = 100 ft.	
× By: WB Date: M. 1 D. 2. Y. 20/4 CW LEGEND	
	/4" PLASTIC
$\bigcirc = 5/8" \times 30" \text{ IRON PIN (PREV. SET)}$ AS DESCRIBED ABOVE	
REFERENCES:	•

DESCRIPTION OF SURVEY FOR MR. & MRS. DON JOHNSON

TRACT "A":

Being a part of the tract of land described in Vol. 214, Pg. 519, Hocking Co. Deed Records, situated in Frac. Lot No. 7 of Sec. 24 Green Twp., T-13N, R-16W, Hocking Co., Ohio, and being more particularly described as follows:

Beginning at a point on the west line of said Frac. Lot No. 7, said point being the southernmost corner of the 10.6962 Ac. tract described in O.R. Vol. 455, Pg. 626;

Thence, with the southerly line of said 10.6962 Ac. tract, N 68 degrees 56' 07" E, passing an iron pin previously set at 35.39 ft., going a total distance of 168.37 ft. to an iron pin set;

Thence, with a new line, S 24 degrees 01' 26" E a distance of 571.71 ft. to an iron pin set;

Thence S 17 degrees 33' 54" E a distance of 34.14 ft. to a point in the center of Twp. Rd. 353 (Clay Hill Rd.);

Thence, with the centerline of said Twp. road the following three (3) courses:

1) S 71 degrees 50' 16" W a distance of 58.03 ft. to a point;

2) S 75 degrees 27' 18" W a distance of 206.08 ft. to a point;

3) S 80 degrees 40' 17" W a distance of 154.91 ft. to a point on the west line of Frac. Lot No. 7;

Thence, leaving Twp. Rd. 353 and with said west line and within the right-of-way of Twp. Rd. 363 (Geiger Rd.), N 0 degrees 42"35""E, passing an iron pin set at 58.02 ft., going a total distance of 589.22 ft. to the place of beginning, containing 4.000 acres, more or less, and being subject to the rights-of-way of Twp. Rd. 353, Twp. Rd. 363, and all valid easements.

Cited bearings are based on the bearing system of the 10.6962 Ac. tract described in O.R. Vol. 455, Pg. 626.

All iron pins described as being set or previously set are 5/8" X 30" with a 1 ¹/₄" plastic I.D. cap stamped "M.P.B. S-6803".

The above description is the result of an actual survey made by Michael P. Berry, Ohio Registered Surveyor No. 6803, on July 19, 2013.

APPROVED MATHEMATICALLY Hocking County Engineer's Office By: MB Date: M. 1 D. 2 Y. 2014 CN

Michael P #6803 Ber

DESCRIPTION OF SURVEY FOR MR. & MRS. DON JOHNSON

TRACT "B":

Being a part of the tract of land described in Vol. 214, Pg. 519, Hocking Co. Deed Records, situated in Frac. Lot No. 7 of Sec. 24 Green Twp., T-13N, R-16W, Hocking Co., Ohio, and being more particularly described as follows:

Beginning at an iron pin previously set on the southeasterly corner of the 10.6962 Ac. tract described in O.R. Vol. 455, Pg. 626;

Thence, with the westerly lines of the 3.5432 Ac. tract described in O.R. Vol. 482, Pg. 671, the following two (2) courses:

- 1) S 43 degrees 36' 40" W a distance of 213.31 ft. to an iron pin previously set;
- S 46 degrees 52' 45" E, passing an iron pin previously set at 365.16 ft., going a total distance of 392.50 ft. to a point in the center of Twp. Rd. No 353 (Clay Hill Rd.);

Thence, with the centerline of said Twp. road the following four (4) courses:

- 1) S 54 degrees 29' 02" W a distance of 23.40 ft. to a point;
- 2) S 65 degrees 39' 17" W a distance of 196.80 ft. to a point;
- 3) S 67 degrees 54' 32" W a distance of 99.51 ft. to a point;
- 4) S 71 degrees 50' 16" W a distance of 39.31 ft to a point;

Thence leaving Twp. Rd. 353 and with new lines the following two (2) courses:

- 1) N 17 degrees 33' 54" W a distance of 34.14 ft. to an iron pin set;
- 2) N 24 degrees 01' 26" W a distance of 571.71 ft. to an iron pin set on the southerly boundary of the previously cited 10.6962 Ac. tract;

Thence with said southerly boundary the following two (2) courses:

- 1) N 68 degrees 56' 07" E a distance of 186.37 ft. to an iron pin previously set;
- S 78 degrees 02' 18" E a distance of 263.41 ft. to the place of beginning, containing 3.9669 acres, more or less, and being subject to the right-of-way of

Twp. Rd. 353 and all valid easements.

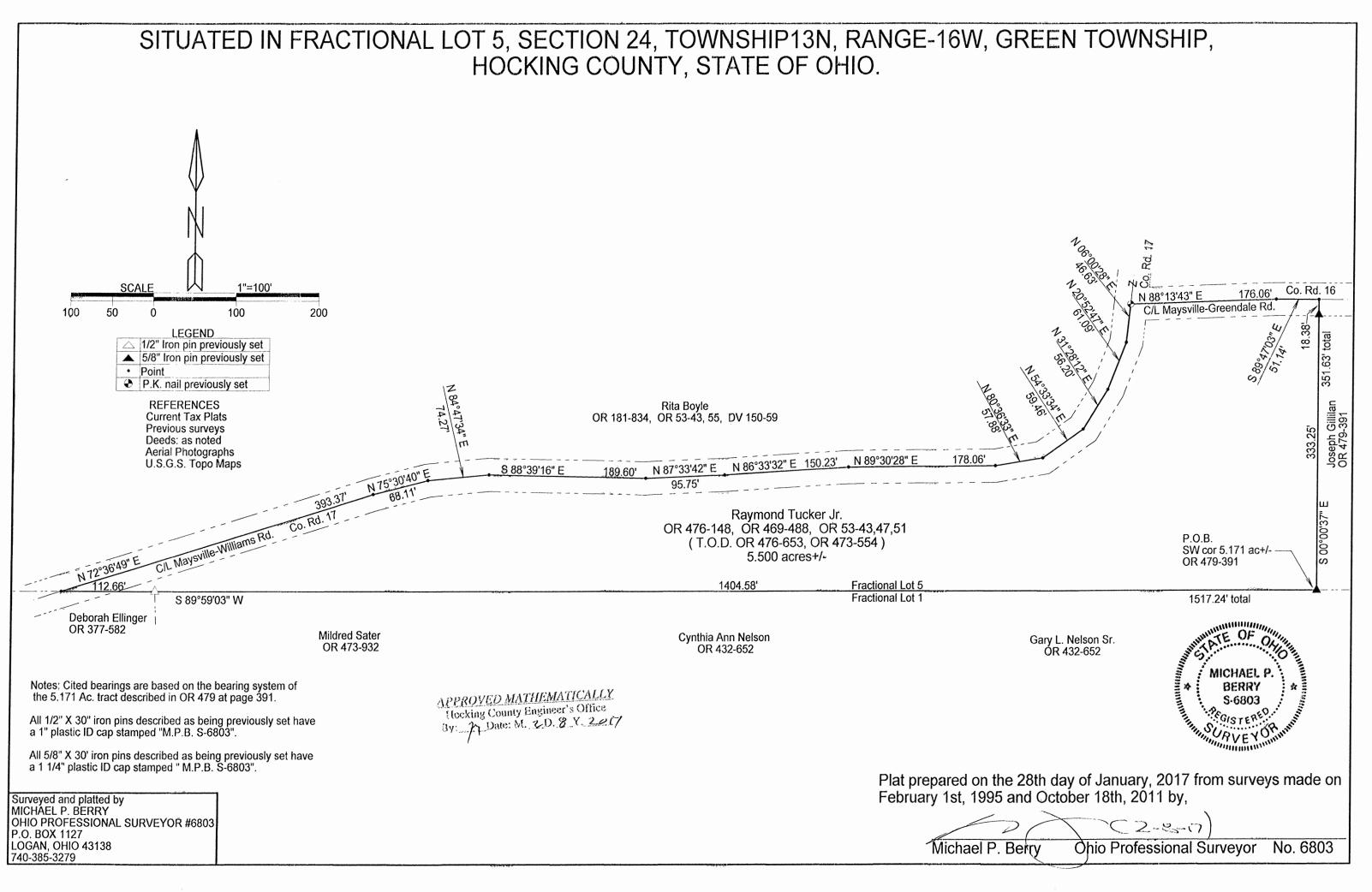
Cited bearings are based on the bearing system of the 10.6962 Ac. tract described in O.R. Vol. 455, Pg. 626.

All iron pins described as being set or previously set are 5/8" X 30" with a 1 ¹/₄" plastic I.D. cap stamped "M.P.B. S-6803".

The above description is the result of an actual survey made by Michael P. Berry, Ohio Registered Surveyor No. 6803, on July 19, 2013.

APPROVED MATHEMATICALLY Hocking County Engineer's Office By: WB Date: M. 1 D. 2 Y. 2014 W

Michael P. Berry #680 (1-2-w)



DESCRIPTION OF SURVEY FOR MR. RAYMOND TUCKER, JR.

Being a part of the tracts of land described in Vol. 53, Pg. 43, Vol. 469, Pg. 448, and Vol. 476, Pg. 148, Hocking County Official Records, situated in Frac. Lot No. 5 of Sec. 24, Green Twp., T-13N, R-16W, Hocking County, Ohio, and being more particularly described as follows:

Beginning at a 5/8" iron pin previously set on the SW corner of the 5.1710 Ac. tract described in O.R. 479, Pg. 391;

Thence, with the south line of Frac. Lot No. 5, S 89 degrees 59' 03" W, passing a ½" iron pin previously set at 1404.58 ft., going a total distance of 1517.24 ft. to a point in the center of County Rd. No. 17 (Maysville-Williams Rd.);

Thence with the centerline of said County Rd. No. 17 the following twelve (12) courses:

- 1) N 72 degrees 36' 49" E a distance of 393.37 ft. to a point;
- 2) N 75 degrees 30' 40" E a distance of 68.11 ft. to a point;
- 3) N 84 degrees 47' 34" E a distance of 74.27 ft. to a point;
- 4) S 88 degrees 39' 16" E a distance of 189.60 ft. to a point;
- 5) N 87 degrees 33' 42" E a distance of 95.75 ft. to a point;
- 6) N 86 degrees 33' 32" E a distance of 150.23 ft. to a point;
- 7) N 89 degrees 30' 28" E a distance of 178.06 ft. to a point;
- 8) N 80 degrees 36' 33" E a distance of 57.88 ft. to a point;
- 9) N 54 degrees 33' 34" E a distance of 59.46 ft. to a point;
- 10) N 31 degrees 28' 12" E a distance of 56.20 ft. to a point;
- 11) N 20 degrees 52' 47" E a distance of 61.09 ft. to a point;
- 12) N 6 degrees 00' 28" E a distance of 46.63 ft. to a P.K. nail previously set in the center of Maysville-Greendale Rd. (County Rd. No. 16);

Thence with the centerline of said county road the following two (2) courses:

1) N 88 degrees 13' 43" E a distance of 176.06 ft. to a point;

2) S 89 degrees 47' 03" E a distance of 51.14 ft. to a point;

Thence, leaving County Rd. No. 16 and with the west line of said 5.1710 Ac. tract described in O.R. Vol. 479, Pg. 391, S 0 degrees 00' 37" E, passing a 5/8" iron pin previously set at 18.38 ft., going a total distance of 351.63 ft. to the place of beginning, containing 5.500 acres, more or less, and being subject to the rights-of-way of County Rd. 16, County Rd. 17, and all valid easements.

Cited bearings are based on the bearing system of the 5.1710 Ac. tract described in O.R. Vol. 479, Pg. 391.

All ½" iron pins described as being previously set are ½" X 30" with a 1" plastic I.D. cap stamped "M.P.B. S-6803".

All 5/8" iron pins described as being previously set are 5/8" X 30 with a 1 ¹/₄" plastic I.D. cap stamped "M.P.B. S-6803".

The above description was prepared on Jan. 28, 2017, from surveys made Feb. 1, 1995 and Oct. 18, 2011, by Michael P. Berry, Ohio Registered Survey No. 6803.

APPROVED MALHEMATICALLY Hocking County Engineer's Office By: 1 Date: M. 2D. 8.Y. 2017 OF OF OF ICHAEL BERRY 5.6803 SURV SURV URVEY

(2-3-m) Michael P. Berry #6803

KEVIN CANNON SURVEYING 7945 TWP. RD. 114 NE New Lexington, Ohio 43764

(740) 342 - 2835

Bearings shown herein are based on the West Line of Section 18 as being North 00 Degrees 00 Minutes 00 Seconds East. Data References: USGS maps, tax maps, deed descriptions and existing monumentation. This survey is subject to any facts that may be disclosed by a full and accurate title search. Scale 1" = 40' N NAMES AND ADDRESS OF TAXABLE A 0 40' 80' Board of Green Township Trustees DV 177 Pg. 621 Fractional Lot 3 138.81' Total Rita Boyle OR 181 Pg. 834 OR 53 Pg. 43, 55 W"10'1E°7 N ,14.03, Total DV 150 - 59 Trustees of the Followship Evangelical United Brethern Church V. 118 Pg. 247 Trustees of the Society of United Brethren in Christ B - 192 0.376 Acres Total 0.288 Acres Section 24 (Fractional Lot 3) $- \frac{24}{2}$ (Fractional Lot 3) $- \frac{24}{2}$ 30.00' Offset 0.088 Acres Raymond Tucker Jr. OR 476 - 148 ENTAYSVIILE CIRCUIDATE Rd. OR 469 - 448 APPROVED TOR TRAVSFER Hocking County Engineer's Office By: A Date: M. 9. 0. 259 2011 Co. Rd. 16 OR 53 - 43, 47, 51 DV 150 - 59 100.00 8y:_ Trustees of the Followship Evangelical United Brethern Church V. 105 Pg. 342 Joseph Gillilan OR 479 Pg. 391 30.00' [I] Offset ["00'00°0 N 118.36 AND THE C. KEVIN CANNON S-7224 C. STERES SIONAL SUITHING SIONAL SUITH S/E Corner of Fractional Lot 3 of Section 24 1/2" Rebar Fd. Kevin Cannon Reg. # 7224 LEGEND Survey For: Unithed Brethren Church Iron Pin Set 5/8" Sucker Rod, 30" Long With 1.25" Plastic ID Cap KCS # 7224 State: Ohio County: Hocking Township: Green 0 Iron Pin Found T - 13N, R - 16W Section: 18 & 24 (Fractional Lot 3) A Railroad Spike Set City or Village: N/A Fence -X-

KEVIN CANNON SURVEYING 7945 TWP. RD. 114 NE NEW LEXINGTON, OHIO 43764

Situated in the State of Ohio, County of Hocking, Township of Green, T-13N, R-16W, being a part of Trustees of the Society of United Brethern in Christ (Deed Volume B-192) and all of Trustees of the Fellowship Evangelical United Brethern Church (Deed Volume 105 Pg. 342), being a part of Section 18 & Section 24 (Fractional Lot 3), and more particularly described as follows:

Beginning at a ¹/₂" rebar found at the Southeast Corner of Fractional Lot 3 of Section 24; thence along the East Line of Section 24 (Fractional Lot 3) North 00 Degrees 00 Minutes 00 Seconds East 118.36 feet to a railroad spike set in the centerline of Maysville - Greendale Rd. (Co. Rd. 16) and the place of beginning;

Thence leaving said line along said centerline North 51 Degrees 27 Minutes 19 Seconds West 116.65 feet to a railroad spike set;

Thence leaving said centerline along the West Line of Fractional Lot 3 North 07 Degrees 31 Minutes 01 Seconds West 138.81 feet to an iron pin set, passing an iron pin set at 30.00 feet;

Thence leaving said Fractional Lot 3 South 52 Degrees 26 Minutes 00 Seconds East 214.93 feet to an iron pin set, passing into Section 18 at 138.01 feet;

Thence South 37 Degrees 34 Minutes 00 Seconds West 100.00 feet to the place of beginning, passing an iron pin set at 70.00 feet, containing 0.376 acres total, being 0.088 acres in Section 18, being 0.288 acres in Section 24 (Fractional Lot 3), more or less, subject to all legal highways and easements. Surveyed By Kevin Cannon, Reg. # 7224, September 6, 2017.

Subject to Maysville - Greendale Rd. (Co. Rd. 16) R/W.

Iron pins set are 5/8 inch rebar 30 inches long, with plastic ID caps stamped KCS # 7224..

Bearings are based on the West Line of Section 18 as being North 00 Degrees 00 Minutes 00 Seconds East.

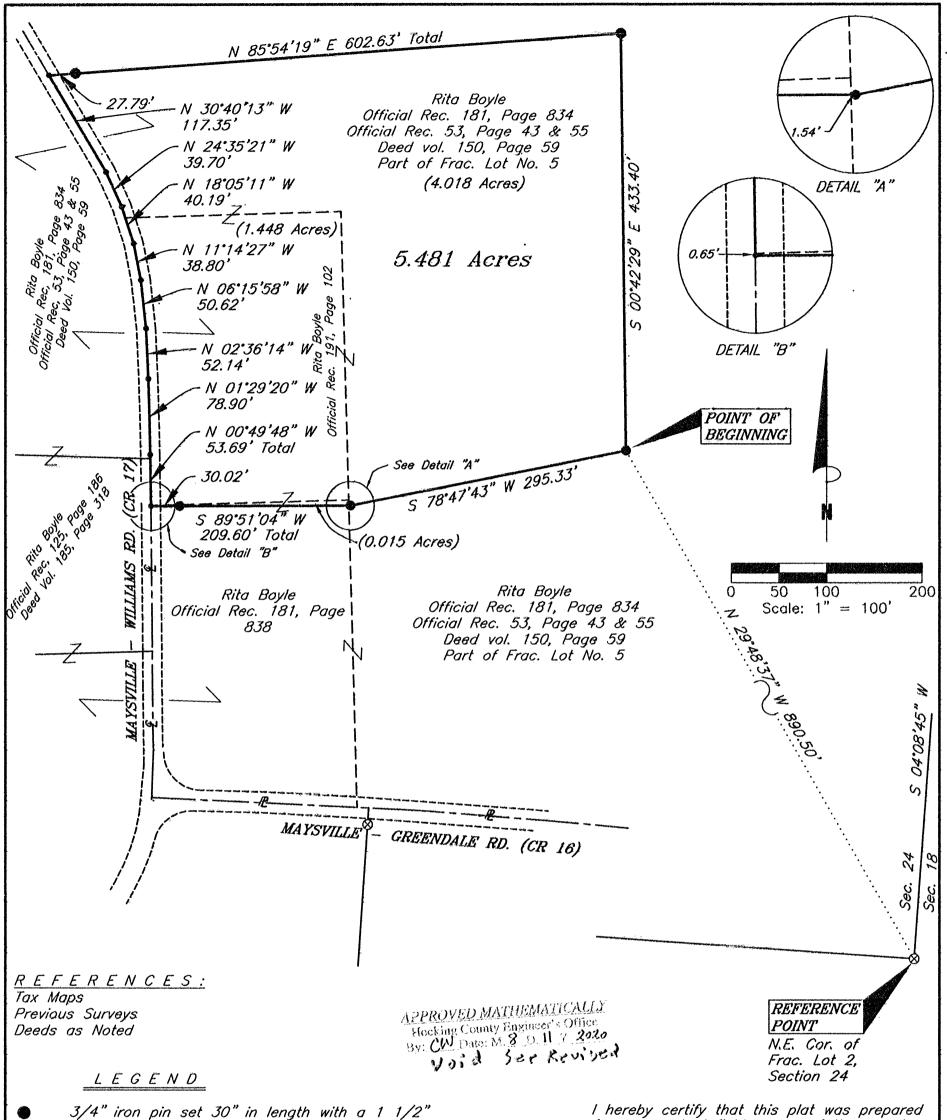
This description was written from a survey made by Kevin Cannon PS 7224, September 6, 2017.

KEVIN CANNON REG. NO. 7224

9/6/12 DATE



<u>APPROVED FOR GRANSFER</u> Hocking County Engineer's Office Y: <u>17</u> Date: M. <u>9</u> D.**25**Y. **2011**



- plastic ID cap inscribed "DTK SITE SOLUTIONS"
- ⊗ 5/8" iron pin found with plastic ID cap inscribed "MPB S−6803"

• Point

NOTE:

The bearing system for this plat is based on evidence found on the East line of Section 24 and bears S 04 08' 45" W and is for the determination of angles only. from an actual field survey of the premises in <u>July</u> of 20<u>20</u> and from existing public records and that said plat correctly shows the limits of the parcel to be conveyed.

This certification was made by me on <u>7th</u> day of <u>Aug.</u>, 20<u>20</u>. this LUU Jelry L. Cassell

Ohio Professional Surveyor No. 6378

CASSELL Tow of S-6378	191, Page 102, Official Rec. 181, Page 834, Official Rec. 181, Page 838, Official Rec. 53, Page 43 & 55, and Deed Vol. 150, Page 59	FOR: Daniel Boyle BY: Jerry Cassell DATE: Aug. 7, 2020 PROJ. NO.: 1076 DTK		SITE SOLUTIONS 4315 PROFESSIONAL PKWY GROVEPORT, OH 43125 (614)567-6144
-----------------------------	---	---	--	---

DESCRIPTION OF A 5.481 ACRE PARCEL

Situated in the State of Ohio, County of Hocking, Township of Green and being a part of a parcel of land conveyed to Rita Boyle, (hereinafter referred to as "Grantor") in Official Record 191, Page 102, Official Record 181, Page 834, Official Record 181, Page 838, Official Record 53, Page 43 and 55 and Deed Volume 150, Page 59 and being a part of Fractional Lot 5, Section 24, Township 13, Range 16 and being more particularly described as follows:

Commencing for reference at a 5/8 inch iron pin found with a plastic identification cap inscribed "MPB S-6803" at the Northeast corner of Fractional Lot 2 of Section 24;

Thence N 29° 48' 37" W crossing Maysville-Greendale Road (County Road 16) and through the Grantor's lands a distance of 890.50 feet to an iron pin set, said iron pin being the **TRUE POINT OF BEGINNING** for the parcel herein described;

Thence through the Grantor's lands the following two (2) courses:

1) S 78° 47' 43" W a distance of 295.33 feet to an iron pin set;

2) S 89° 51' 04" W a distance of 209.60 feet to a point in the center of Maysville-Williams Road (County Road 17), passing the Easterly line of a parcel of land conveyed to Rita Boyle in Official Record 181, Page 838 at 1.54 feet and an iron pin set at 179.58 feet;

Thence through the Grantor's lands and along the center of Maysville-Williams Road the following eight (8) courses:

1) N 00° 49' 48 " W a distance of 53.69 feet to a point, passing the Northwesterly corner of the aforementioned Rita Boyle parcel as conveyed in Official Record 181, Page 838 and the Southwesterly corner of a parcel of land conveyed to Rita Boyle in Official Rec. 191, Page 102 at 0.65 feet;

2) N 01° 29' 20" W a distance of 78.90 feet to a point;

3) N 02° 36' 14" W a distance of 52.14 feet to a point;

4) N 06° 15' 58" W a distance of 50.62 feet to a point;

5) N 11° 14' 27" W a distance of 38.80 feet to a point;

6) N 18° 05' 11" W a distance of 40.19 feet to a point;

7) N 24° 35' 21" W a distance of 39.70 feet to a point;

8) N 30° 40' 13" W a distance of 117.35 feet to a point, said point being the Northwesterly corner of the parcel herein described:

Thence continuing through the Grantor's lands the following two (2) courses:

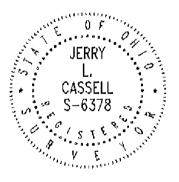
1) N 85° 54' 19" E a distance of 602.63 feet to an iron pin set (passing an iron pin set at 27.79 feet);

2) S 00° 42' 29" E a distance of 433.40 feet to the point of beginning, containing 5.481 Acres (0.015 Acres from Official Record 181, Page 838, 1.448 Acres from Official Record 191, Page 102 and 4.018 Acres from Official Record 181, Page 834, Official Record 53, Page 43 and 55 and Deed Volume 150, Page 59), more or less, and subject to all legal easements and rights of way of record.

All iron pins set are 3/4-inch iron pins 30" in length with 1 1/2 inch identification caps inscribed "DTK SITE SOLUTIONS."

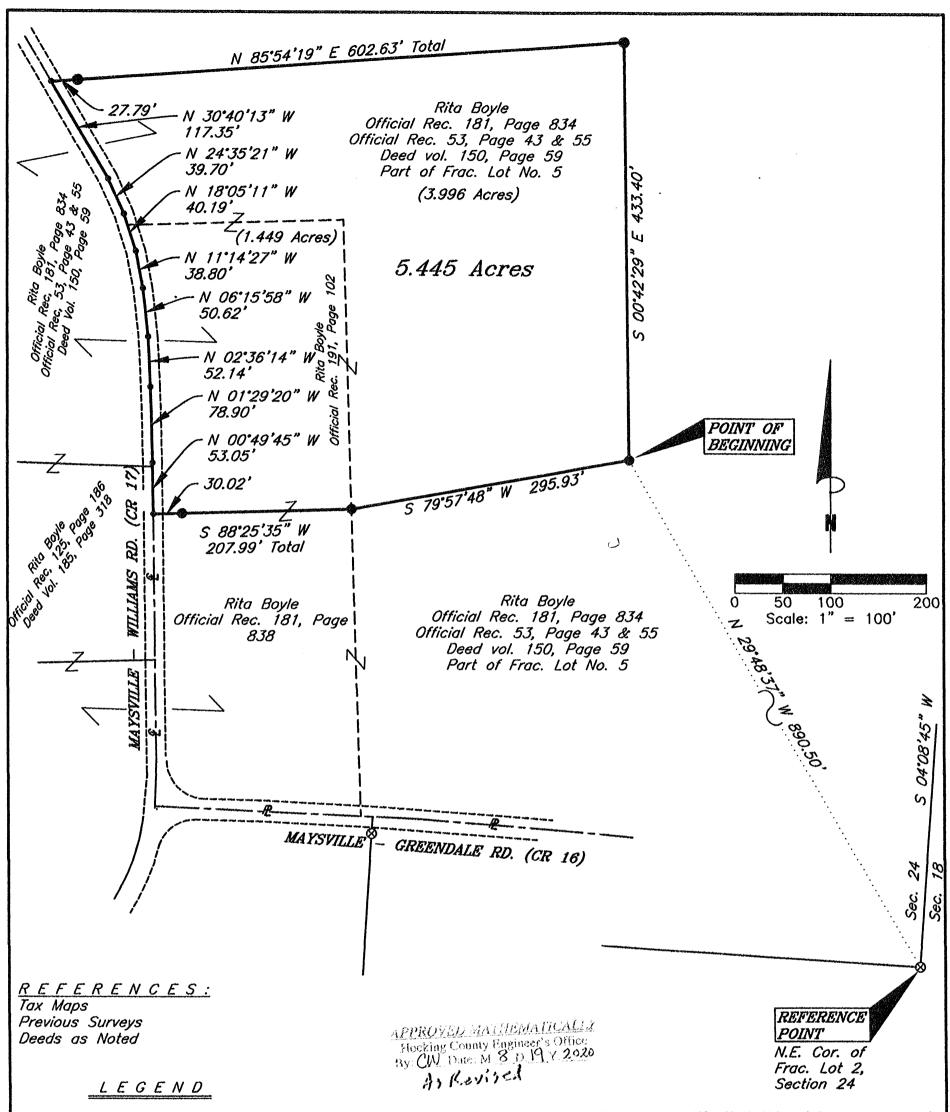
The bearing system for this description is based on evidence found on the East line of the Section 24, Township 13, Range 16 and bears S 04° 08' 45" W and is for the determination of angles only.

This description was prepared on August 7, 2020 by Jerry L. Cassell, Ohio Professional Surveyor No. 6378 for DTK Site Solutions, Ltd and is based on an actual field survey of the premises in July of 2020 and existing public records.



APPROVED MATHEMATICALLY Hocking County Engineer's Office By: CW Date: M. 8 13. 11 9 2020 Void bee Revised

Jerry Ł. Cassell. P.S



I hereby certify that this plat was prepared from an actual field survey of the premises in <u>July</u> of 20<u>20</u> and from existing public records and that said plat correctly shows the limits of the parcel to be conveyed.

- 3/4" iron pin set 30" in length with a 1 1/2plastic ID cap inscribed "DTK SITE SOLUTIONS"
- 5/8" iron pin found with plastic ID cap 8 inscribed "MPB S-6803"
- Point ۲

NOTE:

The bearing system for this plat is based on evidence found on the East line of Section 24 and bears S 04 08' 45" W and is for the determination of angles only.

This certification was made by me on this <u>Zth</u> day of <u>Aug.</u>, 2020. ULLE INN) Jerry L. Cassell

Ohio Professional Surveyor No. 6378

.

LUNE OF	PLAT OF SURVEY	^{FOR:} <i>Daniel Boyle</i>	
JERRY L CASSELL	or fund conveyed to kita boyle in official flec.	Jerry Cassell	$\left \frac{D}{K} \right \xrightarrow{SHE}{\text{solutions}} $
S-6378	Page 43 & 55, and Deed Vol. 150, Page 59	DATE: July 28, 2020 Rev. Aug. 18, 20 PROJ. NO.: 1076 DTK	4315 PROFESSIONAL PKWY GROVEPORT, OH 43125 (614)567-6144

DESCRIPTION OF A 5.445 ACRE PARCEL

Situated in the State of Ohio, County of Hocking, Township of Green and being a part of a parcel of land conveyed to Rita Boyle, (hereinafter referred to as "Grantor") in Official Record 191, Page 102, Official Record 181, Page 834, Official Record 53, Page 43 and 55 and Deed Volume 150, Page 59 and being a part of Fractional Lot 5, Section 24, Township 13, Range 16 and being more particularly described as follows:

<u>Commencing for reference</u> at a 5/8 inch iron pin found with a plastic identification cap inscribed "MPB S-6803" at the Northeast corner of Fractional Lot 2 of Section 24;

Thence N 29° 48' 37" W crossing Maysville-Greendale Road (County Road 16) and through the Grantor's lands a distance of 890.50 feet to an iron pin set, said iron pin being the **TRUE POINT OF BEGINNING** for the parcel herein described;

Thence S 79° 57' 48" W through the Grantor's lands a distance of 295.93 feet to an iron pin set, said iron pin being on the Northeasterly corner of a parcel of land conveyed to Rita Boyle in Official Record 181, Page 838 and the Southeasterly corner of a parcel of land conveyed to Rita Boyle in Official Record 191, Page 102;

Thence S 88° 25' 35" W along the common line of the aforementioned Boyle parcels a distance of 207.99 feet to a point in the center of Maysville-Williams Road (County Road 17), passing an iron pin set at 177.97 feet;

Thence through the Grantor's lands and along the center of Maysville-Williams Road the following eight (8) courses:

1) N 00° 49' 45 " W a distance of 53.05 feet to a point;

2) N 01° 29' 20" W a distance of 78.90 feet to a point;

3) N 02° 36' 14" W a distance of 52.14 feet to a point;

4) N 06° 15' 58" W a distance of 50.62 feet to a point;

5) N 11° 14' 27" W a distance of 38.80 feet to a point;

6) N 18° 05' 11" W a distance of 40.19 feet to a point;

7) N 24° 35' 21" W a distance of 39.70 feet to a point;

8) N 30° 40' 13" W a distance of 117.35 feet to a point, said point being the Northwesterly corner of the parcel herein described;

Thence continuing through the Grantor's lands the following two (2) courses:

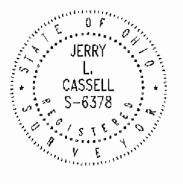
1) N 85° 54' 19" E a distance of 602.63 feet to an iron pin set (passing an iron pin set at 27.79 feet);

2) S 00° 42' 29" E a distance of 433.40 feet to the point of beginning, containing 5.445 Acres, (3.996 Acres in Official Record 191, Page 102, Official Record 181, Page 834, Official Record 53, Page 43 and 55 and Deed Volume 150, Page 59 and 1.449 Acres in Official Rec. 191, Page 102) more or less, and subject to all legal easements and rights of way of record.

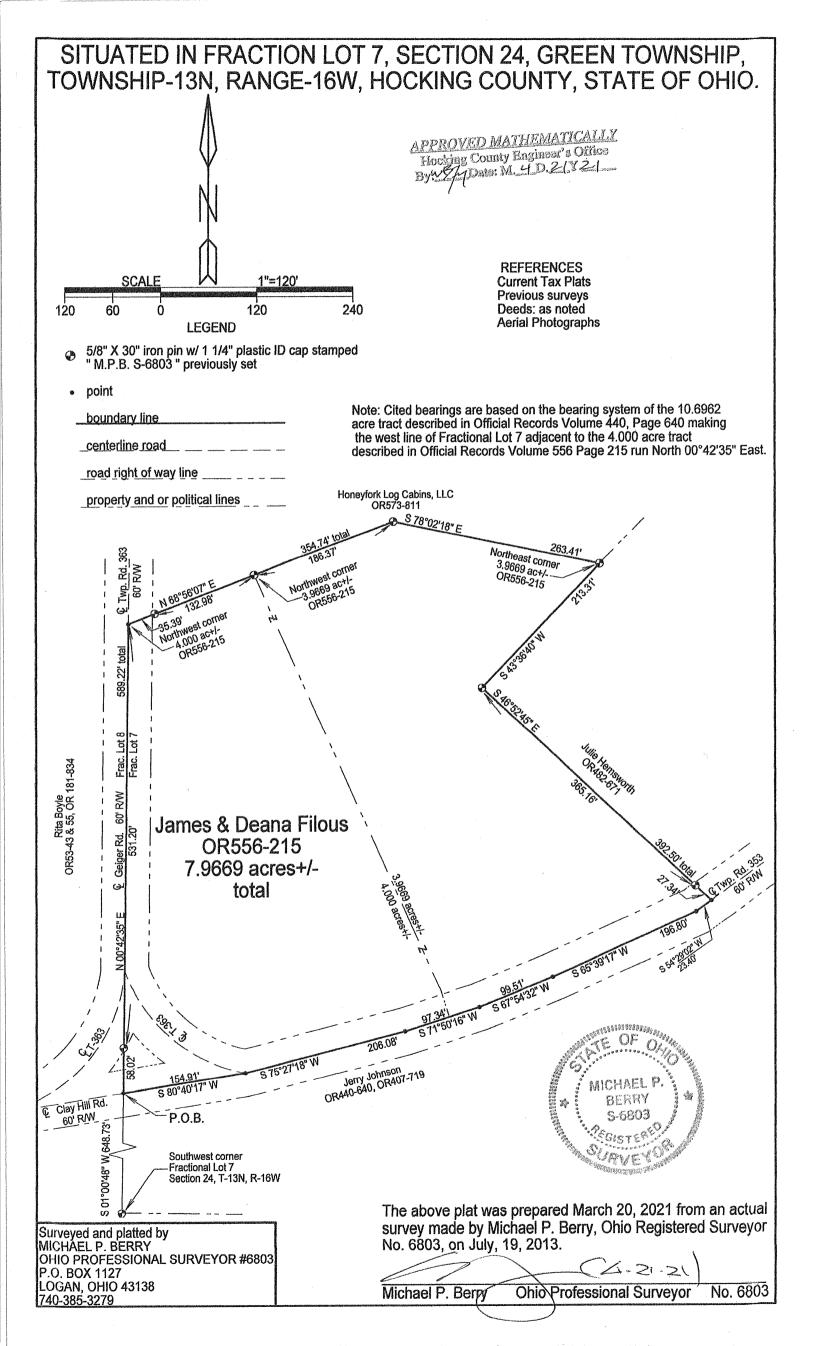
All iron pins set are 3/4-inch iron pins 30" in length with 1 1/2 inch identification caps inscribed "DTK SITE SOLUTIONS."

The bearing system for this description is based on evidence found on the East line of Section 24, Township 13, Range 16 and bears S 04° 08' 45" W and is for the determination of angles only.

This description was prepared on August 18, 2020 by Jerry L. Cassell, Ohio Professional Surveyor No. 6378 for DTK Site Solutions, Ltd and is based on an actual field survey of the premises in July of 2020 and existing public records.



APPROVED MATHEMATICALLY Hocking County Engineer's Office By: C/U Date: M. & D. 19 Y. 2020



DESCRIPTION OF SURVEY FOR MR. & MRS. JAMES FILOUS

Being the 4.000 acre and 3.9669 acre tracts described in Volume 556, Page 215, Hocking County Official Records, situated in Fractional Lot Number 7 of Section 24, Green Township, T-13N, R-16W, Hocking County, Ohio, and being more particularly described as follows:

Beginning at a point in the center of 60' wide Township road 353 (Clay Hill Rd.) from which an iron pin previously set on the SW corner of said Fractional Lot Number 7 bears S 1 degrees 00' 48" W a distance of 648.73 feet;

Thence with the west line of said Fractional Lot 7 and with the platted centerline of 60' wide Township road 363 (Geiger road), N 0 degrees 42' 35' E, passing an iron pin previously set at 58.02 feet, going a total distance of 589.22 feet to a point on the NW corner of the previously cited 4.000 acre tract;

Thence leaving Township road 363 and with the boundaries of said 4.000 acre and 3.9669 acres tracts the following four (4) courses:

- 1) N 68 degrees 56' 07" E, passing an iron pin previously set at 35.39 feet and passing an iron pin previously set on the NW corner of said 3.9669 acre tract at 168.37 feet, going a total distance of 354.74 feet to an iron pin previously set;
- 2) S 78 degrees 02' 18" E a distance of 263.41 feet to an iron pin previously set on the northeasterly corner of said 3.9669 acre tract;
- 3) S 43 degrees 36' 40" W a distance of 213.31 feet to an iron pin previously set;
- 4) S 46 degrees 52' 45" E, passing an iron pin previously set at 365.16 ft., going a total distance of 392.50 feet to a point in the center of Township road 353;

Thence with the centerline of said Township road 353 the following six (6) courses:

- 1) S 54 degrees 29' 02" W a distance of 23.40 feet to a point;
- 2) S 65 degrees 39' 17" W a distance of 196.80 feet to a point;
- 3) S 67 degrees 54' 32" W a distance of 99.51 feet to a point;
- 4) S 71 degrees 50' 16" W a distance of 97.34 feet to a point;
- 5) S 75 degrees 27' 18" W a distance of 206.08 feet to a point;
- 6) S 80 degrees 40' 17" W a distance of 154.91 feet to the place of beginning, containing 7.9669 acres, more or less, and being subject to the rights-of-way of 60' wide Township road 353 and 60' wide Township road 363, and all valid easements.

Cited bearings are based on the bearing system of the 10.6962 acre tract described in O.R. Volume 440, page 640, making the west line of Fractional Lot Number 7 adjacent to the 4.000 acre tract described in O.R. Volume 556, page 215, run N 0 degrees 42' 35" E.

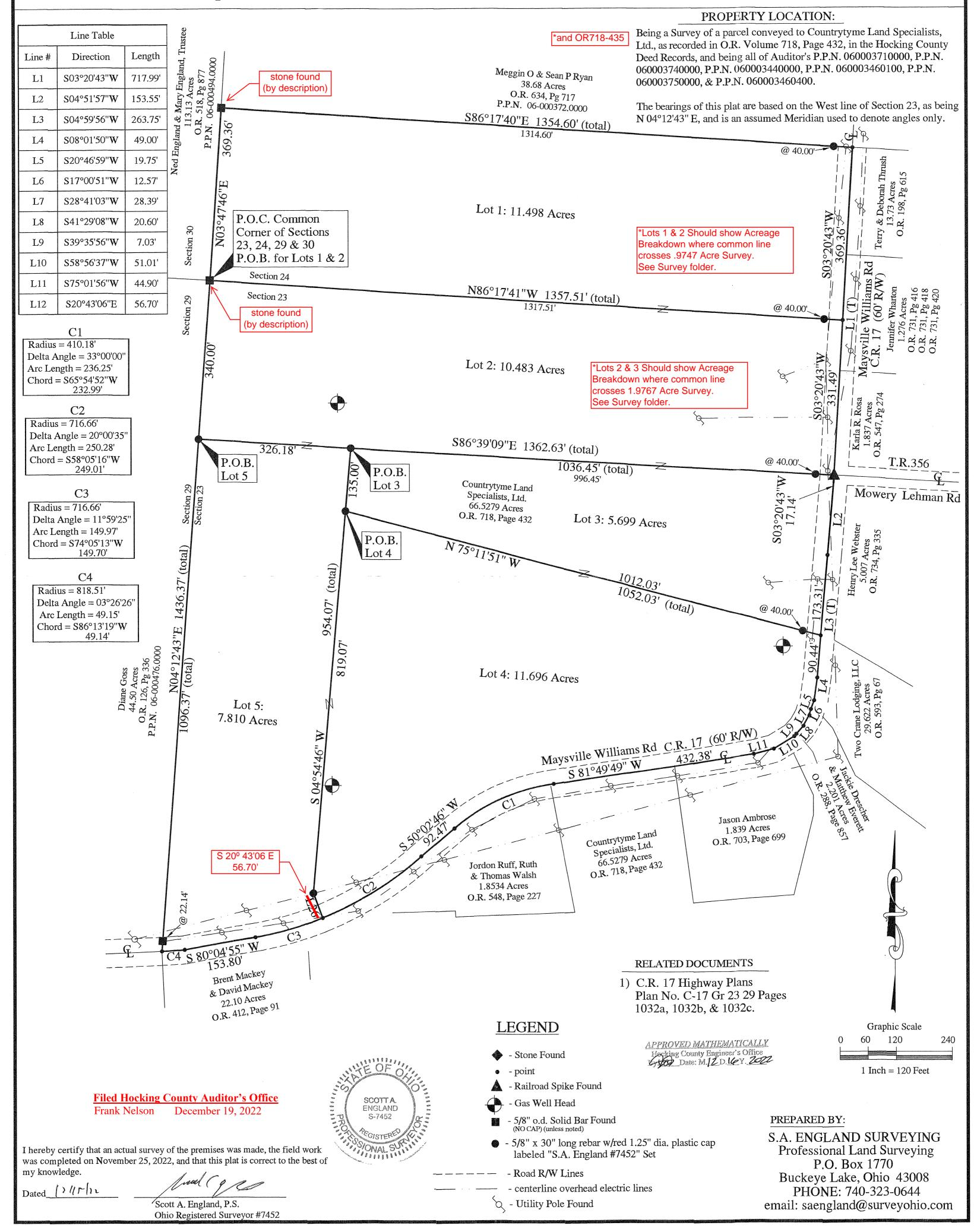
All iron pins described as being previously set are 5/8" X 30" with a 1 ¹/₄" plastic I.D. cap stamped "M.P.B. S-6803".

The above description was prepared March 20, 2021 from an actual survey made by Michael P. Berry, Ohio Registered Surveyor No. 6803, on July 19, 2013.

APPROVED MATHEMATICALLY Hocking County Engineer's Office By WEZ Date: M. J.D. 21.Y. 2(A CONTRACTOR OF THE OWNER	Michael P. Berry #680	$\frac{1}{3}$ -2 -21)
	MICHAEL P. BERRY S-5803		
	S-Savs Serrentes Vice For		

Plat of Survey

Township of Green, County of Hocking, State of Ohio, and being part of the Southwest Quarter of Section 24 & part of the Northwest Quarter of Section 23, Township 13N, Range 16W.



Phone: 740-323-0644

and 435





E-mail: www.surveyohio.com Fax: 740-323-0272

Ohio Phone: 1-800-551-5844

Legal Description Lot 1: 11.498 Acres Part Countrytyme Land Specialists, Ltd. Parcel: O.R. 718, Page 432

Situated in the Township of Green, County of Hocking, State of Ohio, and being a part of the Southwest Quarter of Section 24, Township 13N, Range 16W, and being more particularly described as follows;

Being a Survey of a part of a 66.5279 Aere parcel conveyed to Countrytyme Land Specialists, Ltd., as recorded in O.R. Book 718, Page 432, in the Hocking County Deed Records, and further described as follows;

Commencing at a stone found on the West line of said parcel conveyed to Countrytyme Land Specialists, Ltd., of which this description is a part marking a common corner to Section 23, Section 24, Section 29, and Section 30, also being the Southeast corner of a parcel conveyed to Ned England & Mary England, Trustees, as recorded in O.R. 518, Page 877, being the Northeast corner of a parcel conveyed to Diane Goss, as recorded in O.R. 126, Page 336, and being the **PRINCIPLE PLACE OF BEGINNING**, of the **11.498 Acre** parcel herein to be described;

Thence, **N 03°47'46" E 369.36 feet** with the with the West line of said parcel conveyed to Countrytyme Land Specialists, Ltd., of which this description is a part and Section 24, the same being the East line of Section 30 and said parcel conveyed to England, Trustees, to a stone found marking the Southwest corner of a parcel conveyed to Meggin O. & Sean P. Ryan, as recorded in O.R. 634, Page 717; 5/8" o.d. solid bar found (by plat)

Thence, S 86°17'40" E 1354.60 feet with the North line of said parcel conveyed to Countrytyme Land Specialists, Ltd., of which this description is a part, the same being the South line of said parcel conveyed to Ryan, to a point in the centerline of Maysville-Williams Road (60' Wide R/W), and passing over an iron pin set at 1314.60 feet;

Thence, S 03°20'43" W 369.36 feet with the centerline of Maysville-Williams Road, the same being the East line of said parcel conveyed to Countrytyme Land Specialists, Ltd., of which this description is a part, to a point on the South line of Section 24, the same being the North line of Section 23;

Thence, N 86°17'41" W 1357.51 feet leaving Maysville-William Road with the South line of Section 24, the same being the North line of Section 23, to the <u>PRINCIPLE PLACE OF BEGINNING</u>, passing over an iron pin set at 40.00 feet, and containing 11.498 Acres, more or less, and is subject to the 60 foot Right of Way of Maysville-Williams Road (Co. Road 17), and all legal easements, right of ways, restrictions, and zoning ordinances of record.

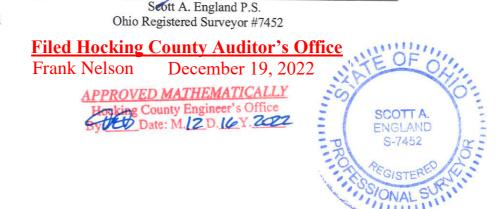
The bearings of the above description are based on the West Line of Section 23, as being N 04°12'43" E, and is based using the O.D.O.T. CORS Network System, Ohio State Plane Coordinates South Zone. 2011(NAD83)

All iron pins set are 5/8" reinforcing bars 30" long with red 1.25" dia. plastic caps labeled "S.A. ENGLAND #7452".

The above description was prepared by S.A. England Surveying, under the direct supervision of Scott A. England, Ohio Registered Surveyor #S-7452 in from June of 2022 through November of 2022.

12 hr he Dated

Job No. 3877-22HO-Lot1



*This tract is also a part of a .9747 Acre tract OR718-435 .9592 Acres and a part of a 1.9767 acre tract OR718-432 .041 acres (Calc.)

Phone: 740-323-0644



and 435

S.A. ENGLAND SURVEYING

Professional Land Surveying P.O. Box 1770 Buckeye Lake, Ohio 43008



E-mail: www.surveyohio.com

Fax: 740-323-0272

Ohio Phone: 1-800-551-5844

Legal Description Lot 2: 10.483 Acres Part Countrytyme Land Specialists, Ltd. Parcel: O.R. 718, Page 432

Situated in the Township of Green, County of Hocking, State of Ohio, and being a part of the Northwest Quarter of Section 23, Township 13N, Range 16W, and being more particularly described as follows;

Being a Survey of a part of a 66.5279 Acre parcel conveyed to Countrytyme Land Specialists, Ltd., as recorded in O.R. Book 718, Page 432, in the Hocking County Deed Records, and further described as follows;

Commencing at a stone found on the West line of said parcel conveyed to Countrytyme Land Specialists, Ltd., of which this description is a part marking a common corner to Section 23, Section 24, Section 29, and Section 30, also being the Southeast corner of a parcel conveyed to Ned England & Mary England, Trustees, as recorded in O.R. 518, Page 877, being the Northeast corner of a parcel conveyed to Diane Goss, as recorded in O.R. 126, Page 336, and being the **PRINCIPLE PLACE OF BEGINNING**, of the **10.483 Acre** parcel herein to be described;

Thence, S 86°17'41" E 1357.51 feet with South line of Section 24, the same being the North line of Section 23 across said parcel conveyed to Countrytyme Land Specialists, Ltd., of which this description is a part, to a point in the centerline of Maysville-Williams Road (Co. Road 17)(60' Wide R/W), and passing over an iron pin set at 1317.51 feet;

Thence, S 03°20'43" W 331.49 feet with the centerline of Maysville-Williams Road, the same being the East line of said parcel conveyed to Countrytyme Land Specialists, Ltd., of which this description is a part, to a railroad spike found at the intersection of the centerlines of Maysville-Williams Road and Lehman Road;

Thence, N 86°39'09" W 1362.63 feet leaving Maysville-William Road with a line across said parcel conveyed to Countrytyme Land Specialists, Ltd., of which this description is a part, to an iron pin set on the West line thereof and Section 23, the same being the East line of Section 29 and said parcel conveyed to Goss, and passing over iron pins set at 40.00 feet and 1036.45 feet;

Thence, N 04°12'43" E 340.00 feet with the West line of Section 23 and said parcel conveyed to Countrytyme Land Specialists, Ltd., of which this description is a part, the same being the East line of Section 29 and said parcel conveyed to Goss, to the **PRINCIPLE PLACE OF BEGINNING**, and containing 10.483 Acres, more or less, and is subject to the 60 foot Right of Way of Maysville-Williams Road (Co. Road 17), and all legal easements, right of ways, restrictions, and zoning ordinances of record.

The bearings of the above description are based on the West line of Section 23, as being N 04°12'43" E, and is based using the O.D.O.T. CORS Network System, Ohio State Plane Coordinates South Zone. 2011(NAD83)

All iron pins set are 5/8" reinforcing bars 30" long with red 1.25" dia. plastic caps labeled "S.A. ENGLAND #7452".

The above description was prepared by S.A. England Surveying, under the direct supervision of Scott A. England, Ohio Registered Surveyor #S-7452 from June of 2022 through November of 2022.

12hrh Dated

Job No. 3877-22HO-Lot2

C

Scott A. England P.S. Ohio Registered Surveyor #7452



*This tract is also a part of a 1.9767 Acre tract .1.9357 acres (Calc.)



Phone: 740-323-0644

S.A. ENGLAND SURVEYING

Professional Land Surveying P.O. Box 1770 Buckeye Lake, Ohio 43008



E-mail: www.surveyohio.com Fax: 740-323-0272

Ohio Phone: 1-800-551-5844

Legal Description Lot 3: 5.699 Acres Part Countrytyme Land Specialists, Ltd. Parcel: O.R. 718, Page 432

Situated in the Township of Green, County of Hocking, State of Ohio, and being a part of the Northwest Quarter of Section 23, Township 13N, Range 16W, and being more particularly described as follows;

Being a Survey of a part of a 66.5279 Acre parcel conveyed to Countrytyme Land Specialists, Ltd., as recorded in O.R. Book 718, Page 432, in the Hocking County Deed Records, and further described as follows;

Commencing at a stone found on the West line of said parcel conveyed to Countrytyme Land Specialists, Ltd., of which this description is a part marking a common corner to Section 23, Section 24, Section 29, and Section 30, also being the Southeast corner of a parcel conveyed to Ned England & Mary England, Trustees, as recorded in O.R. 518, Page 877;

Thence, S 04°12'43" W 340.00 feet with the West line of Section 23 and said parcel conveyed to Countrytyme Land Specialists, Ltd., of which this description is a part, the same being the East line of Section 29 and said parcel conveyed to Goss, to an iron pin set;

Thence, S 86°39'09" E 326.18 feet with a line across said parcel conveyed to Countrytyme Land Specialists, Ltd., of which this description is a part, to an iron pin set marking the **PRINCIPLE PLACE OF BEGINNING** of the **5.699 Acre** parcel herein to be described;

Thence, S 86°39'09" E 1036.45 feet continuing across said parcel conveyed to Countrytyme Land Specialists, Ltd., of which this description is a part, to a railroad spike found at the intersection of the centerlines of Mowery-Lehman Road and Maysville-Williams Road (Co. Road 17)(60' Wide R/W), and passing over an iron pin set at 996.45 feet;

Thence with the centerline of Maysville-Williams Road, with the following three (3) courses and distances:

- 1) S 03°20'43" W 17.14 feet to a point;
- 2) S 04°51'57" W 153.55 feet to a point;
- 3) S 04°59'56" W 173.31 feet to a point;

Thence with a line across said parcel conveyed to Countrytyme Land Specialists, Ltd., of which this description is a part, with the following two (2) courses and distances:

- N 75°11'51" W 1052.03 feet leaving Maysville-William Road with a line across said parcel conveyed to Countrytyme Land Specialists, Ltd., of which this description is a part, to an iron pin set, and passing over an iron pin set at 40.00 feet;
- 2) N 04°54'46" E 135.00 feet to the <u>PRINCIPLE PLACE OF BEGINNING.</u>

Said parcel as surveyed contains **5.699** Acres, more or less, and is subject to the 60 foot Right of Way of Maysville-Williams Road (Co. Road 17), and all legal easements, right of ways, restrictions, and zoning ordinances of record.

The bearings of the above description are based on the West line of Section 23, as being N 04°12'43" E, and is based using the O.D.O.T. CORS Network System, Ohio State Plane Coordinates South Zone. 2011(NAD83)

All iron pins set are 5/8" reinforcing bars 30" long with red 1.25" dia. plastic caps labeled "S.A. ENGLAND #7452".

The above description was prepared by S.A. England Surveying, under the direct supervision of Scott A. England, Ohio Registered Surveyor #S-7452 from June of 2022 through November of 2022.

plinh Dated

Job No. 3877-22HO-Lot3

Scott A. England P.S. Ohio Registered Surveyor #7452

APPROVED MATHEMATICALLY Howing County Engineer's Office By Cob Date: M12_D. Ke Y. 2022

Filed Hocking County Auditor's OfficeFrank NelsonDecember 19, 2022





S.A. ENGLAND SURVEYING

Professional Land Surveying P.O. Box 1770 Buckeye Lake, Ohio 43008



E-mail: www.surveyohio.com

Phone: 740-323-0644

Fax: 740-323-0272

Ohio Phone: 1-800-551-5844

Legal Description Lot 4: 11.696 Acres Part Countrytyme Land Specialists, Ltd. Parcel: O.R. 718, Page 432

Situated in the Township of Green, County of Hocking, State of Ohio, and being a part of the Northwest Quarter of Section 23, Township 13N, Range 16W, and being more particularly described as follows;

Being a Survey of a part of a 66.5279 Acre parcel conveyed to Countrytyme Land Specialists, Ltd., as recorded in O.R. Book 718, Page 432, in the Hocking County Deed Records, and further described as follows; 5/8" o.d. solid bar found (by plat)

Commencing at a stone found on the West line of said parcel conveyed to Countrytyme Land Specialists, Ltd., of which this description is a part marking a common corner to Section 23, Section 24, Section 29, and Section 30, also being the Southeast corner of a parcel conveyed to Ned England & Mary England, Trustees, as recorded in O.R. 518, Page 877;

Thence, S 04°12'43" W 340.00 feet with the West line of Section 23 and said parcel conveyed to Countrytyme Land Specialists, Ltd., of which this description is a part, the same being the East line of Section 29 and said parcel conveyed to Goss, to an iron pin set;

Thence with a line across said parcel conveyed to Countrytyme Land Specialists, Ltd., of which this description is a part, with the following two (2) courses and distances;

- 1) S 86°39'09" E 326.18 feet to an iron pin set;
- S 04°54'46" W 135.00 feet to an iron pin set marking the <u>PRINCIPLE PLACE OF BEGINNING</u> of the 11.696 Acre parcel herein to be described;

Thence, S 75°11'51" E 1052.03 feet continuing across said parcel conveyed to Countrytyme Land Specialists, Ltd., of which this description is a part, to a point in the centerline of Maysville-Williams Road (Co. Road 17)(60' Wide R/W), and passing over an iron pin set at 1012.03 feet;

Thence with the centerline of Maysville-Williams Road, with the following thirteen (13) courses and distances:

- 1) S 04°59'56" W 90.44 feet to a point;
- 2) S 08°01'50" W 49.00 feet to a point;
- 3) S 20°46'59" W 19.75 feet to a point;
- 4) S 17°00'51" W 12.57 feet to a point;
- 5) S 28°41'03" W 28.39 feet to a point;
- 6) S 41°29'08" W 20.60 feet to a point;
- 7) S 39°35'56" W 7.03 feet to a point;
- 8) S 58°56'37" W 51.01 feet to a point;
- 9) 8 75°01'56" W 44.90 feet to a point;
- 10) S 81°49'49" W 432.38 feet to a point of curvature;
- 11) with a curve to the left (Radius = 410.18 feet, Delta Angle 33°00'00", Arc Length 236.25 feet) with a chord bearing S 65°54'52" W 232.99 feet to a point of tangency;
- 12) S 50°02'46" W 92.47 feet to a point of curvature
- 13) with a curve to the right (Radius = 716.66 feet, Delta Angle 20°00'35", Arc Length 250.28 feet) with a chord bearing S 58°05'16" W 249.01 feet to a point;

Thence leaving Maysville-Williams Road with a line across said parcel conveyed to Countrytyme Land Specialists, Ltd., of which this description is a part, with the following two (2) courses and distances:

- 1) N 20°43'06" W 56.70 feet to an iron pin set;
- 2) N 04°54'46" E 819.07 feet to the PRINCIPLE PLACE OF BEGINNING.



Phone: 740-323-0644

S.A. ENGLAND SURVEYING

Professional Land Surveying P.O. Box 1770 Buckeye Lake, Ohio 43008



0

SCOTT A ENGLAND S-7452

E-mail: www.surveyohio.com Fax: 740-323-0272

Ohio Phone: 1-800-551-5844

Said parcel as surveyed contains **11.696** Acres, more or less, and is subject to the 60 foot Right of Way of Maysville-Williams Road (Co. Road 17), and all legal easements, right of ways, restrictions, and zoning ordinances of record.

The bearings of the above description are based on the West line of Section 23, as being N 04°12'43" E, and is based using the O.D.O.T. CORS Network System, Ohio State Plane Coordinates South Zone. 2011(NAD83)

All iron pins set are 5/8" reinforcing bars 30" long with red 1.25" dia. plastic caps labeled "S.A. ENGLAND #7452".

The above description was prepared by S.A. England Surveying, under the direct supervision of Scott A. England, Ohio Registered Surveyor #S-7452 from in June of 2022 through November of 2022.

12/11/12 Dated

Job No. 3877-22HO-Lot4

al (B

Scott A. England P.S. Ohio Registered Surveyor #7452

Filed Hocking County Auditor's Office Frank Nelson December 19, 2022 <u>APPROVED MATHEMATICALLY</u> Hocking County Engineer's Office By: Date: M. 2 D. 4 Y. 2022



S.A. ENGLAND SURVEYING

Professional Land Surveying P.O. Box 1770 Buckeye Lake, Ohio 43008



Phone: 740-323-0644

E-mail: www.surveyohio.com Fax: 740-323-0272

Ohio Phone: 1-800-551-5844

Legal Description Lot 5: 7.810 Acres

Part Countrytyme Land Specialists, Ltd. Parcel: O.R. 718, Page 432

Situated in the Township of Green, County of Hocking, State of Ohio, and being a part of the Northwest Quarter of Section 23, Township 13N, Range 16W, and being more particularly described as follows;

Being a Survey of a part of a 66.5279 Acre parcel conveyed to Countrytyme Land Specialists, Ltd., as recorded in O.R. Book 718, Page 432, in the Hocking County Deed Records, and further described as follows; 5/8" o.d. solid bar found (by plat)

Commencing at a stone found on the West line of said parcel conveyed to Countrytyme Land Specialists, Ltd., of which this description is a part marking a common corner to Section 23, Section 24, Section 29, and Section 30, also being the Southeast corner of a parcel conveyed to Ned England & Mary England, Trustees, as recorded in O.R. 518, Page 877;

Thence, S 04°12'43" W 340.00 feet with the West line of Section 23 and said parcel conveyed to Countrytyme Land Specialists, Ltd., of which this description is a part, the same being the East line of Section 29 and said parcel conveyed to Goss, to an iron pin set, and being the PRINCIPLE PLACE OF BEGINNING of the 7.810 Acre parcel herein to be described;

Thence with a line across said parcel conveyed to Countrytyme Land Specialists, Ltd., of which this description is a part, with the following three (3) courses and distances:

- S 86°39'09" E 326.18 feet to an iron pin set; 1)
- S 04°54'46" W 954.07 feet to an iron pin set, and passing over an iron pin set at 135.00 feet; 2)
- S 20°43'06" E 56.70 feet to a point on the South line thereof in the centerline of Maysville-Williams Road (Co. road 3) 17)(60' Wide R/W);

Thence with the centerline of Maysville-Williams Road, with the following three (3) courses and distances:

- 4) With a curve to the right (Radius = 716.66 feet, Delta Angle = 11°59'25", Arc Length = 149.97 feet) with a chord bearing S 74°05'13" W 149.70 feet to a point of tangency;
- S 80°04'55" W 153.80 feet to a point of curvature; 5)
- 6) With a curve to the right (Radius = 818.51 feet, Delta Angle 03°26'26", Arc Length = 49.15 feet) with a chord bearing S 86°13'19" W 49.14 feet to a point on the West line of Section 23 and said parcel conveyed to Countrytyme Land Specialists, Ltd., of which this description is a part, and being the East line of Section 29 and said parcel conveyed to Goss;

Thence, N 04°12'43" E 1096.37 feet leaving Maysville-Williams Road with the West line of Section 23 and said parcel conveyed to Countrytyme Land Specialists, Ltd., of which this description is a part, the same being the East line of Section 29 and said parcel conveyed to Goss, to the PRINCIPLE PLACE OF BEGINNING, passing over a 5/8" o.d. iron pin found at 22.14 feet, and containing 7.810 Acre parcel herein to be described;

Thence with a line across said parcel conveyed to Countrytyme Land Specialists, Ltd., of which this description is a part, with the following two (2) courses and distances:

N 80°32'34" W 1119.29 feet leaving Maysville-William Road with a line across said parcel conveyed to 1) Countrytyme Land Specialists, Ltd., of which this description is a part, to an iron pin set, and passing over an iron pin set at 40.00 feet;

N 29°21'04" E 191.67 feet to the PRINCIPLE PLACE OF BEGINNING.

Said pareel as surveyed contains 7.558 Acres, more or less, and is subject to the 60 foot Right of Way of Maysville-Williams Road (Co. Road 17), and all legal easements, right of ways, restrictions, and zoning ordinances of record.

The bearings of the above description are based on the West line of Section 23, as being N 04°12'43" E, and is based using the O.D.O.T. CORS Network System, Ohio State Plane Coordinates South Zone. 2011(NAD83)

All iron pins set are 5/8" reinforcing bars 30" long with red 1.25" dia. plastic caps labeled "S.A. ENGLAND #7452".

The above description was prepared by S.A. England Surveying, under the direct supervision of Scott A. England, Ohio Registered Surveyor #S-7452 from June of 2022 through November of 2022. OF

plurin Dated

Job No. 3877-22HO-Lot5

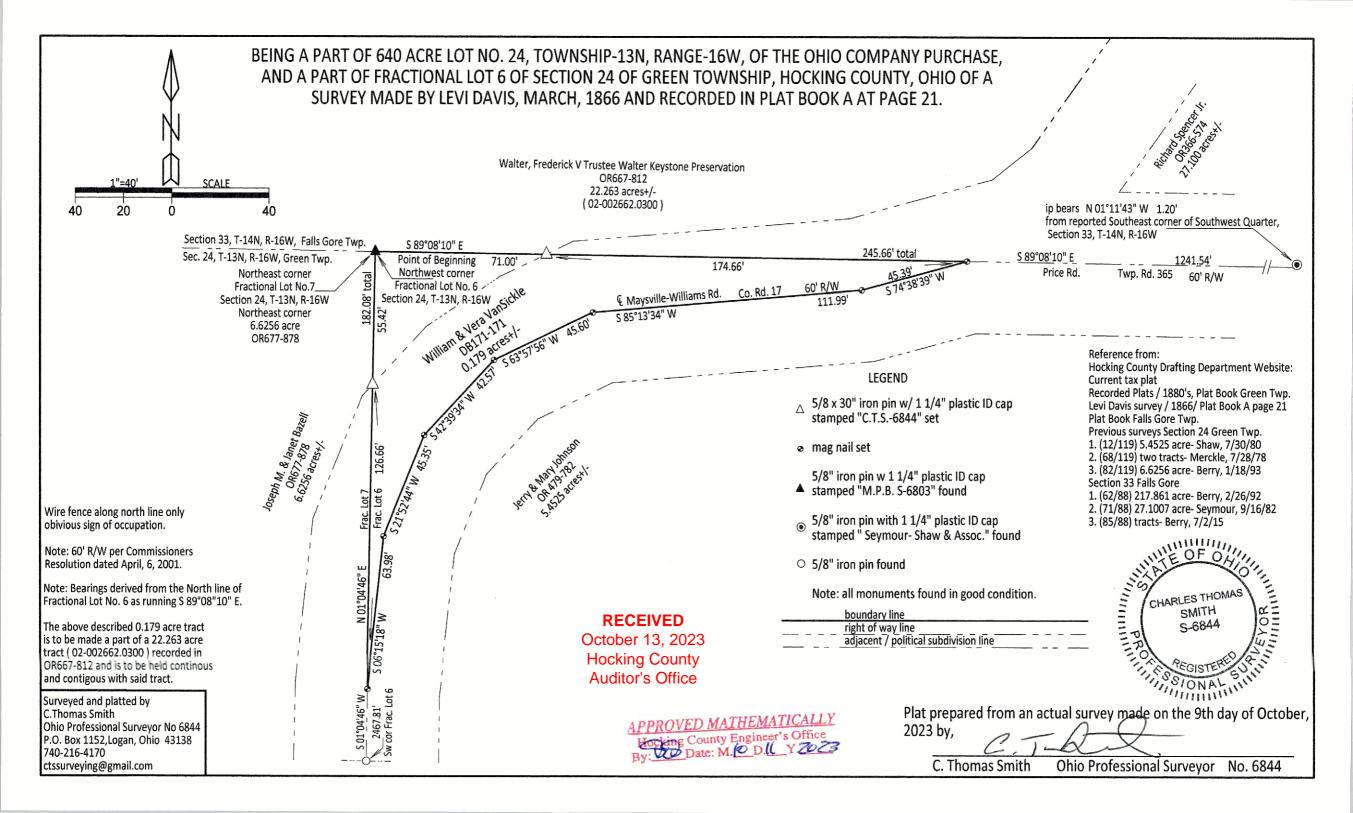
Fra

Scott A. England P.S. Ohio Registered Surveyor #7452

Und,

SCOTT A ENGLAND

ed Hocking County Auditor's Office nk Nelson December 19, 2022		APPROVED MATHEMATICALLY		
nk Nelson	December 19, 2022	by: Deligneer & Office	PROIN	- 23



Description of a 0.179 acre survey for Fred Walter

Being the remainder of an 80 acre tract of land transferred to William R. and Vera F. VanSickle as recorded in Deed Book 171 at page 171, Hocking County Recorder's Office, Hocking County, Ohio, also being a part of 640 acre Lot 24, Township-13N, Range-16W, Ohio Company Purchase, and a part of Fractional Lot 6 of Section 24, Green Township, Hocking County, Ohio of a survey made by Levi Davis in March of 1866 and recorded in Plat Book A at page 21:

Beginning at an existing 5/8" iron pin with a 1 1/4" plastic ID cap stamped "M.P.B. S-6803" found at the Northwest corner of said Fractional Lot 6 and the Northeast corner of Fractional Lot 7 being the northeast corner of a 6.6256 acre tract transferred to Joseph M. and Janet Bazell as recorded in Official Records Volume 667 at page 878;

Thence along the north line of said Fractional Lot 6 and being the south line of a 22.263 acre tract transferred to Walter, Frederick V. Trustee Walter Keystone Preservation as recorded in Official Records Volume 667 at page 812, South89° 08' 10"East, passing thru a 5/8" iron pin set at a distance of 71.00 feet and going a total distance of 245.66 feet to a mag nail set in County Road 17, Maysville- Williams Road a 60 foot right of way being a point on the boundary of a 5.4525 acre tract transferred to Jerry and Mary Johnson as recorded in Official Records Volume 479 at page 782;

Thence leaving the south line of said 22.263 acre tract and the north line of said Fractional Lot 6 and along the boundary of said 5.4525 acre tract the following six courses;

- 1. South74° 38' 39"West, a distance of 45.39 feet to a mag nail set;
- 2. South85° 13' 34"West, a distance of 111.99 feet to a mag nail set;
- 3. South63° 57' 56"West, a distance of 45.60 feet to a mag nail set;
- 4. South42° 39' 34"West, a distance of 42.57 feet to a mag nail set;
- 5. South21° 52' 44"West, a distance of 45.35 feet to a mag nail set;
- 6. South06° 15' 18"West, a distance of 63.98 feet to a mag nail set being a point on the west line of said Fractional Lot 6;

Thence leaving the boundary of said 5.4525 acre tract and along the west line of said Fractional Lot 6 being the east line of said 6.6256 acre tract and being the east line of Fractional Lot 7, North01° 04' 46"East, passing thru a 5/8" iron pin set at a distance of 126.66 feet and going a total distance of 182.08 feet to the point of beginning containing 0.179 acres more or less, subject to all legal easements and rights of way.

Bearings were derived from the north line of Fractional Lot 6 as running S 89°08"10" E.

The above described 0.179 acre tract is to be made a part of the 22.263 acre tract recorded in Official Records Volume 667 at page 812 and is to be held continuous and contiguous with said tract.

All iron pin set or previously set are 5/8" X 30" with 1 1/4" plastic ID cap stamped "C.T.S.-6844"

The above description was prepared from and actual survey made on the 9th day of October, 2023 by, C. Thomas Smith, Ohio Professional Surveyor #6844.

C. Thomas Smith, Ohio Professional Surveyor #6844



