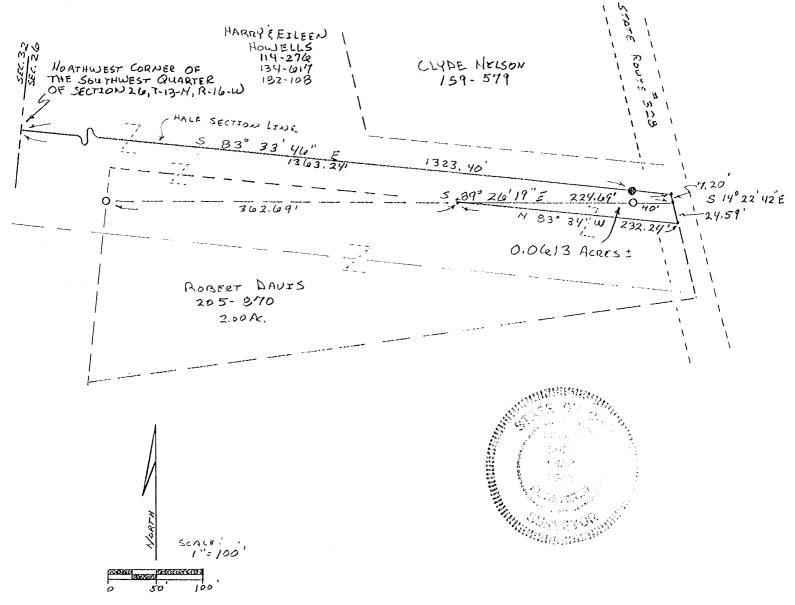
William R. Shaw & Associates, Inc.

CONSULTING ENGINEERS & SURVEYORS WILLIAM R. SHAW, P.E., P.S.

63 WEST MAIN STREET LOGAN OHIO 43138 (614) 385-4349

BEING A PART OF THE SOUTHWEST QUARTER OF SECTION 26, T-13-N. R-16-W, GREEN TOWN SHIP, HOCHING COUNTY, OHTO



LEGEND

0=5/8" IRON PINW/J.D. CAP SET

O: IRON PIN FOUND

REFERENCIES

PREUTOUS SURVEYS DEEDS AS NOTED TAX MARS

BASIS OF BEARINGS

ASSUMED THE SOUTH LYDE OF A O. 9476 AL. TRACT RECORDED IN D.B. 182, PJ. 10B TO BE S 93° 34'E - TO BE USED FOR THE DETERMINATION OF ANGLES ONLY.

PLAT PREPARED FROM A SURVEY
MADE ON NOVEMBER 12" 1997, BY:

OHIO PROFESSIONAL SURVEYOR NO. 6650

Approved - Mathematically
Hocking County Auditor's Office
By 94 3-30-88

CONDITIONAL APPROVAL/TRANSFER-Hot to be used as separate building offit transferred as an independent parcoll future without Planning Committees health Dept. approval.

Description of Survey for Harry Howells

Being that part of a 2.2006 acre tract recorded in Deed Book 134 at page 617, Hocking County Recorder's Office, which was last transferred as part of a 2.0 acre tract to Robert Davis as recorded in Deed Book 205 at page 870, said tract being a part of the southwest quarter of Section 26, T-13-N, R-16-W, Green Township, Hocking County, State of Ohio, and being more particularly described as follows:

Beginning for reference at the northwest corner of the southwest quarter of Section 26, T-13-N, R-16-W;

Thence with the half section line, South 83° 33' 46" East, passing an iron pin found at 1323.40 feet, going a total distance of 1363.24 feet to a point in the centerline of State Route 328;

Thence with the centerline of said road, South 14°22' 42" East a distance of 7.20 feet to a point, said point being the northeast corner of said 2.0 acre tract and being the principal place of beginning for the tract herein described;

Thence continuing with the centerline, South 14° 22' 42" East a distance of 24.59 feet to a point found at the northeast corner of a 0.9776 acre tract recorded in Deed Book 182 at page 108;

Thence with the north line of said 0.9776 acre tract, North 83° 34' 00" West a distance of 232.24 feet to a point on the north line of said 2.0 acre tract, said point being referenced by a 5/8" iron pin with I.D. cap set at the northwest corner of said 2.0 acre tract which bears North 89° 26' 19" West a distance of 362.69 feet;

Thence South 89° 26' 19" East. passing a 5/8" iron pin with I.D. cap set at 184.69 feet, going a total distance of 224.69 feet to the principal place of beginning, containing 0.0613 acres, more or less, subject to the right of way of State Route 328 and all easements of record.

The bearings used assumed the south line of said 0.9776 acre tract recorded in Deed Book 182 at page 108 to be South 83°34' 00" East, and are to be used for the determination of angles only.

The above description was prepared from a survey made on November 12th, 1987, by William R. Shaw, Ohio Professional Surveyor No. 6650.

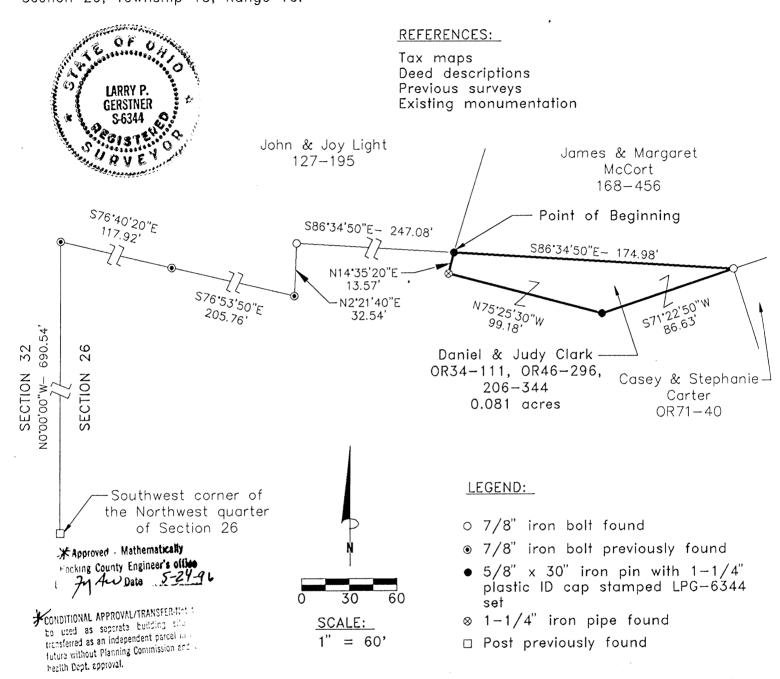
Approved - Mathematically
Hocking County Auditor's Office
By HA ______ Date 3-30-88

CONDITIONAL APPROVAL/TRANSFER-Not to be used as separate building site or transferred as an independent parcel in the future without Planning Commission and/chec'th Dept. approval.

William Rithau

PLAT OF A 0.081 ACRE TRACT FOR JUDY AND DANIEL CLARK

Situated in Green Township, Hocking County, Ohio; being part of the Northwest quarter of Section 26, Township 13, Range 16.



REFERENCE BEARING:

The West line of Section 26 as North 0 degrees 00 minutes 00 seconds East. Bearings are based upon an assumed meridian and are to denote angles only.

CERTIFICATION:

I hereby certify that an actual survey was made under my supervision of the premises shown hereon on the 23rd day of May, 1996 and that the plat is a correct representation of the premises as described by said survey. $\mathcal{O}_{\mathcal{M}}$

Registered Surveyor No. 6344

Survey by:

Larry P. Gerstner — Engineering and Surveying 119 West Main Street, Logan, Ohio 43138 (614) 385-4260

SURVEY DESCRIPTION OF A .081 ACRE TRACT FOR JUDY AND DANIEL CLARK

Situated in Green Township, Hocking County, Ohio; being part of the Northwest quarter of Section 26, Township 13, Range 16; and being more particularly described as follows:

Commencing for reference at a post previously found at the Southwest corner of the Northwest quarter of Section 26; thence with the West line of Section 26 North 0 degrees 00 minutes 00 seconds East a distance of 690.54 feet to a 7/8" iron bolt previously found; thence leaving the West line of Section 26 South 76 degrees 40 minutes 20 seconds East a distance of 117.92 feet to a 7/8" iron bolt previously found; thence South 76 degrees 53 minutes 50 seconds East a distance of 205.76 feet to a 7/8" iron bolt previously found; thence North 2 degrees 21 minutes 40 seconds East a distance of 32.54 feet to a 7/8" iron bolt found; thence South 86 degrees 34 minutes 50 seconds East a distance of 247.08 feet to a 5/8" iron pin set and being the point of **Beginning** of the tract of land to be described;

thence South 86 degrees 34 minutes 50 seconds East a distance 174.98 feet to a 7/8" iron bolt found;

thence South 71 degrees 22 minutes 50 seconds West a distance of 86.63 feet to a 5/8" iron pin set; thence North 75 degrees 25 minutes 30 seconds West a distance of 99.18 feet to a 1-1/4" iron pipe found;

thence North 14 degrees 35 minutes 20 seconds East a distance of 13.57 feet to the point of beginning containing .081 acres more or less, subject to any public or private easements of record.

The above .081 acre survey is intended to describe part of the 15.722 acre surveyed tract as deeded to Daniel and Judy Clark, deed references Volume OR34, Page 111, and Volume OR46, Page 296, Hocking County Recorder's Office. A .027 acre portion of this tract is also included as part of a tract as deeded to James and Margaret McCort, deed reference Volume 168, Page 456, Hocking County Recorder's Office. This survey was based upon information obtained from tax maps, deed descriptions, previous surveys, and existing monumentation. The reference bearing for this survey is the West line of Section 26 as North 0 degrees 00 minutes 00 seconds East. Bearings are based upon an assumed meridian and are to denote angles only. All iron pins set by this survey are 5/8" by 30" and are capped by a 1-1/4" plastic identification cap stamped LPG-6344. The above described property was surveyed by Larry P. Gerstner, Ohio Registered Surveyor No. 6344, on May 23, 1996.

Yang Wentre

Approved - Mathematically tooking County Engineer's office 1 AM AW Date 5-Z 4-96

CONDITIONAL APPROVAL/TRANSFER-Not to be used as separate building site of used formal and independent parcel in the lateral without Planning Commission and/or realty Dept. approval.

Survey by:

Larry P. Gerstner - Engineering and Surveying 119 West Main Street, Logan, Ohio 43138 385-4260

Drew 26th

Know all Menby these Presents

That John J. Light and Joy M. Light, husband and wife

of the Township of Green, of Hocking County, Ohio, in consideration of the sum of One Dollar and other good and valuable considerations,

to them in hand paid by Donald E. Flood and Judith A. Flood, husband and wife Route #3, Logan, Ohio

whose address is

do hereby Grant, Bargain, Sell and Ganvey to the said

Donald E. Flood and Judith A. Flood, husband and wife

their heirs and

assigns forever, the following described Real Estate, situate in the Township of Green in the County of Hocking and State of Ohio.

The following described Real Estate situated in Section 26 and 32, Town 13 North, Range 16 West, Green Township, Hocking County, Ohio.

Starting at an iron pin at or near the Northwest corner of Section 26; thence South 84°-17' East 114. 47 feet to an iron pin in the centerline of Route #328, passing an iron pin at 84.02 feet; thence along the centerline of Route 328 South 3°-11' East 289.00 feet to a Railroad spike passing a railroad spike at 65.00 feet and 177.00 feet; the point of beginning of this survey; thence South 3°-11' East 112.00 feet to a Railroad Spike; thence leaving the Highway South 86°-49' West 187.45 feet to an iron pipe, passing an iron pipe at 30.00 feet, thence North 15°-56' West 118.20 feet to an iron pipe; thence north 87° 08' East 209.55 feet to the point of beginning, passing an iron pipe at 179.55 feet, containing 0.52648 acre with 0.47069 acre being Section 26, and 0.05579 acre being in Section 3632.

The described tract being part of Real EState deeded to Grantors by Deed recorded in Volume , Page , Hocking County Records of Deeds. Being subject to Right of ways, easements and leases of record on said property.

This survey prepared by F. A. Dixon, Reg. Engr 9786 - Surveyor No. 3060 this 10th day of July 1971,

	This Conveyance has been examined and the Grantor has compiled with Section 319.208 of the Revised Code. FEE \$ 1.30
١	EXEMPT
	LEONARD MYERS, County Auditor

TRANSFERRED				
00L23 1971 1				
LEONARD A. MYERS HOCKING COUNTY AUDITOR	1			

ERROR Appears
To Be In The West
Line ?

and all the Estate, Right, Title and Interest of the said grantor in and to said premises; To have and to hold the same, with all the privileges and appurtenances thereunto

GREENLE 26 GEORGE F. SEYMOUR & ASSOCIATES P. O. Box 26 Engineering, Surveying & Mapping Service Phone: 614/385-4349 Logan, Ohio 43138 PLORENCE DUFFEY VOL. 114 Pg. 484 \$8 IRON PIN(S) 450.00 GKENOON WARO VOL:134 Pg. 434 John Seas Vol. 139 1"=100" Pg. 422 PART OF THE NORTHWEST QUARTER OF SECTION 26 TIBN, RIGW, GREEN TOWNSHIP. HOCKING COUNTY, OHIO. DELGERT HILLYER Val: 147 Pg. 612 7.6886 ACRES TORE RETAINED BY GEORGE CARTER **APPROVED** HOCKING COUNTY ENGINEER'S OFFICE

	1/6.39' 584-11'E					<u> </u>
S. A. S.	NW Cor Sec 26 BTE Green & RES Twp. 21 82					
CAREL						
-	ELane 30' wide + From Spike £ 328 to 1P in Barnyard 636.59' Vol)	'01. no 325— The ald h	/ ./			
	570°-30'E 339.20'	11/2/320 /11/2 8/4/7/	OCKIII	5 71° 59'- 22"E 70	nc. 3.04'	10
		Steel Fence Poet	4	571° 59'-22"E 70 1P. witness 572-00'E 1.40'		72.5
T W. SEABRIGHT. P.E.		1, 48/ 06	•	Jut to		209.92' 153/365' 149(0845,132/6315,108/4135109/325
ALBER	Edmund Murray 140f 334 Sell Out to	Two Parcals	236,77'	52-54'E 233U' 1/40/394 SEUL 0.4564M±	W 252,52'	92' 355' 149/084',
	Bazell Oil Company 0,4564ac,±	333	23	11 (ps 52'-54'E orray 140/394 0, 0.4564.	N,65-418	703/
	Pt NW 4 MW 4 Sec. 26 Green Twp. T13N R16W. Hocking County Ohio 0, 4564 ac±	01100 144/		J. M.	817	rc 153/355°
	Approved - Mathematically Hocking County Engineer's office ByDate	Boze//		Edmuna Baxell	77,	ru: Wm Watts 1.1713ac
	APPROVED HOCKING, COUNTY ENGINEER'S OFFICE			Steel Post 4	14	M
	HOCKING COUNTY ENGINEER'S OFFICE DATE 10-47 BY		O	M 72º 47-03"W 79		'P.
File 3L	7-343	£ <i>d</i> .	MU	nd Murray 140/33	· 4 -	

Grein 26

EDMUND MURRAY Sell-Out to
BAZELL OIL CO. 0.4564 Acres
Pt. NW1 NW1 Sec. 26, Green Twp., Tl3N, R16W
Hocking County, Ohio

Being a part of the Northwest Quarter of the Northwest Quarter of section 26, Green Township, T13N, R16W, Hocking County and State of Ohio, and further described as: Commencing at the northwest corner of said Section 26; thence South 84 degrees - 17 minutes East 116.39 feet to the center line of State Highway 328; thence on said center line South 3 degrees - 30 minutes East 711.15 feet to the center line of the old Hocking County Infirmary lane, about 50 feet wide; thence leaving said Highway center line and on the said center line of the lane South 70 degrees - 30 minutes East 339.20 feet to the northeast corner of the Grantees' tract of 0.419 acres, as recorded in Volume 141, Page 535, Hocking County Deed Record; thence continuing on said lane South 71 degrees - 59 minutes -22 seconds East 78.04 feet to the northwest corner of the old Hocking County Infirmary lot described in Volume 153, Page 355, said deed record; thence on the west line of said lot South 17 degrees - 39 minutes West 252.52 feet to an iron pin and passing an iron pin at 22.90 feet and a steel pipe post at 232.82 feet; thence North 72 degrees - 47 minutes -03 seconds West 79.07 feet to the southeast corner of the Grantees' said tract of 0.419 acres; thence on the east line of said 0.419 acre tract, North 17 degrees - 52 minutes - 54 seconds East 283.61 feet to the place of beginning and passing a steel fence post at 23.77 feet, from which post an iron pin bears South 72 degrees - 00 minutes East 1.40 feet, containing 0.4564 acres, more or less, but subject to the rights of said lane.

Also, the right of ingress and egress over said lane in common with other tracts abutting on said lane, described by center line as commencing at the intersection of said center line of the highway and the center line of said Hocking County Infirmary lane; thence South 70 degrees - 30 minutes East 339.20 feet to a point; thence South 71 degrees - 59 minutes - 22 seconds East 78.04 feet to a point and there, end.

This description was prepared by Albert Seabright, Sur. 753, from survey made by him September 3 - October 1, 1976.

 Donated, June 1982, by ALBERT W. SEABRIGHT, P.E., P.S COUNTY ENGINEER 1949 - 1964 SEYMOUR & ASSOCIATES
P.O.Box 624
Logan, Ohio 43138
614-385-2062 SEYMOUR

20/ (Z)

N 14°33' 43"W 53,56

F.P. W/CAP 'S' BEARS NBSOSI' 10" E 28.53' S FROM CORNER

I.P.W/CAP 'S' BEARS 5\586°46'25''E 28,54'' FROM CORNER

RIGW, NORTHWEST T13N TOWNSHIP THE 26 SECTION 9 GREEN PART 0

SURUEY DERIVED FROM PREVIOUS BEARINGS

583° 34' E

,5209 ACRE

N83° 34' W

クスシンン

1 NORTH

IRON PIN WITH I,D. STONE □ = CORNER 2.5 0

V : Post

448.55

DOVEL É ANNIE 116-454

PAUL A. É COZETTA 161-139 GRIM

BusH

I FURTHER CERTIFY THAT THERE ARE NO WAY ACROSS ANY BOUNDARY THE PREMISES PREMISES I HEREBY CERTIFY THAT AN ACTUAL ON THE 15th DAY OF MAY 1987; AND OF THE CORRECT REPRESENTATION OF HEREON, ENCROACHMESTATS EITHER UNDER MY SUPERVISION SHOWN SURVEY. EXCEPT AS BY 5410

DETERMINED

BB

7647154

SURVEYOR/# 6044

FROM CORNER

530/0/30"E

RAILROAD

I.A. WCAP 'S" BEARS N 4006'27'E 1,42' FROM CORNER

Curve DATA
R=2802.53
ARC.=50.712
CH=50.71

NAV 0 1 RIGHT

00

Duto 5-22-87 Approved - Mathematically 🖈 Recling County Engineer's office

*CONDITIONAL APPROVAL/TRANSFER.Not to be used as separate building site or transference as an independent parcel in the future without Planning Commission and/or health Dept. approval.

583°34'E I.P. W/CAP"S"BEARS 63,32

STONE FOUND ON THE SOUTHEAST CORNER OF THE NORTHWEST MONSEC. 26 713 R16

P.O.Box 624 Logan, Ohio 43138 614-385-2062

Description of SurveyyFor Paul Grim

Being a part of the Northwest Quarter of Section 26, T13N, R16W, Green Township, Hocking County, State of Ohio, and being more particularly described as follows:

Beginning at a point on the south line of the northwest quarter of Section 26, T13N, R16W, from which a stone found on the southeast corner of said northwest quarter bears South 83° 34' East a distance of 821.07 feet, and a 5/8" iron pin with an identification cap set bears South 78° 46' 02" East a distance of 63.32 feet, and a corner post bears North 48° 47' 27" East a distance of 3.60 feet;

Thence with the south line of said northwest quarter, North 83° 34' West a distance of 448.55 feet to a point in the center of State Route 328 from which a 5/8" iron pin with an identification cap set bears North 85° 51' 10" East a distance of 28.53 feet;

Thence with the center of said road, North 14° 33' 43" West a distance of 53.56 feet to a point from which a 5/8" iron pin with an identification cap set bears South 86° 46' 25" East a distance of 28.54 feet;

Thence leaving the center of said road, South 83° 34' East a distance of 459.28 feet to a point on the west right of way line of the railroad form which a 5/8" iron pin with an identification cap set bears North 4° 06' 27" East a distance of 1.42 feet

Thence with the right of way line of the railroad with a curve to the left having a radius of 2802.53 feet with the chord bearing South 3° 10' 30" East a distance of 50.71 feet to the place of beginning, containing .5209 acre, more or less, subject to all legal highways and easements of record. The bearings were derived from a previous survey.

The above described tract was surveyed by George F. Seymour, Ohio Registered Surveyor No. 6044, May 16, 1987.

Approved - Mathematically & Hocking County Engineer's office By Date 5-22-87

CONDITIONAL APPROVAL/TRANSFER-Not to be used as separate building site or transferred as an independent parcel in the future without Planning Commission and/or health Dept. approval.

Being a part of the tract of land that is now or formerly in the name of Michael McCort as recorded in Official Record 158 at page 620, Hocking County Recorder's Office, said tract being situated in the northwest quarter of Section 26, T13N, R16W, Green Township, Hocking County, State of Ohio, and being more particularly described as follows:

Beginning at a 60 penny nail found in the center of State Route 328 on the grantor's northwest corner from which a 1" iron pin found on the northwest corner of Section 26, T13N, R16W, bears, North 83 degrees 27 minutes 23 seconds West a distance of 114.41 feet;

Thence leaving the centerline of State Route 328, and along the grantor's north line, and the north line of Section 26, South 83 degrees 27 minutes 23 seconds East a distance of 932.89 feet to a 5/8" X 30" iron pin with a plastic identification cap set;

Thence leaving the grantor's north line, and the north line of Section 26, and with a new line through the grantor's land, South 03 degrees 19 minutes 17 seconds East a distance of 253.75 feet to a 5/8" X 30" iron pin with a plastic identification cap set on the grantor's south line;

Thence along the grantor's south line, North 83 degrees 27 minutes 23 seconds West passing through a 5/8" X 30" iron pin with a plastic identification cap found at 892.89 feet, going a total distance of 932.89 feet to a point in the center of State Route 328;


Thence along the center of State Route 328, North 03 degrees 19 minutes 17 seconds West a distance of 253.75 feet to the point of beginning containing 5.354 acres, more or less, and subject to the right-of-way of State Route 328 and all easements of record.

All 5/8" X 30" iron pins with plastic identification caps set are stamped "Seymour & Associates".

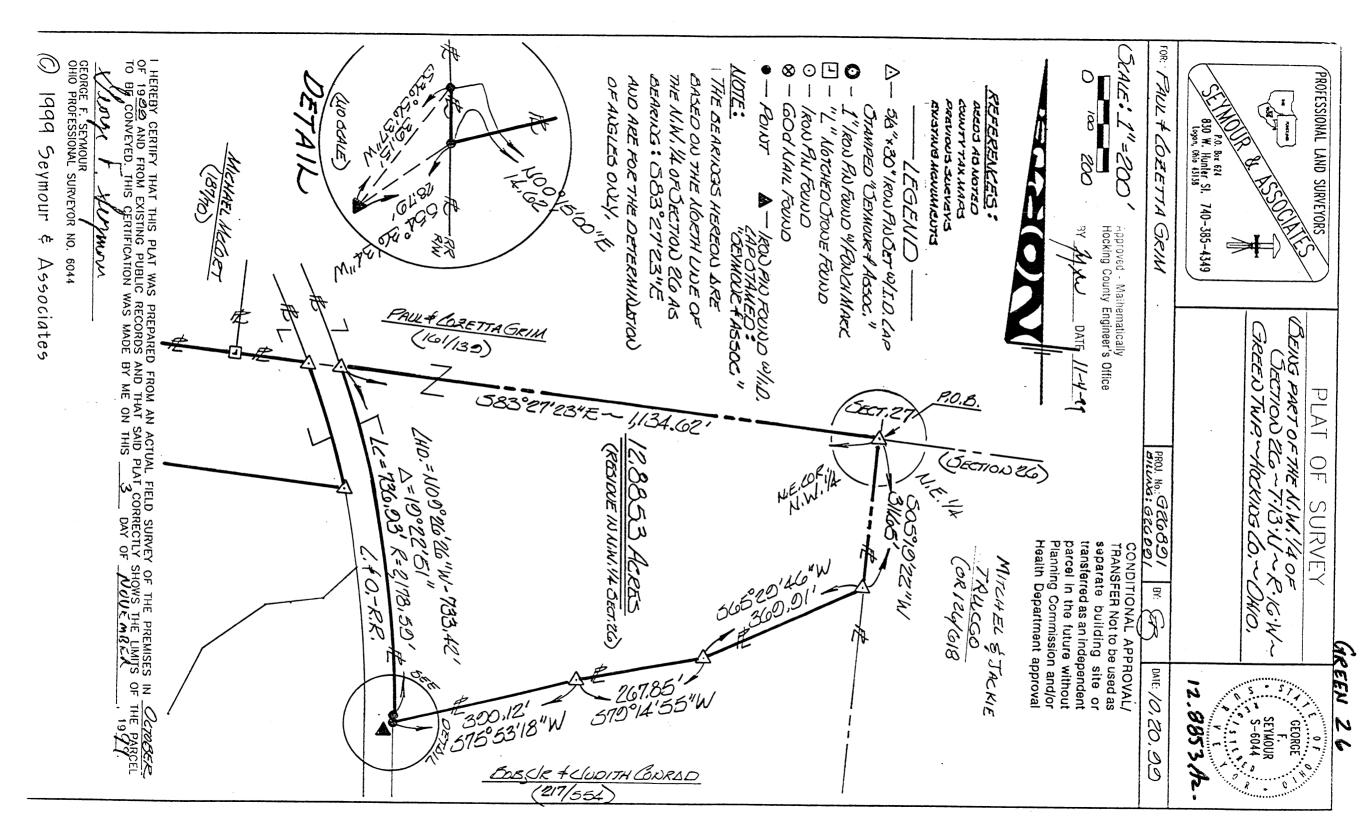
The bearings used in the above described tract were derived from monuments found on the north line of Section 26 as bearing, South 83 degrees 27 minutes 23 seconds East and are to be used for the determination of angles only.

The above described tract was surveyed by George F. Seymour, Ohio Professional Surveyor No. 6044, in December of 1999.

approved - Mathematically Hocking County Engineer's Office







Being a part of the tract of land that is now or formerly in the name of Paul A. and Cozetta Grim as recorded in Deed Book 161 at page 139, Hocking County Recorder's Office, said tract being a part of the northwest quarter of Section 26, T13N, R16W, Green Township, Hocking County, State of Ohio, and being more particularly described as follows:

Beginning at a 5/8" X 30" iron pin with a plastic identification cap set on the northeast corner of the northwest quarter of Section 26, T13N, R16W;

Thence along the east line of the northwest quarter, South 05 degrees 19 minutes 22 seconds West a distance of 311.65 feet to a 5/8" X 30" iron pin with a plastic identification cap set on the northeast corner of a tract as recorded in Deed Book 217 at page 554;

Thence leaving the east line of the northwest quarter, and along the north line of the tract as recorded in Deed Book 217 at page 554, the following three courses:

1. South 65 degrees 29 minutes 46 seconds West a distance of 369.91 feet to a 5/8" X 30" iron pin with a plastic identification cap set;

South 79 degrees 14 minutes 55 seconds West a distance of 267.85 feet to a 5/8" X 30" iron pin with a plastic identification cap set, and;

3. South 75 degrees 53 minutes 18 seconds West a distance of 390.12 feet to a point on the east right-of-way line of the C & O Railroad from which an iron pin with a plastic identification cap stamped "Seymour & Associates" found bears, South 54 degrees 36 minutes 34 seconds West a distance of 28.79 feet;

Thence along the east line of the C & O Railroad property, the following two courses:

1. North 00 degrees 15 minutes 00 seconds East a distance of 14.62 feet to a point, and;

2. With a curve to the left, having a radius of 2,178.59 feet, a delta angle of 19 degrees 22 minutes 51 seconds, and the length of curve being 736.93 feet, with a cord bearing, North 09 degrees 26 minutes 26 seconds West a distance of 733.42 feet to a 5/8" X 30" iron pin with a plastic identification cap set on the north line of Section 26;

Thence along the north line of Section 26, South 83 degrees 27 minutes 23 seconds East a distance of 1,134.62 feet to the point of beginning containing 12.8853 acres, more or less, and subject to all easements of record.

All 5/8" X 30" iron pins with plastic identification caps set are stamped "Seymour & Associates".

The bearings used in the above described tract were based on the north line of the northwest quarter of Section 26 as bearing South 83 degrees 27 minutes 23 seconds east and are to be used for the determination of angles only.

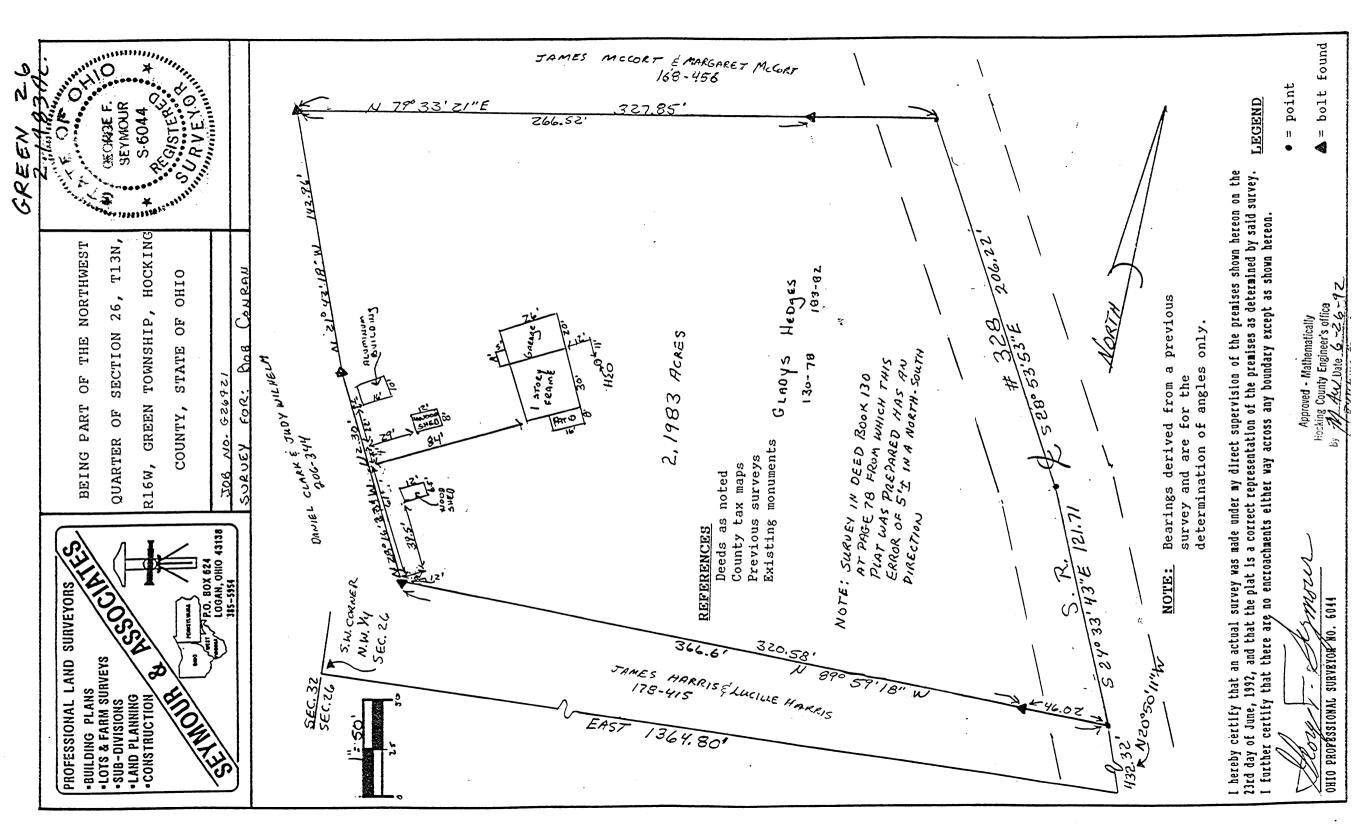
The above described tract was surveyed by George F. Seymour, Ohio Professional Surveyor No. 6044, in October of 1999.

Approved - Mathematically Hocking County Engineer's Office

BY Jy ku DATE 11-4-99

CONDITIONAL APPROVAL/ TRANSFER Not to be used as separate building site or transferred as an independent parcel in the future without Planning Commission and/or Health Department approval





Being the tract of land that is now or formerly in the name of Gladys Hedges as recorded in Deed Book 130 at page 78 and Deed Book 183 at page 82, Hocking County Recorder's Office, said tract being situated in the northwest quarter of Section 26, T13N, R16W, Green Township, Hocking County, State of Ohio and more particularly described as follows:

Beginning, for reference, at the southwest corner of the northwest quarter of Section 26;

Thence East a distance of 1364.80 feet to a point;

Thence North 20 degrees 50 minutes 11 seconds West a distance of 432.32 feet to a point in the center of State Route No. 328 and the northeast corner of a tract in the name of James and Lucille Harris as recorded in Deed Book 178 at page 415, said point also being the principal place of beginning for the tract herein described;

Thence along the north line of the Harris tract and the grantor's south line, North 89 degrees 59 minutes 18 seconds West, passing through a bolt found at 46.02 feet going a total distance of 366.60 feet to a bolt found on the east line of a tract in the name of Daniel Clark and Judy Wilhelm as recorded in Deed Book 206 at page 344 and the grantor's southwest corner;

Thence along the east line of the Clark and Wilhelm tract and the grantor's west line, North 28 degrees 16 minuttes 23 seconds West a distance of 112.30 feet to a bolt found;

Thence continuing along the east line of the Clark and Wilhelm tract and the grantor's west line, North 21 degrees 42 minutes 18 seconds West a distance of 142.96 feet to a bolt found on the southwest corner of a tract in the name of James and Margaret McCort as recorded in Deed Book 168 at page 456 and the grantor's northwest corner;

Thence along the south line of the McCort tract and the grantor's north line, North 79 degrees 33 minutes 21 seconds East, passing through a bolt found at 266.52 feet, going a total distance of 327.85 feet to a point in the center of State Route No. 328 and the grantor's northeast corner;

Thence along the center of said road and the grantor's east line the following two courses:

- [1] South 28 degrees 53 minutes 53 seconds East a distance of 206.22 feet to a point, and;
- [2] South 24 degrees 33 minutes 43 seconds East a distance of 121.71 feet to the principal place of beginning, containing 2.1983 acres, more or less, and subject to the right of way of State Route No. 328 and all easements of record.

The bearings used in the above described tract were derived from a previous survey and are for the determination of angles only.

The above described tract was surveyed by George F. Seymour, Ohio Professional Surveyor No. 6044, June 23, 1992.

Approved - Mathematically
Hocking County Engineer's office
By MAN Date 6-26-92
Existing Parcel

Being a part of the tract of land in the name of Judith Conrad as recorded in Deed Book 203 at page 186 and Deed Book 208 at page 824, Hocking County Recorder's Office, said tract being situated in the northwest quarter of Section 26, T13N, R16W, Green Township, Hocking County, State of Ohio, and more particularly described as follows:

Beginning at a stone found on the southeast corner of the northwest quarter of Section 26, T13N, R16W;

Thence along the south line of said northwest quarter, North 83 degrees 34 minutes West a distance of 760.10 feet to a point on the east right of way line of the railroad, said point being referenced by a 5/8" iron pin with a plastic identification cap found which bears South 15 degrees 26 minutes 12 seconds West a distance of 5.71 feet;

Thence leaving said south line and along the east right of way line of said railroad with a curve to the right having a radius of 2742.53 feet with the chord bearing North 1 degrees 50 minutes 01 second West a distance of 199.429 feet to 5/8" iron pin with a plastic identification cap found;

Thence continuing along the east line of said railroad, North 00 degree 15 minutes East a distance of 270.527 feet to a 5/8" iron pin with a plastic identification cap set;

Thence leaving the east line of said railroad, South 65 degrees 46 minutes 09 seconds East a distance of 854.85 feet to a 5/8" iron pin with a plastic identification cap set on the east line of said northwest quarter;

Thence along the east line of the northwest quarter, South 5 degrees 19 minutes 22 seconds West a distance of 205.062 feet to the place of beginning, containing 6.0001 acres, more or less, subject to all easements of record.

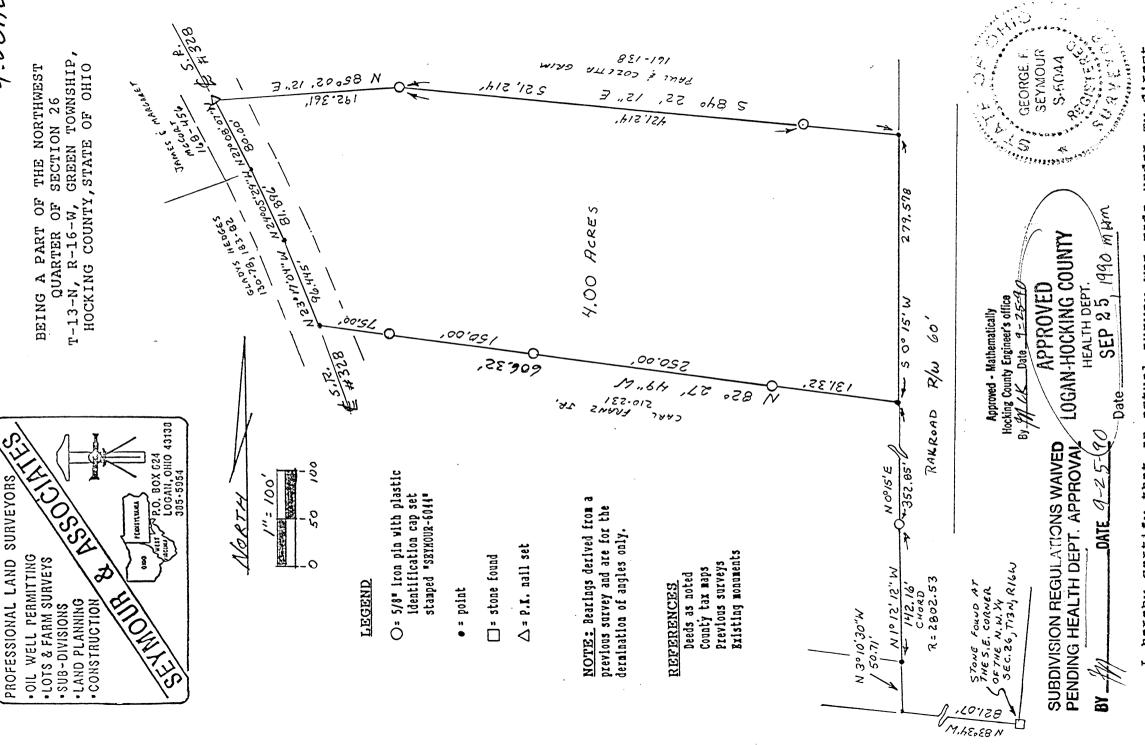
The bearings used in the above described tract were derived from a previous survey and are for the determination of angles only.

The above described tract was surveyed by George F. Seymour, Ohio Professional Surveyor No. 6044, February 13, 1991.

Approved - Mathematically
Hocking County Engineer's office
By MAND Date 2-20-9/

SUBDIVISION REGULATIONS WAIVED

BY City Planning CommonDATE 2-19-91



tation

sextify oundery

PROFESSIONAL

200

N

1989

Being a part of the tract of land in the name of Paul and Cozetta Grim as recorded in Age Book 161 at page 138, Hocking County Recorder's Office, said tract being situated in the northwest quarter of Section 26, 713M, R16W, Green Township, Hocking County, State of Ohio, and more particularly described as follows:

Beginning, for reference, at a stone found on the southeast corner of the northwest quarter of Section 26, 713N, R16W;

Thence along the south line of said northwest quarter, North 83 degrees 34 minutes West a distance of 821.07 feet to a point;

Thence leaving said south line, North 3 degrees 10 minutes 30 seconds West a distance of 50.71 feet to a point being the southeast corner of a 6.00 acre tract as recorded in Deed Book 210 at page 231 this also being on the westerly right of way line of the railroad;

Thence along the east line of said 6.00 acre tract with a curve to the right having a radius of 2802.53 feet with the chord bearing North 1 degree 12 minutes 12 seconds West a distance of 142.16 feet to a 5/8° iron pin with a plastic identification cap set;

Thence continuing along the east line of said 6.00 acre tract, North 00 degree 15 minutes East a distance of 352.85 feet to a point being the northeast corner of said 6.00 acre tract and the principal place of beginning of the tract herein described;

Thence leaving the railroad right of way and along the north line of said 6.00 acre tract, North 82 degrees 27 minutes 49 seconds West, passing through 5/8" iron pins with plastic identification caps set at 131.32 feet, 381.32 feet, and 531.32 feet, going a total distance of 606.32 feet to a point in the center of State Route 328;

Thence along the center of said road the following three courses:

- [1] North 23 degrees 17 minutes 04 seconds West a distance of 96.445 feet to a point,
- [2] North 24 degrees 05 minutes 29 seconds West a distance of 81.896 feet to a point, and
- [3] North 27 degrees 08 minutes 07 seconds West a distance of 80.00 feet to a P.K. nail set;

Thence leaving the center of said road, North 85 degrees 02 minutes 12 seconds Bast a distance of 192.361 feet to a 5/8" iron pin with a plastic identification cap set;

Thence South 84 degrees 22 minutes 12 seconds Bast, passing through a 5/8" iron pin with a plastic identification cap set at 421.214 feet, going a total distance of 521.214 feet to a point on the westerly right of way line of the railroad;

Thence along said right of way line, South 00 degree 15 minutes West a distance of 279.578 feet to the principal place of beginning, containing 4.000 acres, more or less, subject to the right of way of State Route 328 and all easements of record.

The bearings used in the above described tract were derived from a previous survey and are for the determination of angles only.

The above described tract was surveyed by George P. Seymour, Ohio Professional Surveyor No. 6044, March 16, 1989.

Approved - Mathematically
Hocking County Engineer's office
By MCK Date 9-25-90

SUBDIVISION REGULATIONS WAIVED PENDING HEALTH DEPT. APPROVAL

BY DATE 9-25-90
See Front

Seymour & Associates 830 West Hunter Street Logan, Ohio 43138 740-385-4349 FAX: 740-385-5954 OF TH	Creen Top. Sec. 26 5.3954 Ac. D IN THE SE 1/4 OF SECTION 26, T-13-N, R-16-W, E OHIO COMPANY 2ND PURCHASE IN TOWNSHIP, HOCKING COUNTY, STATE OF OHIO
email: seysurv@hocking.net	5/19/04
FOR: JIM BUSH	<i>10B ∦:</i> G26041
S83'44'32"E Mito	hel & Jackie Trucco OR 126-618
NW COR. OF S.E. 1\4 SECTION 26	
Part of the Lands of Mead Corporation OR 172-265 5.3954 Acres	0 100 200 <u>SCALE:</u> 1" = 200'
15.	REFERENCES: County tax maps Deeds as noted Previous surveys
No5:31,20"E 1515 1572.51' So5:31'20"W 1622	Mead Corporation OR 172-265 BASIS OF BEARINGS:
Dovel & Annie Bush	Bearings derived from monumentation found on the West line of the S.E. 1\4 Section 26 bearing North 05° 31' 20" East and are for the determination of angles only.
D.V. 116, Pg. 454	LEGEND
© TRAVELED PORTION S.R. 328	 Point ▲ 5/8" x 30" iron pin with 1-1/4" plastic ID cap stamped SEYMOUR & ASSOC. set △ 5/8" iron pin with 1-1/4" plastic ID cap stamped SEYMOUR & ASSOC. found
65.59'	Stone found Approved - Mathematically TRAVELED PORTION TRAVELED PORTION BY WB DATE 07-07-09
Mead Corpo OR 172-2 I HEREBY CERTIFY THAT THIS PLAT WAS PREPAR	265 ED FROM AN ACTUAL FIELD SURVEY OF THE M EXISTING PUBLIC RECORDS AND THAT SAID RCEL TO BE CONVEYED.

EXHIBIT "A" 5.3954 ACRE TRACT

Being a part of the tract of land that is now or formerly in the name of Mead Corporation, as recorded in Official Record 172 at page 265, Hocking County Recorder's Office, said tract being situated in the Southeast quarter of Section 26, T13N, R16W, Green Township, Hocking County, State of Ohio, and being more particularly described as follows:

Beginning at a stone found on the Northwest corner of the Southeast quarter of Section 26, and the Grantor's Northwest corner;

Thence along the Grantor's North line, and the North line of the Southeast quarter, South 83 degrees 44 minutes 32 seconds East a distance of 150.00 feet to a 5/8" X 30" iron pin with a 1 1/4" plastic identification cap stamped "Seymour & Associates" set;

Thence leaving the Grantor's North line, South 05 degrees 31 minutes 20 seconds West, passing through a 5/8" X 30" iron pin with a 1 1/4" plastic identification cap stamped "Seymour & Associates" set at 1,572.51 feet, going a total distance of 1,622.51 feet to a point in the center of the traveled portion of State Route 328;

Thence along the center of the traveled portion of said road, the following two courses:

- 1. North 46 degrees 57 minutes 26 seconds West a distance of 120.10 feet to a point, and;
- 2. North 51 degrees 02 minutes 27 seconds West a distance of 65.59 feet to a point on the West line of the Southeast quarter of Section 26 and the Grantor's West line;

Thence leaving center of the traveled portion of said road, along the West line of the Southeast quarter and the Grantor's West line, North 05 degrees 31 minutes 20 seconds East, passing through a 5/8" X 30" iron pin with a 1 1/4" plastic identification cap stamped "Seymour & Associates" set at 50.00 feet, going a total distance of 1,515.15 feet to the point of beginning containing 5.3954 acres, more or less, and subject to the right-of-way of State Route 328 and all easements of record.

The bearings used in the above described tract were based on monumentation found on the West line of Southeast quarter of Section 26 as bearing, North 05 degrees 31 minutes 20 seconds East and are for the determination of angles only.

The above described tract was surveyed by George F. Seymour, Ohio Professional Surveyor No. 6044, in May of 2004.

GEORGE F. SEYMOUR S-6044

S-6044

S-6044

S-6044

S-6044

S-6044

S-6044

George F. Seymour, P.S. 6044

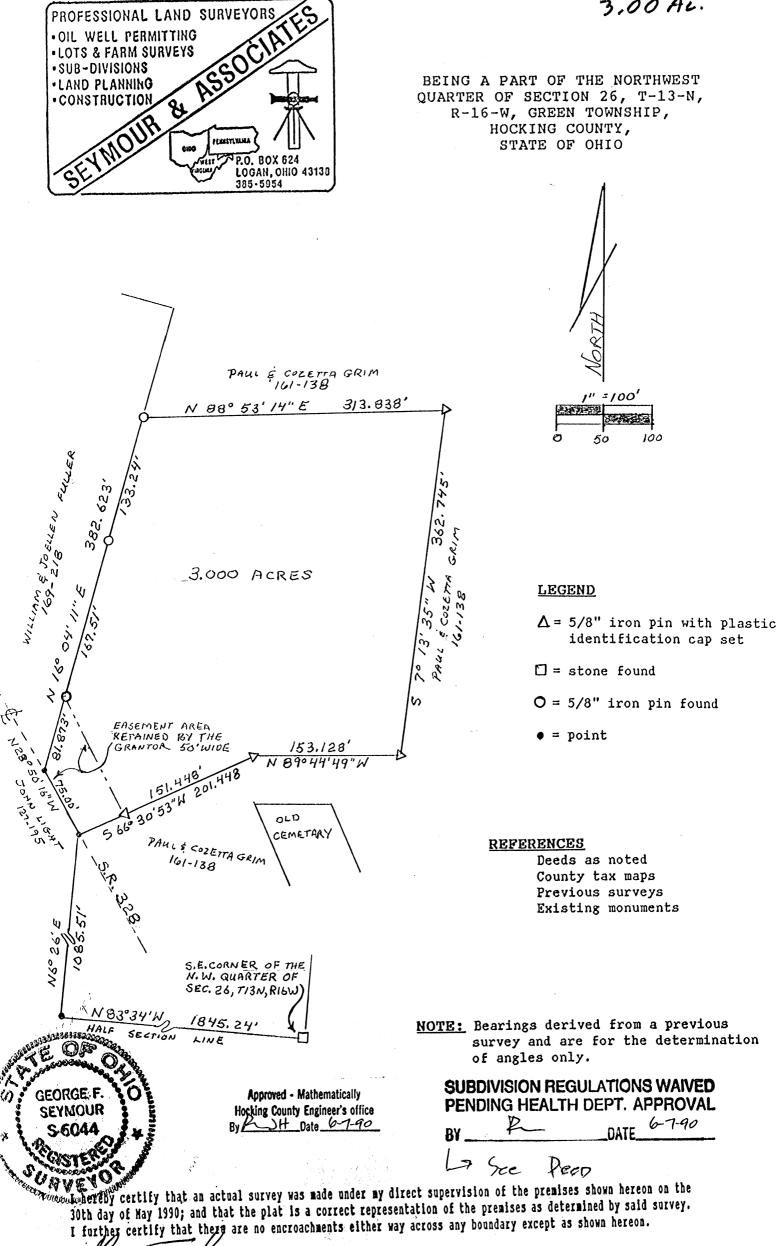
May 27 0 8

Date

Approved - Mathematically Hocking County Engineer's Office

BY WD DATE 07-0204

Seymour & Associat 830 W. Hunter St. Logan, Ohio 43138 (740) 385-4349



PROPESSIONAL SURVEYOR NO. 6044

DESCRIPTION OF SURVEY FOR PAUL GRIM

Being a part of the tract of land in the name of Paul and Cozetta Grim as recorded in Deed Book 161 at page 138, Hocking County Recorder's Office, said tract being situated in the northwest quarter of Section 26, T13N, R16W, Green Township, Hocking County, State of Ohio, and more particularly described as follows:

Beginning, for reference, at a stone found on the southeast corner of the northwest quarter of Section 26, T13N, R16W;

Thence along the south line of said northwest quarter, North 83 degrees 34 minutes West a distance of 1845.24 feet to a point;

Thence leaving said south line, North 6 degrees 26 minutes East a distance of 1085.51 feet to a point in the center of State Route 328, said point being the principal place of beginning of the tract herein described;

Thence along the center of said road, North 28 degrees 50 minutes 16 seconds West a distance of 75.00 feet to a point;

Thence leaving the center of said road and along the east line of a tract of land as recorded in Deed Book 169 at page 218, North 16 degrees 04 minutes 11 seconds East, passing through 5/8" iron pins found at 81.873 feet and at 249.383 feet, going a total distance of 382.623 feet to a 5/8" iron pin found;

Thence leaving said east line, North 88 degrees 53 minutes 14 seconds East a distance of 313.838 feet to a 5/8" iron pin with a plastic identification cap set;

Thence South 7 degrees 13 minutes 35 seconds West a distance of 362.745 feet to a 5/8" iron pin with a plastic identification cap set;

Thence North 89 degrees 44 minutes 49 seconds West a distance of 153.128 feet to a 5/8" iron pin with a plastic identification cap set;

Thence South 66 degrees 30 minutes 53 seconds West, passing through a 5/8" iron pin with a plastic identification cap set at 151.448 feet, going a total distance of 201.448 feet to the principal place of beginning, containing 3.000 acres, more or less, subject to the right of way of State Route 328 and a 50 foot wide easement for ingress and egress retained by the grantor described as running 50 foot distance from and parallel with the centerline of State Route 328 and more completely shown on the plat on file in the Hocking County Engineer's Office.

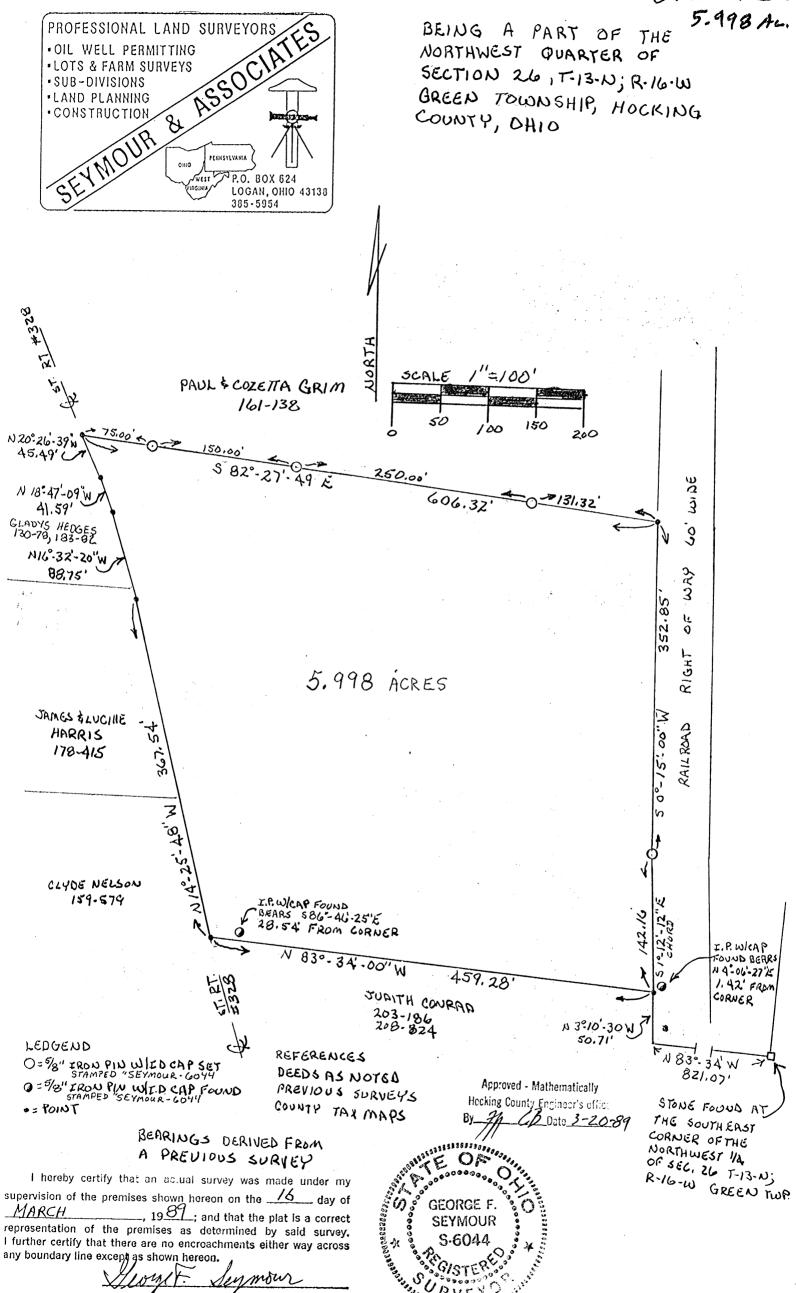
The bearings used in the above described tract were derived from a previous survey and are for the determination of angles only.

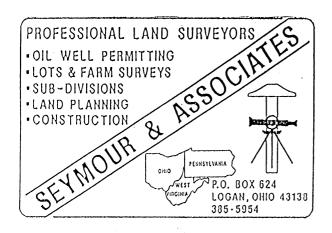
The above described tract was surveyed by George F. Seymour, Ohio Registered Surveyor No. 6044, May 30, 1990.

SUBDIVISION REGULATIONS WAIVED PENDING HEALTH DEPT APPROVAL

Approved - Mathematically Hocking County Engineer's office 8y Pr. 14 Date 6-740

84





DESCRIPTION OF SURVEY FOR PAUL GRIM

Being a part of the tract of land in the name of Paul and Cozetta Grim as recorded in Deed Book 161 at page 138, Hocking County Recorder's Office, said tract being situated in the northwest quarter of Section 26, T13N, R16W, Green Township, Hocking County, State of Ohio, and more particularly described as follows:

Beginning, for reference, at a stone found on the southeast corner of the northwest quarter of Section 26, T13N, R18W;

Thence with the south line of said northwest quarter, North 83° 34' West a distance of 821.07 feet to a point;

Thence leaving said south line, North 3° 10' 30" West a distance of 50.71 feet to a point being the principal place of beginning from which a 5/8" iron pin with a plastic identification cap found bears North 4° 06' 27" East a distance of 1.42 feet;

Thence with the north line of a .52 acre tract as recorded in Deed Book 203 at page 186 and Deed Book 208 at page 824, North 83° 34' West a distance of 459.28 feet to a point in the center of State Route 328 from which a 5/8" iron pin with a plastic identification cap found bears South 86° 46' 25" East a distance of 28.54 feet;

Thence leaving the north line of said .52 acre tract and with the center of State Route 328 the following four courses:

[1] North 14° 25' 48" West a distance of 367.54 feet to a point,

[2]North 16° 32' 20" West a distance of 88.75 feet to a point,

[3]North 18° 47' 09" West a distance of 41.59 feet to a point, and [4]North 20° 26' 39" West a distance of 45.49 feet to a point;

Thence leaving the center of said road, South 82° 27' 49" East, passing through 5/8" iron pins with plastic identification caps set at 75.00 feet and 225.00 feet and 475.00 feet, going a total distance of 606.32 feet to a point on the west right of way line of the railroad;

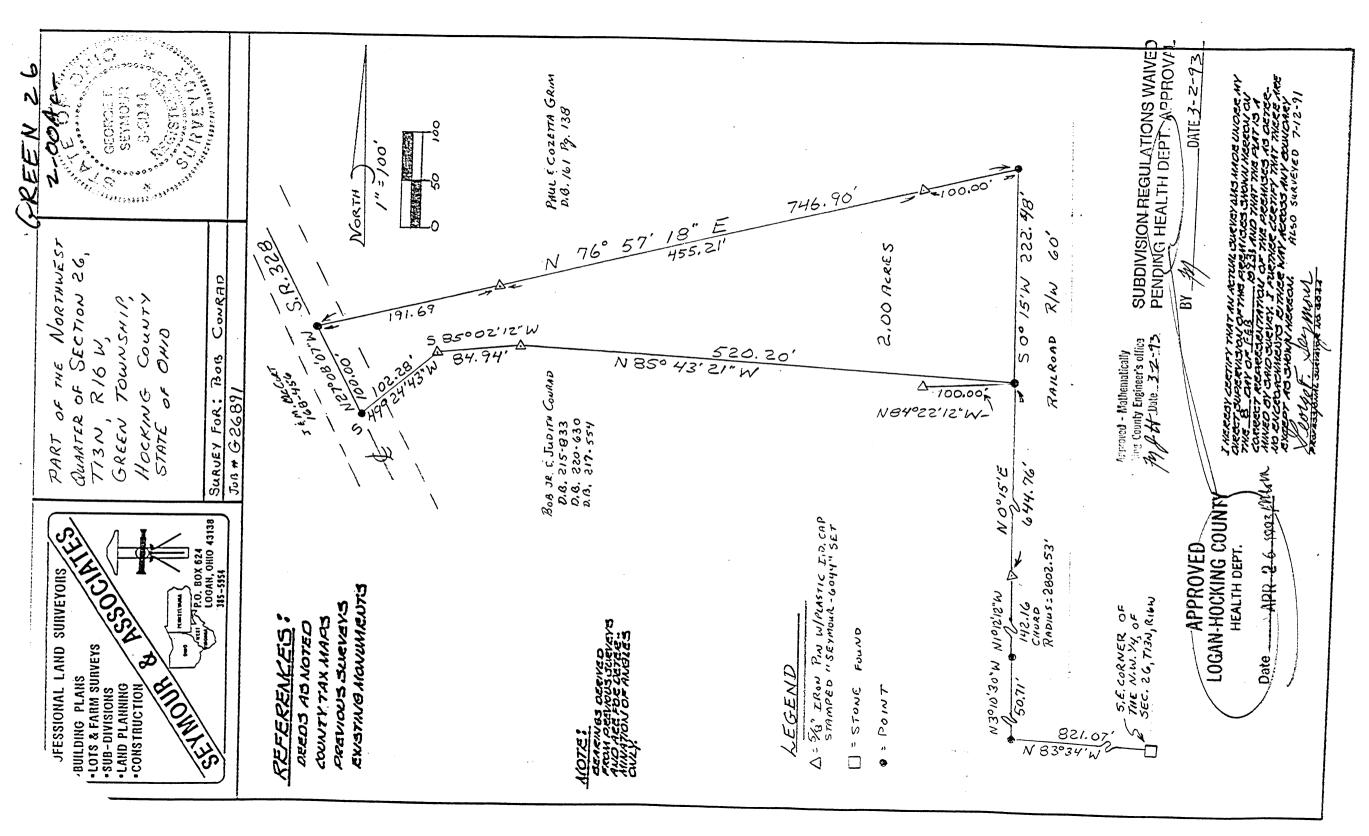
Thence with said right of way line, South 0° 15'West a distance of 352.85 feet to a 5/8" iron pin with a plastic identification cap set;

Thence continuing with said right of way line, with a curve to the left having a radius of2802.53 feet with the chord bearing South 1° 12' 12" East a distance of 142.16 feet to the principal place of beginning, containing 5.998 acres, more or less, subject to the right of way of State Route 328 and all easements of record.

The bearings used in the above described tract were derived from a previous survey and are for the determination of angles only.

The above described tract was surveyed by George F. Seymour, Ohio Registered Surveyor No. 6044, March 16, 1989.

Approved - Mathematically Hocking County Engineer's office



Being a part of a 4.00 acre tract of land and part of a 2.0 acre tract of land that is now or formerly in the name of Bob Jr. and Judith Conrad as recorded in Deed Book 215 at page 833, Deed Book 220 at page 630 and Deed Book 217 at page 554, Hocking County Recorders Office, said tract being situated in the northwest quarter of Section 26, T13N, R16W, Green Township, Hocking County, State of Ohio, and more particularly described as follows:

Beginning, for reference, at a stone found at the southeast corner of the northwest quarter of Section 26;

Thence along the south line of said northwest quarter, North 83 degrees 34 minutes West a distance of 821.07 feet to a point;

Thence leaving said south line, North 3 degrees 10 minutes 30 seconds West a distance of 50.71 feet to a point being the southeast corner of a 6.0 acre tract as recorded in Deed Book 210 at page 231, this also being on the westerly right of way line of the railroad;

Thence along the east line of said 6.0 acre tract with a curve to the right having a radius of 2802.53 feet with the chord bearing North 1 degree 12 minutes 12 seconds West a distance of 142.16 feet to a 5/8" iron pin with a plastic identification cap set;

Thence continuing along the east line of said 6.0 acre tract, North 0 degrees 15 minutes East a distance of 644.76 feet to a point from which a 5/8" iron pin with a plastic identification cap set bears, North 84 degrees 22 minutes 12 seconds West a distance of 100.00 feet, said point being the principal place of beginning for the tract herein described;

Thence leaving the railroad right of way, North 85 degrees 43 minutes 21 seconds West a distance of 520.20 feet to a 5/8" iron pin with a plastic identification cap set on the north line of a 4.0 acre tract as recorded in Deed Books 215 at page 833 and 217 at page 554;

Thence along the north line of the 4.0 acre tract, South 85 degrees 02 minutes 12 seconds West a distance of 84.94 feet to a 5/8" iron pin with a plastic identification cap set;

Thence leaving the north line of the 4.0 acre tract and with a new line South 49 degrees 24 minutes 43 seconds West a distance of 102.28 feet to a point in the center of State Route No. 328;

Thence along the center of said State Route, North 27 degrees 08 minutes 07 seconds West a distance of 100.00 feet to a point being the northwest corner of a 2.0 acre tract as recorded in Deed Book 220 at page 630;;

[continue on page 2]

Page 1 of 2

Thence leaving the center of said State Route and along the north line of the 2.0 acre tract, North 76 degrees 57 minutes 18 seconds East, passing through 5/8" iron pins with plastic identification caps set at 191.69 feet and at 646.90 feet, going a total distance of 746.90 feet to a point on the westerly right of way of the railroad;

Thence leaving the north line of the 2.0 acre tract and along said right of way line, South 0 degrees 15 minutes West a distance of 222.48 feet to the principal place of beginning, containing 2.00 acres, more or less, and subject to the right of way of State Route 328 and all easements of record;

The bearings used in the above described tract were derived from a previous survey and are for the determination of angles only.

The above described tract was surveyed by George F. Seymour, Ohio Professional Surveyor No. 6044, July 12, 1991 and February 8, 1993.

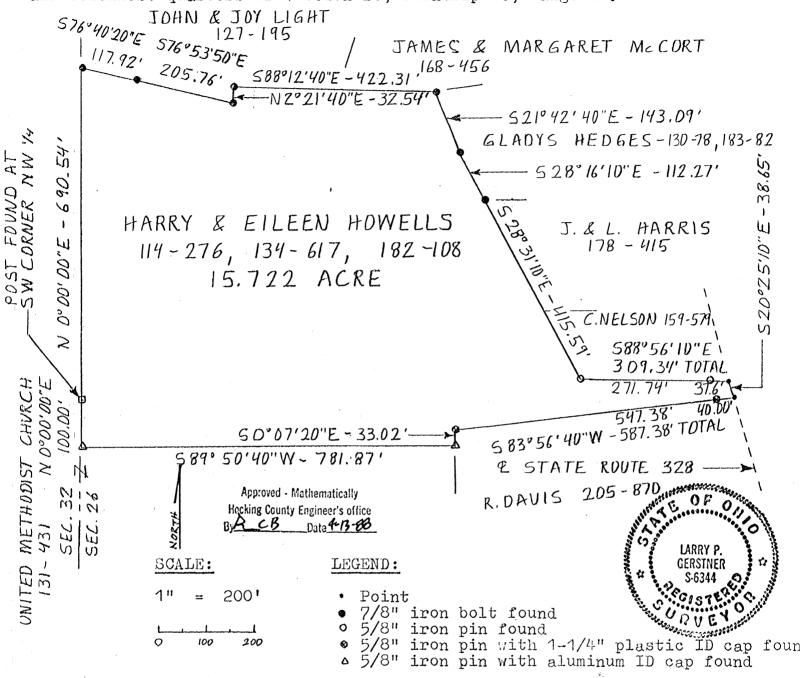
Approved - Mathematically
Hocking County Engineer's office
By My Wate 3-2-13

SUBDIVISION REGULATIONS WAIVED PENDING HEALTH DEPT. APPROVAL

BY M SCEPLAT DATE 3-2-93

PLAT OF 15.722 ACRE TRACT FOR HARRY AND EILEEN HOWELLS 15.722 Ac.

Situated in Green Township, Hocking County, Ohio; being part of the Northwest and Southwest quarters of Section 26, Township 13, Range 16.



REFERENCES:

Tax maps
Deed descriptions
Previous surveys
Existing monumentation

REFERENCE BEARING:

West line of Section 26 as North O degrees OO minutes OO seconds East.

I hereby certify that an actual survey was made under my supervision of the premises shown hereon on the 8th day of April, 1988 and that the plat is a correct representation of the premises as described by said survey.

Registered Surveyor No. 6344

Survey by:

Larry P. Gerstner - Engineering and Surveying 119 West Main St., Logan, Ohio 43138 385-4260

Situated in Green Township, Hocking County, Ohio; being part of the Northwest and Southwest quarters of Section 26, Township 13, Range 16; and being more particularly described as follows:

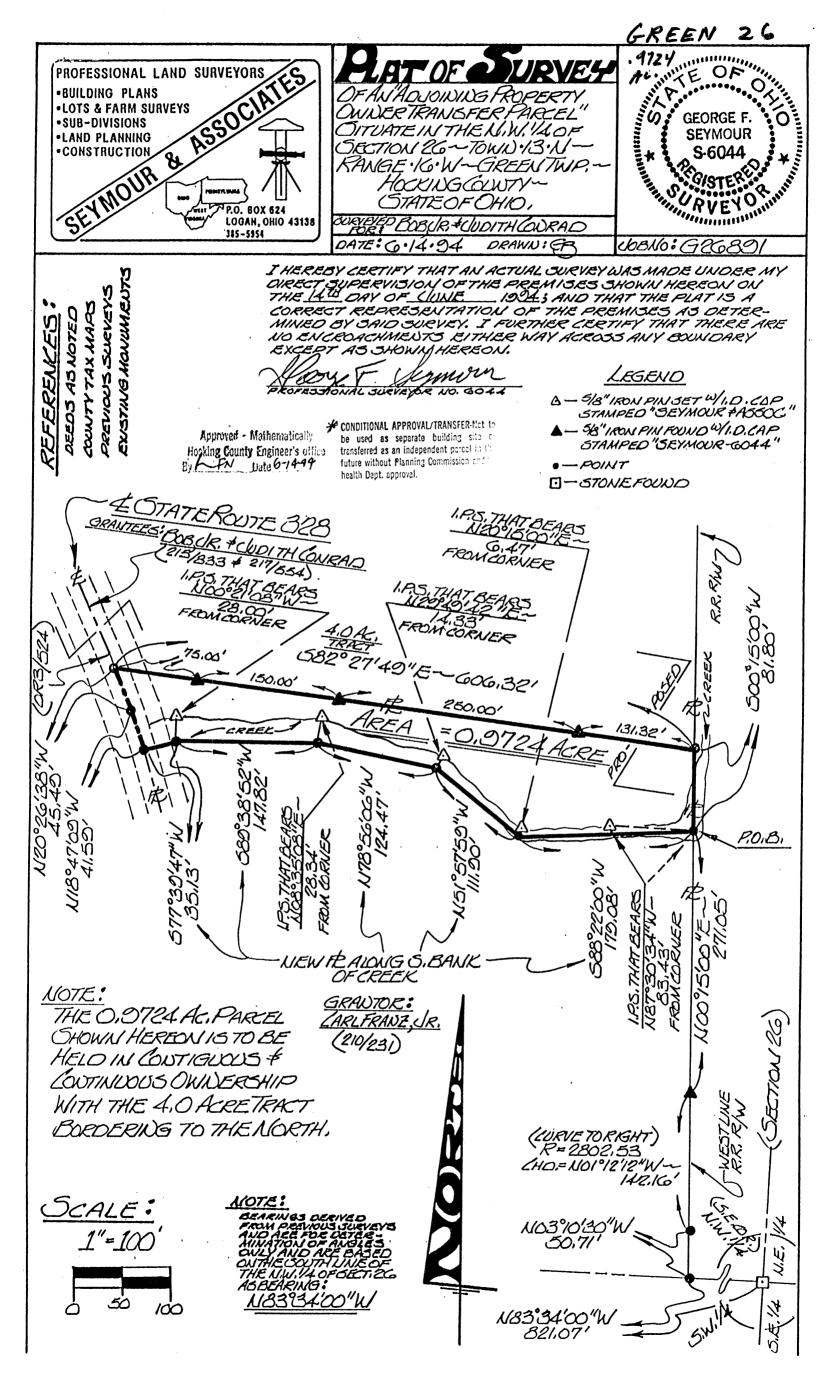
Beginning at a post found at the Southwest corner of the Northwest quarter of Section 26 of Green Township; thence with the West line of Section 26 North Ø degrees 00 minutes 00 seconds East a distance of 690.54 feet to a 7/8" iron bolt found; thence leaving said West Section line South 76 degrees 40 minutes 20 seconds East a distance of 117.32 feet to a 7/8" iron bolt found; thence South 76 degrees 53 minutes 50 seconds East a distance of 205.76 feet to a 7/8" iron bolt found; thence North 2 degrees 21 minutes 40 seconds East a distance of 32.54 feet to a 7/8" iron bo:t found; thence South 88 degrees 12 minutes 40 seconds East a distance of 422.31 feet to a 7/8" iron bolt found; thence South 21 degrees 42 minutes 40 seconds East a distance of 143.09 feet to a 7/8" iron bolt found; thence South 28 degrees 16 minutes 10 seconds East a distance of 112.27 feet to a 7/8" iron bolt found; thence South 28 degrees 31 minutes 10 seconds East a distance of 415.53 feet to a 5/8" iron pin found; thence South 88 degrees 56 minutes 10 seconds East a distance of 309.34 feet to a point in State Route 328 and passing a 5/8" iron pin found at a distance of 271.74 feet; thence with State Route 328 South 20 degrees 25 minutes 10 seconds East a distance of 38.65 feet to a point; thence leaving State Route 328 South 83 degrees 56 minutes 40 seconds West a distance of 587.38 feet to a 5/8" iron pin with plastic ID cap # 6650 found and passing a 5/8" iron pin with plastic ID cap # 6650 found at a distance of 40.00 feet; thence South 0 degrees 07 minutes 20 seconds East a distance of 33.02 feet to a 5/8" iron pin with aluminum ID cap # 6044 found; thence South 89 degrees 50 minutes 40 seconds West a distance of 781.87 feet to a 5/8" iron pin with aluminum ID cap # 6044 found on the West line of Section 26; thence with said West Section line North 0 degrees 00 minutes 00 seconds East a distance of 100.00 feet to the point of beginning containing 15.722 acres more or less, subject to the public easement of State Route 328 and any private easements of record.

The above 15.722 acre survey is intended to describe all of the remaining tracts of land after exceptions as deeded to Harry and Eileen Howells, deed references Volumes 114, 134, and 182, Pages 276, 617, and 108, Hocking County Recorder's Office. This survey was based upon information obtained from tax maps, deed descriptions, previous surveys, and existing monumentation. The reference bearing for this survey is the West line of Section 26 as North 0 degrees 00 minutes 00 seconds East. No iron pins were set by this survey. The above described property was surveyed by Larry P. Gerstner, Ohio Registered Surveyor No. 6344, on April 8, 1988.

Approved - Mathematically
Hocking County Engineer's office
By Date 4-13-83

Jany P. Ventrer

Survey by: Larry P. Gerstner - Engineering and Surveying 113 West Main Street, Logan, Ohio 43138 385-4268



Being a part of the tract of land that is now or formerly in the name of Carl Franz, Jr. as recorded in Deed Book 210 at page 231, Hocking County Recorder's Office, said tract being situated in the northwest quarter of Section 26, T13N, R16W, Green Township, Hocking County, State of Ohio and being more particularly described as follows:

Beginning, for reference, at a stone found on the southeast corner of the northwest quarter of Section 26;

Thence along the south line of the northwest quarter, North 83 degrees 34 minutes 00 seconds West a distance of 821.07 feet to a point on the westerly line of the railroad right of way;

Thence leaving said south line and along said right of way line the following three courses:

[1] North 03 degrees 10 minutes 30 seconds West a distance of 50.71 feet to a point;

[2] With a curve to the right having a radius of 2802.53 feet, the chord bearing North 01 degree 12 minutes 12 seconds West a distance of 142.16 feet to a 5/8" iron pin with a plastic identification cap stamped "Seymour-6044" found, and;

[3] North 00 degrees 15 minutes 00 seconds East a distance of 271.05 feet to a point in a creek, said point being referenced by a 5/8" iron pin with a plastic identification cap set which bears North 87 degrees 30 minutes 34 seconds West a distance of 83.43 feet and being the principal place of beginning for the tract herein described;

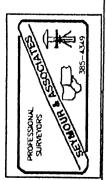
Thence leaving said right of way line and along the south bank of said creek the following four courses:

- [1] South 88 degrees 22 minutes 00 seconds West a distance of 179.08 feet to a point being referenced by a 5/8" iron pin with a plastic identification cap set which bears North 20 degrees 15 minutes 00 seconds East a distance of 6.47 feet;
- [2] North 51 degrees 57 minutes 59 seconds West a distance of 111.90 feet to a point being referenced by a 5/8" iron pin with a plastic identification cap set which bears North 29 degrees 49 minutes 42 seconds East a distance of 14.33 feet;
- [3] North 78 degrees 56 minutes 06 seconds West a distance of 124.47 feet to a point being referenced by a 5/8" iron pin with a plastic identification cap set which bears North 08 degrees 35 minutes 08 seconds East a distance of 28.34 feet, and;
- [4] South 89 degrees 38 minutes 52 seconds West a distance of 147.82 feet to a point being referenced by a 5/8" iron pin with a plastic identification cap set which bears North 00 degrees 21 minutes 08 seconds West a distance of 28.00 feet;

Thence leaving the south bank of said creek, South 77 degrees 39 minutes 47 seconds West a distance of 35.13 feet to a point in the center of State Route No. 328;

Thence along the center of said road the following two courses:
[1] North 18 degrees 47 minutes 09 seconds West a distance of 41.59 feet to a point, and;

[2] North 20 degrees 26 minutes 38 seconds West a distance of 45.49 feet to a point;



[continued on page 2]

Page 1 of 2

Thence leaving the center of said road, South 82 degrees 27 minutes 49 seconds East, passing through 5/8" iron pins with plastic identification caps stamped "Seymour-6044" found at 75.00 feet, 225.00 feet and 475.00 feet, going a total distance of 606.32 feet to a point on the west right of way line of the railroad;

Thence along said right of way line, South 00 degrees 15 minutes 00 seconds West a distance of 81.80 feet to the principal place of beginning, containing 0.9724 acres, more or less, and subject to the right of way of State Route No. 328 and all easements of record.

All 5/8" iron pins with plastic identification caps set are stamped "Seymour & Associates".

The bearings used in the above described tract were based on the south line of the northwest quarter of Section 26 as bearing North 83 degrees 34 minutes 00 seconds West and are for the determination of angles only.


The above described tract was surveyed by George F. Seymour, Ohio Professional Surveyor No. 6044, June 14, 1994.

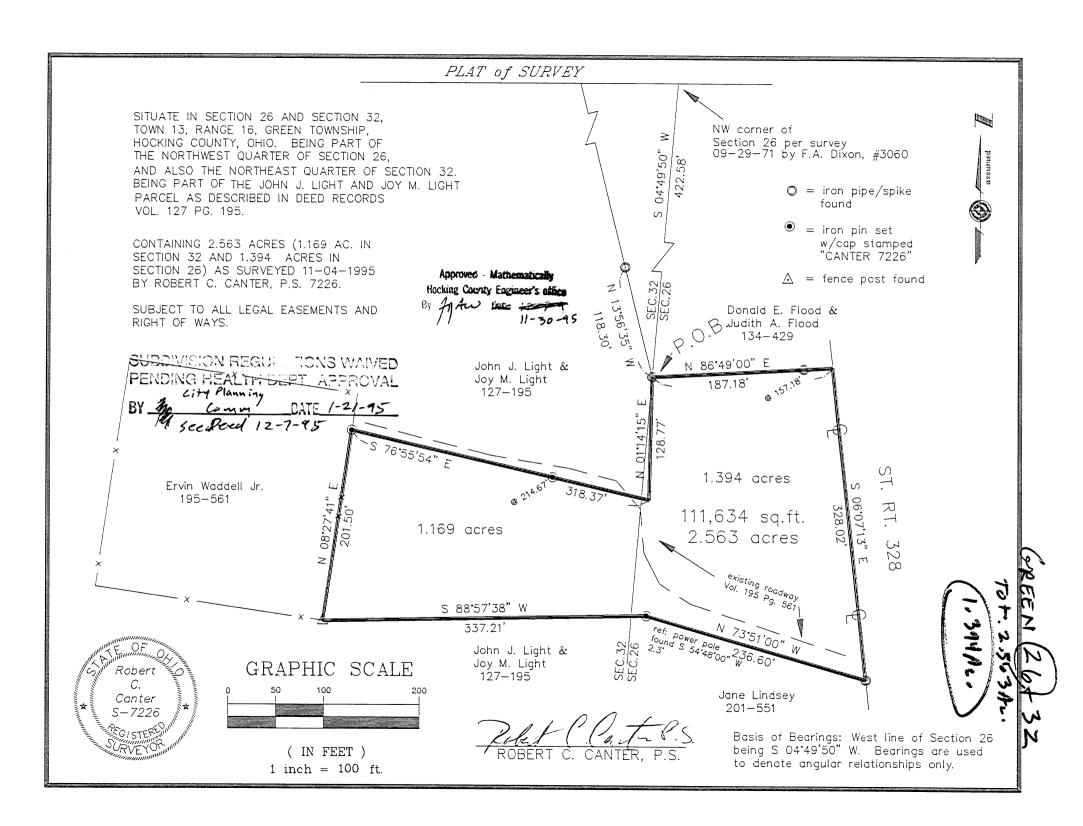
Approved - Mathematically

Hocking County Engineer's office

By Late 6-14-94

★ CONDITIONAL APPROVAL/TRANSFER-Not to be used as separate building site of transferred as an independent parcel in the future without Planning Commission and/or health Dapt, approval.





Fax (614) 592-5817



SURVEYING & MAPPING

507 Richland Avenue Suite 102 Athens, Ohio 45701

Situate in Sections 26 and 32, T13, R16, Green Township, Hocking County, Ohio. Being part of the Northwest quarter of Section 26 and also the northeast quarter of Section 32. Being part of the John J. Light and Joy M. Light parcel as described in Hocking County Deed Records Vol. 127 Pg. 195 and being more fully described as follows:

POINT-OF-BEGINNING being an iron pipe found at the southwest corner of a 0.471 acre parcel described in Vol. 134 Pg. 429, said iron pipe being S 04°49'50" W 422.58 feet from the northwest corner of Section 26 and the northeast corner of Section 32 (reference: survey of June 29, 1971 by F.A. Dixon P.S. 3060);

Thence from this Point-of-Beginning N 86°49'00" E 187.18 feet to the center of S.R. 328 (reference: iron pipe found at 157.18 feet);

Thence along the center of S.R. 328 S 06°07′13" E 328.02 feet to a spike found in the center of S.R. 328;

Thence leaving S.R. 328 N 73°51′00" W 236.60 feet to an iron pin set (reference: power pole S 54°48′00" W 2.3 feet);

Thence S 88°57'38" W 337.21 feet to a fence post found at the southeast corner of a 1.322 acre parcel as described in Vol. 195 Pg. 561;

Thence N 08°27'41" E 201.50 feet along the easterly line of said 1.322 acre parcel to an iron pin set;

Thence S 76°55'54" E 318.37 feet to a point (reference: iron pin set at 214.67 feet);

Thence N 01°14'15" E 128.77 feet to the Point-of-Beginning.

Containing 2.563 acres (1.169 acres in Section 32 and 1.394 acres in Section 26) as surveyed 11-04-1995 by Robert C. Canter, P.S. 7226.

Plat of Survey is attached herewith and made a part thereof.

Subject to all legal easements and right of ways.

Iron pins set are 5/8"x30" rebar with plastic cap stamped "CANTER P.S. 7226".

Basis of Bearings: West line of Section 26 being S 04°49'50" W. Bearings are used to denote angular relationships only.

> Approved - Mathematically Hocking County Engineer's office By Jy Aw Date 11-30-15

SUBDIVISION REGULATIONS WAIVED PENDING HEALTH DEPT. APET. DVAL BY Comm. DATE 11-21-95
See Perd 12-7-95

22 to

> Jerry L. Gamble REGISTERED SURVEYOR 1245 Blue Avenue Zanesville, Ohio

10/h 791-

213 terline of A 147 lage Cen the open 100 W ,11,805 Pertinent documents s of Bearing Route 328 Basis Ohio N

Books :624) Dood 134/ following D and pages

as follows 910

Gounty Tax Maps; The fol ges - 134/434; 174/426; 1 127/195; 177/34

E 114,46'
177.00' F fnd. `24' 6282.0 53+11'E 53-11'E the N.W. C Sec. 2C. 224/461 Deborah A. | Enderle Iron Pipe ź Douglos L. 60.88N End LIEZ 9 d i d 20 Iron Ø N * 0 3 00 Deck 7 P G M ROC Ac N 70 Res 6 Ś 0 o, EC SE ESTRIC S 0110 70 ta1 פעצ. Gravel Drive Light 53 Telephone R/W 30 fee Clin Year Pipe fnd. inch 09.602 _ M.94.60.L85 30.10 12" Iron Spike Fad. 304 ca/e 4725.0 62/+/451 Plood . A. Judith 3 pougla -w-John

Survey Mortgage

5027

State Green SPACKEY in 32 W. es at 1 26 & 3 JAMES that t Premises a Sections Situate:

no en-subject pins only, the loca-are no en survey and all any that an 1. Iron SPACKEY Sellers: Delbert & Sharon Hillyer foregoing plat was prepared from an actual survisemensions of the improvements and sto the boundaries are shown. purposes nodn thereon. n on the plat; and delineated thereon insurance title shown are ess stion al inspection mortgage loan ts appurtenant t premises unle visual inspect For mortgage l foregoing same the that the improvements subject from a v shown. F premises; that the ments thereof with respect the ${
m from}$ apparent t unless Buyer: certify I hereby certify of the premises; improvements the tion thereof wit croachments by i premises, nor freasements appare are not set unle

0 DATE

Hocking County Engineer's office By Dury 1842 Date 3-7-83 Approved - Mathematically

Surveyor Registered No. 5737 ٠ Gamble Lee ens Jérry



Know all Menby these Aresents

Chat

Delbert Gene Hillyer and Sharon M. Hillyer, both unmarried,

of Hocking

County, State of Ohio, for valuable consideration paid, grant

with general warranty covenants, to

James W. Spackey and Barbara D. Spackey

whose tax mailing address is

c/o Union National Bank of Little Rock P. O. Drawer 3318

Little Rock, Arkansas 72203

the following real property:

Situated in the Township of Green, County of Hocking and State of Ohio:

Starting at an iron pin at or near the Northwest corner of Section 26, and the Northeast corner of Section 32; thence South 84 deg. 17' East 114.46 feet to an iron pin in the center line of Route #328, passing an iron pin at 83.99 feet; thence along the center line of Route #328 South 3 deg. 11' East 177.00 feet to a railroad spike (passing railroad spike at 65.00 feet), the point of beginning of this survey; thence South 3 deg. 11' East 112.00 feet to a railroad spike; thence leaving the highway South 87 deg. 08' West 209.55 feet to an iron pipe, passing an iron pipe at 30.00 feet; thence North 15 deg. 56' West 118.20 feet to an iron pipe; thence North 88 deg. 09' East 231.60 feet to the point of beginning, passing an iron pipe at 201.60 feet, and containing 0.57680 acres, with 0.41024 acre being in Section 26, and 0.16656 acres being in Section 32.

SAID PROPERTY NOW BEING MORE ACCURATELY DESCRIBED BY NEW SURVEY AS FOLLOWS:

Situated in the Township of Green, County of Hocking and State of Ohio:

Situated in Sections 26 and 32, Township 13 North, Range 16 West, and described as follows:

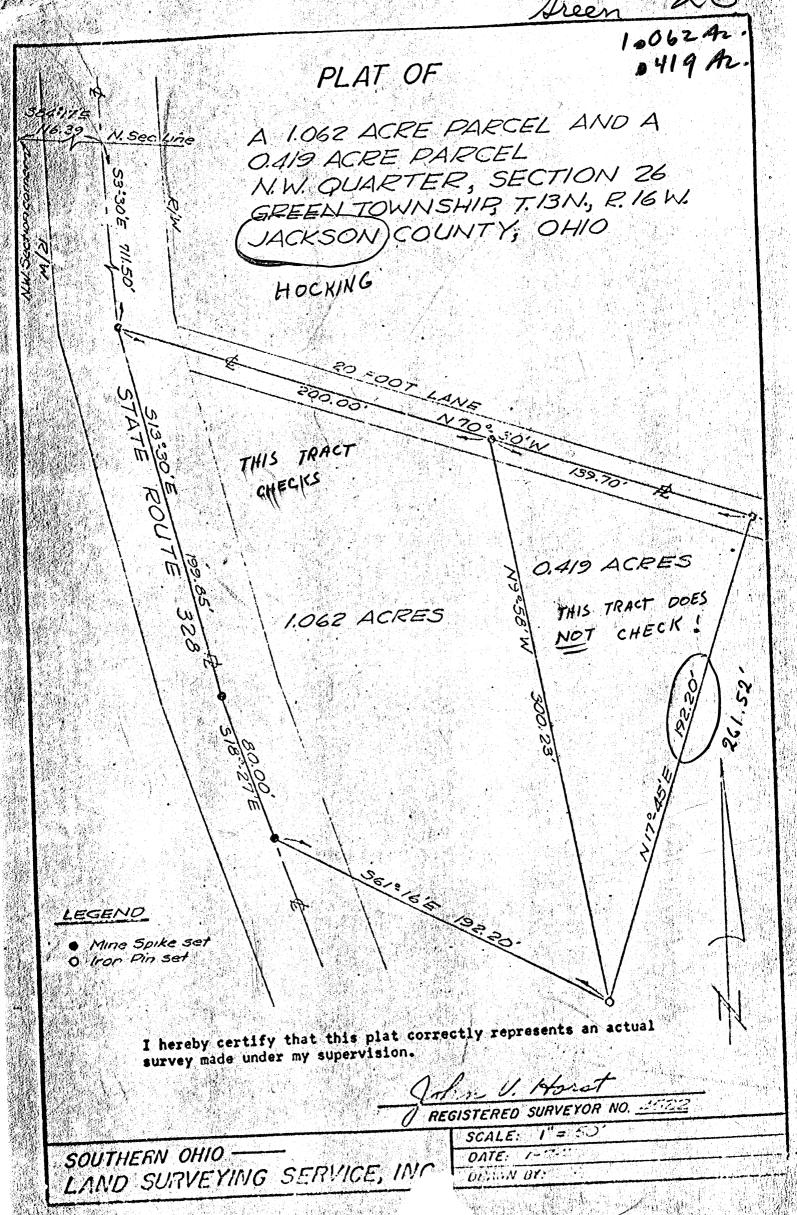
Commencing for reference at the Northwest corner of Section 26, said point also being the Northeast corner of Section 32; thence South 84 deg. 17' East along the North line of Section 26, a distance of 114.46 feet to the centerline of State Route 328; thence South 03 deg. 11' East with said centerline 177.00 feet to the true place of beginning of the premises herein intended to be conveyed; thence continuing South 03 deg. 11' East with said centerline 112.00 feet; thence leaving the highway South 87 deg. 09' 46" West passing a 1/2 inch iron spike found at 30.10 feet, a total distance of 209.60 feet to a one inch iron pipe found; thence North 13 deg. 56' West 118.20 feet to a 3/4 inch iron pipe found; thence North 88 deg. 09' East passing through a one inch iron pipe found at 201.71 feet, a total distance of 231.71 feet to the true place of beginning, containing 0.5768 acre, more or less, with 0.4102 acre being in Section 26 and 0.1666 acre being in Section 32.

Basis of bearing is South 3 deg. 11' East on the centerline of said highway as recorded in Volume 147, Page 612, of the Hocking County Deed Records.

This description prepared by Jerry Lee Gamble, Registered Surveyor No. 5737 on March 4, 1983.

SUBJECT to taxes and special assessments, if any, for the second half of 1982 and thereafter, which grantees assume and agree to pay, the same having been prorated between the parties.

Approved - Mathematically
Hocking County Engineer's office
By Defent Date 3-7-83



DESCRIPTION OF A 1.062 ACRE TRACT LAND IN THE NAME OF EDMUND L. AND LEONA E. MURRAY

Being a part of the Northwest Quarter of Section 26, Township 13North, Range 16 West, Green Township, Hocking County, Ohio, commencing at the Northwest corner of said Section 26, thence on the North line of said Section 26, South 84° 17' East a distance of 116.39 feet to a point in the centerline of State Highway 328; thence with the centerline of said State Highway South 3° 30' East a distance of 711.5 feet to a spike and the true place of beginning; thence South 13° 30' East a distance of 199.85 feet to a spike in the center line of said Highway; thence South 18° 27' East a distance of 80.00 feet to a spike in the centerline of said Highway; thence South 61° 16' East a distance of 192.20 feet to an Iron Pin; thence North 9° 58' West a distance of 300.23 feet to a spike in the centerline of a lane; thence with the centerline of said lane North 70° 30' West a distance of 200.00 feet to the place of beginning and containing 1.062 acres of land, Subject to all legal Highways and right-of-ways of record.

A survey of this land was made by John V. Horst, Registered Surveyor number 4522 in November of 1972.

APPROVED HOCKING COUNTY ENGINEER'S OFFICE DATE

HOCKING COUNTY ENGINEERS OFFICE LOGAN, OHIO 43138 DESCRIPTION OF A 0.419 ACRE TRACT OF LAND IN THE NAME OF EDMUND L. AND

Being a part of the Northwest Quarter of Section 26, Township 13,

Range 16, Green Township, Hooking County, Ohio, commencing at the Northwest
corner of said Section 26; Thence on the North line of said Section 26,

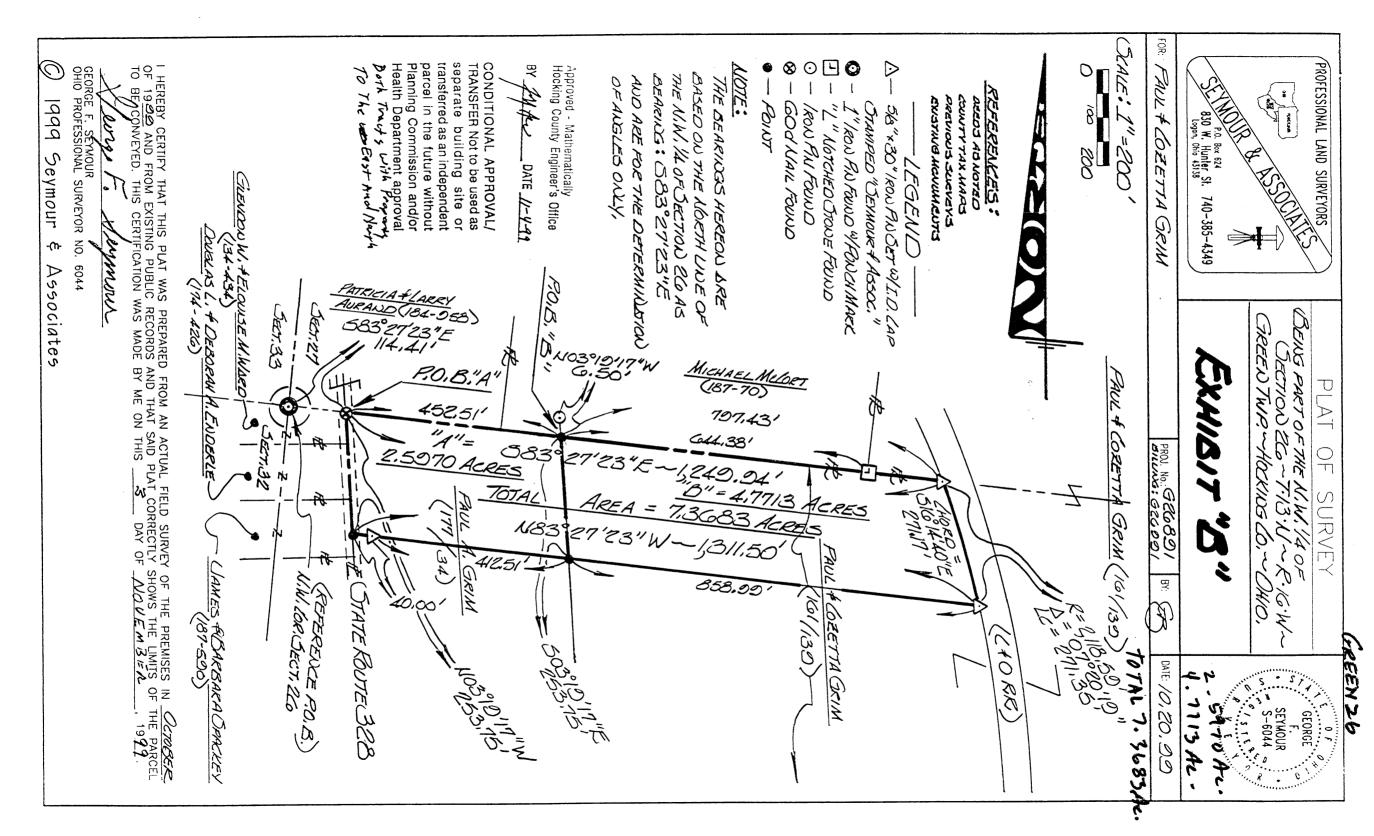
south 840 17 East, a distance of 116.39 feet to a point in the centerline
of State Highway 328; Thence with the centerline of said highway South
of State Highway 328; Thence with the centerline of said highway South
and with the centerline of a lane, a distance of 200.00 feet to a Spike,
and with the centerline of a lane, a distance of 139.70 feet to
centerline of said lane South 700 30' East, a distance of 139.70 feet to
centerline of said lane South 700 30' East, a distance of 139.70 feet to
a Spike; Thence South 170 45' West, a distance of 261-52
Thence North 90 58' West, a distance of 300.23 feet to a Spike, said Spike
the true place of beginning, and containing 0.419 acres of land,
being the true place of beginning, and containing 0.419 acres of land,
subject to all legal right-of-ways of record.

A survey of this land was made by John V. Horst, Registered Surveyor number 4522 in January of 1973.

The reason this was now appropried of the reason this was now correctors to the 261.52 to that is crossed out with the 261.52 to that is crossed out with the 261.52 to that is crossed out.

That is crossed out with the 261.52 to the private of th

	1000.000	
	2 • • • • 9 • 000	A
DESCRIPTION OF A 0.419 ACRE TRACT OF LA	58•000 0•000 300•230	
LEONA E. MURRAY;	- 1 295 • 699	
Being a part of the Northwest Quality	// ¹ /// 51•962	
Range 16, Green Township, Hocking County, corner of said Section 26; Thence on t	704.300 >65.1051.962	
South 84° 17' East, a distance of 116.	17,000 45.000	
30 30 East, a distance of 711.5 feet and with the centerline of a lane, a co	0.000 <u>261.520</u>	
said Spike being the true place of beginning	249.070	*
centerline of said lane South 70° 30° a Spike; Thence South 17° 45. West, a	79 • 72 8 253 • 371	
Thence North 90 58 West, a distance	1131+690	
heing the true place of beginning, and	4.**** 70.*000	*
subject to all legal right-of-ways of	30 +0 00 0 + 000	*
1 - 1 mad made to	1139+700	
A survey of this land was made land number 4522 in January of 1973.	46•632 131•687	
	1000.004	
	1000.003	
	1000.000	
	. 1000.000 \$ 0.004	
The state of the s	0.003 0.000	
The reason this war	(A) 1.4.4.	A TO
that is crossed out	39.000 9.000	*
to a joint Descript	29 982; • 0 005	
	701,450 18259:275	
H.		



Being a part of the tract of land that is now or formerly in the name of Paul A. Grim as recorded in Deed Book 177 at page 34, Hocking County Recorder's Office, said tract being a part of the northwest quarter of Section 26, T13N, R16W, Green Township, Hocking County, State of Ohio, and being more particularly described as follows:

Beginning at a 60d nail found in the center of State Route 328 on the grantor's northwest corner from which a 1" iron pin found with a punch mark on the northwest corner of Section 26 bears, North 83 degrees 27 minutes 23 seconds West a distance of 114.41 feet;

Thence leaving the center of State Route 328, and along the grantor's north line, South 83 degrees 27 minutes 23 seconds East a distance of 452.51 feet to a point being the grantor's northeast corner from which an iron pin found bears, North 03 degrees 19 minutes 17 seconds West a distance of 6.50 feet;

Thence along the grantor's east line, South 03 degrees 19 minutes 17 seconds East a distance of 253.75 feet to a point;

Thence leaving the grantor's east line, and with a new line through the grantor's land, North 83 degrees 27 minutes 23 seconds West passing through a 5/8" X 30" iron pin with a plastic identification cap set at 412.51 feet, going a total distance of 452.51 feet to a point in the center of State Route 328;

Thence along the center of State Route 328, North 03 degrees 19 minutes 17 seconds West a distance of 253.75 feet to the point of beginning containing 2.5970 acres, more or less, and subject to the right-of-way of State Route 328 and all easements of record.

Said tract is to be held in continuous and contiguous ownership with a 4.7713 acre tract that was surveyed out of the Paul A. and Cozetta Grim tract as recorded in Deed Book 161 at page 139 as shown on EXHIBIT "B" and made a part hereof.

All 5/8" X 30" iron pins with plastic identification caps set are stamped "Seymour & Associates".

The bearings used in the above described tract were based on monumentation found on the north line of the northwest quarter of Section 26 as bearing South 83 degrees 27 minutes 23 seconds east and are to be used for the determination of angles only.

The above described tract was surveyed by George F. Seymour, Ohio Professional Surveyor No. 6044, in October of 1999.

pproved - Mathematically Hocking County Engineer's Office

14 Juster DATE 11-4-99

CONDITIONAL APPROVAL/
TRANSFER Not to be used as separate building site or transferred as an independent parcel in the future without Planning Commission and/or Health Department approval



Being a part of the tract of land that is now or formerly in the name of Paul A. and Cozetta Grim as recorded in Deed Book 161 at page 139, Hocking County Recorder's Office, said tract being a part of the northwest quarter of Section 26, T13N, R16W, Green Township, Hocking County, State of Ohio, and being more particularly described as follows:

Beginning at a point on the north line of Section 26, said point being the northeast corner of a tract as recorded in Deed Book 177 at page 34, also said point being referenced by a 60d nail found in the center of State Route 328 which bears, North 83 degrees 27 minutes 23 seconds West a distance of 452.51 feet, and also said beginning point being referenced by an iron pin found which bears, North 03 degrees 19 minutes 17 seconds West a distance of 6.50 feet, and also said beginning point being referenced by a 1" iron pin with a punch mark found on the northwest corner of Section 26 which bears, North 83 degrees 27 minutes 23 seconds West a distance of 566.92 feet;

Thence along the grantor's north line, South 83 degrees 27 minutes 23 seconds East passing through a stone with an "L" notched found at 644.38 feet, going a total distance of 797.43 feet to a 5/8" X 30" iron pin with a plastic identification cap set on the west right-of-way line of the C & O Railroad;

Thence leaving the grantor's north line, and along the west right-of-way line of the C & O Railroad, with a curve to the right having a radius of 2,118.59 feet, the delta angle of 07 degrees 20 minutes 19 seconds, and the length of curve of 271.35 feet, with a cord bearing, South 16 degrees 14 minutes 40 seconds East a distance of 271.17 feet to a 5/8" X 30" iron pin with a plastic identification cap set;

Thence leaving the west line of the C & O Railroad property, and with a new line through the grantor's land, North 83 degrees 27 minutes 23 seconds West a distance of 858.99 feet to a point on the east line of the previously mentioned tract as recorded in Deed Book 177 at page 34;

Thence along the east line of said tract, North 03 degrees 19 minutes 17 seconds West a distance of 253.75 feet to the point of beginning containing 4.7713 acres, more or less, and subject to all easements of record.

Said tract is to be held in continuous and contiguous ownership with a 2.5970 acre tract that was surveyed out of the Paul A. Grim tract as recorded in Deed Book 177 at page 34 as shown on the attached plat marked EXHIBIT "B" and made a part hereof.

All 5/8" X 30" iron pins with plastic identification caps set are stamped "Seymour & Associates".

The bearings used in the above described tract were based on the north line of Section 26 as bearing South 83 degrees 27 minutes 23 seconds east and are to be used for the determination of angles only.

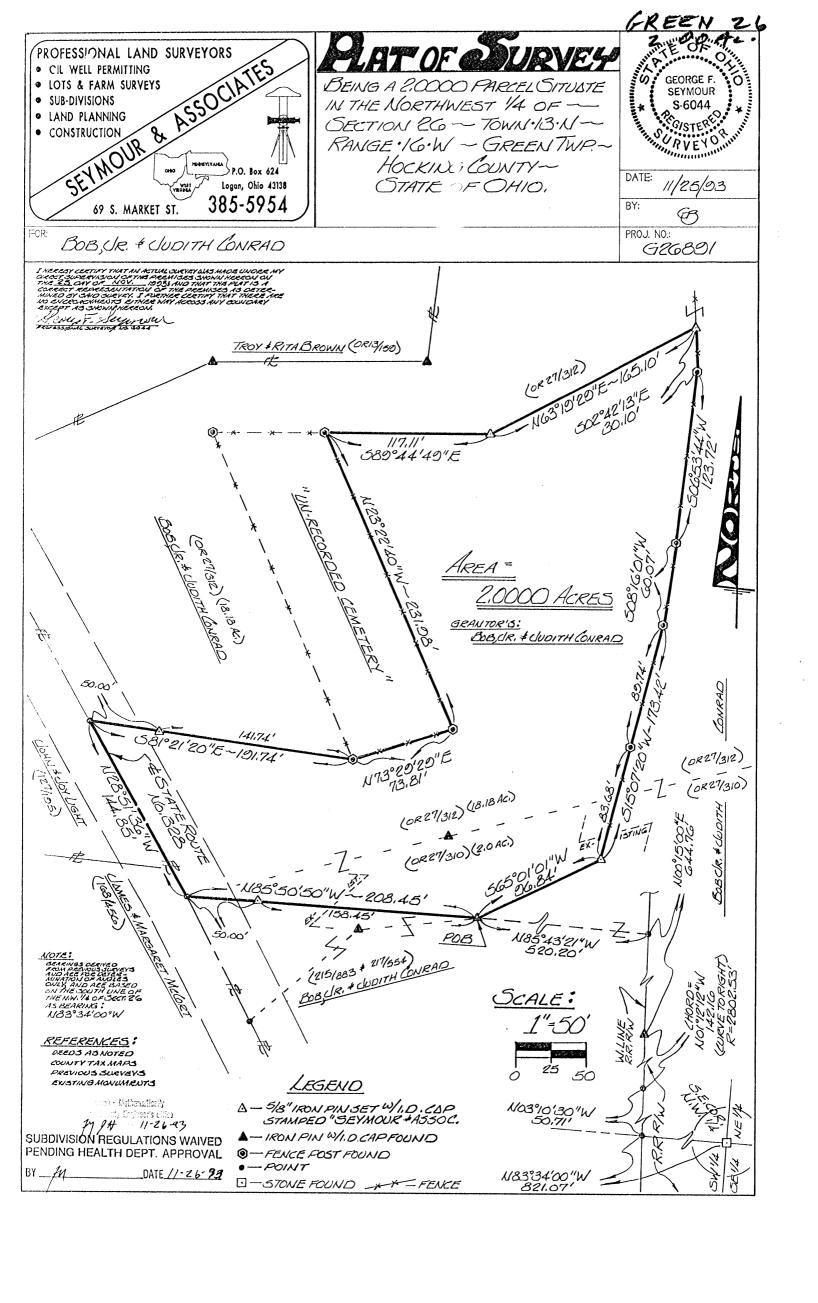
The above described tract was surveyed by George F. Seymour, Ohio Professional Surveyor No. 6044, in October of 1999.

Approved - Mathematically Hocking County Engineer's Office

BY JAM DATE 11-4-99

CONDITIONAL APPROVAL/ TRANSFER Not to be used as separate building site or transferred as an independent parcel in the future without Planning Commission and/or Health Department approval





Being a part of an 18.18 acre tract of land and part of a 2.0 acre tract of land that is now or formerly in the name of Bob Jr. and Judith Conrad as recorded in Official Record 27 at page 312 and Official Record 27 at page 310, Hocking County Recorders Office, said tract being situated in the northwest quarter of Section 26, T13N, R16W, Green Township, Hocking County, State of Ohio, and more particularly described as follows:

Beginning, for reference, at a stone found at the southeast corner of the northwest quarter of Section 26;

Thence along the south line of said northwest quarter, North 83 degrees 34 minutes West a distance of 821.07 feet to a point;

Thence leaving said south line, North 3 degrees 10 minutes 30 seconds West a distance of 50.71 feet to a point being on the westerly right of way line of the railroad;

Thence with a curve to the right having a radius of 2802.53 feet with the chord bearing North 1 degree 12 minutes 12 seconds West a distance of 142.16 feet to an iron pin with a plastic identification cap found;

Thence North 00 degrees 15 minutes East a distance of 644.76 feet to a point;

Thence leaving the railroad right of way, North 85 degrees 43 minutes 21 seconds West a distance of 520.20 feet to an iron pin with a plastic identification cap found and the principal place of beginning or the tract herein described;

Thence North 85 degrees 50 minutes 50 second: West, passing through a 5/8" iron pin with a plastic identification cap set at 158.45 feet, going a total distance of 208.45 feet to a point in the center of State Route No. 328;

Thence along the center of said road, North 28 degrees 51 minutes 36 seconds West a distance of 144.85 feet to a point;

Thence leaving the center of said road, South 81 degrees 21 minutes 20 seconds East, passing through a 5/8" iron pin with a plastic identification cap set at 50.00 feet, going a total distance of 191.74 feet to a fence post found on the southwest corner of an unrecorded cemetery;

Thence along the south line of said cemetery, North 73 degrees 29 minutes 29 seconds East a distance of 73.81 feet to a fence post found on the southeast corner of said cemetery;

Thence along the east line of the cemetery, North 23 degrees 22 minutes 40 seconds West a distance of 231.98 feet to a fence post found on the northeast corner of said cemetery;

Thence South 89 degrees 44 minutes 49 seconds East a distance of 117.11 feet to a 5/8" iron pin with a plastic identification cap set;

[continued on page 2]

Thence North 63 degrees 19 minutes 29 seconds East a distance of 165.10 feet to a 5/8" iron pin with a plastic identification cap set;

Thence South 02 degrees 42 minutes 13 seconds East a distance of 30.10 feet to a fence post found;

Thence South 06 degrees 53 minutes 44 seconds West a distance of 123.72 feet to a fence post found;

Thence South 08 degrees 16 minutes 01 second West a distance of 60.07 feet to a fence post found;

Thence South 15 degrees 07 minutes 20 seconds West, passing through a fence post found at 89.74 feet, going a total distance of 173.42 feet to a 5/8" iron pin with a plastic identification cap set;

Thence South 65 degrees 01 minute 01 second West a distance of 96.84 feet to the principal place of beginning, containing 2.0000 acres, more or less, and subject to the right of way of State Route 328 and all easements of record;

All 5/8" iron pins with a plastic identification cap set are stamped "Seymour & Associates".

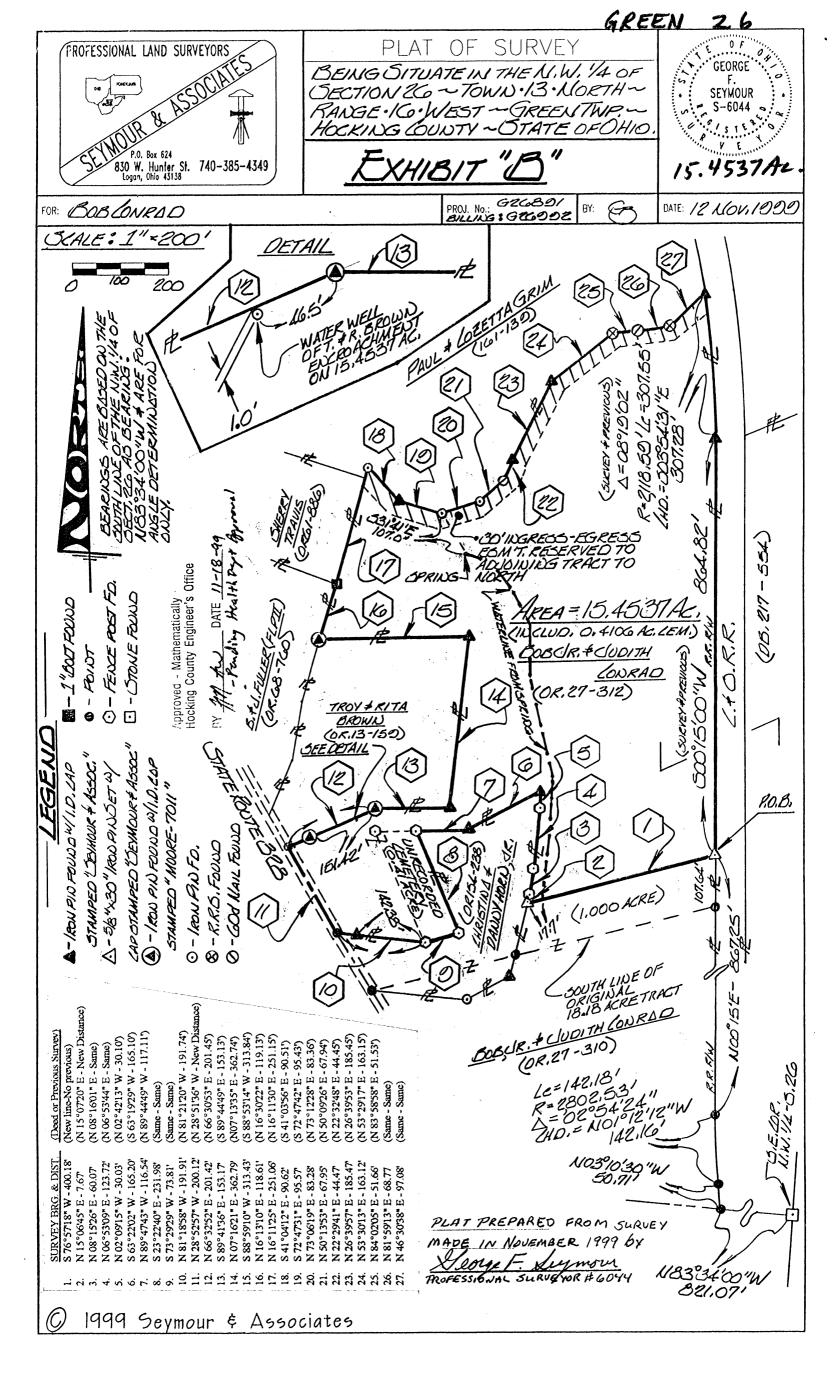
The bearings used in the above described tract were based on the south line of the northwest quarter of Section 26 as bearing North 83 degrees 34 minutes 00 seconds West and are for the determination of angles only.

The above described tract was surveyed by George F. Seymour, Ohio Professional Surveyor No. 6044, November 25, 1993.

Approved - Nathematically
Hocking County Engineer's Cities
Approved Type 11-26-43

SUBDIVISION REGULATIONS WAIVED PENDING HEALTH DEPT. APPROVAL

BY Jy DATE 11-26



Thence leaving the center of State Route 328, North 66 degrees 32 minutes 52 seconds East passing through an iron pin with a plastic identification cap stamped "Moore-7011" found at 50.00 feet, going a total distance of 201.42 feet (North 66 degrees 30 minutes 53 seconds East a distance of 201.45 feet Deed)to an iron pin with a plastic identification cap stamped "Moore-7011" found;

Thence South 89 degrees 41 minutes 36 seconds East a distance of 153.17 feet (South 89 degrees 44 minutes 49 seconds East a distance of 153.13 feet Deed) to an iron pin with a plastic identification cap stamped "Seymour & Associates" found;

Thence North 07 degrees 16 minutes 21 seconds East a distance of 362.79 feet (North 07 degrees 13 minutes 35 seconds East a distance of 362.74 feed Deed) to an iron pin with a plastic identification cap stamped "Seymour & Associates" found;

Thence South 88 degrees 59 minutes 10 seconds West a distance of 313.43 feet (South 88 degrees 53 minutes 14 seconds West a distance of 313.84 feet Deed) to an iron pin with a plastic identification cap stamped "Moore-7011" found;

Thence North 16 degrees 13 minutes 10 seconds East a distance of 118.61 feet (North 16 degrees 30 minutes 22 seconds East a distance of 119.13 feet Deed) to a 1" bolt found;

Thence North 16 degrees 11 minutes 25 seconds East a distance of 251.06 feet (North 16 degrees 11 minutes 30 seconds East a distance of 251.15 feet Deed) to an iron pin found;

Thence South 41 degrees 04 minutes 12 seconds East a distance of 90.62 feet (South 41 degrees 03 minutes 56 seconds East a distance of 90.51 feet Deed) to an iron pin with a plastic identification cap stamped "Seymour & Associates" found;

Thence South 72 degrees 47 minutes 31 seconds East a distance of 95.57 feet (South 72 degrees 47 minutes 42 seconds East a distance of 95.43 feet) to an iron pin found;

Thence North 73 degrees 06 minutes 19 seconds East a distance of 83.28 feet (North 73 degrees 12 minutes 28 seconds East a distance of 83.36 feet Deed) to an iron pin found;

Thence North 50 degrees 13 minutes 53 seconds East a distance of 67.95 feet (North 50 degrees 09 minutes 26 seconds East a distance of 67.94 feet Deed) to a 60D Nail;

Thence North 22 degrees 29 minutes 41 seconds East a distance of 44.47 feet (North 22 degrees 32 minutes 48 seconds East a distance of 44.45 feet Deed) to an iron pin with a plastic identification cap stamped "Seymour & Associates" found;

Thence North 26 degrees 39 minutes 57 seconds East a distance of 185.47 feet (North 26 degrees 39 minutes 53 seconds East a distance of 185.45 feet Deed) to an iron pin with a plastic identification cap stamped "Seymour & Associates" found;

Thence North 53 degrees 30 minutes 13 seconds East a distance of 163.12 feet (North 53 degrees 29 minutes 17 seconds East a distance of 163.15 feet Deed) to a railroad spike found;

Thence North 84 degrees 02 minutes 05 seconds East a distance of 51.66 feet (North 83 degrees 58 minutes 58 seconds East a distance of 51.53 feet Deed) to a 60D Nail found;

Thence North 81 degrees 59 minutes 13 seconds East a distance of 68.77 feet to a railroad spike found;

Thence North 46 degrees 30 minutes 38 seconds East a distance of 97.08 feet to an iron pin with a plastic identification cap stamped "Seymour & Associates" found on the west right-of-way of the C & O Railroad property;



Being a part of the tract of land that is now or formerly in the name of Bob, Jr. and Judith Conrad as recorded in Official Record 27 at page 312, Hocking County Recorder's Office, said tract being situated in the northwest quarter of Section 26, T13N, R16W, Green Township, Hocking County, State of Ohio, and being more particularly described as follows:

Beginning for reference at a stone found on the southeast corner of the northwest quarter of Section 26, T13N, R16W;

Thence along the south line of said northwest quarter, North 83 degrees 34 minutes West a distance of 821.07 feet to a point on the west right-of-way line of the C & O Railroad;

Thence along said west right-of-way line, the following three courses:

- 1. North 03 degrees 10 minutes 30 seconds West a distance of 50.71 feet to a point;
- 2. With a curve to the right, having a radius of 2,802.53 feet, a delta angle of 02 degrees 54 minutes 24 seconds, the length of curve is 142.18 feet, and the chord bearing North 01 degree 12 minutes 12 seconds West a distance of 142.16 feet to a point, and;
- 3. North 00 degrees 15 minutes East a distance of 867.25 feet to a 5/8" X 30" iron pin with a plastic identification cap set for the principle place of beginning of the tract herein described;

Thence leaving said railroad right-of-way, South 76 degrees 57 minutes 18 seconds West a distance of 400.18 feet to a 5/8" X 30" iron pin with a plastic identification cap set on the east line of a tract as recorded in Official Record 154 at page 238;

Thence along the property line of said tract as recorded in Official Record 154 at page 238, the following nine courses:

- 1. North 15 degrees 06 minutes 45 seconds East a distance of 7.67 feet (North 15 degrees 07 minutes 20 seconds East Deed) to a post found;
- 2. North 08 degrees 15 minutes 26 seconds East a distance of 60.07 feet (North 08 degrees 16 minutes 01 seconds East a distance of 60.07 feet Deed) to a post found;
- 3. North 06 degrees 53 minutes 09 seconds East a distance of 123.72 feet (North 06 degrees 53 minutes 44 seconds East a distance of 123.72 feet Deed) to a post found;
- 4. North 02 degrees 09 minutes 15 seconds West a distance of 30.03 feet (North 02 degrees 42 minutes 13 seconds West a distance of 30.10 feet Deed) to an iron pin with a plastic identification cap stamped "Seymour & Associates" found;
- 5. South 63 degrees 22 minutes 02 seconds West a distance of 165.20 feet (South 63 degrees 19 minutes 29 seconds West a distance of 165.10 feet Deed) to an iron pin with a plastic identification cap stamped "Seymour & Associates" found;
- 6. North 89 degrees 47 minutes 43 seconds West a distance of 116.54 feet (North 89 degrees 44 minutes 49 seconds West a distance of 117.11 feet Deed) to a fence post found;
- 7. South 23 degrees 22 minutes 40 seconds East a distance of 231.98 feet to a fence post found;
- 8. South 73 degrees 29 minutes 29 seconds West a distance of 73.81 feet to a fence post found, and:
- 9. North 81 degrees 18 minutes 58 West passing through an iron pin with a plastic identification cap stamped "Seymour & Associates" found at 142.38 feet, going a total distance of 191.91 feet (North 81 degrees 21 minutes 20 Seconds West a distance of 191.74 feet Deed) to a point in the center of State Route 328;

Thence along the center of State Route 328, North 28 degrees 52 minutes 57 seconds West a distance of 200.12 feet (North 28 degrees 51 minutes 36 seconds West Deed) to a point;



Thence along the west line of the C & O Railroad property, the following two courses:

1. With a curve to the right, having a delta of 08 degrees 19 minutes 02 seconds, a radius of 2,118.59 feet, the length of curve being 307.55 feet, the chord bearing South 03 degrees 54 minutes 31 seconds East a distance of 307.28 feet to an iron pin with a plastic identification cap stamped "Seymour & Associates" found, and;

2. South 00 degrees 15 minutes West a distance of 864.82 feet to the point of beginning containing 15.4537 acres, more or less, and subject to the right-of-way of State Route 328

and all easements of record.

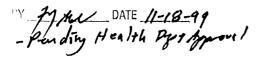
Most specifically there is a 30.00 foot wide easement along the northerly line of this tract that is reserved to the adjoining tract to the north. There is also an easement for maintenance and accessibility for repairs to an existing spring and along the existing water line to the south line of the above described tract to be retained by the grantor herein and his heirs and assigns. Both easements are shown on the attached platted survey marked "Exhibit B" and made a part hereof.

All 5/8" X 30" iron pins with plastic identification caps set are stamped "Seymour & Associates".


The bearings used in the above described tract were based on the south line of the northwest quarter of Section 26 as bearing North 83 degrees 34 minutes West and are to be used for the determination of angles only.

The above described tract was surveyed by George F. Seymour, Ohio Professional Surveyor No. 6044, in November of 1999.

Approved - Mathematically Hocking County Engineer's Office







found

stone

9

Being a part of the tract of land that is now or formerly in the name of Paul & Cozetta Grim as recorded in Deed Book 161 at page 138, Hocking County Recorders Office, said tract being situated in the northwest quarter of Section 26, T13N, R16W, Green Township, Hocking County, State of Ohio, and more particularly described as follows:

Beginning, for reference, at a stone found at the southeast corner of the northwest quarter of Section 26;

Thence along the south line of said northwest quarter, North 83 degrees 34 minutes West a distance of 821.07 feet to a point;

Thence leaving said south line, North 3 degrees 10 minutes 30 seconds West a distance of 50.71 feet to a point being the southeast corner of a 6.0 acre tract as recorded in Deed Book 210 at page 231, this also being on the westerly right of way line of the railroad;

Thence along the east line of said 6.0 acre tract with a curve to the right having a radius of 2802.53 feet with the chord bearing North 1 degree 12 minutes 12 seconds West a distance of 142.16 feet to a 5/8" iron pin with a plastic identification cap found;

Thence continuing along the east line of said 6.0 acre tract, North 0 degrees 15 minutes East a distance of 352.85 feet to a point being the northeast corner of said 6.0 acre tract;

Thence North 0 degrees 15 minutes East a distance of 279.578 feet to a point being the northeast corner of a 4.0 acre tract as recorded in Deed Books 215 at page 833 and 217 at page 554, said point also being the principal place of beginning for the tract herein described;

Thence leaving the railroad right of way and along the north line of said 4.0 acre tract, North 84 degrees 22 minutes 12 seconds West, passing through a 5/8" iron pin found at 100.0 feet, going a total distance of 521.214 feet to a 5/8" iron pin found;

Thence continuing along said north line, South 85 degrees 02 minutes 12 seconds West a distance of 192.361 feet to a P.K. nail set in the center of State Route 328;

Thence along the center of said State Route, North 27 degrees 08 minutes 27 seconds West a distance of 35.66 feet to a point;

(cont. from page 1)

Thence leaving the center of said State Route, North 76 degrees 57 minutes 18 seconds East, passing through 5/8" iron pins with plastic identification caps set at 191.69 feet and at 646.905 feet, going a total distance of 746.905 feet to a point on the westerly right of way of the railroad;

Thence South 0 degrees 15 minutes West a distance of 234.82 feet to the principal place of beginning, containing 2.00 acres, more or less, and subject to the right of way of State Route 328 and all easements of record;

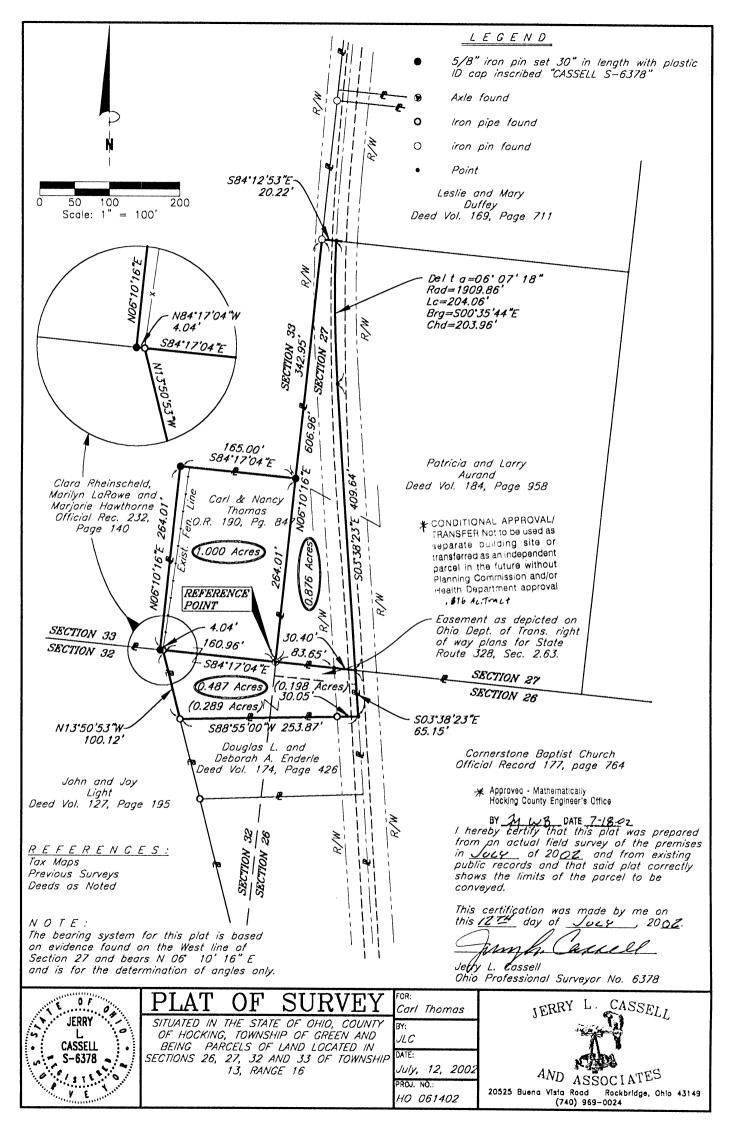
The bearings used in the above described tract were derived from a previous survey and $_{
m are}$ for the determination of angles only.

The above described tract was surveyed by George F. Seymour, Ohio Professional Surveyor No. 6044, July 15, 1991.

Approved • Mathematically
Hocking County Engineer's office
By MALL Date 7-23-97

CONDITIONAL APPROVAL/TRANSFER Not to be used as separate building site or transferred as an independent parcel in the future without Planning Commission and/or health Dept. approval.

Page 2 of 2



DESCRIPTION OF A 2.363 ACRE PARCEL

Situated in the State of Ohio, County of Hocking, Township Green of and being a parcel of land conveyed to Carl and Nancy Thomas (hereinafter referred to as "Grantor") in Official Record 190, Page 847 and Official Record _____, Page _____ and located in Section 26, Section 27, Section 32 and Section 33, Township 13, Range 16 and being more particularly described as follows:

BEGINNING at an iron pin set, said iron pin being on the South line of Section 33 and the North line of Section 32, a property corner of the Grantor, the Southeasterly property corner of a parcel of land conveyed to Clara Rheinscheld, Marilyn LaRowe and Marjorie Hawthorn in Official Record 232, Page 140 and the Northerly property line of a parcel of land conveyed to John and Joy Light in Deed Volume 127, page 195 and bears N 84° 17' 04" W a distance of 165.00 feet from an axle found at the common corner of Sections 26, 27, 32 and 33;

Thence leaving the South line of Section 33 N 06° 10' 16" E along the Grantor's property line and a property line of the aforementioned Rheinscheld parcel, et al a distance of 264.01 feet to an iron pin set, said iron pin being a property corner of the Grantor and a property corner of the aforementioned Rheinscheld parcel, et al;

Thence S 84° 17' 04" E along the Grantor's property line and a property line of the aforementioned Rheinscheld parcel, et al a distance of 165.00 feet to an iron pin set, said iron pin being on the West line of Section 27 and the East line of Section 33, a property corner of the Grantor and a property corner of the aforementioned Rheinscheld parcel, et al;

Thence N 06° 10' 16" E along the West line of Section 27 and the East line of Section 33, the Grantor's property line and the Easterly property line of the aforementioned Rheinscheld parcel, et al a distance of 342.95 feet to an iron pin found, said iron pin being the Grantor's Northwesterly property corner and the Southeasterly property corner of a parcel of land conveyed to Leslie and Mary Duffey in Deed Volume 169, Page 711;

Thence leaving the West line of Section 27 and the East line of Section 33 S 84° 12' 53" E along the Grantor's Northerly property line and the Southerly property line of the aforementioned Duffey parcel a distance of 20.22 feet to a point, said point being the Grantor's Northeasterly property corner, the Northwesterly property corner of a parcel of land conveyed to Patricia and Larry Aurand in Deed Volume 184, Page 958 and located within the Right of Way and pavement of State Route 328;

Thence with the Grantor's easterly property line and along State Route 328 with a curve to the left having a delta angle of 06° 07' 18", a radius of 1909.86 feet and a length of

curve of 204.06 feet a chord bearing S 00° 35' 44" E a chord distance of 203.96 feet to a point;

Thence continuing along the Grantor's easterly property line and along State Route 328 S 03° 38' 23" E a distance of 474.79 feet to a point (passing a point at 409.64 feet on the South line of Section 27 and the North line of Section 26), said point being the Grantor's Southeasterly property corner and the Northeasterly property corner of a parcel of land conveyed to Douglas L. and Deborah A. Enderle in Deed Volume 174, Page 426;

Thence S 88° 55' 00" W through Sections 26 and 32 and along the Grantor's Southerly property line and the Northerly property line of the aforementioned Enderle parcel a distance of 253.87 feet to an iron pipe found (passing an iron pipe found at 30.05 feet), said pipe being the Grantor's Southwesterly property corner, the Northwesterly property corner of the aforementioned Enderle parcel and on the Easterly property line of the aforementioned Light parcel;

Thence N 13° 50′ 53″ W along the Grantor's property line and the Easterly property line of the aforementioned Light parcel a distance of 100.12 feet to an iron pipe found, said iron pipe being on the North line of Section 32 and the South line of Section 33, a property corner of the Grantor and the Northeasterly property corner of the aforementioned Light parcel;

Thence N 84° 17' 04" W along the North line of Section 32 and the South line of Section 33, the Grantor's property line and the Northerly property line of the aforementioned Light parcel a distance of 4.04 feet to the point of beginning, containing 2.364 Acres, more or less (0.198 Acres in Section 26, 0.876 Acres in Section 27, 0.289 Acres in Section 32 and 1.000 Acres in Section 33) and subject to all legal easements and rights of way of record.


All iron pins set are 5/8-inch iron pins 30" in length with plastic identification caps inscribed "CASSELL S-6378."

The bearing system for this description is based on the West line of Section 27, Township 13, Range 16 and bears N 06° 10' 16" E and is for the determination of angles only.

This description was prepared on July 12, 2002 by Jerry L. Cassell, Ohio Professional Surveyor No. 6378 and is based on an actual field survey of the premises in July of 2002 and existing public records.

Approved - Mathematically Hocking County Engineer's Office

BY 11 DATE 1-13-02



Jerry K. Cassell, P.S.

DESCRIPTION OF A 0.876 ACRE PARCEL

Situated in the State of Ohio, County of Hocking, Township Green of and being a part of a parcel of land conveyed to Patricia and Larry Aurand (hereinafter referred to as "Grantor") in Deed Volume 184, Page 958 and located in Section 27, Township 13, Range 16 and being more particularly described as follows:

BEGINNING at an axle found, said axle being the common corner of Sections 26, 27, 32 and 33, the Grantor's Southwesterly property corner, the Southeasterly property corner of a 1.00 Acre parcel of land conveyed to Carl and Nancy Thomas in Official record 190, page 847;

Thence N 06° 10′ 16″ E along the West line of Section 27, the Grantor's Westerly property line, the Easterly property line of the aforementioned Thomas parcel and the Easterly property line of a parcel of land conveyed to Clara Rheinscheld, Marilyn LaRowe and Marjorie Hawthorn in Official Record 232, Page 140 a distance of 606.96 feet to an iron pin found (passing an iron pin set at 264.01 feet, said iron pin being the Northeasterly property corner of the aforementioned Thomas parcel and a property corner of the aforementioned Rheinscheld, et al parcel), said iron pin being the Grantor's Northwesterly property corner and the Southwesterly property corner of a parcel of land conveyed to Leslie and Mary Duffey in Deed Volume 169, Page 711;

Thence leaving the West line of Section 27 S 84° 12' 53" E along the Grantor's Northerly property line and the Southerly property line of the aforementioned Duffey parcel a distance of 20.22 feet to a point, said point being located within the Right of Way and pavement of State Route 328;

Thence through the Grantor's lands and along State Route 328 with a curve to the left having a delta angle of 06° 07' 18", a radius of 1909.86 feet and a length of curve of 204.06 feet a chord bearing S 00° 35' 44" E a chord distance of 203.96 feet to a point;

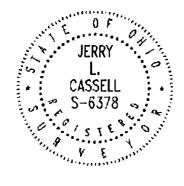
Thence continuing through the Grantors lands and along State Route 328 S 03° 38' 23" E a distance of 409.64 feet to a point, said point being on the South line of Section 27, the Grantor's Southerly property line, the Northwesterly property corner of a parcel of land conveyed to the Cornerstone Baptist Church in Official Record 177, Page 764 and the Northeasterly property corner of a 0.487 acre parcel of land conveyed to Carl and Nancy Thomas in Official Record 190, Page 847;

Thence N 84° 17' 04" W along the South line of Section 27, the Grantor's Southerly property line and the northerly property line of the aforementioned Thomas 0.487 acre parcel a distance of 83.65 feet to the point of beginning, containing 0.876 Acres, more or less and subject to all legal easements and rights of way of record.

All iron pins set are 5/8-inch iron pins 30" in length with plastic identification caps inscribed "CASSELL S-6378."

The bearing system for this description is based on the West line of Section 27, Township 13, Range 16 and bears N 06° 10′ 16″ E and is for the determination of angles only.

This description was prepared on July 12, 2002 by Jerry L. Cassell, Ohio Professional Surveyor No. 6378 and is based on an actual field survey of the premises in July of 2002 and existing public records.

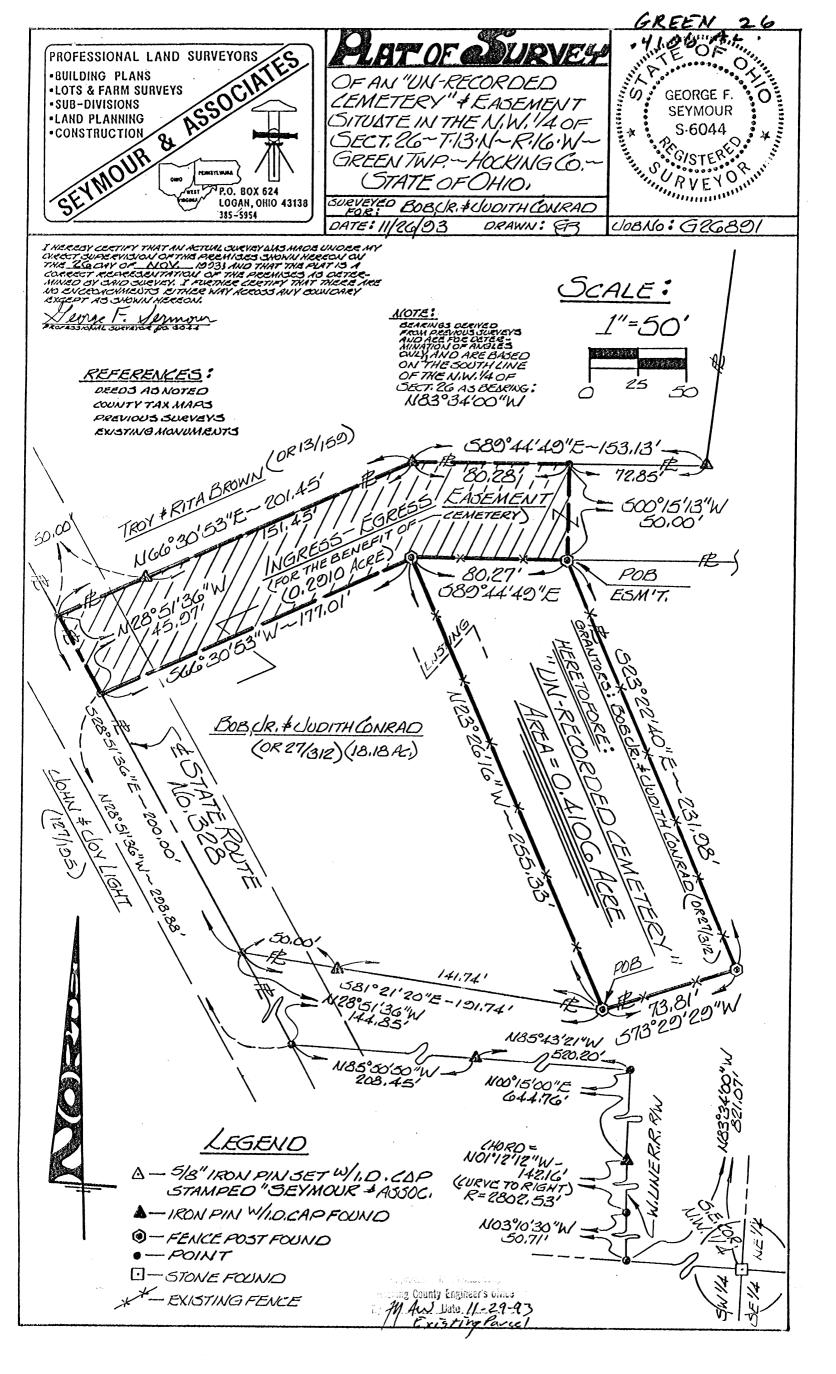


Jerry L. Cassell, P.S.

Approved - Mathematically Hocking County Engineer's Office

BY JUB DATE 7-18-02

CONDITIONAL APPROVAL/ TRANSFER Not to be used as separate building site or transferred as an independent parcel in the future without Planning Commission and/or Health Department approval



Being a part of the tract of land that is now or formerly in the name of Bob Jr. and Judith Conrad as recorded in Official Record 27 at page 312, Hocking County Recorders Office, said tract being situated in the northwest quarter of Section 26, T13N, R16W, Green Township, Hocking County, State of Ohio, and being more particularly described as follows:

Beginning, for reference, at a stone found at the southeast corner of the northwest quarter of Section 26;

Thence along the south line of said northwest quarter, North 83 degrees 34 minutes West a distance of 821.07 feet to a point;

Thence leaving said south line, North 3 degrees 10 minutes 30 seconds West a distance of 50.71 feet to a point being on the westerly right of way line of the railroad:

Thence with a curve to the right having a radius of 2802.53 feet with the chord bearing North 1 degree 12 minutes 12 seconds West a distance of 142.16 feet to an iron pin with an identification cap found;

Thence North 00 degrees 15 minutes East a distance of 644.76 feet to a point;

Thence leaving the railroad right of way, North 85 degrees 43 minutes 21 seconds West a distance of 520.20 feet to an iron pin with an identification cap found;

Thence North 85 degrees 50 minutes 50 seconds West a distance of 208.45 feet to a point in the center of State Route No. 328;

Thence along the center of said road, North 28 degrees 51 minutes 36 seconds West a distance of 144.85 feet to a point;

Thence leaving the center of said road, South 81 degrees 21 minutes 20 seconds East, passing through a 5/8" iron pin with an identification cap found at 50.00 feet, going a total distance of 191.74 feet to a fence post found for the principal place of beginning for the tract herein described;

Thence North 23 degrees 26 minutes 16 seconds West a distance of 255.33 feet to a fence post found;

Thence South 89 degrees 44 minutes 49 seconds East a distance of 80.27 feet to a fence post found;

Thence South 23 degrees 22 minutes 40 seconds East a distance of 231.98 feet to a fence post found;

Thence, South 73 degrees 29 minutes 29 seconds West a distance of 73.81 feet to the principal place of beginning, containing 0.4106 acres, more or less, and subject to all easements of record;

Also included with the above described tract is an easement for ingress and egress being more particularly described as follows:

Beginning at a fence post found on the northeast corner of the above described tract;

Thence along the north line of said tract, North 89 degrees 44 minutes 49 seconds West a distance of 80.27 feet to a fence post found on the northwest corner of said tract;

Thence South 66 degrees 30 minutes 53 seconds West a distance of 177.01 feet to a point in the center of State Route No. 328;

Thence along the center of said road, North 28 degrees 51 minutes 36 seconds West a distance of 45.97 feet to a point;

Thence leaving the center of said road, North 66 degrees 30 minutes 53 seconds East, passing through an iron pin with an identification cap found at 50.00 feet, going a total distance of 201.45 feet to an iron pin with an identification cap found;

Thence South 89 degrees 44 minutes 49 seconds East a distance of 80.28 feet to a point;

Thence South 00 degrees 15 minutes 13 seconds West a distance of 50.00 feet to the place of beginning, containing 0.2910 acre, more or less.

All 5/8" iron pins with a plastic identification cap set are stamped "Seymour & Associates".

The bearings used in the above described tract were based on the south line of the northwest quarter of Section 26 as bearing North 83 degrees 34 minutes 00 seconds West and are for the determination of angles only.

The above described tract was surveyed by George F. Seymour, Ohio Professional Surveyor No. 6044, November 26, 1993.

Approved - Mathematically
Local County Engineer's whos
My Aw Bate 11-29-93
Aristing Parcel

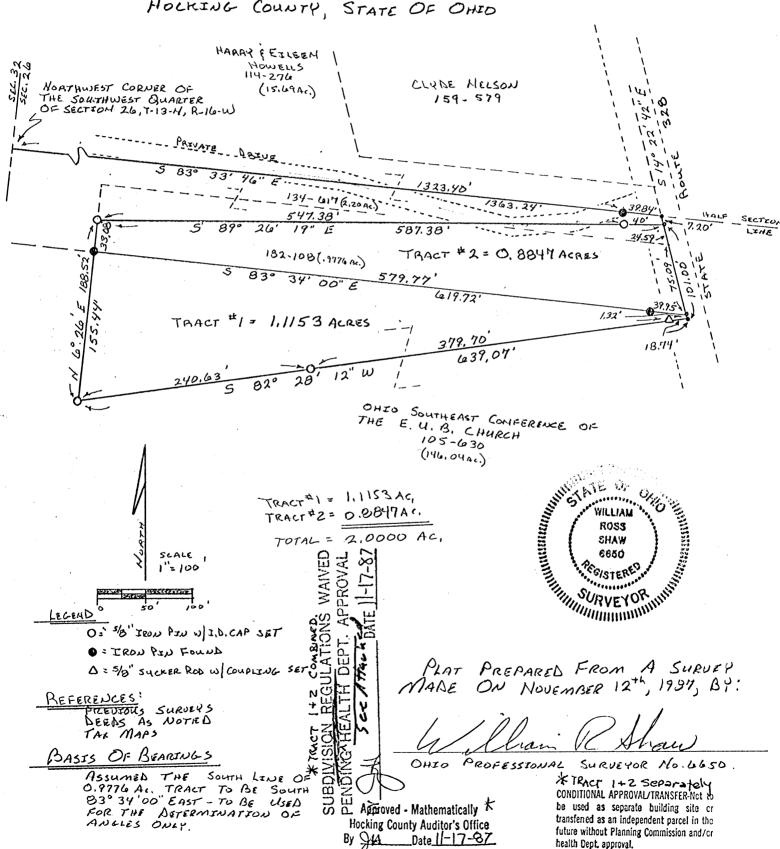
GREEN 26 .8847A.

William R. Shaw & Associates, Inc.

CONSULTING ENGINEERS & SURVEYORS WILLIAM R. SHAW, P.E., P.S.

63 WEST MAIN STREET LOGAN OHIO 43138 (614) 385-4349

BEING A PART OF THE SOUTHWEST QUARTER OF SECTION 26, T-13-N, A-16-W, GREEN TOWNSHIP, HOLKING COUNTY, STATE OF OHIO



Description of Survey for Harry Howells

TRACT #1

Being a part of a tract of land last transferred to the Ohio Southeast Conference of the E.U.B. Church as recorded in Deed Book 105 at page 630, Hocking County Recorder's Office, said tract being a part of the southwest quarter of Section 26, T-13-N, R-16-W, Green Township, Hocking County, State of Ohio, and being more particularly described as follows:

Beginning for reference at the northwest corner of the southwest quarter of Section 26, T-13-N, R-16-W;

Thence with the half section line, South 83° 33' 46" East, passing an iron pin found at 1323.40 feet, going a total distance of 1363.24 feet to a point in the centerline of State Route 328;

Thence with the centerline of said state route, South 14° 22' 42" East a distance of 106.88 feet to a point at the southeast corner of a 0.9776 acre tract recorded in Deed Book 182 at page 108, said point being the principal place of beginning for the tract herein described;

Thence continuing with the centerline of said road, South 14° 22' 42" East a distance of 1.32 feet to a point;

Thence leaving said centerline, South 82° 28' 12" West, passing a 5/8" sucker rod with coupling at 18.74 feet, and a 5/8" iron pin with I.D. cap set at 398.44 feet, going a total distance of 639.07 feet to a 5/8" iron pin with I.D. cap set;

Thence North 6° 26' 00" East a distance of 155.44 feet to an iron pin found at the southwest corner of said 0.9776 acre tract;

Thence South 83° 34' 00" East, passing an iron pin found at 579.77 feet, going a total distance of 619.72 feet to the principal place of beginning, containing 1.1153 acres, more or less, subject to the right of way of State Route 328 and all easements of record.

The bearings used assumed the south line of said 0.9776 acre tract to be South 83° 34' 00" East, and are to be used for the determination of angles only.

The above description was prepared from a survey made on November 12th, 1987, by William R. Shaw, Ohio Professional Surveyor No. 6650.

Approved - Mathematically
Hocking County Auditor's Office
By Date 11-17-87

CONDITIONAL APPROVAL/TRANSFER-Not to be used as separate building site or transferred as an independent parcel in the future without Planning Commission and/or health Dept. approval.

William Chan

TRACT #2

Being a part of a 2.20 acre tract recorded in Deed Book 134 at page 617 and part of a 0.9776 acre tract recorded in Deed Book 182 at page 108, Hocking County Recorder's Office, said tract being a part of the southwest quarter of Section 26, T-13-N, R-16-W, Green Township, Hocking County, State of Ohio, and being more particularly described as follows:

Beginning for reference at the northwest corner of the southwest quarter of Section 26, T-13-N, R-16-W;

Thence with the half section line, South 83° 33' 46" East, passing a 5/8" iron pin with I.D. cap set at 1323.40 feet, going a total distance of 1363.24 feet to a point in the centerline of State Route 328;

Thence with the centerline of said state route, South 14° 22' 42" East a distance of 7.20 feet to a point, said point being the principal place of beginning for the tract herein described;

Thence continuing with said centerline, South 14° 22' 42" East a distance of 99.68 feet to a point at the southeast corner of said 0.9776 acre tract;

Thence with the south line of said 0.9776 acre tract, North 83° 34' 00" West, passing an iron pin found at 39.95 feet, going a total distance of 619.72 feet to an iron pin found at the southwest corner of said 0.9776 acre tract;

Thence with the west line of said tract, North 6° 26' 00" East a distance of 33.08 feet to a 5/8" iron pin with I.D. cap set;

Thence South 89° 26' 19" East, passing a 5/8" iron pin with I.D. cap set at 547.38 feet, going a total distance of 587.38 feet to the principal place of beginning, containing 0.8847 acres, more or less, subject to the right of way of State Route 328 and all easements of record.

The bearings used assumed the south line of said 0.9776 acre tract to be South 83° 34' 00" East and are to be used for the determination of angles only.

The above description was prepared from a survey made on November 12th, 1987, by William R. Shaw, Ohio Professional Surveyor No. 6650.

Approved - Mathematically
Hocking County Auditor's Office
By Date 11-17-87

CONDITIONAL APPROVAL/TRANSFER Not to be used as separate building site or transferred as an independent parcel in the future without Planning Commission and/or health Dept. approval.

Willen & Shaw

Being a part of a 2.20 acre tract recorded in Deed Book 134 at page 617, a 0.9776 acre tract recorded in Deed Book 182 at page 108, and a 1.1153 acre tract recorded in Deed Book ___ at page ___, Hocking County Recorder's Office, said tract being a part of the southwest quarter of Section 26, T-13-N, R-16-W, Green Township, Hocking County, State of Ohio, and being more particularly described as follows:

Beginning for reference at the northwest corner of the southwest quarter of Section 26, T-13-N, R-16-W;

Thence with the half section line, South 83° 33' 46" East, passing an iron pin found at 1323.40 feet, going a total distance of 1363.24 feet to a point in the centerline of State Route 328;

Thence with the centerline of said state route, South 14 22' 42" East a distance of 7.20 feet to a point, said point being the principal place of beginning for the tract herein described;

Thence continuing with said centerline, South 14°22'42" East a distance of 101.00 feet to a point;

Thence leaving said centerline, South 82° 28' 12" West, passing a 5/8" sucker rod with coupling set at 18.42 feet, and a 5/8" iron pin with I.D. cap set at 398.44 feet, going a total distance of 639.07 feet to a 5/8" iron pin with I.D. cap set;

Thence North 6° 26' 00" East, passing an iron pin found at the southwest corner of said 0.9776 acre tract at 155.44 feet, going a total distance of 188.52 feet to a 5/8" iron pin with I.D. cap set;

Thence South 89° 26' 19" East, passing a 5/8" iron pin with I.D. cap set at 547.38 feet, going a total distance of 587.38 feet to the principal place of beginning, containing 2.0000 acres, more or less, subject to the right of State Route 328 and all easements of record.

The bearings used assumed the south line of said 0.9776 acre tract to be South 83° 34° 00° East, and are to be used for the determination of angles only.

The above description was prepared from a survey made on November 12th, 1987, by William R. Shaw, Ohio Professional Surveyor No. 6650.

SUBDIVISION REGULATIONS WAIVED PENDING HEALTH DEPT. APPROVAL BY OLL SEE MINIMAL DATE |- 17-87

Approved - Mathematically
Hocking County Auditor's Office
By Date 11-17-87

William Dolhan

HARRY R. HOWELLS DEED TO ROBERT M. DAVIS (UNMARRIED)
EICEEN H. HOWELLS SALES PRICE 900000

VACAST CAND

TRACT #1 and TRACT #2 Combined

TAX MAILING ADDRESS 733 MOHICAN AUE. LOGAN, OHIO-43138

Being a part of a 2.20 acre tract recorded in Deed Book 134 at page 617, a 0.9776 acre tract recorded in Deed Book 182 at page 108, and a 1.1153 acre tract recorded in Deed Book 205 at page 406, Hocking County Recorder's Office, said tract being a part of the southwest quarter of Section 26, T-13-N, R-16-W, Green Township, Hocking County, State of Ohio, and being more particularly described as follows:

Beginning for reference at the northwest corner of the southwest quarter of Section 26, T-13-N, R-16-W;

Thence with the half section line, South 83° 33' 46" East, passing an iron pin found at 1323.40 feet, going a total distance of 1363.24 feet to a point in the centerline of State Route 328;

Thence with the centerline of said state route, South 14° 22' 42" East a distance of 7.20 feet to a point, said point being the principal place of beginning for the tract herein described;

Thence continuing with said centerline, South 14 22' 42" East a distance of 101.00 feet to a point;

Thence leaving said centerline, South 82° 28' 12" West, passing a 5/8" sucker rod with coupling set at 18.42 feet, and a 5/8" iron pin with I.D. cap set at 398.44 feet, going a total distance of 639.07 feet to a 5/8" iron pin with I.D. cap set;

Thence North 6° 26' 00" East, passing an iron pin found at the southwest corner of said 0.9776 acre tract at 155.44 feet, going a total distance of 188.52 feet to a 5/8" iron pin with I.D. cap set;

Thence South 89° 26' 19" East, passing a 5/8 iron pin with I.D. cap set at 547.38 feet, going a total distance of 587.38 feet to the principal place of beginning, containing 2.0000 acres, more or less, subject to the right of State Route 328 and all easements of record.

The bearings used assumed the south line of said 0.9776 acre tract to be South 83° 34' 00" East, and are to be used for the determination of angles only.

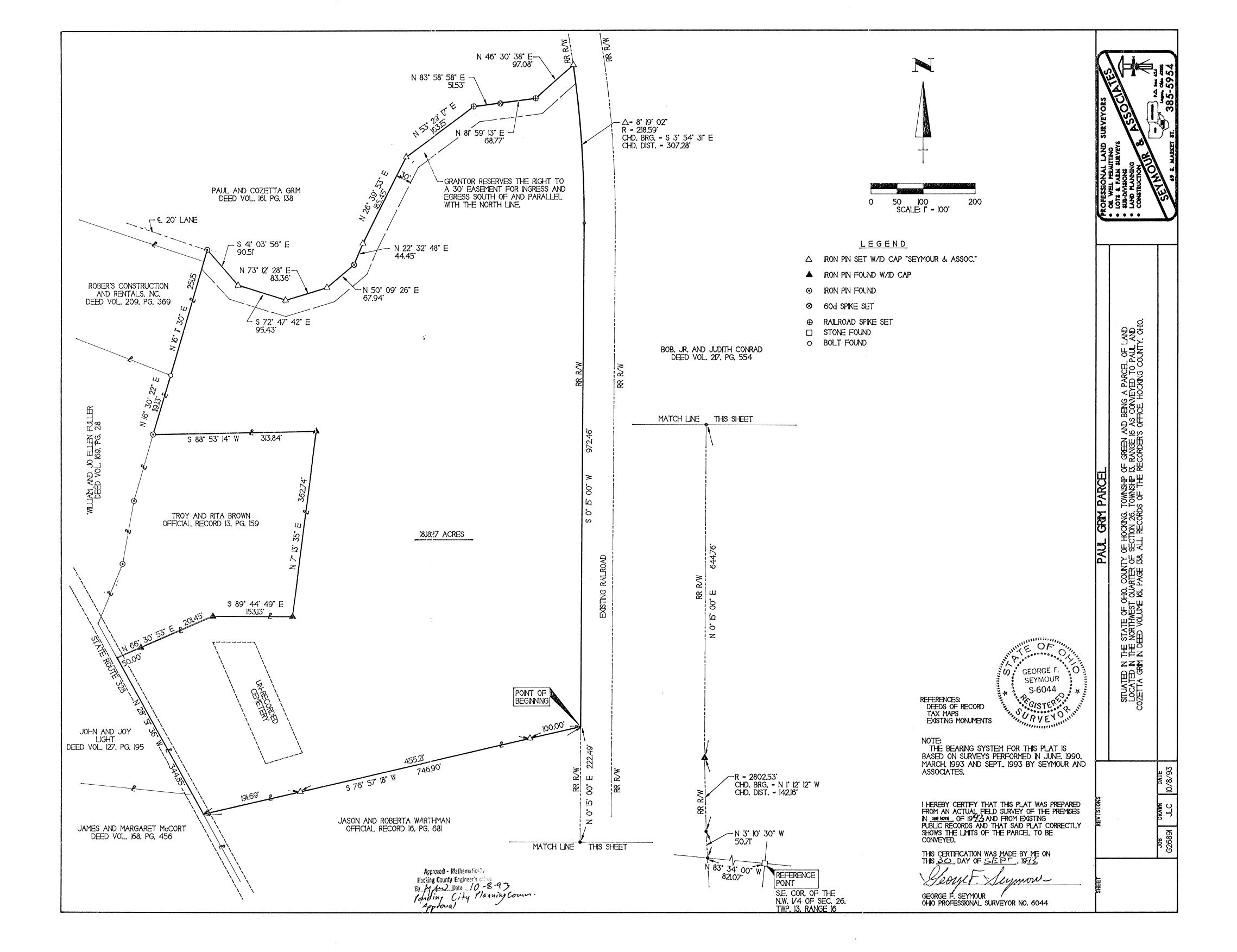
The above description was prepared from a survey made on November 12th, 1987, by William R. Shaw, Ohio Professional Surveyor No. 6650.

SUBDIVISION REGULATIONS WAIVED PENDING HEALTH DEPT. APPROVAL

Approved - Mathematically
Hocking County Auditor's Office
By Date 11-17-87

100 FFF 25 1988 11 4 111

William Chan



Being a part of the tract of land that is now or formerly in the name of Paul and Cozetta Grim as recorded in Deed Book 161 at page 138, Hocking County Recorders Office, said tract being situated in the northwest quarter of Section 26, T13N, R16W, Green Township, Hocking County, State of Ohio, and more particularly described as follows:

Beginning, for reference, at a stone found on the southeast corner of the northwest quarter of Section 26;

Thence along the south line of said northwest quarter, North 83 degrees 34 minutes West a distance of 821.07 feet to a point being on the west right of way line of the railroad;

Thence leaving said south line and along said right of way line, North 3 degrees 10 minutes 30 seconds West a distance of 50.71 feet to a point;

Thence continuing along said right of way line with a curve to the right having a radius of 2802.53 feet with the chord bearing North 1 degree 12 minutes 12 seconds West a distance of 142.16 feet to an iron pin with an identification cap found;

Thence continuing along said right of way line, North O degrees 15 minutes East a distance of 867.25 feet to a point being the grantor's southeast corner and the principal place of beginning for the tract herein described;

Thence leaving the railroad right of way and along the grantor's south line, South 76 degrees 57 minutes 18 seconds West, passing through 5/8" iron pins with plastic identification caps set at 100.01 feet and 555.22 feet, going a total distance of 746.90 to a point in the center of State Route No. 328 and the grantor's southwest corner;

Thence along the center of said road and a westerly line to the grantor, North 28 degrees 51 minutes 36 seconds West a distance of 344.85 feet to a point being a corner to the grantor and the most southerly corner of a tract in the name of Troy and Rita Brown as recorded in Official Record 13 at page 159;

Thence leaving the center of said road and along a line to the grantor and the southerly line of the Brown tract the following two courses:

- [1] North 66 degrees 30 minutes 53 seconds East, passing through an iron pin with an identification cap found at 50.00 feet, going a total distance of 201.45 feet to an iron pin with an identification cap found, and;
- [2] South 89 degrees 44 minutes 49 seconds East a distance of 153.13 feet to an iron pin with an identification cap found on the southeast corner of the Brown tract;

Thence continuing along a line to the grantor and along the east line of the Brown tract, North 07 degrees 13 minutes 35 seconds East a distance of 362.74 feet to an iron pin with an identification cap found on the northeast corner of the Brown tract:

Approved · Mathematically
Hockling County Engineer's office [continued on page 2]
By Juffer Date 10 -8 -93
Pointing City Planning Comm. Page 1 of 2
Approval

Thence continuing along a line to the grantor and along the north line of the Brown tract, South 88 degrees 53 minutes 14 seconds West a distance of 313.84 feet to an iron pin found on a corner to the grantor;

Thence along a westerly line to the grantor the following two courses:

- [1] North 16 degrees 30 minutes 22 seconds East a distance of 119.13 feet to a bolt found, and;
- [2] North 16 degrees 11 minutes 30 seconds East a distance of 251.15 feet to an iron pin found;

Thence leaving the westerly line to the grantor and with a new line through the grantor's lands the following ten courses:

- [1] South 41 degrees 03 minutes 56 seconds East a distance of 90.51 feet to a 5/8" iron pin with a plastic identification cap set;
- [2] South 72 degrees 47 minutes 42 seconds East a distance of 95.43 feet to a 5/8" iron pin with a plastic identification cap set;
- [3] North 73 degrees 12 minutes 28 seconds East a distance of 83.36 feet to a 5/8" iron pin with a plastic identification cap set;
- [4] North 50 degrees 09 minutes 26 seconds East a distance of 67.94 feet to a 60d spike set;
- [5] North 22 degrees 32 minutes 48 seconds East a distance of 44.45 feet to a 5/8" iron pin with a plastic identification cap set;
- [6] North 26 degrees 39 minutes 53 seconds East a distance of 185.45 feet to a 5/8" iron pin with a plastic identification cap set;
- [7] North 53 degrees 29 minutes 17 seconds East a distance of 163.15 feet to a railroad spike set;
- [8] North 83 degrees 58 minutes 58 seconds East a distance of 51.53 feet to a 60d spike set;
- [9] North 81 degrees 59 minutes 13 seconds East a distance of 68.77 feet to a railroad spike set, and;
- [10] North 46 degrees 30 minutes 38 seconds East a distance of 97.08 feet to a 5/8" iron pin with a plastic identification cap set on the grantor's east line and the west right of way line of the railroad;

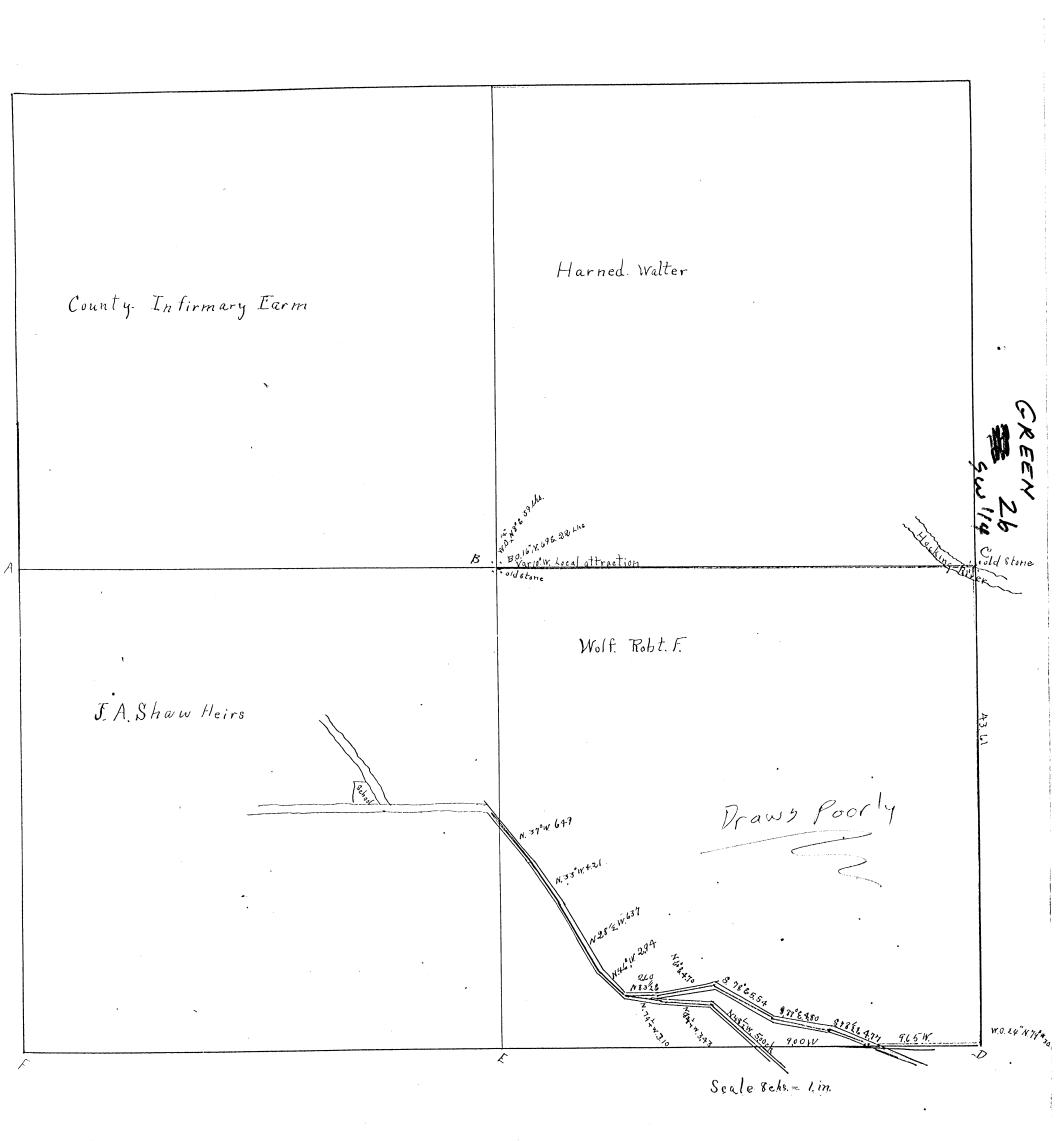
Thence along the grantor's east line and the west right of way line of the railroad the following two courses:

- [1] With a curve to the right having a radius of 2118.59 feet, the chord bearing South 03 degrees 54 minutes 31 seconds East a distance of 307.28 feet to a point, and;
- [2] South 00 degrees 15 minutes 00 seconds West a distance of 972.46 feet to the principal place of beginning, containing 18.1827 acres, more or less, and subject to the right of way of State Route 328 and all easements of record:

The grantor reserves the right to a 30.0 foot wide easement for ingress and egress south of and parallel with the north line of the above described tract and the north line of the easement being the north line of the above described tract.

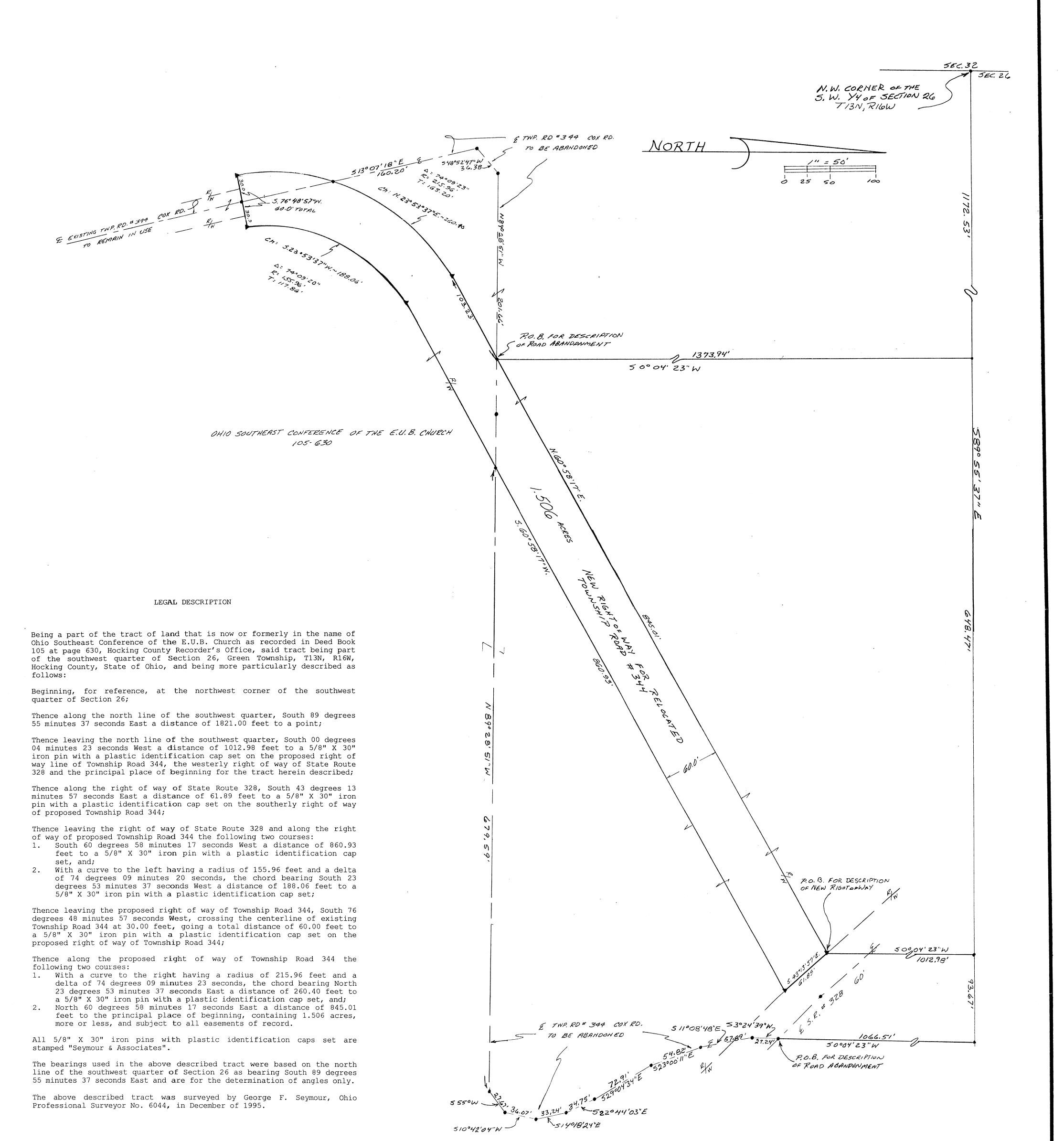
The bearing system for this plat is based on surveys performed in June of 1990, March of 1993 and September of 1993 and are for the determination of angles only.

The above described tract was surveyed by George F. Seymour, Ohio Professional Surveyor No. 6044, September 30, 1993.



Sec 26 Tp 13 R.16		e de la companya della companya dell
Survey made Feb 11d 1907 at request of	Robt. F Wolf. to mark 1. "nd .	Elines of S.F.4
Survey made Feb 11d 1909 at request of Ran lines marked in redink, Found	old stones at Band C.	stone at S.E. Corner
gone. Found old witness-tree. No notes. 1		
distances given	_	
Salt gells chainmen		
	FROM RECORD	
Robt F Wilt)	OF SURVEYS BOOK	
Robt. F.W.It Flagmen Frank-Pickett	#1 PAGE 166+167	to the second of
1.19 (1.19)	HOCKING COUNTY ENGINEERS	The contraction of the contracti
	OFFICE	e transfer synt a comment en en var en
THE PROPERTY OF THE PROPERTY O	en en proprieta commençativa que en como en entre en entre en entre en entre en en en entre en en en en entre e	AND THE RESIDENCE OF THE PROPERTY OF THE PROPE
	servanda der Amass som sudan poor sessen ser servander de dada de des solezands ser en sectivis es este este e	ual or seen some over the light of the large performance emperation and extraordinate and extraordinate emperations.
The second secon	aurie), i a no abertante el nei advant, entre revisitado el fonde de tendro del rend de deservizidas entre el nei de el entre el per	
	NOT I CONSTRUMENT IN METAL CONTINUE AND	and any and a service of the service
	on a substitution and the substitute of a factor and analysis of the substitution of t	and the control of the control of the second
		tion of the second seco
THE PROPERTY OF THE PROPERTY O		
		CONTRACTOR SECTION (1997) SECTION OF THE SECTION OF
	and the second s	and the second s
,		

PLAT SHOWING RELOCATION OF PART OF TOWNSHIP ROAD 344. COX ROAD. BEING PART OF THE SOUTHWEST QUARTER OF SECTION 26. GREEN TOWNSHIP. TI3N. R16W. HOCKING COUNTY. OHIO



REFERENCES:

DEEDS AS NOTED

PREVIOUS SURVEYS

TAX PLATS

ROAD RECORDS N./A.

BASIS OF BEARING IS THE

N. LINE THE S.W. V4 OF SEC. Z6

S. 89°55'37'E.

AND IS TO BE USED FOR THE

DETERMINATION OF ANGLES ONLY.

LEGEND:

LEGEND:

LEGEND:

STAMPED "SEYMOUR + ASSOC." SET

POINT

Approved Mathematically
Hocking County Engineer's office
By FN Data 9-2490

OWNER: OHIO SOUTHERST CONFERENCE OF THE E.U.B. CHURCH

BEING PART OF S.W. 14 OF SECTION 26,
GREEN TWP., T.-13-N., R.-16-W.,
HOCKING CO., OHIO

PLAT PREPARED FROM SURVEY MADE 12-95

PLAT PREPARED FROM SURVEY MADE 12-95

APPLICATION

PROFESSION SURVEY FROM

SOYMOUT & GSSOC. CONSUITANTS

(W.) GEORGE F.
OF SEYMOUR

SOYMOUT & GSSOC. CONSUITANTS

SOYMOUT & GSSOC. CONSUITANTS

(W.) GEORGE F.
OF SEYMOUR

SOYMOUT & GSSOC. CONSUITANTS

SOYMOUT & GSSOC. CONSUITANTS

(W.) GEORGE F.
OF SEYMOUR

SOYMOUT & GSSOC. CONSUITANTS

SOYMOUT & GSSOC. CONSUITANTS

(W.) GEORGE F.
OF SEYMOUR

SOYMOUT & GSSOC. CONSUITANTS

W. GEORGE F.
OF SEYMOUR

SOYMOUT & GSSOC. CONSUITANTS

W. GEORGE F.
OF SEYMOUR

SOYMOUT & GSSOC. CONSUITANTS

W. GEORGE F.
OF SEYMOUR

SOYMOUT & GSSOC. CONSUITANTS

W. GEORGE F.
OF SEYMOUR

SOYMOUT & GSSOC. CONSUITANTS

W. GEORGE F.
OF SEYMOUR

SOYMOUT & GSSOC. CONSUITANTS

W. GEORGE F.
OF SEYMOUR

SOYMOUT & GSSOC. CONSUITANTS

W. GEORGE F.
OF SEYMOUR

SOYMOUT & GSSOC. CONSUITANTS

W. GEORGE F.
OF SEYMOUR

SOYMOUT & GSSOC. CONSUITANTS

W. GEORGE F.
OF SEYMOUR

SOYMOUT & GSSOC. CONSUITANTS

W. GEORGE F.
OF SEYMOUR

SOYMOUT & GSSOC. CONSUITANTS

W. GEORGE F.
OF SEYMOUR

SOYMOUT & GSSOC. CONSUITANTS

W. GEORGE F.
OF SEYMOUR

SOYMOUT & GSSOC. CONSUITANTS

W. GEORGE F.
OF SEYMOUR

SOYMOUT & GSSOC. CONSUITANTS

W. GEORGE F.
OF SEYMOUR

SOYMOUT & GSSOC. CONSUITANTS

W. GEORGE F.
OF SEYMOUR

SOYMOUT & GSSOC. CONSUITANTS

W. GEORGE F.
OF SEYMOUR

SOYMOUT & GSSOC. CONSUITANTS

W. GEORGE F.
OF SEYMOUR

SOYMOUT & GSSOC. CONSUITANTS

W. GEORGE F.
OF SEYMOUR

SOYMOUT & GSSOC. CONSUITANTS

W. GEORGE F.
OF SEYMOUR

SOYMOUT & GSSOC. CONSUITANTS

W. GEORGE F.
OF SEYMOUR

SOYMOUT & GSSOC. CONSUITANTS

W. GEORGE F.
OF SEYMOUR

SOYMOUT & GSSOC. CONSUITANTS

W. GEORGE F.
OF SEYMOUR

SOYMOUT & GSSOC. CONSUITANTS

W. GEORGE F.
OF SEYMOUR

SOYMOUT & GSSOC. CONSUITANTS

W. GEORGE F.
OF SEYMOUR

SOYMOUT & GSSOC. CONSUITANTS

W. GEORGE F.
OF SEYMOUT & GSSOC. CONSUITANTS

W. GEORGE F.
OF SEYMOUT & GSSOC. CONSUITANTS

W. GSSOC. CONSUITANTS

W. GSSO

EXHIBIT "A" CENTERLINE DESCRIPTION TO ABANDON ROAD

Being a part of Township Road 344 to be abandoned, said road being situated in the southwest quarter of Section 26, Green Township, T13N, R16W, Hocking County, State of Ohio, and being more particularly described as follows:

Beginning, for reference, at the northwest corner of the southwest quarter of Section 26;

Thence along the north line of the southwest quarter, South 89 degrees 55 minutes 37 seconds East a distance of 1914.67 feet to a point;

Thence leaving the north line of the southwest quarter, South 00 degrees 04 minutes 23 seconds West a distance of 1066.51 feet to a point in the intersection of the center of State Route 328 and existing Township Road 344 and the principal place of beginning for the centerline herein described;

Thence along the center of existing Township Road 344 the following nine courses:

- 1. South 03 degrees 24 minutes 39 seconds West a distance of 27.24 feet to a point;
- 2. South 11 degrees 08 minutes 48 seconds East a distance of 57.89 feet to a point;
- 3. South 23 degrees 00 minutes 11 seconds East a distance of 54.82 feet to a point;
- 4. South 29 degrees 04 minutes 34 seconds East a distance of 72.91 feet to a point;
- 5. South 22 degrees 44 minutes 03 seconds East a distance of 34.75 feet to a point;
- 6. South 14 degrees 18 minutes 24 seconds East a distance of 33.24 feet to a point;
- 7. South 10 degrees 42 minutes 04 seconds West a distance of 36.07 feet to a point;
- 8. South 55 degrees 00 minutes 00 seconds West a distance of 27.67 feet to a point, and;
- 9. North 89 degrees 28 minutes 51 seconds West a distance of 679.59 feet to a point on the southerly right of way line of proposed Township Road 344;

The bearings used in the above described centerline survey were based on the north line of the southwest quarter of Section 26 as bearing South 89 degrees 55 minutes 37 seconds East and are for the determination of angles only.

The above described centerline was surveyed by George F. Seymour, Ohio Professional Surveyor No. 6044, in December of 1995.

Approved Mathematically
Hocking County Engineer's office
By A-FM Date 9-M-96

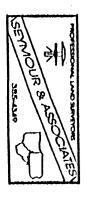


EXHIBIT "A" CENTERLINE DESCRIPTION TO ABANDON ROAD

Being a part of Township Road 344 to be abandoned, said road being situated in the southwest quarter of Section 26, Green Township, T13N, R16W, Hocking County, State of Ohio, and being more particularly described as follows:

Beginning, for reference, at the northwest corner of the southwest quarter of Section 26;

Thence along the north line of the southwest quarter, South 89 degrees 55 minutes 37 seconds East a distance of 1172.53 feet to a point;

Thence leaving the north line of the southwest quarter, South 00 degrees 04 minutes 23 seconds West a distance of 1373.94 feet to a point in the center of existing Township Road 344 and the northerly right of way of proposed Township Road 344 and the principal place of beginning for the centerline herein described;

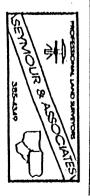
Thence along the center of existing Township Road 344 the following three courses:

- 1. North 89 degrees 28 minutes 51 seconds West a distance of 201.66 feet to a point;
- 2. South 48 degrees 52 minutes 47 seconds West a distance of 36.38 feet to a point, and;
- 3. South 13 degrees 07 minutes 18 seconds East a distance of 160.20 feet to a point on the northerly right of way line of proposed Township Road 344;

The bearings used in the above described centerline survey were based on the north line of the southwest quarter of Section 26 as bearing South 89 degrees 55 minutes 37 seconds East and are for the determination of angles only.

The above described centerline was surveyed by George F. Seymour, Ohio Professional Surveyor No. 6044, in December of 1995.

Hocking County Engineer's office By AFM Date 9-24-91



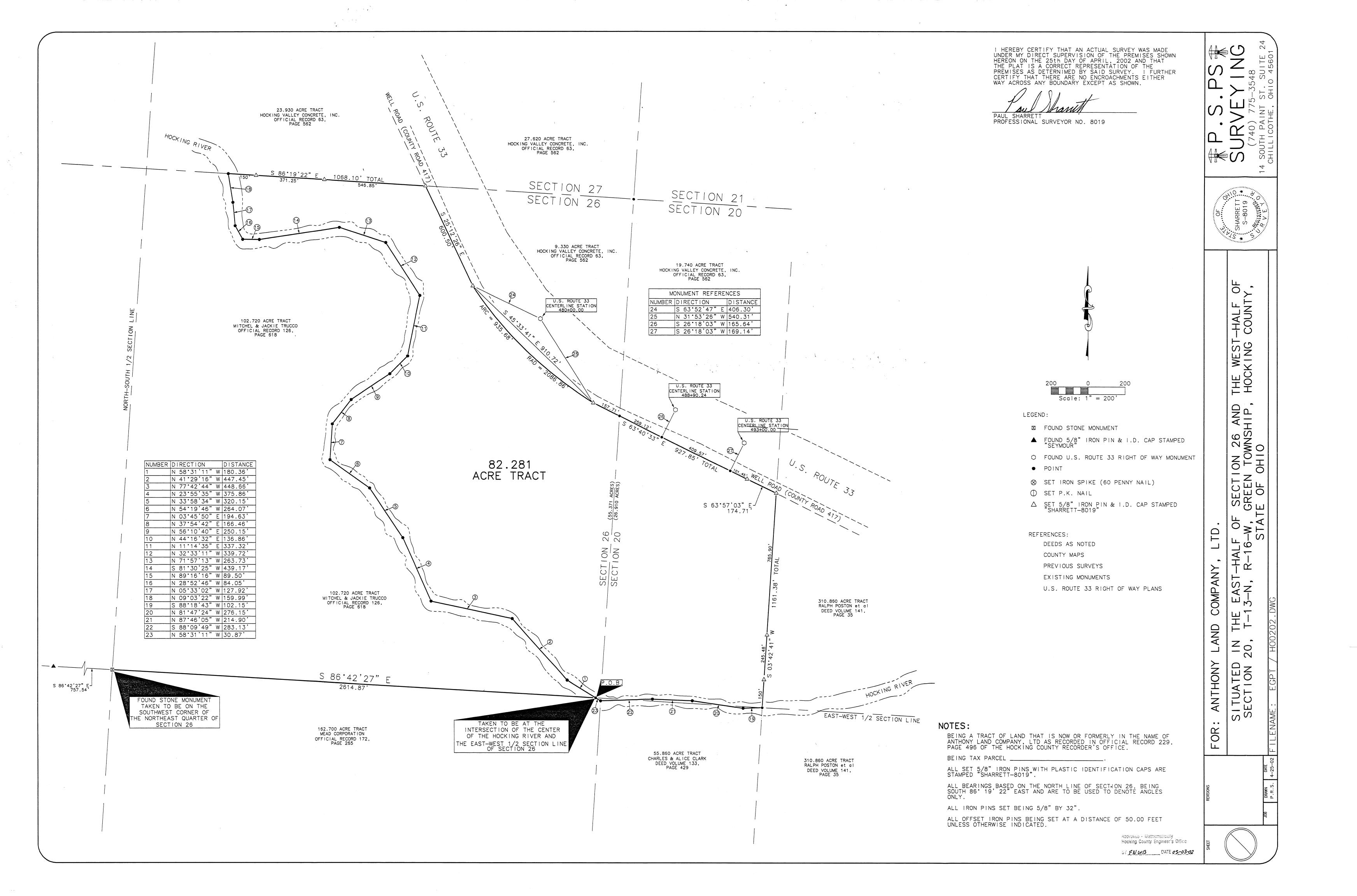


EXHIBIT "A" (82.279 ACRE TRACT)

Being a tract of land that is now or formerly in the name of Anthony Land Company, Ltd. as recorded in Official Record 229, Page 496 of the Hocking County Recorders Office, said tract being situated in the east-half of Section 26 and the west-half of Section 20, T-13-N, R-16-W, Green Township, Hocking County, State of Ohio and being more particularly described as follows:

Beginning for reference on a found stone monument taken to be on the southwest corner of the northeast quarter of Section 26;

Thence along the south line of the northeast quarter of Section 26, South 86° 42' 27" East a distance of 2614.87 feet to a point in the center of the Hocking River, said point being the principal place of beginning of the tract herein described;

Thence leaving the south line of the northeast quarter of Section 26 and along the center of the Hocking River the following eighteen (18) courses:

- North 58° 31' 11" West a distance of 180.36 feet to a point,
- 2. North 41° 29' 16" West a distance of 447.45 feet to a point,
- North 77° 42' 44" West a distance of 448.66 feet to a point, 3.
- 4. North 23° 55' 35" West a distance of 375.86 feet to a point,
- 5. North 33° 58' 34" West a distance of 320.15 feet to a point,
- North 54° 19' 46" West a distance of 264.07 feet to a point, 6.
- North 03° 45′ 50" East a distance of 194.63 feet to a point, 7.
- North 37° 54' 42" East a distance of 166.46 feet to a point, 8.
- North 56° 10' 40" East a distance of 250.15 feet to a point, 9.
- North 44° 16' 32" East a distance of 136.86 feet to a point, 10.
- North 11° 14' 35" East a distance of 337.32 feet to a point, 11.
- North 32° 33' 11" West a distance of 339.72 feet to a point, 12.
- North 71° 57' 13" West a distance of 263.73 feet to a point, 13.
- South 81° 30' 25" West a distance of 439.17 feet to a point, 14.
- 15. North 89° 16' 16" West a distance of 89.50 feet to a point,
- 16. North 28° 52' 46" West a distance of 84.05 feet to a point,
- North 05° 33' 02" West a distance of 127.92 feet to a point, and; North 09° 03' 22" West a distance of 159.99 feet to a point on the north line 18. of Section 26:

Thence along the north line of Section 26, South 86° 19' 22" East, passing 5/8" iron pins with plastic identification caps set at 150.00 feet and 521.25 feet, going a total distance of 1068.10 feet to a 5/8" iron pin with a plastic identification cap set on the west right of way of Well Road (County Road 417);

Thence leaving the north line of Section 26 and along the west right of way of Well Road the following four (4) courses:

- 1. South 25° 12' 26" East a distance of 600.50 feet to a 5/8" iron pin with a plastic identification cap set which bears, North 63° 52' 47" West a distance of 406.30 feet from U.S. Route 33 Centerline Station Monument 480+00.00,
- 2. With a curve to the left having a Arc Length of 935.68 feet and a Radius of 2086.86 feet with a Chord Bearing and Distance of, South 45° 33' 41" East, 910.72 feet to a 5/8" iron pin with a plastic identification cap set which bears. South 31° 53' 26" East a distance of 540.31 feet from U.S. Route 33 Centerline Station Monument 480+00.00.



17.

[continued on page 2]

EXHIBIT "A"

- 3. South 63° 40' 33" East, crossing the west line of Section 20 at 157.71 feet, passing a point with bears, South 26° 18' 03" West a distance of 165.64 feet from U.S. Route 33 Centerline Station Monument 488+90.24 at 416.83 feet, passing a point which bears, South 26° 18' 03" West a distance of 169.14 feet from U.S. Route 33 Centerline Station Monument 493+00.00 at 826.40 feet, going a total distance of 927.85 feet to a 5/8" iron pin with a plastic identification cap set, and
- 4. South 63° 57' 03" East a distance of 174.71 feet to a 5/8" iron pin with a plastic identification cap set on the west line of a 310.860 acre tract (Deed Volume 141, Page 35);

Thence along the west line of the 310.860 acre tract, South 03° 42' 41" West, passing 5/8" iron pins with plastic identification caps set at 765.90 feet and 1011.38 feet, going a total distance of 1161.38 feet to a point in the center of the Hocking River;

Thence along the center of the Hocking River the following five (5) courses:

- 1. South 88° 18' 43" West a distance of 102.15 feet to a point,
- 2. North 81° 47' 24" West a distance of 276.15 feet to a point,
- 3. North 87° 46' 05" West a distance of 214.90 feet to a point,
- 4. South 88° 09' 49" West a distance of 283.13 feet to a point on the east line of Section 26, and;
- 5. North 58° 31' 11" West a distance of 30.87 feet to the **principal place of beginning**, having 26.910 acres in Section 20 and 55.371 acres in Section 26 for a total of 82.281 acres more or less and being subject to all legal easements of record.

All 5/8" iron pins with plastic identification caps set are stamped "SHARRETT-8019".

All iron pins set being 5/8" by 32".

All bearings based on the north line of Section 26 being, South 86° 19' 22" East and are to be used to denote angles only.

The above described tract was surveyed by Paul R. Sharrett, Ohio Professional Surveyor No. 8019, April 25, 2002.

Approved - Wathermatically Hocking County Engineer's Office

BY FNWB DATE OS-03-02

Paul Shanith

SHARRETT

S-8019



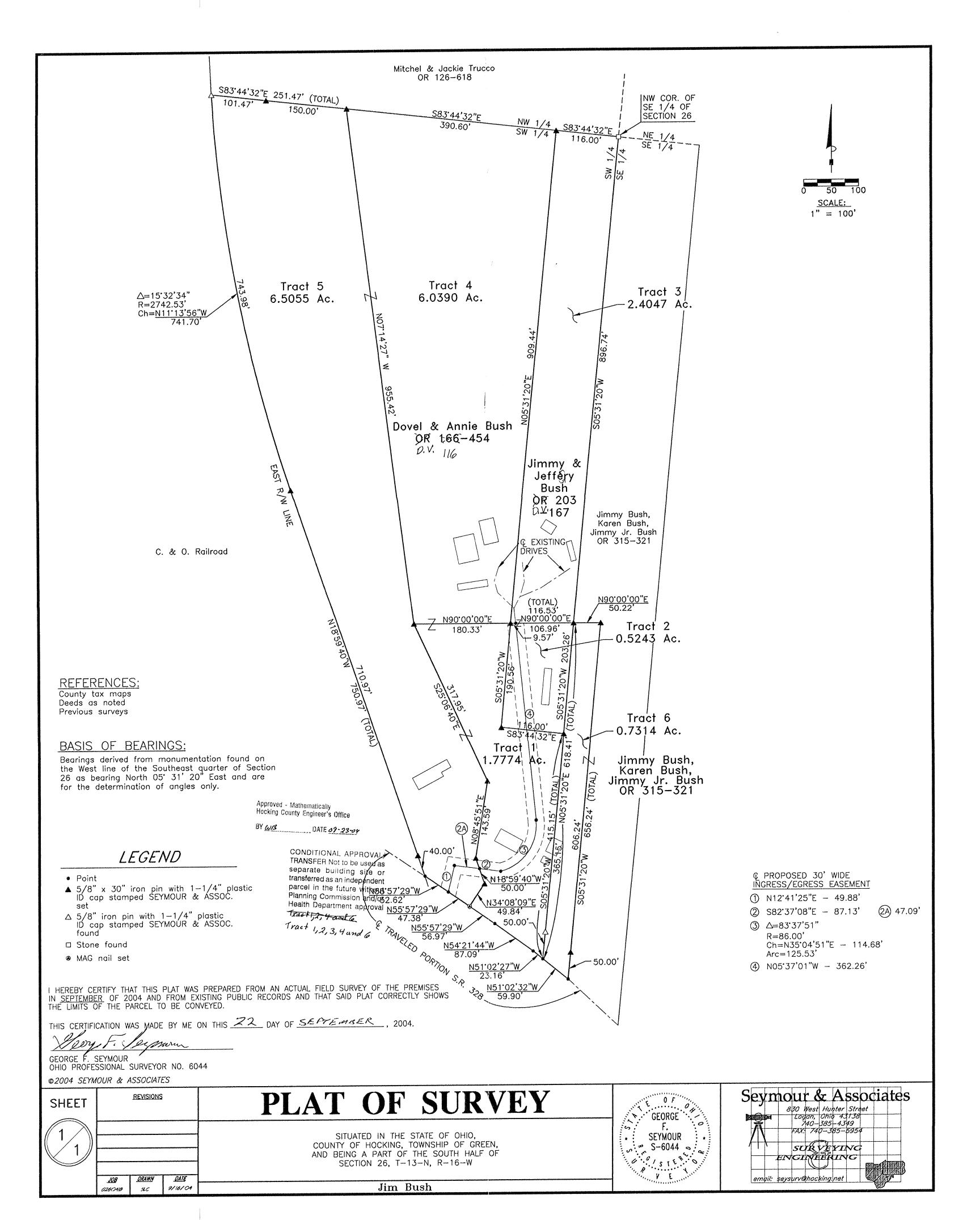


EXHIBIT "A" 2.4047 ACRE TRACT

D.V.

Being a part of the tract of land that is now or formerly in the name of Jimmy and Jeffery Bush, as recorded in Official Record 203 at page 167, Hocking County Recorder's Office, said tract being situated in the Southwest quarter of Section 26, T13N, R16W, Green Township, Hocking County, State of Ohio, and being more particularly described as follows:

Beginning at a stone found on the Northwest corner of the Southeast quarter of Section 26 thence along the Grantor's East line South 05 degrees 31 minutes 20 seconds West a distance of 896.74 feet;

Thence with a new line through the Grantor's land, North 90 degrees 00 minutes 00 seconds West a distance of 116.53 feet to a 5/8" X 30" iron pin with a 1 1/4" plastic identification cap stamped "Seymour & Associates" set;

Thence along the Grantor's West line, North 05 degrees 31 minutes 20 seconds East a distance of 909.44 feet to a 5/8" X 30" iron pin with a 1 1/4" plastic identification cap stamped "Seymour & Associates" set on the Grantor's North line;

Thence along the Grantor's North line South 83 degrees 44 minutes 32 seconds East a distance of 116.00 feet to the point of beginning containing 2.4047 acres, more or less, and subject to all easements of record.

The above described tract has included with it and is subject to a 30 foot wide ingress/egress easement, for the benefit of said tract, their heirs and assigns, and to be jointly used with a 0.5243 acre tract and a 1.7774 acre tract to the South and a 6.5055 acre tract to the West side of the described 2.4047 acre tract, the centerline being more particularly described as follows:

Beginning at a point on the South line of the above described 2.4047 acre tract form which the Southwest corner bears North 90 degrees 00 minutes 00 seconds West a distance of 9.57 feet;

Thence along the center of said easement the following four courses:

(1) South 05 degrees 37 minutes 01 seconds East a distance of 362.26 feet to a point;

(2) with a curve to the right having a delta of 83 degrees 37 minutes 51 seconds, a radius of 86.00 feet and a chord of which bears South 35 degrees 04 minutes 51 seconds West a distance of 114.68 feet to a point;

(3) North 82 degrees 37 minutes 08 seconds West a distance of 87.13 feet to a point and

(4) South 12 degrees 41 minutes 25 seconds West a distance of 49.88 feet to a point on the centerline of the traveled portion of State Route 328 and the termination of said easement.

All 5/8" X 30" iron pins with 1 1/4" plastic identification caps set are stamped "Seymour & Associates".

The bearings used in the above described tract were based on monumentation found on the West line of Southeast quarter of Section 26 as bearing, North 05 degrees 31 minutes 20 seconds East and are for the determination of angles only.

The above described tract was surveyed by George F. Seymour, Ohio Professional Surveyor No. 6044, in September of 2004.

separate building site or transferred as an independent parcel in the future without Health D

GEORGE F. Planning Commission and/or S-6044
Health Department approval

Approved Mathematically Hocking County Engineer's Office

BY W/3 DATE 09-23-04

George F. Seymour, P.S. 6044

Sept 22 0

EXHIBIT "A" 6.0390 ACRE TRACT

D.V. 116

Being a part of the tract of land that is now or formerly in the name of Dovel and Annie Bush, as recorded in Official Record 166 at page 454, Hocking County Recorder's Office, said tract being situated in the Southwest quarter of Section 26, T13N, R16W, Green Township, Hocking County, State of Ohio, and being more particularly described as follows:

Beginning at a 5/8" X 30" iron pin with a 1 1/4" plastic identification cap stamped "Seymour & Associates" set on the Grantor's North line from which a stone found on the Northwest corner of the Southeast quarter of Section 26 bears South 83 degrees 44 minutes 32 seconds East a distance of 116.00 feet;

Thence along the Grantor's East line the following three courses:

- (1) South 05 degrees 31 minutes 20 seconds West a distance of 909.44 feet to a 5/8" X 30" iron pin with a 1 1/4" plastic identification cap stamped "Seymour & Associates" set;
- (2) North 90 degrees 00 minutes 00 seconds West a distance of 180.33 feet to a 5/8" X 30" iron pin with a 1 1/4" plastic identification cap stamped "Seymour & Associates" set and
- (3) North 07 degrees 14 minutes 27 seconds West a distance of 955.42 feet to a 5/8" X 30" iron pin with a 1 1/4" plastic identification cap stamped "Seymour & Associates" set on the Grantor's North line;

Thence along the Grantor's North line South 83 degrees 44 minutes 32 seconds East a distance of 390.60 feet to the point of beginning containing 6.0390 acres, more or less, and subject to all easements of record.

All 5/8" X 30" iron pins with 1 1/4" plastic identification caps set are stamped "Seymour & Associates".

The bearings used in the above described tract were based on monumentation found on the West line of Southeast quarter of Section 26 as bearing, North 05 degrees 31 minutes 20 seconds East and are for the determination of angles only.

The above described tract was surveyed by George F. Seymour, Ohio Professional Surveyor No. 6044, in September of 2004.

George F. Seymour, P.S. 6044

Sept 22 04
Date

Approved - Matnematically Hocking County Engineer's Office

BY W/3 DATE 09:23:04

CONDITIONAL APPROVAL/ TRANSFER Not to be used as separate building site or transferred as an independent parcel in the future without Planning Commission and/or Health Department approval

EXHIBIT "A" 0.5243 ACRE TRACT

D.V.

Being a part of the tract of land that is now or formerly in the name of Jimmy and Jeffery Bush, as recorded in Official Record 203 at page 167, Hocking County Recorder's Office, said tract being situated in the Southwest quarter of Section 26, T13N, R16W, Green Township, Hocking County, State of Ohio, and being more particularly described as follows:

Beginning at a 5/8" X 30" iron pin with a 1 1/4" plastic identification cap stamped "Seymour & Associates" set on the Grantor's East line from which a stone found on the Northwest corner of the Southeast quarter of Section 26 bears North 05 degrees 31 minutes 20 seconds East a distance of 896.74 feet;

Thence along the Grantor's East line South 05 degrees 31 minutes 20 seconds West a distance of 203.26 feet to a 5/8" X 30" iron pin with a 1 1/4" plastic identification cap stamped "Seymour & Associates" set;

Thence along the Grantor's South line, North 83 degrees 44 minutes 32 seconds West a distance of 116.00 feet to a 5/8" X 30" iron pin with a 1 1/4" plastic identification cap stamped "Seymour & Associates" set;

Thence along the Grantor's West line, North 05 degrees 31 minutes 20 seconds East a distance of 190.56 feet to a 5/8" X 30" iron pin with a 1 1/4" plastic identification cap stamped "Seymour & Associates" set;

Thence with a new line through the Grantor's land North 90 degrees 00 minutes 00 seconds East a distance of 116.53 feet to the point of beginning containing 0.5243 acres, more or less, and subject to all easements of record.

The above described tract has included with it and is subject to a 30 foot wide ingress/egress easement, for the benefit of said tract, their heirs and assigns, and to be jointly used with a 2.4047 acre tract to the North and a 1.7774 acre tract and a 6.5055 acre tract to the West side of the described 0.5243 acre tract, the centerline being more particularly described as follows:

Beginning at a point on the North line of the above described 0.5243 acre tract form which the Northwest corner bears North 90 degrees 00 minutes 00 seconds West a distance of 9.57 feet;

Thence along the center of said easement the following four courses:

- (1) South 05 degrees 37 minutes 01 seconds East a distance of 362.26 feet to a point,
- (2) with a curve to the right having a delta of 83 degrees 37 minutes 51 seconds, a radius of 86.00 feet and a chord of which bears South 35 degrees 04 minutes 51 seconds West a distance of 114.68 feet to a point;
- (3) North 82 degrees 37 minutes 08 seconds West a distance of 87.13 feet to a point and
- (4) South 12 degrees 41 minutes 25 seconds West a distance of 49.88 feet to a point on the centerline of the traveled portion of State Route 328 and the termination of said easement.

All 5/8" X 30" iron pins with 1 1/4" plastic identification caps set are stamped "Seymour & Associates".

The bearings used in the above described tract were based on monumentation found on the West line of Southeast quarter of Section 26 as bearing, North 05 degrees 31 minutes 20 seconds East and are for the determination of angles only.

The above described tract was surveyed by George F. Seymour, Ohio Professional Surveyor No.

6044, in September of 2004.

George F Seymour PS 6044

GEORGE F. *
SEYMOUR
S-6044

TRANSPER NOT TOWN USED AS SEPARATE AS AN INCIDENTAL PROPERTY OF TRANSPER OF TRANSPER OF THE PROPERTY OF THE PR

transferred as an independent parcel in the future without Planning Commission and/or Health Department approval

Approved - Mathematically Hocking County Engineer's Office

BY WB DATE 09-23-09

Date

EXHIBIT "A" 0.7314 ACRE TRACT

Being a part of the tract of land that is now or formerly in the name of Jimmy Bush, Karen Bush and Jimmy Jr. Bush, as recorded in Official Record 315 at page 321, Hocking County Recorder's Office, said tract being situated in the Southeast quarter of Section 26, T13N, R16W, Green Township, Hocking County, State of Ohio, and being more particularly described as follows:

Beginning at a 5/8" X 30" iron pin with a 1 1/4" plastic identification cap stamped "Seymour & Associates" set on the Grantor's West line from which a stone found on the Northwest corner of the Southeast quarter of Section 26 bears North 05 degrees 31 minutes 20 seconds East a distance of 896.74 feet;

Thence leaving the Grantor's West line, North 90 degrees 00 minutes 00 seconds East a distance of 50.22 feet to a 5/8" X 30" iron pin with a 1 1/4" plastic identification cap stamped "Seymour & Associates" set;

Thence South 05 degrees 31 minutes 20 seconds West, passing through a 5/8" X 30" iron pin with a 1 1/4" plastic identification cap stamped "Seymour & Associates" set at 606.24 feet, going a total distance of 656.24 feet to a point in the center of the traveled portion of State Route 328;

Thence along the center of the traveled portion of said road, North 51 degrees 02 minutes 32 seconds West a distance of 59.90 feet to a point,

Thence leaving center of the traveled portion of said road, along the West line of the Southeast quarter and the Grantor's West line, North 05 degrees 31 minutes 20 seconds East, passing through a 5/8" X 30" iron pin with a 1 1/4" plastic identification cap stamped "Seymour & Associates" found at 50.00 feet and a 5/8" X 30" iron pin with a 1 1/4" plastic identification cap stamped "Seymour & Associates" set at 415.15 feet, going a total distance of 618.41 feet to the point of beginning containing 0.7314 acres, more or less, and subject to the right-of-way of State Route 328 and all easements of record.

All 5/8" X 30" iron pins with 1 1/4" plastic identification caps set are stamped "Seymour & Associates".

The bearings used in the above described tract were based on monumentation found on the West line of Southeast quarter of Section 26 as bearing, North 05 degrees 31 minutes 20 seconds East and are for the determination of angles only.

The above described tract was surveyed by George F. Seymour, Ohio Professional Surveyor No. 6044, in September of 2004.

ge F. Seyndour, P.S. 6044

CONDITIONAL APPROVAL/ TRANSFER Not to be used as separate building site or transferred as an independent parcel in the future without Planning Commission and/or Health Department approval

Approved - Mathematically Hocking County Engineer's Office

BY W/3 DATE 09.2304

Seymour & Associate 830 W. Hunter St. Logan, Ohio 43138 (740) 385-4349

EXHIBIT "A" 1.7774 ACRE TRACT

Being a part of the tract of land that is now or formerly in the name of Dovel and Annie Bush, as recorded in Official Record 166 at page 454, Hocking County Recorder's Office, said tract being situated in the Southwest quarter of Section 26, T13N, R16W, Green Township, Hocking County, State of Ohio, and being more particularly described as follows:

Beginning at a 5/8" X 30" iron pin with a 1 1/4" plastic identification cap stamped "Seymour & Associates" set on the Grantor's East line from which a stone found on the Northwest corner of the Southeast quarter of Section 26 bears North 05 degrees 31 minutes 20 seconds East a distance of 1100.00 feet;

Thence along the Grantor's East line, South 05 degrees 31 minutes 20 seconds West, passing a 5/8" X 30" iron pin with a 1 1/4" plastic identification cap stamped "Seymour & Associates" found at 365.15 feet, going a total distance of 415.15 feet to a point in the center of the traveled portion of State Route 328;

Thence along the center of the traveled portion of said road, the following three courses:

- (1) North 51 degrees 02 minutes 27 seconds West a distance of 23.16 feet to a point;
- (2) North 54 degrees 21 minutes 44 seconds West a distance of 87.09 feet to a point and
- (3) North 55 degrees 57 minutes 29 seconds West a distance of 56.97 feet to a mag nail set;

Thence leaving center of the traveled portion of said road and with a new line through the Grantor's land the following five courses:

- (1) North 34 degrees 08 minutes 09 seconds East a distance of 49.84 feet to a 5/8" X 30" iron pin with a 1 1/4" plastic identification cap stamped "Seymour & Associates" set;
- (2) North 18 degrees 59 minutes 40 seconds West a distance of 50.00 feet to a 5/8" X 30" iron pin with a 1 1/4" plastic identification cap stamped "Seymour & Associates" set;
- (3) North 08 degrees 45 minutes 51 seconds East a distance of 143.59 feet to a 5/8" X 30" iron pin with a 1 1/4" plastic identification cap stamped "Seymour & Associates" set;
- (4) North 25 degrees 06 minutes 40 seconds West a distance of 317.95 feet to a 5/8" X 30" iron pin with a 1 1/4" plastic identification cap stamped "Seymour & Associates" set and
- (5) North 90 degrees 00 minutes 00 seconds East a distance of 180.33 feet to a 5/8" X 30" iron pin with a 1 1/4" plastic identification cap stamped "Seymour & Associates" set on the Grantor's East line;

Thence along the Grantor's East line, South 05 degrees 31 minutes 20 seconds West a distance of 190.56 feet to a 5/8" X 30" iron pin with a 1 1/4" plastic identification cap stamped "Seymour & Associates" set;

Thence along the Grantor's South line South 83 degrees 44 minutes 32 seconds East a distance of 116.00 feet to the point of beginning containing 1.7774 acres, more or less, and subject to the right-of-way of State Route 328 and all easements of record.

The above described tract has included with it and is subject to a 30 foot wide ingress/egress easement, for the benefit of said tract, their heirs and assigns, and to be jointly used with a 0.5243 acre tract and a 2.4047 acre tract to the North and a 6.5055 acre tract to the West side of the described 1.7774 acre tract, the centerline being more particularly described as follows:

Beginning at a point on the centerline of the traveled portion of State Route 328 from which the Southwest corner of said 1.7774 acre tract bears North 55 degrees 57 minutes 29 seconds West a distance of 47.38 feet;

Thence along the center of said easement the following four courses:

- (1) North 12 degrees 41 minutes 25 seconds East a distance of 49.88 feet to a point;
- (2) South 82 degrees 37 minutes 08 seconds East a distance of 87.13 feet to a point;
- (3) with a curve to the left having a delta of 83 degrees 37 minutes 51 seconds, a radius of 86.00 feet and a chord of which bears North 35 degrees 04 minutes 51 seconds East a distance of 114.68 feet to a point and
- (4) North 05 degrees 37 minutes 01 seconds West a distance of 362.26 feet to a point on the North line of the 0.5243 acre tract and the termination of said easement.

All 5/8" X 30" iron pins with 1 1/4" plastic identification caps set are stamped "Seymour & Associates".

The bearings used in the above described tract were based on monumentation found on the West line of Southeast quarter of Section 26 as bearing, North 05 degrees 31 minutes 20 seconds East and are for the determination of angles only.

The above described tract was surveyed by George F. Seymour, Ohio Professional Surveyor No. 6044, in September of 2004.

George F. Seymour, A.S. 6044

GEORGE F. SEYMOUR S-6044

**CO/STERE! CONTAINED TO STANDARD SURFINITION OF SURFIN

Date 04

Approved - Matnematically Hocking County Engineer's Office

BY WB DATE 09-23-04

CONDITIONAL APPROVAL/ TRANSFER Not to be used as separate building site or transferred as an independent parcel in the future without Planning Commission and/or Health Department approval

EXHIBIT "A" 6.5055 ACRE TRACT

D. V. 116

Being a part of the tract of land that is now or formerly in the name of Dovel and Annie Bush, as recorded in Official Record 166 at page 454, Hocking County Recorder's Office, said tract being situated in the Southwest quarter of Section 26, T13N, R16W, Green Township, Hocking County, State of Ohio, and being more particularly described as follows:

Beginning at a 5/8" X 30" iron pin with a 1 1/4" plastic identification cap stamped "Seymour & Associates" set on the Grantor's North line from which a stone found on the Northwest corner of the Southeast quarter of Section 26 bears South 83 degrees 44 minutes 32 seconds East a distance of 506.60 feet;

Thence with a new line through the Grantor's land the following five courses:

- (1) South 07 degrees 14 minutes 27 seconds East a distance of 955.42 feet to a 5/8" X 30" iron pin with a 1 1/4" plastic identification cap stamped "Seymour & Associates" set;
- (2) South 25 degrees 06 minutes 40 seconds East a distance of 317.95 feet to a 5/8" X 30" iron pin with a 1 1/4" plastic identification cap stamped "Seymour & Associates" set;
- (3) South 08 degrees 45 minutes 51 seconds West a distance of 143.59 feet to a 5/8" X 30" iron pin with a 1 1/4" plastic identification cap stamped "Seymour & Associates" set;
- (4) South 18 degrees 59 minutes 40 seconds East a distance of 50 00 feet to a 5/8" X 30" iron pin with a 1 1/4" plastic identification cap stamped "Seymour & Associates" set and
- (5) South 34 degrees 08 minutes 09 seconds West a distance of 49 84 feet to a mag nail set in the center of the traveled portion of State Route 328;

Thence along the center of the traveled portion of said road North 55 degrees 57 minutes 29 seconds West a distance of 100.00 feet to a point;

Thence leaving the center of the traveled portion of said road and along the East r/w of the C. & O. Railroad and the Grantor's West line the following two courses:

- (1) North 18 degrees 59 minutes 40 seconds West, passing a 5/8" X 30" iron pin with a 1 1/4" plastic identification cap stamped "Seymour & Associates" set at 40.00 feet, going a total distance of 750.97 feet to a 5/8" X 30" iron pin with a 1 1/4" plastic identification cap stamped "Seymour & Associates" set and
- (2) with a curve to the right having a delta of 15 degrees 32 minutes 34 seconds, a radius of 2742.53 feet and a chord of which bears North 11 degrees 13 minutes 56 seconds West a distance of 741.70 feet to a 5/8" X 30" iron pin with a 1 1/4" plastic identification cap stamped "Seymour & Associates" found on the Grantor's Southwest corner;

Thence along the Grantor's North line South 83 degrees 44 minutes 32 seconds East, passing a 5/8" X 30" iron pin with a 1 1/4" plastic identification cap stamped "Seymour & Associates" set at 101.47 feet, going a total distance of 251.47 feet to the point of beginning containing 6.5055 acres, more or less, and subject to the right-of-way of State Route 328 and all easements of record.

The above described tract has included with it and is subject to a 30 foot wide ingress/egress easement, for the benefit of said tract, their heirs and assigns, and to be jointly used with a 1.7774 acre tract, a 0.5243 acre tract and a 2.4047 acre tract to the East side of the described 6.5055 acre tract, the centerline being more particularly described as follows:

Beginning at a point on the centerline of the traveled portion of State Route 328 from which the Southeast corner of said 6.5055 acre tract bears South 55 degrees 57 minutes 29 seconds East a distance of 47.38 feet;

Thence along the center of said easement the following two courses:

- (1) North 12 degrees 41 minutes 25 seconds East a distance of 49.88 feet to a point and
- (2) South 82 degrees 37 minutes 08 seconds East a distance of 47.09 feet to a point on the East line of said 6.5055 acre tract.

All 5/8" X 30" iron pins with 1 1/4" plastic identification caps set are stamped "Seymour & Associates".

Seymour & Associates 830 W. Hunter St. Logan, Ohio 43138 (740) 385-4349 The above described tract was surveyed by George F. Seymour, Ohio Professional Surveyor No. 6044, in September of 2004.

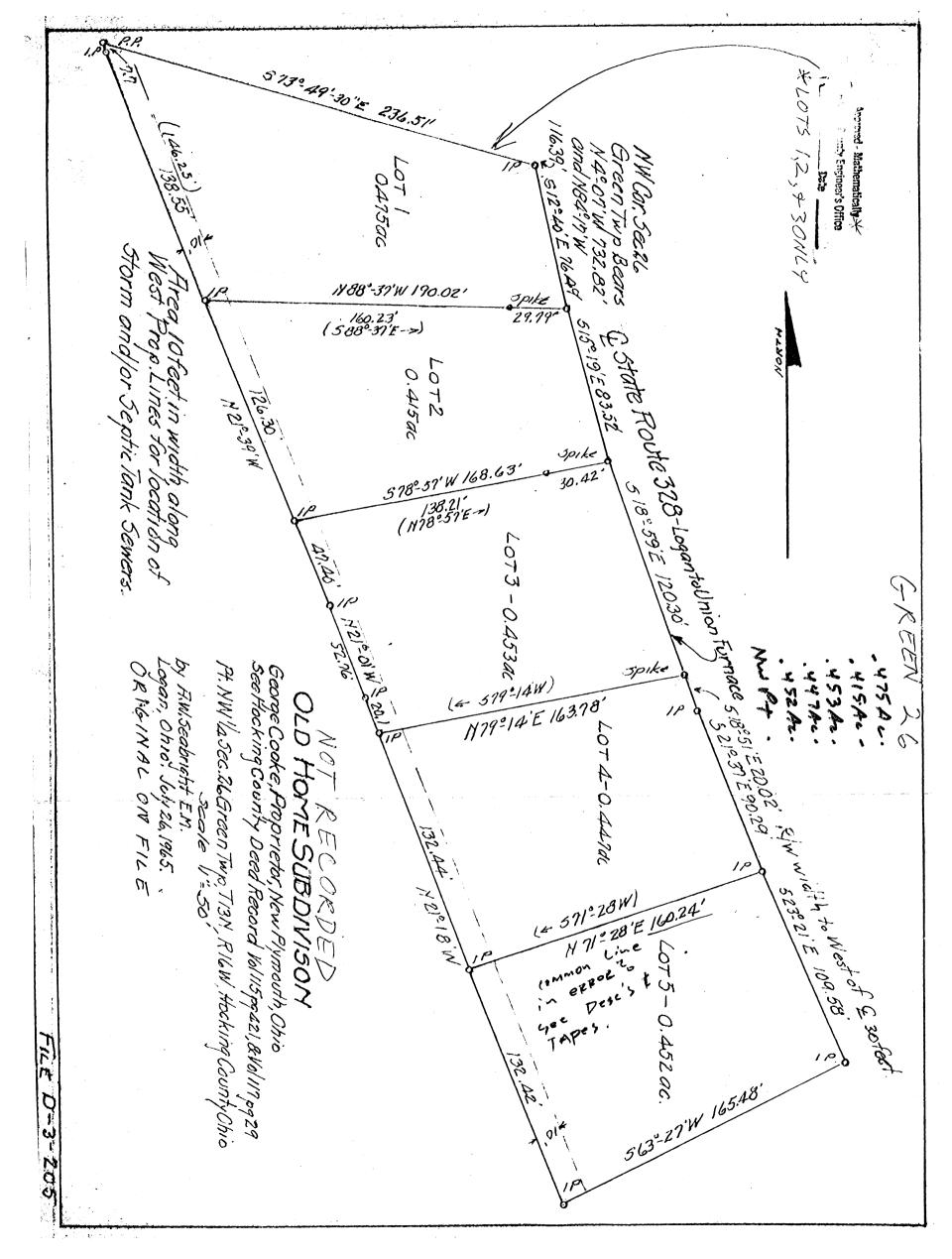


George F. Seymour, P.S. 6044

Sept 22 04 Date

Approved - Mathematically Hocking County Engineer's Office

BY <u>WB</u> DATE <u>09-23-04</u>



OLD HOME SUBDIVISION Lot 1 Pt. NW14 Sec. 26, Green George Cooke

Being a part of the Northwest quarter, Section 26, Green Township, Tl3N, R16W, Hocking County and State of Chio, and beginning at an iron pin set in the center line of State Route 328 (Logan to Union Furnace), the northwest corner of said Section 26 bears, North 4 degrees - 07 minutes West 732.82 feet and North 84 degrees - 17 minutes West 116.39 feet; thence on the said center line of State Route 328, South 12 degrees - 40 minutes East 76.49 feet to a spike; thence leaving said State Route North 88 degrees -37 minutes West 190.02 feet and passing an iron pin at 29.79 feet, to an iron pin; thence North 21 degrees - 39 minutes West 146.25 feet to a power line pole and passing an iron pin at 138.55 feet; thence South 73 degrees - 49 minutes - 30 seconds East 236.51 feet to the place of beginning, containing 01475 Acres, more or less, and subject to the rights of the utility company and the public road, and setting apart a 10 ft. wide strip of land along the west property line for storm and/or septic tank sewers.

Approved -	 Mathematically
Hocking Coun	ty Engineer's office
Ву	Date

OLD HOME SUBDIVISION

Howard County in the subdivision of the subdivis

Being a part of the Northwest quarter of Section 26. Green Township, TI3N, R16W, Hocking County and State of Ohio, and beginning at a spike set in the center of State Route 328 (Logan to Union Furnace), the northwest corner of said Section 26 bears North 12 degrees - 40 minutes West 76.49 feet, North 4 degrees -07 minutes West 792.82 feet and North 84 degrees - 17 minutes West 116.39 feet; thence on said center line of State Route 328 South 15 degrees - 19 minutes East 83.52 feet to a spike; thence South 78 degrees - 57 minutes West 168.63 feet to an iron pin and passing an iron pin at 30.42 feet; thence North 21 degrees - 39 minutes West 126.30 feet to an iron pin; thence South 88 degrees -37 minutes East 190.02 feet to the place of beginning and passing an iron pin at 160.23 feet, containing 0.415 Acres, more or less, and subject to the rights of the public highway and utility company, and setting apart a 10 ft. wide strip of land along the west property line for storm and/or septic tank sewers.

DEED OF CORRECTION This Desc. matches plate Also matches Desc.

For George R. Carter and Joyce Carter on Levesse Side

Parcel of Land conveyed by deed recorded in Vol. 140, Page 407

Hocking County Recorder's Office Also, No other Desc. Found

Being a Deed of Correction for a parcel of land conveyed to George R.

Carter and Joyce Carter by deed recorded in Volume 140, Page 407, Hocking

County Recorder's Office and relates to Lot 3, Old Home Subdivision originally

conveyed in Volume 122, Page 398, to which said deed recorded in Volume 140,

Page 407, specifically refers:

Following the description given in said Volume 122, Page 398:

Being a part of the Northwest Quarter of Section 26, Green Township, T13N, R16W, Hocking County and State of Ohio, and beginning at a spike set in the center line of State Route 328 (Logan to Union Furnace), the northwest corner of said Section 26 bears, North 15 degrees - 19 minutes West 83.52 feet, North 12 degrees - 40 minutes West 76.49 feet, North 4 degrees -07 minutes West 732.82 feet, and North 84 degrees - 17 minutes West 116.39 feet; thence on said center line of State Route 328, South 18 degrees - 59 minutes East 120.30 feet; thence leaving said State Route 328, South 79 degrees - 14 minutes West 163.78 feet to an iron pin; thence North 21 degrees -18 minutes West 20.1 feet to an iron pin; thence North 21 degrees - 01 minutes West 52.76 feet to an iron pin; thence North 21 degrees - 39 minutes West 47.40 feet to an iron pin; thence (the course herein correcting the original course of said deed recorded in Volume 122, Page 398) North 78 degrees - 57 minutes East 168.63 feet to the place of beginning and passing an iron pin at 138.21 feet, containing 0.453 Acres, more or less, but subject to the rights of the public highway and utility company and setting apart a 10 ft. wide strip of land along the west property line for storm and/or septic tank sewers.

This parcel of land was check surveyed by Albert W. Seabright, P.E.,

Approved - Mathematically

July 26, 1965.

Hocking County Engineer's office

By Date

Green 26

DEED OF CORRECTION

This Desc. matches plate

DEED OF CORRECTION

Also matches plate

For Deed recorded in Volume 122, Page 398

Be vente 4:DE.

No other Desc. Found

Prepared for George Carter who owns Lots 3 & 4, Vol. 140, Page 407

Being a Deed of Correction for a parcel of land known as Lot 3, Old Home Subdivision originally conveyed in Volume 122, Page 398, Hocking County Recorder's Office and following the metes and bounds given in said Volume 122, Page 398, for said Lot 3 as follows:

Being a part of the Northwest Quarter of Section 26, Green Township, T13N, R16W, Hocking County and State of Ohio, and beginning at a spike set in the center line of State Route 328 (Logan to Union Furnace), the Northwest corner of said Section 26 bears North 15 degrees - 19 minutes West 83.52 feet, North 12 degrees - 40 minutes West 76.49 feet, North 4 degrees - 07 minutes West 732.82 feet, and North 84 degrees - 17 minutes West 116.39 feet; thence on said center line of State Route 328, South 18 degrees - 59 minutes East 120.30 feet; thence leaving said State Route 328, South 79 degrees - 14 minutes West 163.78 feet to an iron pin; thence North 21 degrees - 18 minutes West 20.1 feet to an iron pin; thence North 21 degrees - 01 minutes West 52.76 feet to an iron pin; thence North 21 degrees - 39 minutes West 47.40 feet to an iron pin; thence North 78 degrees - 57 minutes East 168.63 feet to the place of beginning and passing an iron pin at 138.21 feet, containing 0.453 acres, more or less, but subject to the rights of the public highway and utility company and setting apart a 10 ft. wide strip of land along the west property line for a storm sewer and/or septic tank sewers.

This parcel of land was check surveyed by Albert W. Seabright, P.E. July 26

Approved - Mathematically

Hocking County Engineer's office

By_____Date____

OLD HOME SUBDIVISION Lot 4 Pt. NW Sec. 26, Green George Cooke

Being a part of the northwest quarter of Section 26, Green Township, T13N, R16W, Hocking County and State of Ohio, and beginning at a spike set in the center line of State Route 328, the northwest quarter of said Section 26 bears, North 18 degrees - 59 minutes West 120.30 feet. North 15 degrees - 19 minutes West 83.52 feet. North 12 degrees - 40 minutes West 76.49 feet, North 4 degrees - 07 minutes West 732.82 feet, and North 84 degrees - 17 minutes West 116.39 feet: thence on the said center line of State Route 328, South 18 degrees - 51 minutes East 20.02 feet to an iron pin: thence South 21 degrees - 37 minutes East 90.29 feet to an iron pin; thence leaving said State Route 328, South 71 degrees - 28 minutes West 160.24 feet to an iron pin; thence North 21 degrees - 18 minutes West 132.44 feet to an iron pin; thence North 79 degrees - 14 minutes East 163.78 feet to the place of beginning, containing 0.447 Acres, more or less, but subject to the rights of the public highway and the utility company, and setting apart a 10 ft. wide strip of land along the west property line for storm and/or septic tank sewers.

* may be common line in exert. See Lot 5

004 • 006 0 • 000 0 • 000 0 • 000 • 000 • 60 004 • W - R A • 000 C • R B - R • • 00 - R O • 00 W A C A 4 @OU • W@QV-V40W • OOOO • • OOOOO-W @@OOO • CA 5 m 2 9-• • 0 0 0 0 • • \circ M • N 4 0 M C- -101 121 • 15\ \bigcirc $-\circ\circ\bullet\bullet\circ\circ$ ω Ó١ • 12 C (1) (1) •

ı

OLD HOME SUBDIVISION Lot 5 Pt. NW4 Section 26, Green George Cooke

Being a part of the northwest quarter of Section 26, Green Township, T13N, R16W, Hocking County and State of Ohio, and beginning at an iron pin set in the center line of State Route 328 (Logan to Union Furnace), the northwest corner of said Section 26 bears North 21 degrees - 37 minutes West 90.29 feet, North 18 degrees - 51 minutes West 20.02 feet, North 18 degrees - 59 minutes West 120.30 feet, North 15 degrees - 19 minutes West 83.52 feet, North 12 degrees - 40 minutes West 76.49 feet, North 4 degrees -07 minutes West 732.82 feet, and North 84 degrees - 17 minutes West 116.39 feet; thence on the said center line of State Route 328, South 23 degrees - 21 minutes East 109.59 feet to an iron pin; thence leaving said center line, South 63 degrees - 27 minutes West 165.48 feet to an iron pin; thence North 21 degrees - 18 minutes West 132.42 feet to an iron pin; thence North 71 degrees - 28 minutes East 160.24 feet to the place of beginning, containing 0.452 Acres, more or less, but subject to the rights of the public highway and the utility company, and setting apart a 10 ft. wide strip of land along the west property line for storm and/or septic tank sewers.

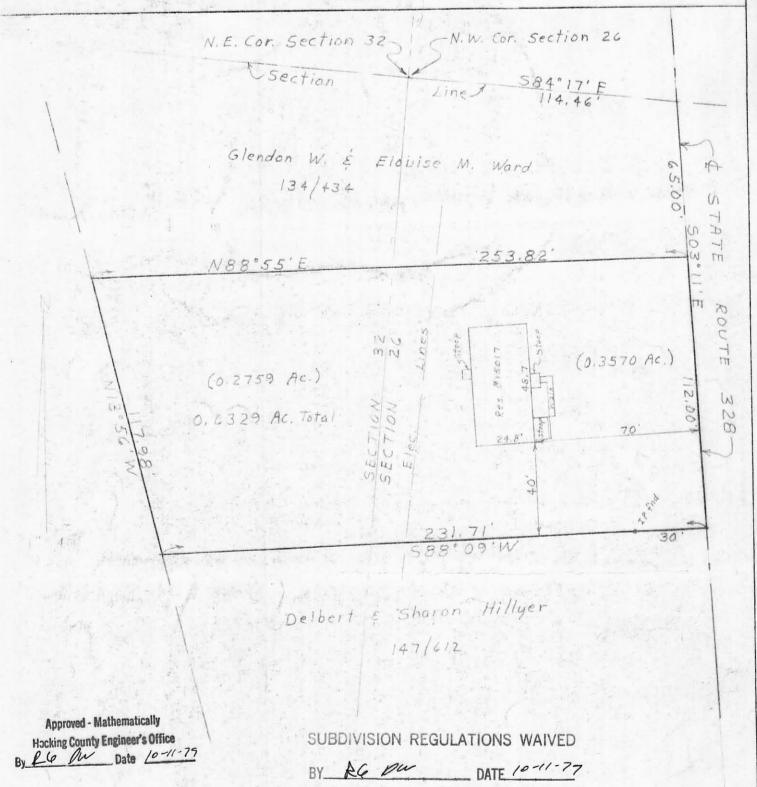
* may be common line in exect. See Lot 4

000 • 0004 • WUWW • • 000000 • 0.0 W - WOW • • 4 CO CO -7 . ► ○ ○ ○ S \circ • B B B B B • • D D 0 4 44 C 0 8 15 C 00 ov oom m

3

CORCEN 2

Jerry L. Gamble REGISTERED SURVEYOR 1245 Blue Avenue Zanesville, Ohio



Mortgage Survey

of
Premises at 15017 St. Rt. 328, Logan, Ohio
Being part of Sections 26 & 32, Twp.13, R.16
Green Township, Hocking County, Ohio

Deed Reference: Vol. 139, Page 422

Buyers: Douglas L. and Deborah Ann Enderle

I hereby certify that the foregoing plat was prepared from an actual survey of the premises; that the same shows the location of the boundaries and all improvements thereon; that the dimensions of the improvements and the location thereof with respect to the boundaries are shown; that there are no encroachments by improvements appurtenant to the adjoining premises upon subject premises, nor from subject premises unless shown on the plat; and that any easements apparent from a visual inspection are delineated thereon. Iron pins are not set unless shown. For mortgage loan and title insurance purposes only.

DATE: 10/9/79

Jerry Lee Gamble, Registered Surveyor
No. 5737

Situated in the Country of Hocking, in the State of Oldier, and in the Township of Meen, and bounded and described as follows:

Situated in Lections 26 and 32, Township 13 North, Range 16 West, and described as follows:

Commencing for reference at the Northwest corner of Section 26 and the Northeast corner of Section 32; thems South 84 clegres 17 minutes East along the north line of Section 26, a distance of 114, 46 feet to the centerline of State Route 328; them South 03 degrees 11 minutes East with said centraline 65,00 feet to the True Class of Beginning of the premises herein intended to be conveyed;

there continuing South 03 degrees 11 minutes East with said centerline 112,00 feet; thener Allto leaving the Lighway South 88 degree 09 minutes West 231.71 feet, passing an iron pipe found at 30,00 feet; thems North 13 degrees 56 minutes blest 117,98 feet; thence North 88 degrees 55 minutes East 253,82 feet to the Time Clace of Beginning, containing 0,6329 acre, with 0, 3570 and being in Section 26 and 0,2759 aare being in Section 32.

This description proposed by Jerry Lea Manubl, Registered Leweyor No. 5737 on Actiber 9, 1979.

Approved - Mathematically
Hocking County Engineer's Office
By <u>L(pw</u> Date <u>10-11-79</u>

BY RG DW DATE 10-11-79

The second and the state of the second and the seco

ALBERT W. SEABRIGHT MINING ENGINEER

WW Cori 50026

The Place of Bagming Boars From NW Cor 584°-17 E 11639' 53°-30" 5 711.15"

S 20: 30'E 676.59 5 16-10W 23.76'

G Denton & Harley Glenn NW Quartor Sec 26 Green Twp Hocking County Oho

Donated, June 1982, by ALBERT W. SEABRIGHT, P.E., P.S. COUNTY ENGINEER 1949 - 1964

> Approved - Mathematically # Hocking County Engineer's office __Date_ with marked CORRECTION . N.72° 21'W

PLORENCE G. DENTON AND HARLEY GLENN Pt. NW1 Sec. 26, Green Township, Hocking County, Ohio

Being a part of the Northwest Quarter of Section 26, Green Township, Ti3N, R16W. Hocking County and State of Ohio, and further described as follows: Being in the northeast part of Tract No. 1, a 5.99 acre parcel, as recorded in Volume 107, Page 325, Hocking County Deed Record, and commencing at an iron pin on the east line of said 5.99 acre tract. South 16° - 10° West 23.76 feet from the iron pin marking the northeast corner of said 5.99 acre tract; thence on said east line of the 5.99 acre tract South 16° - 10° West 227.41 feet to an iron pin; thence North 172 - 21° West 226.25 feet to an iron pin; thence North 170 - 39° East 229.62 feet to an iron pin in a lane, and passing a 4½° steel post at 19.7 feet; thence along said lane S371° - 45° East 220.44 feet to the place of beginning and passing an iron pin at 164.03 feet, containing 1.1713 Acres, more or less.

The place of beginning for the tract of land above conveyed bears from the northwest corner of said Section 26, South 84° - 17' Hast 116.39 feet, South 3° - 30' Bast 711.15 feet, South 70° - 30' Bast 636.59 feet and South 16° - 10' West 23.76 feet.

approximately 630 feet in length and 50 feet in width, extending from the center line of the State Highway to the east line of the tract of land herein conveyed, and further described as follows: Being a part of Tracts 1 and 3, as recorded in said Volume 107, Page 325, and beginning at the iron pin marking the place of beginning for the 1.1713 acre tract of land herein conveyed; thence North 71° - 45° West 220.44 feet on the north line of said tract of land herein conveyed to an iron pin;

thence North 71° - 10° West 393.15 feet to the center line of said State
Highway; thence on said center line North 17° - 12° West 56.40 feet;
thence South 71° - 57° East 419.97 feet to a point in the fence row;
thence South 70° - 29° East 224.70 feet to a point; thence South 16° 10° West 46.57 feet to the place of beginning and passing the said iron
pin marking the northeast corner of said Tract No. 1 at 22.81 feet.

Approved - Mothemetically & Hecking County Engineer's office

By Data

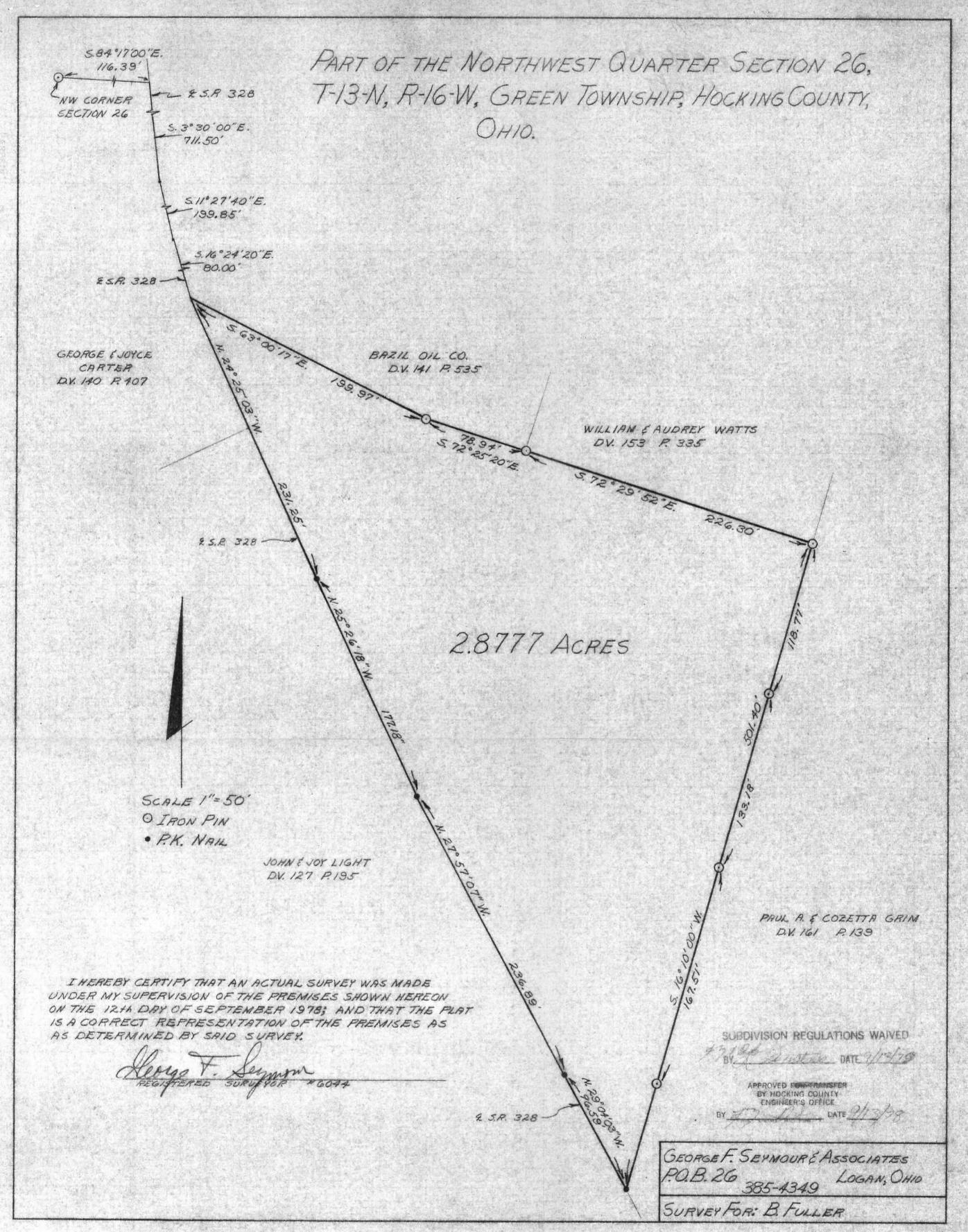
With Marked Correction

Opened find

N 72°21' W

(See Desc.)

Donated, June 1982, by ALBERT W. SEABRIGHT, P.E., P.S. COUNTY ENGINEER 1949 - 1984



Being a part of the northwest quarter of Section 26, Tl3N, R16W, Green Township, Hocking County, State of Ohio, and more particularly described as follows:

Beginning, for reference, at an iron pin found on the northwest corner of Section 26, T13N, P16W;

Thence with the north line of said section, South 84° 17' East a distance of 116.39 feet to a point in the center of State Route 328;

Thence leaving said section line, South 3° 30' East a distance of 711.50 feet to a point;

Thence South 11° 27' 40" East a distance of 199.85 feet to a point;
Thence South 16° 24' 20" East a distance of 80.00 feet to a point in
the center of State Foute 328 on the southwest corner of a 1.06 acre tract
as recorded in Deed Book 141 at page 535, Hocking County Recorder's
Office, said point being the principal place of beginning of the tract
herein described;

Thence with the south line of said 1.06 acre tract, South 63° 00° 17" East a distance of 199.97 feet to an iron pin found on the southeast corner of said 1.06 acre tract;

Thence with the south line of a .456 acre tract as recorded in Deed Book 141 at page 535, South 72° 25' 20" East a distance of 78.94 feet to an iron pin found on the southeast corner of said .456 acre tract:

Thence with the south line of a 1.17 acre tract as recorded in Deed Book 153 at page 335, South 72° 29' 52" East a distance of 226.30 feet to an iron bolt found on the southeast cormer of said 1.17 acre tract;

Thence with the east line of the grantor's tract, South 16° 10' West, passing through 5/8" iron pins set at 118.77 feet, 251.95 feet, and 419.46 feet, going a total distance of 501.40 feet to a P.K.nail set in the center of State Route 328;

Thence with the center of said road the following four courses:

- (1) North 29° 04' 03" West a distance of 96.59 feet to a P.K.nail,
- (2) North 27° 57' 07" West a distance of 236.89 feet to a P.K.nail,
- (3) North 25° 26! 18" West a distance of 177.18 feet to a P.K.nail, and
- (4) North 24° 25' 03" West a distance of 231.25 feet to the place of beginning, containing 2.8777 acres, more or less, subject to the right of way of State Route 328.


The above described tract was surveyed by George F. Seymour, Ohio Registered Surveyor No. 6044, September 12, 1978. SUBDIVISION REGULATIONS WAIVE

APTROVED TO THE TERM BY HOCKING COUNTY
ENGINEER'S OFFICE

Leonge F. Segoniale

Land DATE 9/13/

DATE 9/13/78



SEYMOUR & ASSOCIATES P.O.Box 624 Logan, Ohio 43138 614-385-2062

Description of Survey for Paul Grim

Being a part of the Northwest Quarter of Section 26, T13N, R16W, Green Township, Hocking County, State of Ohio, and more particularly described as follows:

Beginning at a stone found on the southeast corner of the northwest quarter of Sections 26, T13N,R16W;

Thence with the south line of said northwest quarter, North 83° 34' West a distance of 760.10 feet to a point on the east right of way line of the railroad from which a 5/8" iron pin with an identification cap set bears South 15° 26' 12" West a distance of 5.71 feet;

Thence leaving the south line of said northwest quarter and with the east line of the railroad with a curve to the right having a radius of 2742.53 feet with the chord bearing North 1° 50' 01" West a distance of 199.43 feet to a 5/8" iron pin with an identification cap set;

Thence continuing with the east line of the railroad, North 00° 15' East a distance of 1825.08 feet to a point from which a 5/8" iron pin with an identification cap set bears South 62° 28' 29" West a distance of 32.56 feet;

Thence leaving said east line, North 75° 53' 18" East a distance of 390.12 feet to a 5/8" iron pin with an identification cap set;

Thence North 79° 14' 55" East a distance of 267.85 feet to a 5/8" iron pin with an identification cap set;

Thence North 65° 29' 46" East a distance of 369.91 feet to a 5/8" iron pin with an identification cap set on the east line of the northwest quarter of Section 26;

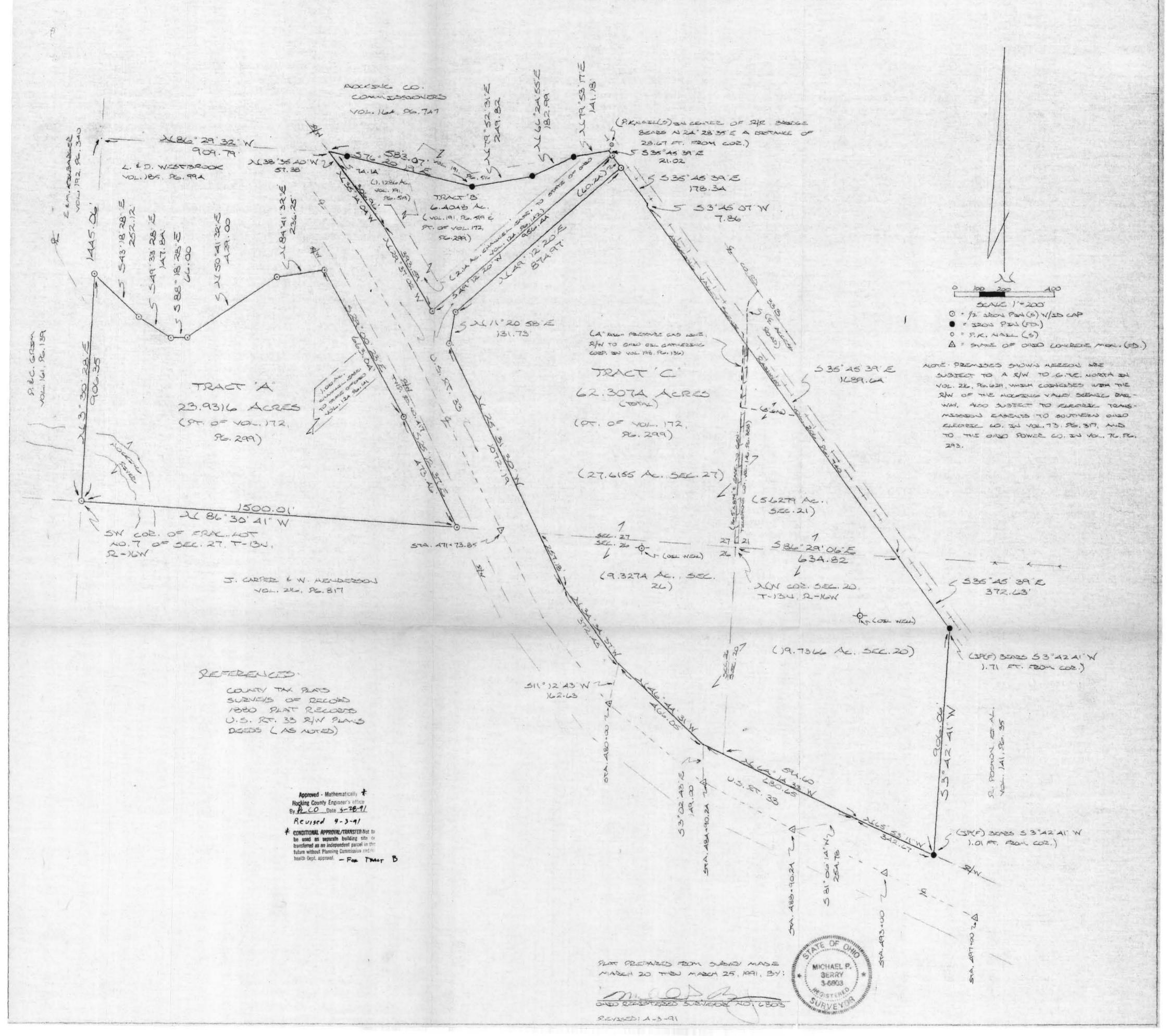
Thence with the east line of said northwest quarter, South 5° 19' 22" West a distance of 2418.49 feet the place of beginning, containing 43.4776 acres, more or less, subject to all easements of record. The bearings were derived from a previous survey.

The above described tract was surveyed by George F. Seymour, Ohio Registered Surveyor No. 6044, May 16, 1987.

CONDITIONAL APPROVAL/TRANSFER-Not to be used as separate building site or transferred as an independent parcel in the future without Planning Commission and/or health Dept. approval.

BEING A PART OF FRACLOS NO. 7, NO. 8, ENOUT OF SEC. 27, T-134, R-16W, PART OF FRACLAOTINO. 3 OF SEC. 21, T-134, R-16W, PART OF FRACLAOTINO. 3 OF SEC. 21, T-134, R-16W, PART OF THE NEYL OF SEC. 26, GREEN TWP., T-134, R-16W, HOCKING CO., ONTO

NOTE CITED BEACHUS ARE BASED ON THE BEARDUC STATE OF THE STATE OF OND CENTERLINE SURVEY PLAT OF SEC. 10.50 OF U.S. RT. NO. 33.



GREEN ZO

DESCRIPTION OF SURVEY FOR THE HOCKING CO. C.I.C.

6-4048AL. 23-9316AL. 2627

TRACT A:

Being a part of a tract of land last transferred in Vol. 172, Pg. 299, situated in Frac. Lot No. 7 of Sec. 27, Green Twp., T-13N, R-16W, Hocking Co., Ohio, and being more particularly described as follows:

Beginning at an iron pin set on the SW corner of said Frac. Lot No. 7 of Sec. 27; Thence with the west and north boundaries of said fractional lot the following six

- (6) courses:
- 1) N 3° 30' 28" E a distance of 906.35 ft. to an iron pin set;
- 2) S $43^{\circ}18'$ 28" E a distance of 252.12 ft, to an iron pin set;
- 3) S $49^{\circ}33'$ 28" E a distance of 147.84 ft. to an iron pin set;
- 4) S 88° 18' 28" E a distance of 66.00 ft, to an iron pin set;
- 5) N 50° 41' 32" E a distance of 429.00 ft. to an iron pin set;
- 6) N 84° 41' 32" E a distance of 236.25 ft, to an iron pin set on the westerly R/W line of Twp. Rd. No. 417;

Thence with said right-of-way line the following two (2) courses:

- 1) S 29° 00' 23'' E a distance of 663.04 ft. to an iron pin set;
- 2) S 25° 12' 37" E a distance of 473.46 ft. to an iron pin set on the south line of Sec. 27;

Thence, with said south line, N 86° 30' 41" W a distance of 1500.01 ft. to the place of beginning, containing 23.9316acres, more or less, and being subject to all valid easements.

Cited bearings are based on the bearing system of the State of Ohio centerline survey plat of Sec. 10.50 of U.S. Rt. No. 33.

All iron pins described as being set are $1/2"\ X\ 30"$ with an attached plastic identification cap.

The above description is the result of an actual survey made by Michael P. Berry, Ohio Registered Surveyor No. 6803, from March 20 to March 25, 1991.

Approved - Mathematically
Hocking County Engineer's office
By Property Date 3-28-91

Review 4 - 3 - 91

Michael P. Berry

000

DESCRIPTION OF SURVEY FOR THE HOCKING CO. C.I.C.

TRACT B:

Being a part of a tract of land last transferred in Vol. 172, Pg. 299 and all of a 1.1286 acre parcel described in Vol. 191, Pg. 519, Hocking Co. Deed Records, situated in Frac. Lots No. 7 and No. 8 of Sec. 27, Green Twp., T-13N, R-16W, Hocking Co., Ohio, and being more particularly described as follows:

Beginning at the northwesterly corner of said 1.1286 acre tract, said corner being referenced by the SW corner of Frac. Lot No. 7 which bears N 86° 29' 32" W a distance of 909.79 ft. and S 3° 30' 28" W a distance of 1445.06 ft.;

Thence with the north line of said 1.1286 acre tract and along the south line of a 0.9299 acre tract described in Vol. 191, Pg. 516, the following three (3) courses:

- 1) S 76° 20' 19" E, passing an iron pin found at 74.14 ft., going a total distance of 583.07 ft. to an iron pin found;
- 2) N 79° 52' 31" E a distance of 249.82 ft. to an iron pin found;
- 3) N 66° 24' 55" E a distance of 182.99 ft. to an iron pin found;

Thence N 79° 53' 17" E a distance of 141.18 ft. to a point on the westerly R/W line of the Hocking Valley Scenic Railway, said point being referenced by a P.K. nail set in the center of a railroad bridge which bears N 24° 28' 35" E a distance of 28.67 ft.;

Thence, with said railroad R/W line, S 35° 45' 39" ϵ a distance of 21.02 ft. to an iron pin set;

Thence with the right-of-way and limited access lines of U.S. Rt. 33 the following four (4) courses:

- 1) S 49° 12' 20" W a distance of 956.44 ft. to an iron pin set;
- 2) N 29° 37' 02" W a distance of 393.59 ft. to A POXYT;
- 3) N 35° 14' 04" W a distance of 306.96 ft. to a point;
- 4) N 38° 35' 40" W a distance of 57.38 ft. to the place of beginning, containing 6.4048 acres, more or less, and being subject to all valid easements.

Cited bearings are postow the bearing system of the State of Ohio centerline survey plat of Sec. 10.50 of U.S. Rt. No. 33.

All iron pins described as being set are $1/2"\ X\ 30"$ with an attached plastic identification cap.

The above description is the result of an actual survey made by Michael P. Berry, Ohio Registered Surveyor No. 6803, from March 20 to March 25, 1991.

Approved - Mathematically
Hocking County Engineer's office
By CO Date 3-289/
Revised 4-3-9/

CONDITIONAL APPROVAL/TRANSFER-Not to be used as separate building site or transferred as an independent parcel in the future without Planning Commission and/c. health Dept. approval.

Michael P. Berry

TRACT C:

Being a part of a tract of land last transferred in Vol. 172, Pg. 299, Hocking Co. Deed Records, situated in Frac. Lot No. 7 & 11 of Sec. 27, T-13N, R-16W, Frac. Lot No. 3 of Sec. 21, T-13N, R-16W, Frac. Lot No. 7 of Sec. 20, T-13N, R-16W, and in part of the NE½ of Sec. 26, Green Twp., T-13N, R-16W, Hocking Co., Ohio, and being more particularly described as follows:

Beginning for reference, at the section corner common to said sections 21, 20, 26, & 27;

Thence, with the north line of said Sec. 20, S 86° 29' 06" E a distance of 634.82 ft. to a point on the westerly right-of-way line of the Hocking Valley Scenic Railway, said point being the principal place of beginning for the tract herein described;

Thence, with said westerly R/W line, S 35° 45' 39" E a distance of 372.63 ft. to a point, said point being referenced by an iron pin found which bears S 3° 42' 41" W a distance of 1.71 ft.;

Thence S 3° 42' 41" W a distance of 906.06 ft. to a point on the easterly right-of-way and limited access line of U.S. Rt. 33, said point being referenced by an iron pin found which bears S 3° 42' 41" W a distance of 1.01 ft.;

Thence with said U.S. Rt. $33\ \text{R/W}$ line the following (7) courses:

- 1) N 65° 53' 11" W a distance of 342.67 ft. to a point, said point being referenced by a State of Ohio concrete monument at centerline station 488+90.24 which bears S 81° 06' 14" W a distance of 254.78 ft.;
- 2) N 64° 14' 33" W, passing the west line of Sec. 20 at 594.60 ft., going a total distance of 680.65 ft. to a point referenced by a State of Ohio concrete monument at centerline station 484+90.24 which bears S 3° 02' 43" E a distance of 149.00 ft.;
- 3) N 46^o 44' 31" W a distance of 466.05 ft. to a point from which a State of Ohio concrete monument at centerline station 480+00 bears S 11^o 12' 43" W a distance of 162.63 ft.;
- 4) N 34° 34' 37" W a distance of 372.45 ft. to a point;
- 5) N 25° 31' 30" W, passing a point on the north line of Sec. 26 at 257.18 ft., going a total distance of 1072.19 ft. to an iron pin set;
- 6) N 11° 20 $^{\circ}$ 58" E a distance of 131.73 ft. to an iron pin set;
- 7) N 49° 12' 20" E a distance of 874.97 ft. to an iron pin set on the westerly R/W line of said Hocking Valley Scenic Railway;

Thence with said westerly R/W line the following three (3) courses:


- 1) S 35° 45' 39" E a distance of 178.34 ft. to a point;
- 2) S 3° 45' 07" W a distance of 7.86 ft. to a point;
- 3) S 35° 45' 39" E a distance of 1689.64 ft. to the principal place of beginning,

containing 27.6155 acres in Sec. 27, 5.6279 acres in Sec. 21, 19.7366 acres in Sec. 20, and 9.3274 acres in Sec. 26, making a total of 62.3074 acres, more or less, and being subject to all valid easements.

Cited bearings are as on the bearing system of the State of Ohio centerline survey plat of Sec. 10.50 of U.S. Rt. No. 33.

All iron pins described as being set are $1/2"\ X\ 30"$ with an attached plastic identification cap.

The above description is the result of an actual survey made by Michael P. Berry, Ohio Registered Surveyor NO. 6803, from March 20 to March 25, 1991.



GREEN Z 6

Seymour-Shaw & Associates, Inc.

Consulting Engineers & Surveyors

WILLIAM R. SHAW, P.E., P.S. GEORGE F. SEYMOUR, P.S.

PHONE 614 - 385-4349 615 WALHONDING AVE. LOGAN, OHIO 43138

Description of Survey for Harry Howell

Being a part of the southwest quarter of Section 26, T13N, R16W, Green Township, Hocking County, State of Ohio, and more particularly described as follows:

Beginning, for reference, at a post found on the northwest corner of the southwest quarter of Section 26, T13N, R16N;

Thence with the west line of Section 26, South 6° 31' West a distance of 100.00 feet to a 5/8" iron pin with a 2" aluminum identification cap set on the southwest corner of a 2.2 acre tract as recorded in Deed Book 134 at page 617, Hocking County Recorder's Office:

Thence leaving the west line of said section and with the south line of said 2.2 acre tract, South 83° 34' East a distance of 781.64 feet to a 5/8" iron pin with a 2" aluminum identification cap set on the corner of said 2.2 acre tract said iron pin being the principal place of beginning of the tract herein described;

Thence continuing with the line of the 2.2 acre tract, North 6° 26' East a distance of 70.19 feet to a 5/8" iron pin found;

Thence continuing with the line of the 2.2 acre tract, South 83° 34' East a distance of 593.74 feet to a point in the center of State Route 328;

Thence with the center of said road, South 13° 52' 55" East a distance of 74.85 feet to a point;

Thence leaving the center of said road, North 83° 34' West, passing through a 5/8" iron pin with a 2" aluminum identification cap set at 40.00 feet, going a total distance of 619.72 feet to the principal place of beginning, containing .9776 acre, more or less, subject to the right of way of State Route 328.

The above described tract was surveyed by George F. Seymour, Ohio Pegistered Surveyor No. 6044, November 14, 1980.

Leong F. Seymon

Approved - Mathematically Hocking County Engineer's Office 8 W. 74, 121 Date 12-10-80

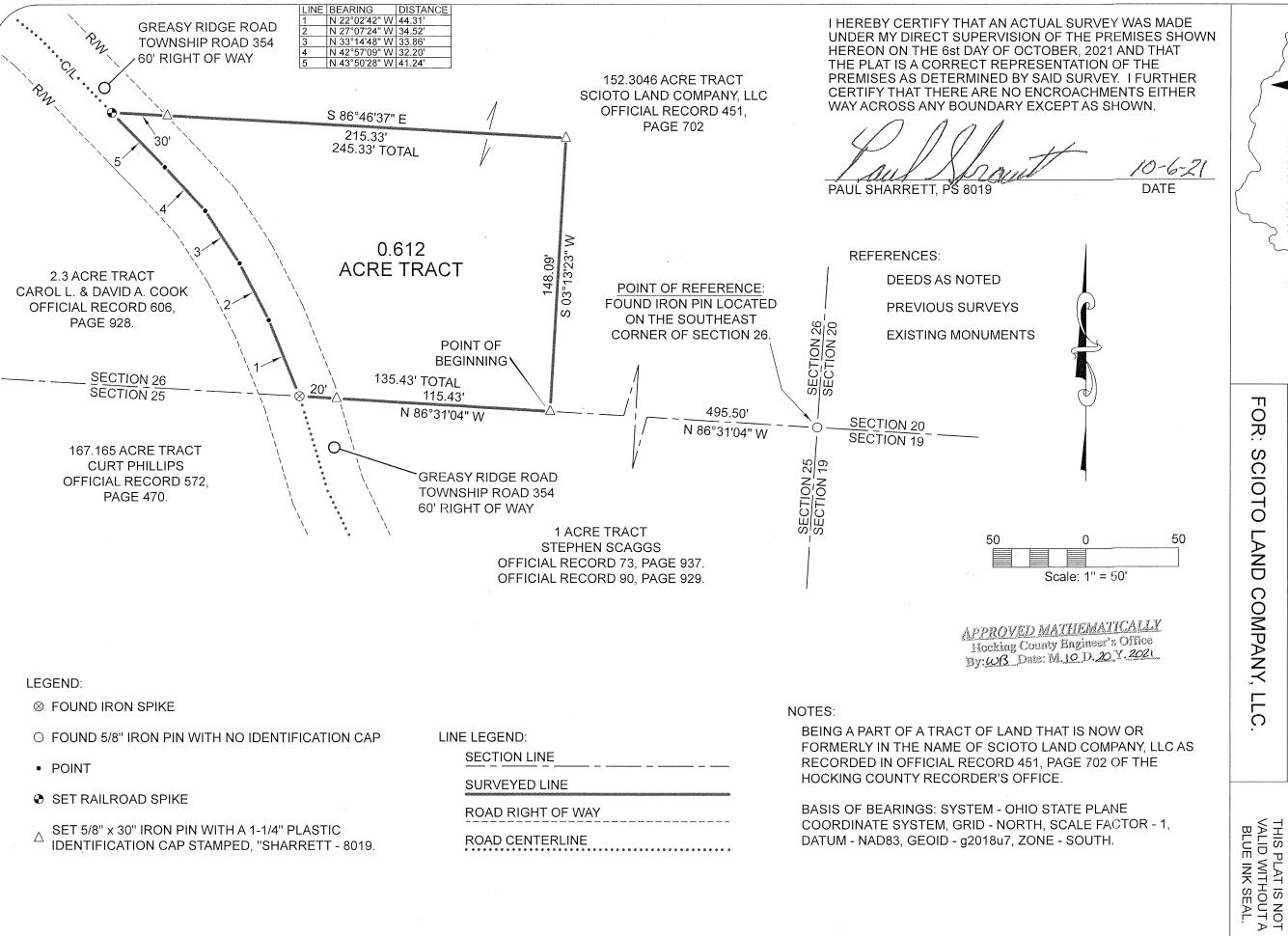
SUBDIVISION REGULATIONS WAIVED *

DATE 12-10-80

NOT TO BE USED AS A SEPERATE BUILDING

SITE OR TRANSFERRED AS AN INDEPENDENT PARCEL

IN THE FUTURE,



SURVEYING, INC.

740-775-3548

1-800-848-3548

PAUL SHARREIT
PROFESSIONAL SURVEYOR
8729 S.R. 138
CLARKSBURG, OHIO 43115

CONSTRUCTION

SITUATED IN OF THE GRE TOWNSHIP EN TOWNSHIP, 13 NORTH, RANGE SOUTHEAST 유 **SECTION 26** SOUTHEAS HOCKING QUARTE QUARTE COUNTY တ **%**E D

Z

THIS PLAT IS NOT VALID WITHOUT A

FILENAME:

HO2114-01.DWG

유

OHO

EXHIBIT "A" (0.612 ACRE TRACT)

Being a part of a tract of land that is now or formerly in the name of Scioto Land Company, LLC. as recorded in Official Record 451, Page 702 of the Hocking County Recorder's Office, said tract being situated in the southeast quarter of the southeast quarter of Section 26, Township 13 North, Range 16 West, Green Township, Hocking County, State of Ohio and being more particularly described as follows:

Beginning for reference on a found 5/8" iron pin located on the southeast corner of Section 26;

Thence along the south line of Section 26, North 86° 31' 04" West a distance of 495.50 feet to a 5/8" iron pin with a 1-1/4" plastic identification cap set being the **principal place of beginning** of the tract herein described;

Thence continuing along the south line of Section 26, North 86° 31' 04" West, passing a 5/8" iron pin with a 1-1/4" plastic identification cap set at 115.43 feet, going a total distance of 135.43 feet to an iron spike found in the center of Greasy Ridge Road (Township Road 354 / 60' Right-Of-Way);

Thence leaving the south line of Section 26 and along the center of Greasy Ridge Road the following five (5) courses:

- 1. North 22° 02' 42" West a distance of 44.31 feet to a point,
- 2. North 27° 07' 24" West a distance of 34.52 feet to a point,
- 3. North 33° 14' 48" West a distance of 33.86 feet to a point,
- 4. North 42° 57' 09" West a distance of 32.20 feet to a point, and;
- 5. North 43° 50' 28" West a distance of 41.24 feet to a railroad spike set;

Thence leaving the center of Greasy Ridge Road and with a line through the grantor's property the following two (2) courses:

- South 86° 46' 37" East, passing a 5/8" iron pin with a 1-1/4" plastic identification cap set at 30.00 feet, going a total distance of 245.33 feet to a 5/8" iron pin with a 1-1/4" plastic identification cap set, and;
- 2. South 03° 13' 23" West a distance of 148.09 feet to the **principal place of beginning**, containing **0.612 acre** more or less and being subject to the right of way of Greasy Ridge Road (Township Road 354 Right-Of-Way) and all other legal easements of record.

All iron pin set being $5/8" \times 30"$ with a 1-1/4" plastic identification cap stamped "SHARRETT 8019".

Basis of Bearings: System – Ohio State Plane Coordinate System, Grid – North, Scale Factor – 1, Datum – NAD83, GEOID – g2018u7, Zone – South.

The above described tract was surveyed by Paul R. Sharrett, Ohio Professional Surveyor No. 8019, October 6, 2021 [HO2114].

Paul Sharrett PS 8019

Date

APPROVED MATHEMATICALLY
Hocking County Engineer's Office
By: WB Date: M. 10 D.20 Y. 202 (

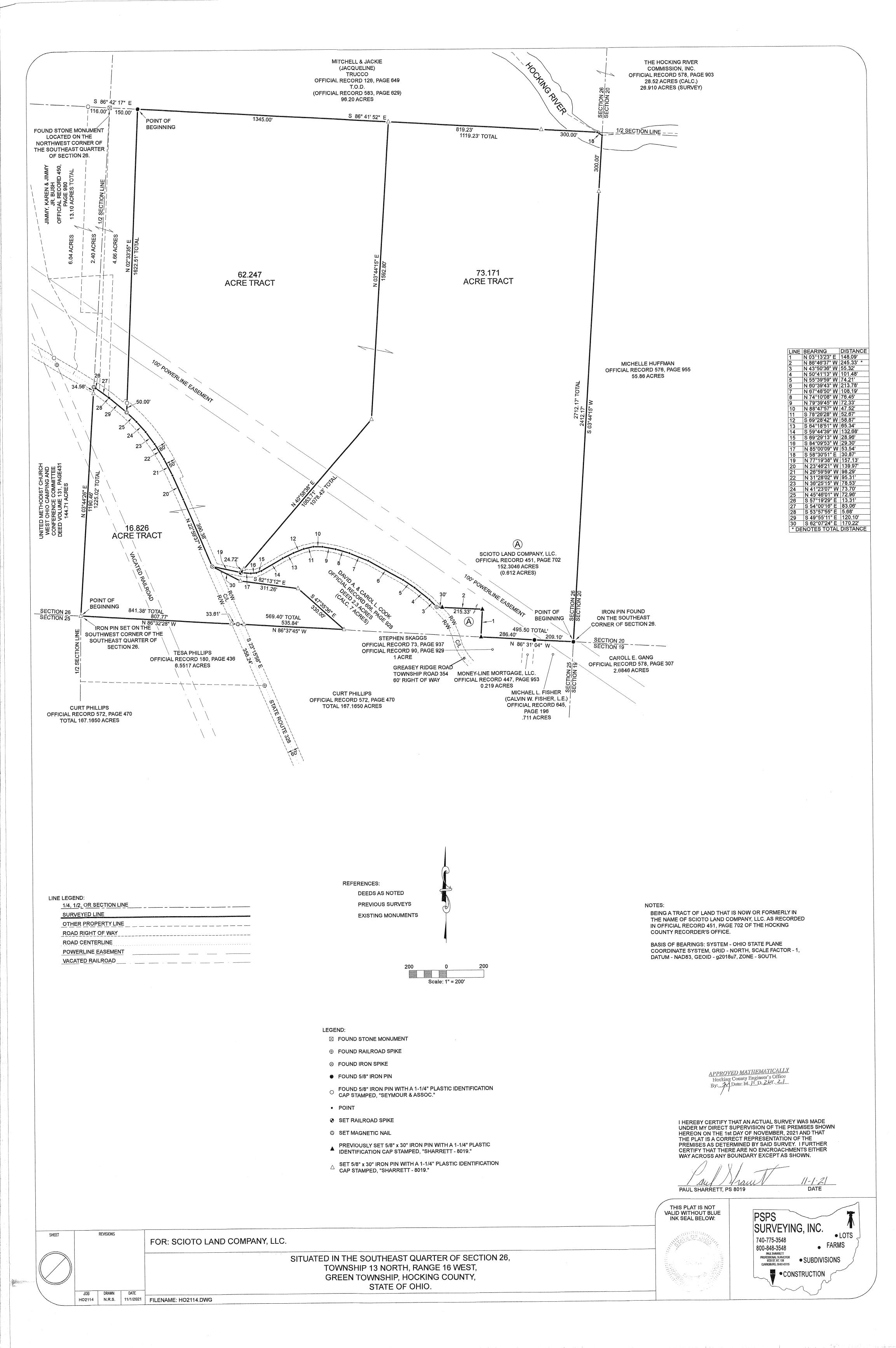


EXHIBIT "A" (16.826 ACRE TRACT)

Being a part of a tract of land that is now or formerly in the name of Scioto Land Company, LLC. as recorded in Official Record 451, Page 702 of the Hocking County Recorder's Office, said tract being situated in the southeast quarter of Section 26, Township 13 North, Range 16 West, Green Township, Hocking County, State of Ohio and being more particularly described as follows:

Beginning on a set 5/8" iron pin with a 1-1/4" plastic identification cap located on the southwest corner of the southeast quarter of Section 26;

Thence along the west line of the southeast quarter of Section 26, North 03° 44' 26" East, passing a 5/8" iron pin with a 1-1/4" plastic identification cap set at 1190.46 feet, going a total distance of 1225.02 feet to a magnetic nail set in the center of State Route 328;

Thence leaving the west line of the southeast quarter of Section 26 and along the center of State Route 328 the following eleven (11) courses:

- 1. South 57° 19' 29" East a distance of 13.31 feet to a point,
- 2. South 54° 00' 16" East a distance of 83.06 feet to a point,
- 3. South 53° 57' 55" East a distance of 5.68 feet to a point,
- 4. South 49° 55' 11" East a distance of 120.10 feet to a magnetic nail set,
- 5. South 45° 46' 01" East a distance of 72.96 feet to a point,
- 6. South 41° 23' 07" East a distance of 73.70 feet to a point,
- 7. South 36° 25' 15" East a distance of 78.53 feet to a point,
- 8. South 31° 28' 02" East a distance of 95.31 feet to a point,
- 9. South 26° 59' 59" East a distance of 98.29 feet to a point,
- 10. South 23° 46' 21" East a distance of 139.97 feet to a point, and;
- 11. South 22° 59' 37" East a distance of 390.38 feet to an iron spike found at the intersection of the centerline of Greasey Ridge Road (Township Road 354 / 60' right of way) and State Route 328, said iron spike also being the westerly corner of a 2.3 acre tract (Official Record 606, Page 928);

Thence leaving the intersection of the centerline of Greasey Ridge Road, State Route 328 and along the property line of the 2.3 acre tract the following three (3) courses:

- 1. South 62° 07' 24" East a distance of 170.22 feet to a 5/8" iron pin with a 1-1/4" plastic identification cap set,
- 2. South 82° 13' 12" East a distance of 311.26 feet to a 5/8" iron pin with a 1-1/4" plastic identification cap set, and;
- 3. South 47° 35' 36" East a distance of 330.00 feet to a 5/8" iron pin with a 1-1/4" plastic identification cap set on the south line of Section 26;

Thence along the south line of Section 26, North 86° 37' 45" West, passing a 5/8" iron pin with a 1-1/4" plastic identification cap set at 535.84 feet, going a total distance of 569.40 feet to a magnetic nail set in the center of State Route 328;

EXHIBIT "A"

Thence leaving the center of State Route 328 and continuing along the south line of Section 26, North 86° 32' 28" West, passing a 5/8" iron pin with a 1-1/4" plastic identification cap set at 33.61 feet, going a total distance of 841.38 feet to the **place of beginning**, containing **16.826 acres** more or less and being subject to the right of way of State Route 328 and all other legal easements of record.

All iron pin set being $5/8" \times 30"$ with a 1-1/4" plastic identification cap stamped "SHARRETT 8019".

Basis of Bearings: System – Ohio State Plane Coordinate System, Grid – North, Scale Factor – 1, Datum – NAD83, GEOID – g2018u7, Zone – South.

The above described tract was surveyed by Paul R. Sharrett, Ohio Professional Surveyor No. 8019, November 1, 2021 [HO2114].

Paul Sharrett, P.S. 8019

Date

APPROVED MATHEMATICALLY

Hocking County Engineer's Office

By: 4 Date: M.// D.ZCY.Z1

EXHIBIT "A" (73.171 ACRE TRACT)

Being a part of a tract of land that is now or formerly in the name of Scioto Land Company, LLC. as recorded in Official Record 451, Page 702 of the Hocking County Recorder's Office, said tract being situated in the southeast quarter of Section 26, Township 13 North, Range 16 West, Green Township, Hocking County, State of Ohio and being more particularly described as follows:

Beginning on a found 5/8" iron pin located on the southeast corner of Section 26;

Thence along the south line of Section 26, North 86° 31' 04" West, passing a 5/8" iron pin found at 209.10 feet, going a total distance of 495.50 feet to a 5/8" iron pin with a 1-1/4" plastic identification cap previously set stamped "SHARRETT 8019";

Thence leaving the south line of Section 26 and with a line through the grantor's property the following two (2) courses:

- 1. North 03° 13' 23" East a distance of 148.09 feet to a 5/8" iron pin with a 1-1/4" plastic identification cap previously set stamped "SHARRETT 8019", and;
- 2. North 86° 46' 37" West, passing a 5/8" iron pin with a 1-1/4" plastic identification cap previously set stamped "SHARRETT 8019" at 215.33 feet, going a total distance of 245.33 feet to a railroad spike found in the center of *Greasey Ridge Road (Township Road 354 / 60' right of way);*

Thence along the center of Greasey Ridge Road the following fifteen (15) courses:

- 1. North 43° 50' 36" West a distance of 55.32 feet to a point,
- 2. North 50' 41" 13" West a distance of 101.48 feet to a point,
- 3. North 55° 39' 59" West a distancer of 74.21 feet to a point,
- 4. North 60° 39' 43" West a distance of 213.78 feet to a point,
- 5. North 67° 48' 50" West a distance of 108.19 feet to a point,
- 6. North 74° 10' 08" West a distance of 76.45 feet to a point,
- 7. North 79° 39' 45" West a distance of 72.33 feet to a point,
- 8. North 88° 47' 57" West a distance of 47.52 feet to a point,
- 9. South 78° 26' 28" West a distance of 52.67 feet to a point,
- 10. South 69° 28' 42" West a distance of 58.87 feet to a point,
- 11. South 64° 18' 51" West a distance of 65.34 feet to a point, 12. South 59° 44' 39" West a distance of 132.68 feet to a point,
- 13. South 69° 29' 13" West a distance of 28.96 feet to a point,
- 14. South 84° 09' 53" West a distance of 29.30 feet to a point, and;
- 15. North 85° 00' 09" West a distance of 53.54 feet to a railroad spike set;

Thence leaving the center of Greasey Ridge Road and with a line through the grantor's property the following two (2) courses:

- 1. North 40° 58' 38" East, passing a 5/8" iron pin with a 1-1/4" plastic identification cap set at 24.72 feet, going a total distance of 1078.43 feet to a 5/8" iron pin with a 1-1/4" plastic identification cap set, and;
- 2. North 03° 44' 15" East a distance of 1592.80 feet to a 5/8" iron pin with a 1-1/4" plastic identification cap set on the north line of the southeast quarter of Section

EXHIBIT "A"

Thence along the north line of the southeast quarter of Section 26, South 86° 41' 52" East, passing a 5/8" iron pin with a 1-1/4" plastic identification cap set at 819.23 feet, going a total distance of 1119.23 feet to a point in the Hocking River on the southerly property line of a 26.910 acre tract (Official Record 578, Page 903);

Thence leaving the north line of the southeast quarter of Section 26 and along the property line of the 26.910 acre tract being along the Hocking River, South 58° 30' 51" East a distance of 30.87 feet to a point on the east line of Section 26;

Thence along the east line of Section 26, South 03° 44' 15" West, passing a 5/8" iron pin with a 1-1/4" plastic identification cap set at 300.00 feet, going a total distance of 2712.17 feet to the **place of beginning**, containing **73.171 acres** more or less and being subject to the right of way of Greasey Ridge Road (Township Road 354 / 60' right of way) and all other legal easements of record.

All iron pin set being $5/8" \times 30"$ with a 1-1/4" plastic identification cap stamped "SHARRETT 8019".

Basis of Bearings: System – Ohio State Plane Coordinate System, Grid – North, Scale Factor – 1, Datum – NAD83, GEOID – g2018u7, Zone – South.

The above described tract was surveyed by Paul R. Sharrett, Ohio Professional Surveyor No. 8019, November 1, 2021 [HO2114].

Paul Sharrett, P.S. 8019

APPROVED MATHEMATICALLY
Hocking County Engineer's Office
By: Ju Date: M. U.D. 261. 24

Date

Page 2 of 2

EXHIBIT "A" (62.247 ACRE TRACT)

Being a part of a tract of land that is now or formerly in the name of Scioto Land Company, LLC. as recorded in Official Record 451, Page 702 of the Hocking County Recorder's Office, said tract being situated in the southeast quarter of Section 26, Township 13 North, Range 16 West, Green Township, Hocking County, State of Ohio and being more particularly described as follows:

Beginning for reference on a found stone monument located on the northwest corner of southeast quarter of Section 26;

Thence along the north line of the southeast quarter of Section 26, South 86° 42' 17" East a distance of 150.00 feet to a 5/8" iron pin found being the principal place of beginning of the tract herein described;

Thence continuing along the north line of the southeast quarter of Section 26, South 86° 41' 52" East a distance of 1345.00 feet to a 5/8" iron pin with a 1-1/4" plastic identification cap set;

Thence leaving the north line of the southeast quarter of Section 26 and with a line through the grantor's property the following two (2) courses:

- 1. South 03° 44' 15" West a distance of 1592.80 feet to a 5/8" iron pin with a 1-1/4" plastic identification cap set, and;
- 2. South 40° 58' 38" West, passing a 5/8" iron pin with a 1-1/4" plastic identification cap set at 1053.71 feet, going a total distance of 1078.43 feet to a railroad spike set in the center of Greasey Ridge Road (Township Road 354 / 60' right of way);

Thence along the center of Greasey Ridge Road, North 77° 19' 38" West a distance of 157.13 feet to an iron spike found on the intersection of the centerline of State Route 328 and Greasey Ridge Road;

Thence along the center of State Route 328 the following seven (7) courses:

- 1. North 22° 59' 37" West a distance of 390.38 feet to a point,
- 2. North 23° 46' 21" West a distance of 139.97 feet to a point,
- 3. North 26° 59' 59" West a distance of 98.29 feet to a point,
- 4. North 31° 28' 02" West a distance of 95.31 feet to a point,
- 5. North 36° 25' 15" West a distance of 78.53 feet to a point,
- 6. North 41° 23' 07" West a distance of 73.70 feet to a point, and;
 7. North 45° 46' 01" West a distance of 72.96 feet to a magnetic nail set on the southeast corner of a 4.66 acre tract (Official Record 450, Page 980);

Thence leaving the center of State Route 328 and along the property line of the 4.66 acre tract, North 02° 33' 35" East, passing a 5/8" iron pin with a 1-1/4" plastic identification cap found stamped "SEYMOUR & ASSOCIATES" at 50.00 feet, going a total distance of 1622.51 feet to the principal place of beginning, containing 62.247 acres more or less and being subject to the right of way of State Route 328 and Greasey Ridge Road (Township Road 354 / 60' right of way) and all other legal easements of record.

All iron pin set being 5/8" x 30" with a 1-1/4" plastic identification cap stamped "SHARRETT 8019".

Basis of Bearings: System – Ohio State Plane Coordinate System, Grid – North, Scale Factor – 1, Datum – NAD83, GEOID – g2018u7, Zone – South.

The above described tract was surveyed by Paul R. Sharrett, Ohio Professional Surveyor No. 8019, November 1, 2021 [HO2114].

Paul Sharrett, P.S. 8019

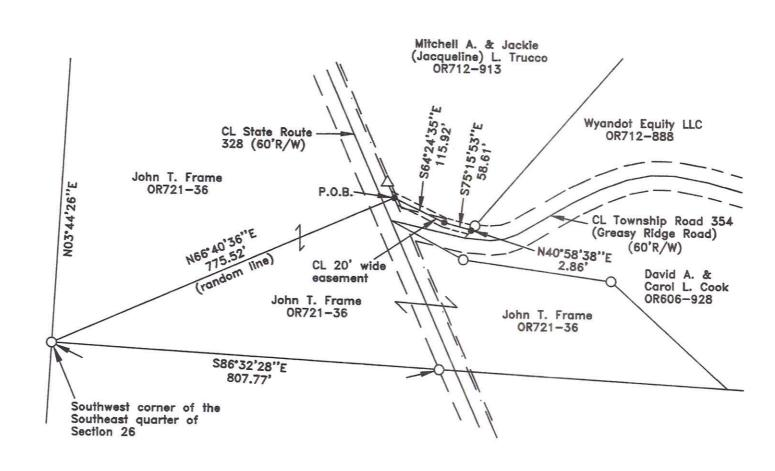
8019

<u>APPROVED MATHEMATICALLY</u> Hocking County Engineer's Office

1 Date: M. / [D. 2 6 Y. 2]

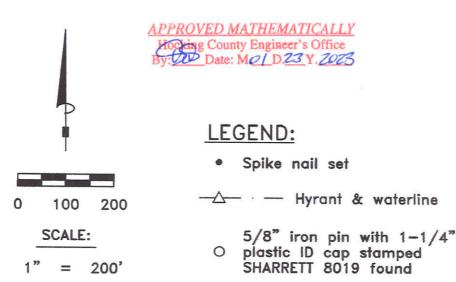
PLAT OF A 20 FEET WIDE BY 174.53 FEET LONG CENTERLINE EASEMENT

Situated in Green Township, Hocking County, Ohio; being part of the Southeast quarter of Section 26, Township 13, Range 16.





Frank Nelson January 24, 2023





REFERENCES:

Tax maps Deed descriptions Previous surveys **Existing monumentation** Existing public road

REFERENCE BEARING:

The west line of the Southeast quarter of Section 26 as North 03 degrees 44 minutes 26 seconds East. Bearings are based upon an assumed meridian and are to denote angles only.

CERTIFICATION:

I hereby certify that an actual survey was made under my supervision of the premises shown hereon on the 11th day of January, 2023 and that the plat is a correct representation of the premises as described by said survey.

Survey by:

S. Vince Evans Surveying — S. Vince Evans P.S. 8127 64103 Woodgeard Road, Creola, Ohio 45622 Phone (740) 380—3884 FAX (740) 596—5831

SURVEY DESCRIPTION OF A 20 FEET WIDE BY 174.53 FEET LONG CENTERLINE EASEMENT

Situated in Green Township, Hocking County, Ohio; being part of the Southeast quarte of Section 26, Township 13, Range 16; and being more particularly described as follows:

Being part of a 62.247 acre tract as described in Volume OR712, Page 913 to Mitchell A. Trucco and Jackie (Jacqueline) L. Trucco.

Commencing at a 5/8" iron pin with 1-1/4" plastic ID cap stamped SHARRETT 8019 found at the Southwest corner of the Southeast quarter of Section 26;

Thence with a random line, North 66 degrees 40 minutes 36 seconds East a distance of 775.52 feet to a Spike nail set and being the point of **Beginning** of the 20 feet wide centerline easement to be described;

Thence with the centerline of said 20 feet wide easement, South 64 degrees 24 minutes 35 seconds East a distance of 115.92 feet to a Spike nail set;

Thence with the centerline of said 20 feet wide easement, South 75 degrees 15 minutes 53 seconds East a distance of 58.61 feet to a Spike nail set, from which a 5/8" iron pin with 1-1/4" plastic ID cap stamped SHARRETT 8019 found bears North 40 degrees 58 minutes 38 seconds East a distance of 2.86 feet, and being the end of said 20 feet wide centerline easement, subject to any public or private easements of record.

The above easement survey was based upon information obtained from tax maps, deed descriptions, previous surveys, existing monumentation, and an existing public road. The reference bearing for this survey is the west line of the Southeast quarter of Section 26 as North 03 degrees 44 minutes 26 seconds East. Bearings are based upon an assumed meridian and are to denote angles only.

The above described property was surveyed by S. Vince Evans, Ohio Registered Surveyor No. 8127, on January 11, 2023.

S. Vince Evans, P. S. 8127

Survey by: S. Vince Evans Surveying S. Vince Evans, P. S. 8127 64103 Woodgeard Road Creola, Ohio 45622 Phone (740) 380-3884 FAX (740) 596-5831

APPROVED MATHEMATICALLY
Mocking County Engineer's Office
By: Date: MO(DZ3Y2023

Filed Hocking County Auditor's Office

Frank Nelson

January 24, 2023