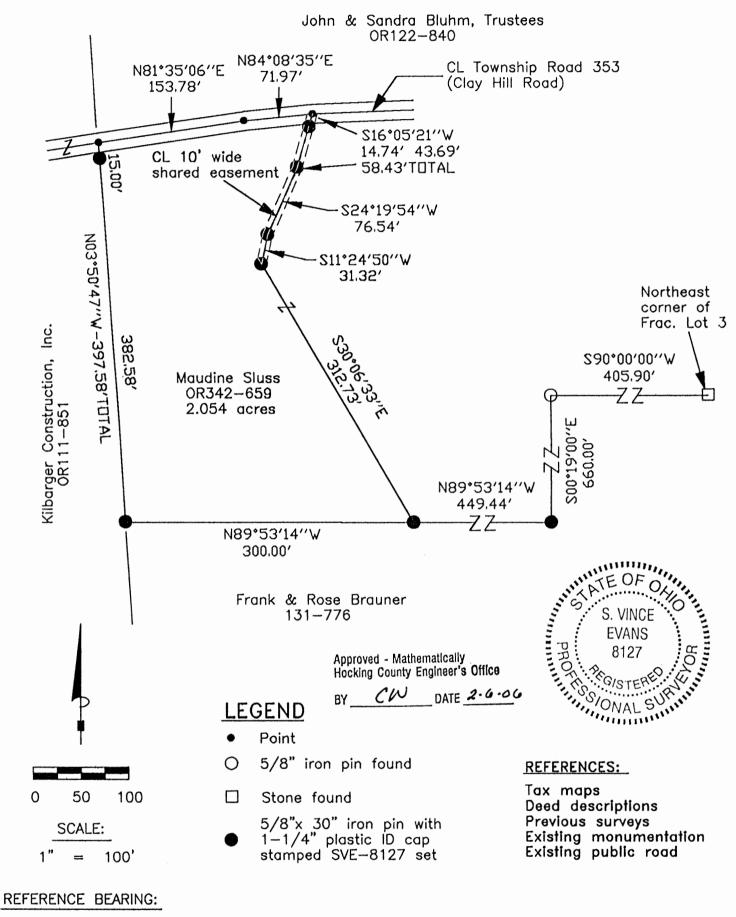
Situated in Green Township, Hocking County, Ohio; being part of Fractional Lot 3 of Section 30, Township 13, Range 16.



The North line of Fractional Lot 3 as North 90 degrees 00 minutes 00 seconds West. Bearings are based upon an assumed meridian and are to denote angles only.

#### **CERTIFICATION:**

I hereby certify that an actual survey was made under my supervision of the premises shown hereon on the 26th day of January , 2006 and that the plat is a correct representation of the premises as described by said survey.

li la Registered Surveyor No. 8127

Survey by:

SVE Surveying — S. Vince Evans P.S. 8127 37381 Davis Chapel Road, Logan, Ohio 43138 Phone (740) 380-3884 FAX (740) 380-0134 Green Twp. Sec. 30 2.054 Ac.

#### SURVEY DESCRIPTION OF A 2.054 ACRE TRACT FOR MAUDINE SLUSS

Situated in Green Township, Hocking County, Ohio; being part of Fractional Lot 3 of Section 30, Township 13, Range 16; and being more particularly described as follows:

Being part of a 7.6518 acre tract as described in deed book Volume OR342, Page 659, to Maudine Sluss.

Commencing at a Stone found at the Northeast corner of Fractional Lot 3;

Thence with the North line of Fractional Lot 3, North 90 degrees 00 minutes 00 seconds West a distance of 405.90 feet to a 5/8" iron pin found;

Thence leaving the North line of Fractional Lot 3, South 00 degrees 19 minutes 00 seconds East a distance of 307.02 feet to a Point in the centerline of Township Road 353 (Clay Hill Road);

Thence leaving the centerline of said Township Road 353 (Clay Hill Road), South 00 degrees 19 minutes 00 seconds East a distance of 352.98 feet to a 5/8" iron pin set, passing a 5/8" iron pin set at a distance of 18.13 feet;

Thence North 89 degrees 53 minutes 14 seconds West a distance of 449.44 feet to a 5/8" iron pin set and being the point of **Beginning** of the tract of land to be described;

Thence North 89 degrees 53 minutes 14 seconds West a distance of 300.00 feet to a 5/8" iron pin set; Thence North 03 degrees 50 minutes 47 seconds West a distance of 397.58 feet to a Point in the centerline of Township Road 353 (Clay Hill Road), passing a 5/8" iron pin set at a distance of 382.58 feet;

Thence with the centerline of said Township Road 353 (Clay Hill Road), North 81 degrees 35 minutes 06 seconds East a distance of 153.78 feet to a Point;

Thence with the centerline of said Township Road 353 (Clay Hill Road), North 84 degrees 08 minutes 35 seconds East a distance of 71.97 feet to a Point;

Thence leaving the centerline of said Township Road 353 (Clay Hill Road), South 16 degrees 05 minutes 21 seconds West a distance of 58.43 feet to a 5/8" iron pin set, passing a 5/8" iron pin set at a distance of 14.74 feet;

Thence South 24 degrees 19 minutes 54 seconds West a distance of 76.54 feet to a 5/8" iron pin set;

Thence South 11 degrees 24 minutes 50 seconds West a distance of 31.32 feet to a 5/8" iron pin set;

Thence South 30 degrees 06 minutes 33 seconds East a distance of 312.73 feet to the point of beginning and containing 2.054 acres, more or less, subject to the public easement of said Township Road 353 (Clay Hill Road), and any other public or private easements of record.

The above 2.054 acre survey was based upon information obtained from tax maps, deed descriptions, previous surveys, existing monumentation, and an existing public road. The reference bearing for this survey is the North line of Fractional Lot 3 as North 90 degrees 00 minutes 00 seconds West. Bearings are based upon an assumed meridian and are to denote angles only.

All iron pins set by this survey are 5/8" by 30" and are capped by a 1-1/4" plastic identification cap stamped "SVE-8127".

The above described property was surveyed by S. Vince Evans, Ohio Registered Surveyor No. 8127, on January 26, 2006.

an 11

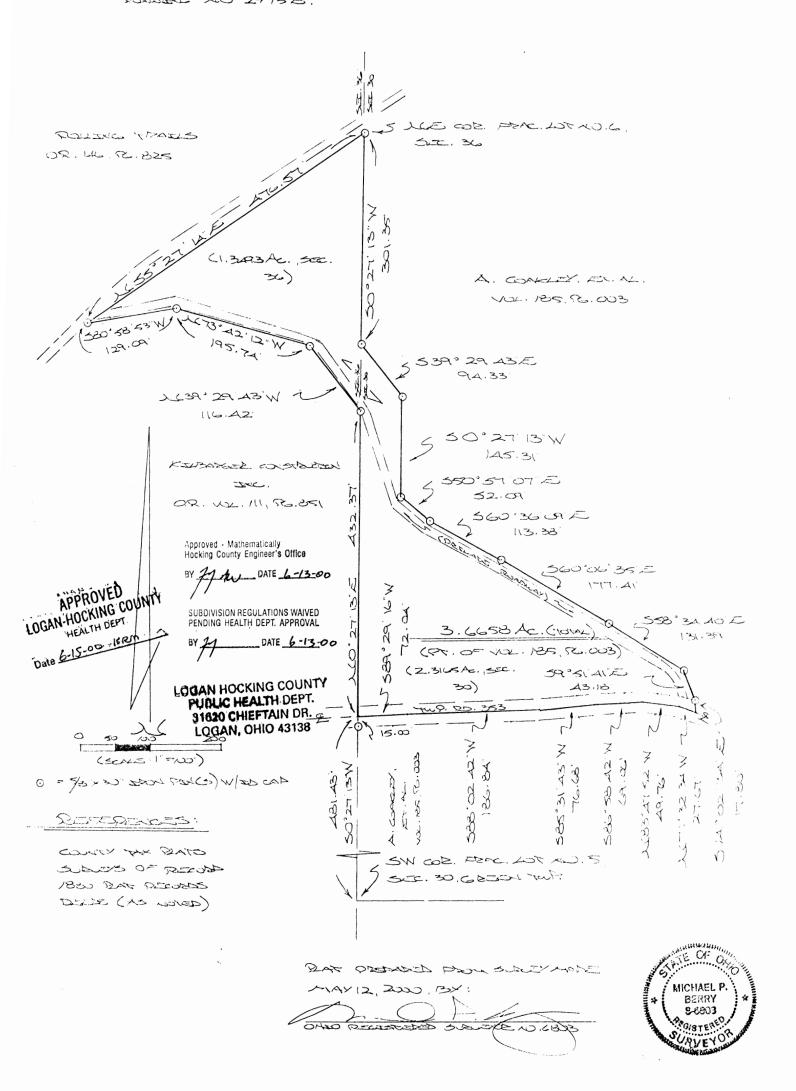
S. Vince Evans, P. S. 8127

Survey by: SVE Surveying S. Vince Evans, P. S. 8127 37381 Davis Chapel Road Logan, Ohio 43138 Phone (740) 380-3884 FAX (740) 380-0134



Approved - Mathematically Hocking County Engineer's Office DATE 2-6-06 CW BY

BEITIES A PART OF FRE. LOT NO. 5 OF SEE. 30, 3.6658 Ac T-134, R-16W, AND PART OF FRAC LOT NO. 6 OF FER. 36, GREEN TWA, T-134, R-16W, MOOKTAGE CO., OHTO NOVE CODES BEFORE ARE BASED ON THE WEAT LONE OF SEC. 30 AS RUNNING AND 2711355.



GREEN (30)

#### **DESCRIPTION OF SURVEY FOR MR. AARON COAKLEY**

Being a part of the tract of land last transferred in Vol. 185, Pg. 003, Hocking Co. Deed Records, situated in Frac. Lot No. 5 of Sec. 30, T-13N, R-16W, and in Frac. Lot No. 6 of Sec. 36, Green Twp., T-13N, R-16W, Hocking Co., Ohio, and being more particularly described as follows:

Beginning at the intersection of the east line of Sec. 36 with the centerline of Twp. Rd. No. 353, said point being referenced by the SW corner of Frac. Lot No. 5 of Sec. 30 which bears S 0 degrees 27' 13" W a distance of 481.43 ft. and further referenced by an iron pin set which bears S 0 degrees 27' 13" W a distance of 15.00 ft.;

Thence, with the east line of Sec. 36, N 0 degrees 27' 13" E a distance of 432.37 ft. to an iron pin set;

Thence with lines southerly of and adjacent to an abandoned roadway the following three (3) courses:

1) N 39 degrees 29' 43" W a distance of 116.42 ft. to an iron pin set;

2) N 73 degrees 42' 12" W a distance of 195.74 ft. to an iron pin set;

3) S 80 degrees 58' 53" W a distance of 129.09 ft. to an iron pin set;

Thence, with the northerly line of said Frac. Lot No. 6, N 55 degrees 27' 14" E a distance of 476.57 ft. to an iron pin set on the west line of Sec. 30, said pin being the NE corner of Frac. Lot No. 6;

Thence, with said west section line, S 0 degrees 27' 13" W a distance of 301.35 ft. to an iron pin set;

Thence with a series of new lines the following eight (8) courses:

1) S 39 degrees 29' 43" E a distance of 94.33 ft. to an iron pin set;

2) S 0 degrees 27' 13" W a distance of 145.31 ft. to an iron pin set;

3) S 50 degrees 57' 07" E a distance of 52.09 ft. to an iron pin set;

4) S 60 degrees 36' 09" E a distance of 113.38 ft. to an iron pin set;

5) S 60 degrees 06' 35" E a distance of 177.41 ft. to an iron pin set;

6) S 58 degrees 34' 40" E a distance of 131.39 ft. to an iron pin set;

7) S 9 degrees 51' 41" E a distance of 43.18 ft. to an iron pin set;

8) S 14 degrees 02' 34" E a distance of 17.80 ft. to a point in the center of Twp. Rd. No. 353;

Thence with the center of said Twp. road the following six (6) courses:

1) N 71 degrees 32' 34" W a distance of 27.67 ft. to a point;

2) N 83 degrees 47' 52" W a distance of 49.76 ft. to a point;

3) S 86 degrees 58' 42" W a distance of 69.06 ft. to a point;

4) S 85 degrees 31' 43" W a distance of 76.68 ft. to a point;

5) S 88 degrees 02' 42" W a distance of 186.84 ft. to a point;

6) S 89 degrees 29' 16" W a distance of 72.04 ft. to the place of beginning, containing 2.3165 acres in Sec. 30 and 1.3493 acres in Sec. 36. making a total of 3.6658 acres, more or less, and being subject to the right-of-way of Twp. Rd. No. 353 and all valid easements.

Cited bearings are based on the west line of Frac. Lot No. 5 as running N 0 degrees 27' 13" E.

All iron pins described as being set are 5/8" X 30" with an attached plastic identification cap.

The above description is the result of an actual survey made by Michael P. Berry, Ohio Registered Surveyor No. 6803, on May 12, 2000.

.pproved - Matnematically Hocking County Engineer's Office

14 21 tu DATE 6-13-00

JUBDIVISION REGULATIONS WAIVED PENDING HEALTH DEPT. APPROVAL

BY 71 DATE 6-13-00

Michael P. Berry #6803

APPROVED LOGAN-HOCKING COUNTY HEALTH DEPT. 6-15-00 KRM

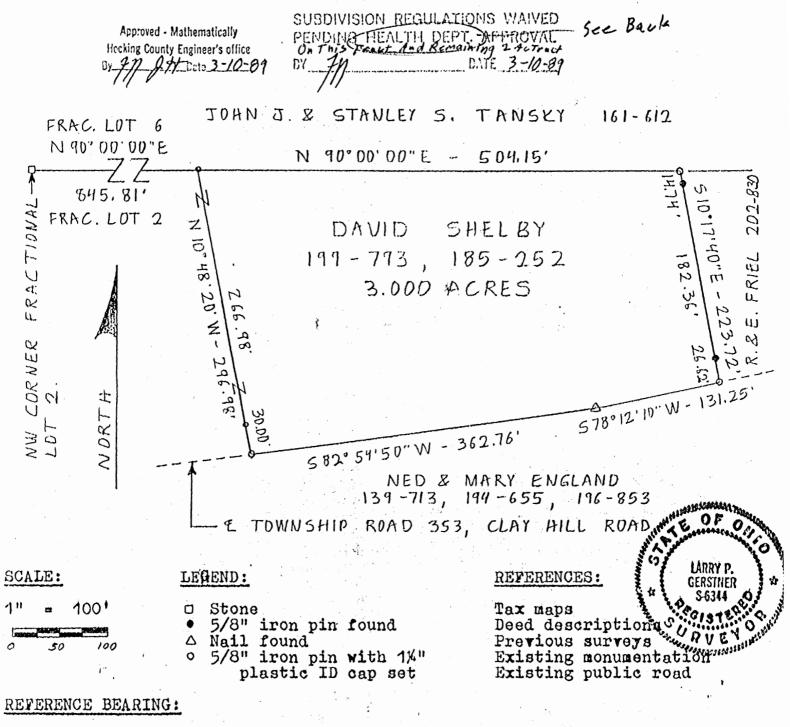
# THIS PAGE LEFT BLANK INTENTIONALLY

# THIS PAGE LEFT BLANK INTENTIONALLY

GREEN 30 3.00AL.

PLAT OF 3.000 ACRE TRACT FOR DAVID SHELBY

Situated in Green Township, Hocking County, Ohio; being part of Fractional Lot 2 of Section 30, Township 13, Range 16.



North line of Fractional Lot 2 as North 90 degrees 00 minutes 60 seconds East.

I hereby certify that an actual survey was made under my supervision of the premises shown hereon on the 9th day of March, 1989 and that the plat is a correct representation of the premises as described by said survey.

tres Surveyor No. 6344 Registøred

Survey by:

Larry P. Gerstner - Engineering and Surveying 119 West Main St., Logan, Ohio 43138 385-4260

#### SURVEY DESCRIPTION OF 3.000 ACRE TRACT FOR DAVID SHELBY

Situated in Green Township, Hocking County, Ohio; being a part of Fractional Lot 2 of Section 30, Township 13, Range 16; and being more particularly described as follows:

Commencing for reference at a stone at the Northwest corner of said Fractional Lot 2; thence with the North line of Fractional Lot 2 North 90 degrees 00 minutes 00 seconds East a distance of 845.81 feet to a 5/8" iron pin set and being the point of Beginning of the tract of land to be described; thence continuing with the North line of Fractional Lot 2 North 90 degrees 00 minutes 00 seconds East a distance of 504.15 feet to a 5/8" iron pin set; thence leaving the North line of Fractional Lot 2 South 10 degrees 17 minutes 40 seconds East a distance of 223.72 feet to a 5/8" iron pin set in the center of Township Road 353, Clay Hill Road, and passing 5/8" iron pins found at distances of 14.74 feet and 197.10 feet; thence with the center of said Township Road 353 the following two bearings and distances South 78 degrees 12 minutes 10 seconds West a distance of 131.25 feet to a nail found; thence South 82 degrees 54 minutes 50 seconds West a distance of 362.76 feet to a 5/8" iron pin set; thence leaving said Township Road 353 North 10 degrees 48 minutes 20 seconds West a distance of 296.98 feet to the point of beginning, passing a 5/8" iron pin set at a distance of 30.00 feet, and containing 3.000 acres more or less, subject to the public easement of Township Road 353 and any private easements of record.

The above 3.000 acre survey is intended to describe part of a 5.000 acre tract as deeded to David Shelby, deed reference Volumes 199 and 185, Pages 793 and 252, Hocking County Recorder's Office. This survey was based upon information obtained from tax maps, deed descriptions, previous surveys, existing monumentation, and an existing public road. The reference bearing for this survey is the North line of Fractional Lot 2 as North 90 degrees 00 minutes 00 seconds East. All iron pins set by this survey are capped by a 1-1/4" plastic identification cap. The above described property was surveyed by Larry P. Gerstner, Ohio Registered Surveyor No. 6344, on March 9, 1989.

tamp Approved - Mathematically Hocking County Engineer's office FM PAt-Date 3-10-8 ARRY P SUBDIVISION\_REGULATIONS WAIVED PENDING HEALTH DEPT) APPROVAL On This And Remaining -2 Ac Tract BY 14 DATE 3-10-89 LOGAN-HOCKING COUN HEALTH DEPT. MAR 1.4 , 1989 Date .

Survey by: Larry P. Gerstner - Engineering and Surveying 119 West Main Street, Logan, Ohio 43138 385-4260

BETTE A PART OF FRA. LOT NO. 5 OF 26 30, GREEN JUD., T-13N, R-16W, MOCKENG CO., OLLO 6.9748Ac. Kutras - Caras BERDICE AS BAS ON THE WEAR LOSE OF MARCHAIT RUNE NO°27'B'E. NO. 5 583 A1 52 XIR W 28 '02 AJ AG. H. 69.02 571.32.34 d) D 8 5.3 j j N A. COALLEST, ET. ML. Â 102,135, 8-03 4-1 555°54 46 E 5 31.84 Z., TWP. J.D. 353 543'A1 30E 15 330'37 26 E 7 24.44 31.00 525°02'15"E A2.60 JH ......... 524°03'85'2 129.25 6.9748 AC. NO D (St. OF VOL. 185, R. 003) c<sup>2</sup> ALL AAC 1<u>1</u> 0 SIT ABATA Ó 197.22 533°54 27.E 391.74 + 704.30 +20.05 ---1. 89°06'24"W 720.87 SW COR. FRAC. LOT NO.5. REFERENCES: SEC. 30, 7-13-1, R-KW COULT TAX SLATES JUDJEXES OF RECORD KILBARCER CONEXICTURY DUC. 1830 PLAT RECORDS 0,2.111, 80.851 DELESS (AS MORESS) Approved - Mathematically Hocking County Engineer's Office BY Jy ful DATE 6-13-00 est in the contraction of the co PLAT PREAMED PROVISIELEY MAY 12, 2000, BY: to an and the second se MICHAEL P. 200 VIEW SURVERS CASO RECEISTOR BERRY 203 CECALE "1"= DU" 9-5603 = 5/8'X30' DON' PIX(5) WIDCAD EREC GIS  $\odot$ SUSVEY

#### **DESCRIPTION OF SURVEY FOR MR. AARON COAKLEY**

Being a part of the tract of land last transferred in Vol. 185, Pg. 003, Hocking Co. Deed Records, situated in Fractional Lot No. 5 of Sec. 30, Green Twp., T-13N, R-16W, Hocking Co., Ohio, and being more particularly described as follows:

Beginning at a point on the SW corner of Frac. Lot No. 5;

Thence, with the west line of Sec. 30, N 0 degrees 27' 13" E, passing an iron pin set at 466.43 ft., going a total distance of 481.43 ft. to a point in the center of Twp. Rd. No. 353;

Thence with the center of said Twp. road the following thirteen (13) courses:

1) N 89 degrees 29' 16" E a distance of 72.04 ft. to a point;

2) N 88 degrees 02' 42" E a distance of 186.84 ft. to a point;

3) N 85 degrees 31' 43" E a distance of 76.68 ft. to a point;

4) N 86 degrees 58' 42" E a distance of 69.06 ft. to a point;

5) S 83 degrees 47' 52" E a distance of 49.76 ft. to a point;

6) S 71 degrees 32' 34" E a distance of 27.67 ft. to a point;

7) S 55 degrees 54' 46" E a distance of 31.84 ft. to a point;

8) S 43 degrees 41' 30" E a distance of 24.44 ft. to a point;

9) S 30 degrees 37' 26" E a distance of 31.00 ft. to a point;

10) S 25 degrees 02' 15" E a distance of 42.60 ft. to a point;

11) S 24 degrees 03' 56" E a distance of 189.85 ft. to a point;

12) S 17 degrees 48' 41" E a distance of 197.48 ft. to a point;

13) S 33 degrees 54' 27" E a distance of 39.74 ft. to a point on the south line of Frac. Lot No. 5;

Thence, with said south line, N 89 degrees 06' 26" W, passing iron pins set at 20.00 ft. and 704.30 ft., going a total distance of 720.87 ft. to the place of beginning, containing 6.9748 acres, more or less, and being subject to the right-of-way of Twp. Rd. 353 and all valid easements.

Cited bearings are based on the west line of Frac. Lot No. 5 as running N 0 degrees 27' 13" E.

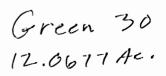
All iron pins described as being set are 5/8" X 30" with an attached plastic identification cap.

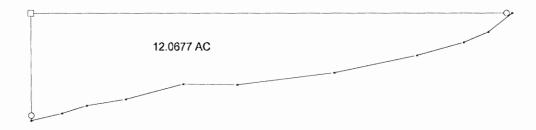
The above description is the result of an actual survey made by Michael P. Berry, Ohio Registered Surveyor No. 6803, on May 12, 2000.

Approved - Mathematically Hocking County Engineer's Office

AN DATE 6-13-00

Michael P. Berry #6803





County of of the Township of Green 12.00 Grantors , in consideration of the sur and State of Ohio, One Dollar (\$1.00) and other good and valuable considerations paid by RICHARD L. OWINGS and to them Hocking County of Logan City of the of

and State of Ohio, Grantees, the receipt whereof is hereby acknowledged, do hereby yraint, banyain, sell and convey to the said Grantees, RICHARD L. OWINGS and CAROLYN S. OWINGS,

their heirs and assigns forever, the

following IReal Estate situated in the County of Hocking,

in the State of Ohio

and in the Township

0f

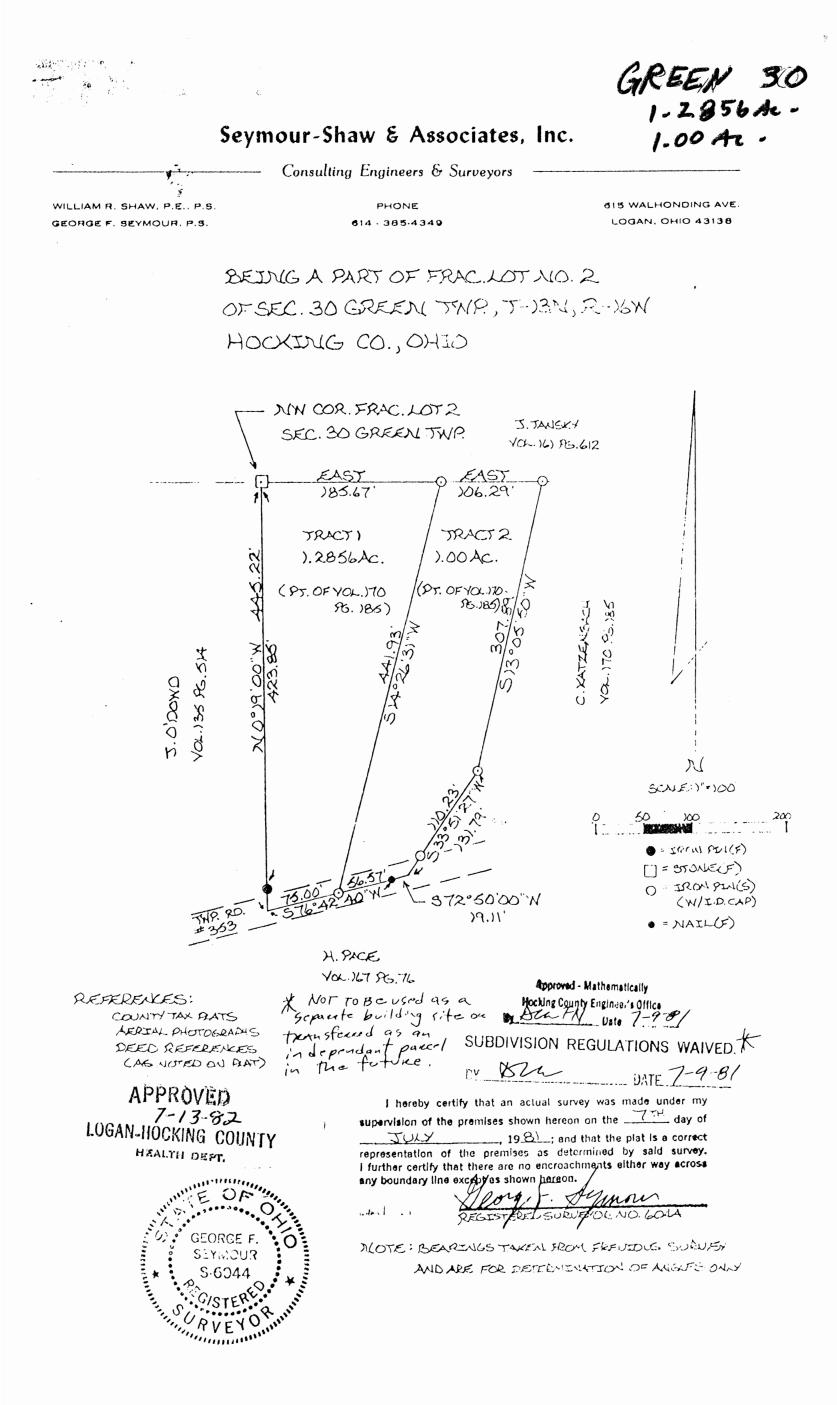
Green

and bounded and described as follows:

Being a part of Lots 1 (One) and 2 (Two) of Section 30, as recorded in Plat Book "A", Township 13, Range 16, Ohio Company's Purchase, Hocking County, Ohio, and more particularly described as follows:

Beginning at a stone at the Northwest corner of Lot No. 2 (Two), situated in Section 30, Township 13, Range 16, Green Township, thence with the West line of said Lot No. 2 (Two), South 00 degrees 19 minutes East, passing an iron pin at 424.01 feet, and going a total distance of 445.22 feet to a nail in the center of Township Road No. 353; thence, with the center of said Township Road No. 353, the following ten courses: North 76 degrees 42 minutes 40 seconds East 131.57 feet to a nail; North 72 degrees 50 minutes East 107.46 feet to a nail; North 80 degrees 52 minutes 20 seconds East 164.80 feet to a nail; North 75 degrees 13 minutes East 246.61 feet to a nail; South 89 degrees 17 minutes 30 seconds East 224.70 feet to a nail; North 82 degrees 54 minutes 50 seconds East 405.69 feet to a nail; North 78 degrees 12 minutes 10 seconds East 351.51 feet to a nail; North 74 degrees 25 minutes 50 seconds East 201.17 feet to a nail; North 67 degrees 03 minutes 50 seconds East 110.61 feet to a nail; North 51 degrees 49 minutes 10 seconds East 126.11 feet to a nail; thence, leaving said Township Road No. 353, West, passing an iron pin at 23.87 feet, and going a total of 2000.48 feet to the place of beginning, containing 12.0677 acres, more or less, and being subject to all legal roads.

Approved - Mathematically Hocking County Engineer's office Date 8 By\_\_\_\_



### Seymour-Shaw & Associates, Inc.

Consulting Engineers & Surveyors

WILLIAM R. SHAW, P.E., P.S. GEORGE F. SEYMOUR, P.S. PHONE 614 - 385-4349 615 WALHONDING AVE. LOGAN, OHIO 43138

Description of Survey for Charles Katzenbach

Tract 1:

Being a part of the 10.0097 acre tract transferred to Charles Katzenbach as recorded in Deed Book 170 at page 185, Hocking County Recorder's Office, said tract being situated in Fractional Lot 2, Section 30, T13N, R16W, Green Township, Hocking County, State of Ohio, and more particularly described as follows:

Beginning at a stone found on the northwest corner of Fractional Lot 2, Section 30, T13N, R16W;

Thence with the north line of Fractional Lot 2, East a distance of 185.67 feet to a 5/8" iron pin with a 2" aluminum identification cap set;

Thence leaving said north line, South 14° 26' 31" West a distance of 441.93 feet to a 5/8" iron pin with a 2" aluminum identification cap set in the center of Township Road 353;

Thence with the center of said road, South 76° 42' 40" West a distance of 75.00 feet to the southeast corner of said 10.0097 acre traction the west line of Fractional Lot 2;

passing through an iron pin found at 21.37 feet, going total 0° 19' West, a distance of 445.22 feet to the place of beginning, containing 1.2856 acres, more or less, subject to the right of way of Township Road 353.

The bearings used in the above described tract were taken from a previous survey and are for the determination of angles only.

The above described tract was surveyed by George F. Seymour, Ohio Registered Surveyor No. 6044, July 7, 1981.

Approved - Mathematically Hocking County Engineer's Office MACL DCL Date 7-9-81

SUBDIVISION REGULATIONS WAIVED \*

APPROVED LOGAN-HOCKING COUNTY HEALTH DEFT.

11MTE 7-9-81 TO BE USED AS A SEPERATE NOT Ouilding Sote Or Transferred As An Independant Parcel In The Future

### Seymour-Shaw & Associates, Inc.

Consulting Engineers & Surveyors

WILLIAM R. SHAW, P.E. P.S GEORGE F. SEYMOUR. P.S.

PHONE 614 - 385-4349 615 WALHONDING AVE. LOGAN, OHIO 43138

Description of Survey for Charles Katzenbach

Tract 2:

Being a part of the 10.0097 acre tract transferred to Charles Katzenbach as recorded in Deed Book 170 at page 185, Hocking County Recorder's Office, said tract being situated in Fractional Lot 2, Section 30, T13N, R16W, Green Township, Hocking County, State of Ohio, and more particularly described as follows:

Beginning at a 5/8" iron pin with a 2" aluminum identification cap set on the north line of Fractional Lot 2, Section 30, T13N, R16W, from which a stone found on the northwest corner of Fractional Lot 2 bears West a distance of 185.67 feet:

Thence with the north line of Fractional Lot 2, East a distance of 106.29 feet to a 5/8" iron pin with a 2" aluminum identification cap set;

Thence leaving the north line of Fractional Lot 2, South 13° 05' 50" West a distance of 307.89 feet to a 5/8" iron pin with a 2" aluminum identification cap set;

Thence South 33° 51' 27" West, passing through a 5/8" iron pin with a 2" aluminum identification cap set at 110.23 feet, going a total distance of 131.79 feet to a point in the center of Township Road 353;

Thence with the center of said road, South 72° 50' West a distance of 19.11 feet to a nail found;

Thence continuing with the center of said road, South 76° 42' 40" West a distance of 56.57 feet to a 5/8" iron pin with a 2" aluminum identification cap set;

Thence leaving the center of said road, North 14° 26' 31" East a distance of 441.93 feet to the place of beginning, containing 1.00 acre, more or less, subject to the right of way of Township Road 353.

The bearings used in the above described tract were taken from a previous survey and are for the determination of angles only.

The above described tract was surveyed by George F. Seymour, Ohio Registered Surveyor No. 6044, July 7, 1981.

Georg F. Lymow

Approved - Mathematically Hocking County Engineer's Office Data 1

SUBDIVISION REGULATIONS WAIVED BY Acr DATE 7-9-81 NOT to used as a separate building Site on termsformed as an independant parcel in The future.

and and a set of the set GREEN 30 2-0576 A **GEORGE F. SEYMOUR & ASSOCIATES** Phone: 614/385-6150 Engineering, Surveying & Mapping Service P.O. Box 26 **1013 West Hunter Street** Logan, Ohio 43138 STONE AT THE N.W. CORNER Of Lot#2, SECTION No. 30 TI3N, RIGW  $\mathcal{N}$ 1"=100' TWP = IRON PIN 121 = SPIKE N 10° 14'40"W 223.62' 2.0576 ACRES PART OF Lot No. 1 IN SECTION No. 30, TI3N, RIGW NORTH GREEN Twp., Hocking Co., OHID SURVEY MADE FOR HARVEY BAILEY SURVEYED by Abolge F. Seymour 3-12-74 REGISTERED SURVEYOR #6044 HPPROVED HOCKING COUNTY ENGINEERS OFFICE LOGAN, OHIO 43138 MAR 1 5 1974

P.O. Box 26

GEORGE F. SEYMOUR & ASSOCIATES Engineering, Surveying & Mapping Service 1013 West Hunter Street Logan, Ohio 43138

Phone: 614/385-6150

Being a part of Lot No. 1, in Section No. 30, T13N, R16W, Green Township, Hocking County, Ohio, and more particularly described as follows:

Beginning at a point on the north line of Lot No. 1, from which a stone at the northwest corner of Lot No. 2 bears West 1350.48 feet; thence with the north line of Lot No. 1 East, passing through an iron pin at 626.13 feet, going a total distance of 650.00 feet to a spike in the center of Twp. Road No. 353; thence with the center of said road the following four courses: South 51 degrees 49 minutes 10 seconds West 126.11 feet to a spike, South 67 degrees 03 minutes 50 seconds West 201.17 feet to a spike, South 74 degrees 25 minutes 10 seconds West 201.17 feet to a spike, and South 78 degrees 12 minutes 10 seconds West 201.0 feet to a point; thence leaving said road North 10 degrees 14 minutes 40 seconds West, passing through iron pins at 26.56 feet and 209.68 feet, going a total distance of 223.62 feet to the place of beginning, containing 2.0576 acres, more or less, and subject to all legal highways.

The above described tract was surveyed by George F. Seymour, Registered Surveyor No. 6044, March 12, 1974.

Sleorge F. Suprom

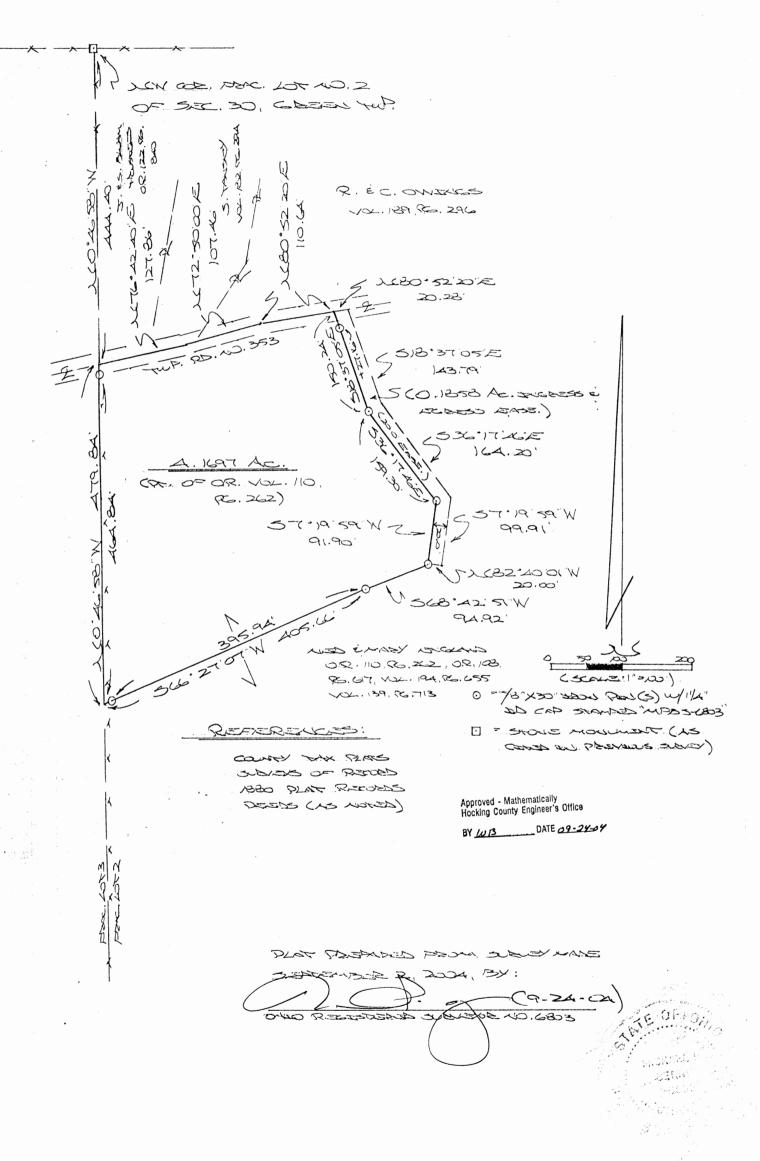
4PPROVED

HOCKING COUNTY ENGINEERS OFFICE OGAN, OHIO 43138 MAR 1 5 1974 R.G.

Green Tup. Sec. 30

## 4.1697 Ac. Tub. T-13x1, R-16W, NOCKENG CO., 0420

HOCH 24T WARNAN VENSLE BUDDED A 40 CEMAR ESA BUNDENER CERCE IDAN BROW DI JUNE DI CO CO'OPA I CA JOS DE JOS CO'OPA I CA JOS DE JOS D'OPA I CA JOS DE JOS D'OPA I CA JOS



#### **DESCRIPTION OF 20.0 FT. WIDE EASEMENT**

Being a non-exclusive 20.0 ft. wide easement for the purpose of ingress and egress across part of the tract of land described in O. R. Vol. 110, Pg. 262, situated in Frac. Lot No. 2 of Sec. 30, Green Twp., T-13N, R-16W, Hocking Co., Ohio. The boundaries of said easement are described as follows:

Beginning at a point in the center of Twp. Rd. No. 353 from which the intersection of the centerline of Twp. Rd. 353 with the west line of Frac. Lot No. 2 bears S 80 degrees 52' 20" W a distance of 110.64 ft., S 72 degrees 50' 00" W a distance of 107.46 ft. and S 76 degrees 42' 40" W a distance of 127.86 ft.;

Thence, with the centerline of said Twp. Rd. 353, N 80 degrees 52' 20" E a distance of 20.28 ft. to a point;

Thence leaving Twp. Rd. 353 and with new lines the following seven (7) courses:

1) S 18 degrees 37' 05" E a distance of 143.79 ft. to a point;

2) S 36 degrees 17' 46" E a distance of 164.20 ft. to a point;

3) S 7 degrees 19' 59" W a distance of 99.91 ft. to a point;

4) N 82 degrees 40' 01" W a distance of 20.00 ft. to an iron pin set;

5) N 7 degrees 19' 59" E a distance of 91.90 ft. to an iron pin set;

6) N 36 degrees 17' 46" W a distance of 159.30 ft. to an iron pin set;

7) N 18 degrees 37' 05" W, passing an iron pin set at 123.08 ft., going a total distance of 150.24 ft. to the place of beginning, containing 0.1858 acre, more or less.

The above description is the result of an actual survey made by Michael P. Berry, Ohio Registered Surveyor No. 6803, on September 2, 2004.

Approved - Mathematically Hocking County Engineer's Office

BY μ/3 DATE 09-24-04

#6803 Michael P. Berry

#### **DESCRIPTION OF SURVEY FOR MR. & MRS. NED ENGLAND**

Being a part of the tract of land described in Vol. 110, Pg. 262, Hocking Co. Official Records, situated in Frac. Lot No. 2 of Sec. 30, Green Twp., T-13N, R-16W, Hocking Co., Ohio, and being more particularly described as follows:

Beginning at the intersection of the west line of Frac. Lot No. 2 with the centerline of Twp. Rd. No. 353, said point being referenced by a stone monument cited in a previous as being the NW corner of Frac. Lot No. 2 which bears, by said previous survey, N 0 degrees 46' 48" W a distance of 444.40 ft.;

Thence with the centerline of said Twp. Rd. 353 the following three (3) courses:

1) N 76 degrees 42' 40" E a distance of 127.86 ft. to a point;

2) N 72 degrees 50' 00" E a distance of 107.46 ft. to a point;

3) N 80 degrees 52' 20" E a distance of 110.64 ft. to a point;

Thence leaving Twp. Rd. 353 and with new lines the following five (5) courses: 1) S 18 degrees 37' 05" E, passing an iron pin set at 27.16 ft., going a total distance of 150.24 ft. to an iron pin set;

2) S 36 degrees 17' 46" E a distance of 159.30 ft. to an iron pin set;

3) S 7 degrees 19' 59" W a distance of 91.90 ft. to an iron pin set;

4) S 68 degrees 42' 51" W a distance of 94.92 ft. to an iron pin set;

5) S 66 degrees 27' 07" W, passing an iron pin set at 395.94 ft., going a total distance of 405.66 ft. to a point on the west line of Frac. Lot No. 2;

Thence, with said west line, N 0 degrees 46' 58" W, passing an iron pin set at 464.84 ft., going a total distance of 479.84 ft. to the place of beginning, containing 4.1697 acres, more or less, and being subject to the right-of-way of Twp. Rd. No. 353 and all valid easements.

Cited bearings are based on a previous survey making the north line of Frac. Lot No. 2 run N 90 degrees 00' 00" E.

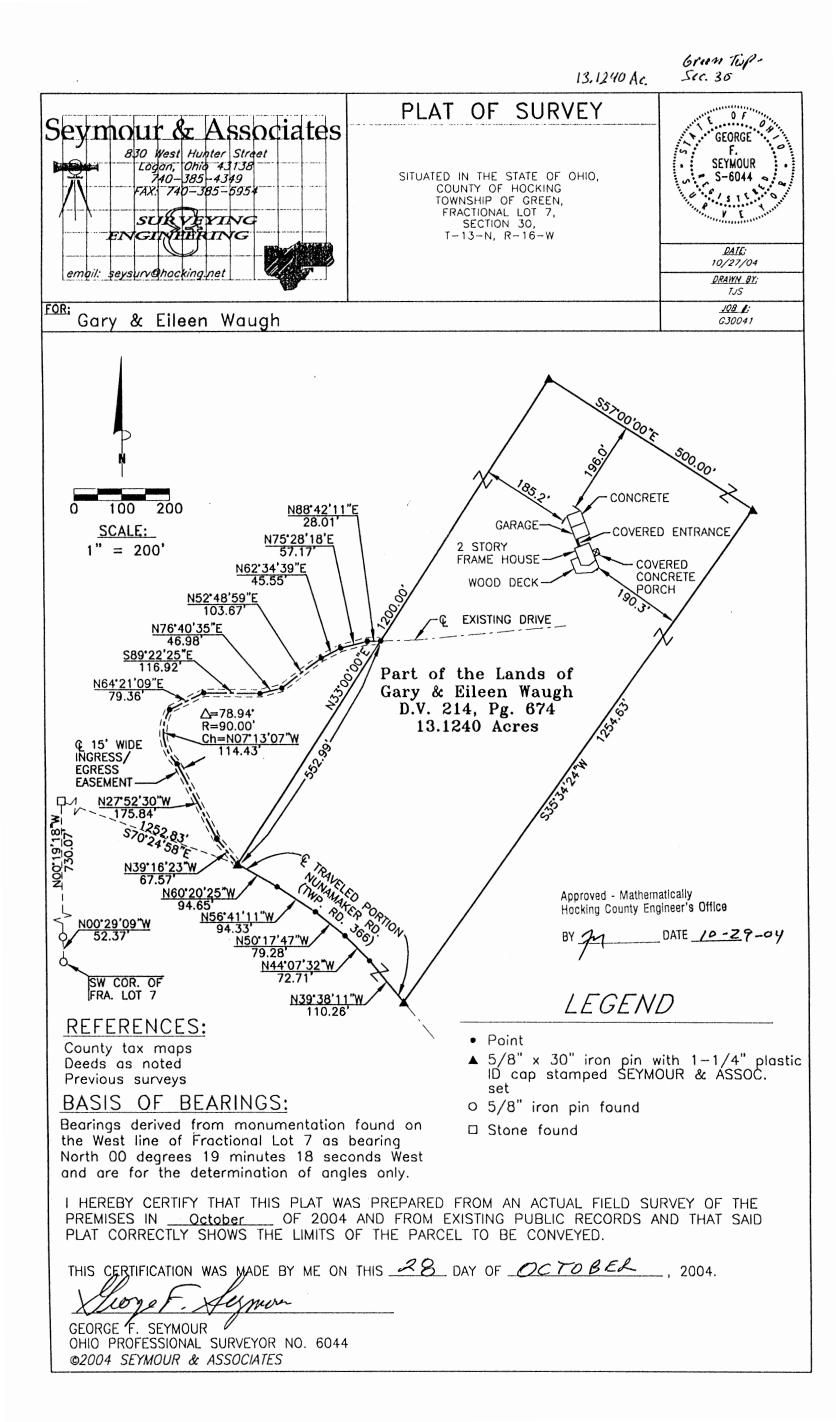
All iron pins described as being set are 5/8" X 30" with an attached 1 1/4" I.D. cap stamped "M.P.B. S-6803".

The above description is the result of an actual survey made by Michael P. Berry, Ohio Registered Surveyor No. 6803, on September 2, 2004.

Approved - Mathematically Hocking County Engineer's Office

BY WB DATE 09-2404

(9-24.04) Michael P. Berr #6803



### EXHIBIT "A" 13.1240 ACRE TRACT

Being a part of the tract of land that is now or formerly in the name of Gary & Eileen Waugh, as recorded in Deed Volume 214 at page 674, Hocking County Recorder's Office, said tract being situated in Fractional Lot 7, Section 30, T13N, R16W, Green Township, Hocking County, State of Ohio, and being more particularly described as follows:

Beginning for reference at an iron pin found on the Southwest corner of Fractional Lot 7;

Thence North 00 degrees 29 minutes 09 seconds West a distance of 52.37 feet to a 5/8" iron pin found;

Thence North 00 degrees 19 minutes 18 seconds West a distance of 730.07 feet to a stone found;

Thence South 70 degrees 24 minutes 58 seconds East a distance of 1252.83 feet to a 5/8" X 30" iron pin with a 1 1/4" plastic identification cap stamped "Seymour & Associates" set in the center of the traveled portion of Nunamaker Road (Township Road 366), said pin being the principal place of beginning of the tract herein described;

Thence with a new line through the Grantor's land the following three courses:

- (1) North 33 degrees 00 minutes 00 seconds East a distance of 1200.00 feet to a 5/8" X 30" iron pin with a 1 1/4" plastic identification cap stamped "Seymour & Associates" set;
- (2) South 57 degrees 00 minutes 00 seconds East a distance of 500.00 feet to a 5/8" X 30" iron pin with a 1 1/4" plastic identification cap stamped "Seymour & Associates" set and
- (3) South 35 degrees 34 minutes 24 seconds West a distance of 1254.63 feet to a 5/8" X 30" iron pin with a 1 1/4" plastic identification cap stamped "Seymour & Associates" set in the center of the traveled portion of Nunamaker Road (Township Road 366).

Thence along the center of the traveled portion of Nunamaker Raod (Township Road 366) the following five courses:

- (1) North 39 degrees 38 minutes 11 seconds West a distance of 110.26 feet to a point;
- (2) North 44 degrees 07 minutes 32 seconds West a distance of 72.71 feet to a point;
- (3) North 50 degrees 17 minutes 47 seconds West a distance of 79.28 feet to a point;
- (4) North 56 degrees 41 minutes 11 seconds West a distance of 94.33 feet to a point and
- (5) North 60 degrees 20 minutes 25 seconds West a distance of 94.65 feet to the principal place of beginning containing 13.1240 acres, more or less, and subject to the right-of-way of Nunamaker Road (Township Road 366) and all easements of record.

The above described tract has included with it a 15 foot wide ingress/egress easement, for the benefit of said tract, their heirs and assigns, the centerline being more particularly described as follows:

Beginning at a  $5/8" \times 30"$  iron pin with a 1 1/4" plastic identification cap stamped "Seymour & Associates" set on the Southwest corner of the above described tract:

Thence along the center of said easement the following 10 courses:

- (1) North 39 degrees 16 minutes 23 seconds West a distance of 67.57 feet to a point;
- (2) North 27 degrees 52 minutes 30 seconds West a distance of 175.84 feet to a point;
- (3) With a non-tangent curve to the right, having a central angle of 78.94 degrees, a radius of 90.00 feet and a chord of which bears North 07 degrees 13 minutes 07 seconds West a distance of 114.43 feet to a point;
- (4) North 64 degrees 21 minutes 09 seconds East a distance of 79.36 feet to a point;
- (5) South 89 degrees 22 minutes 25 seconds East a distance of 116.92 feet to a point;
- (6) North 76 degrees 40 minutes 35 seconds East a distance of 46.98 feet to a point;
- (7) North 52 degrees 48 minutes 59 seconds East a distance of 103.67 feet to a point;
- (8) North 62 degrees 34 minutes 39 seconds East a distance of 45.55 feet to a point;
- (9) North 75 degrees 28 minutes 18 seconds East a distance of 57.17 feet to a point and

10) North 88 degrees 42 minutes 11 seconds East a distance of 28.01 feet to a point on the West line of the 13.1240 acre tract and the termination of said easement.

Seymour & Associates 830 W. Hunter St. Logan, Ohio 43138 (740) 385-4349 All 5/8" X 30" iron pins with 1 1/4" plastic identification caps set are stamped "Seymour & Associates".

The bearings used in the above described tract were based on monumentation found on the West line of Fractional Lot 7 as bearing, North 00 degrees 19 minutes 18 seconds West and are for the determination of angles only.

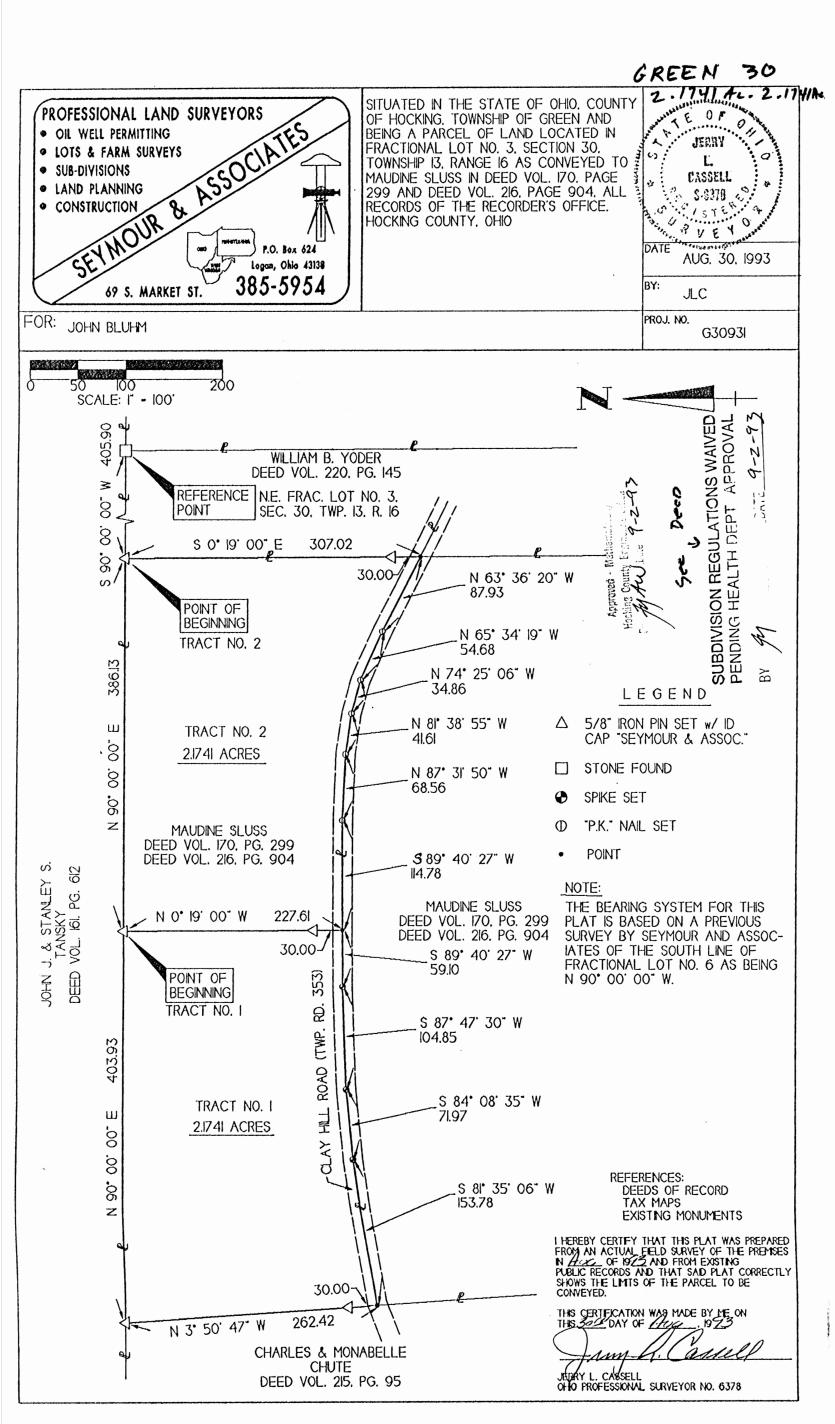
The above described tract was surveyed by George F. Seymour, Ohio Professional Surveyor No. 6044, in October of 2004.

"unun Approved - Mathematically \* GEORGE F. Hocking County Engineer's Office SEYMOUR S-6044 DATE 10 BY

George F. Seymour, P.S. 6044

OCT DE Oʻ Date

Seymour & Associates 30 W. Hunter St. ogan, Ohio 43138 740) 385-4349



#### EXHIBIT "A"

Being a part of the tract of land that is now or formerly in the name of Maudine Sluss as recorded in Deed Volume 170 at page 299 and Deed Volume 216 at page 904, Hocking County Recorder's Office, said tract being part of Fractional Lot 3 situated in Section 30, T13N, R16W, Green Township, Hocking County, State of Ohio and being more particularly described as follows:

Beginning at a 5/8" iron pin with a plastic identification cap set on the grantor's north line and on the north line of Fractional Lot No. 3 from which a stone found on the northeast corner of Fractional Lot No. 3 bears, North 90 degrees 00 minutes 00 seconds East a distance of 792.03 feet;

Thence leaving the north line of said fractional lot and with a new line, South 00 degrees 19 minutes 00 seconds East, passing through a 5/8" iron pin with a plastic identification cap set at 197.61 feet, going a total distance of 227.61 feet to a point in the center of Township Road No. 353;

Thence continuing with a new line along the center of said road the following four courses;

- [1] South 89 degrees 40 minutes 27 seconds West a distance of 59.10 feet to a spike set;
- [2] South 87 degrees 47 minutes 30 seconds West a distance of 104.85 feet to a spike set;
- [3] South 84 degrees 08 minutes 35 seconds West a distance of 71.97 feet to a spike set, and;
- [4] South 81 degrees 35 minutes 06 seconds West a distance of 153.78 feet to a point on the grantor's west line;

Thence leaving the center of said road and along the grantor's west line, North 03 degrees 50 minutes 47 seconds West, passing through a 5/8" iron pin with a plastic identification cap set at 30.00 feet, going a total distance of 262.42 feet to a 5/8" iron pin with a plastic identification cap set on the grantor's northwest corner and on the north line of Fractional Lot No. 3;

Thence along the north line of Fractional Lot No. 3 and the grantor's north line, North 90 degrees 00 minutes 00 seconds East a distance of 403.93 feet to the place of beginning, containing 2.1741 acres, more or less, and subject to the right of way of Township Road No. 353 and all easements of record.

All 5/8" iron pins with a plastic identification cap set are stamped "Seymour & Associates".

The bearings used in the above described tract were derived from a previous survey by Seymour & Associates of the south line of Fractional Lot No. 6 as being North 90 degrees 00 minutes 00 seconds West and are for the determination of angles only.

The above described tract was surveyed by Seymour & Associates under the direct supervision of Jerry L. Cassell, Ohio Professional Surveyor No. 6378, August 30, 1993.

Approved - Mathematically actiong County Engineer's office MAU Date 9-2-97

SUBDIVISION REGULATIONS WAIVED \_ See Pero PENDING HEALTH DEPT. APPROVAL

DATE 9-2-93

SUBDIVISION REGULATIONS WAIVED PENDING HEALTH DEPT. APPROVAL

BY \_\_\_\_\_fy\_

EXHIBIT "A"

\_\_DATE\_\_\_9-2-23

Being a part of the tract of land that is now or formerly in the name of Maudine Sluss as recorded in Deed Volume 170 at page 299 and Deed Volume 216 at page 904, Hocking County Recorder's Office, said tract being part of Fractional Lot 3 situated in Section 30, T13N, R16W, Green Township, Hocking County, State of Ohio and being more particularly described as follows:

Beginning at a 5/8" iron pin with a plastic identification cap set on the grantor's northeast corner and on the north line of Fractional Lot No. 3 from which a stone found on the northeast corner of Fractional Lot No. 3 bears, North 90 degrees 00 minutes 00 seconds East a distance of 405.90 feet;

Thence leaving the north line of said fractional lot and along the grantor's east line, South 00 degrees 19 minutes 00 seconds East, passing through a 5/8" iron pin with a plastic identification cap set at 277.02 feet, going a total distance of 307.02 feet to a point in the center of Township Road No. 353;

Thence leaving the grantor's east line and with a new line along the center of said road the following six courses;

- North 63 degrees 36 minutes 20 seconds West a distance of 87.93 feet to a P.K. nail set;
- [2] North 65 degrees 34 minutes 19 seconds West a distance of 54.68 feet to a P.K. nail set;
- [3] North 74 degrees 25 minutes 06 seconds West a distance of 34.86 feet to a P.K. nail set;
- [4] North 81 degrees 38 minutes 55 seconds West a distance of 41.61 feet to a P.K. nail set;
- [5] North 87 degrees 31 minutes 50 seconds West a distance of 68.56 feet to a P.K. nail set, and;
- [6] North 89 degrees 40 minutes 27 seconds West a distance of 114.78 feet to a point;

Thence leaving the center of said road and continuing with a new line, North 00 degrees 19 minutes 00 seconds West, passing through a 5/8" iron pin with a plastic identification cap set at 30.00 feet, going a total distance of 227.61 feet to a 5/8" iron pin with a plastic identification cap set on the grantor's north line and on the north line of Fractional Lot No. 3;

Thence along the north line of Fractional Lot No. 3 and the grantor's north line, North 90 degrees 00 minutes 00 seconds East a distance of 386.13 feet to the place of beginning, containing 2.1741 acres, more or less, and subject to the right of way of Township Road No. 353 and all easements of record.

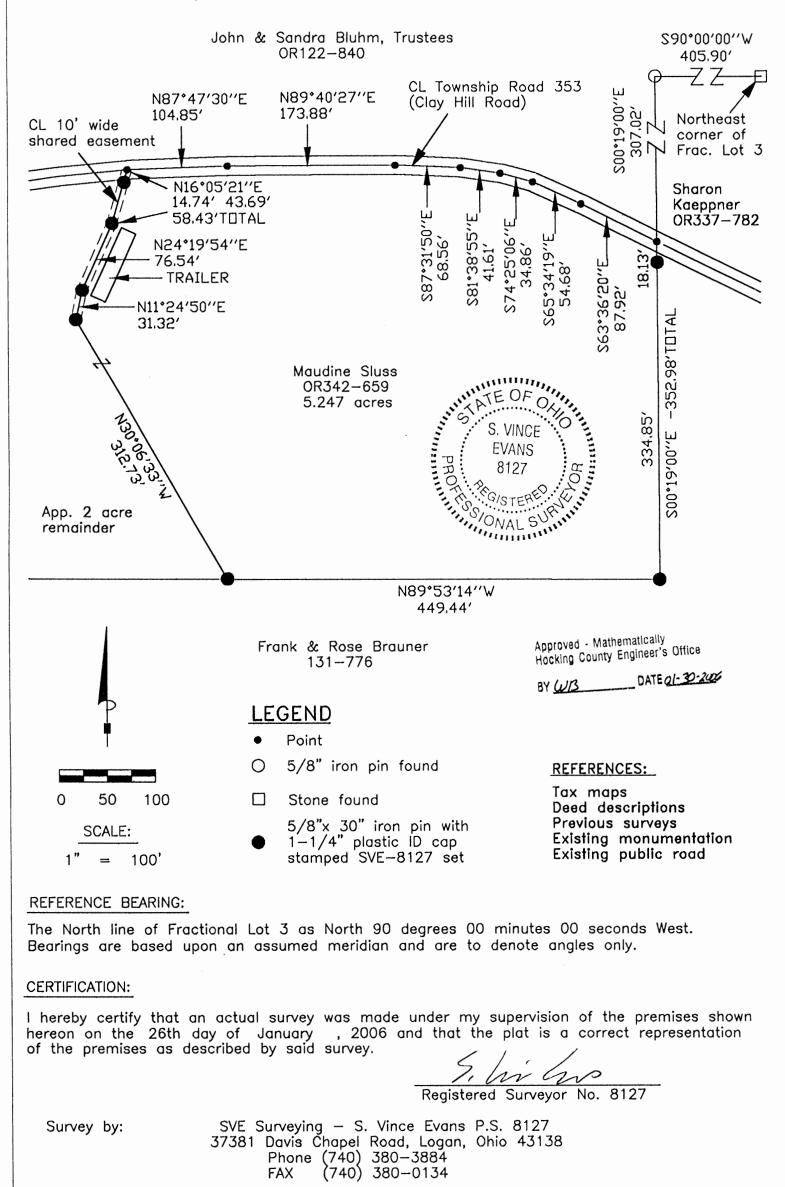
All 5/8" iron pins with a plastic identification cap set are stamped "Seymour & Associates".

The bearings used in the above described tract were derived from a previous survey by Seymour & Associates of the south line of Fractional Lot No. 6 as being North 90 degrees 00 minutes 00 seconds West and are for the determination of angles only.

The above described tract was surveyed by Seymour & Associates under the direct supervision of Jerry L. Cassell, Ohio Professional Surveyor No. 6378, August 30, 1993.

Green Twp-

PLAT OF A 5.247 ACRE TRACT AND A 10 FEET WIDE BY 166.29 FEET LONG Sec. 30 SHARED CENTERLINE EASEMENT OF INGRESS AND EGRESS FOR MAUDINE SLUSS 5.247 Ac Situated in Green Township, Hocking County, Ohio; being part of Fractional Lot 3 of Section 30, Township 13, Range 16.



#### SURVEY DESCRIPTION OF A 10 FEET WIDE BY 166.29 FEET LONG SHARED CENTERLINE EASEMENT OF INGRESS AND EGRESS FOR MAUDINE SLUSS

Situated in Green Township, Hocking County, Ohio; being part of Fractional Lot 3 of Section 30, Township 13, Range 16; and being more particularly described as follows:

Being part of a 7.6518 acre tract as described in deed book Volume OR342, Page 659, to Maudine Sluss.

Commencing at a Stone found at the Northeast corner of Fractional Lot 3;

Thence with the North line of Fractional Lot 3, North 90 degrees 00 minutes 00 seconds West a distance of 405.90 feet to a 5/8" iron pin found;

Thence leaving the North line of Fractional Lot 3, South 00 degrees 19 minutes 00 seconds East a distance of 307.02 feet to a Point in the centerline of Township Road 353 (Clay Hill Road);

Thence leaving the centerline of said Township Road 353 (Clay Hill Road), South 00 degrees 19 minutes 00 seconds East a distance of 352.98 feet to a 5/8" iron pin set, passing a 5/8" iron pin set at a distance of 18.13 feet;

Thence North 89 degrees 53 minutes 14 seconds West a distance of 449.44 feet to a 5/8" iron pin set;

Thence North 30 degrees 06 minutes 33 seconds West a distance of 312.73 feet to a 5/8" iron pin set and being the point of **Beginning** of the 10 feet wide shared centerline easement to be described;

Thence with the centerline of said easement, the following bearings and distances:

1) North 11 degrees 24 minutes 50 seconds East a distance of 31.32 feet to a 5/8" iron pin set;

2) North 24 degrees 19 minutes 54 seconds East a distance of 76.54 feet to a 5/8" iron pin set;

3) North 16 degrees 05 minutes 21 seconds East a distance of 58.43 feet to a Point in the centerline of Township Road 353 (Clay Hill Road), passing a 5/8" iron pin set at a distance of 43.69 feet, and being the end of said 10 feet wide shared centerline easement, subject to the public easement of said Township Road 353 (Clay Hill Road), and any other public or private easements of record.

The above centerline easement survey was based upon information obtained from tax maps, deed descriptions, previous surveys, existing monumentation, and an existing public road. The reference bearing for this survey is the North line of Fractional Lot 3 as North 90 degrees 00 minutes 00 seconds West. Bearings are based upon an assumed meridian and are to denote angles only.

All iron pins set by this survey are 5/8" by 30" and are capped by a 1-1/4" plastic identification cap stamped "SVE-8127".

The above described property was surveyed by S. Vince Evans, Ohio Registered Surveyor No. 8127, on January 26, 2006.

hilso

S. Vince Evans, P. S. 8127

Survey by: SVE Surveying S. Vince Evans, P. S. 8127 37381 Davis Chapel Road Logan, Ohio 43138 Phone (740) 380-3884 FAX (740) 380-0134 PROFILE S. VINCE EVANS 8127 ONAL SURVEN

Approved - Mathematically Hocking County Engineer's Office

EY 1013 DATE 01-30-2006

#### SURVEY DESCRIPTION OF A 5.247 ACRE TRACT FOR MAUDINE SLUSS

Situated in Green Township, Hocking County, Ohio; being part of Fractional Lot 3 of Section 30, Township 13, Range 16; and being more particularly described as follows:

Being part of a 7.6518 acre tract as described in deed book Volume OR342, Page 659, to Maudine Sluss.

Commencing at a Stone found at the Northeast corner of Fractional Lot 3;

Thence with the North line of Fractional Lot 3, North 90 degrees 00 minutes 00 seconds West a distance of 405.90 feet to a 5/8" iron pin found;

Thence leaving the North line of Fractional Lot 3, South 00 degrees 19 minutes 00 seconds East a distance of 307.02 feet to a Point in the centerline of Township Road 353 (Clay Hill Road), and being the point of **Beginning** of the tract of land to be described;

Thence leaving the centerline of said Township Road 353 (Clay Hill Road), South 00 degrees 19 minutes 00 seconds East a distance of 352.98 feet to a 5/8" iron pin set, passing a 5/8" iron pin set at a distance of 18.13 feet;

Thence North 89 degrees 53 minutes 14 seconds West a distance of 449.44 feet to a 5/8" iron pin set;

Thence North 30 degrees 06 minutes 33 seconds West a distance of 312.73 feet to a 5/8" iron pin set;

Thence North 11 degrees 24 minutes 50 seconds East a distance of 31.32 feet to a 5/8" iron pin set;

Thence North 24 degrees 19 minutes 54 seconds East a distance of 76.54 feet to a 5/8" iron pin set;

Thence North 16 degrees 05 minutes 21 seconds East a distance of 58.43 feet to a Point in the centerline of Township Road 353 (Clay Hill Road), passing a 5/8" iron pin set at a distance of 43.69 feet;

Thence with the centerline of said Township Road 353 (Clay Hill Road), the following bearings and distances:

1) North 87 degrees 47 minutes 30 seconds East a distance of 104.85 feet to a Point;

2) North 89 degrees 40 minutes 27 seconds East a distance of 173.88 feet to a Point;

3) South 87 degrees 31 minutes 50 seconds East a distance of 68.56 feet to a Point;

4) South 81 degrees 38 minutes 55 seconds East a distance of 41.61 feet to a Point;

5) South 74 degrees 25 minutes 06 seconds East a distance of 34.86 feet to a Point;

6) South 65 degrees 34 minutes 19 seconds East a distance of 54.68 feet to a Point;

7) South 63 degrees 36 minutes 20 seconds East a distance of 87.92 feet to the point of beginning and containing 5.247 acres, more or less, subject to the public easement of said Township Road 353 (Clay Hill Road), and any other public or private easements of record.

The above 5.247 acre survey was based upon information obtained from tax maps, deed descriptions, previous surveys, existing monumentation, and an existing public road. The reference bearing for this survey is the North line of Fractional Lot 3 as North 90 degrees 00 minutes 00 seconds West. Bearings are based upon an assumed meridian and are to denote angles only.

All iron pins set by this survey are 5/8" by 30" and are capped by a 1-1/4" plastic identification cap stamped "SVE-8127".

The above described property was surveyed by S. Vince Evans, Ohio Registered Surveyor No. 8127, on January 26, 2006.

hilor

S. Vince Evans, P. S. 8127

Survey by: SVE Surveying S. Vince Evans, P. S. 8127 37381 Davis Chapel Road Logan, Ohio 43138 Phone (740) 380-3884 FAX (740) 380-0134



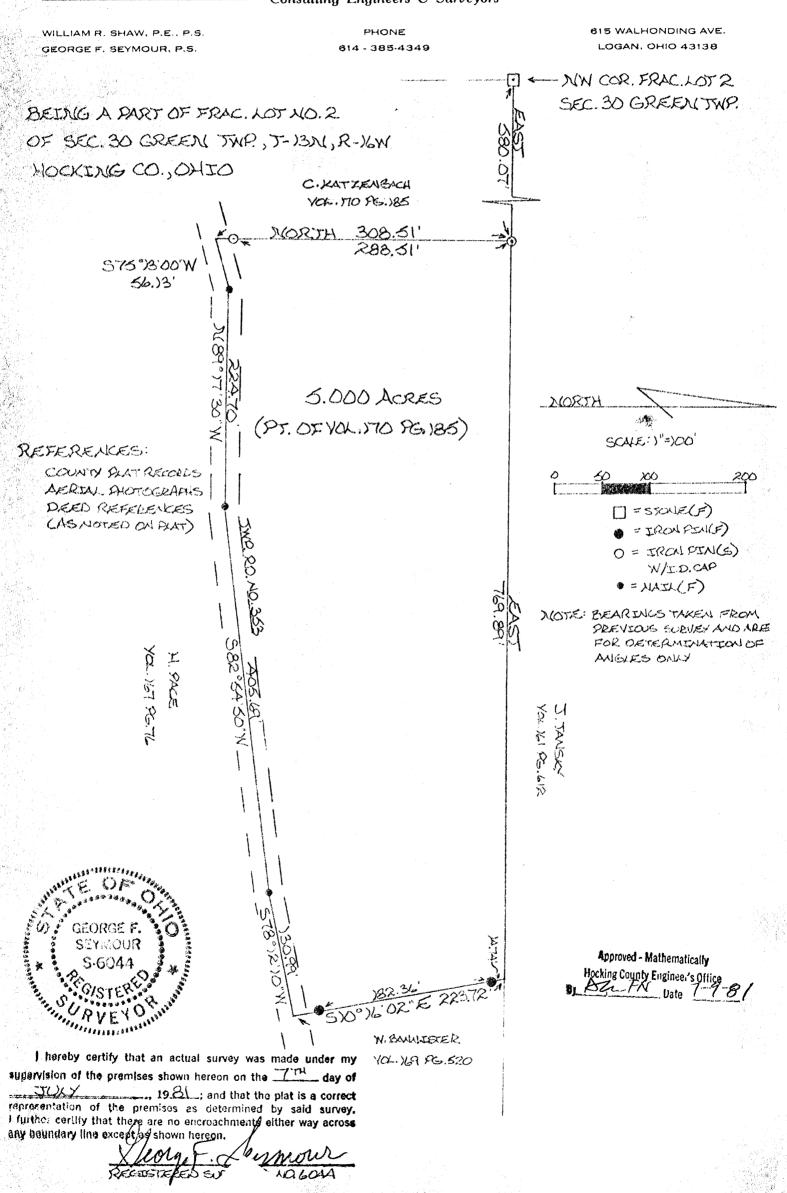
Approved - Mathematically Hocking County Engineer's Office

BY WB DATE 01-30-2006

GREEN 30 5.00 AL .

## Seymour-Shaw & Associates, Inc.

Consulting Engineers & Surveyors



### Seymour-Shaw & Associates, Inc.

Consulting Engineers & Surveyors

WILLIAM R. SHAW, P.E., P.S. GEORGE F. SEYMOUR, P.S.

12404

PHONE 614 - 385-4349 615 WALHONDING AVE. LOGAN, OHIO 43138

Description of Survey for Charles Katzenbach

Being a part of the 10.0097 acre tract transferred to Charles Katzenbach as recorded in Deed Book 170 at page 185, Hocking County Recorder's Office, said tract being situated in Fractional Lots 1 and 2, Section 30, T13N, R16W, Green Township, Hocking County, State of Ohio, and more particularly described as follows:

Beginning at a 5/8" iron pin with a 2" aluminum identification cap set on the north line of Fractional Lot 2 from which a stone found on the northwest corner of Fractional Lot 2 bears West a distance of 580.07 feet;

Thence with the north line of Fractional Lot 2, East a distance of 769.89 feet to the northwest corner of a 2.058 acre tract as recorded in Deed Book 169 at page 520;

Thence leaving the north line of Fractional Lot 1 and with the west line of said 2.058 acre tract, South 10° 16' 02" East, passing through an iron pin found at 14.74 feet and another iron pin found at 197.10 feet, going a total distance of 223.72 feet to a point in the center of Township Road 353;

Thence with the center of said road, the following four courses: (1)South 78° 12' 10" West a distance of 130.99 feet to a nail found, (2)South 82° 54' 50" West a distance of 405.69 feet to a nail found, (3)North 89° 17' 30" West a distance of 224.70 feet to a nail found, and (4)South 75° 13' West a distance of 56.13 feet to a point;


Thence leaving the center of said road, North, passing through a 5/8" iron pin with a 2" aluminum identification cap set at 20.00 feet, going a total distance of 308.51 feet to the place of beginning, containing 5.00 acres, more or less, subject to the right of way of Township Road 353.

The bearings used in the above described tract were taken from a previous survey and are for the determination of angles only.

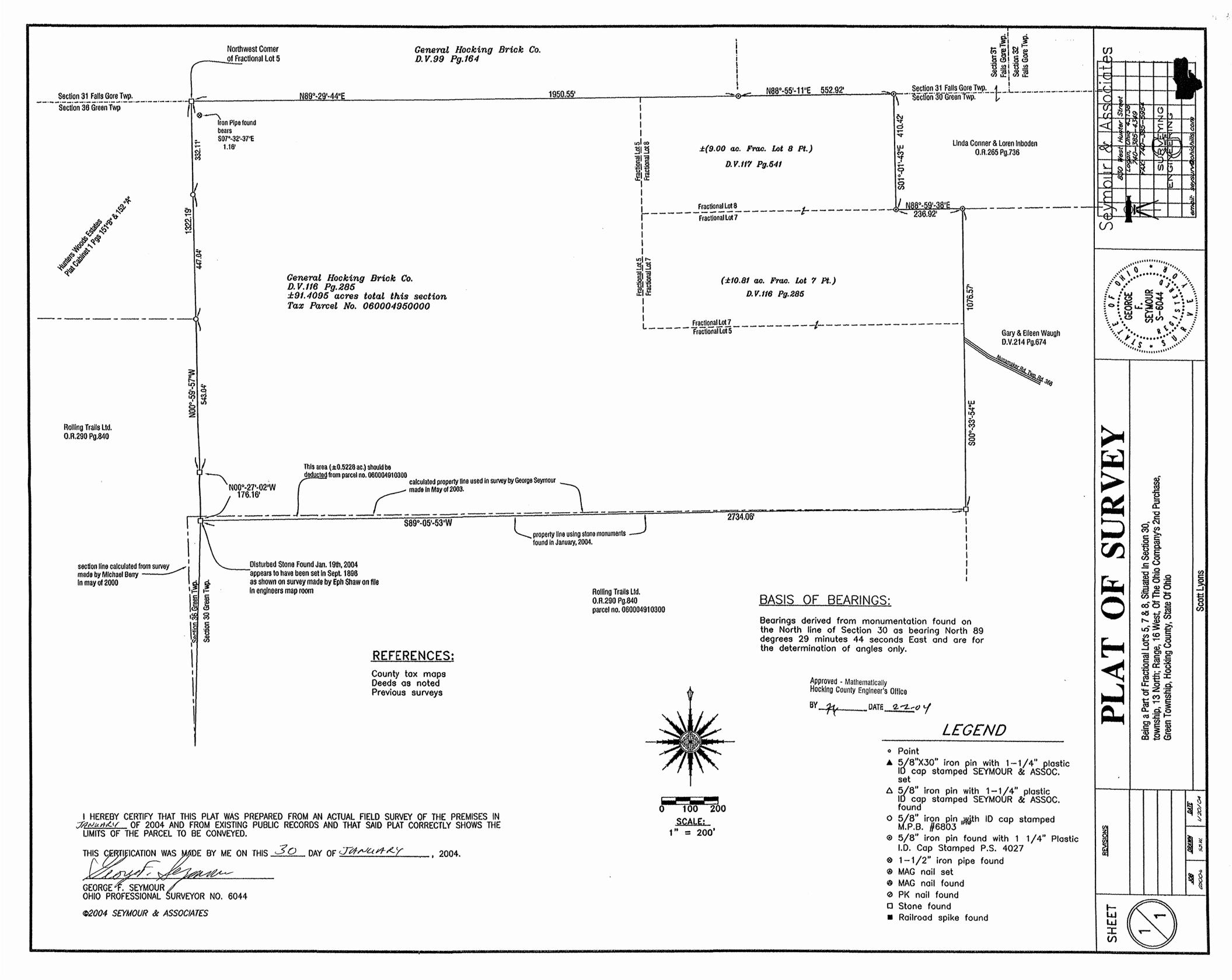
The above described tract was surveyed by George F. Seymour, Ohio Registered Surveyor No. 6044, July 7, 1981.

Approved - Mathematically Hocking County Engineer's Office \_Date \_7-2-8/

Notes to Surveys in Sec 30 TP 13 R 16 Breging at A= N, W, con See all 30" \$ 37.8 19. Ht Hie 24." Norin 21 ft B= Stone Hie 8" S 153 W SI+3 ft Woak 30" W. 22+9 / C= Stre D= Woold 30" NG2, W 30. fr Beech 12"S 9. W 20. pr E= stone Chesnut 36," S59. W. 11. ft F= Chesnut 6" S 45. W 1, +8 H R. odle 30" N34. W 19. H G= Rook 26" S35 8 25. H Cherry 2.4" N 59. W 432 Ht H= stime wook 24 in \$2326 26. I= Hickory 16" N 20.3 H J= Stime Roak 16" NTO, W 9 pt Goods 18. 5254 W 4+1 fr I centify that the progring is a true city of the survey made by me 9" 1896 Eth Show duft It the mekay Surveyor H COO Surveys in Sec 30 TP 13 R 16. 1592. Man Mangal Good closure FRON RECORD david . camsierd OF SURVEYS BOOK 72 03 a #1 PAGE 86+87 HOLKING COUNTY 7 ENGINEERS OFFICE Poor Closure 72.03 0 Assuming Every Line Is NSETL



· · · · ·



#### EXHIBIT "A" 91.4095 ACRE TRACT

Being all of the tract of land that is now or formerly in the name of General Hocking Brick Company, as recorded in Deed Book 116 at page 285, all of the tract of land recorded in Deed Book 117 at page 541, Hocking County Recorder's Office, said tract being part of Fractional Lots 5, 7 & 8 in Section 30, T13N, R16W, Green Township, Hocking County, State of Ohio, and being more particularly described as follows:

Beginning at a stone found and taken to be on the Northwest corner of Fractional Lot 5, this also being the Northwest corner of Section 30, from which an iron pipe found bears, South 07 degrees 32 minutes 37 seconds East a distance of 1.16 feet;

Thence along the North line of Section 30, North 89 degrees 29 minutes 44 seconds East a distance of 1,950.55 feet to a 5/8" iron pin with a plastic identification cap stamped "P.S. 4027" found;

Thence continuing along the North line of Section 30, North 88 degrees 55 minutes 11 seconds East a distance of 552.92 feet to a 5/8" iron pin with a plastic identification cap stamped "P.S. 4027" found;

Thence leaving the North line of Section 30, and along the Grantor's East line, South 01 degree 01 minute 43 seconds East a distance of 410.42 feet to a 5/8" iron pin with a plastic identification cap stamped "P.S. 4027" found;

Thence continuing along the Grantor's East line, North 88 degrees 59 minutes 38 seconds East a distance of 236.92 feet to a 5/8" iron pin with a plastic identification cap stamped "P.S. 4027" found;

Thence along the Grantor's East line, South 00 degrees 33 minutes 54 seconds East a distance of 1,076.57 feet to a stone found on the Grantor's Southeast corner;

Thence along the line (as surveyed by Eph Shaw), the Grantor's South line and not along the line as calculated by a survey performed by me in May of 2003, South 89 degrees 05 minutes 53 seconds West a distance of 2,734.06 feet to a disturbed stone found on January 19, 2004, and taken to be the stone as set by Eph Shaw on September 18, 1896, (shown on a survey on file in the Engineer's Map Room), said stone taken to be on the West line of Section 30 and the Grantor's Southwest corner;

Thence along the West line of Section 30, North 00 degrees 27 minutes 02 seconds West a distance of 176.16 feet to a stone found;

Thence continuing along the West line of Section 30, North 00 degrees 59 minutes 57 seconds West, passing through iron pins with a plastic identification caps stamped "MPB-6803" found at 543.04 feet and 990.08 feet, going a total distance of 1,322.19 feet to the point of beginning containing 91.4095 acres, more or less, and subject to all easements of record.

The bearings used in the above described tract were based on monumentation found on the North line of Section 30 as bearing North 89 degrees 29 minutes 44 seconds East and are for the determination of angles only.

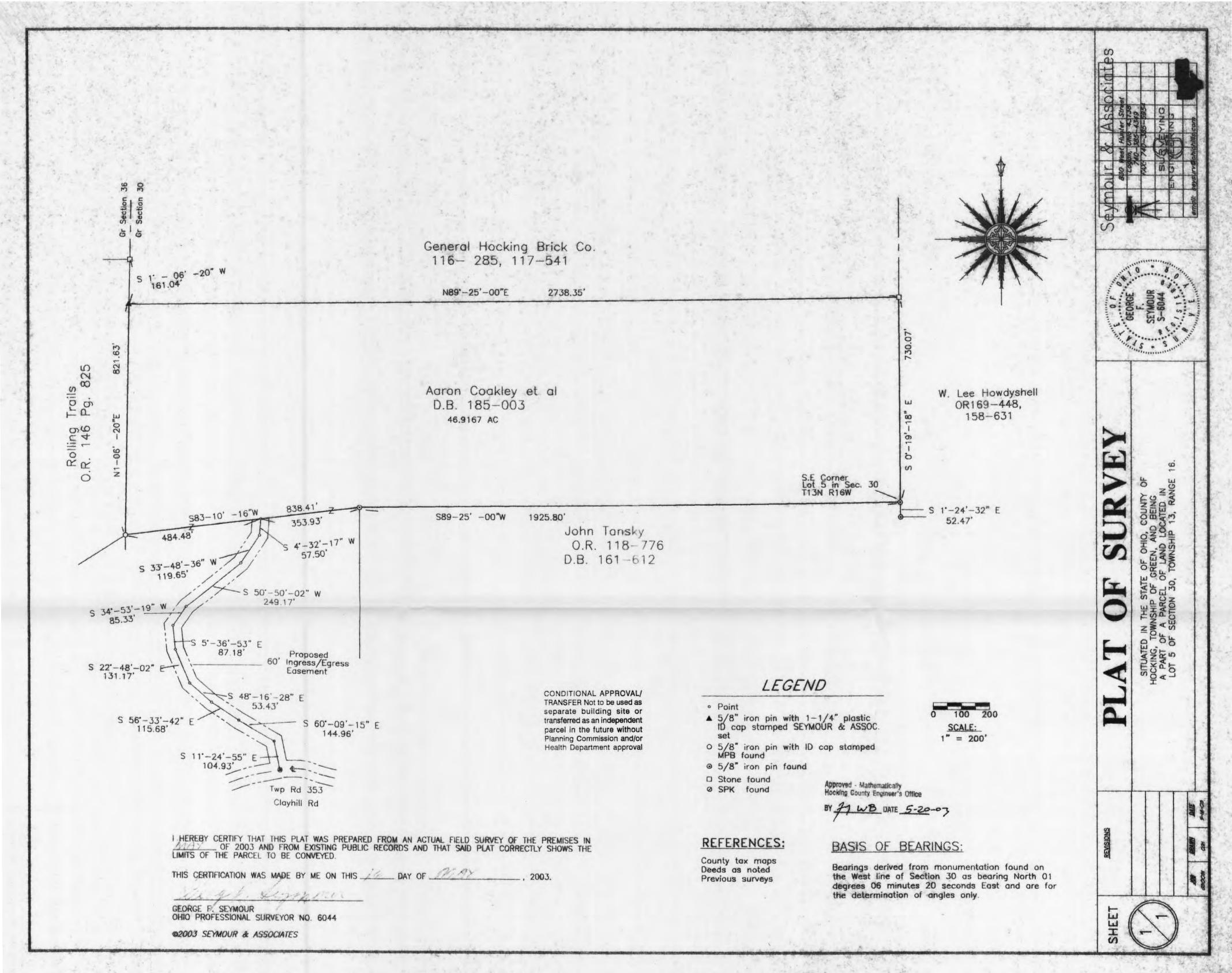
The above described tract was surveyed by George F. Seymour, Ohio Professional Surveyor No. 6044, in January of 2004.

Approved - Mathematically Hocking County Engineer's Office BY 1 DATE2-2-04 Date 30 09 MU George F. Seymour, P.S. 6044

**Seymour & Associates** 830 W. Hunter St. Logan, Ohio 43138 (740) 385-4349

# THIS PAGE LEFT BLANK INTENTIONALLY

# THIS PAGE LEFT BLANK INTENTIONALLY



# **PROPOSED, 60.00 FOOT WIDE, INGRESS-EGRESS EASEMENT**

Being situated on the tract of land in the name of Aaron Coakley, et al, recorded in Deed Book 185 at page 003, Hocking County Recorder's Office, said tract being part of Lot 5 in Section 30, T13N, R16W, Green Township, Hocking County, State of Ohio, and being more particularly described as follows:

Beginning for reference at a 5/8" iron pin found at the Southeast corner of Lot 5;

Thence along the South line of Fractional Lot 5, South 89 degrees 25 minutes 00 seconds West a distance of 1,925.80 feet to a 5/8" iron pin found on the Northwest corner of a tract in the name of John Tansky, as recorded in Official Record 118 at page 776 and Deed Book 161 at page 612;

Thence South 83 degrees 10 minutes 16 seconds West a distance of 353.92 feet to a point, said point being the principle place of beginning of the center of the easement herein described;

Thence along the center of said 60.00 foot wide, ingress-egress easement, the following ten courses:

- 1. South 04 degrees 32 minutes 17 seconds West a distance of 57.50 feet to a point;
- 2. South 33 degrees 48 minutes 36 seconds West a distance of 119.65 feet to a point;
- 3. South 50 degrees 50 minutes 02 seconds West a distance of 249.17 feet to a point;
- 4. South 34 degrees 53 minutes 19 seconds West a distance of 85.33 feet to a point;
- 5. South 05 degrees 36 minutes 53 seconds East a distance of 87.18 feet to a point;
- 6. South 22 degrees 48 minutes 02 seconds East a distance of 131.17 feet to a point;

7. South 48 degrees 16 minutes 28 seconds East a distance of 53.43 feet to a point;

8. South 56 degrees 33 minutes 42 seconds East a distance of 115.68 feet to a point;

- 9. South 60 degrees 09 minutes 15 seconds East a distance of 144.96 feet to a point;
- 10. South 11 degrees 24 minutes 55 seconds East a distance of 104.93 feet to a point in the centerline of Clay Hill Road (Township Road 353), said point being the termination of said easement.

Easen and only Approved - Mathematically Hocking County Engineer's Office DATE 7-28-03

Seymour & Associates 330 W. Hunter St. Jogan, Ohio 43138 740) 385-4349

#### EXHIBIT "A" 46.9167 ACRE TRACT

Being a part of the tract of land that is now or formerly in the name of Aaron Coakley, et al, as recorded in Deed Book 185 at page 003, Hocking County Recorder's Office, said tract being part of Lot 5 in Section 30, T13N, R16W, Green Township, Hocking County, State of Ohio, and being more particularly described as follows:

Beginning for referenced at a 5/8" iron pin found on the Southeast corner of Lot 5 in Section 30, T13N, R16W;

Thence along the South line of Lot 5, South 89 degrees 25 minutes 00 seconds West a distance of 1,925.80 feet to a 5/8" iron pin found on the Northwest corner of a tract in the name of John Tansky, as recorded in Official Record 118 at page 776 and Deed Book 161 at page 612;

Thence South 83 degrees 10 minutes 16 seconds West, passing the centerline of a 60.00 foot wide, proposed, ingress-egress easement, at 353.92 feet, going a total distance of 838.41 feet to an iron pin with a plastic identification cap stamped "MPB-S6803" found on the West line of Section 30;

Thence along the West line of Section 30, North 01 degree 06 minutes 20 seconds East a distance of 821.63 feet to a 5/8" X 30" iron pin with a plastic identification cap set on the Southwest corner of a tract in the name of General Hocking Brick Company, as recorded in Deed Book 116 at page 285 and Deed Book 117 at page 541, and the Grantor's Northwest corner;

Thence along the South line of the General Hocking Brick Company tract, and the Grantor's North line, North 89 degrees 25 minutes 00 seconds East a distance of 2,738.35 feet to a stone found on the East line of Fractional Lot 5 and the West line of a tract in the name of W. Lee Howdyshell, as recorded in Official Record 169 at page 448 and Deed Book 158 at page 631;

Thence along the Grantor's East line, and the West line of the W. Lee Howdyshell tract, South 00 degrees 19 minutes 18 seconds East a distance of 730.07 feet to the principle place of beginning containing 46.9167 acres, more or less, and subject to all easements of record.

All 5/8" X 30" iron pins with plastic identification caps set are stamped "Seymour & Associates".

The bearings used in the above described tract were based on monumentation found on the West line of Section 30 as bearing, North 01 degree 06 minutes 19 seconds East and are for the determination of angles only.

The above described tract was surveyed by George F. Seymour, Ohio Professional Surveyor No. 6044, in May of 2003.

Approved - Mathematically Hocking County Engineer's Office

Georgé F. Seymour, P.S. 6044 Date GEORGE F SEYMOUR S-6044 TO STERED WE AND SURVEY

Seymour & Associates 330 W. Hunter St. ogan, Ohio 43138 740) 385-4349

# PROPOSED, 60.00 FOOT WIDE, INGRESS-EGRESS EASEMENT

Being situated on the tract of land in the name of Aaron Coakley, et al, recorded in Deed Book 185 at page 003, Hocking County Recorder's Office, said tract being part of Lot 5 in Section 30, T13N, R16W, Green Township, Hocking County, State of Ohio, and being more particularly described as follows:

Beginning for reference at a 5/8" iron pin found at the Southeast corner of Lot 5;

Thence along the South line of Fractional Lot 5, South 89 degrees 25 minutes 00 seconds West a distance of 1,925.80 feet to a 5/8" iron pin found on the Northwest corner of a tract in the name of John Tansky, as recorded in Official Record 118 at page 776 and Deed Book 161 at page 612;

Thence South 83 degrees 10 minutes 16 seconds West a distance of 353.92 feet to a point, said point being the principle place of beginning of the center of the easement herein described;

Thence along the center of said 60.00 foot wide, ingress-egress easement, the following ten courses:

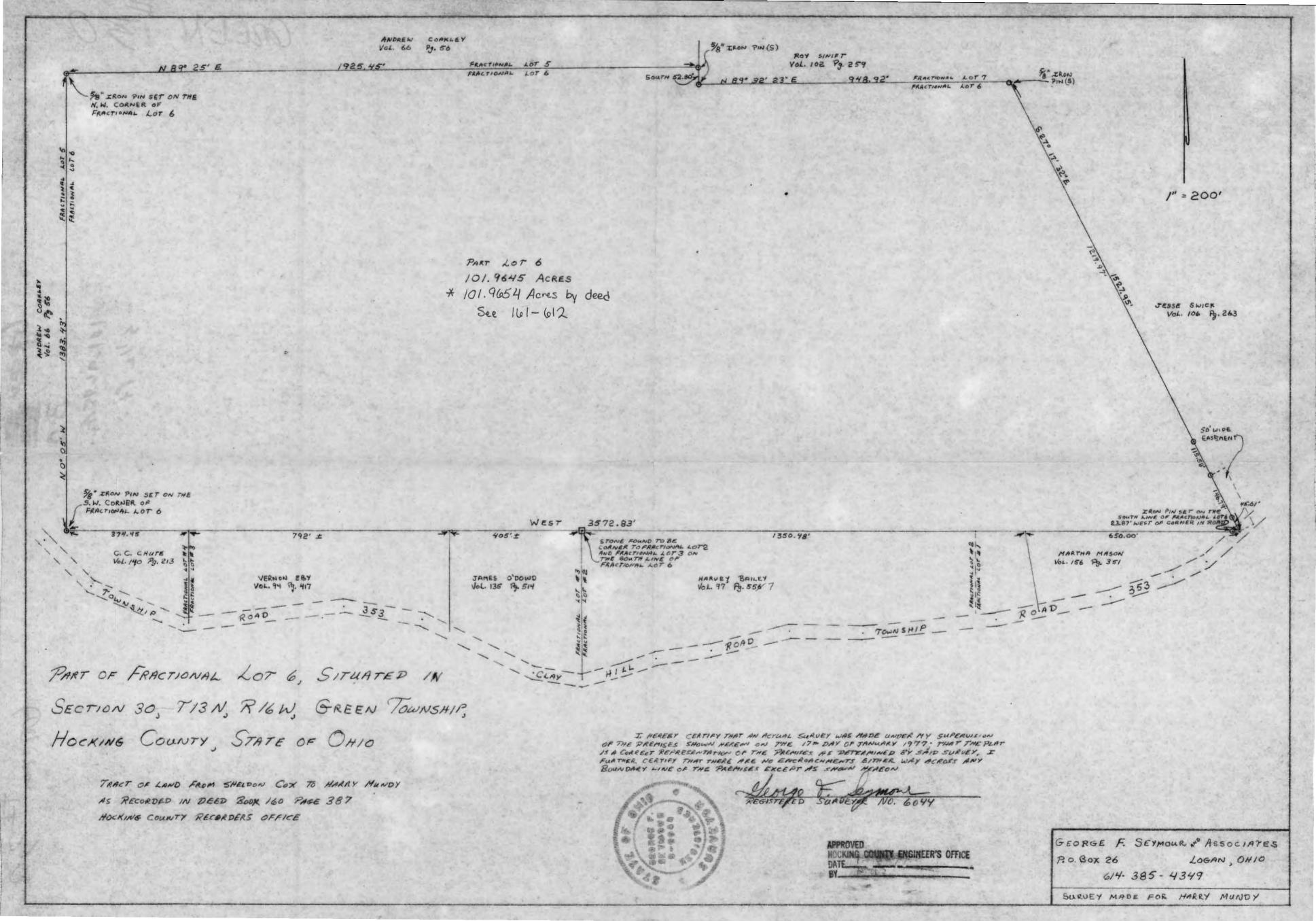
- 1. South 04 degrees 32 minutes 17 seconds West a distance of 57.50 feet to a point;
- 2. South 33 degrees 48 minutes 36 seconds West a distance of 119.65 feet to a point;
- 3. South 50 degrees 50 minutes 02 seconds West a distance of 249.17 feet to a point;
- 4. South 34 degrees 53 minutes 19 seconds West a distance of 85.33 feet to a point;
- 5. South 05 degrees 36 minutes 53 seconds East a distance of 87.18 feet to a point;
- 6. South 22 degrees 48 minutes 02 seconds East a distance of 131.17 feet to a point;


7. South 48 degrees 16 minutes 28 seconds East a distance of 53.43 feet to a point;

- 8. South 56 degrees 33 minutes 42 seconds East a distance of 115.68 feet to a point;
- 9. South 60 degrees 09 minutes 15 seconds East a distance of 144.96 feet to a point;
- 10. South 11 degrees 24 minutes 55 seconds East a distance of 104.93 feet to a point in the centerline of Clay Hill Road (Township Road 353), said point being the termination of said easement.

Approved - Mathematically Hocking County Engineer's Office BY \_ DATE 2-28-03

**Se)** 830 W. Hunter St. m, Ohio 43138 )) 385-4349 nour & Associates





	of 12 acres out of Lot 3 Section 30	T_13_TP_16
as deeded to	Woods from Harvie woods	
	Surveyed by F	N. THENCE SHE
		7 26-1912
for Fi	eld Notes see Book 1-1911 Page 40	Bee weight chamme
		•
<u> </u>		

.

# PLAT OF SURVEY

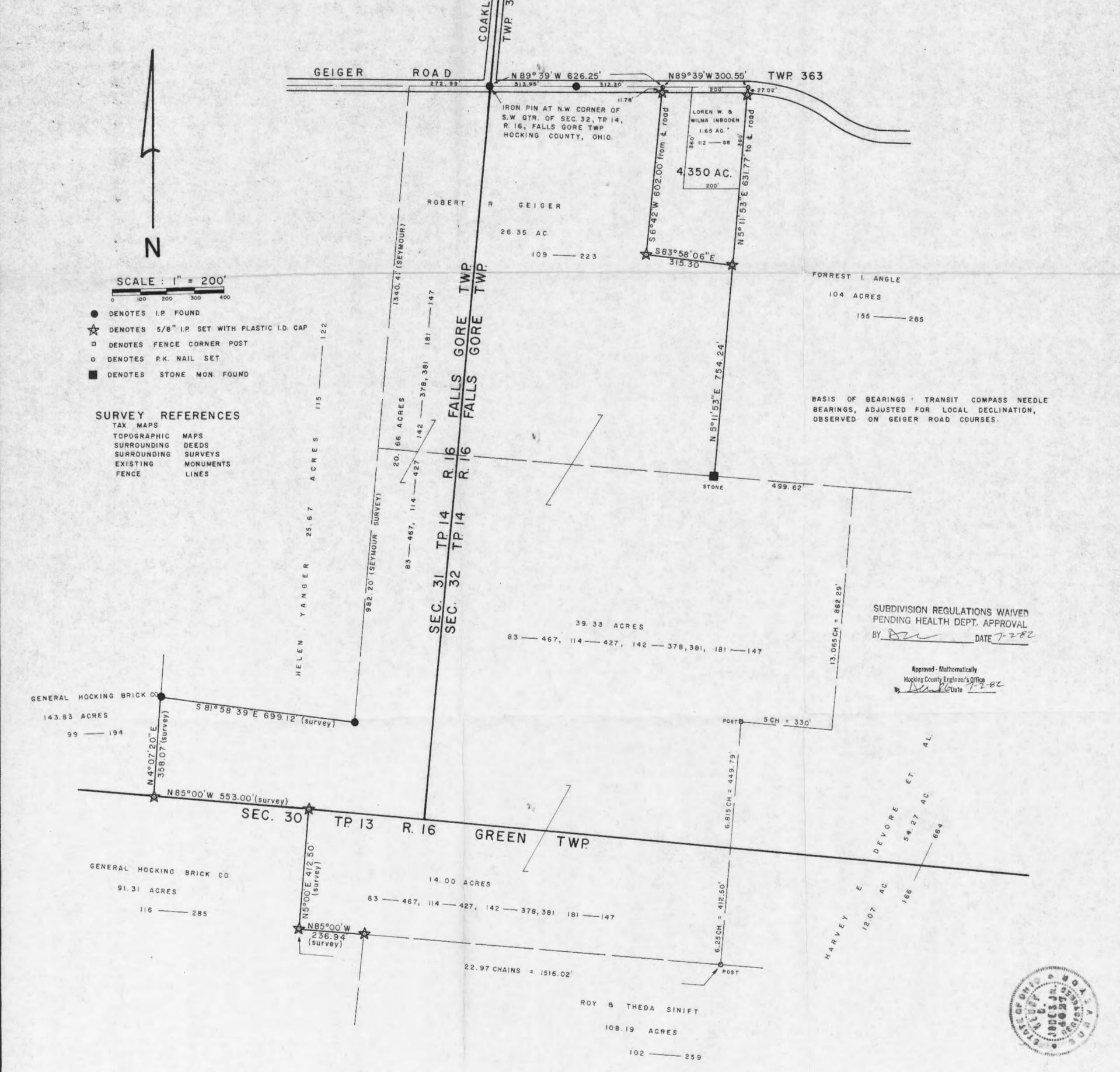
ROBERT R. GEIGER TO DELINEATE A 4.350 ACRE PARCEL OF LAND OUT OF HIS (what will be 28 AC. when Loren W. & Wilma Inboden QUIT CLAIM their 1.65 AC. porcel bock to GEIGER to enable GEIGER to write a new deed to INBODEN). THE 4.350 ACRE PARCEL BEING SITUATED IN THE S.W. QTR. OF SECTION 32, TP. 14, R. 16, FALLS GORE TWP, HOCKING CO., OHIO. AND FURTHER TO DELINEATE 5 COURSES ON GEIGER'S PROPERTY IN THE SOUTHWEST CORNER. NOTE ----- COURSES SHOWN WITH DASHED LINES WERE NOT SURVEYED.

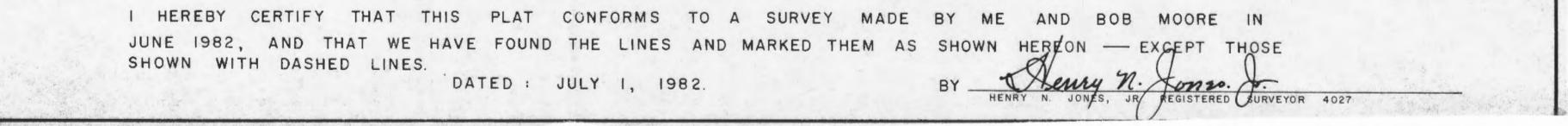
ROAD

4

唐:

a Cont





Not: Following the execution of a Quit Claim Weed by Lorene W. & Wilma Inboden for their 1.65 acre track D.B. 112 page 68 to Robert R. Geiger the following placed discription will apply -

Being a part of a certain track of land transferred to Robert R. Geiger as shown of record in Deed Book 109 page 223 (and Intoden Quit Claim book & page -?) Situated in the Southwest Quarter of Section 32, TP. 14, R. 16, Falls Gore Township, Hocking County, Ohio and More particularly described as follows:

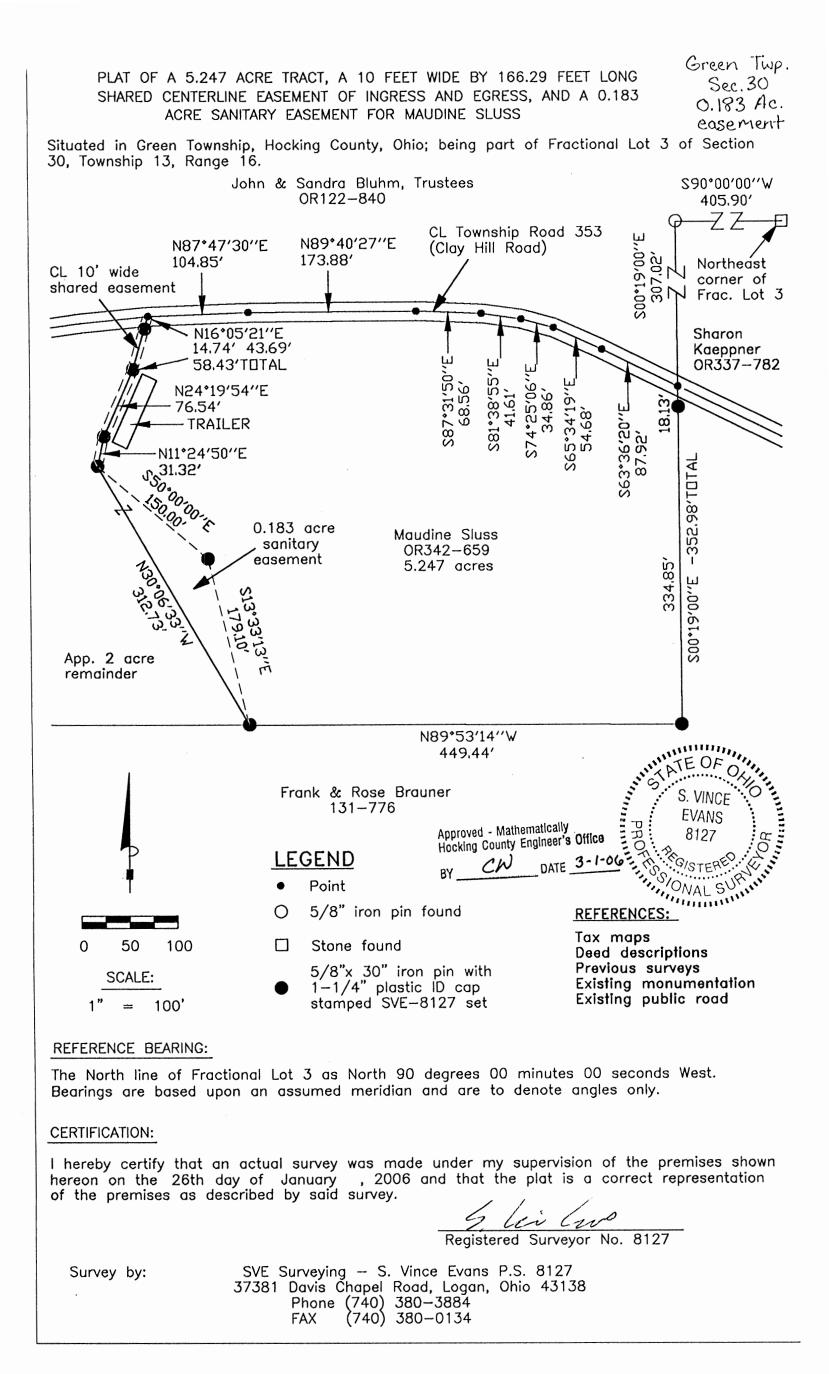
Beginning for a point of reference at an iron pin found at the north west corner of the southwest Quarter of Section 32, Tp. 14, R. 16, Falls Gore Township. Hocking County, Ohio at the intersection of the centerlines of Geiger Road (Twp. 363) and Coakley Road (Twp. 367);

Thence South 89° 39' East with and along the center of Geiger Road for a distance of 626.25 feet to a P.K. nail set in the center of Geiger Road at the true place of beginning of this description, passing on iron pin found on line at 313.45 feet;

Thence South 6° 42' West for a distance of 602.00 feet to a 3/8 inch iron pin set with a plashic identification cap, passing a 3/8 inch iron pin set with a plashic I.D. cap on line at 11.76 feet;

Thence South 83° 58' 06" East for a distance of 315.30 feet to a 5/8 inch iron pin set with a plastic I.D. cap on the line between Geiger and Forrest I. Angle (D.B. 155 p. 285)

Thence North 5' 11' 53' East with and along the line between Geiger and Angle for a distance of 631.77 feet to a P.K. nail set in the center of Geiger Road, passing a 5/8 Inch iron pin set with a plashie I.D. cap at 604.75 feet, Thence North 89° 39' West with and along the Center of Geiger Road for a distance of 300.55 feet to the R.K. nail at the true place of beginning of this description containing # 350 acres, more or less, of land Subject to Itrahway and any other easements of record. This description prepared by Henry N. Jones, Jr., Req. Surveyor 4027 from a survey of the premises made in June 1982. The Basis of Bearings for bearings used in this description. Is the observed transit Compass needle bearings, adjusted for-local declination observed on Geiger Road Courses. Henry M. Jours Jo Rela Suroryn 4027 HENRY N. JONES, JR. PHONE 614-332-4353 14964 CLAPPER HOLLOW ROAD LAURELVILLE, OH 43135



#### SURVEY DESCRIPTION OF A 0.183 ACRE SANITARY EASEMENT FOR MAUDINE SLUSS

Situated in Green Township, Hocking County, Ohio; being part of Fractional Lot 3 of Section 30, Township 13, Range 16; and being more particularly described as follows:

Being part of a 7.6518 acre tract as described in deed book Volume OR342, Page 659, to Maudine Sluss.

Commencing at a Stone found at the Northeast corner of Fractional Lot 3;

Thence with the North line of Fractional Lot 3, North 90 degrees 00 minutes 00 seconds West a distance of 405.90 feet to a 5/8" iron pin found;

Thence leaving the North line of Fractional Lot 3, South 00 degrees 19 minutes 00 seconds East a distance of 307.02 feet to a Point in the centerline of Township Road 353 (Clay Hill Road);

Thence leaving the centerline of said Township Road 353 (Clay Hill Road), South 00 degrees 19 minutes 00 seconds East a distance of 352.98 feet to a 5/8" iron pin set, passing a 5/8" iron pin set at a distance of 18.13 feet;

Thence North 89 degrees 53 minutes 14 seconds West a distance of 449.44 feet to a 5/8" iron pin set and being the point of **Beginning** of the sanitary easement to be described;

Thence North 30 degrees 06 minutes 33 seconds West a distance of 312.73 feet to a 5/8" iron pin set;

Thence South 50 degrees 00 minutes 00 seconds East a distance of 150.00 feet to a 5/8" iron pin set;

Thence South 13 degrees 33 minutes 13 seconds East a distance of 179.10 feet to the point of beginning and containing 0.183 acres, more or less, subject to any public or private easements of record.

The above 0.183 acre sanitary easement survey was based upon information obtained from tax maps, deed descriptions, previous surveys, existing monumentation, and an existing public road. The reference bearing for this survey is the North line of Fractional Lot 3 as North 90 degrees 00 minutes 00 seconds West. Bearings are based upon an assumed meridian and are to denote angles only.

All iron pins set by this survey are 5/8" by 30" and are capped by a 1-1/4" plastic identification cap stamped "SVE-8127".

The above described property was surveyed by S. Vince Evans, Ohio Registered Surveyor No. 8127, on January 26, 2006.

S. Vince Evans, P. S. 8127

S. Vince Evans, P. S. 8127

Survey by: SVE Surveying S. Vince Evans, P. S. 8127 37381 Davis Chapel Road Logan, Ohio 43138 Phone (740) 380-3884 FAX (740) 380-0134



Approved - Mathematically Hocking County Engineer's Office DATE 3-1-06 CW BY

# SURVEY DESCRIPTION OF A 5.247 ACRE TRACT FOR MAUDINE SLUSS

Situated in Green Township, Hocking County, Ohio; being part of Fractional Lot 3 of Section 30, Township 13, Range 16; and being more particularly described as follows:

Being part of a 7.6518 acre tract as described in deed book Volume OR342, Page 659, to Maudine Sluss.

Commencing at a Stone found at the Northeast corner of Fractional Lot 3;

Thence with the North line of Fractional Lot 3, North 90 degrees 00 minutes 00 seconds West a distance of 405.90 feet to a 5/8" iron pin found;

Thence leaving the North line of Fractional Lot 3, South 00 degrees 19 minutes 00 seconds East a distance of 307.02 feet to a Point in the centerline of Township Road 353 (Clay Hill Road), and being the point of **Beginning** of the tract of land to be described;

Thence leaving the centerline of said Township Road 353 (Clay Hill Road), South 00 degrees 19 minutes 00 seconds East a distance of 352.98 feet to a 5/8" iron pin set, passing a 5/8" iron pin set at a distance of 18.13 feet;

Thence North 89 degrees 53 minutes 14 seconds West a distance of 449.44 feet to a 5/8" iron pin set;

Thence North 30 degrees 06 minutes 33 seconds West a distance of 312.73 feet to a 5/8" iron pin set;

Thence North 11 degrees 24 minutes 50 seconds East a distance of 31.32 feet to a 5/8" iron pin set;

Thence North 24 degrees 19 minutes 54 seconds East a distance of 76.54 feet to a 5/8" iron pin set;

Thence North 16 degrees 05 minutes 21 seconds East a distance of 58.43 feet to a Point in the centerline of Township Road 353 (Clay Hill Road), passing a 5/8" iron pin set at a distance of 43.69 feet;

Thence with the centerline of said Township Road 353 (Clay Hill Road), the following bearings and distances:

1) North 87 degrees 47 minutes 30 seconds East a distance of 104.85 feet to a Point;

2) North 89 degrees 40 minutes 27 seconds East a distance of 173.88 feet to a Point;

3) South 87 degrees 31 minutes 50 seconds East a distance of 68.56 feet to a Point;

4) South 81 degrees 38 minutes 55 seconds East a distance of 41.61 feet to a Point;

5) South 74 degrees 25 minutes 06 seconds East a distance of 34.86 feet to a Point;

6) South 65 degrees 34 minutes 19 seconds East a distance of 54.68 feet to a Point;

7) South 63 degrees 36 minutes 20 seconds East a distance of 87.92 feet to the point of beginning and containing 5.247 acres, more or less, subject to the public easement of said Township Road 353 (Clay Hill Road), and any other public or private easements of record.

The above 5.247 acre survey was based upon information obtained from tax maps, deed descriptions, previous surveys, existing monumentation, and an existing public road. The reference bearing for this survey is the North line of Fractional Lot 3 as North 90 degrees 00 minutes 00 seconds West. Bearings are based upon an assumed meridian and are to denote angles only.

All iron pins set by this survey are 5/8" by 30" and are capped by a 1-1/4" plastic identification cap stamped "SVE-8127".

The above described property was surveyed by S. Vince Evans, Ohio Registered Surveyor No. 8127, on January 26, 2006.

him

S. Vince Evans, P. S. 8127

Survey by: SVE Surveying S. Vince Evans, P. S. 8127 37381 Davis Chapel Road Logan, Ohio 43138 Phone (740) 380-3884 FAX (740) 380-0134



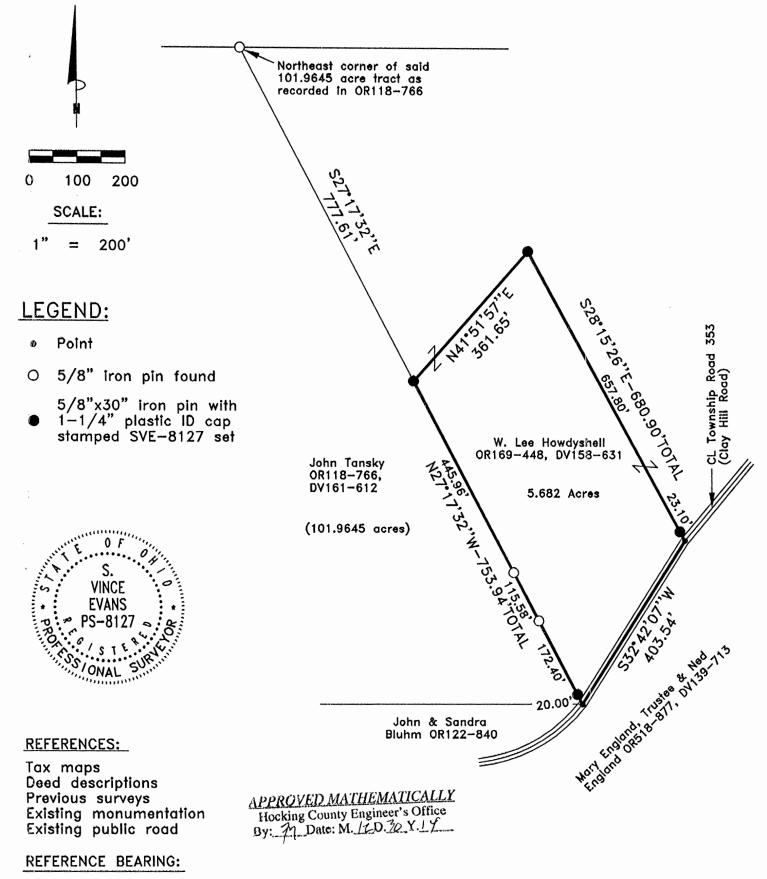
Approved - Mathematically Hocking County Engineer's Office

DATE 01-30-2006 BYWB



PRELIMINARY DRIVEWAY REVIEW IS APPROVED INITIALS COMMENTS:

Situated in Green Township, Hocking County, Ohio; being part of Fractional Lot 6 of Section 30, Township 13, Range 16.



The east line of said 101.9645 acre tract as South 27 degrees 17 minutes 32 seconds East. Bearings are based upon an assumed meridian and are to denote angles only.

#### **CERTIFICATION:**

÷

I hereby certify that an actual survey was made under my supervision of the premises shown hereon on the 19th day of December, 2014 and that the plat is a correct representation of the premises as described by said survey.

Registered Surveyor No. 8127

Survey by:

S. Vince Evans Surveying — S. Vince Evans P.S. 8127 64103 Woodgeard Road, Creola, Ohio 45622 Phone (740) 380—3884 FAX (740) 596—5831

### SURVEY DESCRIPTION OF A 5.682 ACRE TRACT

Situated in Green Township, Hocking County, Ohio; being part of Fractional Lot 6 of Section 30, Township 13, Range 16; and being more particularly described as follows:

Being part of a 23.18 acre tract as described in Volume OR169, Page 448 and Deed Volume 158, Page 631, to W. Lee Howdyshell.

Commencing at a 5/8" iron pin found at the Northeast corner of a 101.9645 acre tract as recorded in Volume OR118, Page 766;

Thence with the east line of said 101.9645 acre tract, South 27 degrees 17 minutes 32 seconds East a distance of 777.61 feet to a 5/8" iron pin set and being the point of **Beginning** of the tract of land to be described;

Thence leaving the east line of said 101.9645 acre tract, North 41 degrees 51 minutes 57 seconds East a distance of 361.65 feet to a 5/8" iron pin set;

Thence South 28 degrees 15 minutes 26 seconds East a distance of 680.90 feet to a Point in the centerline of Township Road 353 (Clay Hill Road), passing a 5/8" iron pin set at a distance of 657.80 feet;

Thence with the centerline of Township Road 353 (Clay Hill Road), South 32 degrees 42 minutes 07 seconds West a distance of 403.54 feet to a Point;

Thence leaving the centerline of Township Road 353 (Clay Hill Road) and with the east line of said 101.9645 acre tract, North 27 degrees 17 minutes 32 seconds West a distance of 753.94 feet, passing a 5/8" iron pin set at a distance of 20.00 feet and passing 5/8" iron pins found at a distance of 192.40 and 307.98 feet, to the point of beginning and containing 5.682 acres, more or less, subject to any public or private easements of record.

The above 5.682 acre survey was based upon information obtained from tax maps, deed descriptions, previous surveys, existing monumentation, and an existing public road. The reference bearing for this survey is the east line of said 101.9645 acre tract as South 27 degrees 17 minutes 32 seconds East. Bearings are based upon an assumed meridian and are to denote angles only.

All iron pins set by this survey are 5/8" by 30" and are capped by a 1-1/4" plastic identification cap stamped "SVE-8127".

The above described property was surveyed by S. Vince Evans, Ohio Registered Surveyor No. 8127, on December 19, 2014.

I

S. Vince Evans, P. S. 8127

Survey by: S. Vince Evans Surveying S. Vince Evans, P. S. 8127 64103 Woodgeard Road Creola, Ohio 45622 Phone (740) 380-3884 FAX (740) 596-5831

0 5 VINCE EVANS SIONAL

WE ROVED MATHEMATICALLY Hocking County Engineer's Office By: \_\_\_\_\_ Date: M. 12D. 20Y. 1.Y