DESCRIPTION LUTZ - 2.014 ACRES Situated in the Township of Laurel, County of Hocking, State of Ohio and being a part of the southwest quarter of Section 14, Town 12, Range 18, bounded and described as follows: Commencing at a stone in the south line of Section 14. said stone being South 86°03'31" East 1475.86 feet from the Southwest corner of Section 14; thence North 2005'30" East 1337.01 feet to an iron pin, said iron pin being the place of beginning for the tract of land herein described; thence North 86°29' West 312.25 feet to an iron pin; thence North 20025' East 430.93 feet to a point in Township Road 232, passing an iron pin at 397.18 feet; thence with said Township Road South 47°07' E 233.34 feet to an iron pin; thence leaving said Township Road South 2005'30" West 264.40 feet to the place of beginning and containing 2.014 acres more or less subject to the right of way of Township Road 232. Prepared by: William M. Warker Registered Surveyor #5216 APPROVED HOCKING COUNTY ENGINEERS OFFICE LOGAN, OHIO 43138

DEC 2 6 1973

J.E.

Saure 14

DESCRIPTION OF A 0.56 ACRE PARCEL OF LAND SITUATED IN THE SOUTHEAST QUARTER OF THE SOUTH WEST QUARTER OF SECTION 14, TOWNSHIP 12, HANGE 18, LAUREL TOWNSHIP, HOCKING COUNTY, OHIO AND BEING MORE ACCURATELY DESCRIBED AS FOLLOWS:

BEGINNING AT A STONE IN THE SOUTHWEST CORNER OF THE SOUTHEAST QUARTER OF THE SOUTHWEST

QUARTER OF SECTION 14; THENCE NORTH 4-57 EAST A DISTANCE OF 1329.25 FEBT TO A POINT; THENCE SOUTH

THEORY OF THE TOTAL PROPERTY OF THE SOUTH ASSETT TO A POINT; THENCE SOUTH

THEORY OF THE SOUTHWEST

TO A SPIKE IN THE CENTERLINE OF TOWNSHIP ROAD 232 ** THENCE

**THEORY OF THE SOUTHWEST

**THEORY OF THE SOUTHWEST

**THEORY OF TOWNSHIP ROAD 232 ** THENCE WITH THE CENTERLINE

**OF SAID HOAD THE FOLLOWING FOUR (4) COURSES AND DISTANCES:

- (1) THENCE SOUTH 50-48 WEST A DISTANCE OF 92.28 FEET TO A SPIKE,
- (2) THENCE SOUTH 79-13 WEST A DISTANCE OF 39.50 FEET TO A SPIKE,
- (3) THENCE NORTH 66-32 WEST A DISTANCE OF 58.58 FEETTO A SPIKE,
- (4) THENCE NORTH 57-13 WEST A DISTANCE OF 214.19 FEET TO A SPIKE, THE TRUE PLACE OF BEGINNING AND CONTAINING 0.56 ACRES OF LAND SUBJECT TO ALL EASEMENTS AND RIGHT-OF-WAYS OF RECORD.

AFFICO TO HOUSER'S OFFICE ONTE LOCALIST OFFICE OFFI

Reparel 10-08-76

7/4

DESCRIPTION - LUTZ TO WILLARD.

Situated in the Township of Laurel, County of Hocking, State of Ohio and being a part of the Southwest quarter of Section 14, Township 12, Range 18 bounded and described as follows:

Beginning at a point in County Road 9, said point being in the West line of Section 14, North 3°40' Tast 334.60 feet from the southwest corner of Section 14; thence with said road and West line of the Section North 3°40' East 30.00 feet to a point; thence leaving said road South 87°19' East 103.20 feet to an iron pin; thence South 0°30' West 30.00 feet to an iron pin; thence North 87°19' West 104.84 feet to the place of beginning, passing an iron pin at 88.84 feet and containing 0.0716 acres more or less, subject to the right of way of County Road 9.

Description by

Registered Surveyor #521

APPROVED
HOCKING COUNTY
ENGINEERS OFFICE
LOGAN, OHIO 43138

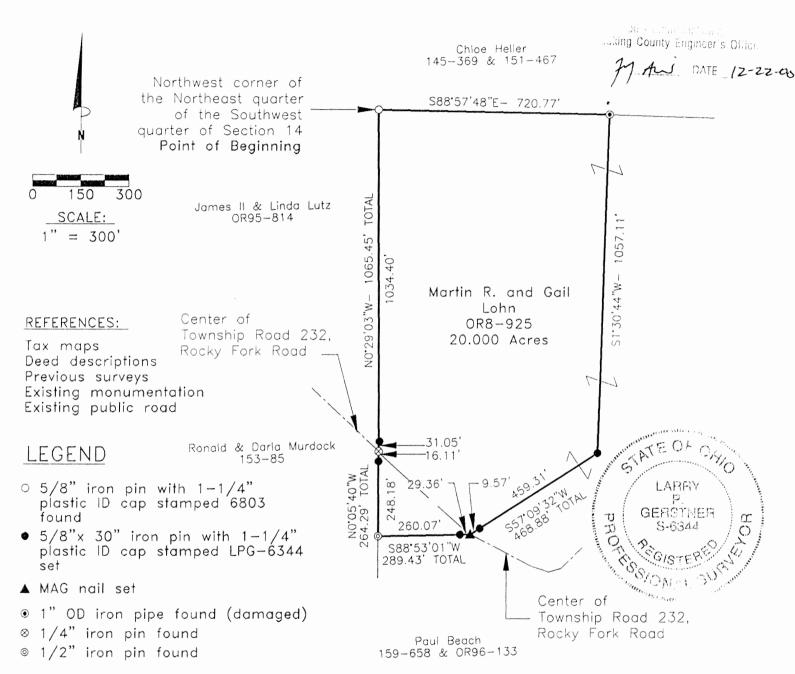
DEC 2 6 1973

JIE

PLAT OF A 20.000 ACRE TRACT FOR MARTIN AND GAIL LOHN

20,00 Ac.

Situated in Laurel Township, Hocking County, Ohio; being part of the Northeast quarter of the Southwest quarter of Section 14, Township 12, Range 18.



REFERENCE BEARING:

East line of the Northeast quarter of the Southwest quarter of Section 14 as South 0 degrees 00 minutes 00 seconds West. Bearings are based upon an assumed meridian and are to denote angles only.

CERTIFICATION:

I hereby certify that an actual survey was made under my supervision of the premises shown hereon on the 18th day of December, 2000 and that the plat is a correct representation of the premises as described by said survey.

Registered Surveyor No. 6344

Survey by:

Larry P. Gerstner — Engineering and Surveying 9 East Second Street, Suite A, Logan, Ohio 43138 (740) 385—4260

SURVEY DESCRIPTION OF A 20.000 ACRE TRACT FOR MARTIN AND GAIL LOHN

Situated in Laurel Township, Hocking County, Ohio; being part of the Northeast quarter of the Southwest quarter of Section 14, Township 12, Range 18; and being more particularly described as follows:

Beginning at a 5/8" iron pin with 1-1/4" plastic ID cap stamped 6803 found at the Northwest corner of the Northeast quarter of the Southwest quarter of Section 14; thence South 88 degrees 57 minutes 48 seconds East a distance of 720.77 feet to a damaged 1" OD iron pipe found;

thence South 1 degree 30 minutes 44 seconds West a distance of 1057.11 feet to a 5/8" iron pin set; thence South 57 degrees 09 minutes 32 seconds West a distance of 468.88 feet to a MAG nail set in the edge of Township Road 232, Rocky Fork Road, and passing a 5/8" iron pin set at a distance of 459.31 feet;

thence leaving the center of said Township Road 232 South 88 degrees 53 minutes 01 second West a distance of 289.43 feet to a ½" iron pin found and passing a 5/8" iron pin set at a distance of 29.36 feet; thence North 0 degrees 05 minutes 40 seconds West a distance of 264.29 feet to a 1/4" iron pin found in the center of said Township Road 232 and passing a 5/8" iron pin set at a distance of 248.18 feet; thence leaving the center of said Township Road 232 North 0 degrees 29 minutes 03 seconds West a distance of 1065.45 feet to the point of beginning, passing a 5/8" iron pin set at a distance of 31.05 feet,

a distance of 1065.45 feet to the point of beginning, passing a 5/8" iron pin set at a distance of 31.05 feet, containing 20.000 acres more or less, and subject to the public easement of said Township Road 232 and any other public or private easements of record.

The above 20.000 acre survey is intended to describe part of the 40 acre Tract One as deeded to Martin R. And Gail Lohn, deed reference Volume OR8, Page 925, Hocking County Recorder's Office. This survey was based upon information obtained from tax maps, deed descriptions, previous surveys, existing monumentation, and an existing public road. The reference bearing for this survey is the East line of the Northeast quarter of the Southwest quarter of Section 14 as South 0 degrees 00 minutes 00 seconds West. Bearings are based upon an assumed meridian and are to denote angles only. All iron pins set by this survey are 5/8" by 30" and are capped by a 1-1/4" plastic identification cap stamped LPG-6344. The above described property was surveyed by Larry P. Gerstner, Ohio Registered Surveyor No. 6344, on December 18, 2000.

wood - Mathematically wking County Engineer's Office

Jy hu . DATE 12-22-00

any P. Lende

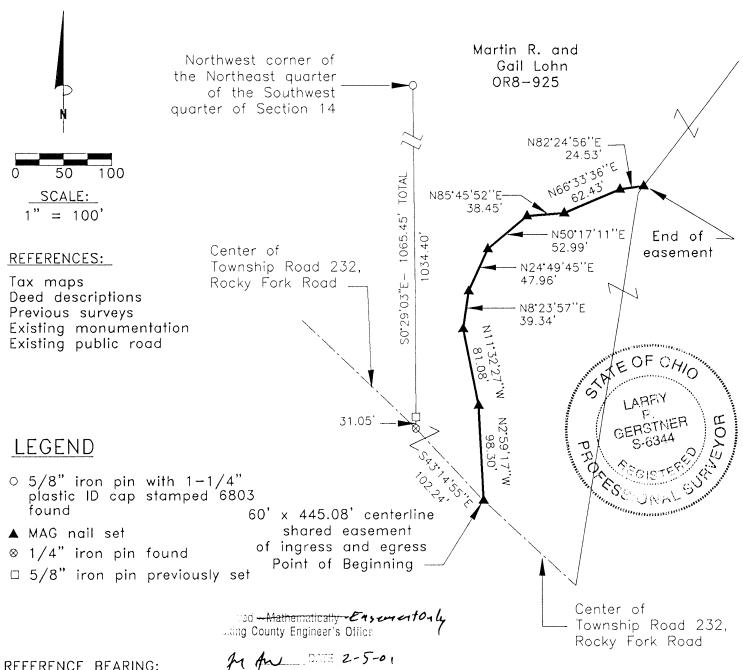
LARRY P. GERSTNER S-6344 ONAL SUMMER

Survey by:

Larry P. Gerstner - Engineering and Surveying 9 East Second Street, Suite A, Logan, Ohio 43138 385-4260

CENTERLINE SURVEY PLAT OF A 60 FEET WIDE BY 445.08 FEET LONG SHARED EASEMENT OF INGRESS AND EGRESS FOR MARTIN AND GAIL LOHN

Situated in Laurel Township, Hocking County, Ohio; being part of the Northeast quarter of the Southwest quarter of Section 14, Township 12, Range 18; being a 60 feet wide by 445.08 NESUPA feet long centerline shared easement of ingress and egress.



REFERENCE BEARING:

East line of the Northeast quarter of the Southwest quarter of Section 14 as South 0 degrees 00 minutes 00 seconds West. Bearings are based upon an assumed meridian and are to denote angles only.

CERTIFICATION:

I hereby certify that an actual survey was made under my supervision of the premises shown hereon on the 25th day of January, 2001 and that the plat is a correct representation of the premises as described by said survey.

Registered

Survey by:

Larry P. Gerstner - Engineering and Surveying 9 East Second Street, Suite A, Logan, Ohio 43138 (740) 385-4260

CENTERLINE SURVEY DESCRIPTION OF A 60 FEET WIDE BY 445.08 FEET LONG

SHARED EASEMENT OF INGRESS AND EGRESS FOR MARTIN AND GAIL LOHN

Situated in Laurel Township, Hocking County, Ohio; being part of the Northeast quarter of the Southwest quarter of Section 14, Township 12, Range 18; being a 60 feet wide by 445.08 feet long centerline shared easement of ingress and egress; and being more particularly described as follows:

Commencing for reference at a 5/8" iron pin with 1-1/4" plastic ID cap stamped 6803 found at the Northwest corner of the Northeast quarter of the Southwest quarter of Section 14; thence South 0 degrees 29 minutes 03 seconds East a distance of 1065.45 feet to a 1/4" iron pin found in the center of Township Road 232, Rocky Fork Road, and passing a 5/8" iron pin previously set at a distance of 1034.40 feet;

thence with the center of said Township Road 232 South 43 degrees 14 minutes 55 second East a distance of 102.24 feet to a MAG nail set in the intersection of a private driveway and being the point of **Beginning** of the centerline easement of ingress and egress to be described;

thence leaving the center of said Township Road 232 and with the center of an existing private driveway the following eight bearings and distances:

- 1) North 2 degrees 59 minutes 17 seconds West a distance of 98.30 feet to a MAG nail set;
- 2) North 11 degrees 32 minutes 27 seconds West a distance of 81.08 feet to a MAG nail set;
- 3) North 8 degrees 23 minutes 57 seconds East a distance of 39.34 feet to a MAG nail set;
- 4) North 24 degrees 49 minutes 45 seconds East a distance of 47.96 feet to a MAG nails et;
- 5) North 50 degrees 17 minutes 11 seconds East a distance of 52.99 feet to a MAG nail set;
- 6) North 85 degrees 45 minutes 52 seconds East a distance of 38.45 feet to a MAG nail set;
- 7) North 66 degrees 33 minutes 36 seconds East a distance of 62.43 feet to a MAG nail set;
- 8) North 82 degrees 24 minutes 56 seconds East a distance of 24.53 feet to a MAG nail set and being the end of a 60 feet wide by 445.08 feet long centerline shared easement of ingress an egress, and subject to the public easement of said Township Road 232 and any other public or private easements of record.

The above surveyed centerline shared easement of ingress and egress is intended to describe part of the 40 acre Tract One as deeded to Martin R. and Gail Lohn, deed reference Volume OR8, Page 925, Hocking County Recorder's Office. This survey was based upon information obtained from tax maps, deed descriptions, previous surveys, existing monumentation, and an existing public road. The reference bearing for this survey is the East line of the Northeast quarter of the Southwest quarter of Section 14 as South 0 degrees 00 minutes 00 seconds West. Bearings are based upon an assumed meridian and are to denote angles only. All iron pins set by this survey or previously set are 5/8" by 30" and are capped by a 1-1/4" plastic identification cap stamped LPG-6344. The above described property was surveyed by Larry P. Gerstner, Ohio Registered Surveyor No. 6344, on January 25, 2001.

LARRY P.
GERSTNER S-6344
OT BOJONAL SULTINGS/ONAL SULTINGS

mad - Mathematically ang County Engineer's Office

M/w 250

Survey by:

Larry P. Gerstner - Engineering and Surveying 9 East Second Street, Suite A, Logan, Ohio 43138 385-4260 BEING PART OF A 24.83 ACRE
TRACT, D.V. 215, PG. 594 AND O.R. 132, PG 192
IN THE EAST HALF OF THE
NORTHEAST QUARTER OF
SECTION 14, T12, R18
LAUREL TR, HOCKING CO.
STATE OF OHIO

BASIS OF BEARINGS: MAY 1980

SURVEY BY J. A. MATHIAS

O.R. 3, PG. 658

6.526 AC.

INFO USED FOR THIS SURVEY WAS TAKEN FROM TOPO MAPS, AERIAL PHOTOS, DEEDS, TAX MAPS, AND EXISTING MONUMENTATION FOUND

PLAT SHOWING
SURVEY OF A

1.836 ACRE TRACT
FOR

DANNY & AMELIA CALHOUN
SECTION 14, TIZ, R18
LAUREL TP, HOCKING CO.

PLAS I.D. CAP

NORTHWEST CORNER OF THE EAST HALF OF THE STATE OF OHIO NORTHEAST QUARTER OF SECTION 14 BEGINNING FOR REFERENCE S. 84°58' 00' E - 300.77'-0-NORTH LINE SECTION 14 507°02'48" W RALPH COKONOUGHER D.V. 215, PG. 594 O.R. 132, PG. 792 2483 AC. PRINCIPAL PLACE OF BEGINNING Approved - Mathematically Hocking County Engineer's Office JAW DATE 2-19-99 THOMAS & SUBDIVISION REGULATIONS WAIVED PENDING HEALTH DEPT. APPROVAL SHARON PLAGEMAN BY My DATE 2-19-99 D. V. 191, PG. 885 TOT. AC. 9.46 APPROVED-48" LOGAN-HOCKING COUNTY DX 31.00 07.02' HEALTH DEPT. 1.836 AC. Il margg mam 57% Ç0. CURTIS & SHARON STENE OF OHION JAMES RICHARD RICHARD CARTWRIGHT CARTWRIGHT STARR N.59° 08'00'. OR 85, PG 485 S-7486 G-1 47.71 AC. 26.81'-2-3-99 R. CARTMIRIGHT REGISTERED SUR AMES OHIO SURVEYOR 7486 200 300 OFPK. NAIL SET IN FEET 5CALE O: IRON PIPE FOUND TIMOTHY BROWN ●:5/8" REBAR SET W Approved - Mathematically Hocking County Engineer's Office

BY 11 tw DATE 2-19-49

SUBDIVISION REGULATIONS WAIVED PENDING HEALTH DEPT. APPROVAL

DATE 279-99

LOGAN-HOCKING COUNTY
HEALTH DEPT.

Date 11 mangg minn

REAL ESTATE DESCRIPTION WORKSHEET

FROM: RALPH COKONOUGHER

TO: DANNY AND AMELIA CALHOUN

The following real estate situated in the County of Hocking in the State of Ohio, and in the Township of Laurel and bounded and described as follows:

Being part of a 24.83 acre tract, D.V. 215, page 594 and O.R. 132, page 792 in the East half of the Northeast quarter of Section 14, T12, R18, Congress Lands, and being more particularly described as follows;

Beginning for reference at an iron pipe found, said iron pipe marking the Northwest corner of the East half of the Northeast quarter of Section 14;

thence South 84 degrees 58 minutes 00 seconds East 300.77 feet in the North line of said Section 14 to an iron pipe found;

thence South 07 degrees 02 minutes 48 seconds West 755.99 feet leaving said Section 14 line

To a 5/8" rebar set with plastic I.D. cap, said rebar marking the principal place of beginning of the

Tract herein to be described;

thence continuing South 07 degrees 02 minutes 48 seconds West 571.31 feet to a P.K. nail set in the centerline of County Road 4, passing an iron pipe found at 544.50 feet;

thence North 59 degrees 08 minutes 00 seconds East 355.00 feet in the centerline of said County Road 4 to a P.K. nail set;

thence North 31 degrees 22 minutes 06 seconds West 450.75 feet leaving the centerline of said County Road 4 to the principal place of beginning, passing a 5/8" rebar set with plastic I.D. cap at 37.00 feet, containing 1.836 acres.

Bearings used for this survey were from a previous survey by J. A. Mathias, May 1980.

This description was prepared by from an actual survey performed by James R. Cartwright,

Ohio Registered Surveyor No. 7486.

2-3-99

HIO REGISTERED SURVEYOR # 749

LAUREU14)-15

Seymour-Shaw & Associates, Inc.

Consulting Engineers & Surveyors 615 WALHONDING AVE. PHONE WILLIAM R. SHAW, P.E., P.S. LOGAN, OHIO 43138 614 - 385-4349 GEORGE F. SEYMOUR, P.S. GARY & SARA GAHM CCTOR WERNET BEING A PART OF SECTIONS 14 : 15, 141-023 T-12, R-18, LAUREL TOWNSHIP, N 12°08' E 24.98' 55002 2 HOCKING COUNTY, OHIO COUNTY ROAD No. 4 1" = 200 0 = IRON PIN FRO. N PREVIOUS SURVEY O : SIB TRON PIN W/S. D. CAP SET BEARINGS NEATUEN FROM PREUIOUS FRED HAWK SURVEY AND ARE FOR THE PETERMINATION OF ANGLES COLLY. REFERENCES: PAEUJOUS SHAVEYS TAX MAPS BEEDS AS NOTEO Approved - Mathematically Hocking County Engineer's office _Date_/-28.83 22.64 ACRES SEC. 15 0.24 ACRES SEC. 14 22.88 ACRES TOTAL RONALD & VIRGINTA MCCRAPY 164-637 3 43" 27, SE. CORNER OF N.E. QUARTER OF SECTION 15, T-12, R-18 I hereby certify that an actual survey was made under my supervision of the premises shown hereon on the 24 day of Sozeph 180 328 TANUARY 1983; and that the plat is a correct representation of the premises as determined by said survey. I further certify that there are no encroachments either way across any boundary line except as shown hereon. GEORGE F. SEYMOUR

Seymour-Shaw & Associates, Inc.

Consulting Engineers & Surveyors

WILLIAM R. SHAW, P.E., P.S. GEORGE F. SEYMOUR, P.S.

PHONE 614 - 385-4349 615 WALHONDING AVE. LOGAN, OHIO 43138

Description of Survey for Ronald McGrady

Being a part of the tract of land transferred to Ronald McGrady as recorded in Deed Book 164 at page 637, Hocking County Recorder's Office, said tract being situated in Section 15 and the northwest quarter of Section 14, T12N, R18W, Laurel Township, Hocking County, State of Ohio, and more particularly described as follows:

Beginning at an iron pin found on the southeast corner of the northeast quarter of Section 15, T12N, R18W;

Thence using bearings derived from previous surveys with the east 1ine of Section 15, South 1° 14' West a distance of - feet to a point from which an iron pin found on the southeast corner of the 44.6258 acre tract recorded in Deed Book 164 at page 637 bears South 1° 14' West a distance of 70.88 feet;

Thence leaving the east line of Section 15, North 53° 27' 43" West, passing through a 5/8" iron pin with a 2" aluminum identification cap set at 1837.40 feet, going a total distance of 1888.64 feet to a point in the center of County Road 4;

Thence with the center of said road, North 12° 08' East a distance of 24.98 feet to a point;

Thence continuing with the center of said road, North 55° 02' East a distance of 283.02 feet to an iron pin found;

Thence leaving the center of said road and with the southwesterly line of a 4.81 acre tract recorded in Deed Book 160 at page 118, South 41° 29' East a distance of 389.46 feet to an iron pin found;

Thence with the southeasterly line of said 4.81 acre tract, North 50° 42' 06" East a distance of 719.63 feet to an iron pin found on the southerly line of an 18.38 acre tract recorded in Deed Book 170 at page 557;

Thence with the southerly line of said 18.38 acre tract the following 2 courses:

- (1) South 37° 29' East a distance of 827.28 feet to an iron pin found, (2) South 9° 36' East a distance of 237.21 feet to an iron pin found on the south line of the northwest guarter of Section 14;
- Thence with said south line, West a distance of 65.00 feet to the place of beginning, containing .24 acre in Section 14 and 22.64 acres in Section 15 making a total of 22.88 acres, more or less, subject to the right of way of County Road 4.

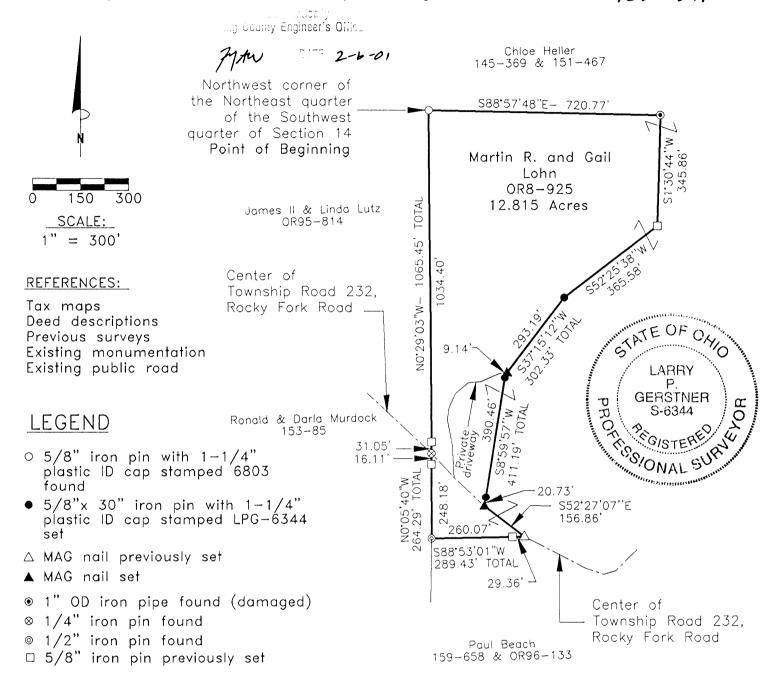
The above description was prepared from a survey made under my supervision, George F. Seymour, Ohio Registered Surveyor No. 6044, January 24, 1983, and from previous surveys of record.

Approved - Mathematically
Hocking County Engineer's office
By R & IM Date 1-28-83

Sevy F. Jeymon

PLAT OF A 12.815 ACRE TRACT FOR MARTIN AND GAIL LOHN LAUREL 14

Situated in Laurel Township, Hocking County, Ohio; being part of the Northeast quarter of the Southwest quarter of Section 14, Township 12, Range 18.



REFERENCE BEARING:

East line of the Northeast quarter of the Southwest quarter of Section 14 as South 0 degrees 00 minutes 00 seconds West. Bearings are based upon an assumed meridian and are to denote angles only.

CERTIFICATION:

I hereby certify that an actual survey was made under my supervision of the premises shown hereon on the 25th day of January, 2001 and that the plat is a correct representation of the premises as described by said survey.

Registère Surveyor No. 6344

Survey by:

Larry P. Gerstner — Engineering and Surveying 9 East Second Street, Suite A, Logan, Ohio 43138 (740) 385-4260

SURVEY DESCRIPTION OF A 12.815 ACRE TRACT FOR MARTIN AND GAIL LOHN

Situated in Laurel Township, Hocking County, Ohio; being part of the Northeast quarter of the Southwest quarter of Section 14, Township 12, Range 18; and being more particularly described as follows:

Beginning at a 5/8" iron pin with 1-1/4" plastic ID cap stamped 6803 found at the Northwest corner of the Northeast quarter of the Southwest quarter of Section 14; thence South 88 degrees 57 minutes 48 seconds East a distance of 720.77 feet to a damaged 1" OD iron pipe found;

thence South 1 degree 30 minutes 44 seconds West a distance of 345.86 feet to a 5/8" iron pin previously set;

thence South 52 degrees 25 minutes 38 seconds West a distance of 365.58 feet to a 5/8" iron pin set;

thence South 37 degrees 15 minutes 12 seconds West a distance of 302.33 feet to a 5/8" iron pin set and passing a MAG nail set in the center of a private driveway at a distance of 293.19 feet;

thence South 8 degrees 59 minutes 57 seconds West a distance of 411.19 feet to a MAG nail set in the center of Township Road 232, Rocky Fork Road, and passing a 5/8" iron pin set at a distance of 390.46 feet;

thence with the center of said Township Road 232 South 52 degrees 27 minutes 07 seconds East a distance of 156.86 feet to a MAG nail previously set on the North edge of said Township Road 232;

thence leaving said Township Road 232 South 88 degrees 53 minutes 01 second West a distance of 289.43 feet to a ½" iron pin found and passing a 5/8" iron pin previously set at a distance of 29.36 feet;

thence North 0 degrees 05 minutes 40 seconds West a distance of 264.29 feet to a 1/4" iron pin found in the center of said Township Road 232 and passing a 5/8" iron pin previously set at a distance of 248.18 feet;

thence leaving the center of said Township Road 232 North 0 degrees 29 minutes 03 seconds West a distance of 1065.45 feet to the point of beginning, passing a 5/8" iron pin previously set at a distance of 31.05 feet, containing 12.815 acres more or less, and subject to the public easement of said Township Road 232 and any other public or private easements of record.

The above 12.815 acre survey is intended to describe part of the 40 acre Tract One as deeded to Martin R. and Gail Lohn, deed reference Volume OR8, Page 925, Hocking County Recorder's Office. This survey was based upon information obtained from tax maps, deed descriptions, previous surveys, existing monumentation, and an existing public road. The reference bearing for this survey is the East line of the Northeast quarter of the Southwest quarter of Section 14 as South 0 degrees 00 minutes 00 seconds West. Bearings are based upon an assumed meridian and are to denote angles only. All iron pins set by this survey or previously set are 5/8" by 30" and are capped by a 1-1/4" plastic identification cap stamped LPG-6344. The above described property was surveyed by Larry P. Gerstner, Ohio Registered Surveyor No. 6344, on January 25, 2001

GTATE OF ON

LARRY

Survey by:

Larry P. Gerstner * Engineering and Surveying
9 East Second Street, Suite A, Logan, Ohio 43138 385-4260

LAUREL 14 LANGEL TWP, T-124, R-18W, HOCKENG CO., OHTO 6.0766A. and a prostation with the deather and the deather and an area 11.8452 AC. HART DESCRIPTED IN OR, VOL. 90, 16,610. C. V. AELLER VOL. 145, 86.369 LE COR. 1(18452 AC. FRACT, GOR. VOL. 90, 86.610 1687°A1'03'E 602.34 g 6.0766 ACRES 12 A25 (PT. OF O.R. VOL. 54, 86.274, £0.2. VOL. 56, PG. 178) 30 14001 Ċ ¥ 0 20.00 (BELLEN 500 . g) WEST 167.50 (COCALE - 1"=100") 5/8"x30" IRON PENCS) PAS OE)W 516°21'03'E = 5/8 x 30 2000 POW (585V. 187.99 SET WED CAP = IDOU PIU (FD.) REFERENCES! 532° 0 22 E 95.22 C4 300 Ware COUNTY TAX PLATS INCOMES È ELECTES SURVEYS OF RECORD EME) DITTO (AS NUTED) H 525°59 19 E 152.05 1 H. EJ. WATEZLIS 0.8.54.76,274 (END ENDE. 4) 0.2, 56, 76, 178 8/6 LLAB 32 21 WV 82.32 R. & D. MURPOCK VOL. 153, 86.85 ALTE OF O PLAT POSPANIED FROM SURLEY Approved - Mathematically MICHAEL P MADE FEB. 20, 1997, PDY: Hocking County Engineer's office 8-0003 8-0003 PECADIENES SCENOR NO. COS PEGISTER MINEROR

1077117 05.80

0.5

aa

Q

DESCRIPTION OF 6.0766 AC. TRACT

Being a part of a tract of land last transferred in Vol. 56, Pg. 178, Hocking Co. Official Records, situated in the SW 1/4 of Sec. 14, Laurel Twp., T-12N, R-18W, Hocking Co., Ohio, and being more particularly described as follows:

Beginning at an iron pin previously set on the NE corner of the 11.8452 Ac.

tract described in O.R. Vol. 90, Pg. 610;

Thence, with the north line of said SW 1/4 and along an existing fence, N 87degrees 41' 03" E a distance of 602.34 ft. to an iron pin set in an existing fence corner;

Thence, with the east line of the tract of which this survey is a part and along an existing fence, S 1 degree 44' 48" E a distance of 1065.25 ft. to an iron pin found in the center of Twp. Rd. No. 232;

Thence, with the center of said Twp. road, N 48 degrees 32' 21" W a distance

of 82.32 ft. to a point;

Thence, with a new line, N 1 degree 44' 48" W, passing an iron pin set at 20.00 ft., going a total distance of 741.35 ft. to an iron pin set;
Thence S 65 degrees 25' 38" W a distance of 420.62 ft. to a point in the

center of an existing private lane;

Thence, leaving said lane, West, passing an iron pin set at 20.00 ft., going a total distance of 167.50 ft. to an iron pin set on the east line of the 11.8452 Ac. tract described in O.R. Vol. 90, Pg. 610;

Thence, with said east line, North a distance of 419.82 ft. to the place of beginning, containing 6.0766 acres, more or less, and being subject to the right-ofway of Twp. Rd. No. 232 and all valid easements.

Cited bearings are based on the bearing system of the 11.8452 Ac. tract described in O.R. Vol. 90, Pg. 610;

All iron pins described as being set or previously set are 5/8" X 30" with an attached plastic identification cap.

The above description is the result of an actual survey made by Michael P. Berry, Ohio Registered Surveyor No. 6803, on Feb. 20, 1997.

Approved - Mathematically Hocking County Engineer's office E Fico Date 22097

Michael P. Berry

#6893

DESCRIPTION OF 30.0 FT. EASEMENT

Being a non-exclusive 30.0 ft. wide easement for the purpose of ingress and egress across part of a tract described in O.R. Vol. 56, Pg. 178, situated in the SW 1/4 of Sec. 14, Laurel Twp., T-12N, R-18W, Hocking Co., Ohio. The centerline of said easement is described as follows:

Beginning at a point in the center of a private lane, said point being referenced by the NE corner of the 11.8452 Ac. tract described in O.R. Vol. 90, Pg. 610, which bears West a distance of 167.50 ft. and North a distance of 419.82 ft.;

Thence with the center of said private lane the following three (3) courses:

1) S 16 degrees 21' 03" E a distance of 187.99 ft. to a point; 2) S 32 degrees 06' 22" E a distance of 95.22 ft. to a point;

3) S 25 degrees 59' 19" E a distance of 152.05 ft. to a point of termination in the center of Twp. Rd. No. 232.

The above description is the result of an actual survey made by Michael P. Berry, Ohio Registered Surveyor No. 6803, on Feb. 20, 1997.

> Approved - Mathematically Hocking County Engineer's office By KCO Date = 28-97

Michael P. Berry

#6803

North. Exception 10.46706 Parcel (1) 31.406. Parcel 2. 0.13 am Exception . 0.059m. 14 22 NW'LHW'L Lot2 E'L NE'la Parcel 3 93.9110c. Parcel A 13300. Residue Homer Schein Land Jections 14-22-23 Lawrel Tup Hocking County Ohio

NELSEL

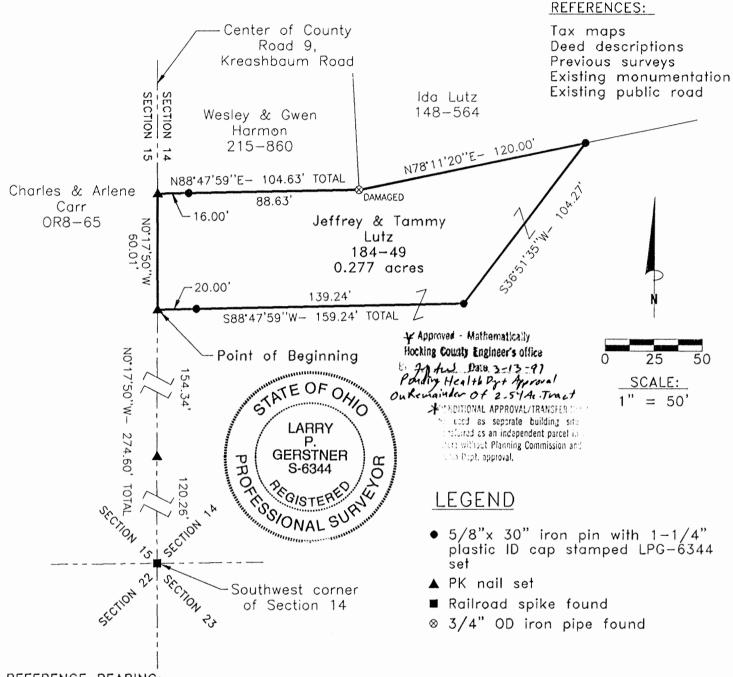
Donated, June 1982, by ALBERT W. SEABRIGHT, P.E., P.S. COUNTY ENGINEER 1949 - 1964

all Sealingth June 14 1748

THIS PAGE LEFT BLANK

INTENTIONALLY

Situated in Laurel Township, Hocking County, Ohio; being part of the Southwest quarter of the Southwest quarter of Section 14, Township 12, Range 18.



REFERENCE BEARING:

The South line of the Southwest quarter of the Southwest quarter of Section 14 as South 90 degrees 00 minutes 00 seconds West. Bearings are based upon an assumed meridian and are to denote angles only.

CERTIFICATION:

I hereby certify that an actual survey was made under my supervision of the premises shown hereon on the 11th day of March, 1997 and that the plat is a correct representation of the premises as described by said survey.

Registered Surveyor No. 6344

Survey by:

Larry P. Gerstner — Engineering and Surveying 9 East Second Street, Suite A, Logan, Ohio 43138 (614) 385—4260

SURVEY DESCRIPTION OF A .277 ACRE TRACT FOR JEFF LUTZ

Situated in Laurel Township, Hocking County, Ohio; being part of the Southwest quarter of the Southwest quarter of Section 14, Township 12, Range 18; and being more particularly described as follows:

Commencing for reference at a railroad spike found at the Southwest corner of Section 14 in the center of County Road 9, Kreashbaum Road; thence with said County Road 9 and the West line of Section 14 North 0 degrees 17 minutes 50 seconds West a distance of 274.60 feet to a PK nail set, passing a PK nail set at a distance of 120.26 feet, and being the point of **Beginning** of the tract of land to be described;

thence continuing with the West line of Section 14 and said County Road 9 North 0 degrees 17 minutes 50 seconds West a distance of 60.01 feet to a PK nail set;

thence leaving said County Road 9 and the West line of Section 14 North 88 degrees 47 minutes 59 seconds East a distance of 104.63 feet to a damaged 3/4" OD iron pipe found and passing a 5/8" iron pin set at a distance of 16.00 feet;

thence North 78 degrees 11 minutes 20 seconds East a distance 120.00 feet to a 5/8" iron pin set; thence South 36 degrees 51 minutes 35 seconds West a distance of 104.27 feet to a 5/8" iron pin set; thence South 88 degrees 47 minutes 59 seconds West a distance of 159.24 feet to the point of beginning, passing a 5/8" iron pin set at a distance of 139.24 feet, and containing .277 acres more or less subject to the public easement of County Road 9 and any other public or private easements of record.

The above .277 acre survey is intended to describe part of the 2.254 acre surveyed tract as deeded to Jeffery and Tammy Lutz, deed reference Volume 184, Page 49, Hocking County Recorder's Office. This survey was based upon information obtained from tax maps, deed descriptions, previous surveys, existing monument, and an existing public road. The reference bearing for this survey is the South line of the Southwest quarter of the Southwest quarter of Section 14 as South 90 degrees 00 minutes 00 seconds West. Bearings are based upon an assumed meridian and are to denote angles only. All iron pins set by this survey are 5/8" by 30" and are capped by a 1-1/4" plastic identification cap stamped LPG-6344. The above described property was surveyed by Larry P. Gerstner, Ohio Registered Surveyor No. 6344, on March 11, 1997.

LARRY P.
GERSTNER S-6344
OTTO ONAL SURMAN

Hocking County Engineer's office

1. May Date 3-12-97

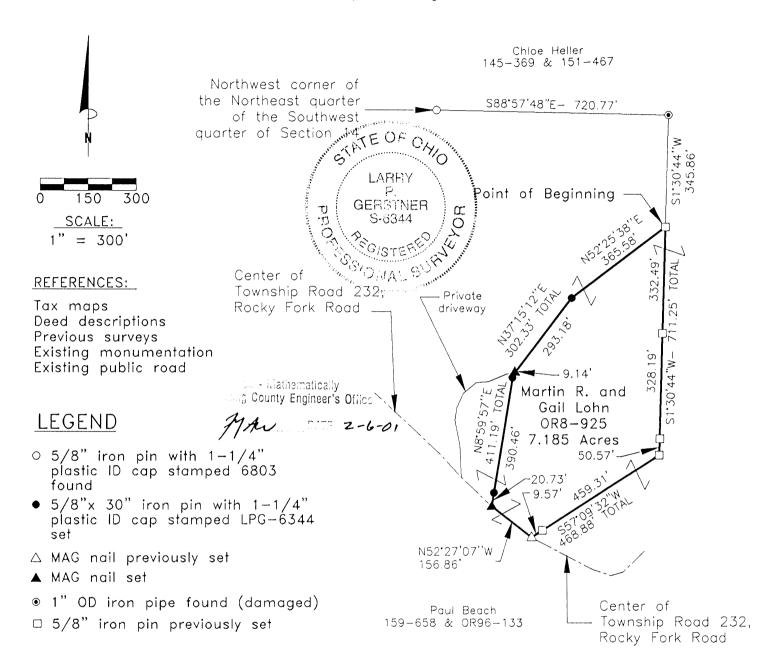
Tending Health Pat Approval

On Remainder Of 2-54 Ac. Tract

and as separate building size tolered as an independent parcel in a mare without Planning Commission and with Dept. approval.

7.185Ac-

Situated in Laurel Township, Hocking County, Ohio; being part of the Northeast quarter of the Southwest quarter of Section 14, Township 12, Range 18.



REFERENCE BEARING:

East line of the Northeast quarter of the Southwest quarter of Section 14 as South 0 degrees 00 minutes 00 seconds West. Bearings are based upon an assumed meridian and are to denote angles only.

CERTIFICATION:

I hereby certify that an actual survey was made under my supervision of the premises shown hereon on the 25th day of January, 2001 and that the plat is a correct representation of the premises as described by said survey.

> Registered Surveyor No. 6344

Survey by:

Larry P. Gerstner - Engineering and Surveying 9 East Second Street, Suite A, Logan, Ohio 43138 (740) 385-4260

SURVEY DESCRIPTION OF A 7.185 ACRE TRACT FOR MARTIN AND GAIL LOHN

Situated in Laurel Township, Hocking County, Ohio; being part of the Northeast quarter of the Southwest quarter of Section 14, Township 12, Range 18; and being more particularly described as follows:

Commencing for reference at a 5/8" iron pin with 1-1/4" plastic ID cap stamped 6803 found at the Northwest corner of the Northeast quarter of the Southwest quarter of Section 14; thence South 88 degrees 57 minutes 48 seconds East a distance of 720.77 feet to a damaged 1" OD iron pipe found; thence South 1 degree 30 minutes 44 seconds West a distance of 345.86 feet to a 5/8" iron pin previously set and being the point of **Beginning** of the tract of land to be described;

thence continuing South 1 degree 30 minutes 44 seconds West a distance of 711.25 feet to a 5/8" iron pin previously set and passing 5/8" iron pins previously set at distances of 332.49 feet and 660.68 feet;

thence South 57 degrees 09 minutes 32 seconds West a distance of 468.88 feet to a MAG nail previously set in the North edge of Township Road 232, Rocky Fork Road, and passing a 5/8" iron pin previously set at a distance of 459.31 feet;

thence with the center of said Township Road 232 North 52 degrees 27 minutes 07 second West a distance of 156.86 feet to a MAG nail set in the center of said Township Road 232;

thence leaving the center of said Township Road 232 North 8 degrees 59 minutes 57 seconds East a distance of 411.19 feet to a 5/8" iron pin set and passing a 5/8" iron pin set at a distance of 20.73 feet;

thence North 37 degrees 15 minutes 12 seconds East a distance of 302.33 feet to a 5/8" iron pin set and passing a MAG nail set in the center of a private driveway at a distance of 9.14 feet;

thence North 52 degrees 25 minutes 38 seconds East a distance of 365.58 feet to the point of beginning, containing 7.185 acres more or less, and subject to the public easement of said Township Road 232 and any other public or private easements of record.

The above 7.185 acre survey is intended to describe part of the 40 acre Tract One as deeded to Martin R. and Gail Lohn, deed reference Volume OR8, Page 925, Hocking County Recorder's Office. This survey was based upon information obtained from tax maps, deed descriptions, previous surveys, existing monumentation, and an existing public road. The reference bearing for this survey is the East line of the Northeast quarter of the Southwest quarter of Section 14 as South 0 degrees 00 minutes 00 seconds West. Bearings are based upon an assumed meridian and are to denote angles only. All iron pins set by this survey or previously set are 5/8" by 30" and are capped by a 1-1/4" plastic identification cap stamped LPG-6344. The above described property was surveyed by Larry P. Gerstner, Ohio Registered Surveyor No. 6344, on January 25, 2001.

LARRY P.
GERSTNER S-6344
OTO SIONAL SUR

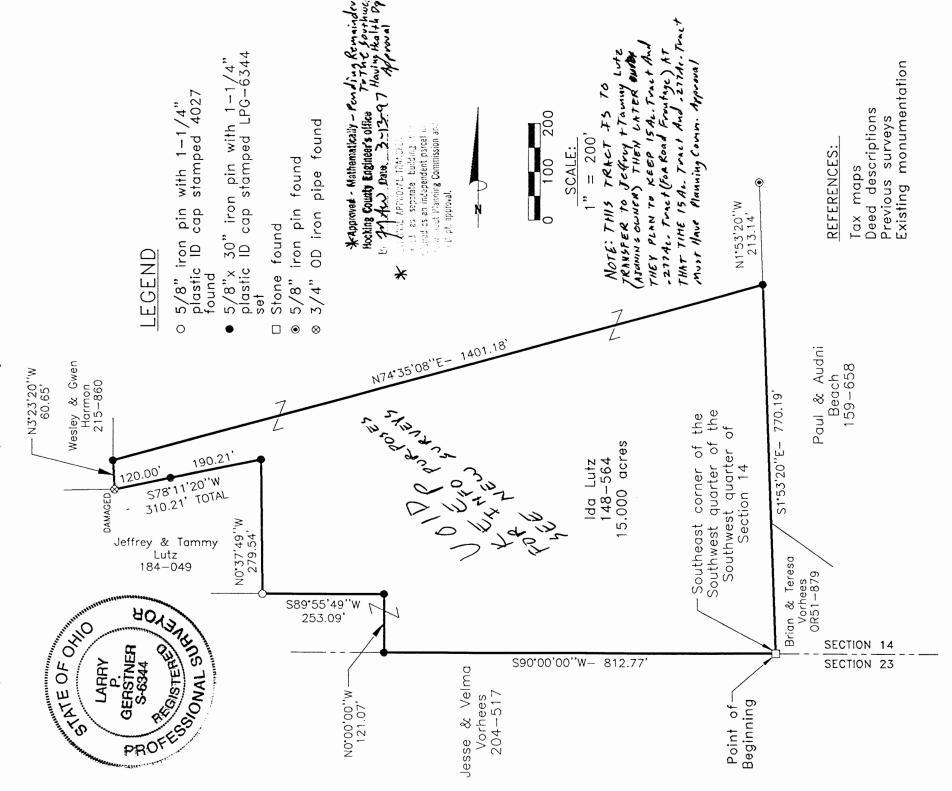
MAN 26-01

Survey by:

Larry P. Gerstner - Engineering and Surveying
9 East Second Street, Suite A, Logan, Ohio 43138 385-4260

PLAT OF A 15.000 ACRE TRACT FOR JEFF LUTZ

the of Southwest quarter the of part being nae 18. Hocking County, Ohio; be 14, Township 12, Range Township, F of Section n Laurel quarter Situated in Southwest q



REFERENCE BEARING:

are 90 and South 14 as So meridian 14 f Section assumed o an quarter nodn Southwest are based the quarter of the West. Bearings Southwest seconds 00 only. The South line of the degrees 00 minutes 0 angles denote degrees 9

CERTIFICATION:

shown f the of premises epresentation the of correct supervision is a correct . my plat actual survey was made under of March, 1997 and that the py said survey. þ that an 11th day the 1111. certify g ON l hereby hereon o premises

Registered Surveyor No.

6344

Larry P. Gerstner — Engineering and Surveying East Second Street, Suite A, Logan, Ohio 43138 (614) 385—4260

Survey by:

6

SURVEY DESCRIPTION OF A 15.000 ACRE TRACT FOR JEFF LUTZ

Situated in Laurel Township, Hocking County, Ohio; being part of the Southwest quarter of the Southwest quarter of Section 14, Township 12, Range 18; and being more particularly described as follows:

Beginning at a stone found at the Southeast corner of the Southwest quarter of the Southwest quarter of Section 14; thence with the South line of Section 14 South 90 degrees 00 minutes 00 seconds West a distance of 812.77 feet to a 5/8" iron pin set;

thence leaving the South line of Section 14 North 0 degrees 00 minutes 00 seconds West a distance of 121.07 feet to a 5/8" iron pin set;

thence South 89 degrees 55 minutes 49 seconds West a distance of 253.09 feet to a 5/8" iron pin with 1-1/4" plastic ID cap stamped 4027 found;

thence North 0 degrees 37 minutes 49 seconds West a distance 279.54 feet to a 5/8" iron pin set; thence South 78 degrees 11 minutes 20 seconds West a distance of 310.21 feet to a damaged 3/4" OD iron pipe found and passing a 5/8" iron pin set at a distance of 190.21 feet;

thence North 3 degrees 23 minutes 20 seconds West a distance of 60.65 feet to a 5/8" iron pin set; thence North 74 degrees 35 minutes 08 seconds East a distance of 1401.18 feet to a 5/8" iron pin set, from which a 5/8" iron pin found bears North 1 degree 53 minutes 20 seconds West at a distance of 213.14 feet;

thence South 1 degree 53 minutes 20 seconds East a distance of 770.19 feet to the point of beginning, containing 15.000 acres more or less.

The above 15.000 acre survey is intended to describe part of the remaining 29.853 acre surveyed 44.594 acre tract as deeded to Ida Lutz, deed reference Volume 148, Page 564, Hocking County Recorder's Office. This survey was based upon information obtained from tax maps, deed descriptions, previous surveys, and existing monumentation. The reference bearing for this survey is the South line of the Southwest quarter of the Southwest quarter of Section 14 as South 90 degrees 00 minutes 00 seconds West. Bearings are based upon an assumed meridian and are to denote angles only. All iron pins set by this survey are 5/8" by 30" and are capped by a 1-1/4" plastic identification cap stamped LPG-6344. The above described property was surveyed by Larry P. Gerstner, Ohio Registered Surveyor No. 6344, on March 11, 1997.

LARRY P. GERSTNER S-6344

OTHORNAL SURVIVA

Approved - Mathematically Hocking Cousing Engineer's office

aun P. Verker

Date 3-13-97
Continue to the property of the continue to the c

traford cs an independent purces three without Planning Commission of

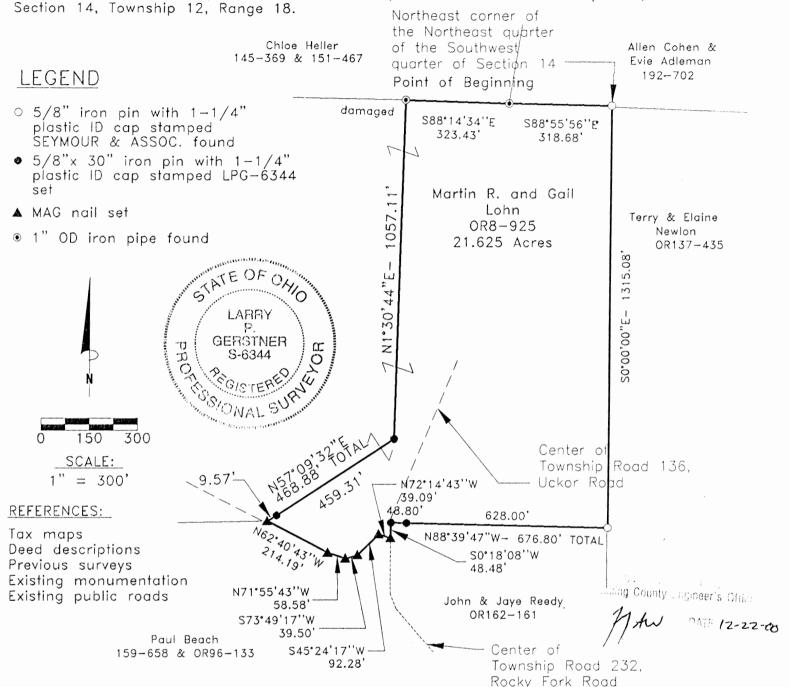
ana Dapt. approval.

Survey by:

Larry P. Gerstner - Engineering and Surveying 9 East Second Street - Suite A, Logan, Ohio 43138 385-4260

PLAT OF A 21.625 ACRE TRACT FOR MARTIN AND GAIL LOHN

Situated in Laurel Township, Hocking County, Ohio; being part of the Northeast quarter of the Southwest quarter and part of the Southwest quarter, both of



REFERENCE BEARING:

East line of the Northeast quarter of the Southwest quarter of Section 14 as South 0 degrees 00 minutes 00 seconds West. Bearings are based upon an assumed meridian and are to denote angles only.

CERTIFICATION:

I hereby certify that an actual survey was made under my supervision of the premises shown hereon on the 18th day of December, 2000 and that the plat is a correct representation of the premises as described by said survey.

Registered Surveyor No. 6344

Survey by:

Larry P. Gerstner — Engineering and Surveying 9 East Second Street, Suite A, Logan, Ohio 43138 (740) 385—4260

SURVEY DESCRIPTION OF A 21.625 ACRE TRACT FOR MARTIN AND GAIL LOHN

Situated in Laurel Township, Hocking County, Ohio; being part of the Northeast quarter of the Southwest quarter and part of the Southeast quarter of the Southwest quarter, both of Section 14, Township 12, Range 18; and being more particularly described as follows:

Beginning at a 5/8" iron pin with 1-1/4" plastic ID cap stamped SEYMOUR & ASSOC. found at the Northeast corner of the Northeast quarter of the Southwest quarter of Section 14; thence South 0 degrees 00 minutes 00 seconds West a distance of 1315.08 feet to a 5/8" iron pin with 1-1/4" plastic ID cap stamped SEYMOUR & ASSOC. found;

thence North 88 degrees 39 minutes 47 seconds West a distance of 676.80 feet to a 5/8" iron pin set in the center of Township Road 136, Uckor Road, and passing a 5/8" iron pin set at a distance of 628.00 feet:

thence with the center of said Township Road 136 South 0 degrees 18 minutes 08 seconds West a distance of 48.48 feet to a MAG nail set in the center of Township Road 232, Rocky Fork Road;

thence leaving the center of said Township Road 136 and with the center of said Township Road 232 the following five bearings and distances;

- 1) North 72 degrees 14 minutes 43 seconds West a distance of 39.09 feet to a MAG nail set;
- 2) South 45 degrees 24 minutes 17 seconds West a distance of 92.28 feet to a MAG nail set;
- 3) South 73 degrees 49 minutes 17 seconds West a distance of 39.50 feet to a MAG nail set;
- 4) North 71 degrees 55 minutes 43 seconds West a distance of 58.58 feet to a MAG nail set;
- 5) North 62 degrees 40 minutes 43 seconds West a distance of 214.19 feet to a MAG nail set in the edge of said Township Road 232;

thence leaving said Township Road 232 North 57 degrees 09 minutes 32 second East a distance of 468.88 feet to a 5/8" iron pin set and passing a 5/8" iron pin set at a distance of 9.57 feet;

thence North 1 degree 30 minutes 44 seconds East a distance of 1057.11 feet to a damaged 1" OD iron pipe found;

thence South 88 degrees 14 minutes 34 seconds East a distance of 323.43 feet to a 1" OD iron pipe found;

thence South 88 degrees 55 minutes 56 seconds East a distance of 318.68 feet to the point of beginning, containing 21.625 acres more or less, and subject to the public easements of said Township Roads 136 and 232 and any other public or private easements of record.

The above 21.625 acre survey is intended to describe part of the 40 acre Tract One and all of the .56 acre Tract Two both as deeded to Martin R. and Gail Lohn, deed reference Volume OR8, Page 925, Hocking County Recorder's Office. This survey was based upon information obtained from tax maps, deed descriptions, previous surveys, existing monumentation, and existing public roads. The reference bearing for this survey is the East line of the Northeast quarter of the Southwest quarter of Section 14 as South 0 degrees 00 minutes 00 seconds West. Bearings are based upon an assumed meridian and are to denote angles only. All iron pins set by this survey are 5/8" by 30" and are capped by a 1-1/4" plastic identification cap stamped LPG-6344. The above described property was surveyed by Larry P. Gerstner, Ohio Registered Surveyor No. 6344, on December 18, 2000.

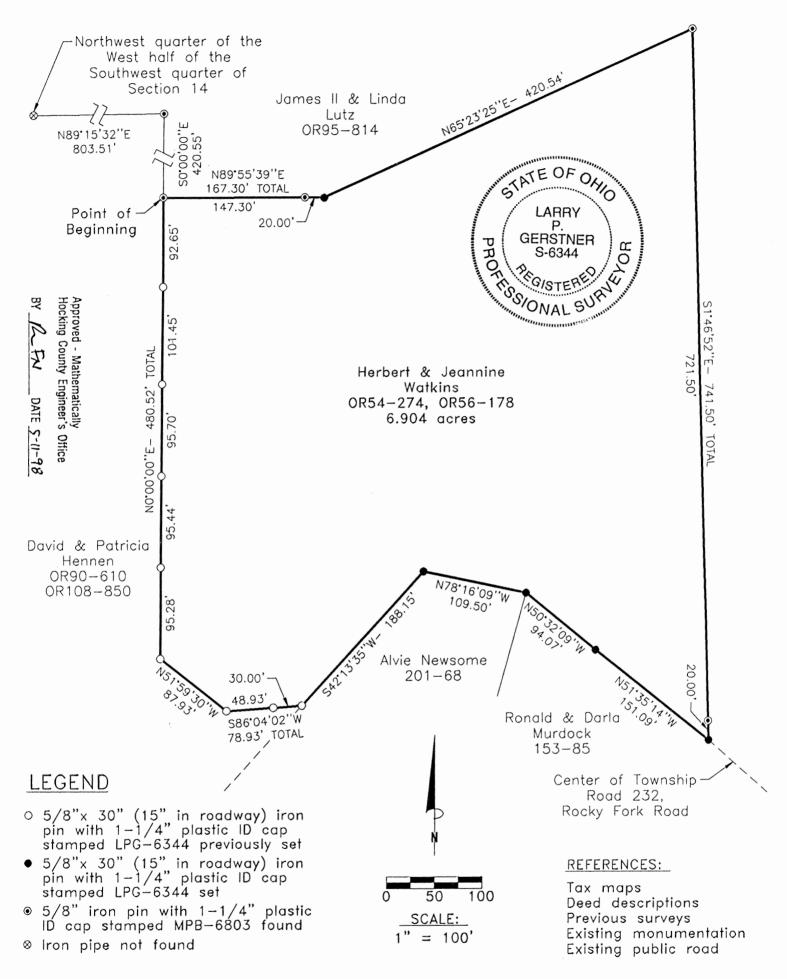
1 AW DATE 12-22-00

Survey by:

Larry P. Gerstner - Engineering and Surveying 9 East Second Street, Suite A, Logan, Ohio 43138 385-4260

6.904Az.

Situated in Laurel Township, Hocking County, Ohio; being part of the West half of the Southwest quarter of Section 14, Township 12, Range 18.



REFERENCE BEARING:

The West line of Section 14 as North 0 degrees 5 minutes 30 seconds East. Bearings are based upon an assumed meridian and are to denote angles only.

CERTIFICATION:

I hereby certify that an actual survey was made under my supervision of the premises shown hereon on the 8th day of May, 1998 and that the plat is a correct representation of the premises as described by said survey.

Registered Surveyor No. 6344

Survey by:

Larry P. Gerstner — Engineering and Surveying 9 East Second Street, Suite A, Logan, Ohio 43138 (740) 385—4260

SURVEY DESCRIPTION OF A 6.904 ACRE TRACT FOR HERBERT AND JEANNINE WATKINS

Situated in Laurel Township, Hocking County, Ohio; being part of the West half of the Southwest quarter of Section 14, Township 12, Range 18; and being more particularly described as follows:

Commencing for reference at an iron pipe not found at the Northwest corner of the West half of the Southwest quarter of Section 14; thence North 89 degrees 15 minutes 32 seconds East a distance of 803.51 feet to a 5/8" iron pin with 1-1/4" plastic ID cap stamped MPB-6803 found; thence South 0 degrees 00 minutes 00 seconds East a distance of 420.55 feet to a 5/8" iron pin with 1-1/4" plastic ID cap stamped MPB-6803 found and being the point of **Beginning** of the tract of land to be described;

thence North 89 degrees 55 minutes 39 seconds East a distance of 167.30 feet to a 5/8" iron pin set and passing a 5/8" iron pin with plastic ID cap stamped MPB-6803 found at a distance of 147.30 feet;

thence North 65 degrees 23 minutes 25 seconds East a distance of 420.54 feet to a 5/8" iron pin with 1-1/4" plastic ID cap stamped MPB-6803 found;

thence South 1 degree 46 minutes 52 seconds East a distance of 741.50 feet to a 5/8" iron pin set in the center of Township Road 232, Rocky Fork Road, and passing a 5/8" iron pin with 1-1/4" plastic ID cap stamped MPB-6803 found at a distance of 721.50 feet;

thence with the surface of said Township Road 232 the following four bearings and distances:

- 1) North 51 degrees 35 minutes 14 seconds West a distance of 151.09 feet to a 5/8" iron pin set;
- 2) North 50 degrees 32 minutes 09 seconds West a distance of 94.07 feet to a 5/8" iron pin set;
- 3) North 78 degrees 16 minutes 09 seconds West a distance of 109.50 feet to a 5/8" iron pin set off of the road surface;
- 4) South 42 degrees 13 minutes 35 seconds West a distance of 188.15 feet to a 5/8" iron pin previously set;

thence leaving the surface of said Township Road 232 South 86 degrees 04 minutes 02 seconds West a distance of 78.93 feet to a 5/8" iron pin previously set and passing a 5/8" iron pin previously set at a distance of 30.00 feet;

thence North 51 degrees 59 minutes 30 seconds West a distance of 87.93 feet to a 5/8" iron pin previously set;

thence North 0 degrees 00 minutes 00 seconds East a distance of 480.52 feet to the point of beginning, passing 5/8" iron pins previously set at distances of 95.28 feet, 190.72 feet, 286.42 feet, and 387.87 feet, containing 6.904 acres more or less, and subject to the public easement of said Township Road 232 and any other public or private easements of record.

The above 6.904 acre survey is intended to describe all of the remaining 24.76 acres as deeded to Herbert and Jeannine Watkins, deed references Volume OR54, Page 274, and Volume OR56, Page 178, both of the Hocking County Recorder's Office. This survey was based upon information obtained from tax maps, deed descriptions, previous surveys, existing monumentation, and an existing public road. The reference bearing for this survey is the West line of Section 14 as North 0 degrees 5 minutes 30 seconds East. Bearings are based upon an assumed meridian and are to denote angles only. All iron pins set by this survey are 5/8" by 30" (15" in roadway) and are capped by a 1-1/4" plastic identification cap stamped LPG-6344. The above described property was surveyed by Larry P. Gerstner, Ohio Registered Surveyor No. 6344, on May 8, 1998.

Approved - Mathematically Hocking County Engineer's Office

STATE OF OHO

GERSTNER

BY 12- FN DATE 3-11-98

Survey by:

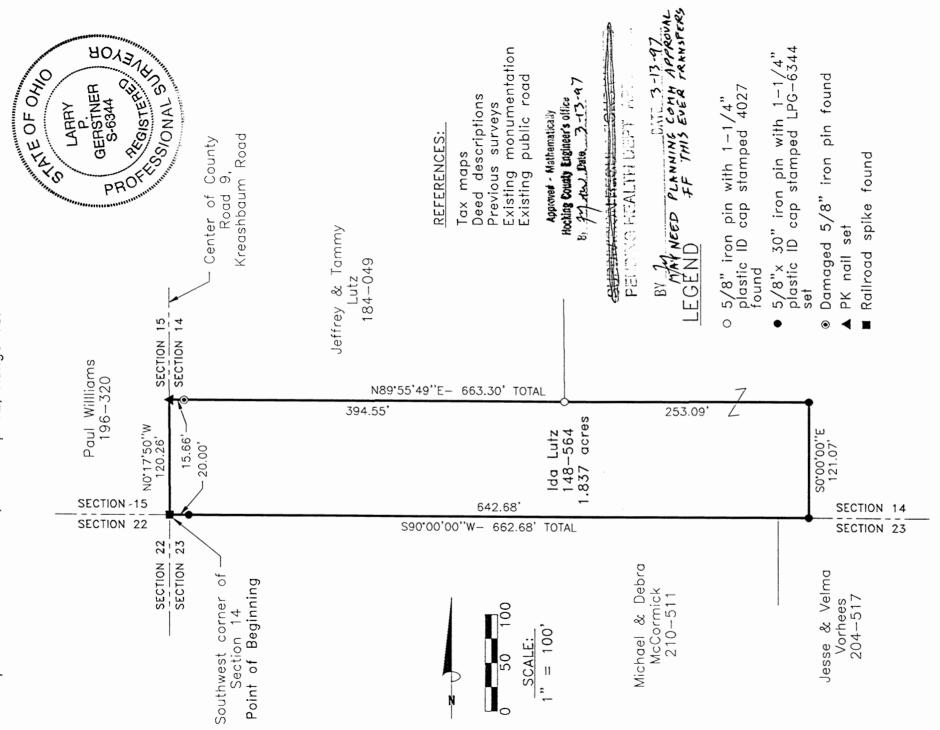
Larry P. Gerstner - Engineering and Surveying asst Second Street, Suite A, Logan, Ohio 43138 385-4260

Jany P. Vanha

Laure 1#14 COUNTY 73. 17.30"E 469.50 A C LOIS FOUCH 80 AC. D.B. 140, PG 73 10.211 AC. PG. ny hickey E IRON PIPE RAILROAD SPIKE ELECTRIC LINE SCALE |" + 100' SURVEY OF: 10.211 ACRE TRACT 3° 20' 30" N. 1/2, SEC. 14, T. 12 N., R. 18 W. HOCKING CO. LAUREL TWP. N 83° 17'00" W 323.82' N 84° 45'W 212G.G3' to SN Cor. NN 14 1/2 SEC. LINE SURVEYED FOR: NOW OR FORMERLY ROBERT P. DONLEY 40 AC. MRS. CHLOE V. HELLER & LAWYERS TITLE INS. CORP. APPROVED HOCKING COUNTY ENGINEER'S OFFICE SURVEYED BY: HARRY W. ROLFE

NOVEMBER 1974

of the Southwest quarter the of part being ae 18. County, Ohio; be nship 12, Range Hocking Count 14, Township Township, F of Section auarter quarter Situated in Southwest a



REFERENCE BEARING:

are 90 14 as South meridian and f Section assumed ٥ a quarter upon ai Southwest are based quarter of the West. Bearings Southwest 0 seconds 00 only. The South line of the dearees 00 minutes 0 angles denote degrees 0

CERTIFICATION:

shown f the premises representation of the supervision c is a correct , my plat an actual survey was made under day of March, 1997 and that the pd by said survey. ру day y certify that an on the 11th day as as described l hereby hereon o premises

Survey by:

Registered Surveying Ohio 43138 Ohio Engineering and Suite A, Logan, O 385—4260 Street, P. Gerstner Second Larry 9 East

6344

Š.

385 (614)

SURVEY DESCRIPTION OF A 1.837 ACRE TRACT FOR IDA LUTZ

Situated in Laurel Township, Hocking County, Ohio; being part of the Southwest quarter of the Southwest quarter of Section 14, Township 12, Range 18; and being more particularly described as follows:

Beginning at a railroad spike found at the Southwest corner of Section 14 in the center of County Road 9, Kreashbaum Road; thence with said County Road 9 and the West line of Section 14 North 0 degrees 17 minutes 50 seconds West a distance of 120.26 feet to a PK nail set;

thence leaving said County Road 9 and the West line of Section 14 North 89 degrees 55 minutes 49 seconds East a distance of 663.30 feet to a 5/8" iron pin set, passing a damaged 5/8" iron pin found at a distance of 15.66 feet and a 5/8" iron pin with 1-1/4" plastic ID cap stamped 4027 found at a distance of 410.21 feet;

thence South 0 degrees 00 minutes 00 seconds East a distance 121.07 feet to a 5/8" iron pin set; thence South 90 degrees 00 minutes 00 seconds West a distance of 662.68 feet to the point of beginning, passing a 5/8" iron pin set at a distance of 642.68 feet, and containing 1.837 acres more or less subject to the public easement of County Road 9 and any other public or private easements of record.

The above 1.837 acre survey is intended to describe part of the remaining 29.853 acre surveyed 44.594 acre tract as deeded to Ida Lutz, deed reference Volume 148, Page 564, Hocking County Recorder's Office. This survey was based upon information obtained from tax maps, deed descriptions, previous surveys, existing monument, and an existing public road. The reference bearing for this survey is the South line of the Southwest quarter of the Southwest quarter of Section 14 as South 90 degrees 00 minutes 00 seconds West. Bearings are based upon an assumed meridian and are to denote angles only. All iron pins set by this survey are 5/8" by 30" and are capped by a 1-1/4" plastic identification cap stamped LPG-6344. The above described property was surveyed by Larry P. Gerstner, Ohio Registered Surveyor No. 6344, on March 11, 1997.

LARRY P. GERSTNER S-6344

OTHER GISTERED AV

Approved - Mathematically
Hocking County Engineer's office
Engineer's 01fice
Date 3-13-97

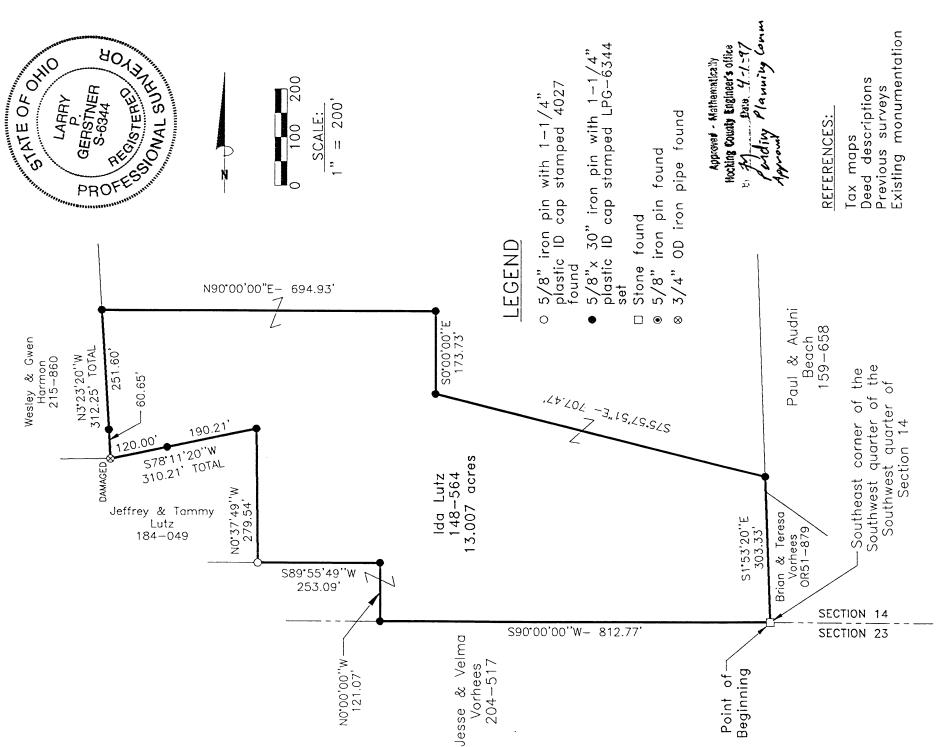
PENDING HEALTH DEPT. APPENDING

acy P. Deatha

MAXNEED PLANNING COMM APPROVAL IF THIS TRACT EVER TRANSFERS

Survey by:
Larry P. Gerstner - Engineering and Surveying
9 East Second Street - Suite A, Logan, Ohio 43138 385-4260

the of quarter Southwest the o part Hocking County, Ohio; being 14, Township 12, Range 18. Township, It of Section Laurel quarter .⊑ Situated in Southwest



BEARING: REFERENCE

are 90 and South meridian З 4 f Section assumed ó an quarter upon ai Southwest are based of the quarter of the West. Bearings Southwest seconds line of the Sc 0 minutes 00 s angles only. The South Ii degrees 00 to denote ar

CERTIFICATION:

shown f the of of the premises representation supervision o is a correct r plat made under nd that the p and actual survey was of March, 1997 a survey. r certify that an actual on the 26th day of Mars as described by said þ hereby premises hereon

ь у: Survey

Registered Surveying Ohio 43138 Ohio Engineering and Suite A, Logan, C 385-4260 Street, (614) P. Gerstner Second Stree Larry East σ

6344

9 No.

Surveyor

SURVEY DESCRIPTION OF A 13.007 ACRE TRACT FOR JEFF LUTZ

Situated in Laurel Township, Hocking County, Ohio; being part of the Southwest quarter of the Southwest quarter of Section 14, Township 12, Range 18; and being more particularly described as follows:

Beginning at a stone found at the Southeast corner of the Southwest quarter of the Southwest quarter of Section 14; thence with the South line of Section 14 South 90 degrees 00 minutes 00 seconds West a distance of 812.77 feet to a 5/8" iron pin set;

thence leaving the South line of Section 14 North 0 degrees 00 minutes 00 seconds West a distance of 121.07 feet to a 5/8" iron pin set;

thence South 89 degrees 55 minutes 49 seconds West a distance of 253.09 feet to a 5/8" iron pin with 1-1/4" plastic ID cap stamped 4027 found;

thence North 0 degrees 37 minutes 49 seconds West a distance 279.54 feet to a 5/8" iron pin set; thence South 78 degrees 11 minutes 20 seconds West a distance of 310.21 feet to a damaged 3/4" OD iron pipe found and passing a 5/8" iron pin set at a distance of 190.21 feet;

thence North 3 degrees 23 minutes 20 seconds West a distance of 312.25 feet to a 5/8" iron pin set and passing a 5/8" iron pin set at a distance of 60.65 feet;

thence North 90 degrees 00 minutes 00 seconds East a distance of 694.93 feet to a 5/8" iron pin set; thence South 0 degrees 00 minutes 00 seconds East a distance of 173.73 feet to a 5/8" iron pin set; thence South 75 degrees 57 minutes 51 seconds East a distance of 707.47 feet to a 5/8" iron pin set; thence South 1 degree 53 minutes 20 seconds East a distance of 303.33 feet to the point of beginning, containing 13.007 acres more or less.

The above 13.007 acre survey is intended to describe part of the remaining 29.853 acre surveyed 44.594 acre tract as deeded to Ida Lutz, deed reference Volume 148, Page 564, Hocking County Recorder's Office. This survey was based upon information obtained from tax maps, deed descriptions, previous surveys, and existing monumentation. The reference bearing for this survey is the South line of the Southwest quarter of the Southwest quarter of Section 14 as South 90 degrees 00 minutes 00 seconds West. Bearings are based upon an assumed meridian and are to denote angles only. All iron pins set by this survey are 5/8" by 30" and are capped by a 1-1/4" plastic identification cap stamped LPG-6344. The above described property was surveyed by Larry P. Gerstner, Ohio Registered Surveyor No. 6344, on March 26, 1997.

Approved - Mathematically
Hocking County Engineer's office
by Mate 4-1-97
Ponding Planning Comm Approval

STATE OF OHIO

LARRY P. GERSTNER Tany P. Venter

Survey by:
Larry P. Gerstner - Engineering and Surveying
9 East Second Street - Suite A, Logan, Ohio 43138 385-4260

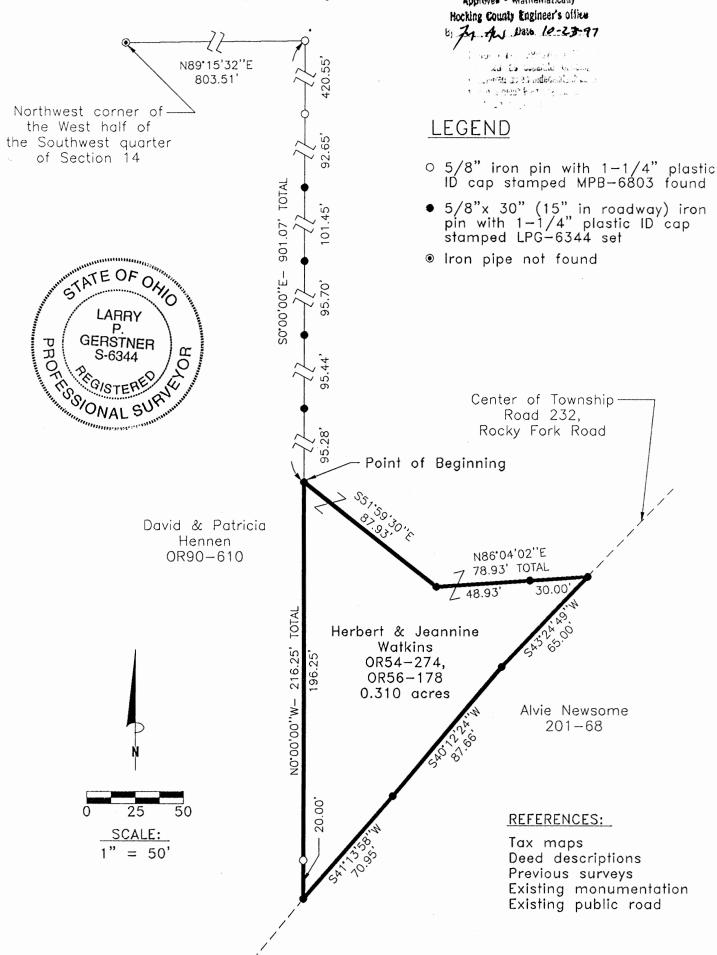
LAUREL 14

PLAT OF A 0.310 ACRE TRACT FOR DAVID HENNEN

.310Ac. W/25WPt-

Situated in Laurel Township, Hocking County, Ohio; being part of the West half of the Southwest quarter of Section 14, Township 12, Range 18.

Approved - Mathematically



REFERENCE BEARING:

The West line of Section 14 as North 0 degrees 5 minutes 30 seconds East. Bearings are based upon an assumed meridian and are to denote angles only.

CERTIFICATION:

I hereby certify that an actual survey was made under my supervision of the premises shown hereon on the 20th day of October, 1997 and that the plat is a correct representation of the premises as described by said survey.

Registered Surveyor No. 6344

Survey by:

Larry P. Gerstner — Engineering and Surveying 9 East Second Street, Suite A, Logan, Ohio 43138 (614) 385—4260

SURVEY DESCRIPTION OF A .310 ACRE TRACT FOR DAVID HENNEN

Situated in Laurel Township, Hocking County, Ohio; being part of the West half of the Southwest quarter of Section 14, Township 12, Range 18; and being more particularly described as follows:

Commencing for reference at an iron pipe not found at the Northwest corner of the West half of the Southwest quarter of Section 14; thence North 89 degrees 15 minutes 32 seconds East a distance of 803.51 feet to a 5/8" iron pin with 1-1/4" plastic ID cap stamped MPB-6803 found; thence South 0 degrees 00 minutes 00 seconds East a distance of 901.07 feet to a 5/8" iron pin set, passing a 5/8" iron pin with 1-1/4" plastic ID cap stamped MPB-6803 found at a distance of 420.55 feet and 5/8" iron pins set at distances of 513.20 feet, 614.65 feet, 710.35 feet, and 805.79 feet, and being the point of **Beginning** of the tract of land to be described;

thence South 51 degrees 59 minutes 30 seconds East a distance of 87.93 feet to a 5/8" iron pin set; thence North 86 degrees 04 minutes 02 seconds East a distance of 78.93 feet to a 5/8" iron pin set in the center of Township Road 232, Rocky Fork Road, and passing a 5/8" iron pin set at a distance of 48.93 feet;

thence with the center of said Township Road 232 the following three bearings and distances:

- 1) South 43 degrees 24 minutes 49 seconds West a distance of 65.00 feet to a 5/8" iron pin set;
- 2) South 40 degrees 12 minutes 24 seconds West a distance of 87.66 feet to a 5/8" iron pin set;
- 3) South 41 degrees 13 minutes 58 seconds West a distance of 70.95 feet to a 5/8" iron pin set;

thence leaving the center of said Township Road 232 North 0 degrees 00 minutes 00 seconds West a distance of 216.25 feet to the point of beginning, passing a 5/8" iron pin with 1-1/4" plastic ID cap stamped MBP-6803 found at a distance of 20.00 feet, containing .310 acres more or less, and subject to the public easement of said Township Road 232 and any other public or private easements of record.

The above .310 acre survey is intended to describe part of the remaining 25.07 acres as deeded to Herbert and Jeannine Watkins, deed references Volume OR54, Page 274, and Volume OR56, Page 178, both of the Hocking County Recorder's Office. This survey was based upon information obtained from tax maps, deed descriptions, previous surveys, existing monumentation, and an existing public road. The reference bearing for this survey is the West line of Section 14 as North 0 degrees 5 minutes 30 seconds East. Bearings are based upon an assumed meridian and are to denote angles only. All iron pins set by this survey are 5/8" by 30" (15" in roadway) and are capped by a 1-1/4" plastic identification cap stamped LPG-6344. The above described property was surveyed by Larry P. Gerstner, Ohio Registered Surveyor No. 6344, on October 20, 1997.

LARRY P.
GERSTNER S-6344

Approved - Mathematically
Hocking County Engineer's office
by Acad Pate 10.-23-97

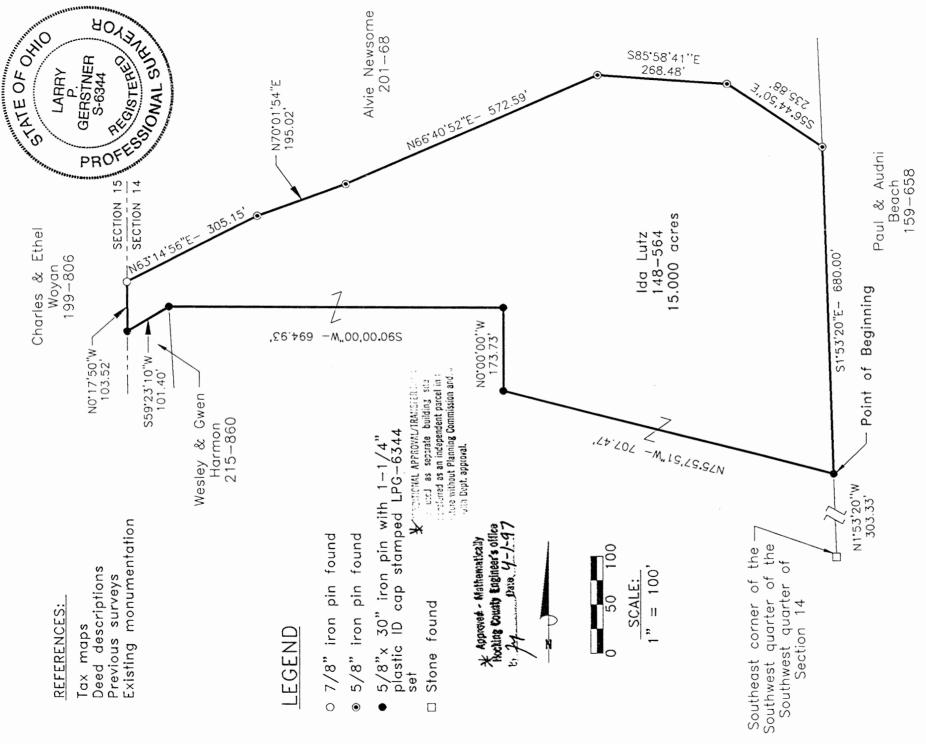
Laury S. Darter

C with Char at Philyal, 1865, 27 No. 20 Es Caparda fadding s.c. Chrosia as an Indonesian (2002) 1 1 The Mindry Pamber Character (2004) 1 The Mindry Pamber Character (2004)

Survey by:

Larry P. Gerstner - Engineering and Surveying 9 East Second Street, Suite A, Logan, Ohio 43138 385-4260 15.004

the of quarter Southwest the of part being ae 18. Hocking County, Ohio; be 14, Township 12, Range Township, boot Section Laurel quarter Situated in Southwest q



BEARING: REFERENCE

are 90 and South meridian as 4 f Section assumed o an quarter nodn Southwest are based paseq er of the Bearings quarter West. Be Southwest seconds 00 only. The South line of the degrees 00 minutes 0 to denote angles only.

CERTIFICATION:

shown the of of the premises representation correct supervision is a correct , my plat under that the s made and that Wds actual survey wa of March, 1997 survey. that an actual said certify that the 26th day of t o hereby premises hereon

Gerstner ď Larry East 6

Surveying Ohio 43138 Ohio Engineering and Suite A, Logan, C) 385-4260 Second Street, (614)

6344

No.

Surveyor

Registered

by: Survey

SURVEY DESCRIPTION OF A 15.000 ACRE TRACT FOR JEFF LUTZ

Situated in Laurel Township, Hocking County, Ohio; being part of the Southwest quarter of the Southwest quarter of Section 14, Township 12, Range 18; and being more particularly described as follows:

Commencing for reference at a stone found at the Southeast corner of the Southwest quarter of the Southwest quarter of Section 14; thence North 1 degree 53 minutes 20 seconds West a distance of 303.33 feet to a 5/8" iron pin set and being the point of **Beginning** of the tract of land to be described;

thence North 75 degrees 57 minutes 51 seconds West a distance of 707.47 feet to a 5/8" iron pin set; thence North 0 degrees 00 minutes 00 seconds West a distance of 173.73 feet to a 5/8" iron pin set; thence South 90 degrees 00 minutes 00 seconds West a distance 694.93 feet to a 5/8" iron pin set; thence South 59 degrees 23 minutes 10 seconds West a distance of 101.40 feet to a 5/8" iron pin set on the West line of Section 14;

thence with the West line of Section 14 North 0 degrees 17 minutes 50 seconds West a distance of 103.52 feet to a 7/8" iron pin found;

thence leaving the West line of Section 14 North 63 degrees 14 minutes 56 seconds East a distance of 305.15 feet to a 5/8" iron pin found;

thence North 70 degree 01 minutes 54 seconds East a distance of 195.02 feet to a 5/8" iron pin found; thence North 66 degrees 40 minutes 52 seconds East a distance of 572.59 feet to a 5/8" iron pin found;

thence South 85 degrees 58 minutes 41 seconds East a distance of 268.48 feet to a 5/8" iron pin found;

thence South 56 degrees 44 minutes 50 seconds East a distance of 235.88 feet to a 5/8" iron pin found;

thence South 1 degree 53 minutes 20 seconds East a distance of 680.00 feet to the point of beginning, containing 15.000 acres more or less.

The above 15.000 acre survey is intended to describe part of the remaining 29.853 acre surveyed 44.594 acre tract as deeded to Ida Lutz, deed reference Volume 148, Page 564, Hocking County Recorder's Office. This survey was based upon information obtained from tax maps, deed descriptions, previous surveys, and existing monumentation. The reference bearing for this survey is the South line of the Southwest quarter of the Southwest quarter of Section 14 as South 90 degrees 00 minutes 00 seconds West. Bearings are based upon an assumed meridian and are to denote angles only. All iron pins set by this survey are 5/8" by 30" and are capped by a 1-1/4" plastic identification cap stamped LPG-6344. The above described property was surveyed by Larry P. Gerstner, Ohio Registered Surveyor No. 6344, on March 26, 1997.

LARRY P.
GERSTNER S-6344
OTH BIGISTERED WOOD AND SURVING STONAL SURVINGENER SOLONAL SU

Approved - Mathematically
Hocking County Engineer's office
Date 4-1-97

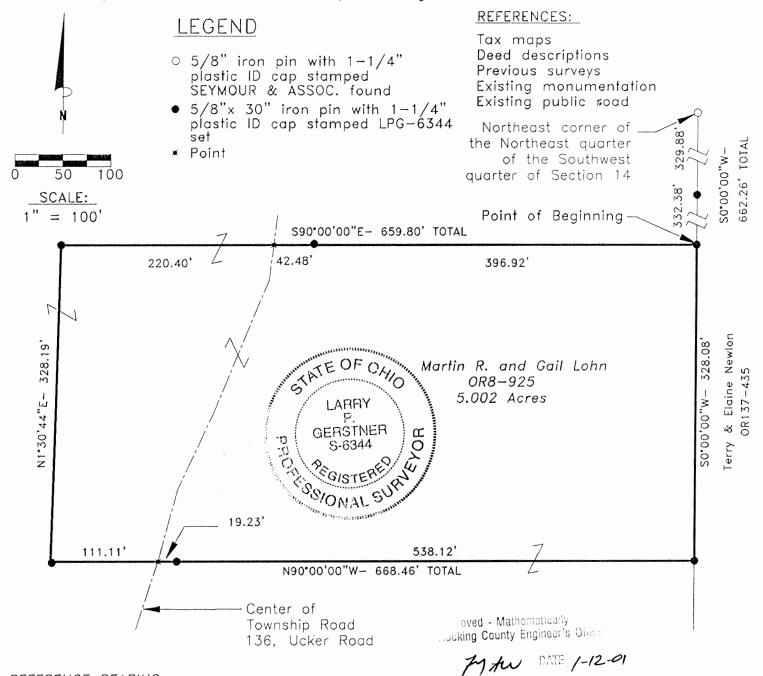
*CONDITIONAL APPROVAL/TRANSFER-Not and used as separate building site constarted as an independent parcel in the chara without Planning Commission and the Bupt, approval.

Survey by:

Larry P. Gerstner - Engineering and Surveying 9 East Second Street - Suite A, Logan, Ohio 43138 385-4260

PLAT OF A 5.002 ACRE TRACT FOR MARTIN AND GAIL LOHN 5.002 AL.

Situated in Laurel Township, Hocking County, Ohio; being part of the Northeast quarter of the Southwest quarter of Section 14, Township 12, Range 18.



REFERENCE BEARING:

East line of the Northeast quarter of the Southwest quarter of Section 14 as South 0 degrees 00 minutes 00 seconds West. Bearings are based upon an assumed meridian and are to denote angles only.

CERTIFICATION:

I hereby certify that an actual survey was made under my supervision of the premises shown hereon on the 4th day of January, 2001 and that the plat is a correct representation of the premises as described by said survey.

Registered Surveyor No. 6344

Survey by:

Larry P. Gerstner — Engineering and Surveying 9 East Second Street, Suite A, Logan, Ohio 43138 (740) 385—4260

SURVEY DESCRIPTION OF A 5.002 ACRE TRACT FOR MARTIN AND GAIL LOHN

Situated in Laurel Township, Hocking County, Ohio; being part of the Northeast quarter of the Southwest quarter of Section 14, Township 12, Range 18; and being more particularly described as follows:

Commencing for reference at a 5/8" iron pin with 1-1/4" plastic ID cap stamped SEYMOUR & ASSOC. found at the Northeast corner of the Northeast quarter of the Southwest quarter of Section 14; thence South 0 degrees 00 minutes 00 seconds West a distance of 662.26 feet to a 5/8" iron pin set, passing a 5/8" iron pin set at a distance of 329.88 feet, and being the point of **Beginning** of the tract of land to be described;

thence continuing South 0 degrees 00 minutes 00 seconds West a distance of 328.08 feet to a 5/8" iron pin set;

thence North 90 degrees 00 minutes 00 seconds West a distance of 668.46 feet to a 5/8" iron pin set, passing a 5/8" iron pin set at a distance of 538.12 feet, and passing the center of Township Road 136, Ucker Road, at a distance of 557.35 feet;

thence North 1 degree 30 minutes 44 seconds East a distance of 328.19 feet to a 5/8" iron pin set; thence South 90 degrees 00 minutes 00 seconds East a distance of 659.80 to the point of beginning, passing the center of Township Road 136, Ucker Road, at a distance of 220.40 feet, passing a 5/8" iron pin set at a distance of 262.88 feet, containing 5.002 acres more or less, and subject to the public easement of said Township Road 136 and any other public or private easements of record.

The above 5.002 acre survey is intended to describe part of the 40 acre Tract One as deeded to Martin R. and Gail Lohn, deed reference Volume OR8, Page 925, Hocking County Recorder's Office. This survey was based upon information obtained from tax maps, deed descriptions, previous surveys, existing monumentation, and an existing public road. The reference bearing for this survey is the East line of the Northeast quarter of the Southwest quarter of Section 14 as South 0 degrees 00 minutes 00 seconds West. Bearings are based upon an assumed meridian and are to denote angles only. All iron pins set by this survey are 5/8" by 30" and are capped by a 1-1/4" plastic identification cap stamped LPG-6344. The above described property was surveyed by Larry P. Gerstner, Ohio Registered Surveyor No. 6344, on January 4, 2001.

อย - Mathematically king County Engineer's Office

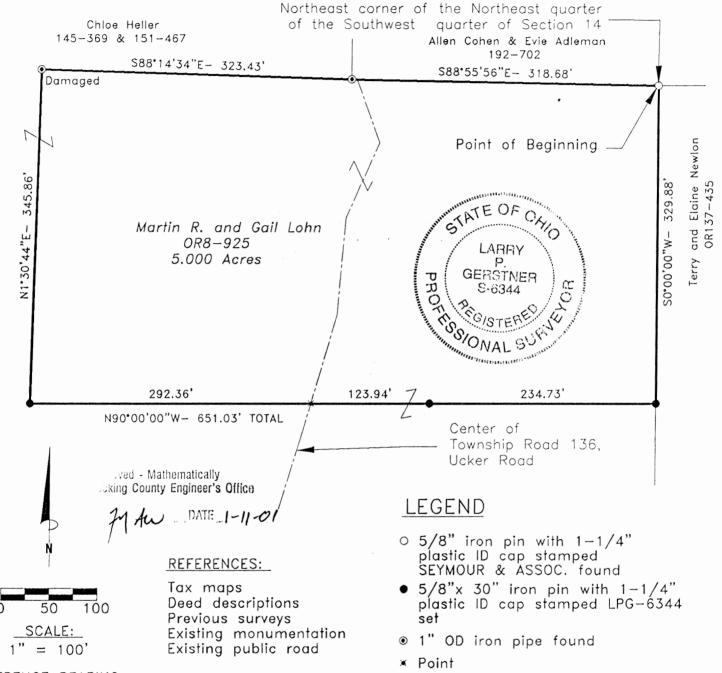
MAN DATE 1-120

LARRY DE GERSTNER S-6344

CONTERED TO MAL SUR

PLAT OF A 5.000 ACRE TRACT FOR MARTIN AND GAIL LOHN

Situated in Laurel Township, Hocking County, Ohio; being part of the Northeast quarter of the Southwest quarter of Section 14, Township 12, Range 18.



REFERENCE BEARING:

East line of the Northeast quarter of the Southwest quarter of Section 14 as South 0 degrees 00 minutes 00 seconds West. Bearings are based upon an assumed meridian and are to denote angles only.

CERTIFICATION:

I hereby certify that an actual survey was made under my supervision of the premises shown hereon on the 4th day of January, 2001 and that the plat is a correct representation of the premises as described by said survey.

Registered Surveyor No. 6344

Survey by:

Larry P. Gerstner — Engineering and Surveying 9 East Second Street, Suite A, Logan, Ohio 43138 (740) 385—4260

SURVEY DESCRIPTION OF A 5.000 ACRE TRACT FOR MARTIN AND GAIL LOHN

Situated in Laurel Township, Hocking County, Ohio; being part of the Northeast quarter of the Southwest quarter of Section 14, Township 12, Range 18; and being more particularly described as follows:

Beginning at a 5/8" iron pin with 1-1/4" plastic ID cap stamped SEYMOUR & ASSOC. found at the Northeast corner of the Northeast quarter of the Southwest quarter of Section 14; thence South 0 degrees 00 minutes 00 seconds West a distance of 329.88 feet to a 5/8" iron pin set;

thence North 90 degrees 00 minutes 00 seconds West a distance of 651.03 feet to a 5/8" iron pin set, passing a 5/8" iron pin set at a distance of 234.73 feet, and passing the center of Township Road 136, Ucker Road, at a distance of 358.67 feet;

thence North 1 degree 30 minutes 44 seconds East a distance of 345.86 feet to a damaged 1" OD iron pipe found;

thence South 88 degrees 14 minutes 34 seconds East a distance of 323.43 feet to a 1" OD iron pipe found;

thence South 88 degrees 55 minutes 56 seconds East a distance of 318.68 feet to the point of beginning, containing 5.000 acres more or less, and subject to the public easement of said Township Road 136 and any other public or private easements of record.

The above 5.000 acre survey is intended to describe part of the 40 acre Tract One as deeded to Martin R. and Gail Lohn, deed reference Volume OR8, Page 925, Hocking County Recorder's Office. This survey was based upon information obtained from tax maps, deed descriptions, previous surveys, existing monumentation, and an existing public road. The reference bearing for this survey is the East line of the Northeast quarter of the Southwest quarter of Section 14 as South 0 degrees 00 minutes 00 seconds West. Bearings are based upon an assumed meridian and are to denote angles only. All iron pins set by this survey are 5/8" by 30" and are capped by a 1-1/4" plastic identification cap stamped LPG-6344. The above described property was surveyed by Larry P. Gerstner, Ohio Registered Surveyor No. 6344, on January 4, 2001.

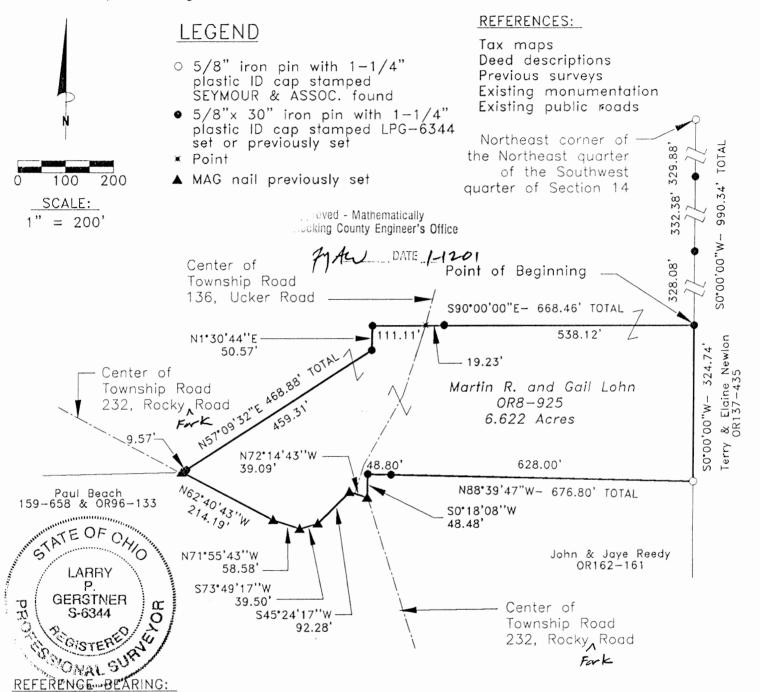
21 tw. DATE 1-11-01

Lang P. Joste

LARRY D. GERSTNER S-6344 O. T. COONAL SUR

PLAT OF A 6.622 ACRE TRACT FOR MARTIN AND GAIL LOHN

Situated in Laurel Township, Hocking County, Ohio; being part of the Northeast quarter of the Southwest quarter and part of the Southeast quarter of the Southwest quarter, both of Section 14, Township 12, Range 18.



East line of the Northeast quarter of the Southwest quarter of Section 14 as South 0 degrees 00 minutes 00 seconds West. Bearings are based upon an assumed meridian and are to denote angles only.

CERTIFICATION:

I hereby certify that an actual survey was made under my supervision of the premises shown hereon on the 4th day of January, 2001 and that the plat is a correct representation of the premises as described by said survey.

Registered Surveyor No. 6344

Survey by:

Larry P. Gerstner — Engineering and Surveying 9 East Second Street, Suite A, Logan, Ohio 43138 (740) 385—4260

SURVEY DESCRIPTION OF A 6.622 ACRE TRACT FOR MARTIN AND GAIL LOHN

Situated in Laurel Township, Hocking County, Ohio; being part of the Northeast quarter of the Southwest quarter and part of the Southeast quarter of the Southwest quarter, both of Section 14, Township 12, Range 18; and being more particularly described as follows:

Commencing for reference at a 5/8" iron pin with 1-1/4" plastic ID cap stamped SEYMOUR & ASSOC. found at the Northeast corner of the Northeast quarter of the Southwest quarter of Section 14; thence South 0 degrees 00 minutes 00 seconds West a distance of 990.34 feet to a 5/8" iron pin set, passing 5/8" iron pins set at distances of 329.88 feet and 662.26 feet, and being the point pf **Beginning** of the tract of land to be described:

thence continuing South 0 degrees 00 minutes 00 seconds West a distance of 324.74 feet to a 5/8" iron pin with 1-1/4" plastic ID cap stamped SEYMOUR & ASSOC. found;

thence North 88 degrees 39 minutes 47 seconds West a distance of 676.80 feet to a 5/8" iron pin previously set and passing a 5/8" iron pin previously set at a distance of 628.00 feet;

thence South 0 degrees 18 minutes 08 seconds West a distance of 48.48 feet to a MAG nail previously set in the center of Township Road 232, Rocky Fork Road;

thence with the center of said Township Road 232 the following five bearings and distances;

- 1) North 72 degrees 14 minutes 43 seconds West a distance of 39.09 feet to a MAG nail previously set;
- 2) South 45 degrees 24 minutes 17 seconds West a distance of 92.28 feet to a MAG nail previously set;
- 3) South 73 degrees 49 minutes 17 seconds West a distance of 39.50 feet to a MAG nail previously set;
- 4) North 71 degrees 55 minutes 43 seconds West a distance of 58.58 feet to a MAG nail previously set;
- 5) North 62 degrees 40 minutes 43 seconds West a distance of 214.19 feet to a MAG nail previously set in the edge of said Township Road 232;

thence leaving said Township Road 232 North 57 degrees 09 minutes 32 second East a distance of 468.88 feet to a 5/8" iron pin previously set and passing a 5/8" iron pin previously set at a distance of 9.57 feet; thence North 1 degree 30 minutes 44 seconds East a distance of 50.57 feet to a 5/8" iron pin set;

thence South 90 degrees 00 minutes 00 seconds East a distance of 668.46 feet to the point of beginning, passing the center of Township Road 136, Ucker Road, at a distance of 111.11 feet, and a 5/8" iron pin set at a distance of 130.34 feet, containing 6.622 acres more or less, and subject to the public easements of said Township Roads 136 and 232 and any other public or private easements of record.

The above 6.622 acre survey is intended to describe part of the 40 acre Tract One and all of the .56 acre Tract Two both as deeded to Martin R. and Gail Lohn, deed reference Volume OR8, Page 925, Hocking County Recorder's Office. This survey was based upon information obtained from tax maps, deed descriptions, previous surveys, existing monumentation, and existing public roads. The reference bearing for this survey is the East line of the Northeast quarter of the Southwest quarter of Section 14 as South 0 degrees 00 minutes 00 seconds West. Bearings are based upon an assumed meridian and are to denote angles only. All iron pins set by this survey or previously set are 5/8" by 30" and are capped by a 1-1/4" plastic identification cap stamped LPG-6344. The above described property was surveyed by Larry P. Gerstner, Ohio Registered Surveyor No. 6344, on January 4, 2001.

And County Engineer's Office.

551 Monestrationly

ENE ONO

GERSTMER


FYOR

1-12-01

Survey by:

Larry P. Gerstner - Engineering and Surveying 9 East Second Street, Suite A, Logan, Ohio 43138 385-4260 PLAT OF A 5.001 ACRE TRACT FOR MARTIN AND GAIL LOHN

Situated in Laurel Township, Hocking County, Ohio; being part of the Northeast quarter of the Southwest quarter of Section 14, Township 12, Range 18.



REFERENCE BEARING:

East line of the Northeast quarter of the Southwest quarter of Section 14 as South 0 degrees 00 minutes 00 seconds West. Bearings are based upon an assumed meridian and are to denote angles only.

CERTIFICATION:

hereby certify that an actual survey was made under my supervision of the premises shown hereon on the 4th day of January, 2001 and that the plat is a correct representation of the premises as described by said survey.

Registered Surveyor No. 6344

Survey by:

Larry P. Gerstner — Engineering and Surveying 9 East Second Street, Suite A, Logan, Ohio 43138 (740) 385—4260

SURVEY DESCRIPTION OF A 5.001 ACRE TRACT FOR MARTIN AND GAIL LOHN

Situated in Laurel Township, Hocking County, Ohio; being part of the Northeast quarter of the Southwest quarter of Section 14, Township 12, Range 18; and being more particularly described as follows:

Commencing for reference at a 5/8" iron pin with 1-1/4" plastic ID cap stamped SEYMOUR & ASSOC. found at the Northeast corner of the Northeast quarter of the Southwest quarter of Section 14; thence South 0 degrees 00 minutes 00 seconds West a distance of 329.88 feet to a 5/8" iron pin set and being the point of **Beginning** of the tract of land to be described;

thence continuing South 0 degrees 00 minutes 00 seconds West a distance of 332.38 feet to a 5/8" iron pin set;

thence North 90 degrees 00 minutes 00 seconds West a distance of 659.80 feet to a 5/8" iron pin set, passing a 5/8" iron pin set at a distance of 396.92 feet, and passing the center of Township Road 136, Ucker Road, at a distance of 439.40 feet:

thence North 1 degree 30 minutes 44 seconds East a distance of 332.49 feet to a 5/8" iron pin set; thence South 90 degrees 00 minutes 00 seconds East a distance of 651.03 to the point of beginning, passing the center of Township Road 136, Ucker Road, at a distance of 292.36 feet, passing a 5/8" iron pin set at a distance of 416.30 feet, containing 5.001 acres more or less, and subject to the public easement of said Township Road 136 and any other public or private easements of record.

The above 5.001 acre survey is intended to describe part of the 40 acre Tract One as deeded to Martin R. and Gail Lohn, deed reference Volume OR8, Page 925, Hocking County Recorder's Office. This survey was based upon information obtained from tax maps, deed descriptions, previous surveys, existing monumentation, and an existing public road. The reference bearing for this survey is the East line of the Northeast quarter of the Southwest quarter of Section 14 as South 0 degrees 00 minutes 00 seconds West. Bearings are based upon an assumed meridian and are to denote angles only. All iron pins set by this survey are 5/8" by 30" and are capped by a 1-1/4" plastic identification cap stamped LPG-6344. The above described property was surveyed by Larry P. Gerstner, Ohio Registered Surveyor No. 6344, on January 4, 2001.

> eved - Mathematically Jaking County Engineer's Office

7) Aw DATE 1-11-01

any P Vesto

Saurel 14

DESCRIPTION OF A 50.84 ACRE PARCEL OF LAND SITUATED IN THE SOUTHEAST QUARTER OF THE SOUTHWEST QUARTER OF SECTION 14 AND NORTHEAST QUARTER OF THE NORTHWEST QUARTER OF SECTION 23 AND THE NORTHWEST QUARTER OF THE NORTHEAST QUARTER OF SECTION 23, TOWNSHIP 12, HANGE 18, LAUREL TOWNSHIP, HOCKING COUNTY, OHIO AND BEING MORE ACCURATELY DESCRIBED AS FOLLOWS:

BEGINNING AT A STONE IN THE SOUTHWEST CORNER OF THE SOUTHEAST QUARTER OF THE SOUTHWEST QUARTER OF SECTION 14; THENCE NORTH 4-57 EAST A DISTANCE OF 276.38 FEET TO AN IRON PIN THE TRUE PLACE OF BEGINNING; THENCE NORTH 4-57 EAST A DISTANCE OF 1052.89 FEET TO A CORNER POST; THENCE SOUTH 84-00 EAST A DISTANCE OF 303.81 FEET TO A SPIKE IN THE CENTERLINE OF TOWNSHIP ROAD 232; THENCE WITH THE CENTERLINE OF SAID ROAD THE FOLLOWING (11) COURSES AND DISTANCES:

- (1) SOUTH 57-17 EAST A DISTANCE OF 214.19 FEET TO A SPIKE,
- (2) SOUTH 66-32 EAST A DISTANCE OF 58.58 FEBT TO A SPIKE,
- (3) NORTH 79-13 EAST A DISTANCE OF 39.50 FEET TO A SPIKE,
- (4) NORTH 50-48 EAST A DISTANCE OF 92.28 FEET TO A SPIKE,
- (5) SOUTH 66-51 EAST A DISTANCE OF 29.27 FEET TO A SPIKE,
- (6) SOUTH 3-30 WEST A DISTANCE OF 166.51 FEET TO A SPIKE,
- (7) SOUTH 16-27 EAST A DISTANCE OFF60.47 FEET TO A SPIKE,
- (8) SOUTH 35-38 EAST A DISTANCE OF 179.12 FEET TO A SPIKE,
- (9) SOUTH 48-25 EAST A DISTANCE OF 166.22 FEET TO A SPIKE,
- (10) SOUTH 31-39 EAST A DISTANCE OF 254.20 FEET TO A SPIKE,
- (11) SOUTH 45-27 EAST A DISTANCE OF 82.61 FLET TO A SPIKE, IN THE CENTERLINE OF TOWNSHIP ROAD 232; THENCE SOUTH 56-48 WEST A DISTANCE OF 116.31 FEET TO A FENCE POST; THENCE SOUTH 27-24 BASE A DISTANCE OF 676.08 FEET TO A POST; THENCE NORTH 82-00 EAST A DISTANCE OF 121.69 FEET TO A POST; THENCE SOUTH 17-47 EAST A DISTANCE OF 110.18 FEET TO AN IRON PIN IN THE CENTERLINE OF STREAM; THENCE WITH THE CENTERLINE OF SAID STREAM THE FOLLOWING (8) COURSES AND DISTANCES:
 - (1) SOUTH 43-22 EAST A DISTANCE OF 214.31 FEET TO AN IKON PIN,
 - (2) SOUTH 23-26EAST A DISTANCE OF 110.97 FEET TOAN IRON PIN,
 - (3) SOUTH 27-32 WEST A DISTANCE OF 198.35 FEET TO ANNIRON PIN,
 - (4) SOUTH 11-25 WEST A DISTANCE OF 128.73 FEET TO AN IRON PIN,
 - (5) SOUTH 19-50 WEST A DISTANCE OF 134.87 FEET TO AN IRON PIN,

- (6) SOUTH 9-59 EAST A DISTANCE OF 202.20 FEET TO AN IHON PIN.
- (7) SOUTH 13-12 WESTAA DISTANCE OF 306.43 FEET TO AN IRON PIN.
- A DISTANCE OF 769.41 FEET TO AN IRON PIN; THENCE NORTH 11-16 EAST A DISTANCE OF 584.19 FEET
 TO AN IRON PIN; THENCE*35-51 WAST A DISTANCE OF 601.00 FEET TO AN IRON PIN; THENCE SOUTH 89-41
 WEST A DISTANCE OFF186.33 FEET TO AN IRON PIN; THENCE NORTH 72-58 WEST A DISTANCE OF 168.97
 FEET TO AN IRON PIN; THENCE NORTH 53-49 WEST A DISTANCE OF 108.55 FEET TO AN IRON PIN; THENCE
 NORTH 68-42 WEST A DISTANCE OF 116.30 FEET TO AN IRON PIN; THENCE NORTH 49-57 WEST A DISTANCE
 OF 135.82 FEET TO AN IRON PIN; THENCE NORTH 50-11 WEST A DISTANCE OF 175.53 FEET TO AN IRON PIN;
 THENCE NORTH 74-48 WEST A DISTANCE OF 168.53 FEET TO AN IRON PIN; THENCE NORTH 47-19 WEST A
 DISTANCE OF 161.02 FEET TO AN IRON PIN; THENCE NORTH 67-22 WEST A DISTANCE OF 107.40 FEET TO
 AN IRON PIN; THENCE NORTH 42-43 WEST A DISTANCE OF 89.99 FEET TO AN IRON PIN; THENCE NORTH 40-37
 WEST A DISTANCE OF 48.87 FEET TO AN IRON PIN THE TRUE PLACE OF BEGINNING AND CONTAINING 50.84
 ACRES OF LAND SUBJECT TO ALL EASEMENTS AND RIGHT-OF-WAYS OF RECORD WITH 29.74 ACRES BEING IN
 THE SOUTHWAST QUARTER OF THE SOUTHWEST QUARTER OF SECTION 23 AND 10.90 ACRES BEING IN THE NORTH
 EAST QUARTER OF THE NORTHWEST QUARTER OF SECTION 23.

APPROVED
HOCKING COUNTY ENGINEER'S OFFICE
DATE
BY

Prepared 10-08-26

N79°.04: 45"W 115.52 581°34'-30"W 206,16 571°- 21'W 243.40 559.08 W 662.66 4 Public Record these tile PP South side Real 42.25 dutant Theuso Polo North side Road 26.5' distant 28" Twin W.O. 1116 2 38.2' 14" Wild Clary N31°E 72.5 E. J. Frey sellout Pt E' NE" Sec 14 Laurel Tup. Hecking County Ohio AM Seabught Dp 4-19 1969 10 Triple P. Snot NAZW 48.40 10" Bosth N200-30" 42.6 14 Habel North 163 911 Donated, June 1982, by ALBERT W. SEABRIGHT, P.E., P.C COUNTY ENGINEER 1949 - 1964 8" Agnot Hickory NGADAS'E 23.65 20"NO N22E 51.3' 36"Bplar 564 & 31.30 SHEOR E'L NEIL J840.17 E 1365.07 50014

LAUREL14

ALBERT W. SEABRIGHT MINING ENGINEER LOGAN, OHIO

N 79:01-15 W 145.52

58/34.30 11 206,16

37/22/11/243,40

10"Tiple Panet N'12 W 13.40" 16" Beach N20: 30' 4 42.6" 14" Walnut North 462

Donated, June 1982, by ALBERT W. SEABRIGHT, P.E., P.S. COUNTY ENGINEER 1949 - 1964

550.08 W 662 lobe

P.P. on Costi Side Road 42,21 distant

PIE 12 NETA SEC 14 Laure Trop. Hecking Costy Obje

47, 2060 AC.

* . Pala on North side Road 26.50

8" PENST HERON NG4" JUE 23.65 20" ASA NIGOE AME

28" Truin WO. NKOE 38.2" 1 a" W. Chary N39° £ 72,5

584°-11'E 1365.07

20 W.O. N22'E 523 36 Poplar 5645 32.30

> 0 112.

E'ZNE 14 B- 36014

SWCO1.

112

N79204-45"11 145.52 581°-34'30"W 206,16 571°21'11 243.40 Pron Soulliside Road 42,27 distant H. Polo on Heilh sido Real 26, 50' 28" Tuin WO. N. 16° E 38.2' 1 A" W. Cheng N 39 E 72.5 E.T. Frey sollout Pt E's NE' Sec 14 Laurel Tup. Hecking Cooky Obio 47. 1060 ac. 10"Tiple Kant 112 W 48.40" 10" Beech, 170" 20" 42.6" 9 Donated, June 1982, by ALBERT W. SEABRIGHT, P.E., P.C. COUNTY ENGINEER 1949 - 1964 8" By Not Hickory NG4° 45' E 23.65 20" Ash 1119 E 478' 19 1966 SWCOL 20"VI.O. N22'E 52.3' E'LNE"4 36" Bylar 564 = 32.30' 584°. 11'E 1365.0 36014 112

11%

E. J. FREY Pt. E's NE's Sec. 14, Laurel T12, R18

Being a part of the East half of the Northeast quarter of Section 14. Laurel Township, T12N, R18W, Hocking County and State of Chio, and further described as follows: Commencing at an iron pin marking the southwest corner of said half quarter section, an 8" Pig Nut Hickory bears N64 degrees - 45 minutes East 23.65 feet and a 20" Ash bears North 19 degrees - East 47.8 feet; thence on the south line of said half quarter section, South 84 degrees - 17 minutes East 1365.07 feet to an iron pin, a 20" White Oak bears North 22 degrees East 52.3 feet and a 36" Poplar (dying) bears South 64 degrees East 32.30 feet; thence North 6 degrees - 12 minutes - 40 seconds East 580.01 feet to an iron pin, a 10" triple sprouted Pig Nut Hickory bears North 72 degrees West 48.40 feet, a 10" Beech bears North 20 degrees - 30 minutes West 42.6 feet and a 14" Walnut bears North 46.3 feet in the fence row; thence North 6 degrees - 06 minutes - 30 seconds East 1210.67 feet to the center line of the public road and passing an iron pin at 1179.97 feet; thence on the said center line of public road the following courses, North 79 degrees - 04 minutes - 45 seconds West 145.52 feet to a point; thence South 81 degrees - 34 minutes - 30 seconds West 206.16 feet to a spike; thence South 71 degrees - 21 minutes West 243.40 feet to a spike; thence South 59 degrees - 08 minutes West 662.66 feet to an iron pin, a power pole on the south side said road is 42.25 feet distant, and a house power pole on the north side of said road is 26.50 feet distant; thence South 58 degrees - 24 minutes West 350.01

E. J. Frey Page 2

feet to an iron pin set in the west line of said half quarter section, a 28" Twin White Oak bears North 16 degrees East 38.2 feet and a 14" twin Wild Cherry bears North 37 degrees East 72.5 feet; thence on said west line of the half quarter section, South 5 degrees - 47 minutes - 30 seconds West 1045.94 feet to the place of beginning, containing 47.7060 Acres, more or less, but subject to the rights of the public road and electric utility company.

This description prepared from survey by Albert Seabright April 4-19, 1967.

NOTE TO ATTORNEY -

I do not have the name of the Electric Company.

Laurel 14 Scale K. WOLTZ 5.12 Acres PLAT OF 5.12 Acres in the N.W. 14 of Section 14, T. 12, R.18, Laurel. Township, Hocking Surveyed by: County - Ohio W.R. Horton Approved - Mathematically Hocking County Engineer's Office

Date 8-13-79 Reg. Sur. 5465

DESCRIPTION OF A 5.12 AGRE PARGEL OF LAND SITUATED IN THE HORTHWAST QUARTER OF SACTION 14, TOWNSHIP 12, RANGE 18, LAUREL TOWNSHIP, HOCKING COUNTY, ONIO AND BRING MORE ACCURATELY DESCRIBED AS FOLIOUS:

DEGINNING AT AN INON PIN IN THE NORTHWEST CORNER OF SECTION 14; THANCE SCOTE 89°59'-30" EAST A DISTANCE OF 67.18 FEWT TO AN IRON PIN; THANCE SOUTH 0°01' EAST A DISTANCE OF 275.00FEET TO AN IRON PIN THE TRUE PLACE OF DEGINNING; THENCE SOUTH 45°19' EAST A DISTANCE OF 724.13 FEET TO A SPIKE; IN THE CENTERLINE OF WILDCAT ROAD. THENCE SOUTH 53°25' WEST A DISTANCE OF 200.00FEET TO A SPIKE; THENCE SOUTH 53°25' WEST A DISTANCE OF 328.72 FENT TO A SPIKE; IN THE INTERSECTION OF WILDCAT ROAD. AND COUNTY ROAD 4; THENCE WITH THE GENTERLINE OF GOUNTY ROAD 4 THE FOLLOWING (3) COURSES AND DISTANCES:

- (1) NORTH 63-14 WEST A DISTANCE OF 189.73 FEET TO A SPIKE,
- (2) NORTH 63°56 WEST A DISTANCE OF 27.67 FART TO A SPIKE,
- (3) NORTH 36°40' WAST A DISTANCE OF 43'-85 FEET TO A SPIKE; THENCE NORTH 0°01' WEST A DISTANCE OF 756.79 FEET TO AN IRON PIN THE TRUE PLACE OF BEGINNING AND CONTAINING 5.12ACRES OF LAND SUBJECT TO ALL BASEMENTS AND RICHT-OF-WAYS OF RECORD.

A SURVEY OF THE ABOVE WAS MADE IN JULY 1979 BY W.R. MORTON REGISTERED SURVEYOR 5465.

Approved - Mathematically
Hocking County Engineer's Office
By Date 8-13-79

BEING PART OF A 22.99 ACRE TRACT, O.R. 132, PG.792, & D.V. 215, PG.594 IN THE EAST HALF OF THE NORTHEAST QUARTER OF SECTION 14, T12, R18, LAUREL TWP., HOCKING CO., STATE OF OHIO

MOST NORTHERLY

1.84 ACRE TRACT

FOR

1.000 AC

CORNER OF A

BEGINNING

REFERENCE

DANNY &
AMELIA
CALHOUN
OR 144 - 388
1.84 AC.

240

BASIS OF BEARINGS: MAY 1980 SURVEY BY J.A. MATHIAS OF A 9.46 ACRE TRACT, D.V. 191, PG. 885

INFORMATION USED FOR THIS SURVEY WAS TAKEN FROM TAX MAPS, TOPO MAPS, DEEDS, AND EXISTING MONUMENTATION FOUND.

Approved Mathematically Hocking County Engineer's Office

BY 1 W3 DATE 1-14-02

CONDITION W. APPROVAL/ IRANSFER Not to be used as separate building site or transferred as an independent parcel in the future without Planning Commission and/or Health Department approval

RALPH COKONOUGHER 215-594, OR/32-792 22.99 AC.

~ LEGEND~

0 = 5/8" REBAR FOUND

- 1 5/8 REBAR SET WY PLAS ID CAP
- O P.K. NAIL FOUND
- · P.K. NAIL SET

PLAT SHOWING SURVEY OF A 1.000 ACRE TRACT FOR DANNY AND AMELIA CALHOUN

CURTIS & SHARON HAYWOOD OR 85 - 485 47.71 AC.

Tomes L'apright date: 12 20 01

SCALE IN FEET

MAMES R. CARTWRIGHT
OHIO REGISTERED SURVEYOR #7486

REAL ESTATE DESCRIPTION

FROM: Ralph Cokonougher

TO: Danny and Amelia Calhoun

The following real estate situated in the County of Hocking in State of Ohio and in the Township of Laurel and being bounded and described as follows:

Being part of a 22.99 acre tract, O.R. 132, page 792, and D.V. 215, page 594 in the East half of the Northeast quarter of Section 14, T12, R18, Congress Lands, and being more particularly described as follows;

Beginning for reference at a 5/8" rebar marking the most Northerly corner of a 1.84 acre tract, O.R, 144, page 388;

Thence South 31 degrees 22 minutes 06 seconds East 241.32 feet to a 5/8" rebar set with plastic I.D. cap, said rebar marking the principal place of beginning of the tract herein to be described;

Thence continuing South 31 degrees 22 minutes 06 seconds East 209.43 feet to a P.K. nail set in the centerline of County Road 4, passing a 5/8" rebar found at 172.43 feet;

Thence North 59 degrees 08 minutes 00 seconds East 208.00 feet in the centerline of said County Road 4 to a P.K. nail set;

Thence North 31 degrees 22 minutes 06 seconds West 209.43 feet leaving the centerline of said County Road 4 to a 5/8" rebar set with plastic I.D. cap, passing a 5/8" rebar set with plastic I.D. cap at 37.00 feet;

Thence South 59 degrees 08 minutes 00 seconds West 208.00 feet to the principal place of beginning, containing 1.000 acres.

Basis of bearings: May 1980 survey by J.A. Mathias of a 9.46 acre tract. D.V. 191, page 885.

This description was prepared from an actual survey performed by James R.

Cartwright, Ohio Registered Surveyor #7486.

Approved - Mathematically Hocking County Engineer's Office

BY / WB DATE 1-14-02

CONDITIONAL APPROVAL/ TRANSFER Not to be used as separate building site or transferred as an independent parcel in the future without Planning Commission and/or Health Department approval

James R. Cartwright

Ohio Registered Surveyor #7486

seal

SSICING.

Description

Being a part of Section 14 and section 15 T12 R 18 (Lucrel) Hocking County

Ohio and bound as follows: beginning at an Iron pin (I.P) in quarter section line

65.0 ft east of the S.W corner of the M.W quarter of Section 14; thence M 9°36'W

237.21 ft. to an I.P.; thence M 37°29'W 827.28 ft. to an I.P.; thence M 81°39 W. 522.36 ft. to
a point in road, passing an I.P. at 479.76 ft.; thence with the center line of road the following

H 15°44' E 327.96 ft; thence M 50°54' E 504.2 ft.; thence M 77°51' E 148.86 ft.; thence

H 51° 26 E 358.50 ft.; thence S 65°27' E 105.33 ft.; thence S 20°07' E 261.70 ft.;

Thence S 61°46 E 92.75 ft.; thence M 84°14' E 340.40 ft. to an I.P.; thence West

road, \$ 0°12' E 1560.54 ft. to a stone in quarter Section line; thence west 474.95 ft. to the place of beginning, containing, 36.76 ac - there being apresent

#38 ac in sec 14 and 18.38 ac in sec 15

That OF SORVEY

IN SEC 14 4 SEC 15 LAUREL

10 KING COUNTY O

for Two Corr Rockbridge RII

South 1 = 200 Dumond, Sifford passoc.

March 1970

THIS PAGE LEFT BLANK

INTENTIONALLY

THIS PAGE LEFT BLANK

INTENTIONALLY

Scale 1"= 200 PLAT OF 5.20 Acres, 1.59 Acres in the NW. 14 of Section 14, Approved - Mathematically Hocking County Engineer's Office and 3.61 Aores in the N.E. 14 of Section 15, T12, R18, TO BE TRANSFERRAL until Approved Laurel Townskips, Hocking: as 15 By Flauning CommissiON County - Ohio SUBDIVISION REGULATIONS WAIVED Surveyed by: DATES -30-80 W.R. Horton reg. Sur. 5165 May 1979

DESCRIPTION OF A 5.20 AGRA FARCEL OF LAND SITEATAD IN THE NORTHWAST QUARTER OF SECTION 14 AND THE NORTHEAST QUARTER OF SECTION 15, TOWNSHIP 12, RAGE 18, LAUREL TOWNSHIP, ECCKING COURTY, CHIC AND BEING MORE ACCURATELY DESCRIBED AS FOLLOWS:

BEGINNING AT AN ITON FIN IN THE NORTHEAST CORNER OF SECTION 15; THENCH NORTH 89-59-30'

EAST A DISTANCE OF 67.18 FEET TO AN IRON FIN; THENCE SOUTH 0-01 EAST A DISTANCE OF 1031.79 FEET TO

A SPIKE IN THE CENTERLINE OF COUNTY ROAD 4; THENCE WITH THE CENTERLINE OF SAID ROAD THE FOLLOW
ING (6) COURSES AND DISTANCES:

- (1) NORTH 26-39 WEST A DISTANCE OF 51.72 FEET TO A SPIKE,
- (2) NORTH 20-29 WEST A DISTANCE OF 172.07 FRET TO A SPIKE,
- (3) NCATH 43-32 WEST A DISTANCE OF 66.87 FEET TO A SPIKE,
- (4) SCETH 89-29 WEST A DISTANCE OF 69.70 FRET TO A SPIKE,
- (5) SOUTH 62-36 WEST A DISTANCE OF 51.72 FEET TO A SPIKE,
- (6) SCUTH 45-45 WEST A DISTANCE OF 43.80 FRET TO A SPIKE,; THENCE NORTH 0-36 LAST A DISTANCE OF 828.70 FRET TO AN IRON PIN; THENCE NORTH 89-21 EAST A DISTANCE OF 200.32 FRET TO AN IRON PIN THE TREE FLACE OF BEGINNING AND CONTAINING 5.20 ACRES OF LAND WITH 1.59 BEING IN SECTION 14 AND 3.61 ACRES BEING IN SECTION 15 SUBJECT TO ALL EASEMENTS AND RIGHT-CF-WAYS OF RECORD.

A SURVEY OF THE ABOVE WAS MADE IN MAY 1979 BY W.R. HORTON REGISTERED SURVEYOR 5465.

Approved - Mathematically **

Hocking County Engineer's Office

By Arm FN Date 6-8-79

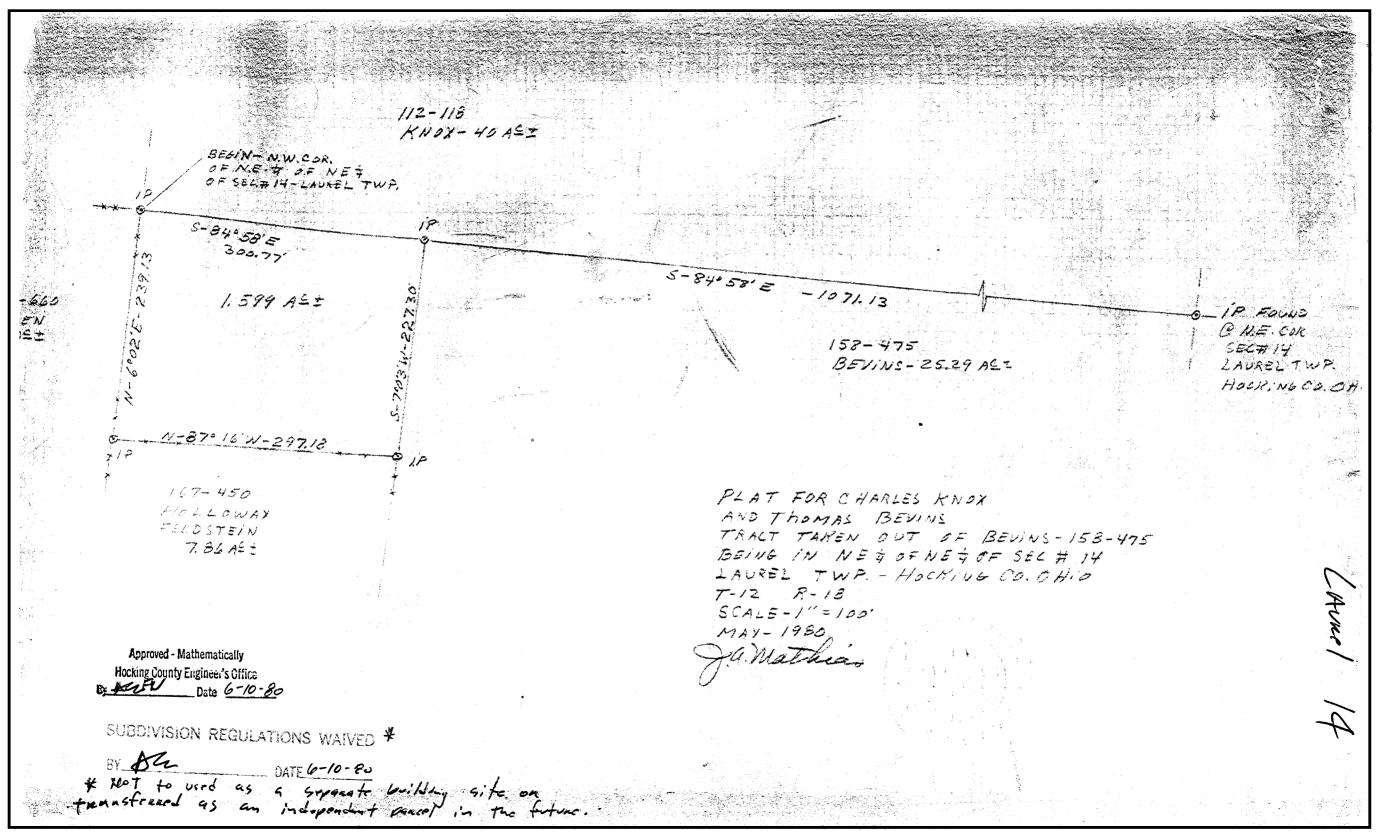
** Not to Be Transferred

until approved By Planning

(ourmission,

SUBDIVISION REGULATIONS WAIVED

BY DATES-30-80



Survey for Thomas Bevins to be conveyed to Charles Knox.

Being a part of the Northeast Querter of the Northeast Quarter of Section 14, Township 12, Range 18, Laurel Township, Hocking County, Ohio as Recorded in Record of Deeds, Recorders Office Book 158, Page 475 and described as follows: Beginning at the Northwest Corner of the Northeast Quarter of the Northeast Quarter of said Section 14, Township 12, Range 18, thence with the said Section line South 84 degrees 58 minutes East 300.77 feet to an tron pim; thence leaving said Section line, South 7 degrees 03 minutes West, 227.30 feet to an iron pin; thence North 87 degrees 16 minutes West 297.18 feet to an iron pin; thence North 6 degrees 02 minutes East 239.13 feet to the place of beginning, containing 1.599 Acres more or less.

Survey supervised by

McCThur A.Mathias, Surveyor State of Ohio 8-3259.

Surveyed in May, 1980.

Approved - Mathematically Hocking County Engineer's Office By ASC FW Date 6-10-80

SUBDIVISION REGULATIONS WAIVED

BY ACC DATE 6-10-90

K Not to Be used as a granate building aits on transference as an independent passed in the future

LAURES

ALBERT W. SEABRIGHT, P.E. 104 NORTH STREET Witness to IP. LOGAN, OHIO 43138 16 Quaking Ash 199.30 E 20,25 Approx. Parallel to Witness to IP 8"White Oak \$ 62.50 E. 22,0 6" Maple 582°30'W 24.85 North Section Line 2 5" Poplar 530°W 12.5 10" Maple South 17.5" N87º16'W 296.97 12" Leaning Wild Cherry 99º30' W 9' 1098.76 Pt.E% NEVa Section 14 Laural Twp T-12M, P 18W. 7.8639ac.± Donated, June 1982, by ALBERT W. SEABRIGHT, P.E., P.S. COUNTY ENGINEER 1949 - 1964 N 7º 02:48"E 1100.00 Approx Parallel to Ea st Section Line West Line East Half Section Line N,, ZZ; ZO:95 COUNTY ENGINEER'S OFFICE Witness to IP Power Pole SouthWest 42.25' House Power Pole Horth West 26.50' Route County Road PLAT to ACCOMPANY DEED DESCRIPTION. Witness to IP 28" White Oak HIG-E 38.2" PAUL MATTHAES TRACT
FOR LAPPEN & LILLEY, ATTORNEYS AT LAW. 14 Twin Wild Cherry N37° E72.5' Set iron pins at corners, Survey Dec 12-15 1966 for Starr Paul Matthaes Tract, Vol109pg 290 Apr 4 196L (in error, in accordance with Vol 108 pg 348, Hocking County Plat shows Bearing & Distance for each side, part of which are not cited in either Deed Description. Pt E1/2 NE1/4 Laurel Twp., T12N., R18W., Hocking County Ohio scale 1 = 200' Survey by A.W. Seabright P.E Apr 23-25/917

File 311-851

LAUREL

Approximately Porullallo Il North Line Seel 4

With lir. Witto I.P. N87º16W296,77 51.1 16" Quaking Ash N 90 30 1 20,25 8" white Oak 562° 50' 22.0' 50/2°.30 W 24.85 1.240ff. 6" Maple 10" Maple South 19.5' 12" Leaning Whild Cherry 5" Poplar 3 30°W 12.5' 1.09 1,09 NO234 Schematic Sketch Suryey Gac Tract of Land. East & NE 1/4 Sec 14 Laurel Tup 56.02:-22 10 219 Hocking County Ohio As recorded 401108 pg 348 For Paul Mallhaes , O 266 Original Pins Not Found. set 4 Iron Pins Skitch shows Hombered Sur and distance to Property Lines House P.P 26.50 61 12,25 Wit to IP. 28" White Oak N 16 % 38.2 Donated, June 1982, by 11" Twin Hild Cherry ALBERT W. SEABHIGHT, P.E., P.C. COUNTY ENGINEER 1949 - 1964 N37E72.5

ALBERT W. SEABRIGHT, P.E. 104 NORTH STREET LOGAN. ONIO 43118

Deed Description for Paul matthaes Vol. 109/290 Pt. E_2^1 NE $_4^1$ Section 14, Laurel Twp., Tl2N, Rl8W, Hocking County, Ohio repared from survey Dec. 12-15, 1966, setting iron pins according to Vol. 109/290

Being the Grantor's tract of land, situate the East half of the Northeast Quarter of Section 14, Laurel Township, T12N, R18W, Hocking County and State of Ohio, and recorded in Vol. 109, Page 290 (in error) reference Vol. 108, Page 348, both volumes Hocking County Deed Record, and now further described from survey of Dec. 12-15, 1966, as:

Beginning at the intersection of the West line of said East half of the Northeast Quarter and the center line of Starr Route, County Road #4, and also marked by an iron pin from which a 28-inch White Oak bears North 16 degrees East 38.2 feet, and a 14-inch twin Wild Cherry bears North 37 degrees East 72.5 feet; thence with the long chord of the said road center line, North 58 degrees - 24 minutes East 350.01 feet to an iron pin, a power pole to the southwest is 42.5 feet distant and a house power pole to the northwest is 26.5 feet distant; thence leaving said center line and on a line parallel to the east line of said Section 14, North 7 degrees - 02 minutes -48 seconds East 1100.00 feet to a point and passing an iron pin at 1098.76 feet, a 16-inch Quaking Ash bears North 9 degrees - 30 minutes East 20.25 feet, a 6-inch Maple bears South 82 degrees - 30 minutes West 24.85 feet, and a 5inch Poplar bears South 30 degrees West 12.5 feet; thence on a line approximately parallel with the north line of said Section 14, North 87 degrees - 16 minutes West 296.97 feet to a point on said west line of the East half of the Northeast Quarter; thence South 6 degrees - 02 minutes - 22 seconds West 1296.35 feet to the place of beginning and passing an iron pin at 1.24 feet, an 8-inch White Oak bears South 62 degrees - 50 minutes East 22.0 feet, a 10inch Maple bears South 17.5 feet and a 12-inch leaning Wild Cherry bears South 9 degrees - 30 minutes West 9.0 feet, and containing 7.8639 acres, more or less

This deed description was prepared by Albert W. Seabright, P.E. from survey made by him Dec. 12-15, 1966.



GEORGE F. SEYMOUR & ASSOCIATES Engineering, Surveying & Mapping Service Logan, Ohio 43138

Phone: 614/385-4349

BEING A PART OF THE
WEST HALF OF THE NORTHEAST
QUARTER OF SEC. 14
TIRN, RISW, LAUREL TWR
HOCKING CO.

E, WASKAWIC 6.526 Ac. D. WILLDERMUTH = FENCE POST J. BARTON EAST-WEST HALF SECTION LINE 222.5 N84° 58'W - SOUTHEAST CORNER

B. BURKEY

- SOUTHEAST CORNER OF THE WEST HALF OF THE MORTHEAST QUARTER OF SEC. 14, TIRN, RIBW

APPROVED
HOCKING COUNTY ENGINEER'S OFFICE
DATE 2222

SURVEYED BY

110

REGISTERED SURVEYOR NO 65

Description of Survey for Carl Fouch

Being a part of the west half of the Northeast Quarter of Section 14, T12N, R18W, Laurel Township, Hocking County, State of Ohio, and more particularly described as follows:

Beginning at an iron pin set on the southeast corner of the west half of the Northeast Quarter of Section 14, said iron pin being referenced by an 8" Pig Nut Hickory which bears North 64° 45' East 23.65 feet and a 20" Ash which bears North 19° East 47.8 feet;

Thence with the east-west half section line North 84° 58° West a distance of 222.5 feet to a corner post being the southeast corner of a 5.94 acre tract as recorded in Deed Book 152 at page 307, Hocking County Recorder's Office;

Thence with the east line of said tract North 10° 02' West a distance of 769.00 feet to a point in the center of County Road 4;

Thence with the center of said county road North 55° 41° 55" East a distance of 479.01 feet to a point on the east line of the west half of said Northeast Quarter:

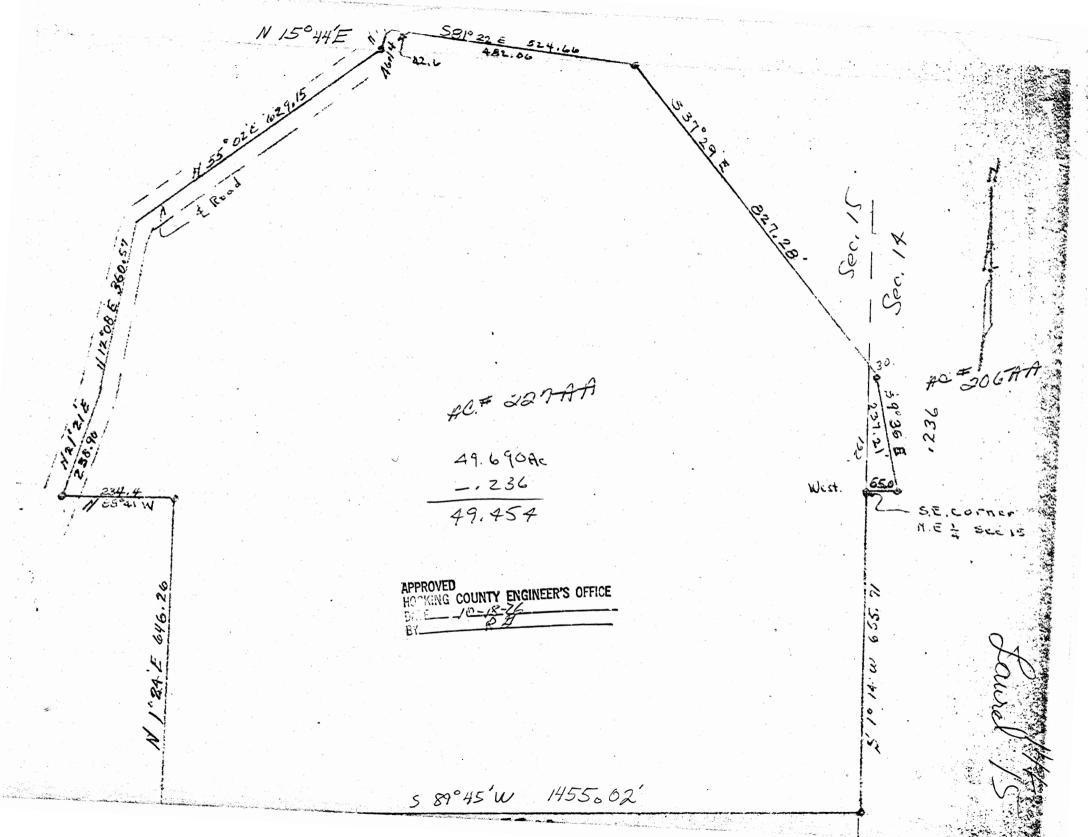
Thence with said east line South 2° 11° 35" West a distance of 1047.47 feet to the place of beginning, containing 6.526 acres, more or less, subject to all legal highways and easements of record.

The above described tract was surveyed by George F. Seymour, Ohio Registered Surveyor No. 6044, April 5, 1977.

APPROVED

HOCKING COUNTY ENGINEER'S OFFICE

Phone: 614/385-4349



and State of Ohio Grantee s , the receipt whereor is nereny

acknowledged, do

hereby grant, bargain, sell and convey to the said

RONALD C. McCRADY and VIRGINIA R. McCRADY, Grantee 3.

> heirs and assigns forever, the their

Tollowing Real Estate situated in the County of Hocking

in the State of

Ohio

and in the Township

and bounded and described as follows:

Being a part of Sections 14 and 15, Township 12, Range 18, (Laurel) Hocking County, Ohio and bounded as follows: beginning at an iron pin in the S. E. Corner of the N. E. Quarter of Section 15; thence South 1 degree 14 minutes West 655.71 feet to an iron pin; thence South 89 degrees 45 minutes West 1455.02 feet to an iron pin; thence North 1 degree 24 minutes East 646.26 feet to an iron pin; thence North 88 degrees 41 minutes West 234.4 feet to an iron pin in road; thence with road North 21 degrees 21 minutes East 238.90 feet; thence North 12 degrees 08 minutes East 360.57 feet; thence North 55 degrees 02 minutes East 629.15 feet to an iron pin; thence North 15 degrees 44 minutes East 46.14 feet to an iron pin; thence leaving the road and passing an iron pin at 42.6 feet, South 81 degrees 22 minutes East 524.66 feet to an iron pin; thence South 37 degrees 29 minutes East 827.28 feet to an iron pin; thence South 9 degrees 36 minutes East 237.21 feet to an iron pin in quarter section line; thence West 65.00 feet to the place of beginning, containing 49.69 acres. with 2524Ac, in Set 4/4 + 44,6258 Ac, in Set 4/5 The above description was prepared by Dumond and Sifford, Lancaster, Ohio,

who platted said premises for prior Grantors March, 1970.

EXCEPTING THEREFROM the following: Being a part of the Northeast Quarter of Section 15, T12N, R18N, Laurel Township, Hocking County, State of Ohio, and more particularly described as follows:

Beginning, for reference, at the southeast corner of the Northeast Quarter of Section 15, T12N, R18W; thence East a distance of 65.00 feet to an iron pin; thence North 9 degrees 36 minutes West a distance of 237.21 feet to an iron pin; thence North 37 degrees 29 minutes West a distance of 827.28 feet to an iron pin, said iron pin being the principal place of beginning of the tract herein described; thence South 50 degrees 42 minutes 06 seconds West a distance of 719.63 feet to an iron pin; thence North 41 degrees 29 minutes 00 seconds West a distance of 389.46 feet to an iron pin set in the center of County Road 4; thence along said county road North 55 degrees 02 minutes East a distance of 346.13 feet to a point; thence continuing along said centerline North 15 degrees 44 minutes East a distance of 46.14 feet to

a point; thence leaving the center of said county road South 81 degrees 22 minutes East, passing through an iron pin at 45.34 feet, going a total distance of 524.66 feet to the principal place of beginning, containing 4.8118 acres, more or less, subject to all legal highways and easements of record.

The above described tract was surveyed by George F. Seymour, Registered Surveyor No. 6044, October 26, 1976.

Said premises are subject to an oil and gas lease to The Ohio Fuel Gas Company recorded in Volume 56, Page 75, Records of Leases, Hocking County, Ohio. Since the Grantees herein have, by this deed, acquired all the minerals and mineral rights in, on and under said premises except the right of said, The Ohio Fuel Gas Company, its successors and assigns, said Grantees are entitled to all benefits, rentals and royalty accruing to the property owner by reason of said lease.

Subject to easement dated May 25, 1971 and recorded in Volume 134, Page 584, Records of Deeds, Hocking County, Ohio.

LAURER 14 SEEDE A PART OF THE WIZ OF THE SWIM 4,0 AC OF SEE. 14, LAUREL TUP, T-124, Q-18W, HOCKERS CO. 60.60 LC 02/40 NOTE COULD BEARDING DES BASES ON THE WEST LITTE OF SEC. IN AS BUILDING 10°05 30°E. Q ED. WATTS ... MW COE. 5.00Ac. YEACT, 0.8,130,56,323 4 O.R. W. 92, 96, 231 16 05. 5. whe. Hower, 6 02. Nov. 195, 18. 1811 AS1.AB 200°00°09) 225,40 4.000 Acres (St. 0= 0.2. VUL. 03 92,86,231 € 0 02, VOL. 95, 56. 365 36. 811) H (1.8519 Ac., (2.1ABI Ac., 0 0.2.402.95, 0.2. 42.92, PG. B11) PE. 231) 927 DAPLITA A77, 33 N.O.LE , 4857 (Seemin 1 = No.) 3 6.000 Acres 0 = 90 x 30 2100 Particol Warent B = To x - 5 stare Paul Cotton. (St. 0= 0.R. vol.92. ij SET) WITH CAP PE. 231, & OR. W. ·W à 95, 56,811) Ó 3 (3.1281 Ac., (2.8519 Ac. 08. 402.95 02. VOL. 92. 56.811) 96.231) / 5-547° 29' 15"W 43.24 553°20'13"W 218.28 TIED NEWSONE VOL. 201, RE. 48 56.59 AN" W REFERENCE: 183.49 COUNTY TAX DIATS 560°23 55"W 123.98 DENTY OF REPUBL DEST. CAS WITE) SW COZ 5.00 Ac. YEACT ..pproved - Mathematically Hocking County Engineer's Office 0.2. 42, 86. 231 WATEN DATE 6-1600 PLAT STETANED FROM SIRVEY INC For 4:00 AC THAT CONDITIONAL APPROVAL/ AG. 22, 1996, BY: TRANSFER Not to be used as

CONDITIONAL APPROVAL/ TRANSFER Not to be used as separate building site or transferred as an independent parcel in the future without Planning Commission and/or Health Department approval

0150 PECTALED 3 RECORDS 6803

COISTER

DESCRIPTION OF 4.000 AC. TRACT

Being a part of tracts of land last transferred in Vol. 92, Pg. 231, and Vol. 95, Pg. 811, Hocking Co. Official Records, situated in the W 1/2 of the SW 1/4 of Sec. 14, Laurel Twp., T-12N, R-18W, Hocking Co., Ohio, and being more particularly described as follows:

Beginning at an iron pin previously set on the NW corner of the 5.000 Ac. tract described in O.R. Vol. 92, Pg. 231;

Thence, with the north line of said 5.000 Ac. tract and an extension thereof, N 90 degrees 00' 00" E, passing an iron pin previously set at 225.40 ft., going a total distance of 481.48 ft. to an iron pin previously set on the NE corner of the 5.000 Ac. tract described in O.R. Vol. 95, Pg. 811;

Thence, with the east line of said tract, S 0 degrees 00' 00" E a distance of 365.03 ft. to an iron pin set;

Thence, with a new line, N 89 degrees 37' 10" W a distance of 477.38 ft. to an iron pin set on the west line of the previously cited tract described in O.R. Vol. 92, Pg. 231;

Thence, with the west line of said tract, N 0 degrees 39' 08" W a distance of 361.88 ft. to the place of beginning, containing 4.000 acres, more or less, and being subject to the right-of-way of Twp. Rd. No. 232 and all valid easements.

Cited bearings are based on the west line of Sec. 14 as running N 0 degrees 05' 30" E.

All iron pins described as being set or previously set are 5/8" X 30" with an attached plastic identification cap.

The above description is the result of an actual survey made by Michael P. Berry, Ohio Registered Surveyor No. 6803, on August 22, 1996.

Approved - Mathematically **¥** Hocking County Engineer's Office

BY RFN DATE 6-1600

Michael P. Berry

#6803

CONDITIONAL APPROVAL/
TRANSFER Not to be used as separate building site or transferred as an independent parcel in the future without Planning Commission and/or Health Department approval

DESCRIPTION OF 6.000 AC. TRACT

Being a part of tracts of land last transferred in Vol. 92, Pg. 231, and Vol. 95, Pg. 811, Hocking Co. Official Records, situated in the W 1/2 of the SW 1/4 of Sec. 14, Laurel Twp., T-12N, R-18W, Hocking Co., Ohio, and being more particularly described as follows:

Beginning at a point in the center of Twp. Rd. No. 232, said point being the SW corner of the 5.000 Ac. tract described in O.R. Vol. 92, Pg. 231;

Thence, with the west line of said 5.000 Ac. tract, N 0 degrees 39' 08" W, passing an iron pin previously set at 23.00 ft., going a total distance of 701.57 ft. to an iron pin set;

Thence, with a new line, S 89 degrees 37' 10" E a distance of 477.38 ft. to an iron pin set on the east line of the 5.000 Ac. tract described in O.R. Vol. 95, Pg. 811;

Thence, with said east line, S 0 degrees 00' 00" E, passing an iron pin previously set at 354.62 ft., going a total distance of 377.62 ft. to a point in the center of Twp. Rd. No. 232;

Thence with the center of said Twp. road the following four (4) courses:

- 1) S 47 degrees 29' 15" W a distance of 43.81 ft. to a point;
- 2) S 53 degrees 28' 13" W a distance of 218.28 ft. to a point;
- 3) S 56 degrees 59' 44" W a distance of 183.49 ft. to a point;
- 4) S 60 degrees 23' 56" W a distance of 123.98 ft. to the place of beginning, containing 6.000 acres, more or less, and being subject to the right-of-way of Twp. Rd. No. 232 and all valid easements.

Cited bearings are based on the west line of Sec. 14 as running N 0 degrees 05' 30" E.

All iron pins described as being set or previously set are 5/8" X 30" with an attached plastic identification cap.

The above description is the result of an actual survey made by Michael P. Berry, Ohio Registered Surveyor No. 6803, on August 22, 1996.

..pproved - Mathematically \(\varphi\)
Hocking County Engineer's Office

TY FN DATE 6-16-00

FOR TRUCT CHECK

CONDITIONAL APPROVAL/
TRANSFER Not to be used as separate building site or transferred as an independent parcel in the future without Planning Commission and/or Health Department approval

Michael P. Berry

#6803

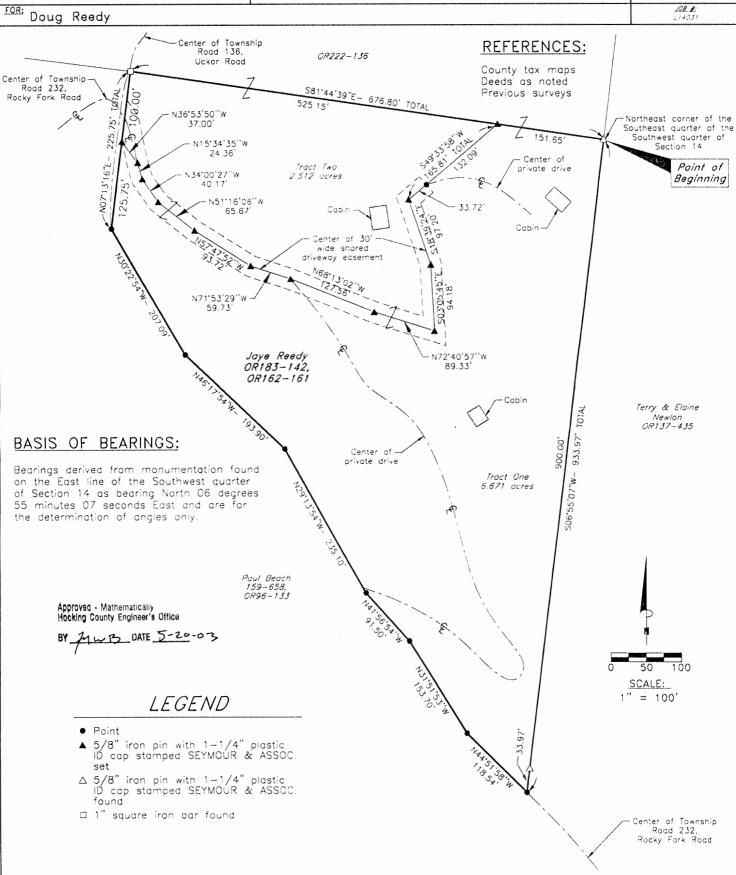
Seymour & Associates 830 West Hunter Street Logan, Ohio 43138 740-385-4349 FAX: 740-385-5954 SURVEYING ENCINEERING email: seysurv@ohiohills.com

PLAT OF SURVEY

Situated in the East half of the Southwest quarter of Section 14, T-12-N, R-18-W, Laurel Township, Hocking County, Ohio



DATE: CRAWN BY JOB #



I HEREBY CERTIFY THAT THIS PLAT WAS PREPARED FROM AN ACTUAL FIELD SURVEY OF THE PREMISES IN APRIL OF 2003 AND FROM EXISTING PUBLIC RECORDS AND THAT SAID PLAT CORRECTLY SHOWS THE LIMITS OF THE PARCEL TO BE CONVEYED.

THIS CENTIFICATION WAS MADE BY ME ON THIS 15 DAY OF MAY, 2003.

GEORGE F. SEYM Summer SEYMOUR

OHIO PROFESSIONAL SURVEYOR NO. 6044

©2003 SEYMOUR & ASSOCIATES

EXHIBIT "A" TRACT II- 2.512 ACRES

Being a part of a tract of land that is now or formerly in the name of Jaye Reedy, as recorded in Official Record 183 at page 142 and Official Record 162 at page 161, Hocking County Recorder's Office, said tract being situated in the East half of the Southwest quarter of Section 14, T12N, R18W, Laurel Township, Hocking County, State of Ohio, and being more particularly described as follows:

Beginning at a 5/8" X 30" iron pin with a plastic identification cap set on the Grantor's North line, from which a 5/8" X 30" iron pin with a plastic identification cap stamped "Seymour & Associates" found on the Northeast corner of the Southeast quarter of the Southwest quarter of Section 14 bears, South 81 degrees 44 minutes 39 seconds East a distance of 151.65 feet;

Thence leaving the Grantor's North line, South 49 degrees 33 minutes 38 seconds West, passing through a point being the beginning of a 30.00 foot wide, shared driveway easement at 132.09 feet, going a total distance of 165.81 feet to a 5/8" X 30" iron pin with a plastic identification cap set in the center of said easement:

Thence along the center of said driveway easement, the following ten courses:

- 1. South 18 degrees 39 minutes 24 seconds East a distance of 97.20 feet to a 5/8" X 30" iron pin with a plastic identification cap set;
- 2. South 03 degrees 05 minutes 45 seconds East a distance of 94.18 feet to a 5/8" X 30" iron pin with a plastic identification cap set;
- 3. North 72 degrees 40 minutes 57 seconds West a distance of 89.33 feet to a 5/8" X 30" iron pin with a plastic identification cap set;
- 4. North 68 degrees 13 minutes 02 seconds West a distance of 127.56 feet to a 5/8" X 30" iron pin with a plastic identification cap set;
- 5. North 71 degrees 53 minutes 29 seconds West a distance of 59.73 feet to a 5/8" X 30" iron pin with a plastic identification cap set;
- North 57 degrees 47 minutes 52 seconds West a distance of 93.72 feet to a 5/8" X 30" iron pin with a plastic identification cap set;
- North 51 degrees 16 minutes 06 seconds West a distance of 65.67 feet to a 5/8" X 30" iron pin with a plastic identification cap set;
- North 34 degrees 00 minutes 27 seconds West a distance of 40.17 feet to a 5/8" X 30" iron pin with a plastic identification cap set;
- North 15 degrees 34 minutes 35 seconds West a distance of 24.36 feet to a 5/8" X 30" iron pin with a plastic identification cap set, and;
- 10. North 36 degrees 53 minutes 50 seconds West a distance of 37.00 feet to a 5/8" X 30" iron pin with a plastic identification cap set within the right-of-way of Rocky Fork Road (Township Road 232) and the Grantor's West line;

Thence along the right-of-way of Township Road 232, and the Grantor's West line, North 07 degrees 13 minutes 16 seconds East a distance of 100.00 feet to a 1" square iron bar found on the Grantor's North corner and within the right-of-way of Uckor Road (Township Road 136);

Thence leaving the center of said road, and along the Grantor's North line, South 81 degrees 44 minutes 39 seconds East a distance of 525.16 feet to the point of beginning containing 2.512 acres, more or less, and subject to the right-of-way of Rocky Fork Road (Township Road 232), Uckor Road (Township Road 136) and all easements of record.

All 5/8" X 30" iron pins with plastic identification caps set are stamped "Seymour & Associates".

The bearings used in the above described tract were derived from monumentation found on the East line of the Southwest quarter of Section 14 as bearing, North 06 degrees 55 minutes 07 seconds East and are for the determination of angles only.

The above described tract was surveyed by George F. Seymour, Ohio Professional Surveyor No. 6044, in April of 2003.

GEORGE F. SEYMOUR
S-6044

GEORGE F. SEYMOUR
S-6044

Date

EXHIBIT "A" TRACT I – 6.671 ACRES

Being a part of a tract of land that is now or formerly in the name of Jaye Reedy, as recorded in Official Record 183 at page 142 and Official Record 162 at page 161, Hocking County Recorder's Office, said tract being situated in the East half of the Southwest quarter of Section 14, T12N, R18W, Laurel Township, Hocking County, State of Ohio, and being more particularly described as follows:

Beginning at a 5/8" X 30" iron pin with a plastic identification cap stamped "Seymour & Associates" found on the Northeast corner of the Southeast quarter of the Southwest quarter of Section 14, T12N, R18W;

Thence along the Grantor's East line, and the East line of the Southeast quarter of the Southwest quarter, South 06 degrees 55 minutes 07 seconds West, passing through a 5/8" X 30" iron pin with a plastic identification cap stamped "Seymour & Associates" found at 900.00 feet, going a total distance of 933.97 feet to a point in the center of Rocky Fork Road (Township Road 232);

Thence along the center of Township Road 232, the following seven courses:

- 1. North 44 degrees 51 minutes 58 seconds West a distance of 118.54 feet to a point;
- 2. North 31 degrees 51 minutes 53 seconds West a distance of 153.70 feet to a point;
- 3. North 41 degrees 56 minutes 54 seconds West a distance of 91.50 feet to a point;
- 4. North 29 degrees 13 minutes 54 seconds West a distance of 235.10 feet to a point;
- 5. North 46 degrees 17 minutes 54 seconds West a distance of 193.90 feet to a point;
- 6. North 30 degrees 22 minutes 54 seconds West a distance of 207.09 feet to a point, and;
- 7. North 07 degrees 13 minutes 16 seconds East a distance of 125.75 feet to a 5/8" X 30" iron pin with a plastic identification cap set and within the right-of-way of Rocky Fork Road (Township Road 232);

Thence leaving the right-of-way of said road, South 36 degrees 53 minutes 50 seconds East a distance of 37.00 feet to a 5/8" X 30" iron pin with a plastic identification cap set in the center of a 30.00 foot wide, shared driveway easement;

Thence along the center of said driveway easement, the following ten courses:

- 1. South 15 degrees 34 minutes 35 seconds East a distance of 24.36 feet to a 5/8" X 30" iron pin with a plastic identification cap set;
- 2. South 34 degrees 00 minutes 27 seconds East a distance of 40.17 feet to a 5/8" X 30" iron pin with a plastic identification cap set;
- 3. South 51 degrees 16 minutes 06 seconds East a distance of 65.67 feet to a 5/8" X 30" iron pin with a plastic identification cap set;
- 4. South 57 degrees 47 minutes 52 seconds East a distance of 93.72 feet to a 5/8" X 30" iron pin with a plastic identification cap set;
- 5. South 71 degrees 53 minutes 29 seconds East a distance of 59.73 feet to a 5/8" X 30" iron pin with a plastic identification cap set;
- 6. South 68 degrees 13 minutes 02 seconds East a distance of 127.56 feet to a 5/8" X 30" iron pin with a plastic identification cap set;
- 7. South 72 degrees 40 minutes 57 seconds East a distance of 89.33 feet to a 5/8" X 30" iron pin with a plastic identification cap set;
- 8. North 03 degrees 05 minutes 45 seconds West a distance of 94.18 feet to a 5/8" X 30" iron pin with a plastic identification cap set;
- 9. North 18 degrees 39 minutes 24 seconds West a distance of 97.20 feet to a 5/8" X 30" iron pin with a plastic identification cap set, and;
- 10. North 49 degrees 33 minutes 58 seconds East, passing through a point being the termination of said driveway easement at 33.72 feet, going a total distance of 165.81 feet to a 5/8" X 30" iron pin with a plastic identification cap set on the Grantor's North line;

EXHIBIT "A" TRACT I – 6.671 ACRES (Con't)

Thence along the Grantor's North line, South 81 degrees 44 minutes 39 seconds East a distance of 151.65 feet to the point of beginning containing 6.671 acres, more or less, and subject to the rightof-way of Rocky Fork Road (Township Road 232) and all easements of record.

All 5/8" X 30" iron pins with plastic identification caps set are stamped "Seymour & Associates".

The bearings used in the above described tract were derived from monumentation found on the East line of the Southwest quarter of Section 14 as bearing, North 06 degrees 55 minutes 07 seconds East and are for the determination of angles only.

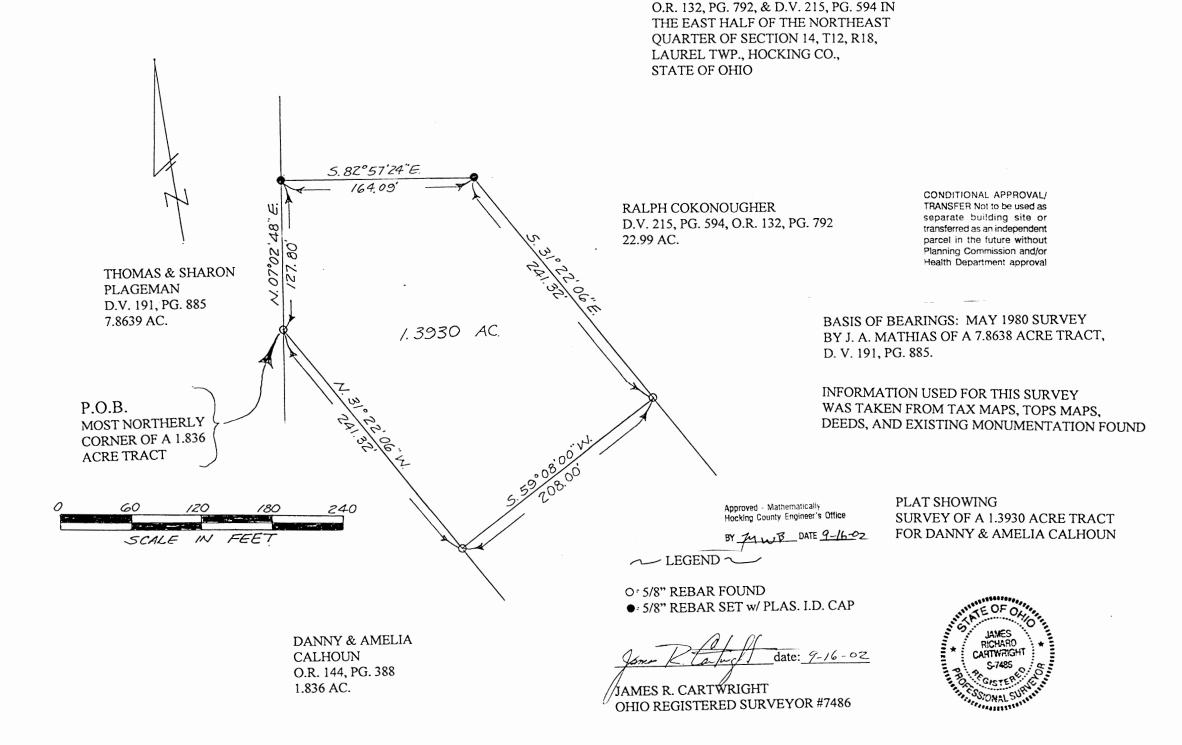
The above described tract was surveyed by George F. Seymour, Ohio Professional Surveyor No. 6044, in April of 2003.

SEYMOUR

George F. Seymour, P.S. 6044

Approved - Mathematically Hocking County Engineer's Office

WB DATE 5-2003



BEING PART OF A 22.99 ACRE TRACT,

REAL ESTATE DESCRIPTION

FROM: Ralph Cokonougher

TO: Danny and Amelia Calhoun

The following real estate situated in the County of Hocking in State of Ohio and in the Township of Laurel and being bounded and described as follows:

Being part of a 22.99 acre tract, O.R. 132, page 792, and D.V. 215, page 594 in the East half of the Northeast quarter of Section 14, T12, R18, Congress Lands, and being more particularly described as follows;

Beginning at a 5/8" rebar found, said rebar marking the most Northerly corner of a 1.836 acre tract, O.R. 144, page 388, said rebar marking the principal place of beginning of the tract herein to be described;

Thence North 07 degrees 02 minutes 48 seconds East 127.80 feet to a 5/8" rebar set with plastic I.D. cap;

Thence South 82 degrees 57 minutes 24 seconds East 164.09 feet to a 5/8" rebar set with plastic I.D. cap;

Thence South 31 degrees 22 minutes 06 seconds East 241.32 feet to a 5/8" rebar found;

Thence South 59 degrees 08 minutes 00 seconds West 208.00 feet to a 5/8" rebar found;

Thence North 31 degrees 22 minutes 06 seconds West 241.32 feet to the principal place of beginning, containing 1.3929 acres.

Basis of bearings: May 1980 survey by J.A. Mathias of a 7.8639 acre tract D.V. 191, page 885.

This description was prepared from an actual survey performed by James R. Cartwright, Ohio Registered Surveyor #7486, on 9-16-02.

Approved - Mathematically Hocking County Engineer's Office

BY 71 WB DATE 9-16

CONDITIONAL APPROVAL/ TRANSFER Not to be used as separate building site or transferred as an independent parcel in the future without Planning Commission and/or Health Department approval

_date: 9-16.02

R. Cartwright

Ohio Registered Surveyor #7486

Laurel 14

N.W. C. .600.1A Iron Ironin 5 890 59" 30" E 589°59'30"E 1378.63' 400.00 5.47 Acres Wild Cat Scale 1=100

> PLAT OF 5.47 Acres in the N.W. 14 of Section 14, T.12, R. 18, Laurel Township, Hocking County - Ohio

SUBDIVISION REGULATIONS WAIVED

merting

Surveyed by: N. R. Horton Reg. Sur. 5465 Vuly 1979

Approved - Mathematically
Horking County Engineer's Office

BY 10-79

Date 8-10-79

DESCRIPTION OF A 5.47 AGRE PARCEL OF LAND SITUATED IN THE MORTHWEST QUARTER OF SECTION 14;
TOWNSRIP 12; RANGE 18; LAWREL TOWNSRIP; MOCKING COUNTY, ONIO AND BEING MORE ACCURATELY DESCRIBED
AS FOLLOWS:

BECINNING AT AN IRON PIN IN THE NORTHWEST CORNER OF SECTION 14; THENCE SOUTH 89°-59°-30"EAST

A DISTANCE OF 1378.63 FEET TO MAN IRON PIN THE TRUE PLACE OF BECINNING; THENCE CONTRINING SOUTH 89°59°-90"EAST A DISTANCE OF 400.00 FEET TO AN IRON PIN; THENCE SOUTH 8°-49" WEST A DISTANCE OF 668.87

FEET TO A SPIKE IN THE CENTERLINE OF WILDGAT ROAD; THENCE WITH SAID ROAD THE FOLLOWING (3)

COURSES AND DISTANCES:

- (1) NORTH 71°-44' WEST A DISTANCE OF 112.07 FEET TO A SPIKE,
- (2) NORTH 74-10 WAST A DISTANCE OF 135.00 FEET TO A SPIKE,
- (3) NORTH 72-33 WAST A DISTANCE OF 142.79 FMET TO A SPIKE; THENCE NORTH 7-49 EAST A DISTANCE OF 551.36 FEET TO AN IRON PIN THE TRUE PLACE OF BEGINNING AND CONTAINING 5.47 ACRES OF LAND SUBJECT TO ALL BASEMENTS: AND RICHT-OF-WAYS OF RECORD.

A STRYEY OF THE ABOVE WAS MADE IN JULY 1979 BY W.R. MORTON RECISTERED STRYEYOR 5465.

Approved - Mathematically
Horking County Engineer's Office
By Llasse Date 8-10-79

5.62 Acres in the N.W. 14 of Section 14, T. 12, R.18, Laurel Township, Hocking County - Ohio

Approved - Mathematically

Hocking County Engineer's Office

By Para 16-5-79

SUBDIVISION REGULATIONS WAIVED

Surveyed by: W. R. Horton reg. Sur. 5-165 May 1919 DESCRIPTION OF A 5.62 ACRE PARCEL OF LAND SITUATED IN THE NORTHWEST QUARTER OF SECTION :
TOWNSHIP 12, RANGE 18, LAUREL TOWNSHIP, HOCKING COUNTY, GHIC AND BEING MORE ACCURATELY DESCRIB:
AS FOLLOWS:

BEGINNING AT A POINT IN THE NORTHWEST CORNER OF THE NORTHWEST QUARTER OF SECTION 44. THENCE SOUTH 89-59-30" EAST A DISTANCE OF 1778.63 FROM TO AN TRON PIN THE TRUE PLACE OF BEGINNIN THENCE CONTINUING SOUTH 89-59-30" EAST A DISTANCE OF 300.11 FROM TO AN IRON PIN; THENCE SOUTH 0-EAST A DISTANCE OF 641.96 FROM TO A SPIKE IN THE CENTERLINE OF WILDOAT HOLLOW ROAD; THENCE STITH THE CENTERLINE OF WILDOAT HOLLOW ROAD; THENCE

- (1) SOUTH 65-13 WEST A DISTANCE OF 61.58 FEET TO A SPIKE,
- (2) SOUTH 71-34 WEST A DISTANCE OF 70.26 FEET W A SPIRE,
- (3) SCUTH 76-02 MEST A DISTANCE OF 62.76 FEET TO A SPIKE,
- (4) SOUTH 82-36 WAST A DISTANCE OF 40.23 FEET TO A SPIRE,
- (5) NORTH 85-47 WEST A DISTANCE OF 44.64 FEET TO A SPIKE,
- (6) MORTH 72-17 WEST A DISTANCE OF 48.43 FEET TO A SPIKE,
- (7) NORTH 71-44 WEST A DISTANCE OF 100.00 FEET TO A SPIKE; THENCE NORTH 8-49 EAST A DISTANCE F 668.87 FRET TO AN IRON PIN THE TRUE PLACE OF BEGINNING AND CONTAINING 5.62 ACRES OF LAND SUFFICIT TO ALL PASSMENTS AND RIGHT-OF-WAYS OF RECURD.

A SURVEY OF THE ABOVE WAS MADE IN MAY 1979 BY W.R. HURTON REGISTERED SURVEYOR 5465.

Approved - Mathematically
Hocking County Engineer's Office
By 1114/14 Date 6-5-19

MISION REGULATIONS WAIVED

DATE 6-19-19

Laure 3 14 SEC. LINE Scale 1"=100" 5.4 / Acres M. WOLTZ 5 53° 38'W wild Cat Rd. PLAT OF 5.41 Acres in the N.W. 14 of Section 14, T.12, R.18, Laurel Township, Hocking County - Ohio Surveyed by: W.R. Horton Approved - Mathematically Reg. Sur. 5465 ocking County Engineer's Office

Date 8-13-79

TOWNSHIP 12, RANGE 18; LAUREL TOWNSHIP, MOCKING COUNTY, ONIO AND BRING MORE ACCURATELY DESCRIBED AS POLICIES:

BEGINNING AT AN INON PIN IN THE MONTHWEST CORNER OF SECTION 14; THANGE SOUTH 89259230" EAST A DISTANCE OF THE TO AN INON PIN THE TRUE PLACE OF BEGINNING; THE CONTRINING SOUTH 89259230" EAST A DISTANCE OF 532.25 FEBT TO A SPIKE IN THE CENTERLINE OF WILDGAT ROAD; THENCE WITH SAID RACD SOUTH 57207 WEST A DISTANCE OF 53.98 FEBT TO A SPIKE; THENCE SOUTH 53238 WEST A DISTANCE OF 197.53 FEET TO A SPIKE THENCE SOUTH 53238 WEST A DISTANCE OF 197.53 FEET TO A SPIKE THENCE HORTE 40224 WEST A DISTANCE OF BECINNING AND CONTAINING 5.45 AGRES OF LAND SUBJECT TO ALL HASEMENTS AND RIGHT-OF-WAYS OF RECORD.

A SURVEY OF THE ABOVE WAS MADE IN JULY 1979 BY W.R. FORTON REGISTERED SERVEYOR 5465.

Approved - Mathematically
Hocking County Engineer's Office
By Date 3-/3-/

Laurel 14 589° 69'30" # 5 47.18' Scale ron 1"= 100' twolf ? Acres K. WOLTZ PLAT OF 5.59 Acres in the N.W. 1/4 of Section 14, T12, R.18, Laurel Township, Hocking County, Ohio W.T.J Cat Rd Approved - Mathematically locking County Engineer's Office Jurveyed by: W. R. Horton A Walshing S Reg. Sur. 5-165 dely 1979

DESCRIPTION OF A 5.59 ACRE PARCEL OF LAND SITUATED IN THE NORTHWEST QUARTER OF SECTION 14,
TOWNSHIP 12, RANCE 18, LAUREL TOWNSHIP, HOCKING COUNTY, ONTO AND BEING MORE ACCURATELY DESCRIBED
AS FOLLOWS:

Decinning at an iron pin in the northwest corner of emetion 14; thence south 89^2-59^2-30 as a distance of 67.18 feet to an iron pin the true place of beginning; thence contuining south 89^2-59^2-30 hast a distance of 175.00 feet to an iron pin; thence south 40^2-24 hast a distance of 335.08 feet to a spike in wildcat road; thence with said road south 53^2-36 west a distance of 250.00 feet to a spike; thence north 45^2-19 wast a distance of 724.13 feet to an iron pin; thence north 6^2-19 wast a distance of 724.13 feet to an iron pin; thence north 6^2-19 wast a distance of 724.13 feet to an iron pin; thence north 6^2-19 wast a distance of 724.13 feet to an iron pin; thence north 6^2-19 wast a distance of 325.00 feet to an iron pin the true place of decinning and containing 5.59 agree of land subject to all massements and right-of-ways of regord.

A SURVEY OF THE ABOVE WAS MADE IN JULY 1979 BY W.R. MONTON REGISTERED SURVEYOR 5465.

Approved - Mathematically
Hocking County Engineer's Office
By Party Date 8-13-29

Laurel 14 AC OK. 5.29 Acres Scale PLAT OF 12/00 5.29 Acres in the N.W. 14 of Section 14, T.12, R.18, Laurel Township, Hocking County - Ohio Surveyed by: W. R. Horton Reg. Sun 5465 Approved - Mathematically Hocking County Engineer's Office

DESCRIPTION OF A 5.29 AGRE PARCEL OF LAND SITUATED IN THE NORTHWEST QUARTER OF SECTION 14, TOWNSHIP 12, RANGE 18, LAUREL TOWNSHIP, HOCKING COUNTY, ONIO AND BRING MORE ACCURATELY DESCRIBED AS FOLLOWS.

BEGINNING AT AN IRON PIN IN THE NORTHWEST CORNER OF SECTION 14; THENCE SOUTH 89-59-30" HAST
A DISTANCE OF 778.63 FEET TO AN IRON PIN THE TRUE PLACE OF BEGINNING; THENCE CONTUINING SOUTH

89-59-30" HAST A DISTANCE OF 600.00 FEET TO AN IRON PIN; THENCE SOUTH 7-49" WEST A DISTANCE OF

551.38 FEET TO A SPIKE IN THE CENTERLINE OF WILDGAT ROAD; THENCE WITH SAID ROAD THE FOLLOWING

(4) COURSES AND DISTANCES:

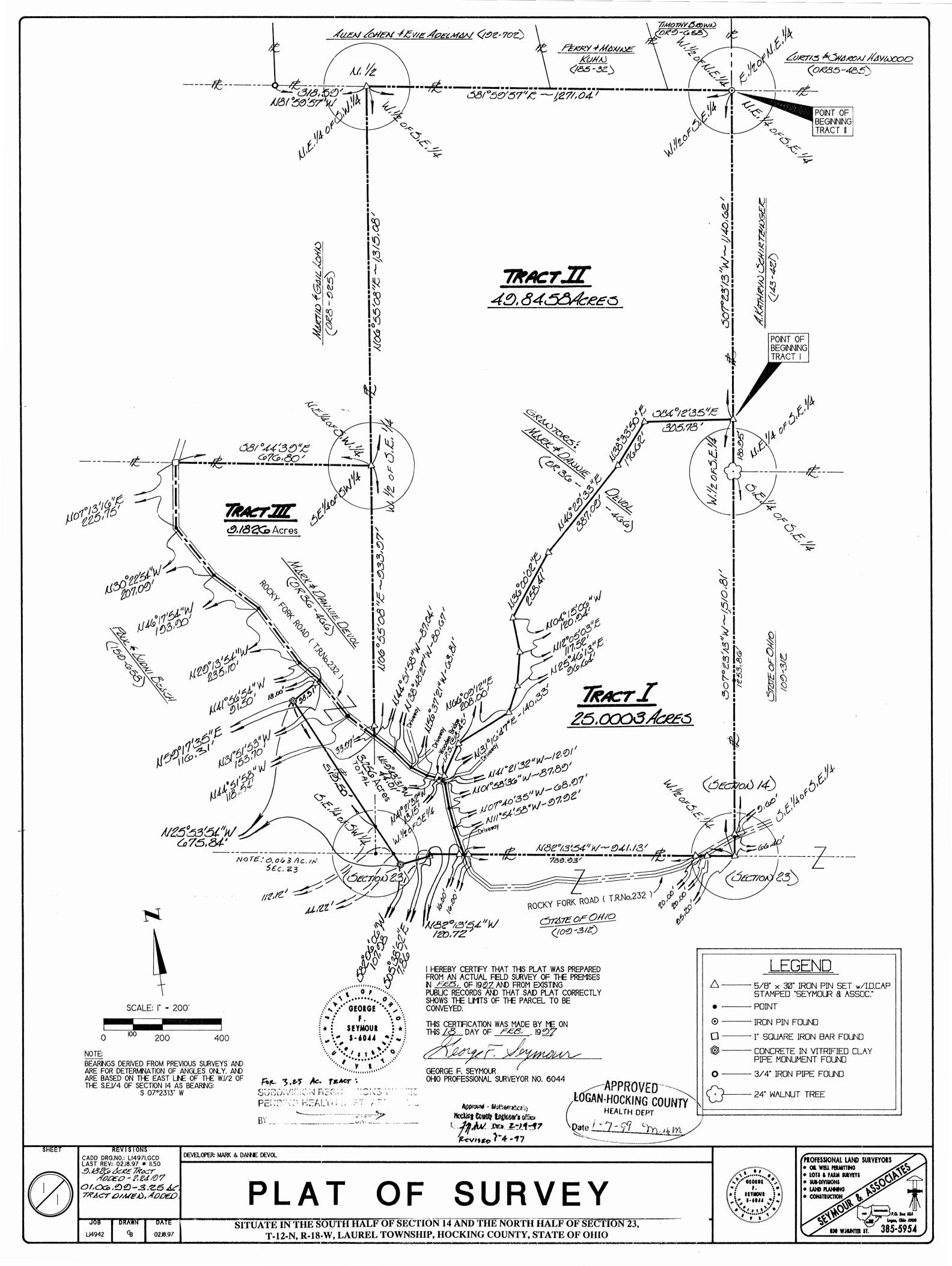
- (1) NORTH 72°-33' WEST A DISTANCE OF 200.00 FEBT TO A SPIKE,
- (2) NORTH 76-07 WEST A DISTANCE OF 42.71 FEWT TO A SPIKE,
- (3) SOUTH 67-55 WEST A DISTANCE OF 43.73 FRET TO A SPIKE,
- (4) SOUTH 73°-39 WEST A DISTANCE OF 41.63 PERT TO A SPIKE; THENCE NORTH 23-08 WEST A DISTANCE OF 532.28 FRET TO AN IRON PIN THE THUE PLACE OF BEGINNING AND CONTAINING 5.29 AGRES OF LAND SUBJE TO ALL HAS EMENTS AND RIGHT-OF-WAYS OF REGORD.

A SURVEY OF THE ABOVE WAS HADE IN JULY 1979 BY W.R. MORTON REGISTERED SURVEYOR 5465.

Approved - Mathematically

Hocking County Engineer's Office

By Massi Date 8-10-79



Being a part of the tract of land that is now or formerly in the name of Mark and Dannie Devol as recorded in Official Record 36 at page 466, Hocking County Recorder's Office, said tract being part of the south half of Section 14 and part of the north half of Section 23, T12N, R18W, Laurel Township, Hocking County, State of Ohio, and being more particularly described as follows:

Beginning at a point in the center of Township Road 232, the south line of the west half of the southeast quarter of Section 14 and the grantor's south line from which a 5/8" X 30" iron pin with a plastic identification cap set on the southeast corner of the west half of the southeast quarter of said section bears South 82 degrees 13 minutes 54 seconds East a distance of 941.13 feet;

Thence leaving the center of said road and along the south line of the west half of the southeast quarter and the grantor's south line, North 82 degrees 13 minutes 54 seconds West, passing through a 5/8" X 30" iron pin with a plastic identification cap set at 16.00 feet, going a total distance of 120.72 feet to a 5/8" X 30" iron pin with a plastic identification cap set;

Thence leaving the south line of the west half of the southeast quarter and continuing along the grantor's line the following four courses:

- 1. South 05 degrees 38 minutes 52 seconds East a distance of 7.86 feet to a 5/8" X 30" iron pin with a plastic identification cap set;
- 2. South 82 degrees 06 minutes 06 seconds West a distance of 107.98 feet to concrete in vitrified clay pipe monument found;
- 3. North 25 degrees 53 minutes 54 seconds West, crossing into Section 14 at 44.22 feet, going a total distance of 675.84 feet to concrete in vitrified clay pipe monument found, and;
- 4. North 59 degrees 17 minutes 35 seconds East, passing through a 5/8" X 30" iron pin with a plastic identification cap set at 98.31 feet, going a total distance of 116.31 feet to a point in the center of Township Road 232;

Thence with a new line along the center of said road the following nine courses:

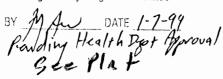
- 1. South 31 degrees 51 minutes 53 seconds East a distance of 153.70 feet to a point;
- 2. South 44 degrees 51 minutes 58 seconds East distance of 205.58 feet to a point;
- 3. South 38 degrees 48 minutes 27 seconds East a distance of 80.67 feet to a point;
- 4. South 56 degrees 37 minutes 21 seconds East a distance of 63.81 feet to a point;
- 5. South 69 degrees 43 minutes 31 seconds East a distance of 44.01 feet to a point;
- 6. South 41 degrees 21 minutes 32 seconds East a distance of 26.06 feet to a point;
- 7. South 01 degree 58 minutes 36 seconds East a distance of 87.89 feet to a point;
- 8. South 07 degrees 40 minutes 35 seconds East a distance of 68.97 feet to a point, and;
- 9. South 11 degrees 54 minutes 58 seconds East a distance of 97.92 feet to the point of beginning, containing 0.063 acre in Section 23 and 3.193 acres in Section 14, for a total of 3.256 acres, more or less, and subject to the right-of-way of Township Road 232 and all easements of record.

All 5/8" X 30" iron pins with plastic identification caps set are stamped "Seymour & Associates".

The bearings used in the above described tract were based on the east line of the west half of the southeast quarter of Section 14 as bearing South 07 degrees 23'minutes 13 seconds West and are for the determination of angles only.

The above described tract was surveyed by George F. Seymour, Ohio Professional Surveyor No. 6044, in February of 1997.

Approved - Mathematically Hocking County Engineer's Office





Being a part of the tract of land that is now or formerly in the name of Mark and Dannie Devol as recorded in Official Record 36 at page 466, Hocking County Recorder's Office, said tract being part of the east half of the southwest quarter of Section 14, T12N, R18W, Laurel Township, Hocking County, State of Ohio, and being more particularly described as follows:

Beginning at a 5/8" X 30" iron pin with a plastic identification cap set on the northeast corner of the southeast quarter of the southwest quarter of Section 14 and a corner to the grantor;

Thence with a new line along the east line of the southeast quarter of the southwest quarter, South 06 degrees 55 minutes 08 seconds West, passing through a 5/8" X 30" iron pin with a plastic identification cap set at 900.00 feet, going a total distance of 933.97 feet to a point in the center of Township Road 232;

Thence along the center of said road the following seven courses:

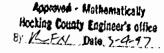
- 1. North 44 degrees 51 minutes 58 seconds West a distance of 118.54 feet to a point;
- 2. North 31 degrees 51 minutes 53 seconds West a distance of 153.70 feet to a point;
- 3. North 41 degrees 56 minutes 54 seconds West a distance of 91.50 feet to a point;
- 4. North 29 degrees 13 minutes 54 seconds West a distance of 235.10 feet to a point;
- 5. North 46 degrees 17 minutes 54 seconds West a distance of 193.90 feet to a point;
- 6. North 30 degrees 22 minutes 54 seconds West a distance of 207.09 feet to a point, and;
- of 207.09 feet to a point, and;
 7. North 07 degrees 13 minutes 16 seconds East a distance of 225.75 feet to a 1" square iron bar found on the north line of the southeast quarter of the southwest quarter;

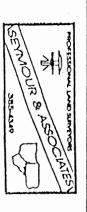
Thence leaving the center of said road and along the north line of the southeast quarter of the southwest quarter, South 81 degrees 44 minutes 39 seconds East a distance of 676.80 feet to the place of beginning, containing 9.1826 acres, more or less, and subject to the right of way of Township Road 232 and all easements of record.

All 5/8" X 30" iron pins with plastic identification caps set are stamped "Seymour & Associates".

The bearings used in the above described tract were based on east line of the west half of the southeast quarter of Section 14 as bearing South 07 degrees 23 minutes 13 seconds West and are for the determination of angles only.

The above described tract was surveyed by George F. Seymour, Ohio Professional Surveyor No. 6044, in February of 1997.





Being a part of the tract of land that is now or formerly in the name of Mark and Dannie Devol as recorded in Official Record 36 at page 466, Hocking County Recorder's Office, said tract being part of the west half of the southeast quarter of Section 14, T12N, R18W, Laurel Township, Hocking County, State of Ohio, and being more particularly described as follows:

Beginning at an iron pin found on the northeast corner of the west half of the southeast quarter of Section 14 and the grantor's northeast corner;

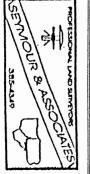
Thence along the east line of the west half of the southeast quarter and the grantor's east line, South 07 degrees 23 minutes 13 seconds West a distance of 1140.62 feet to a 5/8" X 30" iron pin with a plastic identification cap set;

Thence leaving the east line of the west half of the southeast quarter and the grantor's east line and with a new line through the grantor's land the following nine courses:

- 1. North 84 degrees 12 minutes 35 seconds West a distance of 305.78 feet to a 5/8" X 30" iron pin with a plastic identification cap set;
- 2. South 38 degrees 33 minutes 50 seconds West a distance of 176.62 feet to a 5/8" X 30" iron pin with a plastic identification cap set;
- 3. South 46 degrees 29 minutes 33 seconds West a distance of 387.09 feet to a 5/8" X 30" iron pin with a plastic identification cap set;
- 4. South 36 degrees 00 minutes 02 seconds West a distance of 258.41 feet to a 5/8" X 30" iron pin with a plastic identification cap set;
- 5. South 04 degrees 15 minutes 06 seconds East a distance of 120.94 feet to a 5/8" X 30" iron pin with a plastic identification cap set;
- 6. South 12 degrees 05 minutes 03 seconds West a distance of 117.52 feet to a 5/8" X 30" iron pin with a plastic identification cap set;
- 7. South 25 degrees 46 minutes 13 seconds West a distance of 96.64 feet to a 5/8" X 30" iron pin with a plastic identification cap set;
- 8. South 66 degrees 09 minutes 12 seconds West a distance of 208.00 feet to a 5/8" X 30" iron pin with a plastic identification cap set, and;
- identification cap set, and;
 9. South 31 degrees 16 minutes 47 seconds West, passing through a 5/8" X 30" iron pin with a plastic identification cap set at 121.88 feet, going a total distance of 140.33 feet to a point in the center of Township Road 232;

Thence continuing with a new line along the center of said road the following five courses:

- 1. North 41 degrees 21 minutes 32 seconds West a distance of 13.15 feet to a point in the center of a wooden bridge;
- 2. North 69 degrees 43 minutes 31 seconds West a distance of 44.01 feet to a point;
- 3. North 56 degrees 37 minutes 21 seconds West a distance of 63.81 feet to a point;
- 4. North 38 degrees 48 minutes 27 seconds West a distance of 80.67 feet to a point, and;
- 5. North 44 degrees 51 minutes 58 seconds West a distance of 87.04 feet to a point on the west line of the west half of the southeast quarter;



[continued on page 2]

Thence leaving the center of said road and continuing with a new line through the grantor's land and along the west line of the west half of the southeast quarter, North 06 degrees 55 minutes 08 seconds East, passing through a 5/8" X 30" iron pin with a plastic identification cap set at 33.97 feet, going a total distance of 933.97 feet to a 5/8" X 30" iron pin with a plastic identification cap set on a corner to the grantor;

Thence continuing along the west line of the west half of the southeast quarter and along the grantor's westerly line, North 06 degrees 55 minutes 08 seconds East a distance of 1315.08 feet to a 5/8" X 30" iron pin with a plastic identification cap set on the northwest corner of the west half of the southeast quarter and the grantor's northwesterly corner;

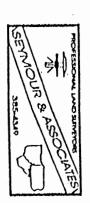
Thence along the grantor's north line and the north line of the west half of the southeast quarter, South 81 degrees 59 minutes 57 seconds East a distance of 1271.04 feet to the place of beginning, containing 49.8458 acres, more or less, and subject to the right of way of Township Road 232 and all easements of record.

All 5/8" X 30" iron pins with plastic identification caps set are stamped "Seymour & Associates".

The bearings used in the above described tract were based on east line of the west half of the southeast quarter of Section 14 as bearing South 07 degrees 23 minutes 13 seconds West and are for the determination of angles only.

The above described tract was surveyed by George F. Seymour, Ohio Professional Surveyor No. 6044, in February of 1997.

Hocking County Engineer's office By FAI Date 2-1947



Being a part of the tract of land that is now or formerly in the name of Mark and Dannie Devol as recorded in Official Record 36 at page 466, Hocking County Recorder's Office, said tract being part of the west half of the southeast quarter of Section 14, T12N, R18W, Laurel Township, Hocking County, State of Ohio, and being more particularly described as follows:

Beginning at a 5/8" X 30" iron pin with a plastic identification cap set on the east line of the west half of the southeast quarter of Section 14 and the grantor's east line from which an iron pin found on the northeast corner of the west half of the southeast quarter of said section bears, North 07 degrees 23 minutes 13 seconds West a distance of 1140.62 feet;

Thence along the east line of the west half of the southeast quarter and the grantor's east line, South 07 degrees 23 minutes 13 seconds West, passing through a 24" Walnut Tree on the northwest corner of the southeast quarter of the southeast quarter at 180.95 feet, passing through a 5/8" X 30" iron pin with a plastic identification cap set at 1434.81 feet and crossing the center of Township Road 232 at 1444.41 feet, going a total distance of 1510.81 feet to a 5/8" X 30" iron pin with a plastic identification cap set on the south line of Section 14 and the grantor's southeast corner;

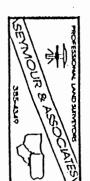
Thence along the south line of Section 14 and the grantor's south line, North 82 degrees 13 minutes 54 seconds West, passing through a 5/8" X 30" iron pin with a plastic identification cap set at 95.20 feet, crossing the centerline of Township Road 232 at 115.20 feet, and passing through 5/8" X 30" iron pins with plastic identification caps set at 135.20 feet and 925.13 feet, going a total distance of 941.13 feet to a point in the center of Township Road 232;

Thence leaving the south line of Section 14 and the grantor's south line and with a new line along the center of said road the following four courses:

- North 11 degrees 54 minutes 58 seconds West a distance of 97.92 feet to a point;
- 2. North 07 degrees 40 minutes 35 seconds West a distance of 68.97 feet to a point;
- 3. North 01 degree 58 minutes 36 seconds West a distance of 87.89 feet to a point, and;
- 4. North 41 degrees 21 minutes 32 seconds West a distance of 12.91 feet to a point;

Thence leaving the center of said road and continuing with a new line through the grantor's land the following nine courses:

1. North 31 degrees 16 minutes 47 seconds East, passing through a 5/8" X 30" iron pin with a plastic identification cap set at 18.45 feet, going a total distance of 140.33 feet to a 5/8" X 30" iron pin with a plastic identification cap set;



[continued on page 2]

2. North 66 degrees 09 minutes 12 seconds East a distance of 208.00 feet to a 5/8" X 30" iron pin with a plastic identification cap set;

3. North 25 degrees 46 minutes 13 seconds East a distance of 96.64 feet to a 5/8" X 30" iron pin with a plastic identification cap set;

4. North 12 degrees 05 minutes 03 seconds East a distance of 117.52 feet to a 5/8" X 30" iron pin with a plastic identification cap set;

5. North 04 degrees 15 minutes 06 seconds West a distance of 120.94 feet to a 5/8" X 30" iron pin with a plastic identification cap set;

6. North 36 degrees 00 minutes 02 seconds East a distance of 258.41 feet to a 5/8" X 30" iron pin with a plastic identification cap set;

7. North 46 degrees 29 minutes 33 seconds East a distance of 387.09 feet to a 5/8" X 30" iron pin with a plastic identification cap set;

8. North 38 degrees 33 minutes 50 seconds East a distance of 176.62 feet to a 5/8" X 30" iron pin with a plastic identification cap set, and;

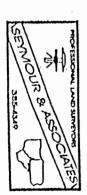
9. South 84 degrees 12 minutes 35 seconds East a distance of 305.78 feet to the place of beginning, containing 25.0003 acres, more or less, and subject to the right of way of Township Road 232 and all easements of record.

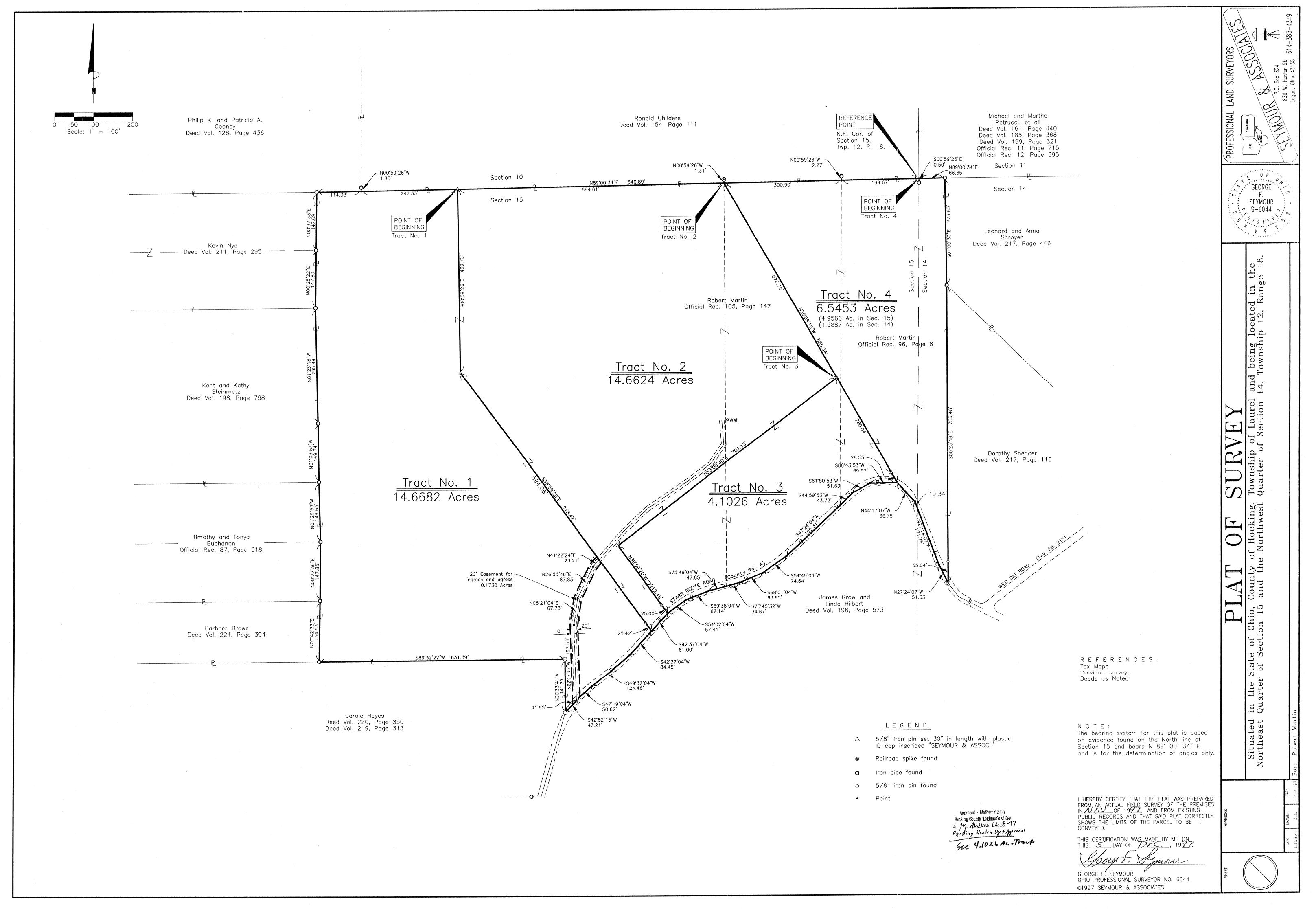
All 5/8" X 30" iron pins with plastic identification caps set are stamped "Seymour & Associates".

The bearings used in the above described tract were based on east line of the west half of the southeast quarter of Section 14 as bearing South 07 degrees 23 minutes 13 seconds West and are for the determination of angles only.

The above described tract was surveyed by George F. Seymour, Ohio Professional Surveyor No. 6044, in February of 1997.

Approved - Mathematically
Hocking County Engineer's office
Engineer's Office
Date 2 19-97





Being a part of the tract of land that is now or formerly in the name of Robert Martin as recorded in Official Record 105 at page 147, Hocking County Recorder's Office, said tract being part of the northeast quarter of Section 15, T12N, R18W, Laurel Township, Hocking County, State of Ohio and being more particularly described as follows:

Beginning at a point on the grantor's north line and the north line of Section 15 from which the northeast corner of said section bears North 89 degrees 00 minutes 34 seconds East a distance of 500.57 feet, said beginning point being referenced by an iron pipe found which bears North 00 degrees 59 minutes 26 seconds West a distance of 1.31 feet;

Thence leaving the north line of Section 15 and with a new line through the grantor's land the following three courses:

- 1. South 30 degrees 08 minutes 10 seconds East a distance of 576.75 feet to a 5/8" X 30" iron pin with a plastic identification cap set;
- 2. South 53 degrees 00 minutes 40 seconds West a distance of 701.13 feet to a 5/8" X 30" iron pin with a plastic identification cap set, and;
- 3. South 36 degrees 59 minutes 20 seconds East, passing through a 5/8" X 30" iron pin with a plastic identification cap set at 187.46 feet, going a total distance of 212.46 feet to a point within the right-of-way of County Road 4 and on the grantor's south line;

Thence within said right-of-way and the grantor's south line South 42 degrees 37 minutes 04 seconds West a distance of 61.00 feet to a point;

Thence leaving said right-of-way and with a new line through the grantor's land the following two courses:

- 1. North 36 degrees 59 minutes 20 seconds West, passing through a 5/8" X 30" iron pin with a plastic identification cap set at 25.42 feet, going a total distance of 818.47 feet to a 5/8" X 30" iron pin with a plastic identification cap set, and;
- 2. North 00 degrees 59 minutes 26 seconds West a distance of 469.70 feet to a 5/8" X 30" iron pin with a plastic identification cap set on the grantor's north line and the north line of Section 15;

Thence along the grantor's north line and the north line of Section 15, North 89 degrees 00 minutes 34 seconds East a distance of 684.61 feet to the place of beginning, containing 14.6624 acres, more or less, and subject to the right-of-way of County Road 4 and all easements of record.

Also included with the above described tract is a 20.0 foot wide easement for ingress and egress, the centerline being more particularly described as follows:

Beginning, for reference, at a 5/8" X 30" iron pin with a plastic identification cap set on the northwest corner of the above described tract;

Thence along the west line of said tract the following two courses:

- 1. South 00 degrees 59 minutes 26 seconds East a distance of 469.70 feet to a 5/8" X 30" iron pin with a plastic identification cap set, and;
- 2. South 36 degrees 59 minutes 20 seconds East a distance of 594.06 feet to a point being the principal place of beginning for the easement herein described;



[continued on page 2]

Thence leaving the west line of the above described tract and along the center of said easement the following four courses:

- 1. South 41 degrees 22 minutes 24 seconds West a distance of 23.21 feet to a point;
- 2. South 26 degrees 55 minutes 48 seconds West a distance of 87.83 feet to a point;
- 3. South 08 degrees 21 minutes 04 seconds West a distance of 67.78 feet to a point, and;
- 4. South 02 degrees 05 minutes 17 seconds East a distance of 197.56 feet to a point in the center of County Road 4 and the termination point of the easement.

All 5/8" X 30" iron pins with plastic identification caps set are stamped "Seymour & Associates".

The bearings used in the above described tract were based on the north line of Section 15 as bearing North 89 degrees 00 minutes 34 seconds East and are for the determination of angles only.

The above described tract was surveyed by George F. Seymour, Ohio Professional Surveyor No. 6044, in November of 1997.

Approved - Mathematically flocking County Engineer's office 1 MAW Date 12-8-47



Being a part of the tract of land that is now or formerly in the name of Robert Martin as recorded in Official Record 105 at page 147, Hocking County Recorder's Office, said tract being part of the northeast quarter of Section 15, T12N, R18W, Laurel Township, Hocking County, State of Ohio and being more particularly described as follows:

Beginning at a 5/8" X 30" iron pin with a plastic identification cap set on the grantor's north line and the north line of Section 15 from which the northeast corner of said section bears North 89 degrees 00 minutes 34 seconds East a distance of 1185.18 feet;

Thence leaving the north line of Section 15 and with a new line through the grantor's land the following two courses:

- 1. South 00 degrees 59 minutes 26 seconds East a distance of 469.70 feet to a 5/8" X 30" iron pin with a plastic identification cap set, and;
- 2. South 36 degrees 59 minutes 20 seconds East, passing through a 5/8" X 30" iron pin with a plastic identification cap set at 793.05 feet, going a total distance of 818.47 feet to a point within the right-of-way of County Road 4 and on the grantor's south line;

Thence within said right-of-way and the grantor's south line the following four courses:

- 1. South 42 degrees 37 minutes 04 seconds West a distance of 84.45 feet to a point;
- 2. South 49 degrees 37 minutes 04 seconds West a distance of 124.48 feet to a point;
- 3. South 47 degrees 19 minutes 04 seconds West a distance of 50.62 feet to a point, and;
- 4. South 42 degrees 52 minutes 15 seconds West a distance of 47.21 feet to a 5/8" iron pin found on a corner to the grantor;

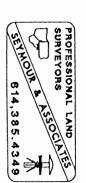
Thence leaving said right-of-way and continuing along the grantor's south line the following two courses:

- 1. North 00 degrees 33 minutes 41 seconds West a distance of 141.29 feet to a 5/8" iron pin found and;
- 2. South 89 degrees 32 minutes 22 seconds West a distance of 631.39 feet to an iron pipe found on the grantor's southwest corner;

Thence along the grantor's west line the following seven courses:

- 1. North 00 degrees 42 minutes 33 seconds East a distance of 154.53 feet to an iron pipe found;
- 2. North 00 degrees 22 minutes 39 seconds East a distance of 147.85 feet to an iron pipe found;
- 3. North 01 degrees 29 minutes 59 seconds West a distance of 149.63 feet to an iron pipe found:
- 4. North 01 degree 03 minutes 53 seconds West a distance of 149.74 feet to an iron pipe found:
- 5. North 01 degree 23 minutes 18 seconds West a distance of 295.49 feet to an iron pipe found;
- 6. North 00 degrees 28 minutes 22 seconds East a distance of 147.89 feet to an iron pipe found, and;
- 7. North 00 degrees 37 minutes 33 seconds East a distance of 147.69 feet to an iron pipe found on the grantor's northwest corner and the north line of Section 15;

Thence along the grantor's north line and the north line of Section 15, North 89 degrees 00 minutes 34 seconds East, passing an iron pipe found at 114.38 feet which bears North 00 degrees 59 minutes 26 seconds West a distance of 1.85 feet from the property line, going a total distance of 361.71 feet to the place of beginning, containing 14.6682 acres, more or less, and subject to the right-of-way of County Road 4 and all easements of record.



[Continued on page 2)

The above described tract is subject to a 20.0 foot wide easement for ingress and egress, the center line being more particularly described as follows:

Beginning at a point within the right-of-way of County Road 4 and on the south line of the above described tract from which a 5/8" iron pin found on the most southerly corner of said tract bears South 42 degrees 52 minutes 15 seconds West a distance of 41.95 feet;

Thence leaving said road and the south line of said tract and along the center of said easement the following four courses:

- 1. North 02 degrees 05 minutes 17 seconds West a distance of 197.56 feet to a point;
- 2. North 08 degrees 21 minutes 04 seconds East a distance of 67.78 feet to a point;
- 3. North 26 degrees 55 minutes 48 seconds East a distance of 87.83 feet to a point, and;
- 4. North 41 degrees 22 minutes 24 seconds East a distance of 23.21 feet to a point being on the easterly line of the above described tract and the termination of said easement, containing 0.1730 acre, more or less.

All 5/8" X 30" iron pins with plastic identification caps set are stamped "Seymour & Associates".

The bearings used in the above described tract were based on the north line of Section 15 as bearing North 89 degrees 00 minutes 34 seconds East and are for the determination of angles only.

The above described tract was surveyed by George F. Seymour, Ohio Professional Surveyor No. 6044, in November of 1997.

Hocking County Engineer's utilize

b. MacLeuse 12-8-97



Being a part of the tract of land that is now or formerly in the name of Robert Martin as recorded in Official Record 105 at page 147 and Official Record 96 at page 8, Hocking County Recorder's Office, said tract being part of the northeast quarter of Section 15, T12N, R18W, Laurel Township, Hocking County, State of Ohio and being more particularly described as follows:

Beginning, for reference, at the northeast corner of Section15, said beginning corner being reference by an iron pipe found which bears South 00 degrees 59 minutes 26 seconds East a distance of 0.50 feet;

Thence along the north line of Section 15, South 89 degrees 00 minutes 34 seconds West a distance of 500.57 feet to a point, said point being reference by a 5/8" iron pin found which bears North 00 degrees 59 minutes 26 seconds West a distance of 1.31 feet;

Thence leaving the north line of Section 15, South 30 degrees 08 minutes 10 seconds East a distance of 576.75 feet to a 5/8" X 30" iron pin with a plastic identification cap set and the principal place of beginning for the tract herein described;

Thence with a new line through the grantor's land, South 30 degrees 08 minutes 10 seconds East, passing through a 5/8" X 30" iron pin with a plastic identification cap set at 280.04 feet, going a total distance of 308.59 feet to a point within the right-of-way of County Road 4 and the grantor's south line;

Thence within said right-of-way and the grantor's south line the following ten courses:

- 1. South 88 degrees 43 minutes 53 seconds West a distance of 69.57 feet to a point;
- 2. South 61 degrees 50 minutes 53 seconds West a distance of 51.63 feet to a point;
- 3. South 44 degrees 59 minutes 53 seconds West a distance of 43.72 feet to a point;
- 4. South 47 degrees 24 minutes 04 seconds West a distance of 185.31 feet to a point;
- 5. South 54 degrees 49 minutes 04 seconds West a distance of 74.64 feet to a point;
- 6. South 68 degrees 01 minute 04 seconds West a distance of 63.65 feet to a point;
- 7. South 75 degrees 45 minutes 32 seconds West a distance of 34.67 feet to a point;
- 8. South 75 degrees 49 minutes 04 seconds West a distance of 47.85 feet to a point;
- 9. South 69 degrees 38 minutes 04 seconds West a distance of 62.14 feet to a point, and;
 10. South 54 degrees 02 minutes 04 seconds West a distance of 57.41 feet to a point;

Thence leaving the right-of-way of said road and the grantor's south line and with a new line through the grantor's land the following two courses:

- North 36 degrees 59 minutes 20 seconds West, passing through a 5/8" X 30" iron pin with a plastic identification cap set at 25.00 feet, going a total distance of 212.46 feet to a 5/8" X 30" iron pin with a plastic identification cap set, and;
- 2. North 53 degrees 00 minutes 40 seconds East a distance of 701.13 feet to the principal place of beginning, containing 4.1026 acres, more or less, and subject to the right-of-way of County Road 4 and all easements of record.

All 5/8" X 30" iron pins with plastic identification caps set are stamped "Seymour & Associates".

The bearings used in the above described tract were based on the north line of Section 15 as bearing North 89 degrees 00 minutes 34 seconds East and are for the determination of angles only.

The above described tract was surveyed by George F. Seymour, Ohio Professional Surveyor No. 6044, in November of 1997.



Approved - Mathematically
Hocking County Engineer's office
by Any Date 12-8-97
For ling Health Pyt Approved

Being a part of the tract of land that is now or formerly in the name of Robert Martin as recorded in Official Record 105 at page 147 and Official Record 96 at page 8, Hocking County Recorder's Office, said tract being part of the northeast quarter of Section 15 and part of the northwest quarter of Section 14, T12N, R18W, Laurel Township, Hocking County, State of Ohio and being more particularly described as follows:

Beginning at the northeast corner of Section15, the northwest corner of Section 14 and the grantor's north line, said beginning point being reference by an iron pipe found which bears South 00 degrees 59 minutes 26 seconds East a distance of 0.50 feet;

Thence along the north line of Section 14 and the grantor's north line, North 89 degrees 00 minutes 34 seconds East a distance of 66.65 feet to an iron pipe found on the grantor's northeast corner;

Thence leaving the north line of Section 14 and along the grantor's east line the following two courses:

- 1. South 01 degree 00 minutes 30 seconds East a distance of 273.80 feet to an iron pipe found, and;
- 2. South 00 degrees 23 minutes 18 seconds East, passing through a 5/8" X 30" iron pin with a plastic identification cap set at 700.42 feet, going a total distance of 755.46 feet to railroad spike found on the grantor's southeast corner and within the right-of-way of County Road 4;

Thence along the grantor's south line and within the right-of-way of said road the following three courses:

- 1. North 27 degrees 24 minutes 07 seconds West a distance of 51.63 feet to a point;
- 2. North 21 degrees 14 minutes 07 seconds West, crossing into Section 15 at 152.42 feet, going a total distance of 171.76 feet to a point, and;
- 3. North 44 degrees 17 minutes 07 seconds West a distance of 66.75 feet to a point;

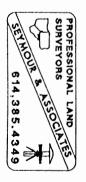
Thence leaving the grantor's south line and the right-of-way of County Road 4 and with a new line through the grantor's land, North 30 degrees 08 minutes 10 seconds West, passing through 5/8" X 30" iron pins with plastic identification caps set at 28.55 feet and 308.59 feet, going a total distance of 885.34 feet to a point on the grantor's north line and the north line of Section 15, said point being referenced by a 5/8" iron pin found which bears North 00 degrees 59 minutes 26 seconds West a distance of 1.31 feet;

Thence along the grantor's north line and the north line of Section 15, North 89 degrees 00 minutes 34 seconds East, passing an iron pipe found which bears North 00 degrees 59 minutes 26 seconds West a distance of 2.27 feet from the property line at 300.90 feet, going a total distance of 500.57 feet to the place of beginning, containing 1.5887 acres in Section 14 and 4.9566 acres in Section 15, for a total of 6.5453 acres, more or less, and subject to the right-of-way of County Road 4 and all easements of record.

All 5/8" X 30" iron pins with plastic identification caps set are stamped "Seymour & Associates".

The bearings used in the above described tract were based on the north line of Section 15 as bearing North 89 degrees 00 minutes 34 seconds East and are for the determination of angles only.

The above described tract was surveyed by George F. Seymour, Ohio Professional Surveyor No. 6044, in November of 1997.



Approved - Mathematically
Hocking County Engineer's office

2. Ju Au State 12-8-97

SETUL A PART OF THE WIZ OF THE ON IN OF SEC. IA, LANGEL TWP, T-124, R-18W, HOCKENG CO., ON 50 MORE CETED BENEFICES ARE BASED ON THE WEST LAND OF SEE. IA AS RUMBUL MO'OS' SO'E. J. ES. CHADES 9 vol. 202, 8.25c J. GEOW E L. ATLANT VOL. AL, 76.573 C.V. MELLER VOL. US, R. XA LLW COR. OF THE W/2 OF THE SWA OF SEE. IA, LAREL TWP. LL89° 15' 32"E 803.51 TRACT "D" 11.8452 Ac. (St. OF OR VOL 54, 86.274, £ 09. VOL. 56, 96. 178) (26.8452 Ac., TOTAL) की जी 655.65 225.40 -1 - 174.16 -TIE 256.00 K & × 25 5.000 910. 0 5.000 00 0 5 43° 33'10" W 102.90 0 39 43.81 SAT 29 15 W 149.24 1) 553°28 13"W 218.28 25. A. WEWSONE VOL. 201, 96.68 556°59 AA W 183.49 560° 23 56 W 123.98 553°31 12'W 5 40° 20 57 W 40.51 532 32 51 W (25%) 88.13 (serve 1'=100) 520°07 01"W 0 = 5/0, × 30, 2501 UST(P) M/ 50 CM 115.74 · * # # DOW (FO.) @ = DROW PARE (FD.) 528° 22' 24"W 55.55 REFERENCES: 537" 14' 40"W COUNTY TAX PLATS 31.66 SURLIS'S OF REWAD DEEDS (AS MOTED) PLAT PREPARED FROM SURLEY MADE Axwst 22, 1996, BY: BERRY \$-6803 GISTEREO

DESCRIPTION OF 26.8452 AC. TRACT

Being a part of a tract of land last transferred in Vol. 56, Pg. 178, Hocking Co. Official Records, situated in the W 1/2 of the SW 1/4 of Sec. 14, Laurel Twp., T- 12N, R-18W, Hocking Co., Ohio, and being more particularly described as follows:

Beginning at an iron pipe found on the NW corner of said W 1/2 of the SW 1/4 of Sec. 14;

Thence, with the north line of said W 1/2, N 89 degrees 15' 32'' E a distance of 803.51 ft. to an iron pin set;

Thence, with a new line, South, passing an iron pin set at 1096.63 ft., going a total distance of 1119.63 ft. to a point in the center of Twp. Rd. No. 232;

Thence with the center of said Twp. road the following eleven (11) courses:

- 1) S 43 degrees 33' 10" W a distance of 102.90 ft. to a point;
- 2) S 47 degrees 29' 15" W a distance of 149.24 ft. to a point;
- 3) S 53 degrees 28' 13" W a distance of 218.28 ft. to a point;
- 4) S 56 degrees 59' 44" W a distance of 183.49 ft. to a point;
- 5) S 60 degrees 23' 56" W a distance of 123.98 ft. to a point;
- 6) S 53 degrees 31' 12" W a distance of 36.59 ft. to a point;
- 7) S 40 degrees 20' 57" W a distance of 40.57 ft. to a point;
- 8) S 32 degrees 32' 51" W a distance of 88.13 ft. to a point;
- 9) S 20 degrees 07' 01" W a distance of 115.74 ft. to a point;
- 10) S 28 degrees 22' 24" W a distance of 55.55 ft. to a point;

11) S 37 degrees 14' 40" W a distance of 31.66 ft. to a point on the west line of Sec. 14, said point being referenced by an iron pin set which bears N 4 degrees 32' 13" E a distance of 38.10 ft.;

Thence, with said west line, N O degrees 05' 30" E, passing an iron pin set at 1373.10 ft. and an iron pin found at 1480.26 ft., going a total distance of 1885.51 ft. to the place of beginning, containing 26.8452 acres, more or less, and being subject to the right-of-way of Twp. Rd. No. 232 and all valid easements.

Cited bearings are based on the west line of Sec. 14 as running N 0 degrees $05'\ 30''$ E.

All iron pins described as being set are 5/8" X 30" with an attached plastic identification cap.

The above description is the result of an actual survey made by Michael P. Berry, Ohio Registered Surveyor No. 6803, on August 22, 1996.

Michael P. Berry

#680

Approved · Mathematically

Hocking County Engineer's office

By FM Date 9-5-96

PRACT-HATE

Being a part of a tract of land last transferred in Vol 56, Pg. 178, Hocking Co. Official Records, situated in the W 1/2 of the SW 1/4 of Sec. 14, Laurel Twp., T-12N, R-18W, Hocking Co., Ohio, and being more particularly described as follows:

Beginning at an iron pin set on the west line of Sec. 14, said pin being referenced by an iron pipe found on the NW corner of the W 1/2 of the SW 1/4 which bears N 0 degrees 05' 30" E a distance of 512.41 ft.;

Thence, with a new line, East, a distance of 174.16 ft. to an iron pin set; Thence S 0 degrees 39' 08" E, passing an iron pin set at 1040.45 ft., going a total distance of 1063.45 ft. to a point in the center of Twp. Rd. No. 232;

Thence with the center of said Twp. road the following six (6) courses:

- 1) S 53 degrees 31' 12" W a distance of 36.59 ft. to a point;
- 2) S 40 degrees 20' 57" W a distance of 40.57 ft. to a point;
- 3) S 32 degrees 32' 51" W a distance of 88.13 ft. to a point;
- 4) S 20 degrees 07' 01" W a distance of 115.74 ft. to a point;
- 5) S 28 degrees 22' 24" W a distance of 55.55 ft. to a point;
- 6) S 37 degrees 14' 40" W a distance of 31.66 ft. to a point on the west line of Sec. 14, said point being referenced by an iron pin set which bears N 4 degrees 32' 13" E a distance of 38.10 ft.;

Thence, with said west line, N 0 degrees 05' 30" E a distance of 1373.10 ft. to the place of beginning, containing 5.000 acres, more or less, and being subject to the right-of-way of Twp. Rd. No. 232 and all valid easements.

Cited bearings are based on the west line of Sec. 14 as running N O degrees 05' 30" E.

All iron pins described as being set are 5/8" X 30" with an attached plastic identification cap.

The above description is the result of an actual survey made by Michael P. Berry, Ohio Registered Surveyor No. 6803, on August 22, 1996.

Michael P. Berry

#6803

Approved - Mathematically
Hocking County Engineer's office
By LFN Date 9-5-96

DESCRIPTION OF 5.000 AC. TRACT

-PRACT-"B"

Being a part of a tract of land last transferred in Vol. 56, Pg. 178, Hocking Co. Official Records, situated in the W 1/2 of the SW 1/4 of Sec. 14, Laurel Twp., T-12N, R-18W, Hocking Co., Ohio, and being more particularly described as follows:

Beginning, for reference, at an iron pin set on the west line of Sec. 14, said pin being referenced by an iron pipe found on the NW corner of said W 1/2 of the SW 1/4 which bears N 0 degrees 05' 30" E a distance of 512.41 ft.;

Thence East a distance of 174.16 ft. to an iron pin set, said pin being the principal place of beginning for the tract herein described;

Thence continuing East a distance of 225.40 ft. to an iron pin set;

Thence S 0 degrees 16' 19" W, passing an iron pin set at 910.90 ft., going a total distance of 936.51 ft. to a point in the center of Twp. Rd. No. 232;

Thence with the center of said Twp. road the following two (2) courses:

- 1) S 56 degrees 59' 44" W a distance of 120.49 ft. to a point;
- 2) S 60 degrees 23' 56" W a distance of 123.98 ft. to a point;

Thence, leaving said Twp. road, N O degrees 39' 08" W, passing an iron pin set at 23.00 ft., going a total distance of 1063.45 ft. to the principal place of beginning, containing 5.000 acres, more or less, and being subject to the right-of-way of Twp. Rd. No. 232 and all valid easements.

Cited bearings are based on the west line of Sec. 14 as running N O degrees 05' 30" E.

All iron pins described as being set are 5/8" X 30" with an attached plastic identification cap.

The above description is the result of an actual survey made by Michael P. Berry, Ohio Registered Surveyor No. 6803, on August 22, 1996.

Michael P. Berry

Approved Mathematically
Hocking County Engineer's office
By FN Date 9594

DESCRIPTION OF 5.000 AC. TRACT

TRACT "C"

Being a part of a tract of land last transferred in Vol. 56, Pg. 178, Hocking Co. Official Records, situated in the W 1/2 of the SW 1/4 of Sec. 14, Laurel Twp., T-12N, R-18W, Hocking Co., Ohio, and being more particularly described as follows:

Beginning, for reference, at an iron pin set on the west line of Sec. 14, said pin being referenced by an iron pipe found on the NW corner of said W 1/2 of the SW 1/4 which bears N 0 degrees 05' 30" E a distance of 512.41 ft.;

Thence East, passing an iron pin set at 174.16 ft., going a total distance of 399.56 ft. to an iron pin set, said pin being the principal place of beginning for the tract herein described;

Thence continuing East a distance of 256.08 ft. to an iron pin set;

Thence South, passing an iron pin set at 719.65 ft., going a total distance of 742.65 ft. to a point in the center of Twp. Rd. No. 232;

Thence with the center of said Twp. road the following Three (3) courses:

- 1) S 47 degrees 29' 15" W a distance of 43.81 ft. to a point;
- 2) S 53 degrees 28' 13" W a distance of 218.28 ft. to a point;
- 3) S 56 degrees 59' 44" W a distance of 63.00 ft. to a point;

Thence, leaving Twp. Rd. No. 232, N O degrees 16' 19" E, passing an iron pin set at 25.61 ft., going a total distance of 936.51 ft. to the principal place of beginning, containing 5.000 acres, more or less, and being subject to the right-of-way of Twp. Rd. No. 232 and all valid easements.

Cited bearings are based on the west line of Sec. 14 as running N $\,$ 0 degrees 05' 30" E.

All iron pins described as being set are 5/8" X 30" with an attached plastic identification cap.

The above description is the result of an actual survey made by Michael P. Berry, Ohio Registered Surveyor No. 6803, on August 22, 1996.

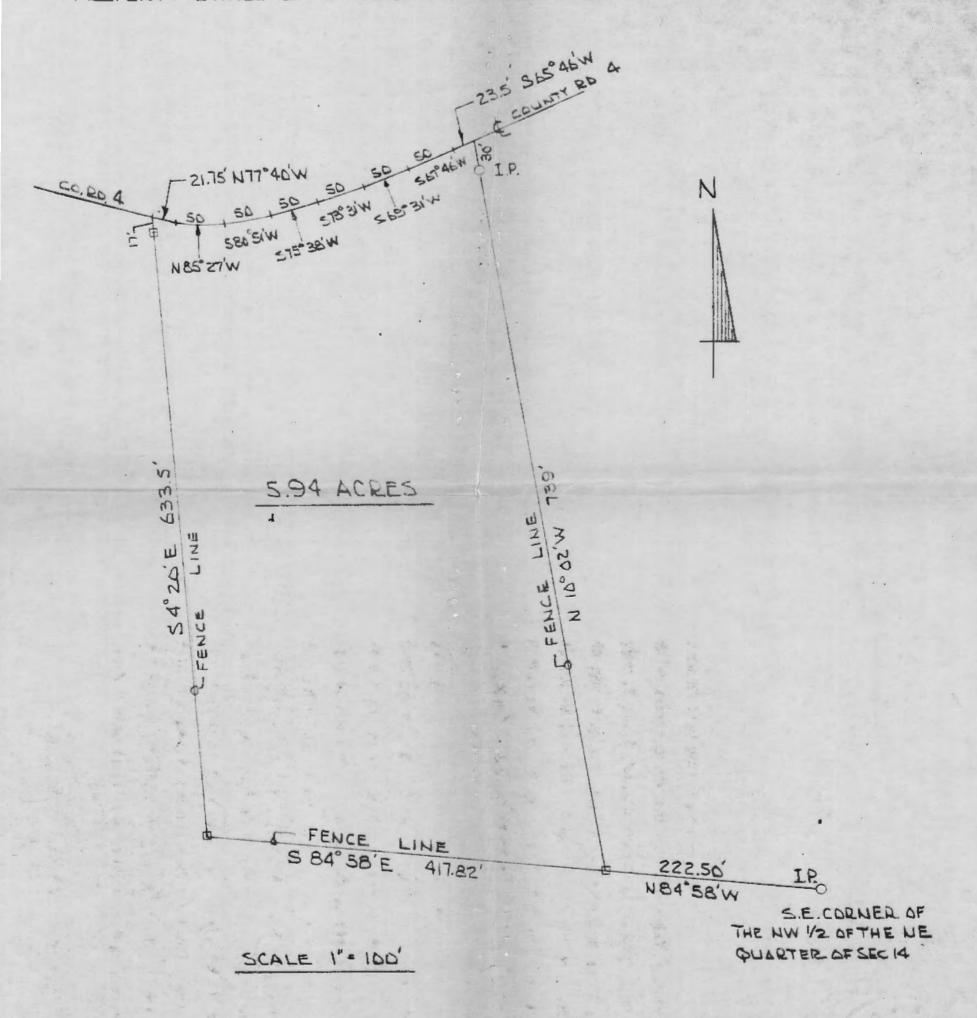
Michael P. Berry

#6893

Approved Mathematically
Hocking County Engineer's office
By AFN Date 9592

STATE OF OHIO HOCKING COUNTY LAUREL TOWNSHIP SECTION 14 TIZ R18

PROPERTY OWNED BY CARL E. AND LOIS ANNABELLE FOUCH



UIG NOST O

O CORNER FENCE POST

Palled

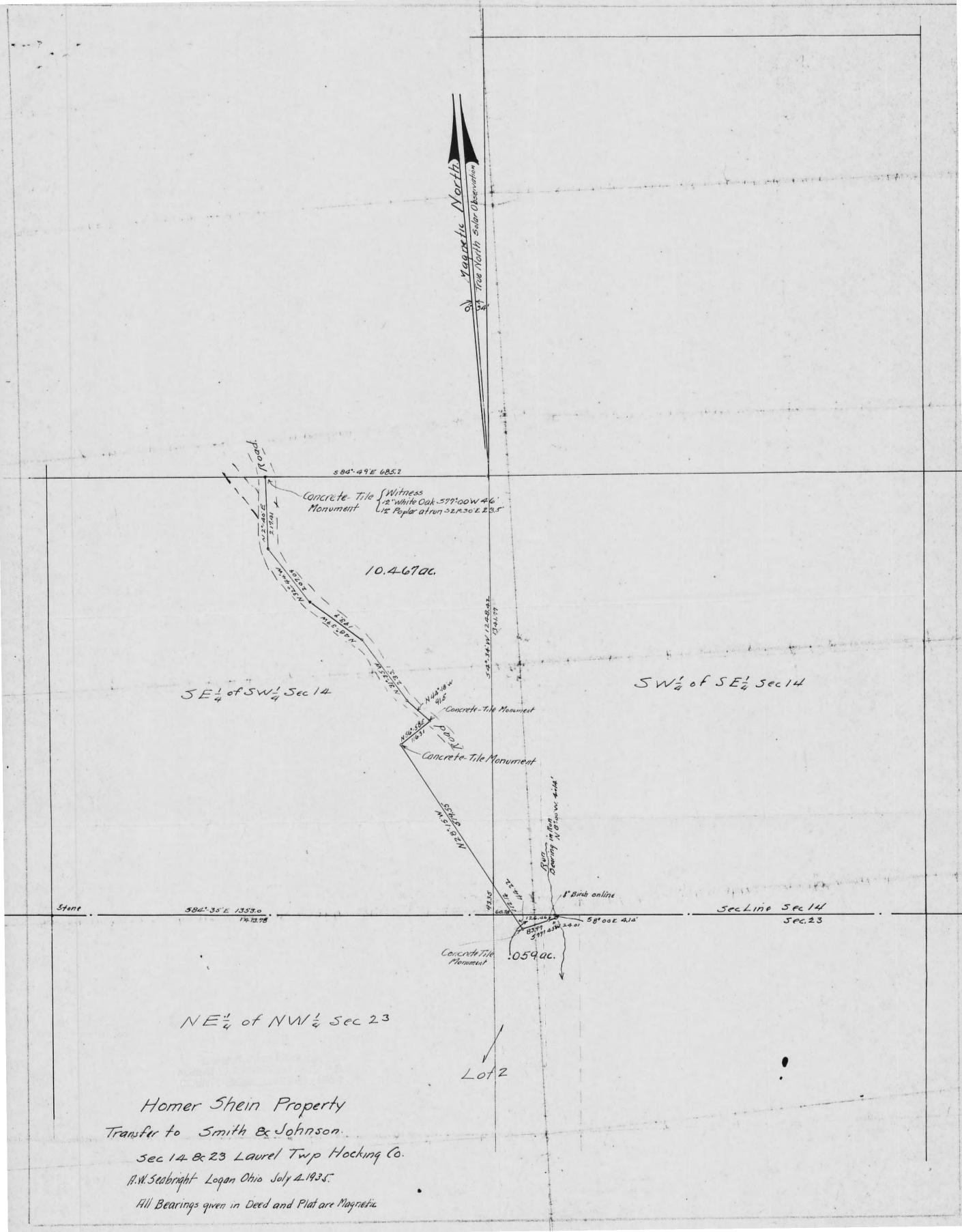
DESCRIPTION CARL E. FOUCH & LOIS A. FOUCH TRACT

Being a part of the west half of the NE Quarter of Section No. 14, Laurel Township, T12N, R18N, Hocking County and State of Ohio and further described as follows: Commencing at an iron pin marking the SE corner of said & Section, an 8" Pig nut Hickory bears N64°45'E, 23.65 ft. and a 20" Ash bears N19°E, 47.8 ft; thence on the south line of said 2 Quarter Section N84°58'W, 222.5 ft. to a fence corner post, the actual point of beginning of the tract being conveyed; thence, N10°02'W, 769 ft. to a point in the center of County Road No. 4 passing an iron pin at 739 ft; thence along the center line of County Road No. 4 S65°46'W, 23.5 ft; S 67°46'W, 50 ft.; S 69°31'W, 50 ft.; \$73°31'W, 50 ft.; \$ 75°38'W, 50 ft.; \$80°51'W, 50 ft.; N 85°27'W, 50 ft.; N 77°40'W, 21.75 ft.; thence, leaving County Road No. 4, S 4°20'E, 17.0 ft. to a corner fence post; thence continuing S 4°20'E, 633.5 ft. to a corner fence post on the south line of said & Quarter Section; thence along south line of the 2 Quarter Section S 84°58'E, 417.82 ft. to a corner fence post and the place of beginning of this tract and containing 5.94 Acres, more or less.

APPROVED
HOCKING COUNTY ENGINEER'S OFFICE
DATE

OFFICE
BY

OFFICE



Residue of Homer Schein Land Sec. 14-22-23, Laurel Township Hocking County, Ohio

edt bas trettesp fasælfrel oft le limi fasel ont gulod te llong.

-nisteer SS meltes bler le notteer faselfred township Friend Hen.

Being a part of Sections 14, 22, and 25, Laurel Township Friend Hocking County, and State of Ohio, and further described as follows: I am

PARCEL 1. Being the southeast quarter of the southwest quarter of said Section 14, except the following tract: Beginning at a point on the quarter section line which point bears South 84 degrees - 35 minutes East 1353 feet and North 4 degrees - 34 minutes East 93.35 feet from a stone placed on the South line of Section 14, said stone being the Southwest corner of said Southeast quarter of the Southwest quarter; thence North twenty-eight degrees - 15 minutes West 519.35 feet to a concrete monument; thence North 56 degrees - 58 minutes East 116.31 feet to a concrete monument in the center of a road; thence by said road North 44 degrees - 18 minutes West 91.6 feet: thence Morth 31 degrees - 35 minutes West 235.1 feet, North 48 degrees - 39 minutes West 193.1 feet; thence North 32 degrees - 44 minutes West 207.9 feet; thence North 2 degrees - 40 minutes East 217.41 feet to a concrete monument in the North line of said Southeast quarter of Southwest quarter; thence South 84 degrees - 49 minutes East 685.2 feet to the said quarter section line; thence with the said quarter section line. South 4 degrees - 34 minutes lest 1248.42 feet to the place of beginning, containing 10.467 Acres, leaving in said tract herein conveyed 31.4 Acres, more or less.

PARCEL 2. Being in the Southwest corner of the Southwest quarter of the Southeast quarter of said Section 14 and beginning at a point on the South line of said Section 14, said beginning point being South 84 degrees - 35 minutes East 1413.78 feet from the stone at the Southwest corner of the Southeast quarter of the Southwest quarter; thence North 28 degrees - 15 minutes West 112.12 feet; thence South 4 degrees - 34 minutes West 93.35 feet; thence South 84 degrees - 35 minutes East 60.78 feet to the place of beginning, containing 0.13 Acres.

PARCEL 3. Being the Northwest quarter of the Northwest quarter and Lot 2 of said Section 23, containing 94 Acres, but excepting from Lot 2 a small tract of land described as follows: Beginning at a point in the North line of said Section 23 which point bears South 84 degrees - 36 minutes East 1413.78 feet from the stone placed on said North line of Section 23 and being the Southwest corner of the Southeast quarter of the Southwest quarter of Section 14; thence with said North line of Section 23, South 84 degrees - 35 minutes East 126.46 feet to the center of a run; thence down the center of said run South 8 degrees - 00 minutes East 4.14 feet; thence leaving said run South 77 degrees - 45 minutes Nest 24.01 feet to an 8 inch birch on line; thence continuing on said line, South 77 degrees - 45 minutes Nest 83.97 feet to a point; thence North 28 degrees - 15 minutes Nest 44.22 feet to the place of beginning, containing 0.059 Acres, and leaving in said parcel 93.941 Acres, more or less.

ind ried than the second to each to be a second to

Marche 4. Being the East half of the Northeast quarter, and the Northeast quarter of the Southeast quarter of said Section 22, Sontaining 133 Acres, more or less

The total acres herein conveyed being 258.471 Acres, more or less.

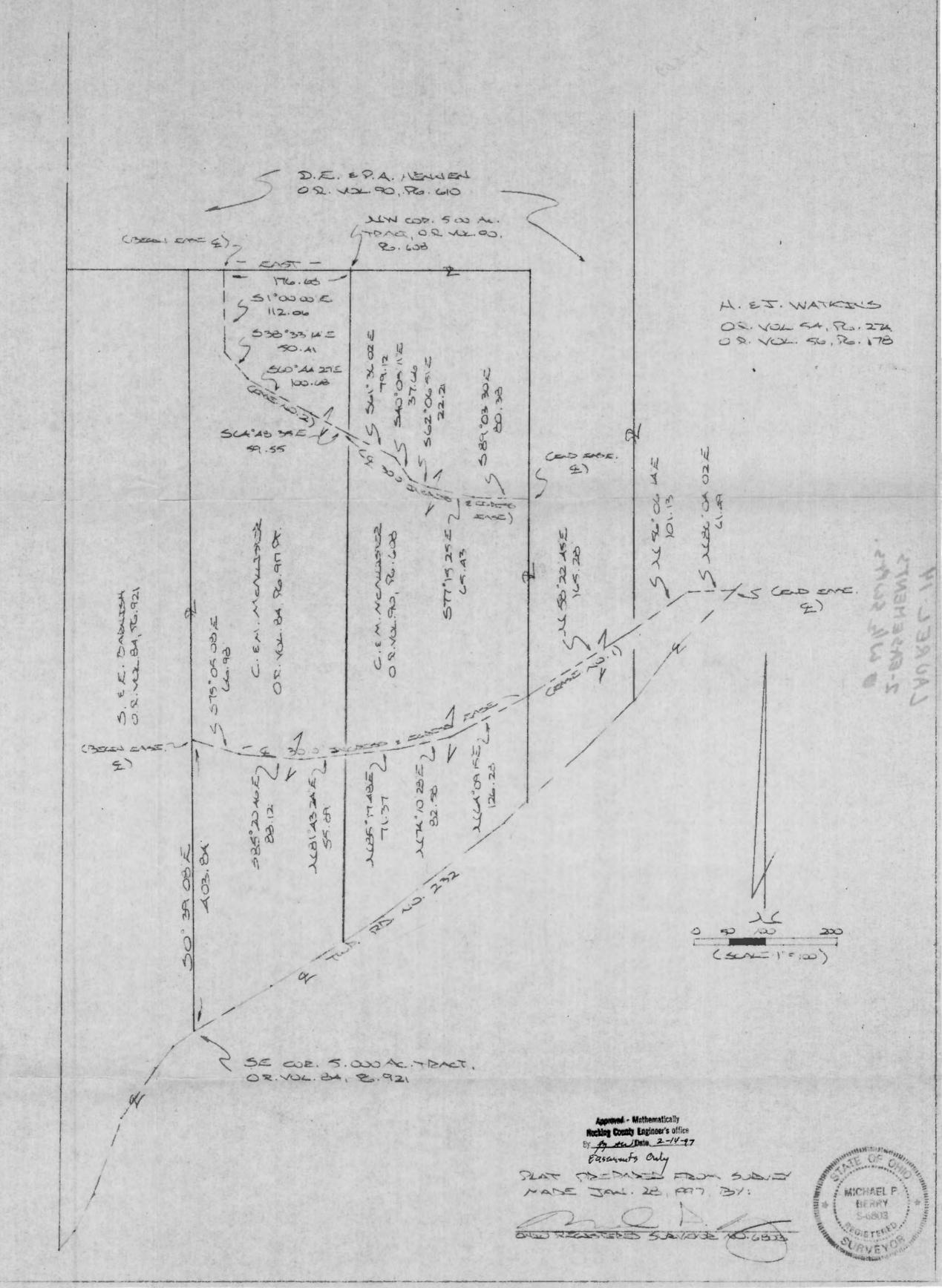
The total acres herein conveyed being 258.471 Acres, more or less.

The total acres hereinged absents to life and approximation of include intervent acres and page acres and acres in acres acres acres acres and acres in acres acres

termine the first of the second control of t

The most restrict of the same of the property of the same of the s

BEIENG DO. O FT. WEDE INCRESS E ELDESS ENSEMBLIS ACROSS PART. OF THE WIZ OF THE SWILL OF SEC. IA, LAUREL TUP, T-1211, R-18W, MOCKENG CO., OMEO



EASEMENT NO. 2

Being a non-exclusive 30.0 ft. wide easement for the purpose of ingress & egress across tracts described in O.R. Vol. 90, Pg. 608 and O.R. Vol. 84, Pg. 917, being situated in the W 1/2 of the SW 1/4 of Sec. 14, Laurel Twp., T-12N, R-18W, Hocking Co., Ohio. The centerline of said easement is described as follows:

Beginning at a point on the south line of the 11.8452 Ac. tract described in O.R. Vol. 90, Pq. 610, said point being referenced by the NW corner of the 5.000 Ac. tract described in O.R. Vol. 90, Pg. 608, which bears East a distance of 176.68 ft.;

Thence with the center of a private roadway the following nine (9) courses:

- 1) S 1 degree 00' 00" E a distance of 112.06 ft. to a point;

- 2) S 38 degrees 33' 14" E a distance of 50.41 ft. to a point;
 3) S 60 degrees 44' 27" E a distance of 100.68 ft. to a point;
 4) S 64 degrees 48' 35" E a distance of 59.55 ft. to a point;
- 5) S 61 degrees 36' 02" E a distance of 79.12 ft. to a point;

- 6) S 40 degrees 05' 11" E a distance of 37.66 ft. to a point;
 7) S 62 degrees 06' 51" E a distance of 22.21 ft. to a point;
 8) S 77 degrees 15' 25" E a distance of 65.43 ft. to a point;
 9) S 89 degrees 03' 30" E a distance of 80.38 ft. to a point of termination on the east line of said 5.000 Ac. tract described in O.R. Vol. 90, Pg. 608.

The above description is the result of an actual survey made by Michael P. Berry, Ohio Registered Surveyor No. 6803, on January 28, 1997.

Р. Berry #6803

DESCRIPTION OF 30.0 FT. EASEMENT

EASEMENT NO. 1

Being a non-exclusive 30.0 ft. wide easement for the purpose of ingress & egress across tracts described in O.R. Vol. 56, Pg. 178, O.R. Vol. 90, Pg. 610, O.R. Vol. 90, Pg. 608, and O.R. Vol. 84, Pg. 917, being situated in the W 1/2 of the SW 1/4 of Sec. 14, Laurel Twp., T-12N, R-18W, Hocking Co., Ohio. The centerline of said easement is described as follows:

Beginning at a point on the east line of the 5.000 Ac. tract described in O.R. Vol. 84, Pg. 921, said point being referenced by the SE corner of said 5.000 Ac. tract which bears S O degrees 39' 08" E a distance of 403.84 ft.;

Thence with the center of an existing roadway the following nine (9) courses:

- S 75 degrees 05' 08" E a distance of 66.98 ft. to a point;
 S 85 degrees 20' 46" E a distance of 88.12 ft. to a point;
- 3) N 81 degrees 43' 24" E a distance of 55.89 ft. to a point;
- 4) N 85 degrees 17' 48" E a distance of 71.37 ft. to a point;
- 5) N 74 degrees 10' 28" E a distance of 82.58 ft. to a point; 6) N 64 degrees 09' 15" E a distance of 126.28 ft. to a point;
- 7) N 58 degrees 22' 45" E a distance of 165.28 ft. to a point; 8) N 56 degrees 06' 14" E a distance of 101.13 ft. to a point;
- 9) N 86 degrees 04' 02" E a distance of 61.49 ft. to a point of termination in the center of Twp. Rd. No. 232.

The above description is the result of an actual survey made by Michael P. Berry, Ohio Registered Surveyor No. 6803, on January 28, 1997.

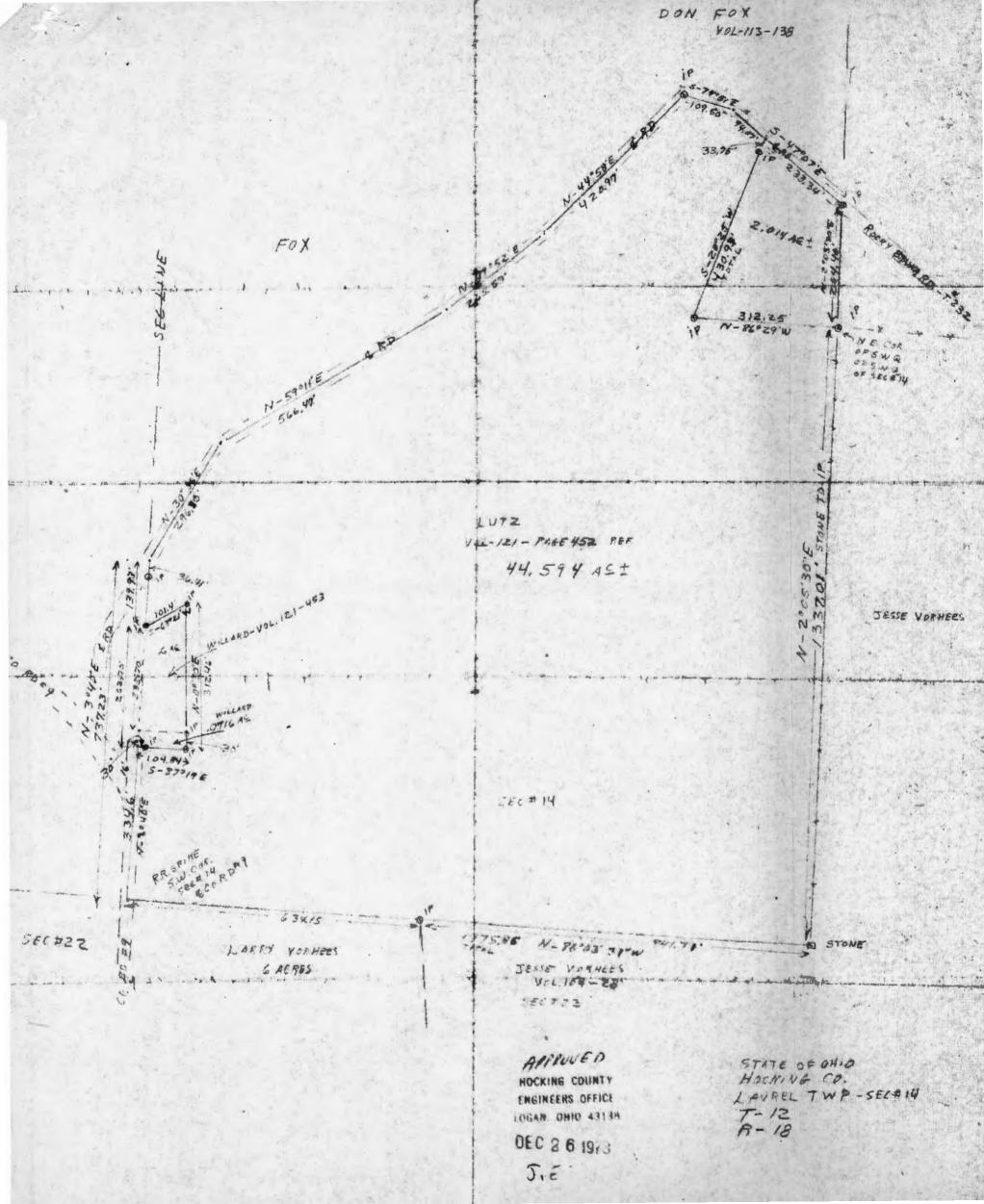
Approved - Vinerations Hocking County Engineer's office Er fyred Dato 2-14-97

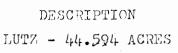
Berry Michael P.

#6803

Easonart Casonart Continuent Cont E OF

September Septem





Situated in the Township of Laurel, County of Hocking, State of Ohio and being a part of the southwest quarter of Section 14, Town 12, Range 18, bounded and described as follows:

Beginning at a track spike in County Road 9, said spike being the southwest corner of Section 14; thence with said section line and County Road 9 North 3 40' East 334.60 feet to a point; thence South 87019! East 104.84 feet to an iron pin, passing an iron pin at 16.00 feet; thence North 0°30' East 312.46 feet to an iron pin, passing an iron pin at 30.00 feet; thence South 63°21! West 101.40 feet to an iron pin; thence North 3040' East 139.93 feet to a point in Township Road 232, passing an iron pin at 103.52 feet; thence with said Township Road the following courses: North 30°36' East 296.80 feet; North 59°11' East 566.47 feet; North 49°52' East 265.53 feet; North 44°58' East 420.97 feet; South 74°51' East 109.50 feet; South 47007' East 94.07 feet; thence leaving Township Road 232 South 20°25! West 430.93 feet to an iron pin; passing an iron pin at 33.75 feet; thence South 86°29' East 312.25 feet to an iron pin; thence South 2005'30" West 1337.01 feet to a stone; thence N86°03'31" West 1475.86 feet to the place of beginning, passing an iron pin at 841.71 feet and containing 44.594 acres more or less, subject to the rights of way of County Road 9 and Township Road 232.

Prepared by:

Registered Surveyor #5216

APPROVED
HOCKING COUNTY
ENGINEERS OFFICE
LOGAN, OHIO 43138

080 2 8 1973

J. É

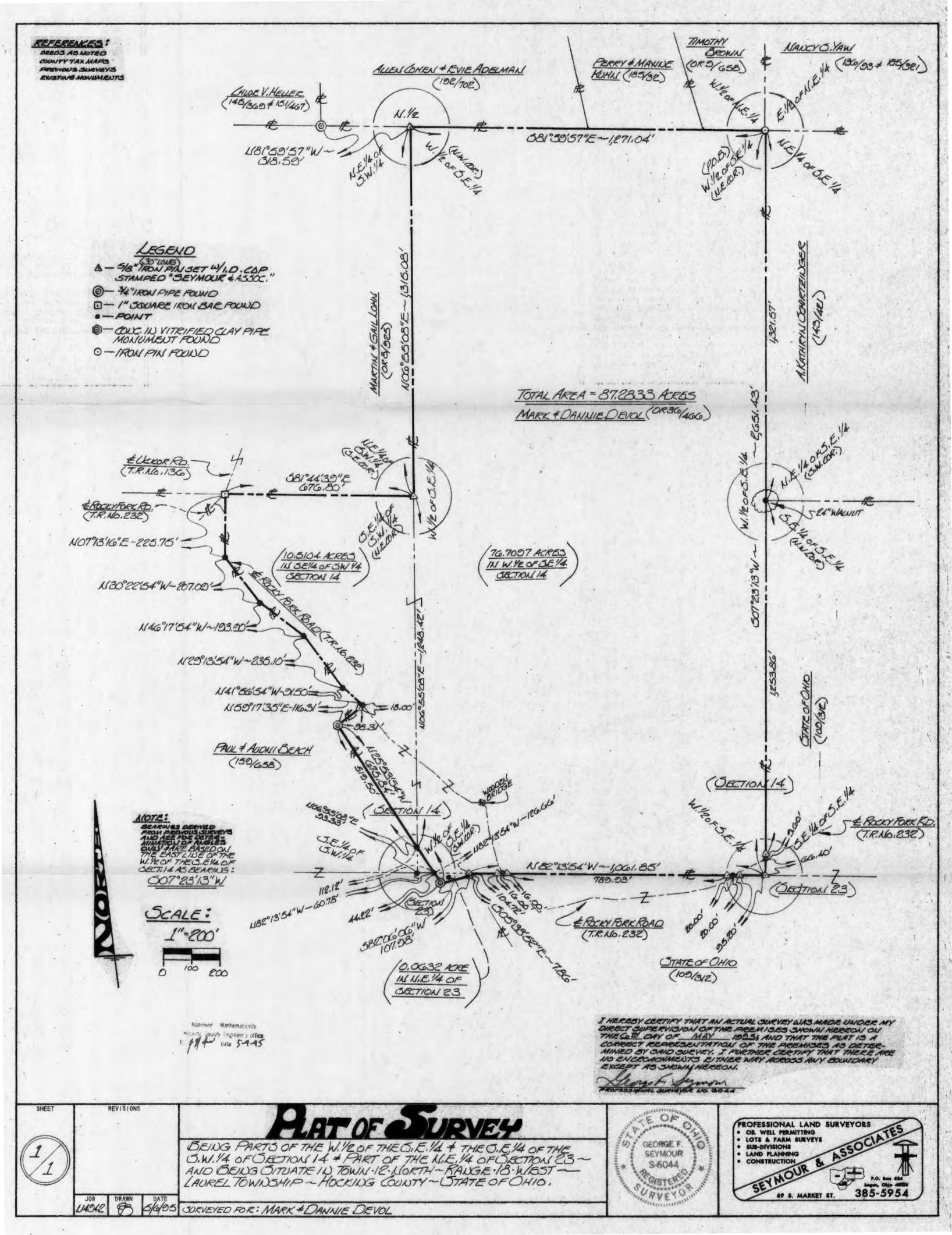


EXHIBIT "A"

Thence continuing along the grantor's westerly line and along the center of said road the following five courses:

[1] North 41 degrees 56 minutes 54 seconds West a distance of 91.50 feet to a point;

[2] North 29 degrees 13 minutes 54 seconds West a distance of 235.10 feet to a point;

North 46 degrees 17 minutes 54 seconds West a distance of 193.90 feet to a point;

[4] North 30 degrees 22 minutes 54 seconds West a distance of 207.09 feet to a point, and;

[5] North 07 degrees 13 minutes 16 seconds East a distance of 225.75 feet to a 1" square iron bar found at the intersection of the centerline of Township Road No. 232 and Township Road No. 136;

Thence leaving the center of Township Road No. 232 and Township Road No. 136 and continuing along a westerly line to the grantor, South 81 degrees 44 minutes 39 seconds East a distance of 676.80 feet to a 5/8" X 30" iron pin with a plastic identification cap set on the west line of the southeast quarter of Section 14;

Thence continuing along the grantor's westerly line and along the west line of the southeast quarter, North 06 degrees 55 minutes 08 seconds East a distance of 1315.08 feet to a 5/8" X 30" iron pin with a plastic identification cap set on the northwest corner of the west half of the southeast quarter and the grantor's northwest corner;

Thence along the grantor's north line and the north line of the west half of the southeast quarter, South 81 degrees 59 minutes 57 seconds East a distance of 1271.04 feet to the place of beginning, containing 0.0632 acre in Section 23 and 87.2201 acres in Section 14, for a total of 87.2833 acres, more or less, and subject to the right of way of Township Road No. 232, Township Road No. 136 and all easements of record.

All 5/8" X 30" iron pins with plastic identification caps set are stamped "Seymour & Associates".

The bearings used in the above described tract were based on east line of the west half of the southeast quarter of Section 14 as bearing South 07 degrees 23 minutes 13 seconds West and are for the determination of angles only.

The above described tract was surveyed by George F. Seymour, Ohio Professional Surveyor No. 6044, May 6, 1995.

Approved - Mathematically
Hocking County Engineer's office
By Ju Aw Date 5-9-95




EXHIBIT "A"

Being a part of the tract of land that is now or formerly in the name of Mark and Dannie Devol as recorded in Official Record 36 at page 466, Hocking County Recorder's Office, said tract being part of the west half of the southeast quarter and part of the southeast quarter of the southwest quarter of Section 14 and part of the northeast quarter of Section 23, T12N, R18W, Laurel Township, Hocking County, State of Ohio and being more particularly described as follows:

Beginning at an iron pin found on the northeast corner of the west half of the southeast quarter of Section 14 and the grantor's northeast corner;

Thence along the east line of the west half of the southeast quarter and the grantor's east line, South 07 degrees 23 minutes 13 seconds West, passing through a 24" Walnut Tree at the southwest corner of the northeast quarter of the southeast quarter at 1321.57 feet, passing through a 5/8" X 30" iron pin with a plastic identification cap set at 2575.43 feet and crossing the centerline of Township Road No. 232 at 2585.03 feet, going a total distance of 2651.43 feet to a 5/8" X 30" iron pin with a plastic identification cap set on the southeast corner of the west half of the southeast quarter and the grantor's southeast corner;

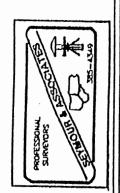
Thence along the south line of Section 14, the north line of Section 23 and the grantor's south line, North 82 degrees 13 minutes 54 seconds West, passing through a 5/8" X 30" iron pin with a plastic identification cap set at 95.20 feet, crossing the center of Township Road No. 232 at 115.20 feet, passing through 5/8" X 30" iron pins with plastic identification caps set at 135.20 feet and 925.13 feet, crossing the center of Township Road No. 232 at 941.13 feet and passing through a 5/8" X 30" iron pin with a plastic identification cap set at 957.13 feet, going a total distance of 1061.85 feet to a 5/8" X 30" iron pin with a plastic identification cap set;

Thence leaving the south line of Section 14 and continuing along the grantor's south line, South 05 degrees 38 minutes 52 seconds East a distance of 7.86 feet to a 5/8" X 30" iron pin with a plastic identification cap set;

Thence continuing along the grantor's south line, South 82 degrees 06 minutes 06 seconds West a distance of 107.98 feet to a concrete in vitrified clay pipe found on the grantor's most southerly corner;

Thence along the grantor's westerly line the following two courses:

- [1] North 25 degrees 53 minutes 54 seconds West, crossing the section line between Section 23 and 14 at 44.22 feet, going a total distance of 675.84 feet to a concrete in vitrified clay pipe monument found, and;
- [2] North 59 degrees 17 minutes 35 seconds East, passing through a 5/8" X 30" iron pin with a plastic identification cap set at 98.31 feet, going a total distance of 116.31 feet to a point in the center of Township Road No. 232;

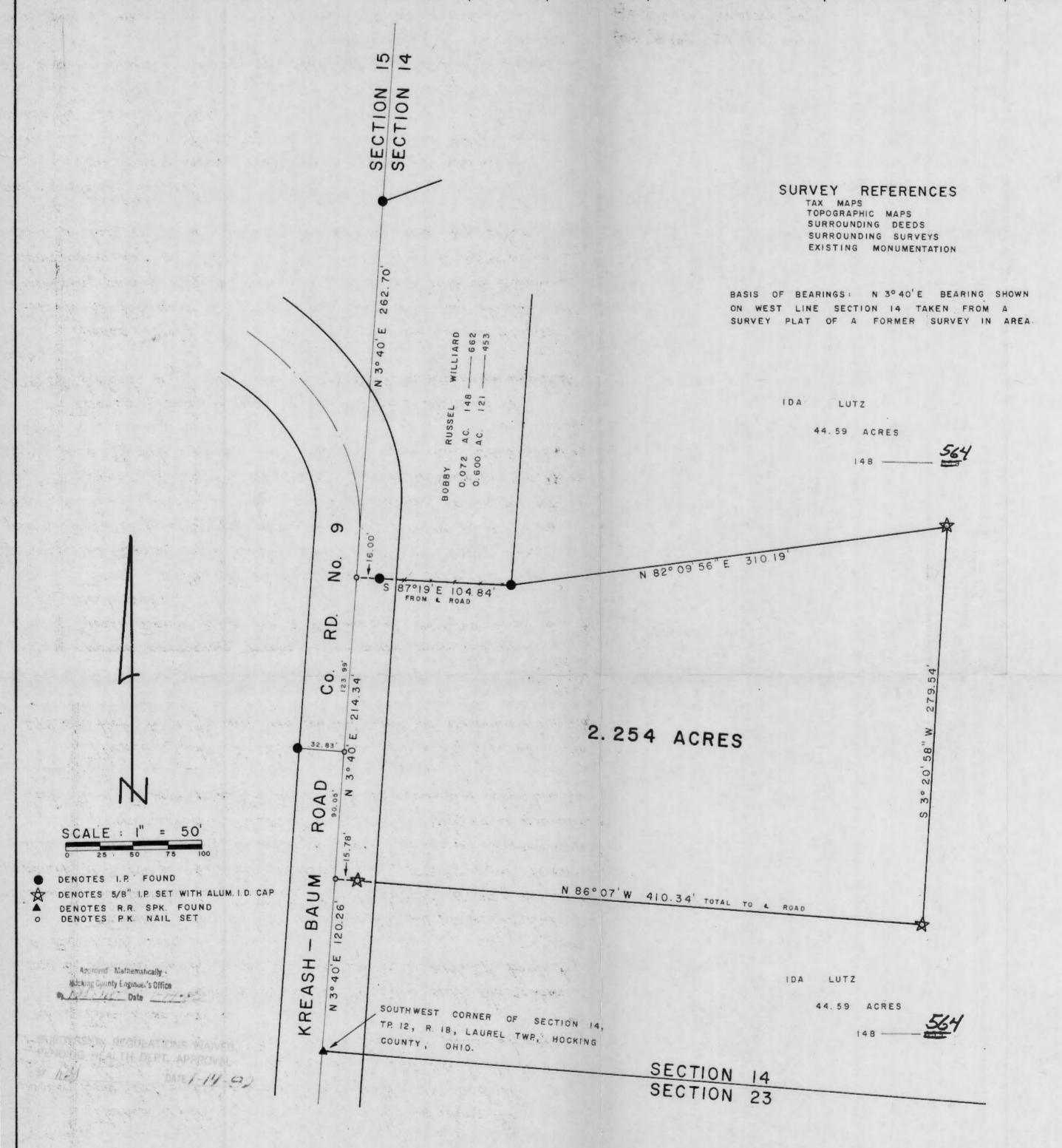


[continued on page 2]

OF

SURVEY

IDA LUTZ TO DELINEATE A 2.254 ACRE PARCEL OF LAND OUT OF HER 44.59 TRACT (D.B. 148 P. 559), SITUATED IN THE SOUTHWEST QUARTER OF SECTION 14, TWP 12, RANGE 18, LAUREL TOWNSHIP, HOCKING COUNTY, OHIO.



PLAT. CONFORMS I HEREBY CERTIFY THAT THIS TO A SURVEY MADE BY ME AND BOB MOORE IN JANUARY 1982, AND - THAT WE HAVE FOUND THE LINES AND MARKED THEM AS SHOWN

DATED : JANUARY 13, 1982.

HENRY N. JONES, JR

REGISTERED SURVEYOR NO. 4027

Wood March. 2,254 Has for Jala Lutz, Laurel Jup, Sec. 14 Being a part of a 44.59 acre track of land transferred to Ida Lutz as shown of record in deed Book 148 page 659, situated in the Township of Laurel, County of Hocking, State of Ohio and being a part of the southwest quarter of Section 14, Twp. 12, Range 18 and more particularly described as follows;

Beginning for a point of reference of a railroad spike found of the southwest corner of Section 14, Twp. 12, Range 18, Laurel Township, Hocking County, Ohio this said point being also the south west corner of the Grantors 44.59 acre track;
Thence North 3° 40' East with and along the Section Line between Section 14 and Section 15 and the Ine of Kreash-Baum for a distance of 120,26 Feet to a P.K. wail set in Kreash. Boum roads the true place of beginning of This description Thence continuing North 3° 40' East with the section line & Kreash-Baum road for a distance of 214, 34 feet to a P.K. nail set: a P. Mail set; Thence South 87 19 East with and along the line between the Grantor and Bobby Kussel Williard 0.072 acre parcel (D.B. 148 p. 662) for a distance of 104.84 feet to an Iron fin found, passing an iron pin found on line at 16.00 feet; Thence North 82° 09' 56" E for a distance of 310.19 teet to a 5/4 unch iron pin set with an aluminum identification Thence South 3° 20' 58" West for a distance of 279. St feet to a 5/8 inch iron pin set with an aluminum identification

THENCE COMMUNG TYOUTH & TO EASH WITH THE SECTION line a Kreash-Boum road for a distance of 214.34 feet to a P. M nait set; Thence South 87° 19' East with and along the line between the Grantor and Bobby Russel Williard 0.072 acre parcel (D.B. 148 p. 662) for a distance of 104.84 feet to an Iron pin found, passing an iron pin found on line at 16.00 feet; Thence North 82° 09' 56" E for a distance of 310.19 feet to a 5/4 mich iron pin set with an aluminum identification Thence South 3 20'58" West for a distance of 279. St feet to a 5/8 inch iron pin set with an aluminum identhication Thence North 86 07' West for a distance of 410.34 feet to the P.K. nail of the true place of beginning of this description, passing a of much iron pin set on low, with an aluminum identification cap of 394.56 feet, containing 2.254 acres, more or less, of land, subject to highway and any other easements of record. This description prepared by Henry N. Jones, Jr., Registered Surveyor No 4027 from a survey of the premises made in January 1982 The basis of bearings used in this description is the bearing shown on a survey plat (N3.40'E) of a former Survey on the Section line between Section 14 and Section 15 and used in description of Grantors 44.59 acre tract:

Hocking County Engineer's Office

St. A L L Date L 1482

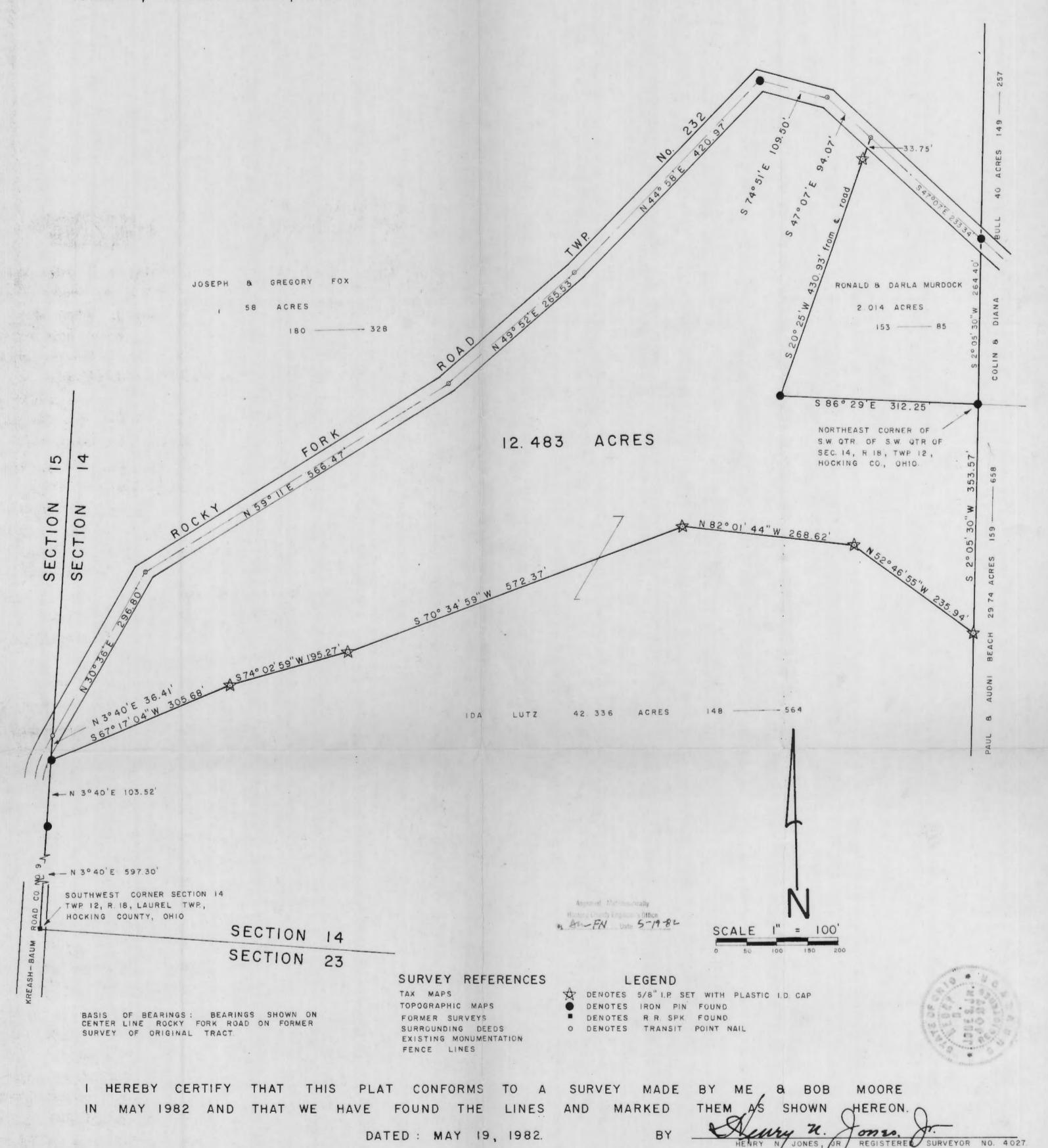
SUBDISSION REGULATIONS WAIVED PENDING HEALTH DEPT. APPROVAL

BY SEL KG NATE (-14-82)

HENRY N. JONES, JR. PHONE 614-332-4353 14964 CLAPPER HOLLOW ROAD LAURELVILLE, OH 43135

PLAT OF SURVEY

IDA LUTZ TO DELINEATE A 12.483 ACRE PARCEL OF LAND OUT OF HER 42.336 TRACT (D.B. 148 P. 564)
SITUATED IN THE WEST HALF OF THE SOUTHWEST QUARTER OF SECTION 14, TP. 12, RANGE 18, LAUREL
TOWNSHIP, HOCKING COUNTY, OHIO.



Deed Never. 12.483 Acres, Ida Lutz, Section 14, Laurel Just Hocking County Engineer's Office

14 Alw 11 Date 5-19-82

Being a part of a 42.336 acre tract of land transferred to IDA LUTZ as shown of record in Deed Book 148 page 564, situated in the west half of Section 14, Twp. 12, Range 18, Laurel Township, Hocking County, Ohio and more particularly described as follows; Spike found of the southwest corner of the abovesaid Section Thence North 3° 40' East with and along the west line of Section 14 for a distance of 700.82 feet to an Iron pin found, passing an iron pin found on line at 597.30 teet; this from pin at 700.82 feet distance being the true place of beginning of this description; Thence North 3° 40' East for a distance of 36.41 Feet to a nail in the center of Rocky Fork Road (Twp Road No 232) Thence Northeasterly with and along the center of Rocky Fork Road the following SIX Courses; North 30° 36' East for a distance of 296.80 feet to a nail;

North 59° 11' East " " 566.47 " " ";

North 49° 52' East " " " 265.53 " " ";

North 44° 58' East " " " 420.97 " to an I.P. found; South 74° 51' East " " " 109.50 " to a nail; South 47°07' East " " 94.07 " " " Thence South 20' 25' West for a distance of 430.93 teet to an Ivon pin found, passing a 3/8 meh Ivon pin set on line with a plastic identification cap at 33.75 feet; Thence South 86 29' East for a distance of 312.25 feet to an iron pin found at the northeast corner of the Jouthwest Quarter of the Southwest Quarter of Section 14; Thence South 2° 05' 30" West for a distance of 353. 5 teet to a 5/8 inch iron pin set with a plastic identification Thence North 52" 46' 55" West for a distance of

235.94 feet to a fy Inch Iron Pin set with a plastic Identification Cap; Thence North 82° 01' 44" West for a distance of 268.62 feet to a Sy Inch iron pin set with a plastic Identification cap; Thence South 70° 34' 59" West for a distance of 572, 37 feet to a 5/4 inch iron pin set with a plastic Identification caps Thence South 74° 02' 59° West for a distance of 195.27 feet to a 5% inch iron pin set with a plastic Identification Cap; Thence South 67° 17' 04" West for a distance of 305. 68 feet to the Iron pin at the true place of beginning of this description, Containing 12. 483 acres of land, more or less, Subject to Highway and any other easements of record. Registered Surveyor No. 4027, from a survey of the premises made in May, 1982 The Basis of bearings used in this description is the bearings shown on a plat of Survey along Rocky Fork Road courses used in a former survey of the original Lutz tract; Reg Surv. 4027 HENRY N. JONES, JR. PHONE 614-332-4353 14964 CLAPPER HOLLOW ROAD LAURELVILLE, OH 43135