

Thence continuing along the grantor's westerly line and along the center of said road the following five courses:

- [1] North 41 degrees 56 minutes 54 seconds West a distance of 91.50 feet to a point;
- [2] North 29 degrees 13 minutes 54 seconds West a distance of 235.10 feet to a point;
- [3] North 46 degrees 17 minutes 54 seconds West a distance of 193.90 feet to a point;
- [4] North 30 degrees 22 minutes 54 seconds West a distance of 207.09 feet to a point, and;
- [5] North 07 degrees 13 minutes 16 seconds East a distance of 225.75 feet to a 1" square iron bar found at the intersection of the centerline of Township Road No. 232 and Township Road No. 136;

Thence leaving the center of Township Road No. 232 and Township Road No. 136 and continuing along a westerly line to the grantor, South 81 degrees 44 minutes 39 seconds East a distance of 676.80 feet to a 5/8" X 30" iron pin with a plastic identification cap set on the west line of the southeast quarter of Section 14;

Thence continuing along the grantor's westerly line and along the west line of the southeast quarter, North 06 degrees 55 minutes 08 seconds East a distance of 1315.08 feet to a 5/8" X 30" iron pin with a plastic identification cap set on the northwest corner of the west half of the southeast quarter and the grantor's northwest corner;

Thence along the grantor's north line and the north line of the west half of the southeast quarter, South 81 degrees 59 minutes 57 seconds East a distance of 1271.04 feet to the place of beginning, containing 0.0632 acre in Section 23 and 87.2201 acres in Section 14, for a total of 87.2833 acres, more or less, and subject to the right of way of Township Road No. 232, Township Road No. 136 and all easements of record.

All 5/8" X 30" iron pins with plastic identification caps set are stamped "Seymour & Associates".

The bearings used in the above described tract were based on east line of the west half of the southeast quarter of Section 14 as bearing South 07 degrees 23 minutes 13 seconds West and are for the determination of angles only.

The above described tract was surveyed by George F. Seymour, Ohio Professional Surveyor No. 6044, May 6, 1995.

Approved - Mathematically Hocking County Engineer's office By-Jy A-Date. 5-9-95

Page 2 of 2

Being a part of the tract of land that is now or formerly in the name of Mark and Dannie Devol as recorded in Official Record 36 at page 466, Hocking County Recorder's Office, said tract being part of the west half of the southeast quarter and part of the southeast quarter of the southwest quarter of Section 14 and part of the northeast quarter of Section 23, T12N, R18W, Laurel Township, Hocking County, State of Ohio and being more particularly described as follows:

Beginning at an iron pin found on the northeast corner of the west half of the southeast quarter of Section 14 and the grantor's northeast corner;

Thence along the east line of the west half of the southeast quarter and the grantor's east line, South 07 degrees 23 minutes 13 seconds West, passing through a 24" Walnut Tree at the southwest corner of the northeast quarter of the southeast quarter at 1321.57 feet, passing through a 5/8" X 30" iron pin with a plastic identification cap set at 2575.43 feet and crossing the centerline of Township Road No. 232 at 2585.03 feet, going a total distance of 2651.43 feet to a 5/8" X 30" iron pin with a plastic identification cap set on the southeast corner of the west half of the southeast quarter and the grantor's southeast corner;

Thence along the south line of Section 14, the north line of Section 23 and the grantor's south line, North 82 degrees 13 minutes 54 seconds West, passing through a 5/8" X 30" iron pin with a plastic identification cap set at 95.20 feet, crossing the center of Township Road No. 232 at 115.20 feet, passing through 5/8" X 30" iron pins with plastic identification caps set at 135.20 feet and 925.13 feet, crossing the center of Township Road No. 232 at 941.13 feet and passing through a 5/8" X 30" iron pin with a plastic identification cap set at 957.13 feet, going a total distance of 1061.85 feet to a 5/8" X 30" iron pin with a plastic identification cap set;

Thence leaving the south line of Section 14 and continuing along the grantor's south line, South 05 degrees 38 minutes 52 seconds East a distance of 7.86 feet to a 5/8" X 30" iron pin with a plastic identification cap set;

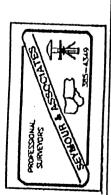
Thence continuing along the grantor's south line, South 82 degrees 06 minutes 06 seconds West a distance of 107.98 feet to a concrete in vitrified clay pipe found on the grantor's most southerly corner;

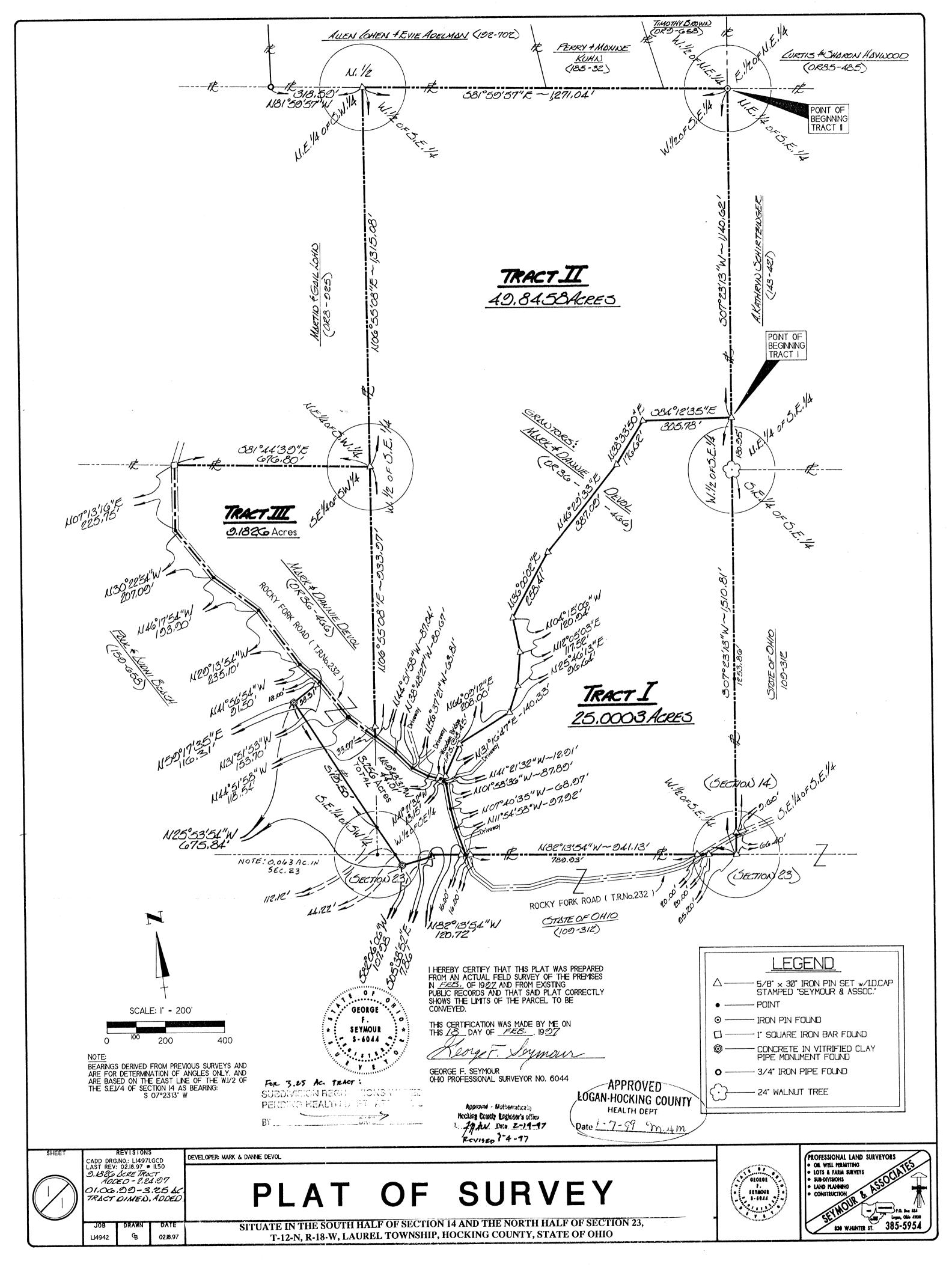
Thence along the grantor's westerly line the following two courses:

- North 25 degrees 53 minutes 54 seconds West, crossing the section line between Section 23 and 14 at 44.22 feet, [1]
- going a total distance of 675.84 feet to a concrete in vitrified clay pipe monument found, and; North 59 degrees 17 minutes 35 seconds East, passing through a 5/8" X 30" iron pin with a plastic identification cap set at 98.31 feet, going a total distance of 116.31 feet to a point in the center of Township Road No. 232: [2] Township Road No. 232;

[continued on page 2]

Page 1 of 2





Being a part of the tract of land that is now or formerly in the name of Mark and Dannie Devol as recorded in Official Record 36 at page 466, Hocking County Recorder's Office, said tract being part of the south half of Section 14 and part of the north half of Section 23, T12N, R18W, Laurel Township, Hocking County, State of Ohio, and being more particularly described as follows:

Beginning at a point in the center of Township Road 232, the south line of the west half of the southeast quarter of Section 14 and the grantor's south line from which a 5/8" X 30" iron pin with a plastic identification cap set on the southeast corner of the west half of the southeast quarter of said section bears South 82 degrees 13 minutes 54 seconds East a distance of 941.13 feet;

Thence leaving the center of said road and along the south line of the west half of the southeast quarter and the grantor's south line, North 82 degrees 13 minutes 54 seconds West, passing through a 5/8" X 30" iron pin with a plastic identification cap set at 16.00 feet, going a total distance of 120.72 feet to a 5/8" X 30" iron pin with a plastic identification cap set;

Thence leaving the south line of the west half of the southeast quarter and continuing along the grantor's line the following four courses:

- 1. South 05 degrees 38 minutes 52 seconds East a distance of 7.86 feet to a 5/8" X 30" iron pin with a plastic identification cap set;
- 2. South 82 degrees 06 minutes 06 seconds West a distance of 107.98 feet to concrete in vitrified clay pipe monument found;
- 3. North 25 degrees 53 minutes 54 seconds West, crossing into Section 14 at 44.22 feet, going a total distance of 675.84 feet to concrete in vitrified clay pipe monument found, and;
- 4. North 59 degrees 17 minutes 35 seconds East, passing through a 5/8" X 30" iron pin with a plastic identification cap set at 98.31 feet, going a total distance of 116.31 feet to a point in the center of Township Road 232;

Thence with a new line along the center of said road the following nine courses:

- 1. South 31 degrees 51 minutes 53 seconds East a distance of 153.70 feet to a point;
- South 31 degrees 51 minutes 58 seconds East distance of 205.58 feet to a point;
- 3. South 38 degrees 48 minutes 27 seconds East a distance of 80.67 feet to a point;
- 4. South 56 degrees 37 minutes 21 seconds East a distance of 63.81 feet to a point;
- 5. South 69 degrees 43 minutes 31 seconds East a distance of 44.01 feet to a point;
- 6. South 41 degrees 21 minutes 32 seconds East a distance of 26.06 feet to a point;
- 7. South 01 degree 58 minutes 36 seconds East a distance of 87.89 feet to a point;
- 8. South 07 degrees 40 minutes 35 seconds East a distance of 68.97 feet to a point, and;
- South 11 degrees 54 minutes 58 seconds East a distance of 97.92 feet to the point of beginning, containing 0.063 acre in Section 23 and 3.193 acres in Section 14, for a total of 3.256 acres, more or less, and subject to the right-of-way of Township Road 232 and all easements of record.

All 5/8" X 30" iron pins with plastic identification caps set are stamped "Seymour & Associates".

The bearings used in the above described tract were based on the east line of the west half of the southeast quarter of Section 14 as bearing South 07 degrees 23'minutes 13 seconds West and are for the determination of angles only.

The above described tract was surveyed by George F. Seymour, Ohio Professional Surveyor No. 6044, in February of 1997.

Approved - Mathematically Hocking County Engineer's Office

BY MAN DATE 1-7-99 Providing Health Dot Approval Gee Plat



Being a part of the tract of land that is now or formerly in the name of Mark and Dannie Devol as recorded in Official Record 36 at page 466, Hocking County Recorder's Office, said tract being part of the east half of the southwest quarter of Section 14, T12N, R18W, Laurel Township, Hocking County, State of Ohio, and being more particularly described as follows:

Beginning at a 5/8" X 30" iron pin with a plastic identification cap set on the northeast corner of the southeast quarter of the southwest quarter of Section 14 and a corner to the grantor;

Thence with a new line along the east line of the southeast quarter of the southwest quarter, South 06 degrees 55 minutes 08 seconds West, passing through a 5/8" X 30" iron pin with a plastic identification cap set at 900.00 feet, going a total distance of 933.97 feet to a point in the center of Township Road 232;

Thence along the center of said road the following seven courses:

- 1. North 44 degrees 51 minutes 58 seconds West a distance of 118.54 feet to a point;
- 2. North 31 degrees 51 minutes 53 seconds West a distance of 153.70 feet to a point;
- 3. North 41 degrees 56 minutes 54 seconds West a distance of 91.50 feet to a point;
- 4. North 29 degrees 13 minutes 54 seconds West a distance of 235.10 feet to a point;
- 5. North 46 degrees 17 minutes 54 seconds West a distance of 193.90 feet to a point;
 6. North 30 degrees 22 minutes 54 seconds West a distance
- 6. North 30 degrees 22 minutes 54 seconds West a distance of 207.09 feet to a point, and;
 7. North 07 degrees 13 minutes 16 seconds East a distance
- of 225.75 feet to a 1" square iron bar found on the north line of the southeast quarter of the southwest quarter;

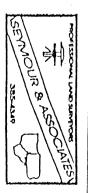
Thence leaving the center of said road and along the north line of the southeast quarter of the southwest quarter, South 81 degrees 44 minutes 39 seconds East a distance of 676.80 feet to the place of beginning, containing 9.1826 acres, more or less, and subject to the right of way of Township Road 232 and all easements of record.

All 5/8" X 30" iron pins with plastic identification caps set are stamped "Seymour & Associates".

The bearings used in the above described tract were based on east line of the west half of the southeast quarter of Section 14 as bearing South 07 degrees 23 minutes 13 seconds West and are for the determination of angles only.

The above described tract was surveyed by George F. Seymour, Ohio Professional Surveyor No. 6044, in February of 1997.

Approved - Mathematically Hocking County Engineer's office By K_FAL Date 3-4-97



Being a part of the tract of land that is now or formerly in the name of Mark and Dannie Devol as recorded in Official Record 36 at page 466, Hocking County Recorder's Office, said tract being part of the west half of the southeast quarter of Section 14, T12N, R18W, Laurel Township, Hocking County, State of Ohio, and being more particularly described as follows:

Beginning at an iron pin found on the northeast corner of the west half of the southeast quarter of Section 14 and the grantor's northeast corner;

Thence along the east line of the west half of the southeast quarter and the grantor's east line, South 07 degrees 23 minutes 13 seconds West a distance of 1140.62 feet to a 5/8" X 30" iron pin with a plastic identification cap set;

Thence leaving the east line of the west half of the southeast quarter and the grantor's east line and with a new line through the grantor's land the following nine courses:

- 1. North 84 degrees 12 minutes 35 seconds West a distance of 305.78 feet to a 5/8" X 30" iron pin with a plastic identification cap set;
- 2. South 38 degrees 33 minutes 50 seconds West a distance of 176.62 feet to a 5/8" X 30" iron pin with a plastic identification cap set;
- 3. South 46 degrees 29 minutes 33 seconds West a distance of 387.09 feet to a 5/8" X 30" iron pin with a plastic identification cap set;
- 4. South 36 degrees 00 minutes 02 seconds West a distance of 258.41 feet to a 5/8" X 30" iron pin with a plastic identification cap set;
- 5. South 04 degrees 15 minutes 06 seconds East a distance of 120.94 feet to a 5/8" X 30" iron pin with a plastic identification cap set;
- 6. South 12 degrees 05 minutes 03 seconds West a distance of 117.52 feet to a 5/8" X 30" iron pin with a plastic identification cap set;
- 7. South 25 degrees 46 minutes 13 seconds West a distance of 96.64 feet to a 5/8" X 30" iron pin with a plastic identification cap set;
- 8. South 66 degrees 09 minutes 12 seconds West a distance of 208.00 feet to a 5/8" X 30" iron pin with a plastic identification cap set, and;
- identification cap set, and; 9. South 31 degrees 16 minutes 47 seconds West, passing through a 5/8" X 30" iron pin with a plastic identification cap set at 121.88 feet, going a total distance of 140.33 feet to a point in the center of Township Road 232;

Thence continuing with a new line along the center of said road the following five courses:

- North 41 degrees 21 minutes 32 seconds West a distance of 13.15 feet to a point in the center of a wooden bridge;
- 2. North 69 degrees 43 minutes 31 seconds West a distance of 44.01 feet to a point;
- 3. North 56 degrees 37 minutes 21 seconds West a distance of 63.81 feet to a point;
- 4. North 38 degrees 48 minutes 27 seconds West a distance of 80.67 feet to a point, and;
- 5. North 44 degrees 51 minutes 58 seconds West a distance of 87.04 feet to a point on the west line of the west half of the southeast quarter;

[continued on page 2]

Page 1 of 2

Thence leaving the center of said road and continuing with a new line through the grantor's land and along the west line of the west half of the southeast quarter, North 06 degrees 55 minutes 08 seconds East, passing through a 5/8" X 30" iron pin with a plastic identification cap set at 33.97 feet, going a total distance of 933.97 feet to a 5/8" X 30" iron pin with a plastic identification cap set on a corner to the grantor;

Thence continuing along the west line of the west half of the southeast quarter and along the grantor's westerly line, North 06 degrees 55 minutes 08 seconds East a distance of 1315.08 feet to a 5/8" X 30" iron pin with a plastic identification cap set on the northwest corner of the west half of the southeast quarter and the grantor's northwesterly corner;

Thence along the grantor's north line and the north line of the west half of the southeast quarter, South 81 degrees 59 minutes 57 seconds East a distance of 1271.04 feet to the place of beginning, containing 49.8458 acres, more or less, and subject to the right of way of Township Road 232 and all easements of record.

All 5/8" X 30" iron pins with plastic identification caps set are stamped "Seymour & Associates".

The bearings used in the above described tract were based on east line of the west half of the southeast quarter of Section 14 as bearing South 07 degrees 23 minutes 13 seconds West and are for the determination of angles only.

The above described tract was surveyed by George F. Seymour, Ohio Professional Surveyor No. 6044, in February of 1997.

Approved - Mathematically Nocting County Engineer's office By CL-FAL Date 2-1997

Being a part of the tract of land that is now or formerly in the name of Mark and Dannie Devol as recorded in Official Record 36 at page 466, Hocking County Recorder's Office, said tract being part of the west half of the southeast quarter of Section 14, T12N, R18W, Laurel Township, Hocking County, State of Ohio, and being more particularly described as follows:

Beginning at a 5/8" X 30" iron pin with a plastic identification cap set on the east line of the west half of the southeast quarter of Section 14 and the grantor's east line from which an iron pin found on the northeast corner of the west half of the southeast quarter of said section bears, North 07 degrees 23 minutes 13 seconds West a distance of 1140.62 feet;

Thence along the east line of the west half of the southeast quarter and the grantor's east line, South 07 degrees 23 minutes 13 seconds West, passing through a 24" Walnut Tree on the northwest corner of the southeast quarter of the southeast quarter at 180.95 feet, passing through a 5/8" X 30" iron pin with a plastic identification cap set at 1434.81 feet and crossing the center of Township Road 232 at 1444.41 feet, going a total distance of 1510.81 feet to a 5/8" X 30" iron pin with a plastic identification cap set on the south line of Section 14 and the grantor's southeast corner;

Thence along the south line of Section 14 and the grantor's south line, North 82 degrees 13 minutes 54 seconds West, passing through a 5/8" X 30" iron pin with a plastic identification cap set at 95.20 feet, crossing the centerline of Township Road 232 at 115.20 feet, and passing through 5/8" X 30" iron pins with plastic identification caps set at 135.20 feet and 925.13 feet, going a total distance of 941.13 feet to a point in the center of Township Road 232;

Thence leaving the south line of Section 14 and the grantor's south line and with a new line along the center of said road the following four courses:

- 1. North 11 degrees 54 minutes 58 seconds West a distance of 97.92 feet to a point;
- 2. North 07 degrees 40 minutes 35 seconds West a distance of 68.97 feet to a point;
- 3. North 01 degree 58 minutes 36 seconds West a distance of 87.89 feet to a point, and;
- 4. North 41 degrees 21 minutes 32 seconds West a distance of 12.91 feet to a point;

Thence leaving the center of said road and continuing with a new line through the grantor's land the following nine courses:

 North 31 degrees 16 minutes 47 seconds East, passing through a 5/8" X 30" iron pin with a plastic identification cap set at 18.45 feet, going a total distance of 140.33 feet to a 5/8" X 30" iron pin with a plastic identification cap set;

[continued on page 2]

Page 1 of 2

- 2. North 66 degrees 09 minutes 12 seconds East a distance of 208.00 feet to a 5/8" X 30" iron pin with a plastic identification cap set;
- 3. North 25 degrees 46 minutes 13 seconds East a distance of 96.64 feet to a 5/8" X 30" iron pin with a plastic identification cap set;
- 4. North 12 degrees 05 minutes 03 seconds East a distance of 117.52 feet to a 5/8" X 30" iron pin with a plastic identification cap set;
- 5. North 04 degrees 15 minutes 06 seconds West a distance of 120.94 feet to a 5/8" X 30" iron pin with a plastic identification cap set;
- 6. North 36 degrees 00 minutes 02 seconds East a distance of 258.41 feet to a 5/8" X 30" iron pin with a plastic identification cap set;
- 7. North 46 degrees 29 minutes 33 seconds East a distance of 387.09 feet to a 5/8" X 30" iron pin with a plastic identification cap set;
- 8. North 38 degrees 33 minutes 50 seconds East a distance of 176.62 feet to a 5/8" X 30" iron pin with a plastic identification cap set, and;
- 9. South 84 degrees 12 minutes 35 seconds East a distance of 305.78 feet to the place of beginning, containing 25.0003 acres, more or less, and subject to the right of way of Township Road 232 and all easements of record.

All 5/8" X 30" iron pins with plastic identification caps set are stamped "Seymour & Associates".

The bearings used in the above described tract were based on east line of the west half of the southeast quarter of Section 14 as bearing South 07 degrees 23 minutes 13 seconds West and are for the determination of angles only.

The above described tract was surveyed by George F. Seymour, Ohio Professional Surveyor No. 6044, in February of 1997.

Approved - Mathematically Hocking County Engineer's office

LAUREL 23 2946Ac.

BERRY & ASSOCIATES MICHAEL Professional Land Surveyor 9. 0. Box1127 - E. Hunter St. 385-3279 LOGAN , OHIO 43138 BESUG A PART OF THE SW'A OF THE NW/A OF SEC. 23, LANKEL TUP., T-12M, R-18W, MOCKING (O, , OHIO NOW: CEVED BEAKENES ARE BASED ON THE JOURN LINE OF THE S/2 OF THE NW/A AS EUNIDUG DUE REAST & WEST. 530°N'15"E -SP XORTAWEGTERLY CORLER OF 68.62 5.0022 AC. YEACT, O.R. VOL. 44, 80.730 V. ÈC. GEOUE 5. ÉM. COLTER O.S. VOL. A4, 56. 726 O.S. VOL. 23,56,187 SZT° SIB'E X(12°52'50"W-253.30 290.60' 0.2946 Ac. (St. OF O.R. VOL. AA, 20.0 -3<u>-</u>-56.736) IEST 88.09 50 100 Approved - Mathematically# (SCALE : 1"=100") Hocking County Engineer's office By 12-)H . Date 9-23-94 0 = 1/2" about Part (PREVISORAL SET) MICHA' BE' S * CONDITIONAL APPROVAL/TRANSFER-Not to be used as separate building site or transferred as an independent parcel in the REFERENCES: future without Planning Commission and/k tosith Dopt opproval. For this TRACT & pouriedor COUNTY TAX PLATS of 5.00er Ac. THACT SURVICISS OF RECORD 1880 PLAT RECORDS PLAT PREPADED FROM SURVEY DEEDS (ASNOLID) MADE A.G. 31, 1993, BY: 4 ONISO REG. SUEV. SVOK ND. 6803 HILLING CHILLING

ł

 \cap

Being a part of a 5.0022 Ac. tract last transferred in Vol. 44, Pg. 736, Hocking Co. Official Records, situated in the SW 1/4 of the NW 1/4 of Sec. 23, Laurel Twp., T-12 N, R-18 W, Hocking Co., Ohio, and being more particularly described as follows:

Beginning at a point in the center of Co. Rd. No. 9, said point being the northwesterly corner of said 5.0022 Ac. tract described in Vol. 44, Pg. 736;

Thence, with the center of said Co. Rd. No. 9 the following two (2) courses:

1) S 30° 11' 15" E a distance of 68.64 ft. to a point;

2) S 27° 51' 18" E a distance of 253.30 ft. to a point;

Thence, leaving Co. Rd. No. 9 and with part of the westerly boundary of the previously cited 5.0022 Ac. tract the following two (2) courses:

1) West, passing an iron pin previously set at 20.00 ft., going a total distance of 88.09 ft. to an iron pin جمهر محرب همین

2) N 12° 52' 50" W a distance of 290.60 ft. to the place of beginning, containing 0.2946 acres, more or less, and being subject to the right-of-way of Co. Rd. No. 9 and all valid easements.

Cited bearings are based on the south line of the S 1/2 of the NW 1/4 of Sec. 23 as running due East & West.

All iron pins described as being previously set are $1/2" \times 30"$ with an attached plastic identification cap.

The above description is the result of an actual survey made by Michael P. Berry, Ohio Registered Surveyor No. 6803, on August 31, 1993.

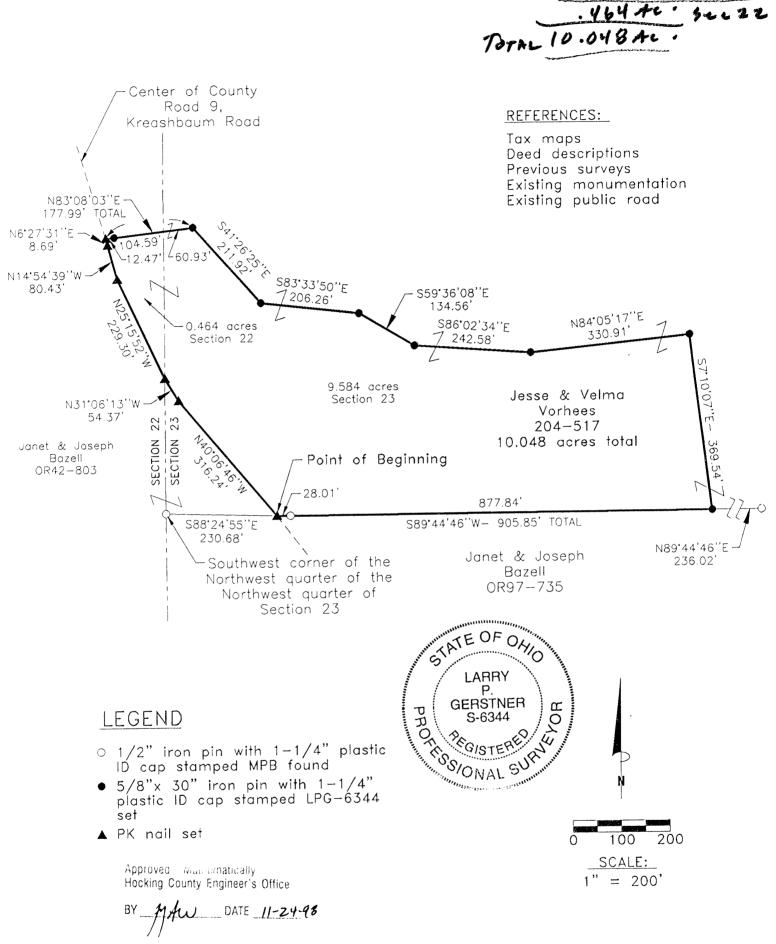
Approved - Mathematically + Hocking County Engineer's office By R_JH Late 737-94

#6803 Michael P. Berry

* CONDITIONAL APPROVAL/TRANSFER-Not to be used as separate building site or transferred as an independent parcel in the future without Planning Commission and/or health Dept. approval. FORTHIS TRACT & Remainden of 5.0022 Ac. TRACT

LAUREL 22

Situated in Laurel Township, Hocking County, Ohio; being part of the Northwest quarter of the Northwest quarter of Section 23, and part of the Northeast quarter of the <u>Northeast quarter</u> of Section 22, both of Township 12, Range 18. 1.584AL. 10023



REFERENCE BEARING:

The West line of Section 23 as North 0 degrees 15 minutes 14 seconds West. Bearings are based upon an assumed meridian and are to denote angles only.

CERTIFICATION:

I hereby certify that an actual survey was made under my supervision of the premises shown hereon on the 20th day of November, 1998 and that the plat is a correct representation of the premises as described by said survey.

any Surveyor No. 6344 Registered

Survey by:

Larry P. Gerstner - Engineering and Surveying 9 East Second Street, Suite A, Logan, Ohio 43138 (740) 385-4260

SURVEY DESCRIPTION OF A 10.048 ACRE TRACT FOR JESSE AND VELMA VORHEES

Situated in Laurel Township, Hocking County, Ohio; being part of the Northwest quarter of the Northwest quarter Section 23, and part of the Northeast quarter of the Northeast quarter of Section 22, both of Township 12, Range 18; and being more particularly described as follows:

Commencing for reference at a ¹/₂" iron pin with 1-1/4" plastic ID cap stamped MPB found at the Southwest corner of the Northwest quarter of the Northwest quarter of Section 23; thence leaving the West line of Section 23 South 88 degrees 24 minutes 55 seconds East a distance of 230.68 feet to a PK nail set in the center of County Road 9, Kreashbaum Road, and being the point of **Beginning** of the tract of land to be described;

thence with the center of said County Road 9 the following five bearings and distances:

1) North 40 degrees 06 minutes 46 seconds West a distance of 316.24 feet to a PK nail set;

2) North 31 degrees 06 minutes 13 seconds West a distance of 54.37 feet to a PK nail set on the West line of Section 23;

3) going into Section 22 North 25 degrees 15 minutes 52 seconds West a distance of 229.30 feet to a PK nail set;

4) North 14 degrees 54 minutes 39 seconds West a distance of 80.43 feet to a PK nail set;

5) North 6 degrees 27 minutes 31 seconds East a distance of 8.69 feet to a PK nail set;

thence leaving the center of said County Road 9 North 83 degrees 08 minutes 03 seconds East a distance of 177.99 feet to a 5/8" iron pin set, passing a 5/8" iron pin set at a distance of 12.47 feet and passing back into Section 23 at a distance of 117.06 feet;

thence South 41 degrees 26 minutes 25 seconds East a distance of 211.92 feet to a 5/8" iron pin set; thence South 83 degrees 33 minutes 50 seconds East a distance of 206.26 feet to a 5/8" iron pin set; thence South 59 degrees 36 minutes 08 seconds East a distance of 134.56 feet to a 5/8" iron pin set; thence South 86 degrees 02 minutes 34 seconds East a distance of 242.58 feet to a 5/8" iron pin set; thence North 84 degrees 05 minutes 17 seconds East a distance of 330.91 feet to a 5/8" iron pin set; thence South 7 degrees 10 minutes 07 seconds East a distance of 369.54 feet to a 5/8" iron pin set; from which a ½" iron pin with 1-1/4" plastic ID cap stamped MPB found bears North 89 degrees 44 minutes

46 seconds East at a distance of 236.02 feet;

thence South 89 degrees 44 minutes 46 seconds West a distance of 905.85 feet to the point of beginning, passing a $\frac{1}{2}$ " iron pin with 1-1/4" plastic ID cap stamped MPB found at a distance of 877.84 feet, containing 10.048 acres more or less with 9.584 acres more or less being in Section 23 and .464 acres more or less being in Section 22, and being subject to the public easement of said County Road 9 and any other public or private easements of record.

The above 10.048 acre survey is intended to describe part of the remaining 29.1277 acre surveyed tract as deeded to Jesse and Velma Vorhees, deed reference Volume 204, Page 517, Hocking County Recorder's Office. This survey was based upon information obtained from tax maps, deed descriptions, previous surveys, existing monumentation, and an existing public road. The reference bearing for this survey is the West line of Section 23 as North 0 degrees 15 minutes 14 seconds West. Bearings are based upon an assumed meridian and are to denote angles only. All iron pins set by this survey are 5/8" by 30" and are capped by a 1-1/4" plastic identification cap stamped LPG-6344. The above described property was surveyed by Larry P. Gerstner, Ohio Registered Surveyor No. 6344, on November 20, 1998.

STATE OF OHIO LARRY GERSTNER œ PRU -6344 0 ્રશ્ SIONAL

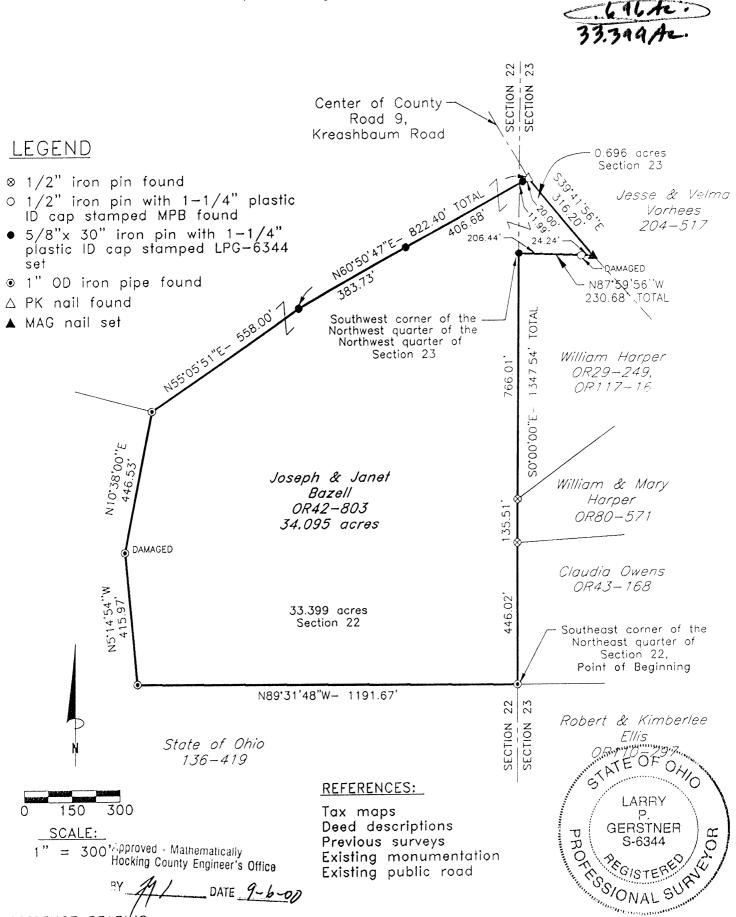
Approved - Mathematically Hocking County Engineer's Office

DATE /1-24-98

Survey by: Larry P. Gerstner - Engineering and Surveying ast Second Street, Suite A, Logan, Ohio 43138 385-4260

LAUREL 22

34.095 Ac. Situated in Laurel Township, Hocking County, Ohio; being part of the East half of the Northeast quarter of Section 22 and part of the Northwest quarter of the Northwest quarter of Section 23, both of Township 12, Range 18.



REFERENCE BEARING:

The East line of the South half of the East half of the Northeast quarter of Section 22 as South 0 degrees 00 minutes 00 seconds East. Bearings are based upon an assumed meridian and are to denote angles only.

CERTIFICATION:

I hereby certify that an actual survey was made under my supervision of the premises shown hereon on the 9th day of May, 2000 and the 29th day of August, 2000 and that the plat is a correct representation of the premises as described by said survey.

Key r No. allo 20 6344 Surveyor Registered

Survey by:

Larry P. Gerstner - Engineering and Surveying 9 East Second Street, Suite A, Logan, Ohio 43138 (740) 385-4260

SURVEY DESCRIPTION OF A 34.095 ACRE TRACT FOR MIKE AND JANET BAZELL

Situated in Laurel Township, Hocking County, Ohio; being part of the East half of the Northeast quarter of Section 22 and part of the Northwest quarter of the Northwest quarter of Section 23, both of Township 12 and Range 18; and being more particularly described as follows:

Beginning at a 1" OD iron pipe found at the Southeast corner of the Northeast quarter of Section 22; thence leaving the East line of Section 22 North 89 degrees 31 minutes 48 seconds West a distance of 1191.67 feet to a 1" OD iron pipe found;

thence North 5 degrees 14 minutes 54 seconds West a distance of 415.97 feet to a damaged 1" OD iron pipe found;

thence North 10 degrees 38 minutes 00 seconds East a distance of 446.53 feet to a 1" OD iron pipe found;

thence North 55 degrees 05 minutes 51 seconds East a distance of 558.00 feet to a 5/8" iron pin set;

thence North 60 degrees 50 minutes 47 seconds East a distance of 822.40 feet to a PK nail found in the center of County Road 9, Kreashbaum Road, passing 5/8" iron pins set at distances of 383.73 feet and 802.40 feet, and passing into Section 23 at a distance of 790.41 feet;

thence with the center of said County Road 9 South 39 degrees 41 minutes 56 seconds East a distance of 316.20 feet to a MAG nail set;

thence leaving the center of said County Road 9 North 87 degrees 59 minutes 56 seconds West a distance of 230.68 feet to a 5/8" iron pin set at the Southwest corner of the Northwest quarter of the Northwest quarter of Section 23 and passing a damaged 1/2" iron pin with 1-1/4" plastic ID cap stamped MPB found at a distance of 24.24 feet;

thence with the common line of Sections 23 and 22 South 0 degrees 00 minutes 00 seconds East a distance of 1347.54 feet to the point of beginning, passing 1/2" iron pins found at distances of 766.01 feet and 901.52 feet, containing 34.095 acres more or less with 33.399 acres more or less being in Section 22 and .696 acres more or less being in Section 23, and subject to the public easement of said County Road 9 and any other public or private easements of record.

The above 34.095 acre survey is intended to describe part of the 80.86 acre tract as deeded to Joseph and Janet Bazell, deed reference Volume OR42, Page 803, Hocking County Recorder's Office. This survey was based upon information obtained from tax maps, deed descriptions, previous surveys, existing monumentation, and an existing public road. The reference bearing for this survey is the East line of the South half of the East half of the Northeast quarter of Section 22 as South 0 degrees 00 minutes 00 seconds East. Bearings are based upon an assumed meridian and are to denote angles only. All iron pins set by this survey are 5/8" by 30" and are capped by a 1-1/4" plastic identification cap stamped LPG-6344. The above described property was surveyed by Larry P. Gerstner, Ohio Registered Surveyor No. 6344, on May 9, 2000 and August 29, 2000.

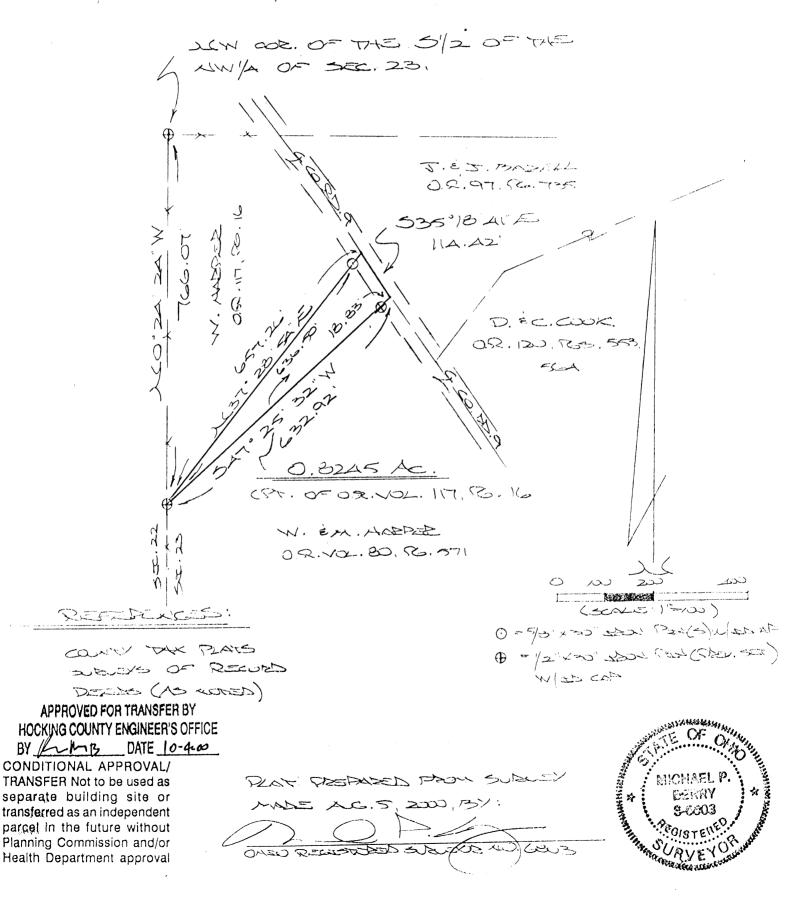
STATE OF OHIO LARRY P GERSTNER PROTESSIONAL Ω S

Approved - Mathematically Hocking County Engineer's Office

any P. Deathe

Survey by: Larry P. Gerstner - Engineering and Surveying 9 East Second Street, Suite A, Logan, Ohio 43138 385-4260 BEILO A PLET OF THE 5/2 OF THE LIN /2 OF SEC. 23, LAUREL TUD., T-12N, R-18W, MODELING CO., 0450

NOTE CITES BERELASE ARE BARE AN THE SUM LIDE OF THE 5/2 OF THE AW/A AS AND SHE EAST & WEAT.



Being a part of the tract of land last transferred in Vol. 117, Pg. 16, Hocking Co. Official Records, situated in the S 1/2 of the NW 1/4 of Sec. 23, Laurel Twp., T-12N, R-18W, Hocking Co., Ohio, and being more particularly described as follows:

Beginning at an iron pin previously set on the southern-most corner of the 5.000 Ac. tract described in O.R. Vol. 117, Pg. 16, said pin being referenced by an iron pin previously set on the NW corner of said S 1/2 of the NW 1/4 which bears N 0 degrees 24' 24" W a distance of 766.07 ft.;

Thence, with a new line, N 37 degrees 28' 54" E, passing an iron pin set at 636.50 ft., going a total distance of 657.26 ft. to a point in the center of Co. Rd. No. 9;

Thence, with the center of said Co. road, S 35 degrees 18' 41" E a distance of 114.42 ft. to a point;

Thence, with the easterly line of the previously cited 5.000 Ac. tract, S 47 degrees 25' 32" W, passing an iron pin previously set at 18.83 ft., going a total distance of 632.92 ft. to the place of beginning, containing 0.8245 acre, more or less.

Cited bearings are based on the south line of the S 1/2 of the NW 1/4 as running due East and West.

All iron pins described as being set are 5/8" X 30" with an attached plastic identification cap.

All iron pins described as being previously set are 1/2" X 30" with an attached plastic identification cap.

The above description is the result of an actual survey made by Michael P. Berry, Ohio Registered Surveyor No. 6803, on August 5, 2000.

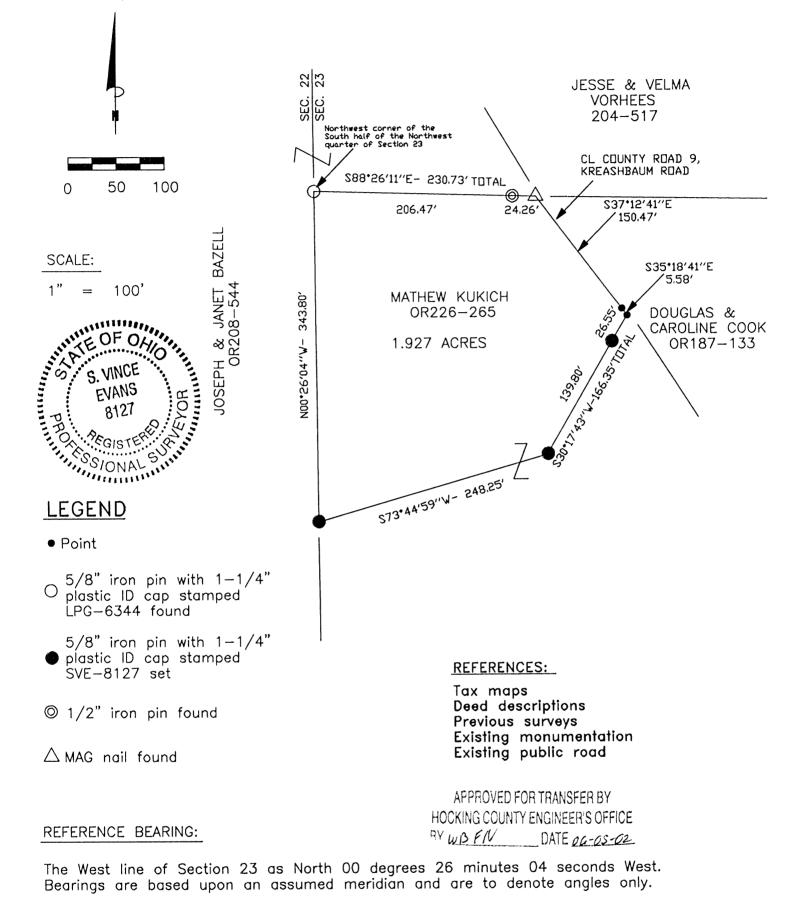
Approved - Mathematically HockIng County Engineer's Office BY <u>L-MB</u> DATE <u>10-4-00</u>

#6803 Michael P. Berry

CONDITIONAL APPROVAL/ TRANSFER Not to be used as separate building site or transferred as an independent parcel in the future without Planning Commission and/or Health Department approval

PLAT OF A 1.927 ACRE TRACT FOR MATHEW KUKICH

Situated in Laurel Township, Hocking County, Ohio; being part of the South half of the Northwest quarter of Section 23, Township 12, Range 18.



CERTIFICATION:

I hereby certify that an actual survey was made under my supervision of the premises shown hereon on the 3rd day of May , 2002 and that the plat is a correct representation of the premises as described by said survey.

¢ Vane Cur >,

Registered Surveyor No. 8127

Survey by:

SVE Surveying — S. Vince Evans P.S. 8127 37381 Davis Chapel Road, Logan, Ohio 43138 Phone (740) 380-3884 FAX (740) 380-0134

SURVEY DESCRIPTION OF A 1.927 ACRE TRACT FOR MATHEW KUKICK

Situated in Laurel Township, Hocking County, Ohio. Being part of the South half of the Northwest quarter of Section 23, Township 12, Range 18 and being more particularly described as follows:

Being part of a 4.18 acre tract as described in deed book volume OR226, page 265, to Mathew Kukich.

Beginning at a 5/8" iron pin found at the Northwest corner of the South half of the Northwest quarter of Section 23 of Laurel Township;

Thence South 88 degrees 26 minutes 11 seconds East a distance of 230.73 feet to a MAG nail found in the centerline of County Road 9 (Kreashbaum Road), and passing a 1/2" iron pin found at a distance of 206.47 feet;

Thence with the centerline of County Road 9, South 37 degrees 12 minutes 41 seconds East a distance of 150.47 feet to a point;

Thence with the centerline of County Road 9, South 35 degrees 18 minutes 41 seconds East a distance of 5.58 feet to a point;

Thence leaving the centerline of County Road 9, South 30 degrees 17 minutes 43 seconds West a distance of 166.35 feet to a 5/8" iron pin set and passing a 5/8" iron pin set at a distance of 26.55 feet;

Thence South 73 degrees 44 minutes 59 seconds West a distance of 248.25 feet to a 5/8" iron pin set on the west line of Section 23;

Thence North 00 degrees 26 minutes 04 seconds West a distance of 343.80 feet to the point of beginning and containing 1.927 acres, more or less, subject to the public easements of County Road 9 and any other public or private easements of record.

The above 1.927 acre survey was based upon information obtained from tax maps, deed descriptions, previous surveys, existing monumentation and existing public roads. The reference bearing for this survey is the West line of Section 23 as North 00 degrees 26 minutes 04 seconds West. Bearings are based upon an assumed meridian and are to denote angles only.


All iron pins set by this survey are 5/8" X 30" and are capped by a 1-1/4" plastic identification cap stamped "SVE-8127".

The above described property was surveyed by S. Vince Evans, Ohio Registered Surveyor No. 8127, on May 3, 2002.

Vince Evans, P. S. 8127

Surveyed by: SVE Surveying

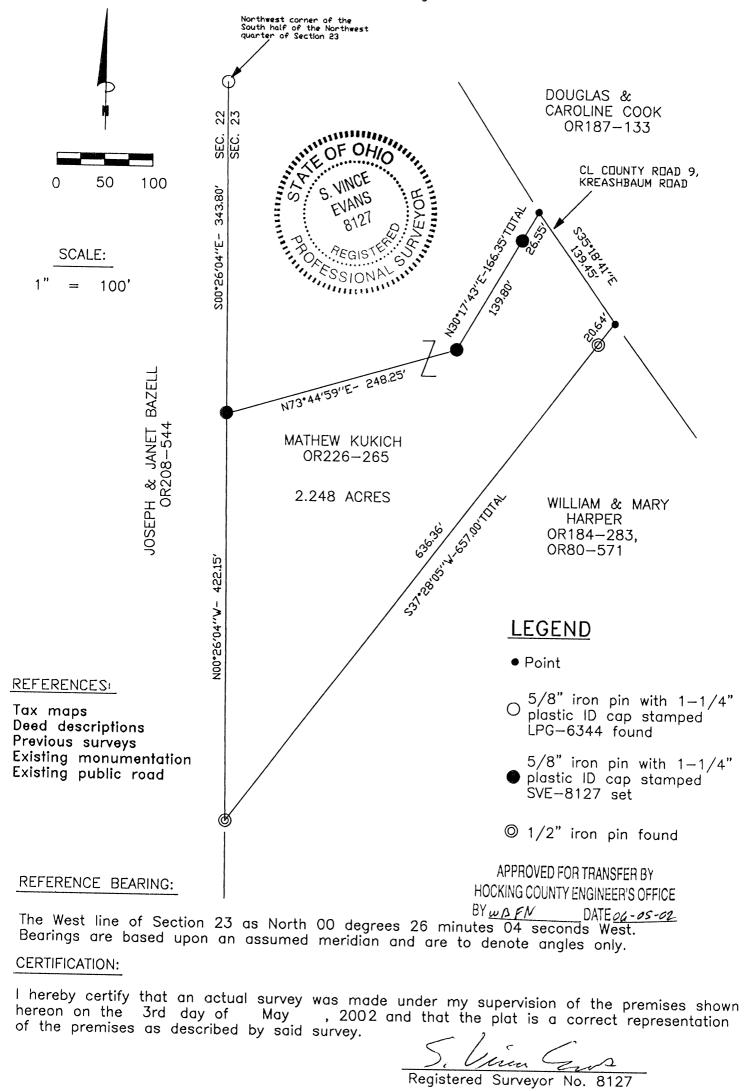
S. Vince Evans, P. S. 8127 37381 Davis Chapel Road Logan, Ohio 43138 Phone (740) 380-3884 FAX (740) 380-0134



Situated in Laurel Township, Hocking County, Ohio; being part of the South half of the Northwest quarter of Section 23, Township 12, Range 18.

Louref Sec. 23

2.248 Ac.



SVE Surveying — S. Vince Evans P.S. 8127 37381 Davis Chapel Road, Logan, Ohio 43138 Phone (740) 380—3884 FAX (740) 380—0134

Survey by:

SURVEY DESCRIPTION OF A 2.248 ACRE TRACT FOR MATHEW KUKICK

Situated in Laurel Township, Hocking County, Ohio. Being part of the South half of the Northwest quarter of Section 23, Township 12, Range 18 and being more particularly described as follows:

Being part of a 4.18 acre tract as described in deed book volume OR226, page 265, to Mathew Kukich.

Commencing for reference at a 5/8" iron pin found at the Northwest corner of the South half of the Northwest quarter of Section 23 of Laurel Township;

Thence with the west line of Section 23, South 00 degrees 26 minutes 04 seconds East a distance of 343.80 feet to a 5/8" iron pin set and being the **point of beginning** of the tract of land to be described;

Thence North 73 degrees 44 minutes 59 seconds East a distance of 248.25 feet to a 5/8" iron pin set;

Thence North 30 degrees 17 minutes 43 seconds East a distance of 166.35 feet to a point in the centerline of County Road 9 (Kreashbaum Road), and passing a 5/8" iron pin set at a distance of 139.80 feet;

Thence with the centerline of County Road 9, South 35 degrees 18 minutes 41 seconds East a distance of 139.45 feet to a point;

Thence leaving the centerline of County Road 9, South 37 degrees 28 minutes 05 seconds West a distance of 657.00 feet to a 1/2" iron pin found on the west line of Section 23, and passing a 1/2" iron pin found at a distance of 20.64 feet;

Thence North 00 degrees 26 minutes 04 seconds West a distance of 422.15 feet to the point of beginning and containing 2.248 acres, more or less, subject to the public easements of County Road 9 and any other public or private easements of record.

The above 2.248 acre survey was based upon information obtained from tax maps, deed descriptions, previous surveys, existing monumentation and existing public roads. The reference bearing for this survey is the West line of Section 23 as North 00 degrees 26 minutes 04 seconds West. Bearings are based upon an assumed meridian and are to denote angles only.


All iron pins set by this survey are 5/8" X 30" and are capped by a 1-1/4" plastic identification cap stamped "SVE-8127".

The above described property was surveyed by S. Vince Evans, Ohio Registered Surveyor No. 8127, on May 3, 2002.

him

S. Vince Evans, P. S. 8127

Surveyed by: SVE Surveying S. Vince Evans, P. S. 8127 37381 Davis Chapel Road Logan, Ohio 43138 Phone (740) 380-3884 FAX (740) 380-0134



APPROVED FOR TRANSFER BY HOCKING COUNTY ENGINEER'S OFFICE BY <u>WB FN</u> DATE <u>06-05-02</u>

SEE 23, LANKEL MID ---23 SEE. 23, LAUREL TWP., T-12N, R-18W, HOURENE CO., OHIO NORE: CERED BENERIES ARE BASED ON THE SOUTH LEVE OF THE S/2 OF THE NW/A OF SEC. 23 AS BANJAKS DUE EAST & WEST. S. TAXLOR, VENSIELES 23 0, 2. 102. 13, 56.876 100 100 CHER STAT (ECALE: 1"=200") () = /2" IBON PIN(S) W/ ID CAD 61 @ = 3ROWS PEPE(FD.) 19 He 510°11'A3'E 37.83 (85°13'57"E 522.10' 59'E 665.75 39.15 550°07'31'WZ 5A6°55' AO'E 54.61 AA.16 2. TAVISE, JASSE 0.2. VOL. 13, SC. 876 8.000 ACRES SIA°SA OOE (ST. OF O.R. VUL. 13, SE. 876) 377.07 \odot 788.97. WEST SW COR. OF THE 5/2 OF S. TAXLOR, TRUSTEE THIS NW/A OF SEC. 23, 02. 102. 13, 56.876 4 2 LAUREL TWP. REFERENCES : COUNTY TAX PLATO SURVERS OF RECORD Approved - Mathematically Hocking County Engineer's office By PHY Date 6-2893 1820 PLAT RECORDS DEEDS (AS NOTED) 1 Sugar ... INTRA OF AN **O**f PLAT. PESARED. FROM SURVEY MICHAEL F MADE JUNE 1, 1993, BY: 1112 BERRO Z, MARRAR SUN Oto SECTORES - 100. 6803 SID LEXT

TRACT "G"

Being a part of a tract of land described in Vol. 13, Pg. 876, Hocking Co. Official Records, situated in the S¹/₂ of the NW¹/₄ of Sec. 23, Laurel Twp., T-12N, R-18W, Hocking Co., Ohio, and being more particulary described as follows:

Beginning at an iron pipe found on the SW corner of said S_2^{1} of the NW4;

Thence, with the west line of Sec. 23, N 0° 24' 24" W a distance of 446.08 ft. to an iron pin set;

Thence, with a new line, N 85^o 13^v 57^w E, passing an iron pin set at 665.75 ft., going a total distance of 685.75 ft, to a point in the center of Co. Rd, No. 9;

Thence with the center of said county road the following three (3) courses:

1) S 10° 11' 43" E a distance of 37.83 ft. to a point;

2) S 22° 10' 59" E a distance of 39.15 ft. to a point;

3) S 46° 55 M 40° E a distance of 44.16 ft. to a point;

Thence, leaving said county road, S 50° 07' 31" W a distance of 54.64 ft. to an iron pin set;

Thence S 14° 54% 00^W E a distance of 377.07 ft, to an iron pin set on the south line of said S¹₂ of the NW¹₄;

Thence, with said south line, West a distance of 788.97 ft. to the place of beginning, containing 8,000 acres, more or less, and being subject to the right-of-way of Co. Rd, No, 9 and all valid easements.

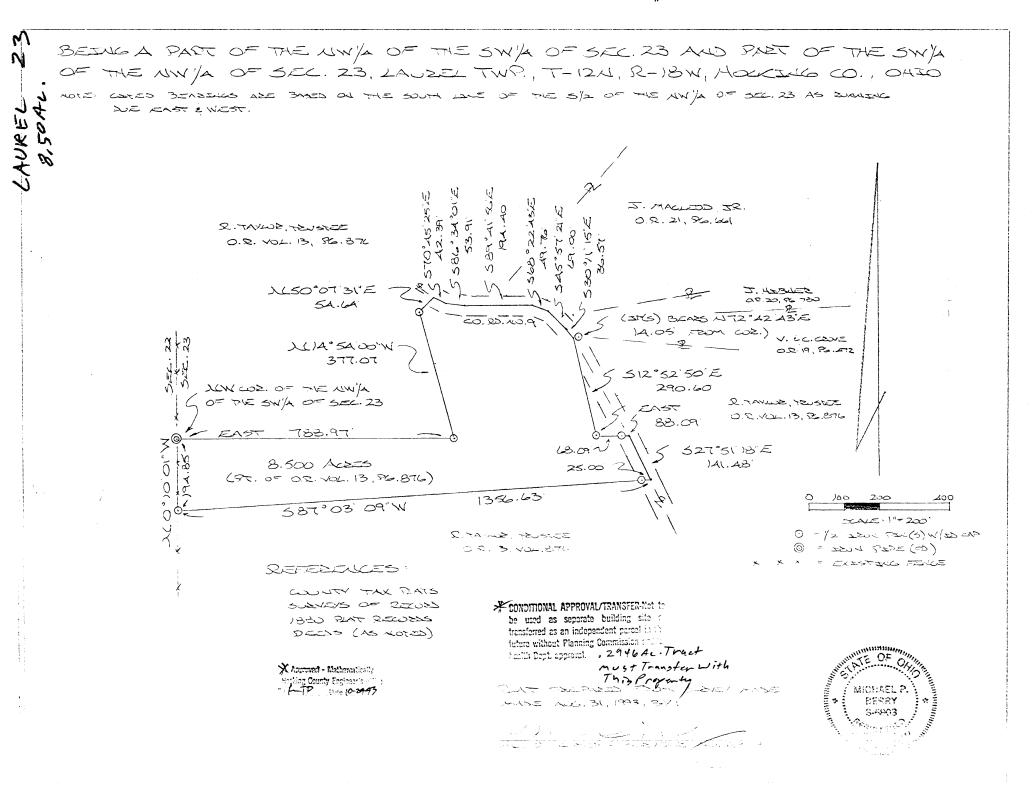
Cited bearings are based on the south line of the S^{1}_{2} of the NW4 as running due East & West.

All iron pins described as being set are 1/2" X 30" with an attached plastic identification cap,

The above description is the result of an actual survey made by Michael P. Berry, Ohio Registered Surveyor No. 6803, on June 1, 1993.

Approved - Mathematically Hocking County Engineer's office By PER Date 62893

6803



DESCRIPTION OF 8,500 ACRE TRACT

TRACT "H"

Being a part of a tract of land last transferred in Vol. 13, Pg. 876, Hocking Co. Official Record, situated in the NW¼ of the SW¼ and in the SW¼ of the NW¼ of Sec. 23, Laurel Twp., T-12N, R-18W, Hocking Co., Ohio, and being more particularly described as follows:

Beginning at an iron pipe found on the NW corner of said NW4 of the SW4;

Thence, with the north line of said quarter-quarter section, East a distance of 788.97 ft. to an iron pin set;

• Thence N 14[°] 54' 00" W a distance of 377.07 ft. to an iron pin set;

Thence N 50° 07' 31" E a distance of 54.64 ft. to a point in the center of Co. Rd. No. 9;

Thence with the center of said county road the following six (6) courses:

1) S 70° 45' 25" E a distance of 42.39 ft. to a point;

2) S 86° 34' 01" E a distance of 53.91 ft. to a point;

3) S 89° 41' 56" E a distance of 194.40 ft. to a point;

4) S 68° 22' 43" E a distance of 49.76 ft. to a point;

5) S 45° 57' 21" E a distance of 69.00 ft. to a point;

6) S 30° 11' 15" E a distance of 36.57 ft. to a point, said point being referenced by an iron pin set which bears N 72° 42' 43" E a distance of 14.05 ft.;

Thence, leaving Co. Rd. No. 9, S 12° 52' 50" E a distance of 290.60 ft. to an iron pin set on the south line of said SW4 of the NW4;

Thence, with said south line, East, passing an iron pin set at 68.09 ft., going a distance of 88.09 ft. to a point in the center of Co. Rd. No. 9;

Thence, with the center of said county road, S 27° 51' 18" E a distance of 141.48 ft. to a point;

Thence, leaving County Road No. 9, S 87^o 03' 09" W, passing an iron pin set at 25.00 ft., going a total distance of 1356.63 ft. to an iron pin set on the west line of Sec. 23;

Thence, with said west line, N 0° 10' 01" W a distance of 194.85 ft. to the place of beginning, containing 8.500 acres, more or less, and being subject to the right-of-way of Co. Rd. No. 9 and all valid easements.

Cited bearings are based on the south line of the $S^{1/2}_{2}$ of the NW4 of Sec. 23 as running due East & West.

All iron pins described as being set are $1/2" \ge 30"$ with an attached plastic identification cap.

be used as separate building site transferred as an independent parcel i

The above description is the result of an actual survey made by Michael P. Berry, Ohio Registered Surveyor No. 6803, on August 31, 1993. ** CONDITIONAL APPROVAL/IRANSFER-Not to

stor W/. 2946A. Trait Michael P.

803

Approved - Mathematically Hocking County Engineer's cilica LTP Date 10-24-93

LAUREL Static A PART OF THE LINK OF THE SWIL SEC. 23, LANDEL TUD., T-12KI, R-18W, MORANG CO., OHSONUTE: CITED BEARDERS ARE BASED ON THE SOUTH LINE OF THE S/2 OF THE OF SEC. 23 AS RUNNIE DUE EAST & WEST. ASW /A LIN COE. OF THE NW/A OF THE SW /A OF SEC. 23 R. TAXIDE, TEUSTEE Ć O.R. VUL. 13, 86.876 9 D Û OFTOR . H 1399.81 10 NV. NO 入(85°)的32"E Å 5)°32'23"W 250,00 8,000 Ackis (ST. OF O.R. NOL. 13, 96, 876) 2-18.87 S 1113.67 1392.54 585° 13' 10 W R. TAYLOD, YOUNCE OR. VOL. 13, PG. BTL M NIN Ŭ ij REFERENCES n COUNTRY TAX PLATES SURJESS OF RECORD DEEDS (AS NOTES) Approved - Mathematically Hocking County Engineer's office By <u>14 Aurillate</u> <u>9-3-93</u> Revised <u>9-9-93</u> <u>44</u> /00 200 200 NOTE : RIGHT OF WAY WIDTH FOR CO. RD.9 IS HOFEET (SCALE:)"=200) TOTAL (20 FEET ON EACH SIDE OF THE CENTERLINE) AS DETERMINED BY COUNTY ROAD RECORDS ON FILE IN 0 = 1/2" IDON PLA(5) W/ID CAP THE HOLKING COUNTY ENGINEER'S. @ = serves Pade (FD.) SURVEYOR WAS MADE AWAREOF THIS PRIOR TO OUR APPROVAL OF THIS SURVEY. FRANK NELSON 13-13 UNITER STREET PLAT SESPARED FROM SURVEY A.G. 31, 1993, BY: MICHAEL BERRY 6803 \subset 1 ONTO RECTSTERED XEYOK MQ. 6803 SEVESD: 9-10-93

DESCRIPTION OF TRACT "J"

Being a part of a tract of land last transferred in Vol. 13, Pg, 876, Hocking Co. Official Records, situated in the NW¼ of the SW¼ of Sec. 23, Laurel Twp., T-12N, R-18W, Hocking Co., Ohio, and being more particularly described as follows:

Beginning at an iron pin set on the west line of Sec. 23, said pin being referenced by an iron pipe found on the NW corner of said NW½ of the SW½ which bears N 0° 10' 01" W a distance of 488,16 ft.;

Thence, with a new line, N 85° 18 32° E a distance of 1399.84 ft. to an iron pin set on the east line of said NW4 of the SW4 and within the right-of-way of Co. Rd. No. 9;

Thence, with said east line, \$ 1[°] 32 ^N 23^N W a distance of 250,00 ft. to an iron pin set within the right-of-way of Co. Rd. No. 9;

Thence, with a new line, S 85° 13' 10" W, passing an iron pin set at 278.87 ft., going a total distance of 1392.54 ft. to an iron pin set on the west line of Sec. 23;

Thence, with said west line, N 0° 10 °01" W a distance of 251.48 ft. to the place of beginning, containing 8.000 acres, more or less, and being subject to the right-of-way of Co. Rd. No. 9 and all valid easements.

Cited bearings are based on the south line of the S^{1}_{2} of the NW4 of Sec. 23 as running due East & West.

All iron pins described as being set are $1/2" \ge 30"$ with an attached plastic identification cap.

The above description is the result of an actual survey made by Michael P. Berry, Ohio Registered Surveyor No. 6803, on August 31, 1993.

Approved - Mathematically Hocking County Engineer's offic By Jup Au Mate 9-3-93 Revised 9-9-93 JM

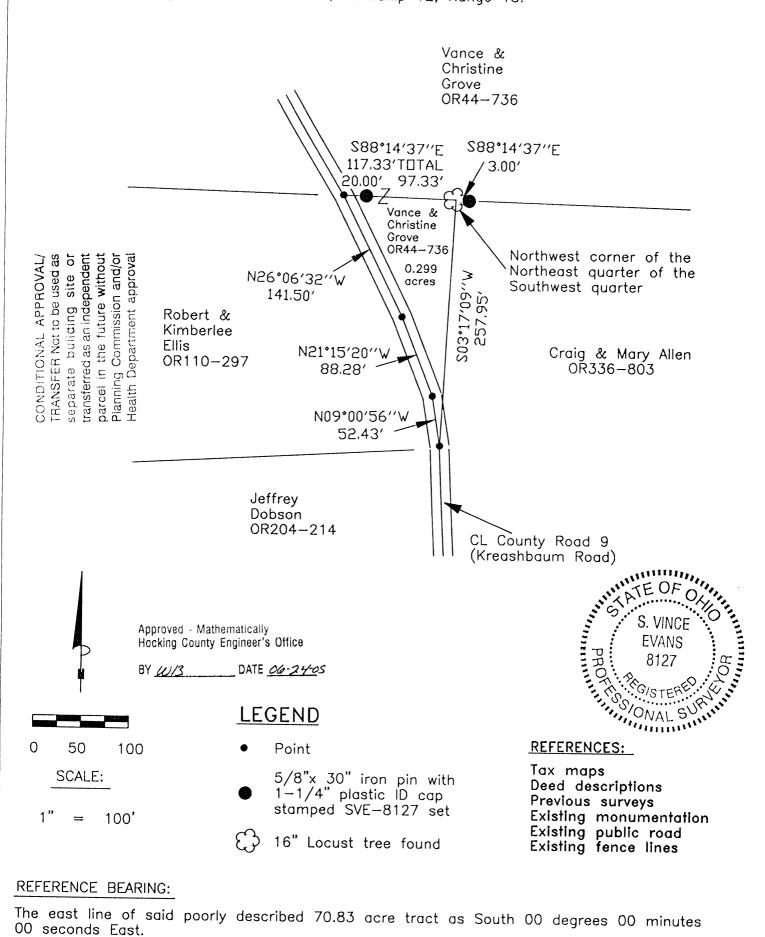
Michael P. Berry # 803

PLAT OF A 0.299 ACRE TRACT FOR CRAIG ALLEN

Situated in Laurel Township, Hocking County, Ohio; being part of the Northwest quarter of the Southwest quarter of Section 23, Township 12, Range 18.

Laurel Twp.

Sec. 23



Bearings are based upon an assumed meridian and are to denote angles only.

CERTIFICATION:

I hereby certify that an actual survey was made under my supervision of the premises shown hereon on the 22nd day of June , 2005 and that the plat is a correct representation of the premises as described by said survey.

Registered Surveyor No. 8127

Survey by:

SVE Surveying — S. Vince Evans P.S. 8127 37381 Davis Chapel Road, Logan, Ohio 43138 Phone (740) 380—3884 FAX (740) 380—0134

SURVEY DESCRIPTION OF A 0.299 ACRE TRACT FOR CRAIG ALLEN

Situated in Laurel Township, Hocking County, Ohio; being part of the Northwest quarter of the Southwest quarter of Section 23, Township 12, Range 18; and being more particularly described as follows:

Being part of a 5.0022 acre tract as described in deed book Volume OR44, Page 736, to Vance and Christine Grove.

Beginning at a 16" Locust tree found at the Northwest corner of the Northeast quarter of the Southwest quarter, from which a 5/8" iron pin set bears South 88 degrees 14 minutes 37 seconds East at a distance of 3.00 feet;

Thence South 03 degrees 17 minutes 09 seconds West a distance of 257.95 feet to a Point in the centerline of County Road 9 (Kreashbaum Road);

Thence with the centerline of said County Road 9 (Kreashbaum Road), the following bearings and distances:

1) North 09 degrees 00 minutes 56 seconds West a distance of 52.43 feet to a Point;

2) North 21 degrees 15 minutes 20 seconds West a distance of 88.28 feet to a Point;

3) North 26 degrees 06 minutes 32 seconds West a distance of 141.50 feet to a Point;

Thence leaving the centerline of said County Road 9 (Kreashbaum Road), South 88 degrees 14 minutes 37 seconds East a distance of 117.33 feet, passing a 5/8" iron pin set at a distance of 20.00 feet, to the point of beginning and containing 0.299 acres, more or less, subject to the public easement of said County Road 9 (Kreashbaum Road), and any other public or private easements of record.

The above 0.299 acre survey was based upon information obtained from tax maps, deed descriptions, previous surveys, existing monumentation, existing fence lines, and an existing public road. The reference bearing for this survey is the east line of said poorly described 70.83 acre tract as South 00 degrees 00 minutes 00 seconds East. Bearings are based upon an assumed meridian and are to denote angles only.

All iron pins set by this survey are 5/8" by 30" and are capped by a 1-1/4" plastic identification cap stamped "SVE-8127".

The above described property was surveyed by S. Vince Evans, Ohio Registered Surveyor No. 8127, on June 23, 2005.

lin aus

S. Vince Evans, P. S. 8127

Survey by: SVE Surveying S. Vince Evans, P. S. 8127 37381 Davis Chapel Road Logan, Ohio 43138 Phone (740) 380-3884 FAX (740) 380-0134



Approved - Mathematically Hocking County Engineer's Office

BY W13 DATE 06-2405

CONDITIONAL APPROVAL/ TRANSFER Not to be used as separate building site or transferred as an independent parcel in the future without Planning Commission and/or Health Department approval

LAUREL 23 21.324Ac Entries A PART OF THE NW/A OF THE SW/A OF SAC. 23, LAUREL TWP., T-12N, Q-)BW, MOCKING J., 0450 WHE CITED BENELIKES ARE BASED ON THE SOUTH LOVE OF THE S/2 OF SEC. 23 AS RUNNING DUE FASTE WEST. THE NWA OF R. TAYLOR, YRUSTEE O.R. B. PG. 876 ntn 522 1392. 1113.67 $\frac{\gamma}{\gamma}$ 2 21.324 ACRES 0 (PT. OF O.R. VUL. 13, PG. 876) D 0 1366.25 589° 51 07'W SW COL. OF THE NW/A 2 M STATE OF ONID OF THE SW A OF SEC. VOL. 143, R.98 23, LAUREL TWS. 2FFERENCES COUNTY THAT SLATS SURVEYS OF RECORD 1830 PLAT PETCORDS DEEDS (AS MOND) NOTE: RIGHT OF WAY WIDTH FOR CO.RD.9 IS 40 Feet TOTAL (20 FEET ONE ALH SIDE OF THE Approved - Mathematically Hocking County Engineer's office By CAH Date (1-393 CENTERWINE) AS DETERMINED BY COUNTY ROAD RECORDS ON FILE IN THE HOCKING COUNTY ENGINEER'S OFFICE, SURVEYOR WAS MADE AWARE OF THIS PRIOR TO OUR APPROVAL OFTHIS SURVEY. FRANK NELSON 200 100 11-3-93 (SCALIS "1"= 200") mmmmm 0 = 1/2" SEON PIN(S) W/SD CAD JEON PIPE(FD) (\odot) MICHAEL PLAT STATARED FROM SURVEY = EXISTING FERLE BERRY * MADE AUG. 31, 1993, BY: C S O-130 RELISTERED SURVEYOR ,803

DESCRIPTION OF 21,324 ACRE TRACT

Being a part of a tract of land last transferred in Vol. 13, Pg. 876, Hocking Co. Official Records, situated in the NW½ of the SW½ of Sec. 23, Laurel Twp., T-12N, R-18W, Hocking Co., Ohio, and being more particularly described as follows:

Beginning at an iron pipe found on the SW corner of said NW4 of the SW4;

Thence, with the west line of Sec. 23, N 0° 10' 01" W a distance of 618.70 ft. to an iron pin set;

Thence, with a new line, N 85⁰ 13' 10" E, passing an iron pin set at 1113.67 ft., going a total distance of 1392.54 ft. to an iron pin set on the east line of the NW½ of the SW½ and within the right-of-way of Co. Rd. No. 9;

Thence, with said east line, S 1° 32' 23" W a distance of 731.49 ft. to an iron pin set within the right-of-way of Co. Rd. No. 9;

Thence, with the south line of said NW¼ of the SW¼, S 89⁰ 51' 07" W a distance of 1366.25 ft. to the place of beginning, containing 21.324 acres, more or less, and being subject to the right-of-way of Co. Rd. No. 9 and all valid easements.

Cited bearings are based on the south line of the S^{1}_{2} of the NW4 of Sec. 23 as running due East & West.

All Iron pins described as being set are $1/2" \ge 30"$ with an attached plastic identification cap.

The above description is the result of an actual survey made by Michael P. Berry, Ohio Registered Surveyor No. 6803, on August 31, 1993.

Approved - Mathematic: 1 ding County Engineer's County Engineer's County

Michael P. Berry 803

LAUREL 23 BREAKE A PART OF THE S/2 OF THE NW/A OF SEC. 23, LAUREL TWP., T-12N, R-18W, MOCKING CO., OHIO WINCH CITYED BEADINGS ARE BASED ON THE GOUTH LINE OF THE 5/2 OF THE NW/L AS DUNIERS DE EAST EWEST. 5.00AL. 5.2534Az. J. E.G. KELLEY 0.52, 25, 52, 240 $x \in 0^{\pm} = 1 \times 1^{\pm} = 0^{\pm}$ N.A THE ANY OF SEC. 23, LADREL TWP. J. EV. VOEHEES 3.11,588°26'11'E NOL. 204, PG. 517 230.64 206.43-5 537° 12 AIE E: ET 150.47 Eij 535°18'AI"E S. TAXLOR, YELSTEE 259.A5 0.2.13,56.876 5.000 AC. 0 CPT. 0= 0.R. 13, 56.874) 535°3A'A5'E 155.40' 7 533-21 STE Z 99.76 (526°22'02'E Z 771.55 5514° N'50°E , 0 5.253A Ac. 96.48 (ST. 0= 0.S. 13, SG. 87L) < 56°19 50'E 132.82 135.51 20.00 -685.75 525° 13' 57"W R. TAXLOR, YRUSTERS O.R. 13, VOL. 876 22 (

SEFERENCES.

SEC

COUNTY TAX SINTS SURVEYS OF RECORD 1880 PLAT. RECORDS DECTAS (AS MOTED)

Approved - Mathematically Hocking County Engineer's office By MAW Date 11-17-13 By....

52 AT PREDATED A FROM SUEVER MADE MICHAEL P. MOV. 15, 1993, BY: MO. O. M. BERRY S. MO. M. S. MADE MICHAEL P. BERRY S. MO. M. S. MADE MICHAEL P. BERRY S. MADE OALO RECESSIEDED SUBJEVOR NO. 4803



SET) W/ ID CAP

X X X = EXISTANCE FIRE

0 = 1/2" about () w/ 2 CAP O = //2" about Star (PRENIDUALY

(GCALIE . 1"= 200')

Being a part of a tract of land described in Vol. 13, Pg. 876, Hocking Co. Official Records, situated in the S¹/₂ of the NW¹/₄ of Sec. 23, Laurel Twp., T-12N, R-18W, Hocking Co., Ohio, and being more particularly described as follows;

Beginning at an iron pin previously set on the NW corner of said S¹/₂ of the NW¹/₄; Thence, with the north line of said S¹/₂, S 88⁰ 26' 11" E, passing an iron pin set at 206.43 ft., going a total distance of 230.64 ft. to a point in the center of Co. Rd. No. 9;

Thence with the center of said county road the following two (2) courses:

1) S 37⁰ 12' 41" E a distance of 150.47 ft. to a point;

2) S 35[°] 18' 41" E a distance of 259.45 ft. to a point;

Thence, leaving Co. Rd. No. 9 and with a new line, S 47° 25' 32" W, passing an iron pin set at 18.83 ft., going a total distance of 632.92 ft. to an iron pin set on the west line of Sec. 23;

Thence, with said west line, N 0° 24' 24" W a distance of 766.07 ft. to the place of beginning, containing 5.000 acres, more or less, and being subject to the right-of-way of Co. Rd. No. 9 and all valid easements.

Cited bearings are based on the south line of the S_2^1 of the NW as running due East & West.

All iron pins described as being set are $1/2" \ge 30"$ with an attached plastic identification cap.

The above description is the result of an actual survey made by Michael P. Berry, Ohio Registered Surveyor No. 6803, on November 15, 1993.

Approved - Mathematically Hocking County Engineer's office AuDate 11-17-13

Being a part of a tract of land described in Vol. 13, Pg. 876, Hocking Co. Official Records, situated in the S½ of the NW¼ of Sec. 23, Laurel Twp., T-12N, R-18W, Hocking Co., Ohio, and being more particularly described as follows;

Beginning at an iron pin set on the west line of Sec. 23, said pin being referenced by an iron pin previously set on the NW corner of said $S_2^{1/2}$ of the NW4, which bears N 0^{0} 24' 24" W a distance of 766.07 ft.;

Thence, with a new line, N 47° 25' 32" W, passing an iron pin set at 614.09 ft., going a total distance of 632.92 ft. to a point in the center of Co. Rd. No. 9;

Thence with the center of said county road the following five (5) courses:

1) S 35⁰ 34' 45" E a distance of 155.40 ft. to a point;

- 2) S 33⁰ 21' 57" E a distance of 99.76 ft. to a point;
- 3) S 26° 22' 02" E a distance of 77.55 ft. to a point;
- 4) S 14° 11' 56" E a distance of 96.48 ft. to a point;
- 5) S 6° 19' 50" E a distance of 134.82 ft. to a point;

Thence, leaving Co. Rd. No. 9 and with a new line, S 85° 13' 57"W, passing an iron pin set at 20.00 ft., going a total distance of 685.75 ft. to an iron pin set on the west line of Sec. 23;

Thence, with said west line, N 0° 24' 24" W a distance of 135.51 ft. to the place of beginning, containing 5.2534 acres, more or less, and being subject to the right-of-way of Co. Rd. No. 9 and all valid easements.

Cited bearings are based on the south line of the S½ of the ${\rm MM}$ as running due East & West.

All iron pins described as being set are 1/2" X 30" with an attached plastic identification cap.

The above description is the result of an actual survey made by Michael P. Berry, Ohio Registered Surveyor No. 6803, on November 15, 1993.

Approved . Mathematically Hocking County Engineer's office B) 1 Au Date 11-17-93

#6803

LAUREL 23 5,0022AL. MICHAEL BERRY & ASSOCIATES Professional Land Surveyor P. D. Box 1127 - E. Hunter St. 385-3279 LOGAN , OHIO 43138 BEILC A PART OF THE 5/2 OF THE NW/A AND PART OF THE NW/A OF THE SW/A OF SEE. 23, LAUREL TWO, T-12R, R-18W, MORASKE CO., OHISO NOUT CAULS BEARING ARE BASED ON THE SUTH LAND OF THE S/2 OF THE MW/4 AS SUMMERE DUE EAST & WEST. V. EC. GROVE X(72°42 43 O.R. A. St. A72 A70.04 12.05 EAS 358.00 X(12"52 50"W. 5,0022 ACRES 290.60 (PT. OF O.R. YUL. 13, PL. BTL) 5. EM. COULTER 0.8,23,8,182. 20.0 WEST 88.09 WEST 569.02 XLZTOSI BW 16" LINGT ON XLEWER, OF 141.42 THE XLW /2 OF THE SW /2 OF SEC. 23, T-12-4, G-12W 123°00 05 W 83.28 J. DALTON NN N X(10°45 42W VOL. 205, St. 7,98. 400 Ó 52.43 32 5 REFERENCES: S. TAVILOT, YRUSIE COUNTY TAX SLATS O.R. 13, 96, 276 SUALEYS OF RELOOD RED PLAT RECORDS DEEDS (AS MORED) * CONDITIONAL APPROVAL/TRANSFER-Net to be used as separate building site of * Approved - Methamican Holding ironsforred as an independent parcel in th Hocking County Engineer's othes these without Planning Commission and/o-B) 14 4 4 12th 8-26-94 2011: Dopt. appioval. AFTER , 2946 de . Tract Transfers Out Of This Tract. Remainder Porto WIII Become conditional THINKIN MARKING MARSHAM PLAT PREPARED ERON SUCUE (SEALE 1'=220) MADE A.G. 31, 1993, 25%; 4AS OL/W (2) MOST SORE STORE OF BERRY 0 = S.K. WAEL (S) S-6803 ONTO RECEPTED O (ASMALES) ROMENT ES

Manina minen

Being a part of a tract of land last transferred in Vol. 13, Pg. 876, Hocking Co. Official Records, situated in the S 1/2 of the NW 1/4 and in the NW 1/4 of the SW 1/4 of Sec. 23, Laurel Twp., T-12 N. R-18 W, Hocking Co., Ohio, and being more particularly described as follows:

Beginning at a 16" locust tree found on the NE corner of the NW 1/4 of the SW 1/4 of Sec. 23;

Thence, with the east line of said NW 1/4 of the SW 1/4, S 1["] 32' 23" W a distance of 257.95 ft. to a P.K. nail set in the center of Co. Rd. No. 9;

Thence, with the center of said county road the following three (3) courses:

1) N 10 45' 42" W a distance of 52.43 ft. to a point;

2) N 23°00' 06" W a distance of 88.28 ft. to a point;'

3) N 27 51' 18" W a distance of 141.48 ft. to a point;

Thence, leaving Co. Rd. No. 9 and with part of the east boundary of an 8.500 Ac. tract described in O.R. Vol. 28, Pg. 182, the following two (2) courses:

1) West, passing an iron pin set at 20.00 ft., going a total distance of 88.09 ft. to an iron pin set;

2) N 12 52' 50" W a distnace of 290.60 ft. to a point in the center of Co. Rd. No. 9;

Thence, leaving said county road and with part of the southerly boundary of a 10.00 Ac. tract described in O.R. Vol. 19, Pg. 472, the following four (4) courses:

1) N 72[°]42' 43" E a distance of 14.05 ft. to an iron pin set;

2) S 84°23' 53" E a distance of 470.04 ft. to an iron pin set;

3) East a distance of 358.00 ft. to an iron pin set;

4) South a distance of 241.58 ft. to an iron pin set on the south line of said S 1/2 of the NW 1/4;

Thence, with said south line, West a distance of 569.03 ft. to the place of beginning, containing 5.0022 acres, more or less, and being subject to the right-of-way of Co. Rd. No. 9 and all valid easements. Cited bearings are based on the south line of the S 1/2 of the NW 1/4 of Sec. 23 as running due East & West.

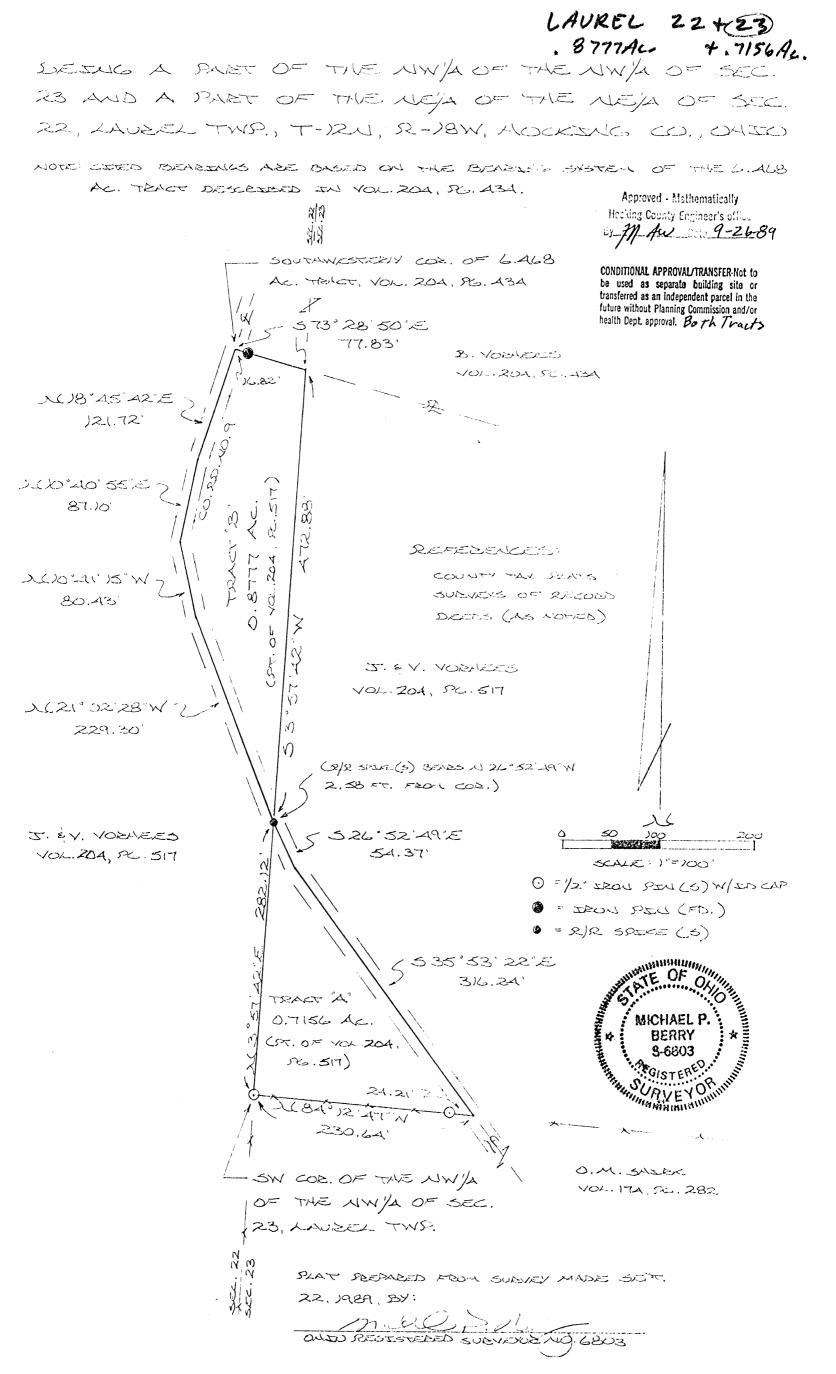
All iron pins described as being set are 1/2" X 30" with an attached plastic identification cap.

The above description is the result of an actual survey made by Michael P. Berry, Ohio Registered Surveyor No. 6803, on August 31, 1993.

¥ et Rectand Ca County Engineer's offi 27Au 11010 8-26-94

#\$803 Berry

CONDITIONAL APPROVAL/TRANSFER.Net la weed as soperato building sits of the second percent percent in the the content contributer and/o the content of the second the content of the second Tract Transfersely out of This Tract. Remainder Will Become Conditional.



DESCRIPTION OF SURVEY FOR MR. & MRS. JESSE VORHEES

TRACT "A"

Being a part of a tract of land last transferred in Vol.204, Pg.517, Hocking Co. Deed Records, situated in the NW4 of the NW4 of Sec. 23, Laurel Twp., T-12N, R-18W, Hocking Co., Ohio, and being more particularly described as follows:

Beginning at an iron pin set on the SW corner of said NW4 of the NW4 of said Sec. 23;

Thence, with the west line of said section, N 3° 57' 42" E a distance of 282.12 ft. to a point in the center of Co. Rd. No. 9, said point being referenced by a railroad spike set which bears N 26[°] 52' 49" W a distance of 2.58 ft.;

Thence with the center of said county road the following two (2) courses:

- 1) S 26° 52' 49" E a distance of 54.37 ft. to a point;
- 2) S 35° 53' 22" E a distance if 316.24 ft. to a point on the south line of said NW4 of the NW4;

Thence, with said south line, N 84⁰ 12' 47" W, passing an iron pin set at 24.21 ft., going a total distance of 230.64 ft. to the place of beginning, containing 0.7156 acres, more or less, and being subject to the right-of-way of Co. Rd. No. 9 and all valid easements.

Cited bearings are based on the bearing system of the 6.468 acre tract described in Vol. 204, Pg. 434.

All iron pins described as being set are $1/2" \ge 30"$ with an attached plastic identification cap.

The above description is the result of an actual survey made by Michael P. Berry, Ohio Registered Surveyor No. 6803, on September 22, 1989.

Approved - Mathematically Hecking County Engineer's office er 7/1 AW 500 9-26-89

CONDITIONAL APPROVAL/TRANSFER-Not to be used as separate building site or transferred as an independent parcel in the future without Planning Commission and/or health Dept, approval.

<u>Michael P. Berry</u> #6803

DESCRIPTION OF SURVEY FOR MR. & MRS. JESSE VORHEES

TRACT "B"

Being a part of a tract of land last transferred in Vol. 204, Pg. 517, Hocking Co. Deed Records, situated in the NE½ of the NE½ of Sec. 22, Laurel Twp., T-12N. R-18W, Hocking Co., Ohio, and being more particularly described as follows:

Beginning at a point in the center of Co. Rd. No. 9, said point being the southwesterly corner of a 6.468 acre tract described in Vol. 204, Pg. 434;

Thence, with the south line of said tract, S 73⁰ 28' 50" E, passing an iron pin found at 16.82 ft., going a total distance of 77.83 ft. to a point on the east line of Sec. 22;

Thence, with said east section line, S 3° 57' 42" W a distance of 472.88 ft. to a point in the center of said Co. Rd. No. 9, said point being referenced by a railroad spike set which bears N 26[°] 52' 49" W a distance of 2.58 ft.;

Thence with the centerline of Co. Rd. No. 9 the following four (4) courses:

1) N 21⁰ 02' 28" W a distance of 229.30 ft. to a point;

2) N 10° 41' 15" W a distance of 80.43 ft. to a point;

3) N 10° 40' 55" E a distance of 87.10 ft. to a point;

4) N 18^o 45' 42" E a distance of 121.72 ft. to the place of beginning, containing
0.8777 acres, more or less, and being subject to the right-of-way of Co. Rd. No.
9 and all valid easements.

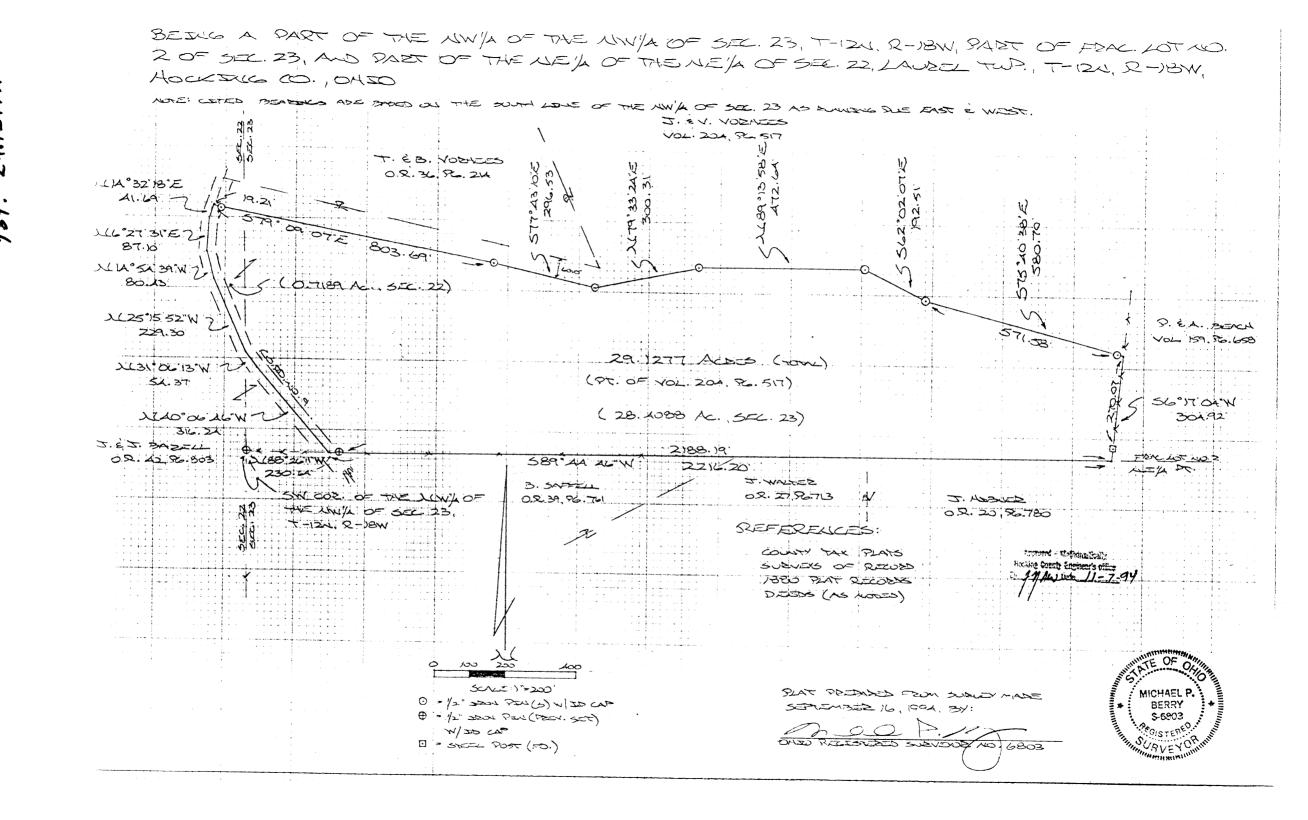
Cited bearings are based on the bearing system of the 6.468 acre tract described in Vol. 204, Pg. 434.

The above description is the result of an actual survey made by Michael P. Berry, Ohio Registered Surveyor No. 6803, on September 22, 1989.

Approved - Mathematically Hocking County Engineer's office AW Date 9-26-89

CONDITIONAL APPROVAL/TRANSFER-Not to be used as separate building site or transferred as an independent parcel in the future without Planning Commission and/or health Dept, approval.

Michael P. Berry #6803



DESCRIPTION OF SURVEY FOR MR. & MRS. JESSE VORHEES

Being a part of a tract of land last transferred in Vol. 204, Pg. 517, Hocking Co. Deed Records, situated in the NW 1/4 of the NW 1/4 and in part of Frac. Lot No. 2 of Sec. 23, T-12N, R-18W, and in part of the NE 1/4 of the NE 1/4 of Sec. 22, Laurel Twp., Hocking Co., Ohio, and being more particularly described as follows:

Beginning at the intersection of the south line of said NW 1/4 of the NW 1/4 with the centerline of Co. Rd. No. 9, said beginning point being referenced by an iron pin previously set on the SW corner of said quarter-quarter section which bears N 88[°]26' 11" W a distance of 230.64 ft.;

Thence, with the centerline of said Co. Rd. No. 9 the following six (6) courses:

1) N 40 06' 46" W a distance of 316.24 ft. to a point;

2) N 31°06' 13" W a distance of 54.37 ft. to a point;

3) N 25 15' 52" W a distance of 229.30 ft. to a point;

4) N 14°54' 39" W a distance of 80.43 ft. to a point;

5) N 6°27' 31" E a distance of 87.10 ft. to a point;

6) N 14[°]32' 18" E a distance of 41.69 ft. to a point;

Thence, leaving Co. Rd. No. 9, S 79°09'07" E, passing an iron pin set at 19.21 ft., going a total distance of 803.69 ft. to an iron pin set;

Thence, with a line 60.0 ft. southerly of and parallel to the south line of the 6.468 Ac. tract described in O.R. Vol. 36, Pg. 214, S $77^{\circ}43'$ 10" E a distance of 296.53 ft. to an iron pin set;

Thence, with a series of new lines the following four (4) courses:

1) N 79°33'24" E a distance of 300.31 ft. to an iron pin set:

2) N 89°13' 58" E a distance of 472. 64 ft. to an iron pin set;

3) S 62 02' 07" E a distance of 192.51 ft. to an iron pin set;

4) S 75° 40' 38" E, passing an iron pin set at 571.58 ft., going a total distance of 580.70 ft. to a point on the west line of a 21.10 Ac. tract described in Vol. 159, Pg. 658; Thence, with said west line, S 6° 17' 04" W, passing a steel post found at 270.07 ft., going a total distance of 304.92 ft. to a point on the south line of said Frac. Lot No. 2;

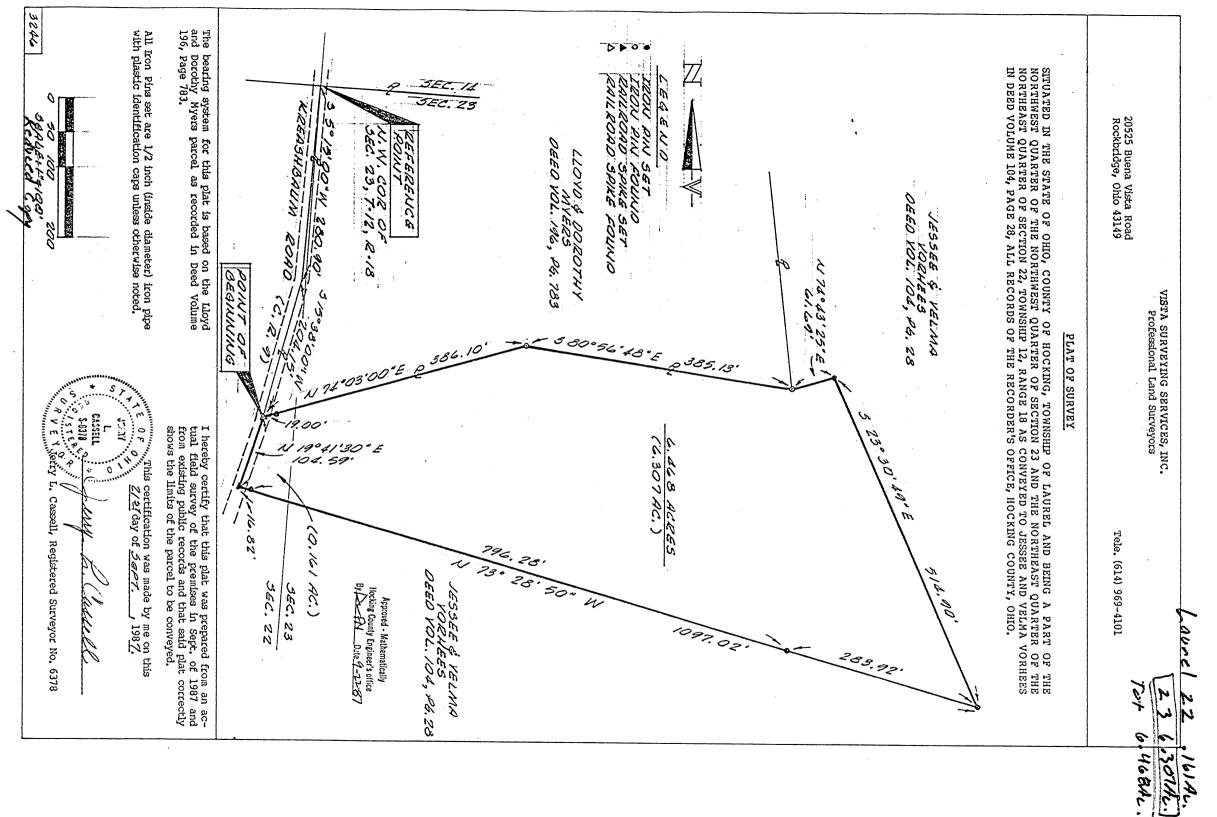
Thence, with said south line and an extension thereof, S 89⁰ 44' 46" W, passing an iron pin previously set at 2188.19 ft., going a total distance of 2216.20 ft. to the place of beginning, containing 0.7189 acres in Sec. 22 and 28.4088 acres in Sec. 23, making a total of 29.1277 acres, more or less, and being subject to the right-of-way of Co. Rd. No. 9 and all valid easements.

Cited bearings are based on the south line of the NW 1/4 of Sec. 23 as running due East & West.

All iron pins described as being set or previously set are 1/2" X 30" with an attached plastic identification cap.

The above description is the result of an actual survey made by Michael P. Berry, Ohio Registered Surveyor No. 6803, on September 16, 1994.

Approved - Mathematically Hocking County Engineer's office By CCC Date 11-9-94



DESCRIPTION OF A 6.468 ACRE PARCEL OF LAND

Situated in the State of Ohio, County of Hocking, Township of Laurel, and being a part of northwest quarter of the northwest quarter of Section 23 and the northeast quarter of the northeast quarter of Section 22, Township 12, Range 18 as conveyed to Jessee and Velma Vorhees (hereinafter refered to as "Grantor") in Deed Volume 104, Page 28, all records of the Recorder's Office, Hocking County, Ohio and being more particularly described as follows:

Commencing for reference at the northwest corner of Section 23 and the northeast corner of Section 22, said corner also being a corner of the Grantor and the northwesterly property corner of a 6.012 acre parcel of land as conveyed to Lloyd and Dorothy Myers in Deed Volume 196, Page 783;

Thence S 5° 15' 00" W along the center of Kreashbaum Road (County Road 9), a property line of the Grantor and the westerly property line of the aforementioned Meyers parcel, a distance of 280.90 feet to a point;

Thence S 15° 38' 00" W and continuing along the center of Kreashbaum Road, a property line of the Grantor and the westerly property line of the aforementioned Meyers parcel, a distance of 204.15 feet to a railroad spike found, said railroad spike being a corner of the Grantor, the southwesterly property corner of the afforementioned Myers parcel and the true <u>POINT OF BEGINNING</u> for the parcel herein described;

Thence N 74° 03' 00" E along a property line of the Grantor and the southerly property line of the aforementioned Myers parcel a distance of 386.10 feet to an iron pin found (passing an iron pin set at 19.00 feet);

Thence S 80° 56' 48" E and continuing along a property line of the Grantor and the southerly property line of the aforementioned Myers parcel a distance of 385.13 feet to an iron pin found, said iron pin being a corner of the Grantor and the southeasterly property corner of the afforementioned Myers parcel;

Thence through the Grantor's lands the following three courses:

1) N 74° 43' 25" E a distance of 61.69 feet to an iron pin set;

2) S 23° 30' 49" E a distance of 514.90 feet to an iron pin set;

3) N 73° 28' 50" W a distance of 1097.02 feet to a railroad spike set (passing an iron pin set at 283.92 feet and an iron pin set at 1080.20 feet), said railroad spike being in the center of Kreashbaum Road;

Thence N 19° 41' 30" E along the center of Kreashbaum Road a distance of 104.59 feet to the point of beginning, containing 6.468 acres, more or less, (6.307 acres in Section 23 and 0.161 acres in Section 22) and subject to all legal easements and rights of way of record.

The bearing system for this description is based on the Lloyd and Dorothy Myers parcel as recorded in Deed Volume 196, Page 783.

All iron pins set are 1/2 inch diameter iron pipe with plastic identification caps unless stated otherwise.

This description was prepared on September 21, 1987 by Jerry L. Cassell, Registered Surveyor No. 6378 for Vista Surveying Services, Inc. and is based on an actual field survey of the premises and existing public records.

Approved - Mathematically Hocking County Engineer's office By PFAL Date 9-2287

LAUREL 23 8.6721AL. MICHAEL BERRY & ASSOCIATES Professional Land Surveyor 2.0. Box1127 - E. Hunter St. 385-3279 LOGAN , OHIO 43138 BRITIC A PART OF THE XW/A OF THE SW/A OF SEC. 23 LAUREL TWP., T-12N, R-18W, HOCKING CD., OHIO NOTE CITCO BEARING ARE BASED ON THE JOIN LOUE OF THE S/2 OF THE NW/4 AS KUNING DUE EAST & WES. LIW COR. OF THE NW/A OF THE SWI/A OF SEC. 23, T-1211, R-18W J. EM. COLLER 23°00 0 O.R. NUL. 23, 56.182 1356.63 (87°03'09'E 1331.63 0/2 510° 15 12 E 52.43 8.6721 ACRES (PT. OF O.R. NOL. 13, PG. 876) 1399.84 585° 18 32" W 52,23 g R. TAXLOR, TEUSTER 0.2. VOL. 13, 903, 876 REFERENCES COUNTY TAX PLATS SURVEYS OF RECODD 1380 PLAT RECORDS DEEDS (AS NOTICE) Approved - Mathematically - On 4 Hocking County Engineer's office By MAN Wate 8-26-94 100 200 $A\infty$ (SCALE)"=200) O = /2" when Pie (3) W/20 CAP MUNITE OF T 0 = start (FD) PLAT PREPARED FROM EURIEY MADE AUG. 31, 1993, BY: BERRY MILLINGURVEY CITATISTICED KO. LBUZ

Sector and the sect DEscention OF 8.6721 Ac. YEACT BENG A PART OF A at of 1 LAST HRANGEDOSD IN VOL. 13, R. BX. N_ RECORDS, SITUATED LOCALE CO. OFFICE IN THE NW/A OF THE SW/A OF 23, LAJEL TUD, T-12, R-18W, AG CO., OHTO, AND BETTY MORE PARTY GLARLY DESCRIPTED AS FOLLOUS: BEGETANDING AT AN IRON PEN SET ON THE SW CORNER OF AN 8500 AC. TRACT DESCREDED IN OR. 182 SALD PIN BEING REFERENCED 31 AN TRON PIPE FOUND ON THE NW COLUER OF THE NW/A OF THE SW/A WHICH BEARS NO" D'OI"W A DISTANCE OF 194.85 FT. un beig an angeber an general an an an an angeber dan di an angeber dan sa THENCE, WITH THE FOUTH LIVE OF SASD 8,500 Ac. TRACT, 1187'03'09"5, PASSES AN DAON OFFILLS AM AT 1331.63 Ft., 60246 A TOTA OF 1356.63 FT. TO A UT The PO: CO. RI THE CREATER THEREE WETT THE CENTER o(2)RD. NO. 9 THE FOLLOW suc tu COURSES: 523°00'06'E A DISTANCE OF 88.28 ____)_ FT. TO A POSN'T; 510° A5 A2'E A DISTANCE OF 2)-52. A3 FT. TO A POSAIT ON EAST LINE OF SAID MILL OF THE SW/di-THENCE WITH SMID FAST LINE, SI = 115.86 FT. 15 DEON PI

585° 18 32"W A DESTANCE THENCE 1399. BA FT. TO AN SEAN PIN SET ON THE WEST LIKE SEC. 23: THENCE USTM SAID U 10°10'01" LINE WA DISTANCE OF 293.32 F TC ニュケート PLACE OF BEGINNE 8.6721 La, NI LAPTINON ACTES, MOTE OF LESS, AND 37.500 TO TITS RIGHT-OF uav of =CO. RA 1NO.9 AND AU VALID EASEMIENT CITED BEADINGS ADE BADED ON 7-11= Sarat 130 TOVE 5/2 OF THE NIN'A AS O/F EUNITICE DE EAST & WEST LEON PINS DESCR #355 AZE /2" X 30' U ノオナノ $- \overline{\sim}$ ALTACIDED PLASTS TSFICKTION CAP DEEXEDPTION THE ABOUE SZ TRES RE N OF ANDE AN ACTUAL JUR SCHAEL H. BERLY OHIO REGISTER SUR 6803, 10N JEYOR NO. ALGUST 31, 1993 Approved - Mathematically Hocking County Engineer's office Awinte 11-15-94 By. A NO. 6803 in the second Cart Frence 18 Same to second t المتحد وتسلح a de la compañía de l ζ.,

Laurel Twp. PLAT OF A 18.996 ACRE TRACT FOR JAMES DALTON S.ec. 23 Situated in Laurel Township, Hocking County, Ohio; being part of the East half of the Southwest quarter and part of the West half of the Southeast quarter of Section 23, Township 12, Ranae 18. Township 12, Range 18. Northwest corner of the Vance & Christine Grove Northeast quarter of the OR44-736, OR19-472 Southwest quarter \$88*14'37"E -1429.30'TOTAL 1426.30' State of Ohio fil 87-511 83. Jeffrey James Dalton Dobson 205-398, 400 207.13' of OR204-214 frontage along R/V S00+00'00''E -748.82'TDTAL 18.996 ACRES 8 , e g 698.82' 22' NG4.51'46''W 569.02' 22 603.24'TOTAL Ricky & N59.32.09.14 391.91.91.4 Sandy Ginunas OR55-93 N67.14'18''' N83'56'44' 228.82' N83'56'44' 171.54' CL County Road 9 PH BI27 BONG/STERED. KING ONAL SURING (Kreashbaum Road) 'W Approved - Mathematically Hocking County Engineer's Office property line determined by DATE <u>5-24-0</u>5 CW existing fence BY line NOTE: Deed descriptions 87-511 and 205-398, 400 as shown are inaccurate and do not match the existing monumentation or existing fence line LEGEND Point 1/2" iron pin with 3/4" Ο

150 0 300 SCALE:

1" 300' -----

plastic ID cap stamped MPB-6803 found

- 5/8"x 30" iron pin with 1-1/4" plastic ID cap stamped SVE-8127 set
- 16" Locust tree found
- Stone found

REFERENCES:

Tax maps Deed descriptions Previous surveys Existing monumentation Existing public road Existing fence lines

REFERENCE BEARING:

The east line of said poorly described 70.83 acre tract as South 00 degrees 00 minutes 00 seconds East.

Bearings are based upon an assumed meridian and are to denote angles only.

CERTIFICATION:

I hereby certify that an actual survey was made under my supervision of the premises shown hereon on the 17th day of May , 2005 and that the plat is a correct representation of the premises as described by said survey.

S. Min Cons Registered Surveyor No. 8127

Survey by:

SVE Surveying – S. Vince Evans P.S. 8127 37381 Davis Chapel Road, Logan, Ohio 43138 Phone (740) 380-3884 FAX (740) 380-0134

SURVEY DESCRIPTION OF A 18.996 ACRE TRACT FOR JAMES DALTON

Situated in Laurel Township, Hocking County, Ohio; being part of the East half of the Southwest quarter and part of the West half of the Southeast quarter of Section 23, Township 12, Range 18; and being more particularly described as follows:

Being part of a poorly described 70.83 acre tract as described in deed book Volume 205, Page 398, 400, to James Dalton.

Beginning at a 16" Locust tree found at the Northwest corner of the Northeast quarter of the Southwest quarter;

Thence South 88 degrees 14 minutes 37 seconds East a distance of 1429.30 feet to a Stone found, passing a 5/8" iron pin set at a distance of 3.00 feet;

Thence South 00 degrees 00 minutes 00 seconds East a distance of 748.82 feet to a Point, passing a 5/8" iron pin set at a distance of 698.82 feet;

Thence North 83 degrees 56 minutes 44 seconds West a distance of 171.54 feet to a 5/8" iron pin set;

Thence North 67 degrees 14 minutes 18 seconds West a distance of 228.82 feet to a 5/8" iron pin set;

Thence North 59 degrees 32 minutes 09 seconds West a distance of 391.91 feet to a 5/8" iron pin set;

Thence South 52 degrees 23 minutes 59 seconds West a distance of 232.95 feet to a 5/8" iron pin set;

Thence crossing County Road 9 (Kreashbaum Road), North 64 degrees 51 minutes 46 seconds West a distance of 603.24 feet to a $\frac{1}{2}$ " iron pin with $\frac{3}{4}$ " plastic ID cap stamped MPB-6803 found, passing a $\frac{5}{8}$ " iron pin set on the east right of way line of said County Road 9 (Kreashbaum Road) at a distance of 569.02 feet;

Thence crossing said County Road 9 (Kreashbaum Road), North 03 degrees 17 minutes 09 seconds East a distance of 373.81 feet, passing a Point on the east right of way line of said County Road 9 (Kreashbaum Road) at a distance of 190.77 feet, to the point of beginning and containing 18.996 acres, more or less, subject to the public easement of said County Road 9 (Kreashbaum Road), and any other public or private easements of record.

The above 18.996 acre survey was based upon information obtained from tax maps, deed descriptions, previous surveys, existing monumentation, existing fence lines, and an existing public road. The reference bearing for this survey is the east line of said poorly described 70.83 acre tract as South 00 degrees 00 minutes 00 seconds East. Bearings are based upon an assumed meridian and are to denote angles only.

All iron pins set by this survey are 5/8" by 30" and are capped by a 1-1/4" plastic identification cap stamped "SVE-8127".

The above described property was surveyed by S. Vince Evans, Ohio Registered Surveyor No. 8127, on May 17, 2005.

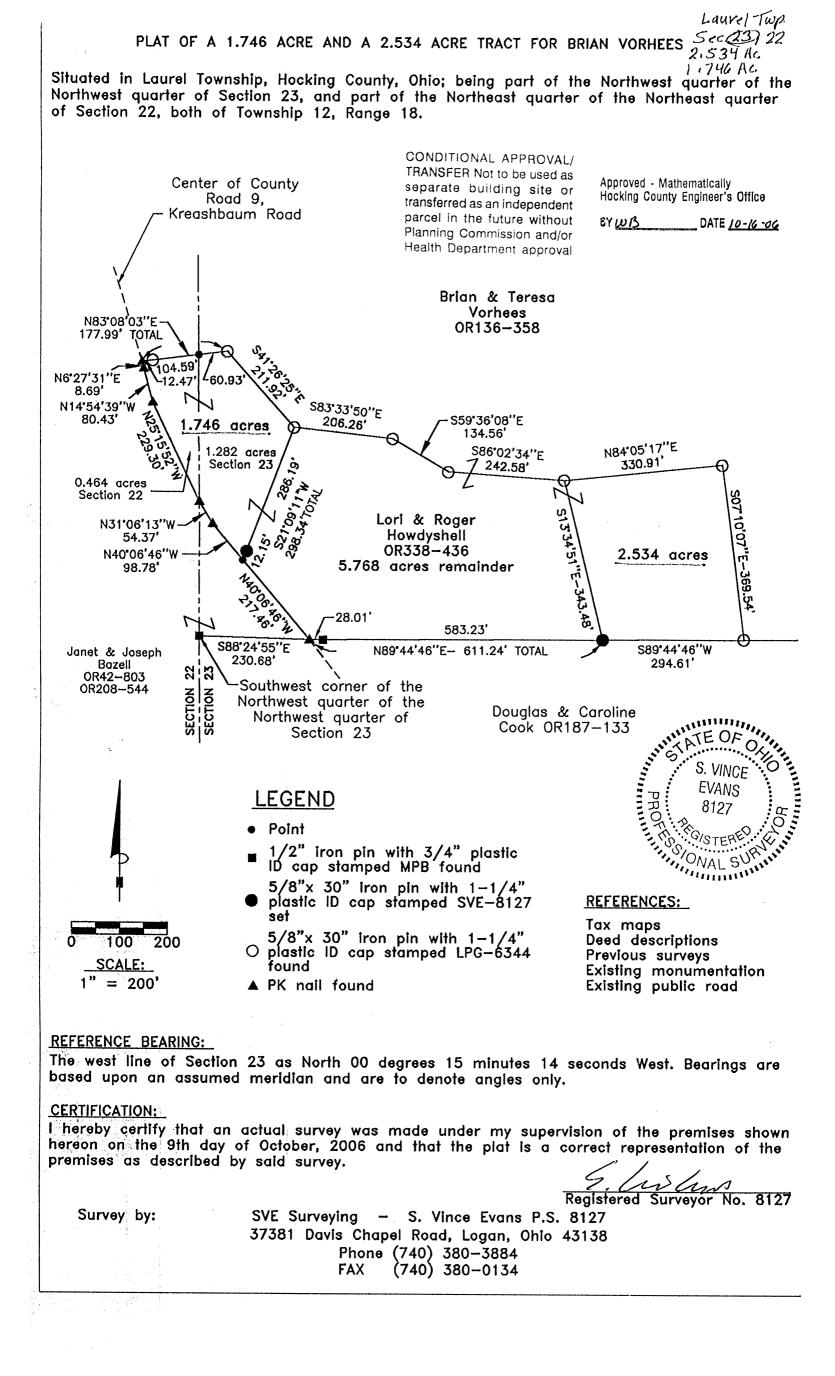
S. Vince Evans, P. S. 8127

Survey by: SVE Surveying S. Vince Evans, P. S. 8127 37381 Davis Chapel Road Logan, Ohio 43138 Phone (740) 380-3884 FAX (740) 380-0134



Approved - Mathematically Hocking County Engineer's Office

BY _____ DATE _____



SURVEY DESCRIPTION OF A 1.746 ACRE TRACT FOR BRIAN VORHEES

Situated in Laurel Township, Hocking County, Ohio; being part of the Northwest quarter of the Northwest quarter of Section 23 and part of the Northeast quarter of the Northeast quarter of Section 22, both of Township 12, Range 18; and being more particularly described as follows:

Being part of a 10.048 acre tract as described in deed book Volume OR338, Page 436, to Lori and Roger Howdyshell.

Commencing at a 1/2" iron pin with 3/4" plastic ID cap stamped MPB-6803 found at the Southwest corner of the Northwest quarter of the Northwest quarter of Section 23;

Thence South 88 degrees 24 minutes 55 seconds East a distance of 230.68 feet to a PK nail found in the centerline of County Road 9 (Kreashbaum Road);

Thence with the centerline of said County Road 9 (Kreashbaum Road), North 40 degrees 06 minutes 46 seconds West a distance of 217.46 feet to a Point, and being the point of Beginning of the tract of land to be described:

Thence with the centerline of said County Road 9 (Kreashbaum Road), the following bearings and distances:

1) North 40 degrees 06 minutes 46 seconds West a distance of 98.78 feet to a PK nail found:

2) North 31 degrees 06 minutes 13 seconds West a distance of 54.37 feet to a PK nail found on the west line of Section 23;

3) North 25 degrees 15 minutes 52 seconds West a distance of 229.30 feet to a PK nail found;

4) North 14 degrees 54 minutes 39 seconds West a distance of 80.43 feet to a PK nail found;

5) North 06 degrees 27 minutes 31 seconds West a distance of 8.69 feet to a PK nail found;

Thence leaving the centerline of said County Road 9 (Kreashbaum Road), North 83 degrees 08 minutes 03 seconds East a distance of 177.99 feet to a 5/8" iron pin with 1-1/4" plastic ID cap stamped LPG-6344 found, passing a 5/8" iron pin with 1-1/4" plastic ID cap stamped LPG-6344 found at a distance of 12.47 feet and passing a Point on the west line of Section 23 at a distance of 117.06 feet;

Thence South 41 degrees 26 minutes 25 seconds East a distance of 211.92 feet to a 5/8" iron pin with 1-1/4" plastic ID cap stamped LPG-6344 found;

Thence South 21 degrees 09 minutes 11 seconds West a distance of 298.34 feet, passing a 5/8" iron pin set at a distance of 286.19 feet, to the point of beginning and containing 1.746 acres (0.464 acres in Section 22 and 1.282 acres in Section 23), more or less, subject to the public easement of said County Road 9 (Kreashbaum Road), and any other public or private easements of record.

The above 1.746 acre survey was based upon information obtained from tax maps, deed descriptions, previous surveys, existing monumentation, and an existing public road. The reference bearing for this survey is the west line of Section 23 as North 00 degrees 15 minutes 14 seconds West. Bearings are based upon an assumed meridian and are to denote angles only.

All iron pins set by this survey are 5/8" by 30" and are capped by a 1-1/4" plastic identification cap stamped "SVE-8127".

The above described property was surveyed by S. Vince Evans, Ohio Registered Surveyor No. 8127, on October 9, 2006.

Un 2 V

S. Vince Evans, P. S. 8127

Survey by: SVE Surveying S. Vince Evans, P. S. 8127 37381 Davis Chapel Road Logan, Ohio 43138 Phone (740) 380-3884 FAX (740) 380-0134



CONDITIONAL APPROVAL/ TRANSFER Not to be used as separate building site or transferred as an independent parcel in the future without Planning Commission and/or Health Department approval

Approved - Mathematically Hocking County Engineer's Office

EYWB DATE 10-16-06

SURVEY DESCRIPTION OF A 2.534 ACRE TRACT FOR BRIAN VORHEES

Situated in Laurel Township, Hocking County, Ohio; being part of the Northwest quarter of the Northwest quarter of Section 23, Township 12, Range 18; and being more particularly described as follows:

Being part of a 10.048 acre tract as described in deed book Volume OR338, Page 436, to Lori and Roger Howdyshell.

Commencing at a 1/2" iron pin with 3/4" plastic ID cap stamped MPB-6803 found at the Southwest corner of the Northwest quarter of the Northwest quarter of Section 23;

Thence South 88 degrees 24 minutes 55 seconds East a distance of 230.68 feet to a PK nail found in the centerline of County Road 9 (Kreashbaum Road);

Thence leaving the centerline of said County Road 9 (Kreashbaum Road), North 89 degrees 44 minutes 46 seconds East a distance of 611.24 feet to a 5/8" iron pin set, passing a 1/2" iron pin with 3/4" plastic ID cap stamped MPB-6803 found at a distance of 28.01 feet, and being the point of **Beginning** of the tract of land to be described;

Thence North 13 degrees 34 minutes 51 seconds West a distance of 343.48 feet to a 5/8" iron pin with 1-1/4" plastic ID cap stamped LPG-6344 found;

Thence North 84 degrees 05 minutes 17 seconds East a distance of 330.91 feet to a 5/8" iron pin with 1-1/4" plastic ID cap stamped LPG-6344 found;

Thence South 07 degrees 10 minutes 07 seconds East a distance of 369.54 feet to a 5/8" iron pin with 1-1/4" plastic ID cap stamped LPG-6344 found;

Thence South 89 degrees 44 minutes 46 seconds West a distance of 294.61 feet to the point of beginning and containing 2.534 acres, more or less, subject to the public easement of said County Road 9 (Kreashbaum Road), and any other public or private easements of record.

The above 2.534 acre survey was based upon information obtained from tax maps, deed descriptions, previous surveys, existing monumentation, and an existing public road. The reference bearing for this survey is the west line of Section 23 as North 00 degrees 15 minutes 14 seconds West. Bearings are based upon an assumed meridian and are to denote angles only.

All iron pins set by this survey are 5/8" by 30" and are capped by a 1-1/4" plastic identification cap stamped "SVE-8127".

The above described property was surveyed by S. Vince Evans, Ohio Registered Surveyor No. 8127, on October 9, 2006.

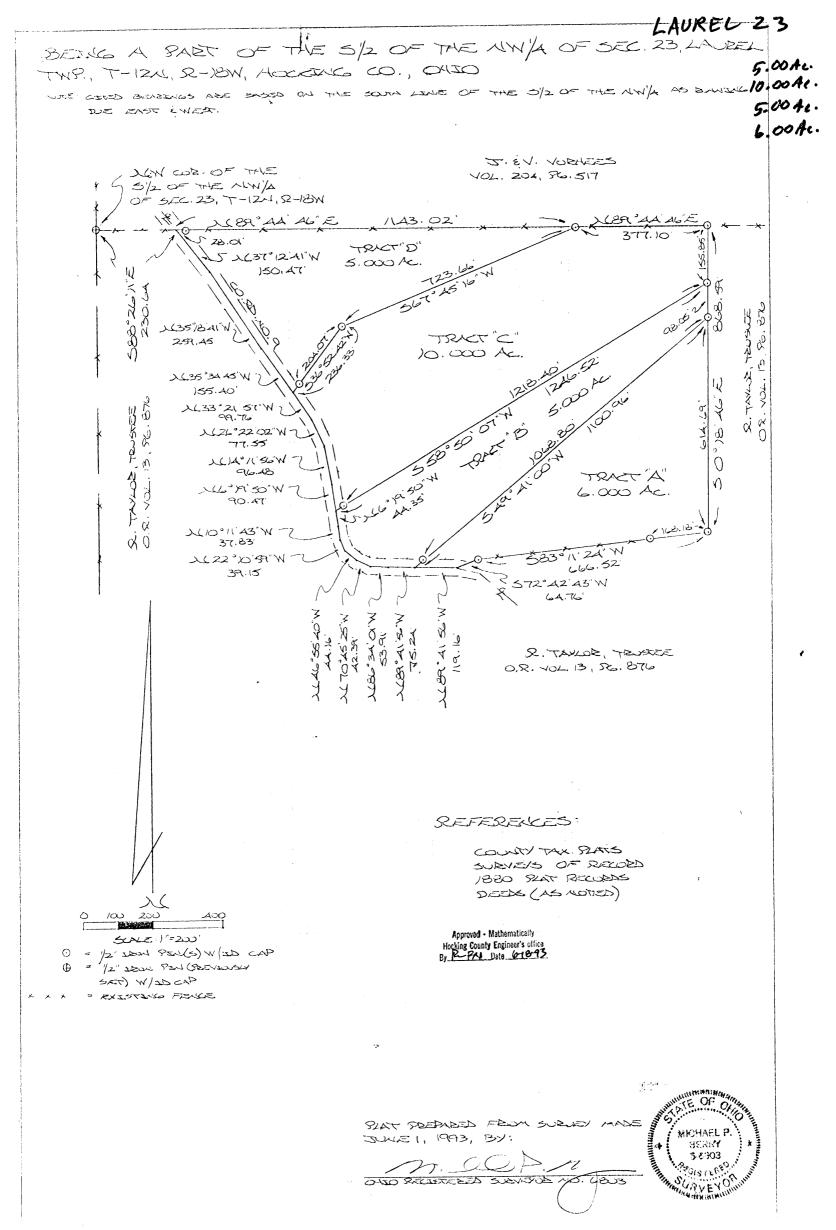
Ana

S. Vince Evans, P. S. 8127

Survey by: SVE Surveying S. Vince Evans, P. S. 8127 37381 Davis Chapel Road Logan, Ohio 43138 Phone (740) 380-3884 FAX (740) 380-0134 CONDITIONAL APPROVAL/ TRANSFER Not to be used as separate building site or transferred as an independent parcel in the future without Planning Commission and/or Health Department approval

Approved - Mathematically Hocking County Engineer's Office

EY <u>WB</u> DATE <u>10-16-06</u>



TRACT "A"

Being a part of a tract of land described in Vol. 13, Pg. 876, Hocking Co. Official Records, situated in the S¹/₂ of the NW¹/₄ of Sec. 23, Laurel Twp., T-12N, R-18W, Hocking Co., Ohio, and being more particulary described as follows:

Beginning, for reference, at an iron pin set on the north line of said $S_2^{1/2}$ of the NW^{1/4}, said pin being referenced by an iron pin previously set on the NW corner of said $S_2^{1/2}$ which bears $5 89^{\circ}$ 44' 46" W a distance of 1520.12 ft. and N 88^o 26' 11"W a distance of 230.64 ft.;

Thence S 0° 18' 46" E a distance of 253.90 ft. to an iron pin set, said pin being the principal place of beginning for the tract here-in described;

Thence S 0° 18' 46" E a distance of 614.69 ft. to an iron pin set;

Thence S 83^o 11' 24" W, passing an iron pin set at 168.18 ft., going a total distance of 666.52 ft. to an iron pin set;

Thence S 72⁰ 42' 43" W a distance of 64.76 ft. to a point in the center of Co. Rd. No. 9;

Thence, with the center of said county road, N 89° 41' 56" W a distance of 119.16 ft. to a point;

Thence, with a new line, N 49[°] 41' 00" E, passing an iron pin set at 32.16 ft., going a total distance of 1100.96 ft. to the principal place of beginning, containing 6.000 acres, more or less, and being subject to the right-of-way of Co. Rd. No. 9 and all valid easements.

Cited bearings are based on the south line of the $S^{1/2}_{2}$ of the NW4 as running due East & West.

All iron pins described as being set or previously set are $1/2" \times 30"$ with an attached plastic identification cap.

The above description is the result of an actual survey made by Michael P. Berry, Ohio Registered Surveyor No. 6803, on June 1, 1993.

Approved - Mathematically Hacking County Engineer's office By R-FA Date 6-11293

Michael P. Berry #6803

TRACT "B"

Being a part of a tract of land described in Vol. 13, Pg, 876, Hocking Co. Official Records, situated in the S¹₂ of the NW¹₄ of Sec. 23, Laurel Twp., T-12N, R-18W, Hocking Co., Ohio, and being more particulary described as follows:

Beginning, for reference, at an iron pin set on the north line of said S_2^{1} of the NW¹₄, said pin being referenced by an iron pin previously set on the NW corner of said S_2^{1} which bears -589° 44' 46" W a distance of 1520,12 ft, and N 88° 26' 11" W a distance of 230.64 ft.;

Thence S 0° 18' 46" E a distance of 155.85 ft. to an iron pin set, said pin being the principal place of beginning for the tract here-in described;

Thence S 0° 18' 46" E a distance of 98,05 ft. to an iron pin set;

Thence S 49° 41' 00" W, passing an iron pin set at 1068.80 ft., going a total distance of 1100.96 ft. to a point in the center of Co. Rd. No. 9;

Thence with the center of said county road the following seven (7) courses:

1) N 89⁰ 41' 56" W a distance of **75.2A** ft. to a point;

2) N 86^{\circ} 34' 01" W a distance of 53.91 ft. to a point;

3) N 70[°] 45' 25" W a distance of 42.39 ft. to a point;

4) N 46° 55' 40" W a distance of 44.16 ft. to a point;

5) N 22° 10' 59" W a distance of 39.15 ft. to a point;

6) N 10⁰ 11' 43" W a distance of 37.83 ft. to a point;

7) N 6^{\circ} 19^{\circ} 50^{\circ} W a distance of 44.35 ft, to a point;

Thence, with a new line, N 58⁰ 50' 07" E, passing an iron pin set at 28.12 ft., going a total distance of 1246.52 ft. to the principal place of beginning, containing 5.000 acres, more or less, and being subject to the right-of-way of Co. Rd. No. 9 and all valid easements.

Cited bearings are based on the south line of the S^{1}_{2} of the NW4 as running due East & West.

All iron pins described as being set or previously set are $1/2" \times 30"$ with an attached plastic identification cap.

The above description is the result of an actual survey made by Michael P. Berry, Ohio Registered Surveyor No. 6803, on June 1, 1993.

Approved - Mathematically Hosking County Engineer's office

Michael P. Berr #6803

TRACT "C"

Being a part of a tract of land described in Vol. 13, Pg. 876, Hocking Co. Official Records, situated in the S½ of the NW½ of Sec. 23, Laurel Twp., T-12N, R-18W, Hocking Co., Ohio, and being more particulary described as follows:

Beginning at an iron pin set on the north line of said S¹₂ of the NW¹₄, said pin being referenced by an iron pin previously set on the NW corner of said S¹₂ which bears S 89[°] 44^{*} 46" W a distance of 1143.02 ft, and N 88[°] 26^{*} 11" W a distance of 230.64 ft.;

Thence, with the north line of said S_2^{1} , N 89⁰ 44¹ 46" E a distance of 377.10 ft. to an iron pin set;

Thence S 0° 18' 46" E a distance of 155.85 ft. to an iron pin set;

Thence S 58° 50' 07" W, passing an iron pin set at 1218,40 ft., going a total distance of 1246.52 ft. to a point in the center of Co. Rd. No. 9;

Thence with the center of said county road the following four (4) courses:

1) N 6° 19' 50" W a distance of 90.47 ft. to a point;

2) N 14⁰ 11' 56" W a distance of 96.48 ft. to a point;

3) N 26^o 22' 02" W a distance of 77.55 ft, to a point;

4) N 33^o 21' 57" W a distance of 99.76 ft. to a point;

Thence, with a new line, N 36° 52' 42" E, passing an iron pin set at 32.26 ft., going a total distance of 236.33 ft. to an iron pin set;

Thence N 67⁰ 45' 16" E a distance of 723.66 ft. to the place of beginning, containing 10.000 acres, moe or less, and being subject to the right-of-way of Co. Rd. No. 9 and all valid easements.

Cited bearings are based on the south line of the $S^{1/2}_{2}$ of the NW4 as running due East & West.

All iron pins described as being set or previously set are $1/2" \times 30"$ with an attached plastic identification cap.

The above description is the result of an actual survey made by Michael P. Berry, Ohio Registered Surveyor No. 6803, on June 1, 1993.

Approved - Mathematically Hocking County Engineer's office By ALFN Date 618-97

Michael P. Berry #6803

TRACT "D"

Being a part of a tract of land described in Vol. 13, Pg. 876, Hocking Co. Official Records, situated in the S¹₂ of the NW¹₄ of Sec. 23, Laurel Twp., T-12N, R-18W, Hocking Co., Ohio, and being more particulary described as follows:

Beginning at the intersection of the north line of said S_2^1 of the NW4 with the centerline of Co, Rd, No. 9, said point being referenced by an iron pin previouly set on the NW corner of said S_2^1 which bears N 88⁰ 26' 11" W a distance of 230.64 ft.;

Thence, with said north line, N 89⁰ 44¹ 46" E, passing an iron pin set at 28.01 ft., going a total distance of 1143.02 ft. to an iron pin set;

Thence, with a new line, S 67° 45' 16" W a distance of 723.66 ft. to an iron pin set; Thence S 36° 52' 42" W, passing an iron pin set at 204.07 ft., going a total distance of 236.33 ft. to a point in the center of Co. Rd. No. 9;

Thence, with the center of Co. Rd. No. 9 the following three (3) courses:

1) N 35° 34' 45" W a distance of 155.40 ft. to a point;

2) N 35° 18° 41" W a distance of 259.45 ft. to a point;

3) N 37^o 12' 41" W a distance of 150.47 ft. to the place of beginning, containing 5,000 acres, more or less, and being subject to the right-of-way of Co. Rd. No. 9 and all valid easements.

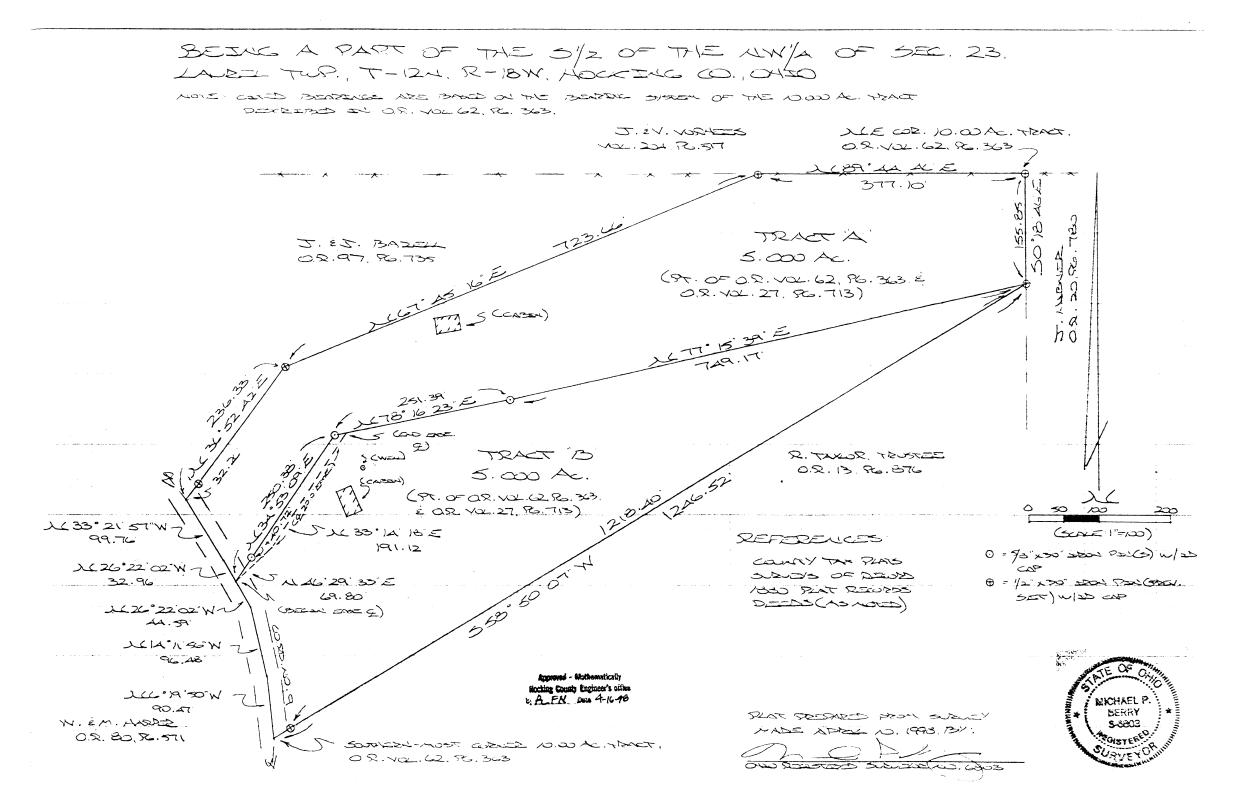
Cited bearings are based on the south line of the $S^{1/2}_{2}$ of the NW4 as running due East & West.

All iron pins described as being set or previously set are $1/2" \times 30"$ with an attached plastic identification cap.

The above description is the result of an actual survey made by Michael P. Berry, Ohio Registered Surveyor No. 6803, on June 1, 1993.

Approved - Mathematically Hocking County Engineer's office By R. F. Date 6-18-93

Michael P, Berry 6803



DESCRIPTION OF 20.0 FT. WIDE EASEMENT

Being a non-exclusive 20.0 ft. wide easement for the purpose of ingress & egress across part of a tract described in O.R. Vol. 62, Pg. 363, situated in the S 1/2 of the NW 1/4 of Sec. 23, Laurel Twp., T-12N, R-18W, Hocking Co., Ohio. The centerline of said easement is described as follows:

Beginning at a point in the center of Co. Rd. No. 9 from which the southern-most corner of the 10.000 Ac. tract described in O.R. Vol. 62, Pg. 363, bears S 26 degrees 22' 02" E a distance of 44.59 ft., S 14 degrees 11' 56" E a distance of 96.48 ft., and S 6 19' 50" E a distance of 90.47 ft.;

Thence with the center of an existing drive the following two (2) courses:

1) N 46 degrees 29' 33" E a distance of 69.80 ft. to a point;

2) N 33 degrees 14' 18" E a distance of 191.12 ft. to a point of termination.

The above description is the result of an actual survey made by Michael P. Berry, Ohio Registered Surveyor No. 6803, on April 10, 1998.

Approved - Mathematically Hocking County Engineer's office b, AFN Date 4-16-98

#6803 Michael P. Berry

-TRACT-UA

Being a part of a tract of land last transferred in Vol. 62, Pg. 363, Hocking Co. Official Records, situated in the S 1/2 of the NW 1/4 of Sec. 23, Laurel Twp., T-12N, R-18W, Hocking Co., Ohio, and being more particularly described as follows:

Beginning at an iron pin previously set on the NE corner of the 10.000 Ac. tract described in O.R. Vol. 62, Pg. 363;

Thence, with the east line of said tract, S 0 degrees 18' 46" E a distance of 155.85 ft. to an iron pin previously set;

Thence with new lines the following three (3) courses:

1) S 77 degrees 15' 39" W a distance of 749.17 ft. to an iron pin set;

2) S 78 degrees 16' 23" W a distance of 251.39 ft. to an iron pin set;

3) S 34 degrees 53' 09" W, passing an iron pin set at 209.66 ft., going a total distance of 250.38 ft. to a point in the center of Co. Rd. No. 9;

Thence with the center of said county road the following two (2) courses:

1) N 26 degrees 22' 02" W a distance of 32.96 ft. to a point;

2) N 33 degrees 21' 57" W a distance of 99.76 ft. to a point;

Thence leaving Co. Rd. No. 9 and with the northerly boundary of said 10.00 Ac. parent tract the following three (3) courses:

1) N 36 degrees 52' 42" E, passing an iron pin previously set at 32.26 ft., going a total distance of 236.33 ft. to an iron pin previously set;

2) N 67 degrees 45' 16" E a distance of 723.66 ft. to an iron pin previously set;

3) N 89 degrees 44' 46" E a distance of 377.10 ft. to the place of beginning, containing 5.000 acres, more or less, and being subject to the right-of-way of Co. Rd. No. 9 and all valid easements.

Cited bearings are based on the bearing system of the 10.000 Ac. tract described in O.R. Vol. 62 Pg. 363.

All iron pins described as being set are 5/8" X 30" with an attached plastic identification cap.

All iron pins described as being previously set are 1/2" X 30" with an attached plastic identification cap.

The above description is the result of an actual survey made by Michael P. Berry, Ohio Registered Surveyor No. 6803, on April 10, 1998.

> Approved - Mathematically Hocking County Engineer's office 6, K-FN Dava 4-16-78

TRACT "B"

Being a part of a tract of land last transferred in Vol. 62, Pg. 363, Hocking Co. Official Records, situated in the 5 1/2 of the NW 1/4 of Sec. 23, Laurel Twp., T-12N, R-18W, Hocking Co., Ohio, and being more particularly described as follows:

Beginning at a point in the center of Co. Rd. No. 9, said point being the southernmost corner of the 10.000 Ac. tract described in O.R. Vol. 62, Pg. 363;

Thence with the center of Co. Rd. No. 9 the following three (3) courses:

1) N 6 degrees 19' 50" W a distance of 90.47 ft. to a point;

2) N 14 degrees 11' 56" W a distance of 96.48 ft. to a point;

3) N 26 degrees 22' 02" W a distance of 44.59 ft. to a point;

Thence leaving Co. Rd. No. 9 and with a series of new lines the following three (3) courses:

1) N 34 degrees 53' 09" E, passing an iron pin set at 40.72 ft., going a total distance of 250.38 ft. to an iron pin set;

2) N 78 degrees 16' 23" E a distance of 251.39 ft. to an iron pin set;

3) N 77 degrees 15' 39" E a distance of 749.17 ft. to an iron pin previously set; Thence, with the southerly line of said 10.000 Ac. parent tract, S 58 degrees 50' 07"
W, passing an iron pin previously set at 1218.40 ft., going a total distance of 1246.52 ft. to the place of beginning, containing 5.000 acres, more or less, and being subject to the right-of-way of Co. Rd. No. 9 and all valid easements.

Cited bearings are based on the bearing system of the 10.000 Ac. tract described in O.R. Vol. 62, Pg. 363.

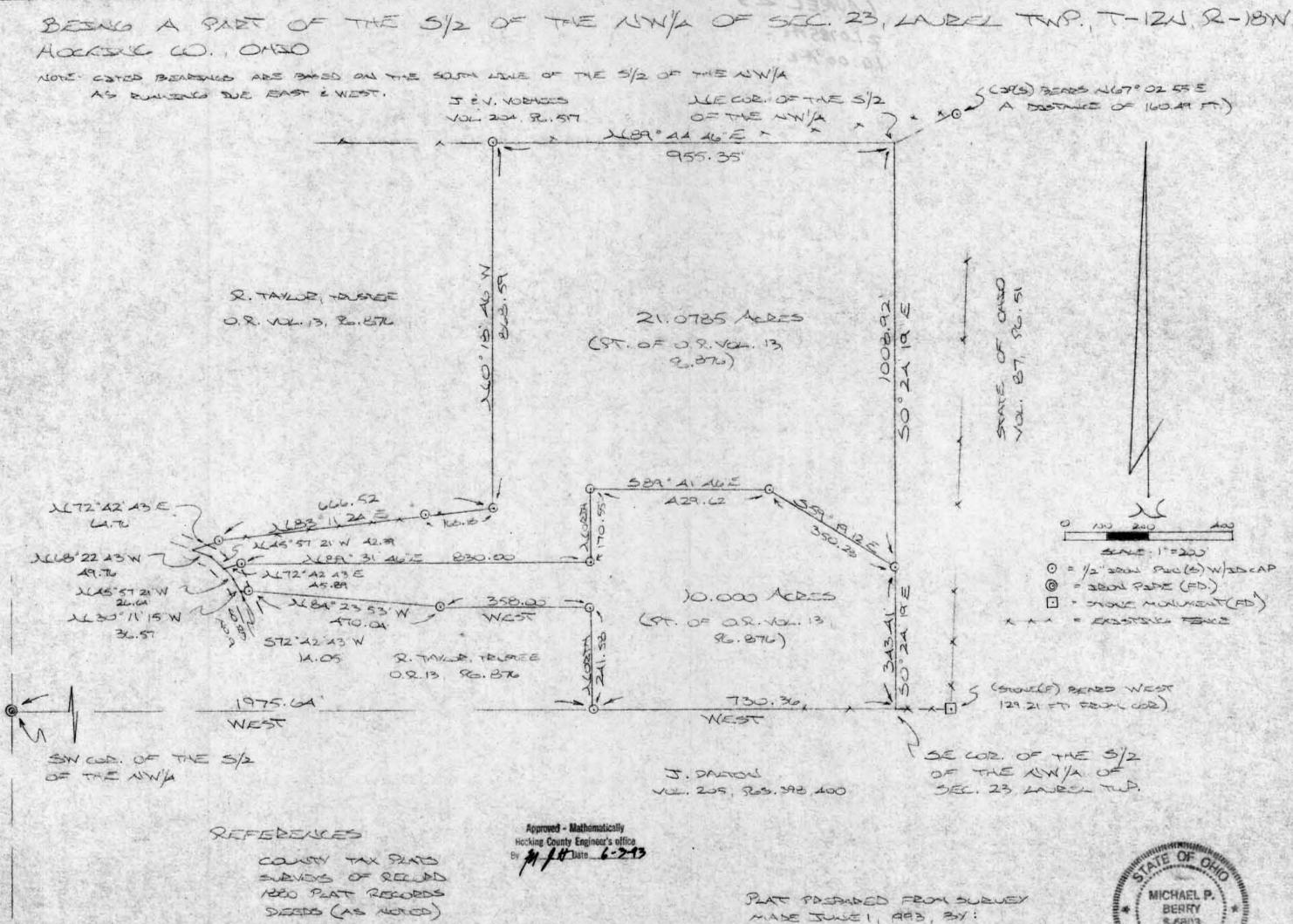
All iron pins described as being set are $5/8" \times 30"$ with an attached plastic identification cap.

All iron pins described as being previously set are $1/2" \times 30"$ with an attached plastic identification cap.

The above description is the result of an actual survey made by Michael P. Berry, Ohio Registered Surveyor No. 6803, on April 10, 1998.

Approved - Mathematically Hocking County Engineer's office b, METN Date 4-16-78

Michael P.



m. COP. 04 OTSO RECENTENED SUBJECTER NO. 6803

((39(5) BEARS ~ 167 02 55 E 30 A DETAILE OF 160.49 FT.) 0 0 100 200 SCALE : 1"=200" 0 = 1/2" SROW FUC (B) WISDEAP @ = seon Pape (FD.) - more more more - D X + + = EXSTRES = + + + - 129.21 FT ERING WEST SE COR. OF THE 5/2 OF THE XW/A OF SEC. 23 LAUREL TUP. MICHAEL P BERRY \$ 6803 ABTERS

DESCRIPTION OF 10,00 ACRE TRACT

Being a part of a tract of land described in Vol. 13, Pg. 876, Hocking Co. Official Records, situated in the S¹/₂ of the NW¹/₄ of Sec. 23, Laurel Twp., T-12N, R-18W, Hocking Co., Ohio, and being more particulary described as follows:

Beginning at the SE corner of said S_2^1 of the NW4 of Sec. 23, said point being referenced by a stone monument found which bears West a distance of 129.21 ft.;

Thence, with the south line of said S_2^{l} , West a distance of 730.36 ft. to an iron pin set, said pin being referenced by an iron pipe found on the SW corner of said S_2^{l} which bears West a distance of 1975.64 Ft.;

Thence, with a new line, North a distance of 241.58 ft. to an iron pin set; Thence, West a distance of 358.00 ft. to an iron pin set;

Thence N 84⁰ 23' 53" W a distance of 470.04 ft. to an iron pin set;

Thence S 72° 42' 43" W a distance of 14.05 ft. to a point in the center of Co. Rd. No. 9;

Thence, with the center of said county road the following two (2) courses:

1) N 30° 11' 15" W a distance of 36.57 ft. to a point;

2) N 45° 57' 21" W a distance of 26.61 ft. to a point;

Thence, leaving Co. Rd. No. 9, N 72° 42' 43" E a distance of 45.89 ft. to an iron pin set;

Thence N 89° 31' 46" E a distance of 830.00 ft. to an iron pin set; Thence North a distance of 170.55 ft. to an iron pin set; Thence S 89° 41' 46" E a distance of 429.62 ft. to an iron pin set;

Thence S 59° 19' 12" E a distance of 350,28 ft, to an iron pin set on the east line of said S¹₂ of the AN/J_A ;

Thence, with said east line, S 0° 24° 19" E a distance of 343.41 ft. to the place of beginning, containing 10.000 acres, more or less, and being subject to the right-ofway of Co. Rd. No. 9 and all valid easements.

Cited bearings are based on the south line of the $S^{1}\!_{2}$ of the NW4 as running due East & West.

All iron pins described as being set are 1/2" X 30" with an attached plastic identification cap.

The above description is the result of an actual survey made by Michael P. Berry, Ohio Registered Surveyor No. 6803, on June 1, 1993.

Approved - Mathematically Hocking County Engineer's offic Vate 6-3

6803

DESCRIPTION OF 21.0785 ACRE TRACT

Being a part of a tract of land described in Vol. 13, Pg. 876, Hocking Co. Official Records, situated in the S¹/₂ of the NW¹/₄ of Sec. 23, Laurel Twp., T-12N, R-18W, Hocking Co., Ohio, and being more particulary described as follows:

Beginning at the NE corner of said S_2^1 of the NW4 of Sec. 23, said corner being referenced by an iron pin set which bears N 67⁰ 02' 55" E a distance of 160.49 ft.;

Thence, with the east line of said S_2^{L} , S 0^{O} 24' 19" E a distance of 1008.92 ft. to an iron pin set;

Thence with a series of new lines the following five (5) courses:

1) N 59[°] 19' 12" W a distance of 350.28 ft. to an iron pin set;

2) N 89° 41' 46" W a distance of 429.62 ft. to an iron pin set;

3) South a distance of 170.55 ft. to an iron pin set;

4) S 89° 31' 46" W a distance of 830.00 ft, to an iron pin set;

5) S 72[°] 42' 43" W a distance of 45.89 ft. to a point in the center of Co. Rd. No. 9;

Thence with the center of said county road the following two (2) courses:

1) N 45° 57' 21" W a distance of 42.39 ft. to a point;

2) N 68° 22' 43" W a distance of 49.76 ft. to a point; Thence, with a new line, N 72° 42' 43" E a distance of 64.76 ft. to an iron pin set; Thence, N 83° 11' 24" E, passing an iron pin set at 498.34 ft., going a total distance of 666.52 ft. to an iron pin set;

Thence N 0⁰ 18' 46" W a distance of 868.59 ft. to an iron pin set on the north line of said $S^{\frac{1}{2}}$ of the NW¹₄;

Thence, with said north line, N 89° 44' 46" E a distance of 955.35 ft. to the place of beginning, containing 21.0785 acres, more or less, and being subject to the right-of-way of Co. Rd. No. 9 and all valid easements.


Cited bearings are based on the south line of the S½ of the NW4 as running due East & West.

All iron pins described as being set are 1/2" X 30" with an attached plastic identification cap.

The above description is the result of an actual survey made by Michael P. Berry, Ohio Registered Surveyor No. 6803, on June 1, 1993.

Approved - Mathematically Hocking County Engineer's off

Michael P. Berr #6803



SW COR. OF THE EX2 OF THE SWILL OF SEL. 23. LAUREL TWP.

> Approved - Mathematically Hocking County Engineer's office By P-11 Date 10-16-87

STATE OF OASO YOL 89, 96. 547

> I HEREBY DECLARE THAT THIS RUAT IS A HELE AND ACCUENTE REPRESENTATION OF THE PREMISES SHOWS ADDRED AS DETERATED BY AN ACTUM HO LATERVESTAND TOBER YN STOLID BLAN VEVEL THE 14TH DAY OF OCTOBER, 1987.

323.37

ATE OF

MICHAEL P

BERRY S-6803 A GISTEREO SURVEYO

ONTO RELISTICE SURVERA NO. 6803

DESCRIPTION OF SURVEY FOR JIM DALTON

Being a part of a tract of land described in Vol. 138, Pg. 48, Vol. 154, Pg. 77, and Vol. 182, Pg. 735, Hocking Co. Deed Records, situated in the E½ of the SW¼ of Sec. 23, Laurel Twp., T-12N, R-18W, Hocking Co., Ohio, and being more particularly described as follows:

Beginning, for reference, at the SW corner of a 5.17 acre tract described in Vol. 198, Pg. 377, said corner being referenced by the SW corner of the E_2^1 of the SW4 of said Sec. 23 which bears S 6^o 53' 23" W a distance of 166.68 ft.;

Thence, with the south line of said 5.17 acre tract, S 84° 26' 41" E a distance of 737.30 ft. to a point in the center of Co. Rd. No. 9 (Kreashbaum Rd.), said point being the principal place of beginning for the tract herein described and being referenced by an iron pin set which bears S 85° 55' 33" E a distance of 23.06 ft.;

hence, with the center of said Co. Rd. No. 9 the following five (5) courses:

1) N 25° 47' 08" W a distance of 133.45 ft. to a point;

2) N 65° 50' 03" W a distance of 255.02 ft. to a R/R spike found;

3) N 48° 42' 55" W a distance of 96.77 ft. to a point;

4) N 27^o 31' 00" W a distance of 372.77 ft. to a point;

5) N 50° 57' 06" W a distance of 154.79 ft. to a point on the west line of said E¹₂ of the SW¹₄, said point being referenced by an iron pin found which bears S 6° 53' 23 W a distance of 29.32 ft.;

Thence, with said west line, N 6° 53' 23" E a distance of 363.36 ft. to a point from which an iron pin set bears N 40° 07' 10" W a distance of 5.81 ft.;

Thence, with a new line, S 40° 07' 10" E, passing an iron pin set at 1443.43 ft., going a total distance of 1449.68 ft. to a point on the north line of a 5.0 acre tract described in Vol. 89, Pg. 547;

Thence, with said north line, N 84[°] 26' 41" W a distance of 323.37 ft. to the principal place of beginning, containing 7.1627 acres, more or less, and being subject to the right-of-way of Co. Rd. No. 9 and all valid easements.

Cited bearings are based on a previous survey and are for the determination of angles only.

All iron pins described as being set are 5/8" X 30" with an attached plastic identification cap.

The above description is the result of an actual survey made by Michael P. Berry, Ohio Registered Surveyor No. 6803, on October 14, 1987.

> Approved - Mathematically Hocking County Engineer's office By ______ Date 10-76-87

#6803 Ρ. Michaël

PLAT OF SURVEY FOR

and the

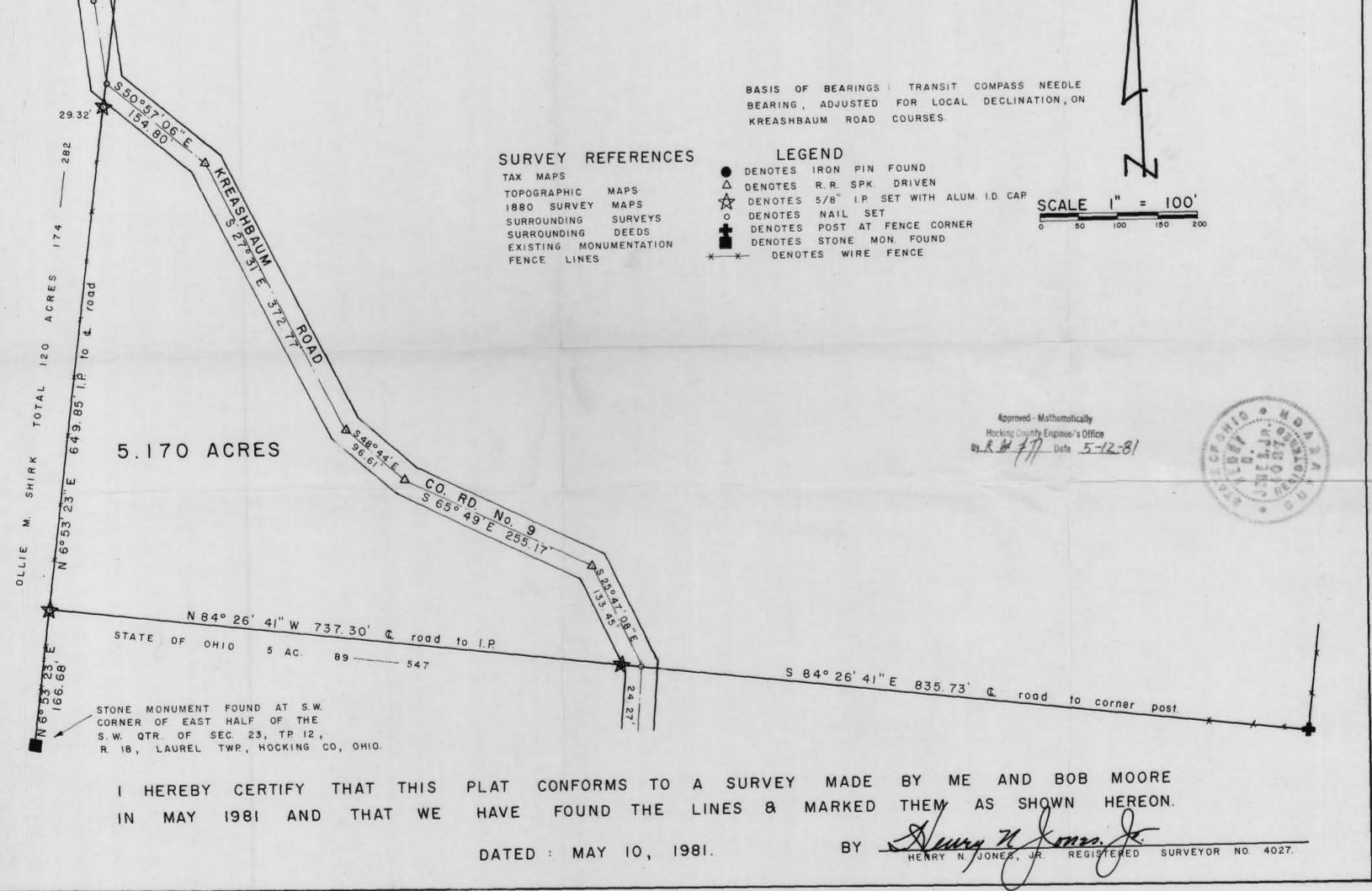
53'


RUTH FLOWERS ET AL. TO DELINEATE A 5.170 ACRE PARCEL OF LAND OUT OF THIER 76 ACRE TRACT TRANSFERRED TO THEM AS SHOWN OF RECORD IN D.B. 154 P 77. THE 5.170 ACRE TRACT BEING SITUATED IN THE S.E. QTR. OF THE S.W. QTR. OF SECTION 23, TWP. 12, R. 18, LAUREL TWP., HOCKING COUNTY, OHIO.

RUTH FLOWERS, ET. AL.

76 ACRES

154 ---- 77

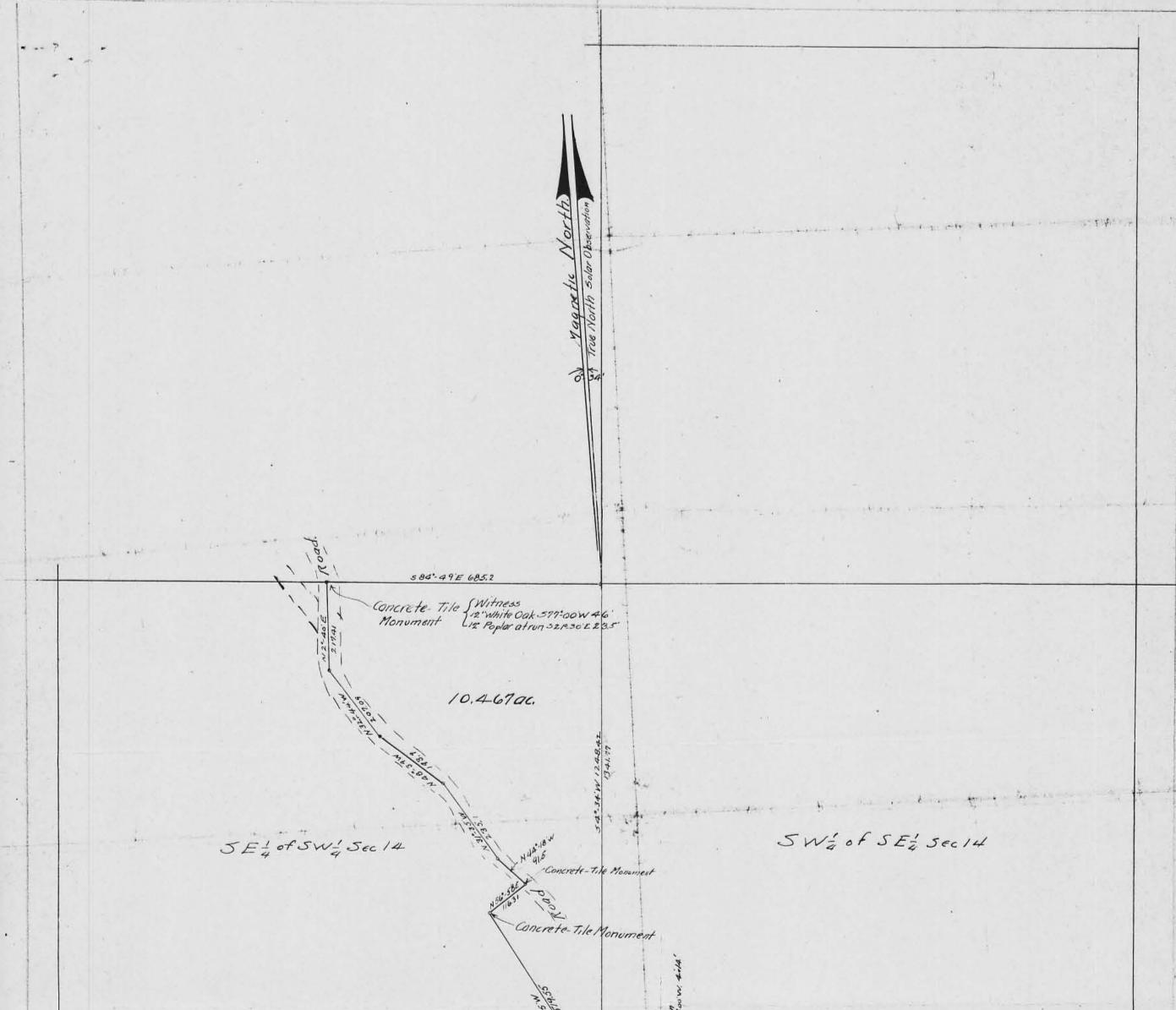




Wind Weser. for Moures 5.170 Ac. Sec 23, June Jup 5.170 Ac. Being a part of 14 acres of land transferred to Ruth Flowers of al as shown of record in Deed Book 154 p. 77, said part being situated in the Southeast Quarter of the south west Quarter of Jection 23, TP. 12. R. 18, Laurel Tourship, Hocking County and more particularly described as follows; Beginning for a point of reference at a stone Monument Guarter of Section 23, Tp. 12, R. 18, Laurel Township, Hocking County, Chio; Thence N 6° 53' 23" E with and along the Ch-Gtr. Section line for a distance of 166.68 feet to a 5/8 inch Iron pin set with an aluminum identification cap, The true place it beginning of this description; Thence continuing with and along the Ghr-Gtr section line N 6 53 23" E for a distance ch- 649.85 to a nail set in the center of Kreashbaum Road (Co Rd No 9), passing a 5/8 inch iron pin set on line with an aluminum identification Cap al 620.53 leet; Frence 5 50' 57' CO" E with and along the center of Kreash baim Road for a distance of 154.80 feet to a R.R. spr. set, Thence 527° 31'E with and along the center of Kreashbaun Road for a distance of 312. 17 teet to a R.R. spx. set; Thence 548° 44'E with and along the center of Kreashban Road for a distance in 96.61 feet to a R.R. Spr. set; Thence 565° 49'E with and along the center of Kreashbauer Road for a distance of E 255.17 Feet to R.R. spr. set Thence 5 25 47'08" E with and along the center it Kreash buinne Road for a distance of 133.45 feet to a nail set;

Thence N 84° 26'41" W for a distance of 737.30 tect to the iven pin set at the true place of beginning of this description passing a 5/3 inch iron pin set on line with an aluminum identification cap at 24.27 feet and containing 5.170 acres, more or less, of land subject to Highway and any other easements of record. This description prepared by Henry N. Jones, Jr., Req. Surveyor No 4027, from a survey of the 5.170 acre parcel Made N May 1981. the basis of bearings used in this description is the bearing them by the transit compass needle, adjusted for locat declination, on the Kreash baum Read Courses. Approved - Mathematically Hocking County Engineer's Office BL K 22 FT Date 5-12-91

LAUREC . 234 22 2072-N-86°03'37"W SEC # 16 NE Co. 1475.85 NY NW gute 634:15 SEC- 22 Da Brie Da iP 5-86°03' 37"F SEC-23 trafia Fili 841.70 INRHEES SEC #23 VORHEES SMILE & RD 6,012-12 3 190°23 120. VORHEES 204 41 385.52' 1077 385.12' PIRE 5-310,6% N-74.03'E TER LAUREL TW.P. HOCKING CO. OHO T#12 R #18 BEINE IN N.W. GUNDER OF SECTIZZ APPROVED AND NE QUARTER OF SECT 22 HOCKING COUNTY REF VOL-104 PALE 28-HOCFING OC RECORDERS OFFICE ENGINEERS OFFICE LOGAN, OHIO 43138



8 Birch online 51.84 Stone 584"-35'E 1353.0 Secline Sec 14 14.13.78 - 58' OOE 4.14 5PC.23 13.97 ASW Concrete Tile Monument :059 ac. NE' of NN' Sec 23 Lotz Homer Shein Property Transfer to Smith & Johnson. Sec 14 Bc 23 Laurel Twp Hocking Co. A.W. Seabright Logan Ohio July 4.1935. All Bearings given in Deed and Plat are Magnetic

Residue of Homer Schein Land Sec. 14-22-23, Laurel Township Hocking County, Ohio

PARCEL 1. Boing the Southeast quarter of the Southwest quarter of said Section 14, except the following tract: Beginning at a point on the quarter section line which point bears South 84 degrees - 35 minutes East 1353 feet and North 4 degrees - 34 minutes East 93.35 feet from a stone placed on the South line of Section 14, said stone being the Southwest corner of said Southeast quarter of the Southwest quarter; thence North twenty-eight degrees - 15 minutes West 519.35 feet to a concrete monument; thence North 56 degrees - 58 minutes East 116.31 feet to a concrete monument in the center of a road; thence by said road North 44 degrees - 18 minutes West 91.5 feet; thence North 31 degrees - 36 minutes West 235.1 faet, North 48 degrees - 39 minutes West 193.1 feet; thence North 32 degrees - 44 minutes West 207.9 feet; thence North 2 degrees - 40 minutes East 217.41 feet to a concrete monument in the North line of said Southeast quarter of Southwest quarter; thence South 84 degrees - 49 minutes East 685.2 feet to the said quarter section line; thence with the said quarter section line, South 4 degrees - 34 minutes West 1248.42 feet to the place of beginning, containing 10.467 Acres, leaving in said tract herein conveyed 31.4 Acres, more or less.

EARCEL 2. Being in the Southwest corner of the Southwest quarter of the Southeast quarter of said Section 14 and beginning at a point on the South line of said Section 14, said beginning point being South 84 degrees - 35 minutes East 1413.78 feet from the stone at the Southwest corner of the Southeast quarter of the Southwest quarter; thence North 28 degrees - 15 minutes West 112.12 feet; thence South 4 degrees - 34 minutes West 93.35 feet; thence South 84 degrees - 35 minutes East 60.78 feet to the place of beginning, containing 0.13 Acres.

FARCEL 3. Being the Northwest quarter of the Northwest quarter and Lot 2 of said Section 23, containing 94 Acres, but excepting from Lot 2 a small tract of land described as follows: Beginning at a point in the North line of said Section 23 which point bears South 84 degrees - 36 minutes East 1413.78 feet from the stone placed on said North line of Section 23 and being the Southwest corner of the Southeast quarter of the Southwest quarter of Section 14; thence with said North line of Section 23, South 84 degrees - 35 minutes East 126.46 feet to the conter of a run; thence down the conter of said run South 8 degrees - 00 minutes East 4.14 feet; thence leaving said run South 77 degrees - 45 minutes North 28 degrees - 45 minutes West 83.97 feet to a point; thence North 28 degrees - 15 minutes West 44.22 feet to the place of beginning, containing 0.059 Acres, and leaving in said parcel 93,941 Acres, more or less.

brot riskol racol la sublegladden o'r Ionen (mensend 🖡 e ath years Highlan

FARCEL 4. Being the East half of the Northeast quarter, and the Northeast quarter of the Southeast quarter of said Section 22, Bontaining 133. Aores, more of less totation on a rola the content of the rolation

The total acres herein conveyed being 258.471 Acres, more or less. rational and the second of the second se The second seco WY CHARTER ్రాజకారించి చారి ఉంది. సినిమి సినిమి సంగార్ ఉంది కారి సంగార్ స్రోజ్ స్రాజ్యాలు సంగార్ ఉంది. సినిమి స్పోర్ స్పోట్ సినిమి కారి సినిమి ు కుండి రాజనికి సంగారణ సంగా సార్కెట్ స్టార్ సార్ సార్కెట్ స్టార్ స్టా స్టార్ స్టార స్టార్ andunin 20 - prograf of diano orașe protreve danu în estature con a a apresenta a din estature con contra a contra contra din 1900 estature contra contra contra contra contra contra apresenta estature contra co de marche en la serie pressant de la serie de la s De marche en la serie de la . or a star , and b. f begaved black

And the second and the second n seine seine fahren galender einen seine Sterner er seine seine seine seine seine seine seine seine seine sein Konstructure seine fahren galenderen seine sei રંગમાં સામય તે તેના છે. આ જેવા ભળી છે. આ ગામ સમયદી દેવે કે તેના તેને સામય છે. તેને સામય માં આ ગામ છે. dine " energy in the second public of the second 2. commune - 11 minutes feet littell focus thouse fort a commune - 36 Abadise onto 11.12 forty chames - 12.12 Crypers - 12 minutes and -1.75 anerro alar palato no anamatratio peolo ada as tear

ೆ. ಮಾತ್ರಾಗಿ ಮತ್ತು ಸಂಕಾರದ ಇದು ಅವರಿಗೆ ಮಾಡಿತ್ಯವು ಸಂಕಾರ್ಣಿಯಾಗಿ ದಿಂದ ಪ್ರಚಾದರೆ 🖡 ಪ್ರದೇಶಗ 2 Thing & selective dust, and selections all motions in the sto of this is to get using a soulist as believed to at to fear the i Blim convegeta da al ini viando del contra contra estante a contra antica del antico del activitativa del contra d The same of the way of a france sources of the state of the state of the second The state of the state of the line of the line of the state of the st entre de la serger el des der de rechter de seerde et ander de tere server de l'estre l'estre l'estre aux d'étaires entre l'étaires entre l'étaires le constant de l'estre et l'est At the pulsation to not by puls new real deal of new object 20. The sec in, verte 19 Jørress - 45 månniger but 33.17 født og te jelers Sterbel, je jernes - 17 vinneser bogt sterket i Set is file finge og begin inge ar even provided in contract frances 95.8 3 saver, move a i de ter marial

Laurel 14 & 23

DESCRIPTION OF A 50.84 ACRE PARCEL OF LAND SITUATED IN THE SOUTHEAST QUARTER OF THE SOUTHWEST QUARTER OF SECTION 14 AND NORTHEAST QUARTER OF THE NORTHWEST QUARTER OF SECTION 23 AND THE NORTHWEST QUARTER OF THE NORTHEAST QUARTER OF SECTION 23, TOWNSHIP 12, HANGE 18, LAUREL TOWNSHIP, HOCKING COUNTY, OHIO AND BEING MORE ACCURATELY DESCRIBED AS FOLLOWS:

BEGINNING AT A STONE IN THE SOUTHWEST CORNER OF THE SOUTHEAST QUARTER OF THE SOUTHWEST QUARTER OF SECTION 14; THENCE NORTH 4-57 EAST A DISTANCE OF 276.38 FEET TO AN IRON PIN THE TRUE PLACE OF BEGINNING ; THENCE NORTH 4-57 EAST A DISTANCE OF 1052.89 FEET TO A CORNER POST; THENCE SOUTH 84-00 EAST A DISTANCE OF 303.81 FEET TO A SPIKE IN THE CENTERLINE OF TOWNSHIP ROAD 232; THENCE WITH THE CENTERLINE OF SAID ROAD THE FOLLOWING (11) COURSES AND DISTANCES:

(1) SOUTH 57-17 EAST A DISTANCE OF 214.19 FEET TO A SPIKE,

(2) SOUTH 66-32 EAST A DISTANCE OF 58.58 FEET TO A SPIKE,

(3) NORTH 79-13 EAST A DISTANCE OF 39.50 FEET TO A SPIKE,

(4) NORTH 50-48 EAST A DISTANCE OF 92.28 FEET TO A SPIKE,

(5) SOUTH 66-51 EAST A DISTANCE OF 29.27 FEET TO A SPIKE,

(6) SOUTH 3-30 WEST A DISTANCE OF 166.51 FEET TO A SPIKE,

(7) SOUTH 16-27 EAST A DISTANCE OFF60.47 FEET TO A SPIKE,

(8) SOUTH 35-38 EAST A DISTANCE OF 179.12 FEET TO A SPIKE,

(9) SOUTH 48-25 EAST A DISTANCE OF 166.22 FEET TO & SPIKE,

(10) SOUTH 31-39 EAST A DISTANCE OF 254.20 FEET TO A SPIKE,

(11) SOUTH 45-27 EAST A DISTANCE OF 82.61 FLET TO A SPIKE, IN THE CENTERLINE OF TOWNSHIP HOAD 232; THENCE SOUTH 56-48 WEST A DISTANCE OF 116.31 FEET TO A FENCE POST; THENCE SOUTH 27-24 EAST A DISTANCE OF 676.08 FEET TO A POST; THENCE NORTH 82-00 EAST A DISTANCE OF 121.69 FEET TO A POST; THENCE SOUTH 17-47 EAST A DISTANCE OF 110.18 FEET TO AN IKON PIN IN THE CENTERLINE O OF STREAM; THENCE WITH THE CENTERLINE OF SAID STREAM THE FOLLOWING (8) COURSES AND DISTANCES:

(1) SOUTH 43-22 EAST A DISTANCE OF 214.31 FEET TO AN IHON PIN,

(2) SOUTH 23-26EAST A DISTANCE OF 110.97 FEET TOAN IRON PIN,

(3) SOUTH 27-32 WEST A DISTANCE OF 198.35 FEEL TO ANNIRON PIN,

(4) SOUTH 11-25 WEST A DISTANCE OF 128.73 FEET TO AN IRON PIN,

(5) SOUTH 19-50 WEST A DISTANCE OF 134.87 FEET TO AN IRON PIN,

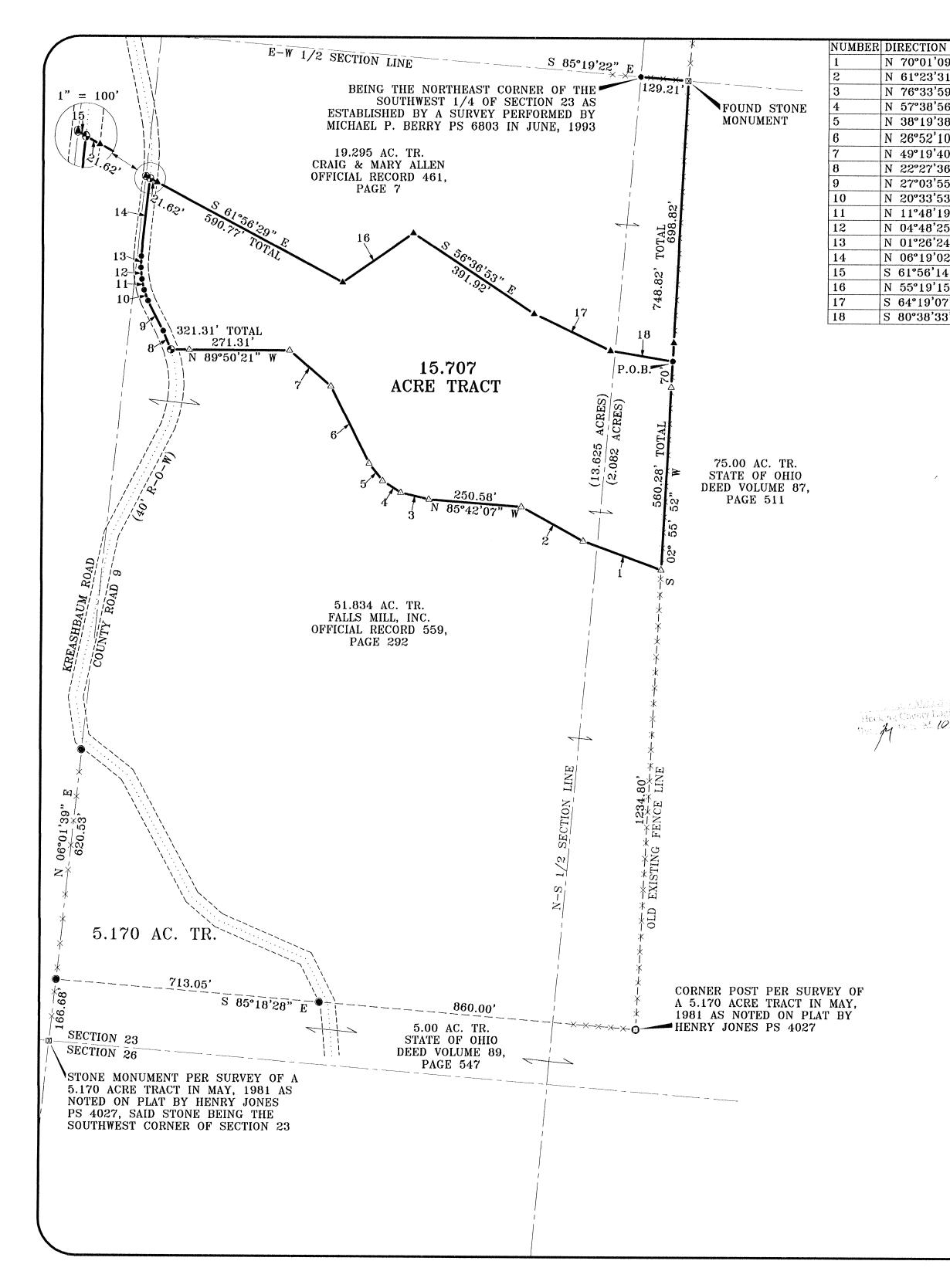
(6) SOUTH 9-59 EAST A DISTANCE OF 202.20 FEET TO AN IHON PIN,

(7) SOUTH 13-12 WESTAA DISTANCE OF 306.43 FEET TO AN IRON PIN,

(8) SOUTH 9-27 EAST A DISTANCE OF 20.00 FEET TO AN IHON PIN; THENCE NORTH 85-07 WEST A DISTANCE OF 769.41 FEET TO AN IHON PIN; THENCE NORTH 11-16 EAST A DISTANCE OF 584.19 FEET TO AN IRON PIN; THENCE³55-51 EAST A DISTANCE OF 601.00 FEET TO AN IHON PIN; THENCE SOUTH 89-41 WEST A DISTANCE OFF186.33 FEET TO AN IRON PIN; THENCE NORTH 72-58 WEST A DISTANCE OF 168.97 FEET TO AN IRON PIN; THENCE NORTH 53-49 WEST A DISTANCE OF 108.55 FEET TO AN IHON PIN; THENCE NORTH 68-42 WEST A DISTANCE OF 116.30 FEET TO AN IHON PIN; THENCE NORTH 49-57 WEST A DISTANCE OB 135.82 FEET TO AN IRON PIN; THENCE NORTH 50-11 WEST A DISTANCE OF 175.53 FEET TO AN IHON PIN; THENCE NORTH 74-48 WEST A DISTANCE OF 168.53 FEET TO AN IHON PIN; THENCE NORTH 47-19 WEST A DISTANCE OF 161.02 FEET TO AN IRON PIN; THENCE NORTH 67-22 WEST A DISTANCE OF 107.40 FEET TO AN IRON PIN; THENCE NORTH 42-43 WEST A DISTANCE OF 89.99 FEET TO AN IRON PIN; THENCE NORTH 40-37 WEST A DISTANCE OF 48.87 FEET TO AN IRON PIN THE TRUE PLACE OF BEGINNING AND CONTAINING 50.84 AURES OF LAND SUBJECT TO ALL EASEMENTS AND RIGHT_OF-WAYS OF RECORD WITH 29.74 AURES BEING IN THE SOUTHEAST QUARTER OF THE SOUTHWEST QUARTER OF SECTION 23 AND 10.90 AURES BEING IN THE NORTH EAST QUARTER OF THE NORTHEAST QUARTER OF SECTION 23 AND 10.20AURES BEING IN THE NORTH EAST QUARTER OF THE NORTHEAST QUARTER OF SECTION 23.



Prepared 10-08-26



70°01'09" W 225.45' 31°23'31" W 191.31' 76°33'59" W 77.70' 57°38'56" W 58.51' 38°19'38" W 60.00' 26°52'10" W 229.84' 59°19'40" W 147.39' 22°27'36" W 55.04' 27°03'55" W 91.16' 20°33'53" W 30.63' 1°48'19" W 30.40' 4°48'25" W 30.79' 1°26'24" E 30.64' 6°19'02" E 211.25' 1°56'14" E 12.47' 5°19'15" E 232.94' 4°19'07" E 228.81' 0°38'33" E 171.53'		P.S. PS	800–848–3548 FARMS PAUL SHARFT REPESSIONL SURFICE STOR 57. RT. 135 CLARCEUKG, OHIO 43115 CONSTRUCTION	
1	Scale: 1" = 200' REFERENCES: DEEDS AS NOTED COUNTY MAPS PREVIOUS SURVEYS EXISTING MONUMENTS	AO HATT	SHARRETT C S-8019	Anna E A Zana
FORMERLY IN RECORDED IN HOCKING COUN ALL SET 5/8" IDENTIFICATION BEARINGS ARE 28, 2018, UTII	 LEGEND: FOUND STONE MONUMENT FOUND 5/8" IRON PIN WITH A 1 1/4" PLASTIC IDENTIFICATION CAP STAMPED "SVE 8127" FOUND 5/8" IRON PIN WITH A 1-1/4" PLASTIC IDENTIFICATION CAP STAMPED "MPB 6803" FOUND 5/8" IRON PIN WITH A 2 1/2" ALUMINUM CA STAMPED "JONES 4027" FOUND CORNER POST BY SURVEY (SEE PLAT) POINT SET RAILROAD SPIKE SET 5/8" X 30" IRON PIN WITH A 1-1/4" PLASTIC IDENTIFICATION CAP STAMPED "SHARRETT 8019" OF A TRACT OF LAND THAT IS NOW OR THE NAME OF FALLS MILL, INC. AS OFFICIAL RECORD 559, PAGE 292 OF THE ITY RECORDER'S OFFICE. X 30" IRON PINS WITH PLASTIC CAPS ARE STAMPED "SHARRETT-8019". BASED ON GPS OBSERVATIONS TAKEN ON AUGUST IZING THE ODOT CORS VRS (VIRTUAL STEM) AND ARE TO BE USED TO DENOTE	FALLS MILL, INC.	SITUATED IN THE SOUTH-HALF OF SECTION 23, T-12-N, R-18-W, LAUREL TOWNSHIP, HOCKING COUNTY, STATE OF OHIO	EGPT / H01808.DWG
	I HEREBY CERTIFY THAT AN ACTUAL SURVEY WAS MADE UNDER MY DIRECT SUPERVISION OF THE PREMISES SHOWN HEREON ON THE 14th DAY OF OCTOBER, 2018 AND THAT THE PLAT IS A CORRECT REPRESENTATION OF THE PREMISES AS DETERMINED BY SAID SURVEY. I FURTHER CERTIFY THAT THERE ARE NO ENCROACHMENTS EITHER WAY ACROSS ANY BOUNDARY EXCEPT AS SHOWN. PAUL SHARRETT PROFESSIONAL SURVEYOR NO. 8019	SHEET REVISIONS FOR:		JOB DRAWN DATE P.R.S. 10-14-18 FILENAME

.

DISTANCE

EXHIBIT "A" (15.707 ACRE TRACT)

Being part of a tract of land that is now or formerly in the name of Falls Mill, Inc. as recorded in Official Record 559, Page 292 of the Hocking County Recorder's Office, said tract being situated in the south-half of Section 23, T-12-N, R-18-W, Laurel Township, Hocking County, State of Ohio and being more particularly described as follows:

Beginning for reference on a found stone monument located on the north line of the south-half of Section 23, said stone monument bears, South 85° 19' 22" East, 129.21 feet from the northeast corner of the southwest quarter of Section 23 as located by a survey performed by Michael P. Berry PS 6803 in June, 1993, said stone monument being located on the northwest corner of a 75.00 acre tract (Deed Volume 87, Page 511);

Thence along the property line of the 75.00 acre tract, being along an existing ancient fence line, South 02° 55' 52" West, passing a 5/8" iron pin found at 698.82 feet, going a total distance of 748.82 feet to a point in an existing ravine, said point being the principal place of beginning of the tract herein described;

Thence continuing along the property line of the 75.00 acre tract, being along an existing old fence line, South 02° 55' 52" West, passing a 5/8" x 30" iron pin with a 1 1/4" plastic identification cap set at 70.00 feet, going a total distance of 560.28 feet to a 5/8" x 30" iron pin with a 1 1/4" plastic identification cap set;

Thence leaving the property line of the 75.00 acre tract and with a line through the grantor's property the following nine (9) courses:

- North 70° 01' 09" West a distance of 225.45 feet to a 5/8" x 30" iron pin with a 1. 1 1/4" plastic identification cap set,
- North 61° 23' 31" West a distance of 191.31 feet to a 5/8" x 30" iron pin with a 2. 1 1/4" plastic identification cap set,
- North 85° 42' 07" West a distance of 250.58 feet to a 5/8" x 30" iron pin with a 3. 1 1/4" plastic identification cap set,
- North 76° 33' 59" West a distance of 77 70 feet to a 5/8" x 30" iron pin with a 4. 1 1/4" plastic identification cap set,
- North 57° 38' 56" West a distance of 58.51 feet to a 5/8" x 30" iron pin with a 5. 1 1/4" plastic identification cap set,
- North 38° 19' 38" West a distance of 60.00 feet to a 5/8" x 30" iron pin with a 6. 1 1/4" plastic identification cap set,
- North 26° 52' 10" West a distance of 229.84 feet to a 5/8" x 30" iron pin with a 7. 1 1/4" plastic identification cap set,
- North 49° 19' 40" West a distance of 147.39 feet to a 5/8" x 30" iron pin with a 8. 1 1/4" plastic identification cap set, and;
- North 89° 50' 21" West, passing a 5/8" x 30" iron pin with a 1 1/4" plastic 9. identification cap set at 271.31 feet, going a total distance of 321.31 feet to a railroad spike set in the center of Kreashbaum Road (County Road 9);

Thence continuing with a line through the grantor's property, being along the center of Kreashbaum Road the following seven (7) courses:

- North 22° 27' 36" West a distance of 55.04 feet to a point, 1.
- North 27° 03' 55" West a distance of 91.16 feet to a point, 2.
- 3. North 20° 33' 53" West a distance of 30.63 feet to a point, 4.
- 5.
- North 11° 48' 19" West a distance of 30.40 feet to a point, North 04° 48' 25" West a distance of 30.79 feet to a point, 6.
- North 01° 26' 24" East a distance of 30.64 feet to a point, and;

[continued on page 2]

Page 1 of 2

EXHIBIT "A"

7. North 06° 19' 02" East a distance of 211.25 feet to a railroad spike set on the property line of a 19.295 acre tract (Official Record 461, Page 7), said railroad spike bears, South 61° 56' 14" East, 12.47 feet from a 5/8" iron pin with a 1 1/4" plastic identification cap found on the west line of the east-half of the southwest quarter of Section 23;

Thence leaving the center of Kreashbaum Road and along the property line of the 19.295 ace tract the following five (5) courses:

- 1. South 61° 56' 29" East, passing a 5/8" x 30" iron pin with a 1 1/4" plastic identification cap found stamped "SVE 9127" at 21.62 feet, going a total distance of 590.77 feet to a 5/8" x 30" iron pin with a 1 1/4" plastic identification cap found stamped "SVE 9127",
- 2. North 55° 19' 15" East a distance of 232.94 feet to a 5/8" x 30" iron pin with a 1 1/4" plastic identification cap found stamped "SVE 9127",
- 3. South 56° 36' 53" East a distance of 391.92 feet to a 5/8" x 30" iron pin with a 1 1/4" plastic identification cap found stamped "SVE 9127",
- 4. South 64° 19' 07" East a distance of 228.81 feet to a 5/8" x 30" iron pin with a 1 1/4" plastic identification cap found stamped "SVE 9127", and;
- 5. South 80° 38' 33" East a distance of 171.53 feet to the **principal place of beginning**, containing **15.707 acres** more or less and being subject to the right of way of Kreashbaum Road (County Road 9) and all other legal easements of record.

All iron pins set being 5/8" x 30" with a 1 1/4" plastic identification cap stamped "SHARRETT-8019".

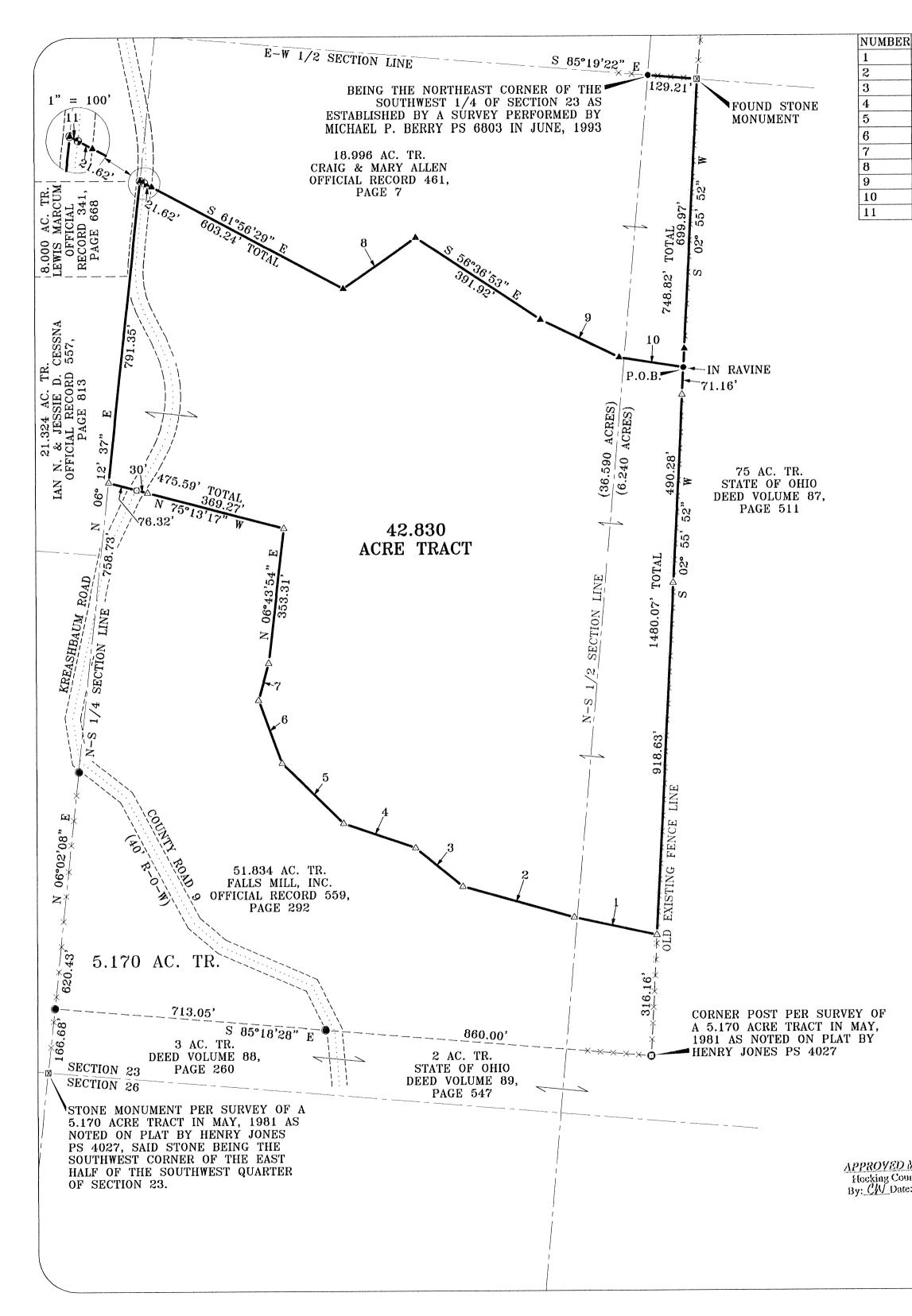
Bearings are based on GPS observations taken on August 28, 2018, utilizing the ODOT Cors VRS (Virtual Reference System) and are to be used to denote angles only.

The above described tract was surveyed by Paul R. Sharrett, Ohio Professional Surveyor No. 8019, October 14, 2018, [HO1808].

ind building aul Shoul

OF OHIO SHARRETT S-8019 REGISTER SSIONAL 'S

MPRCVBD 31777CMATICALLY Norking County Engineer's Office By: J. Disto: MIC D 2577-18



	NGD			
DIRECTION DISTA N 77°56'09" W 222.33				
N 74°31'23" W 303.14 N 50°55'53" W 160.1		<u> </u>	~~~~	
N 71°10'54" W 200.3		• LOTS 2MS	s j	
N 45°27'38" W 224.2 N 20°30'11" W 175.7		• LO FARMS	SUBDIVISIONS	
N 20°30'11" W 175.7 N 15°25'38" E 100.8				~~
N 55°19'15" E 232.9 S 64°19'07" E 228.8		9	SUB	
S 81°01'28" E 171.4		548	• =	\sum
S 61°56'29" E 12.47		-35- 25-		5
		RV-775		<i></i>
	Scale: $1'' = 200'$		11111111111111111111111111111111111111	
	REFERENCES: DEEDS AS NOTED			
	COUNTY MAPS	Nuo Nuo	ARRE S-8019 SOSTERE	41 0
	PREVIOUS SURVEYS	I I I	SHAR S-S-S-S-S-S-S-S-S-S-S-S-S-S-S-S-S-S-S-	
	EXISTING MONUMENTS		BROFFILIT	S.
	EXISTING MONOMENTS		Mininini, Mariana and Andreas	
	LEGEND:			
	I FOUND STONE MONUMENT FOUND 5 /8" IRON BIN WITH A 1 1 /4" PLASTIC		ń	
	▲ FOUND 5/8" IRON PIN WITH A 1 1/4" PLASTIC IDENTIFICATION CAP STAMPED "SVE 8127"		23	
	FOUND 5/8" IRON PIN WITH A 1-1/4" PLASTIC IDENTIFICATION CAP STAMPED "MPB 6803"		P,	
	● FOUND 5/8" IRON PIN WITH A 2 1/2" ALUMINUM CAP STAMPED "JONES 4027"		SECTION WNSHIP,	
	• FOUND CORNER POST BY SURVEY (SEE PLAT)			
	 POINT 		TO	
	SET MAGNETIC NAIL		LI LI	2
	S SET MAGNETIC NALL SET RAILROAD SPIKE		UNUNHO	
			H-H-H	
	\triangle SET 5/8" X 30" IRON PIN WITH A 1-1/4" PLASTIC IDENTIFICATION CAP STAMPED "SHARRETT 8019"		HT . 9	2
			DALL	
			E S -18 STA	5
		U.	THE R- HO S	H01808-01.DWG
NOTES:		INC	L	3-01
FORMERLY	ART OF A TRACT OF LAND THAT IS NOW OR IN THE NAME OF FALLS MILL, INC. AS	T,		1808
RECORDED HOCKING C	IN OFFICIAL RECORD 559, PAGE 292 OF THE COUNTY RECORDER'S OFFICE.	MILL	TED T-12	OH
ALL SET 5, Identifica	/8" X 30" IRON PINS WITH PLASTIC TION CAPS ARE STAMPED "SHARRETT-8019".	TS	T-T	GPT /
	ARE BASED ON GPS OBSERVATIONS TAKEN ON AUGUST	FAL	SITU	EG
28, 2018,	UTILIZING THE ODOT CORS VRS (VIRTUAL SYSTEM) AND ARE TO BE USED TO DENOTE		S	ME:
ANGLES ON		FOR:		FILENAME:
		E.		FIL
			-t	TE -19
	I HEREBY CERTIFY THAT AN ACTUAL SURVEY WAS MADE			DATE 2-6-19
	UNDER MY DIRECT SUPERVISION OF THE PREMISES SHOWN HEREON ON THE 6th DAY OF FEBRUARY, 2019 AND THAT	SNOI		N N.
MATHEMATICALLY	THE PLAT IS A CORRECT REPRESENTATION OF THE PREMISES AS DETERMINED BY SAID SURVEY. I FURTHER	REVISIONS		DRAWN P.R.S.
nty Engineer's Office : M. 2 D. 14 Y. 2019	CERTIFY THAT THERE ARE NO ENCROACHMENTS EITHER WAY ACROSS ANY BOUNDARY EXCEPT AS SHOWN.			В
				JOB
	1 - 6-17 2-6-17			
	PAUL SHARRETT DATE	SHEET		,
	PROFESSIONAL SURVEYOR NO. 8019			

EXHIBIT "A" (42.830 ACRE TRACT)

Being part of a tract of land that is now or formerly in the name of Falls Mill, Inc. as recorded in Official Record 559, Page 292 of the Hocking County Recorder's Office, said tract being situated in the south-half of Section 23, T-12-N, R-18-W, Laurel Township, Hocking County, State of Ohio and being more particularly described as follows:

Beginning for reference on a found stone monument located on the north line of the south-half of Section 23, said stone monument bears, South 85° 19' 22" East, 129.21 feet from a point on the northeast corner of the southwest quarter of Section 23 as located by a survey performed by Michael P. Berry PS 6803 in June, 1993, said stone monument being located on the northwest corner of a 75 acre tract (Deed Volume 87, Page 511);

Thence along the property line of the 75 acre tract, being along an existing ancient fence line, South 02° 55' 52" West, passing a 5/8" iron pin with a 1 1/4" plastic identification cap stamped "SVE 8127" found at 699.97 feet, going a total distance of 748.82 feet to a point in an existing ravine, said point being the **principal place of beginning** of the tract herein described;

Thence continuing along the property line of the 75 acre tract, being along an existing old fence line, South 02° 55' 52" West, passing 5/8" iron pins with a 1 1/4" plastic identification cap set at 71.16 feet and 561.44 feet, going a total distance of 1480.07 feet to a 5/8" x 30" iron pin with a 1 1/4" plastic identification cap set;

Thence leaving the property line of the 75 acre tract and with a line through the grantor's property the following nine (9) courses:

- 1. North 77° 56' 09" West a distance of 222.38 feet to a 5/8" x 30" iron pin with a 1 1/4" plastic identification cap set,
- 2. North 74° 31' 23" West a distance of 303.16 feet to a 5/8" x 30" iron pin with a 1 1/4" plastic identification cap set,
- 3. North 50° 55' 53" West a distance of 160.11 feet to a 5/8" x 30" iron pin with a 1 1/4" plastic identification cap set,
- 4. North 71° 10' 54" West a distance of 200.31 feet to a 5/8" x 30" iron pin with a 1 1/4" plastic identification cap set,
- 5. North 45° 27' 38" West a distance of 224.28 feet to a 5/8" x 30" iron pin with a 1 1/4" plastic identification cap set,
- 6. North 20° 30' 11" West a distance of 175.74 feet to a 5/8" x 30" iron pin with a 1 1/4" plastic identification cap set,
- 7. North 15° 25' 38" East a distance of 100.81 feet to a 5/8" x 30" iron pin with a 1 1/4" plastic identification cap set,
- 8. North 06° 43' 54" East a distance of 353.31 feet to a 5/8" x 30" iron pin with a 1 1/4" plastic identification cap set, and;
- 9. North 75° 13' 17" West, passing a 5/8" x 30" iron pin with a 1 1/4" plastic identification cap set at 369.27 feet, passing a magnetic nail set in the center of Kreashbaum Road (County Road 9) at 399.27 feet, going a total distance of 475.59 feet to a 5/8" x 30" iron pin with a 1 1/4" plastic identification cap set on the west line of the east half of the southwest quarter of Section 23;

Thence along the west line of the east half of the southwest quarter of Section 23, North 06° 12' 37" East a distance of 791.35 feet to a 5/8" iron pin with a 1 1/4" plastic identification cap found stamped "MPB 6803" on the southwest corner of a 18.996 acre tract (Official Record 461, Page 7);

Thence leaving the west line of the east half of the southwest quarter of Section 23 and along the property line of the 18.996 ace tract the following five (5) courses:

[continued on page 2]

Page 1 of 2

EXHIBIT "A"

- 1. South 61° 56' 29" East, passing a railroad spike set in the center of Kreashbaum Road at 12.47 feet, passing a 5/8" iron pin with a 1 1/4" plastic identification cap found stamped "SVE 8127" at 34.09 feet, going a total distance of 603.24 feet to a 5/8" iron pin with a 1 1/4" plastic identification cap found stamped "SVE 8127",
- 2. North 55° 19' 15" East a distance of 232.94 feet to a 5/8" iron pin with a 1 1/4" plastic identification cap found stamped "SVE 8127",
- 3. South 56° 36' 53" East a distance of 391.92 feet to a 5/8" iron pin with a 1 1/4" plastic identification cap found stamped "SVE 8127",
- 4. South 64° 19' 07" East a distance of 228.81 feet to a 5/8" iron pin with a 1 1/4" plastic identification cap found stamped "SVE 8127", and;
- 5. South 81° 01' 28" East a distance of 171.41 feet to the **principal place of beginning**, containing **42.830 acres** more or less and being subject to the right of way of Kreashbaum Road (County Road 9) and all other legal easements of record.

All iron pins set being 5/8" x 30" with a 1 1/4" plastic identification cap stamped "SHARRETT-8019".

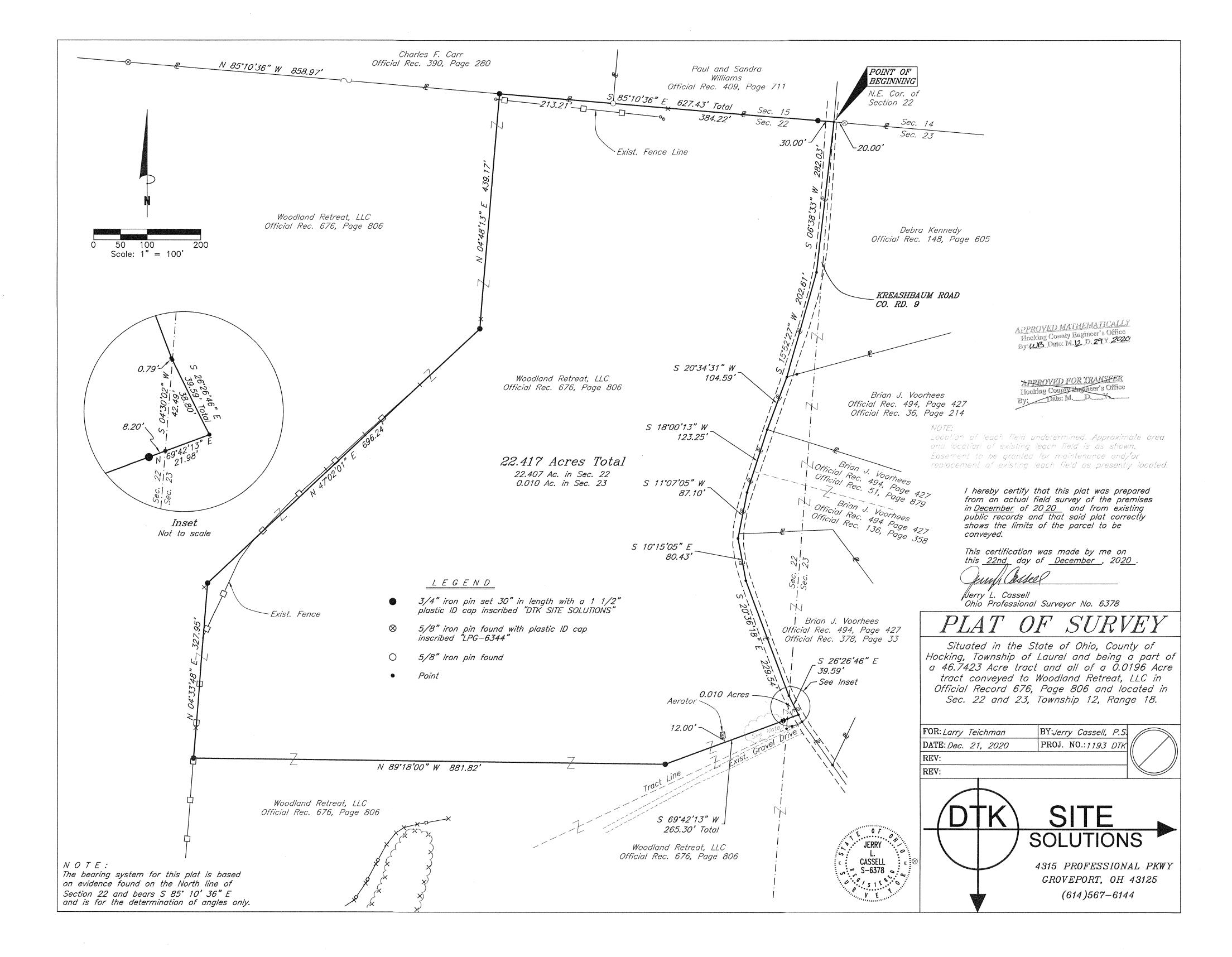
Bearings are based on GPS observations taken on August 28, 2018, utilizing the ODOT Cors VRS (Virtual Reference System) and are to be used to denote angles only.

The above described tract was surveyed by Paul R. Sharrett, Ohio Professional Surveyor No. 8019, February 6, 2019, [HO1808].

ATE OF ON SHARRETT S-8019 Paul Sharrett Date EGISTERE

SIONAL

<u>APPROVED MATHEMATICALLY</u> Ecelling County Biglicer's Office By: CW Defe: M. 2. D. 14, Y. 2019



DESCRIPTION OF A 22.417 ACRE PARCEL

Situated in the State of Ohio, County of Hocking, Township of Laurel and being a part of a 46.7423 Acre parcel of land and all of a 0.0196 Acre parcel of land conveyed to Woodland Retreat, LLC as conveyed in Official Record 676, Page 806 and located in Section 22 and 23, Township 12, Range 18 and being more particularly described as follows:

<u>BEGINNING</u> at a point at the Northeast corner of Section 22, said point being the Grantor's Northeasterly property corner, the Northwesterly property corner of a parcel of land conveyed to Debra Kennedy in Official Record 148, Page 605 and in the traveled portion of Kreashbaum Road (County Road 9);

Thence with the traveled portion of Kreashbaum Road, the Grantor's Easterly property line, the Westerly property line of the aforementioned Kennedy parcel and the Westerly property lines of the following conveyed parcels:

- 1) Brian J. Voorhees, Official Record 494, Page 427 and Official Record 36, Page 214;
- 2) Brian J. Voorhees, Official Record 494, Page 427 and Official Record 51, Page 879;
- 3) Brian J. Voorhees, Official Record 494, Page 427 and Official Record 136, Page 358;
- 4) Brian J. Voorhees, Official Record 494, Page 427 and Official Record 378, Page 33 the following eight (8) courses;
- 1) S 06° 38' 33" W a distance of 282.03 feet to a point;
- 2) S 15° 52' 27" W a distance of 202.61 feet to a point;
- 3) S 20° 34' 31" W a distance of 104.59 feet to a point;
- 4) S 18° 00' 13" W a distance of 123.25 feet to a point;
- 5) S 11° 07' 05" W a distance of 87.10 feet to a point;
- 6) S 10° 15' 05" E a distance of 80.43 feet to a point;
- 7) S 20° 36' 18" E a distance of 229.54 feet to a point;
- 8) S 26° 26' 46" E a distance of 39.59 feet to a point (passing the common line of Section 22 and 23 at 0.79 feet);

Thence leaving Kreashbaum Road and the Grantor's Westerly property line and through the Grantor's lands the following five (5) courses:


- 1) S 69° 42' 13" W a distance of 265.30 feet to an iron pin set (passing a point on the aforementioned Section line at 21.98 feet and an iron pin set at 30.18 feet);
- 2) N 89° 18' 00" W a distance of 881.82 feet to an iron pin set;
- 3) N 04° 33' 48" E a distance of 327.95 feet to an iron pin set;
- 4) N 47° 02' 01" E a distance of 696.24 feet to an iron pin set;

5) N 04° 48' 13" E a distance of 439.17 feet to an iron pin set. said iron pin being on the Grantor's Northerly property line, the Southerly property line of a parcel of land conveyed to Charles F. Carr in Official Record 390, Page 280 and on the Northerly line of Section 22;

Thence S 85° 10' 36" E along the North line of Section 22, the Grantor's Northerly property line, the Southerly property line of the aforementioned Carr parcel and the Southerly property line of a parcel of land conveyed to Paul and Sandra Williams in Official Record 409, Page 711 a distance of 627.43 feet (passing a 5/8 inch iron pin found at 213.21 feet and an iron pin set at 597.43 feet) to the point of beginning, containing 22.417 Acres (22.407 Acres in Section 22 and 0.010 Acres in Section 23), more or less, and subject to all legal easements and rights of way of record.

All iron pins set are 3/4-inch iron pins 30" in length with a 1 1/2 inch plastic identification caps inscribed "DTK SITE SOLUTIONS".

The bearing system for this description is based on the Northerly line of Section 22 and bears S 85° 10' 36" E and is for the determination of angles only.



Jerry L. Cassell, P.S.


APPROVED MATHEMATICALLY Hocking County Engineer's Office By: WB Date: M.12. D.29 Y. 2020 * Way Use of On Deed without Surveyor Statement Or Surveyor Signature Sce AHached 5) N 04° 48' 13" E a distance of 439.17 feet to an iron pin set. said iron pin being on the Grantor's Northerly property line, the Southerly property line of a parcel of land conveyed to Charles F. Carr in Official Record 390, Page 280 and on the Northerly line of Section 22;

Thence S 85° 10' 36" E along the North line of Section 22, the Grantor's Northerly property line, the Southerly property line of the aforementioned Carr parcel and the Southerly property line of a parcel of land conveyed to Paul and Sandra Williams in Official Record 409, Page 711 a distance of 627.43 feet (passing a 5/8 inch iron pin found at 213.21 feet and an iron pin set at 597.43 feet) to the point of beginning, containing 22.417 Acres (22.407 Acres in Section 22 and 0.010 Acres in Section 23), more or less, and subject to all legal easements and rights of way of record.

All iron pins set are 3/4-inch iron pins 30" in length with a 1 1/2 inch plastic identification caps inscribed "DTK SITE SOLUTIONS".

The bearing system for this description is based on the Northerly line of Section 22 and bears S 85° 10' 36" E and is for the determination of angles only.

This description was prepared on December 22, 2020 by Jerry L. Cassell, Ohio Professional Surveyor No. 6378 for DTK Site Solutions, Ltd and is based on an actual field survey of the premises in December of 2020 and existing public records.

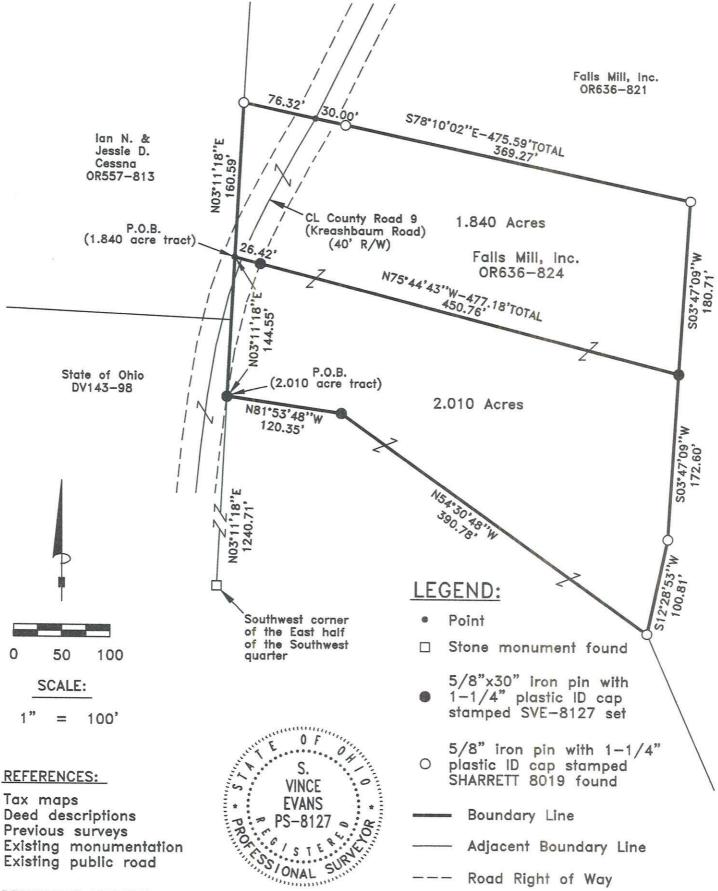


APPROVED MATHEMATICALLY Hocking County Engineer's Office By:WB Date: M. 3. D.2.2.Y. 2021 M * As Revised

Jerry L. Cassell, P.S.

PLAT OF A 1.840 ACRE TRACT AND A 2.010 ACRE TRACT

Situated in Laurel Township, Hocking County, Ohio; being part of the East half of the Southwest quarter of Section 23, Township 12, Range 18.



REFERENCE BEARING:

The west line of the East half of the Southwest quarter as North 03 degrees 11 minutes 18 seconds East. Bearings are based upon an assumed meridian and are to denote angles only.

CERTIFICATION:

I hereby certify that an actual survey was made under my supervision of the premises shown hereon on the 9th day of June, 2022 and that the plat is a correct representation of the premises as described by said survey.

Filed Hocking (County Auditor's Office	S. Cr am
Frank Nelson	June 24, 2022 VOID	Registered Surveyor No. 8127
Survey by:	S. Vince Evans Surveying — 64103 Woodgeard Road, Phone (740) 380 FAX (740) 596	Creola, Ohio 45622

SURVEY DESCRIPTION OF A 1.840 ACRE TRACT

Situated in Laurel Township, Hocking County, Ohio; being part of the East half of the Southwest quarter of Section 23, Township 12, Range 18; and being more particularly described as follows:

Being part of a 9.004 acre tract (by deed) as described in Volume OR636, Page 824, to Falls Mill, Inc.;

Commencing at a Stone monument found at the Southwest corner of the East half of the Southwest quarter;

Thence with the West line of the East half of the Southwest quarter, North 03 degrees 11 minutes 18 seconds East a distance of 1385.26 feet, passing a 5/8" iron pin set of the east Right of Way line of County Road 9 (Kreashbaum Road)(40'R/W) at a distance of 1240.71 feet, to a Point in the west lane of County Road 9 (Kreashbaum Road)(40'R/W) and being the point of **Beginning** of the tract of land to be described;

Thence with the West line of the East half of the Southwest quarter, North 03 degrees 11 minutes 18 seconds East a distance of 160.59 feet to a 5/8" iron pin with 1-1/4" plastic ID cap stamped SHARRETT 8019 found;

Thence South 78 degrees 10 minutes 02 seconds East a distance of 475.59 feet to a 5/8" iron pin with 1-1/4" plastic ID cap stamped SHARRETT 8019 found, passing a Point in the centerline of County Road 9 (Kreashbaum Road) at a distance of 76.32 feet, and passing a 5/8" iron pin with 1-1/4" plastic ID cap stamped SHARRETT 8019 found at a distance of 106.32 feet;

Thence South 03 degrees 47 minutes 09 seconds West a distance of 180.71 feet to a 5/8" iron pin set;

Thence North 75 degrees 44 minutes 43 seconds West a distance of 477.18 feet, passing a 5/8" iron pin set at a distance of 450.76 feet, to the point of beginning and containing 1.840 acres, more or less, subject to any public or private easements of record.

The above 1.840 acre survey was based upon information obtained from tax maps, deed descriptions, previous surveys, existing monumentation, and an existing public road. The reference bearing for this survey is the West line of the East half of the Southwest quarter as North 03 degrees 11 minutes 18 seconds East. Bearings are based upon an assumed meridian and are to denote angles only.

All iron pins set are 5/8" by 30" and are capped by a 1-1/4" plastic identification cap stamped "SVE-8127".

The above described property was surveyed by S. Vince Evans, Ohio Registered Surveyor No. 8127, on June 9, 2022.

holas

S. Vince Evans, P. S. 8127

Survey by: S. Vince Evans Surveying S. Vince Evans, P. S. 8127 64103 Woodgeard Road Creola, Ohio 45622 Phone (740) 380-3884 FAX (740) 596-5831 VINCE VI

APPROVED MATHEMATICALLY Holying County Engineer's Office by: Dete: Mac D.23 Y. 2012

Filed Hocking County Auditor's OfficeFrank NelsonJune 24, 2022VOID

SURVEY DESCRIPTION OF A 2.010 ACRE TRACT

Situated in Laurel Township, Hocking County, Ohio; being part of the East half of the Southwest quarter of Section 23, Township 12, Range 18; and being more particularly described as follows:

Being part of a 9.004 acre tract (by deed) as described in Volume OR636, Page 824, to Falls Mill, Inc.;

Commencing at a Stone monument found at the Southwest corner of the East half of the Southwest quarter;

Thence with the West line of the East half of the Southwest quarter, North 03 degrees 11 minutes 18 seconds East a distance of 1240.71 feet to a 5/8" iron pin set on the east Right of Way line of County Road 9 (Kreashbaum Road)(40'R/W), and being the point of **Beginning** of the tract of land to be described;

Thence with the West line of the East half of the Southwest quarter, North 03 degrees 11 minutes 18 seconds East a distance of 144.55 feet to a Point in the west lane of County Road 9 (Kreashbaum Road)(40'R/W);

Thence South 75 degrees 44 minutes 43 seconds East a distance of 477.18 feet to a 5/8" iron pin set, passing a 5/8" iron pin set at a distance of 26.42 feet;

Thence South 03 degrees 47 minutes 09 seconds West a distance of 172.60 feet to a 5/8" iron pin with 1-1/4" plastic ID cap stamped SHARRETT 8019 found;

Thence South 12 degrees 28 minutes 53 seconds West a distance of 100.81 feet to a 5/8" iron pin with 1-1/4" plastic ID cap stamped SHARRETT 8019 found;

Thence North 54 degrees 30 minutes 48 seconds West a distance of 390.78 feet to a 5/8" iron pin set;

Thence North 81 degrees 53 minutes 48 seconds West a distance of 120.35 feet to the point of beginning and containing 2.010 acres, more or less, subject to any public or private easements of record.

The above 2.010 acre survey was based upon information obtained from tax maps, deed descriptions, previous surveys, existing monumentation, and an existing public road. The reference bearing for this survey is the West line of the East half of the Southwest quarter as North 03 degrees 11 minutes 18 seconds East. Bearings are based upon an assumed meridian and are to denote angles only.

All iron pins set are 5/8" by 30" and are capped by a 1-1/4" plastic identification cap stamped "SVE-8127".

The above described property was surveyed by S. Vince Evans, Ohio Registered Surveyor No. 8127, on June 9, 2022.

la ho

S. Vince Evans, P. S. 8127

Survey by: S. Vince Evans Surveying S. Vince Evans, P. S. 8127 64103 Woodgeard Road Creola, Ohio 45622 Phone (740) 380-3884 FAX (740) 596-5831

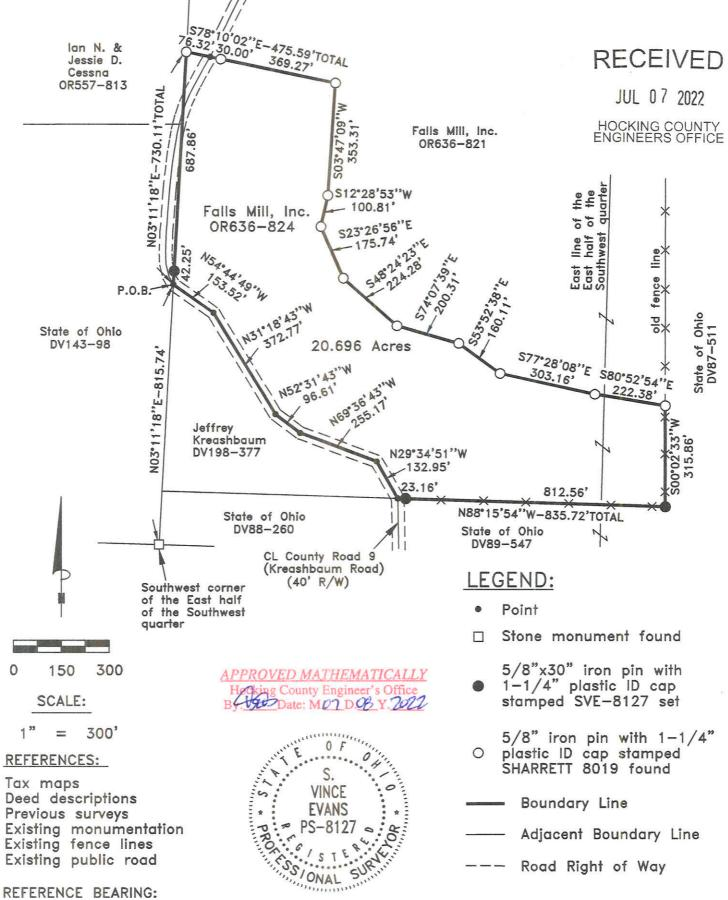


APPROVED MATHEMATICALLY Opening County Engineer's Office

Filed Hocking County Auditor's OfficeFrank NelsonJune 24, 2022VOID

PLAT OF A 20.696 ACRE TRACT

Situated in Laurel Township, Hocking County, Ohio; being part of the East half of the Southwest quarter and part of the West half of the the Southeast quarter of Section 23, Township 12, Range 18.



The west line of the East half of the Southwest quarter as North 03 degrees 11 minutes 18 seconds East. Bearings are based upon an assumed meridian and are to denote angles only.

CERTIFICATION:

I hereby certify that an actual survey was made under my supervision of the premises shown hereon on the 29th day of June, 2022 and that the plat is a correct representation of the premises as described by said survey.

Filed Hocking County Auditor's Office		
Frank Nelson	July 15, 2022	

un

Registered Surveyor No. 8127

Survey by:

S. Vince Evans Surveying - S. Vince Evans P.S. 8127 64103 Woodgeard Road, Creola, Ohio 45622 Phone (740) 380-3884 FAX (740) 596-5831

SURVEY DESCRIPTION OF A 20.696 ACRE TRACT

Situated in Laurel Township, Hocking County, Ohio; being part of the East half of the Southwest quarter and part of the West half of the Southeast quarter of Section 23, Township 12, Range 18; and being more particularly described as follows:

Being all of a 9.004 acre tract (by deed) as described in Volume OR636, Page 824, to Falls Mill, Inc.;

Commencing at a Stone monument found at the Southwest corner of the East half of the Southwest quarter;

Thence with the West line of the East half of the Southwest quarter, North 03 degrees 11 minutes 18 seconds East a distance of 815.74 feet to a Point in the centerline of County Road 9 (Kreashbaum Road)(40'R/W), and being the point of **Beginning** of the tract of land to be described;

Thence with the West line of the East half of the Southwest quarter, North 03 degrees 11 minutes 18 seconds East a distance of 730.11 feet to a 5/8" iron pin with 1-1/4" plastic ID cap stamped SHARRETT 8019 found, passing a 5/8" iron pin set on the east Right of Way line of County Road 9 (Kreashbaum Road)(40'R/W) at a distance of 42.25 feet;

Thence South 78 degrees 10 minutes 02 seconds East a distance of 475.59 feet to a 5/8" iron pin with 1-1/4" plastic ID cap stamped SHARRETT 8019 found, passing a Point in the centerline of County Road 9 (Kreashbaum Road)(40'R/W) at a distance of 76.32 feet and passing a 5/8" iron pin with 1-1/4" plastic ID cap stamped SHARRETT 8019 found at a distance of 106.32 feet;

Thence South 03 degrees 47 minutes 09 seconds West a distance of 353.31 feet to a 5/8" iron pin with 1-1/4" plastic ID cap stamped SHARRETT 8019 found;

Thence South 12 degrees 28 minutes 53 seconds West a distance of 100.81 feet to a 5/8" iron pin with 1-1/4" plastic ID cap stamped SHARRETT 8019 found;

Thence South 23 degrees 26 minutes 56 seconds East a distance of 175.74 feet to a 5/8" iron pin with 1-1/4" plastic ID cap stamped SHARRETT 8019 found;

Thence South 48 degrees 24 minutes 23 seconds East a distance of 224.28 feet to a 5/8" iron pin with 1-1/4" plastic ID cap stamped SHARRETT 8019 found;

Thence South 74 degrees 07 minutes 39 seconds East a distance of 200.31 feet to a 5/8" iron pin with 1-1/4" plastic ID cap stamped SHARRETT 8019 found;

Thence South 53 degrees 52 minutes 38 seconds East a distance of 160.11 feet to a 5/8" iron pin with 1-1/4" plastic ID cap stamped SHARRETT 8019 found;

Thence South 77 degrees 28 minutes 08 seconds East a distance of 303.16 feet to a 5/8" iron pin with 1-1/4" plastic ID cap stamped SHARRETT 8019 found;

Thence South 80 degrees 52 minutes 54 seconds East a distance of 222.38 feet to a 5/8" iron pin with 1-1/4" plastic ID cap stamped SHARRETT 8019 found;

Thence South 00 degrees 02 minutes 33 seconds West a distance of 315.86 feet to a 5/8" iron pin set in a broken wooden post;

Thence North 88 degrees 15 minutes 54 seconds West a distance of 835.72 feet to a Point in the centerline of County Road 9 (Kreashbaum Road)(40'R/W), passing a 5/8" iron pin set at a distance of 812.56 feet;

Thence along County Road 9 (Kreashbaum Road)(40'R/W), the following 5 bearings and distances:

1) North 29 degrees 34 minutes 51 seconds West a distance of 132.95 feet to a Point;

2) North 69 degrees 36 minutes 43 seconds West a distance of 255.17 feet to a Point;

3) North 52 degrees 31 minutes 43 seconds West a distance of 96.61 feet to a Point;

4) North 31 degrees 18 minutes 43 seconds West a distance of 372.77 feet to a Point;

5) North 54 degrees 44 minutes 49 seconds West a distance of 153.52 feet to the point of beginning and containing 20.696 acres, more or less, subject to any public or private easements of record.

The above 20.696 acre survey was based upon information obtained from tax maps, deed descriptions, previous surveys, existing monumentation, existing fence lines and an existing public road. The reference bearing for this survey is the West line of the East half of the Southwest quarter as North 03 degrees 11 minutes 18 seconds East. Bearings are based upon an assumed meridian and are to denote angles only.

All iron pins set are 5/8" by 30" and are capped by a 1-1/4" plastic identification cap stamped "SVE-8127".

The above described property was surveyed by S. Vince Evans, Ohio Registered Surveyor No. 8127, on June 29, 2022.

5.6.60

S. Vince Evans, P. S. 8127

Survey by: S. Vince Evans Surveying S. Vince Evans, P. S. 8127 64103 Woodgeard Road Creola, Ohio 45622 Phone (740) 380-3884 FAX (740) 596-5831



Filed Hocking County Auditor's Office

Frank Nelson July 15, 2022

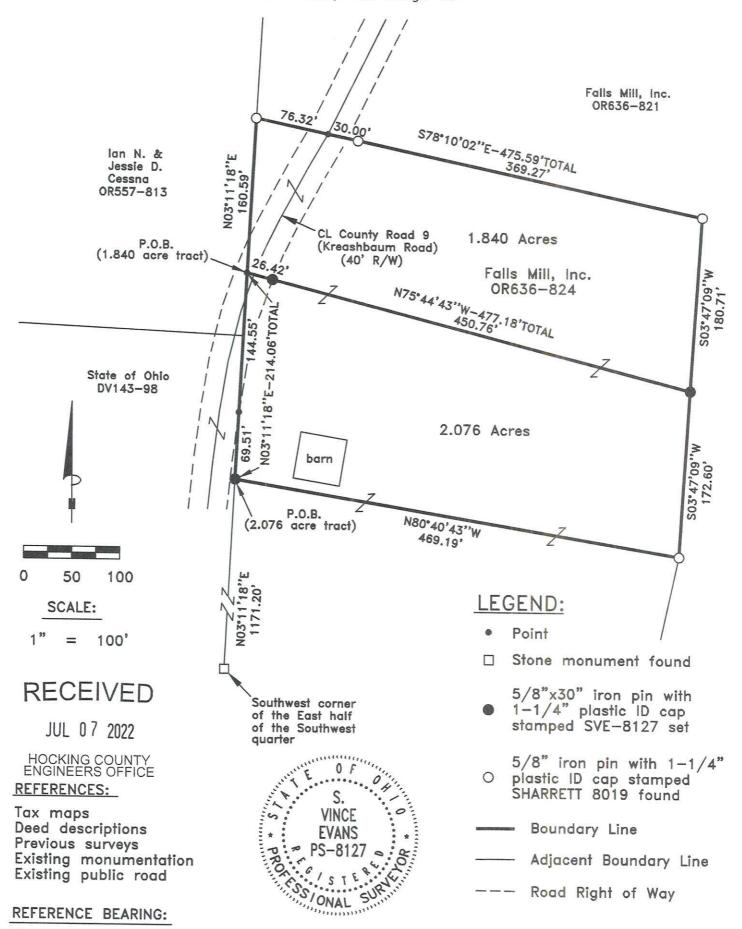
RECEIVED

APPROVED MATHEMATICALLY Hooking County Engineer's Office By Date: MOTD 96 Y. 2022

JUL 07 2022 HOCKING COUNTY ENGINEERS OFFICE

PLAT OF A 1.840 ACRE TRACT AND A 2.076 ACRE TRACT

Situated in Laurel Township, Hocking County, Ohio; being part of the East half of the Southwest quarter of Section 23, Township 12, Range 18.



The west line of the East half of the Southwest quarter as North 03 degrees 11 minutes 18 seconds East. Bearings are based upon an assumed meridian and are to denote angles only.

CERTIFICATION:

I hereby certify that an actual survey was made under my supervision of the premises shown hereon on the 29th day of June, 2022 and that the plat is a correct representation of the premises as described by said survey.

Filed Hocking County Auditor's Office Frank Nelson July 15, 2022

Registered Surveyor No. 8127

Survey by:

S. Vince Evans Surveying - S. Vince Evans P.S. 8127 64103 Woodgeard Road, Creola, Ohio 45622 Phone (740) 380-3884 FAX (740) 596-5831



SURVEY DESCRIPTION OF A 1.840 ACRE TRACT

Situated in Laurel Township, Hocking County, Ohio; being part of the East half of the Southwest quarter of Section 23, Township 12, Range 18; and being more particularly described as follows:

Being part of a 9.004 acre tract (by deed) as described in Volume OR636, Page 824, to Falls Mill, Inc.;

Commencing at a Stone monument found at the Southwest corner of the East half of the Southwest quarter;

Thence with the West line of the East half of the Southwest quarter, North 03 degrees 11 minutes 18 seconds East a distance of 1385.26 feet, passing a 5/8" iron pin set at a distance of 1171.20 feet, to a Point in the west lane of County Road 9 (Kreashbaum Road)(40'R/W) and being the point of **Beginning** of the tract of land to be described;

Thence with the West line of the East half of the Southwest quarter, North 03 degrees 11 minutes 18 seconds East a distance of 160.59 feet to a 5/8" iron pin with 1-1/4" plastic ID cap stamped SHARRETT 8019 found;

Thence South 78 degrees 10 minutes 02 seconds East a distance of 475.59 feet to a 5/8" iron pin with 1-1/4" plastic ID cap stamped SHARRETT 8019 found, passing a Point in the centerline of County Road 9 (Kreashbaum Road) at a distance of 76.32 feet, and passing a 5/8" iron pin with 1-1/4" plastic ID cap stamped SHARRETT 8019 found at a distance of 106.32 feet;

Thence South 03 degrees 47 minutes 09 seconds West a distance of 180.71 feet to a 5/8" iron pin set;

Thence North 75 degrees 44 minutes 43 seconds West a distance of 477.18 feet, passing a 5/8" iron pin set at a distance of 450.76 feet, to the point of beginning and containing 1.840 acres, more or less, subject to any public or private easements of record.

The above 1.840 acre survey was based upon information obtained from tax maps, deed descriptions, previous surveys, existing monumentation, and an existing public road. The reference bearing for this survey is the West line of the East half of the Southwest quarter as North 03 degrees 11 minutes 18 seconds East. Bearings are based upon an assumed meridian and are to denote angles only.

All iron pins set are 5/8" by 30" and are capped by a 1-1/4" plastic identification cap stamped "SVE-8127".

The above described property was surveyed by S. Vince Evans, Ohio Registered Surveyor No. 8127, on June 29, 2022.

5. how

S. Vince Evans, P. S. 8127

Survey by: S. Vince Evans Surveying S. Vince Evans, P. S. 8127 64103 Woodgeard Road Creola, Ohio 45622 Phone (740) 380-3884 FAX (740) 596-5831

VINCE EVANS PS-8127 SS/ONAL



RECEIVED

JUL 07 2022

HOCKING COUNTY ENGINEERS OFFICE

Filed Hocking County Auditor's OfficeFrank NelsonJuly 15, 2022

SURVEY DESCRIPTION OF A 2.076 ACRE TRACT

Situated in Laurel Township, Hocking County, Ohio; being part of the East half of the Southwest quarter of Section 23, Township 12, Range 18; and being more particularly described as follows:

Being part of a 9.004 acre tract (by deed) as described in Volume OR636, Page 824, to Falls Mill, Inc.;

Commencing at a Stone monument found at the Southwest corner of the East half of the Southwest quarter;

Thence with the West line of the East half of the Southwest quarter, North 03 degrees 11 minutes 18 seconds East a distance of 1171.20 feet to a 5/8" iron pin set, and being the point of **Beginning** of the tract of land to be described;

Thence with the West line of the East half of the Southwest quarter, North 03 degrees 11 minutes 18 seconds East a distance of 214.06 feet to a Point in the west lane of County Road 9 (Kreashbaum Road)(40'R/W), passing a Point on the east Right of Way line of County Road 9 (Kreashbaum Road)(40'R/W) at a distance of 69.51 feet;

Thence South 75 degrees 44 minutes 43 seconds East a distance of 477.18 feet to a 5/8" iron pin set, passing a 5/8" iron pin set at a distance of 26.42 feet;

Thence South 03 degrees 47 minutes 09 seconds West a distance of 172.60 feet to a 5/8" iron pin with 1-1/4" plastic ID cap stamped SHARRETT 8019 found;

Thence North 80 degrees 40 minutes 43 seconds West a distance of 469.19 feet to the point of beginning and containing 2.076 acres, more or less, subject to any public or private easements of record.

The above 2.076 acre survey was based upon information obtained from tax maps, deed descriptions, previous surveys, existing monumentation, and an existing public road. The reference bearing for this survey is the West line of the East half of the Southwest quarter as North 03 degrees 11 minutes 18 seconds East. Bearings are based upon an assumed meridian and are to denote angles only.

All iron pins set are 5/8" by 30" and are capped by a 1-1/4" plastic identification cap stamped "SVE-8127".

The above described property was surveyed by S. Vince Evans, Ohio Registered Surveyor No. 8127, on June 29, 2022.

5. 6. 5. 60 S. Vince Evans, P. S. 8127

Survey by: S. Vince Evans Surveying S. Vince Evans, P. S. 8127 64103 Woodgeard Road Creola, Ohio 45622 Phone (740) 380-3884 FAX (740) 596-5831



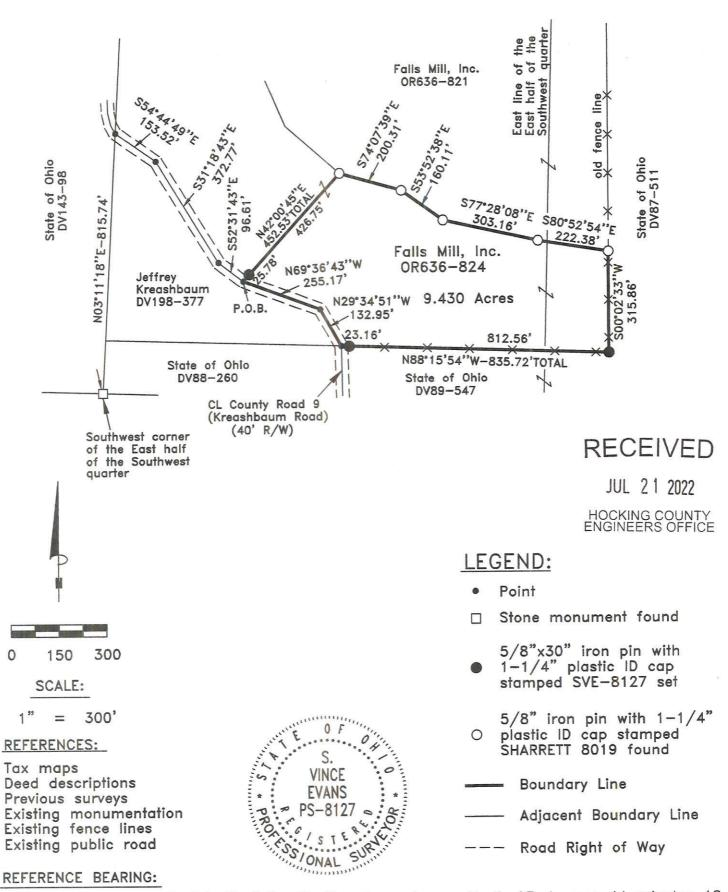


PPROVED MATHEMATICALLY Hosking County Engineer's Office By Do Date: MOI DOBY 2022

JUL 07 2022 HOCKING COUNTY ENGINEERS OFFICE

Filed Hocking County Auditor's Office Frank Nelson July 15, 2022

Situated in Laurel Township, Hocking County, Ohio; being part of the East half of the Southwest quarter and part of the West half of the the Southeast quarter of Section 23, Township 12, Range 18.



The west line of the East half of the Southwest quarter as North 03 degrees 11 minutes 18 seconds East. Bearings are based upon an assumed meridian and are to denote angles only.

CERTIFICATION:

I hereby certify that an actual survey was made under my supervision of the premises shown hereon on the 13th day of July, 2022 and that the plat is a correct representation of the premises as described by said survey.

Filed Hocking	County Auditor's Office
Frank Nelson	July 27, 2022

Car (m)

Registered Surveyor No. 8127

Survey by:

S. Vince Evans Surveying – S. Vince Evans P.S. 8127 64103 Woodgeard Road, Creola, Ohio 45622 Phone (740) 380–3884 FAX (740) 596–5831 Hacking Count

APPROVED MATHEMATICALLY Hocking County Engineer's Office By: Date: MOT D21 Y 2022

SURVEY DESCRIPTION OF A 9.430 ACRE TRACT

Situated in Laurel Township, Hocking County, Ohio; being part of the East half of the Southwest quarter and part of the West half of the Southeast quarter of Section 23, Township 12, Range 18; and being more particularly described as follows:

Being part of a 9.004 acre tract (by deed) as described in Volume OR636, Page 824, to Falls Mill, Inc.;

Commencing at a Stone monument found at the Southwest corner of the East half of the Southwest quarter;

Thence with the West line of the East half of the Southwest quarter, North 03 degrees 11 minutes 18 seconds East a distance of 815.74 feet to a Point in the centerline of County Road 9 (Kreashbaum Road)(40'R/W);

Thence with the centerline of County Road 9 (Kreashbaum Road)(40'R/W), South 54 degrees 44 minutes 49 seconds East a distance of 153.52 feet to a Point;

Thence with the centerline of County Road 9 (Kreashbaum Road)(40'R/W), South 31 degrees 18 minutes 43 seconds East a distance of 372.77 feet to a Point;

Thence with the centerline of County Road 9 (Kreashbaum Road)(40'R/W), South 52 degrees 31 minutes 43 seconds East a distance of 96.61 feet to a Point, and being the point of **Beginning** of the tract of land to be described;

Thence leaving the centerline of County Road 9 (Kreashbaum Road)(40'R/W), North 42 degrees 00 minutes 45 seconds East a distance of 452.53 feet to a 5/8" iron pin with 1-1/4" plastic ID cap stamped SHARRETT 8019 found, passing a 5/8" iron pin set at a distance of 25.78 feet;

Thence South 74 degrees 07 minutes 39 seconds East a distance of 200.31 feet to a 5/8" iron pin with 1-1/4" plastic ID cap stamped SHARRETT 8019 found;

Thence South 53 degrees 52 minutes 38 seconds East a distance of 160.11 feet to a 5/8" iron pin with 1-1/4" plastic ID cap stamped SHARRETT 8019 found;

Thence South 77 degrees 28 minutes 08 seconds East a distance of 303.16 feet to a 5/8" iron pin with 1-1/4" plastic ID cap stamped SHARRETT 8019 found;

Thence South 80 degrees 52 minutes 54 seconds East a distance of 222.38 feet to a 5/8" iron pin with 1-1/4" plastic ID cap stamped SHARRETT 8019 found;

Thence South 00 degrees 02 minutes 33 seconds West a distance of 315.86 feet to a 5/8" iron pin set in a broken wooden post;

Thence North 88 degrees 15 minutes 54 seconds West a distance of 835.72 feet to a Point in the centerline of County Road 9 (Kreashbaum Road)(40'R/W), passing a 5/8" iron pin set at a distance of 812.56 feet;

Thence along County Road 9 (Kreashbaum Road)(40'R/W), the following 2 bearings and distances: 1) North 29 degrees 34 minutes 51 seconds West a distance of 132.95 feet to a Point;

2) North 69 degrees 36 minutes 43 seconds West a distance of 255.17 feet to the point of beginning and containing 9.430 acres, more or less, subject to any public or private easements of record.

The above 9.430 acre survey was based upon information obtained from tax maps, deed descriptions, previous surveys, existing monumentation, existing fence lines and an existing public road. The reference bearing for this survey is the West line of the East half of the Southwest quarter as North 03 degrees 11 minutes 18 seconds East. Bearings are based upon an assumed meridian and are to denote angles only.

All iron pins set are 5/8" by 30" and are capped by a 1-1/4" plastic identification cap stamped "SVE-8127".

The above described property was surveyed by S. Vince Evans, Ohio Registered Surveyor No. 8127, on July 13, 2022.

holm

S. Vince Evans, P. S. 8127

Survey by: S. Vince Evans Surveying S. Vince Evans, P. S. 8127 64103 Woodgeard Road Creola, Ohio 45622 Phone (740) 380-3884 FAX (740) 596-5831





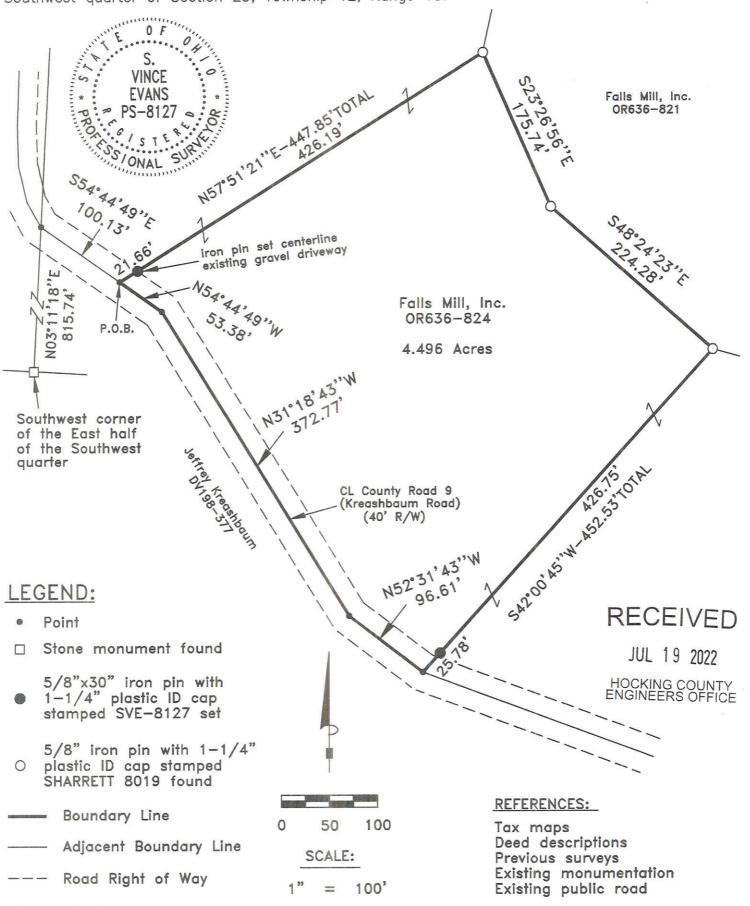
Filed Hocking County Auditor's OfficeFrank NelsonJuly 27, 2022

JUL 19 2022 HOCKING COUNTY ENGINEERS OFFICE

RECEIVED

PLAT OF A 4.496 ACRE TRACT

Situated in Laurel Township, Hocking County, Ohio; being part of the East half of the Southwest quarter of Section 23, Township 12, Range 18.



REFERENCE BEARING:

The west line of the East half of the Southwest quarter as North 03 degrees 11 minutes 18 seconds East. Bearings are based upon an assumed meridian and are to denote angles only.

CERTIFICATION:

I hereby certify that an actual survey was made under my supervision of the premises shown hereon on the 13th day of July, 2022 and that the plat is a correct representation of the premises as described by said survey.

Filed Hocking	County Auditor's Office
Frank Nelson	July 27, 2022

5. Who

Registered Surveyor No. 8127

Survey by:

S. Vince Evans Surveying – S. Vince Evans P.S. 8127 64103 Woodgeard Road, Creola, Ohio 45622 Phone (740) 380–3884 FAX (740) 596–5831

APPROVED MATHEMATICALLY Howking County Engineer's Office by the Date: M. DZL Y. 2022

SURVEY DESCRIPTION OF A 4.496 ACRE TRACT

Situated in Laurel Township, Hocking County, Ohio; being part of the East half of the Southwest quarter of Section 23, Township 12, Range 18; and being more particularly described as follows:

Being part of a 9.004 acre tract (by deed) as described in Volume OR636, Page 824, to Falls Mill, Inc.;

Commencing at a Stone monument found at the Southwest corner of the East half of the Southwest quarter;

Thence with the West line of the East half of the Southwest quarter, North 03 degrees 11 minutes 18 seconds East a distance of 815.74 feet to a Point in the centerline of County Road 9 (Kreashbaum Road)(40'R/W)

Thence with the centerline of County Road 9 (Kreashbaum Road)(40'R/W), South 54 degrees 44 minutes 49 seconds East a distance of 100.13 feet to a Point, and being the point of **Beginning** of the tract of land to be described;

Thence leaving the centerline of County Road 9 (Kreashbaum Road)(40'R/W), North 57 degrees 51 minutes 21 seconds East a distance of 447.85 feet to a 5/8" iron pin with 1-1/4" plastic ID cap stamped SHARRETT 8019 found, passing a 5/8" iron pin set on the northeasterly Right of Way line of County Road 9 (Kreashbaum Road)(40'R/W) and being in the centerline of an existing gravel driveway at a distance of 21.66 feet;

Thence South 23 degrees 26 minutes 56 seconds East a distance of 175.74 feet to a 5/8" iron pin with 1-1/4" plastic ID cap stamped SHARRETT 8019 found;

Thence South 48 degrees 24 minutes 23 seconds East a distance of 224.28 feet to a 5/8" iron pin with 1-1/4" plastic ID cap stamped SHARRETT 8019 found;

Thence South 42 degrees 00 minutes 45 seconds West a distance of 452.53 feet to a Point in the centerline of County Road 9 (Kreashbaum Road)(40'R/W), passing a 5/8" iron pin set at a distance of 426.75 feet;

Thence with the centerline of County Road 9 (Kreashbaum Road)(40'R/W), North 52 degrees 31 minutes 43 seconds West a distance of 96.61 feet to a Point;

Thence with the centerline of County Road 9 (Kreashbaum Road)(40'R/W), North 31 degrees 18 minutes 43 seconds West a distance of 372.77 feet to a Point;

Thence with the centerline of County Road 9 (Kreashbaum Road)(40'R/W), North 54 degrees 44 minutes 49 seconds West a distance of 53.38 feet to the point of beginning and containing 4.496 acres, more or less, subject to any public or private easements of record.

The above 4.496 acre survey was based upon information obtained from tax maps, deed descriptions, previous surveys, existing monumentation, and an existing public road. The reference bearing for this survey is the West line of the East half of the Southwest quarter as North 03 degrees 11 minutes 18 seconds East. Bearings are based upon an assumed meridian and are to denote angles only.

All iron pins set are 5/8" by 30" and are capped by a 1-1/4" plastic identification cap stamped "SVE-8127".

The above described property was surveyed by S. Vince Evans, Ohio Registered Surveyor No. 8127, on July 13, 2022.

how

S. Vince Evans, P. S. 8127

Survey by: S. Vince Evans Surveying S. Vince Evans, P. S. 8127 64103 Woodgeard Road Creola, Ohio 45622 Phone (740) 380-3884 FAX (740) 596-5831





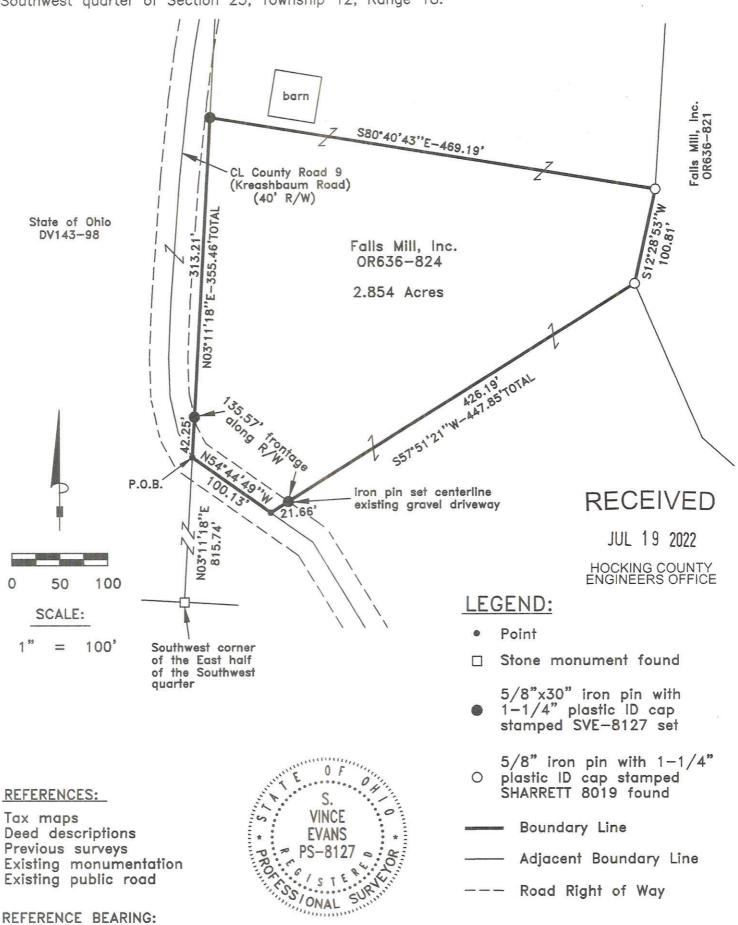
Filed Hocking County Auditor's OfficeFrank NelsonJuly 27, 2022

JUL 19 2022 HOCKING COUNTY ENGINEERS OFFICE

RECEIVED

PLAT OF A 2.854 ACRE TRACT

Situated in Laurel Township, Hocking County, Ohio; being part of the East half of the Southwest quarter of Section 23, Township 12, Range 18.



The west line of the East half of the Southwest quarter as North 03 degrees 11 minutes 18 seconds East. Bearings are based upon an assumed meridian and are to denote angles only.

CERTIFICATION:

I hereby certify that an actual survey was made under my supervision of the premises shown hereon on the 13th day of July, 2022 and that the plat is a correct representation of the premises as described by said survey.

Filed Hocking County Auditor's OfficeFrank NelsonJuly 27, 2022

icm

Registered Surveyor No. 8127

Survey by:

S. Vince Evans Surveying – S. Vince Evans P.S. 8127 64103 Woodgeard Road, Creola, Ohio 45622 Phone (740) 380–3884 FAX (740) 596–5831

APPROVED MATHEMATICALLY Monthing County Engineer's Office By Dete: Morr Date: Y. 2022

SURVEY DESCRIPTION OF A 2.854 ACRE TRACT

Situated in Laurel Township, Hocking County, Ohio; being part of the East half of the Southwest quarter of Section 23, Township 12, Range 18; and being more particularly described as follows:

Being part of a 9.004 acre tract (by deed) as described in Volume OR636, Page 824, to Falls Mill, Inc.;

Commencing at a Stone monument found at the Southwest corner of the East half of the Southwest quarter;

Thence with the West line of the East half of the Southwest quarter, North 03 degrees 11 minutes 18 seconds East a distance of 815.74 feet to a Point in the centerline of County Road 9 (Kreashbaum Road)(40'R/W), and being the point of **Beginning** of the tract of land to be described;

Thence with the West line of the East half of the Southwest quarter, North 03 degrees 11 minutes 18 seconds East a distance of 355.46 feet to a 5/8" iron pin set, passing a Point on the east Right of Way line of County Road 9 (Kreashbaum Road)(40'R/W) at a distance of 42.25 feet;

Thence South 80 degrees 40 minutes 43 seconds East a distance of 469.19 feet to a 5/8" iron pin with 1-1/4" plastic ID cap stamped SHARRETT 8019 found;

Thence South 12 degrees 28 minutes 53 seconds West a distance of 100.81 feet to a 5/8" iron pin with 1-1/4" plastic ID cap stamped SHARRETT 8019 found;

Thence South 57 degrees 51 minutes 21 seconds West a distance of 447.85 feet to a Point in the centerline of County Road 9 (Kreashbaum Road)(40'R/W), passing a 5/8" iron pin set on the northeasterly Right of Way line of County Road 9 (Kreashbaum Road)(40'R/W) and being in the centerline of an existing gravel driveway at a distance of 426.19 feet;

Thence with the centerline of County Road 9 (Kreashbaum Road)(40'R/W), North 54 degrees 44 minutes 49 seconds West a distance of 100.13 feet to the point of beginning and containing 2.854 acres, more or less, subject to any public or private easements of record.

The above 2.854 acre survey was based upon information obtained from tax maps, deed descriptions, previous surveys, existing monumentation, and an existing public road. The reference bearing for this survey is the West line of the East half of the Southwest quarter as North 03 degrees 11 minutes 18 seconds East. Bearings are based upon an assumed meridian and are to denote angles only.

All iron pins set are 5/8" by 30" and are capped by a 1-1/4" plastic identification cap stamped "SVE-8127".

The above described property was surveyed by S. Vince Evans, Ohio Registered Surveyor No. 8127, on July 13, 2022.

almo

S. Vince Evans, P. S. 8127

Survey by: S. Vince Evans Surveying S. Vince Evans, P. S. 8127 64103 Woodgeard Road Creola, Ohio 45622 Phone (740) 380-3884 FAX (740) 596-5831




APPROVED MATHEMATICALLY Oking County Engineer's Office

Filed Hocking County Auditor's OfficeFrank NelsonJuly 27, 2022

JUL 19 2022 HOCKING COUNTY ENGINEERS OFFICE

RECEIVED



DESCRIPTION Boundary Survey a Division of the Property of Douglas Cook and Caroline Jane Cook 12.6821 Acres

The following described real estate situated in the Township of Laurel, County of Hocking, State of Ohio and being more particularly described as follows:

Being a part of the south one half of the northwest quarter of Section 23, Township 12 North, Range 18 West of the Ohio Company Purchase and part of the Douglas and Caroline Jane Cook parcel as recorded in official record 187 at page 133, all of Douglas and Caroline Jane Cook parcel as recorded in official record 120 at page 553 and all of Douglas and Caroline Jane Cook parcel as recorded in official record 120 at page 564;

Beginning (N:545,368.096~E:1,956,323.701) at a point in the center of asphalt pavement of Kreashbaum Road, County Road 9, said point bearing, SOUTH 49°43'00" EAST, 580.21 feet from a $\frac{5}{8}$ " rebar with plastic identification cap (LPG6364) marking the north $\frac{1}{16}$ th corner of Section 22 and said Section 23;

Thence with a line through said Douglas and Caroline Jane Cook parcel as recorded in official record 187 at page 133, **NORTH 52°34'22'' EAST**, passing a to a $\frac{5}{8}$ " rebar 30" long with 1½" plastic identification cap (LRP 067 ~ Loren R Purdom) set at **16.04 feet**, a total distance of **498.74 feet** to a $\frac{5}{8}$ " rebar with 1¼" plastic identification cap (SVE8127) found marking the southeast corner of said Douglas and Caroline Jane Cook parcel as recorded in official record 679 at page 640 and the southwest corner of Brian J. Vorhees parcel as recorded in official record 494 at page 427;

Thence with the south line of said Brian J. Vorhees parcel, **SOUTH 85°35'44'' EAST**, passing a $\frac{5}{8}$ " rebar with $1\frac{1}{4}$ " plastic identification cap (LPG6344) found at **294.80 feet** marking a point in the said south line of Brian J. Vorhees, continuing with the said south line of said Brian J. Vorhees parcel, passing a $\frac{5}{8}$ " rebar with $1\frac{1}{4}$ " plastic identification cap (MPB6803) found at **532.10 feet** a total distance of **909.01 feet** to a $\frac{1}{2}$ " rebar with $1\frac{1}{4}$ " plastic identification cap (MPB6803) found at **532.10 feet** a total distance of **909.01 feet** to a $\frac{1}{2}$ " rebar with $1\frac{1}{4}$ " plastic identification cap (MPB6803) found marking northwest corner of James F. Hibner parcel as recorded in official record 23 at page 780;

Thence with the west line of said James F. Hibner parcel, **SOUTH 04°20'44'' WEST**, **155.86 feet** to a 1/2" rebar with 11/4" plastic identification cap (MPB6803) found marking the northeast corner of Sam's Cabins, LTD parcel as recorded in official record 593 at page 594;

Thence with the northwest line of said Sam's Cabins, LTD parcel, SOUTH 63°29'34" WEST, passing a $\frac{5}{8}$ " rebar with 1½" plastic identification cap (MPB6803) found at 1218.40 feet a total distance of 1246.52 feet to a point in the said center of asphalt pavement of Kreashbaum Road, County Road 9 and in the northeast line of William A. Harper parcel as recorded in official record 248 at page 294;

Thence with the said center of asphalt pavement of Kreashbaum Road, County Road 9 and the northeast line of said William A. Harper parcel, NORTH 01°40'23" WEST, 90.47 feet to a point;

Thence continuing with the said center of asphalt pavement of Kreashbaum Road, County Road 9 and the said northeast line of William A. Harper parcel, NORTH 09°32'29'' WEST, 96.48 feet to a point;

Thence continuing with the said center of asphalt pavement of Kreashbaum Road, County Road 9 and the said northeast line of William A. Harper parcel, **NORTH 21°42'35'' WEST, 44.59 feet** to a point marking a corner common to said Douglas and Caroline Jane Cook parcel as recorded in official record 120 at page 553, with Douglas and Caroline Jane Cook parcel as recorded in official record 120 at page 564;

Thence continuing with the said center of asphalt pavement of Kreashbaum Road, County Road 9 and the said northeast line of William A. Harper parcel, **NORTH** 21°42'35'' WEST, 32.96 feet to a point;

Thence continuing with the said center of asphalt pavement of Kreashbaum Road, County Road 9 and the said northeast line of William A. Harper parcel, **NORTH 28°42'30'' WEST, 99.76 feet** to a point marking a corner common to Douglas and Caroline Jane Cook parcel as recorded in official record 187 at page 133, with Douglas and Caroline Jane Cook parcel as recorded in official record 120 at page 553;

Thence continuing with the said center of asphalt pavement of Kreashbaum Road, County Road 9 and the said northeast line of William A. Harper parcel, NORTH 30°55'17" WEST, 155.40 feet to the point of beginning.

Containing 12.6821 acres.

Part of Auditors Parcel Number 08-000353.0402 = 2.6821 acres. All of Auditors Parcel Number 08-000353.0401 = 5.0000 acres. All of Auditors Parcel Number 08-000353.0401 = 5.0000 acres. **Total = 12.6821 acres**.

Subject to all legal easements.

North & Coordinate based on the Ohio State Plane Coordinate System, South Zone (NAD83, 2011) Utilizing ODOT's VRS Network. Distances are at ground.

Description was prepared in accordance from a field survey under the direct supervision of Loren R. Purdom, Professional Surveyor #6067, dated October 24th, 2022 and delineated on a plat attached hereto, made a part hereof and on file in the county engineer's office.

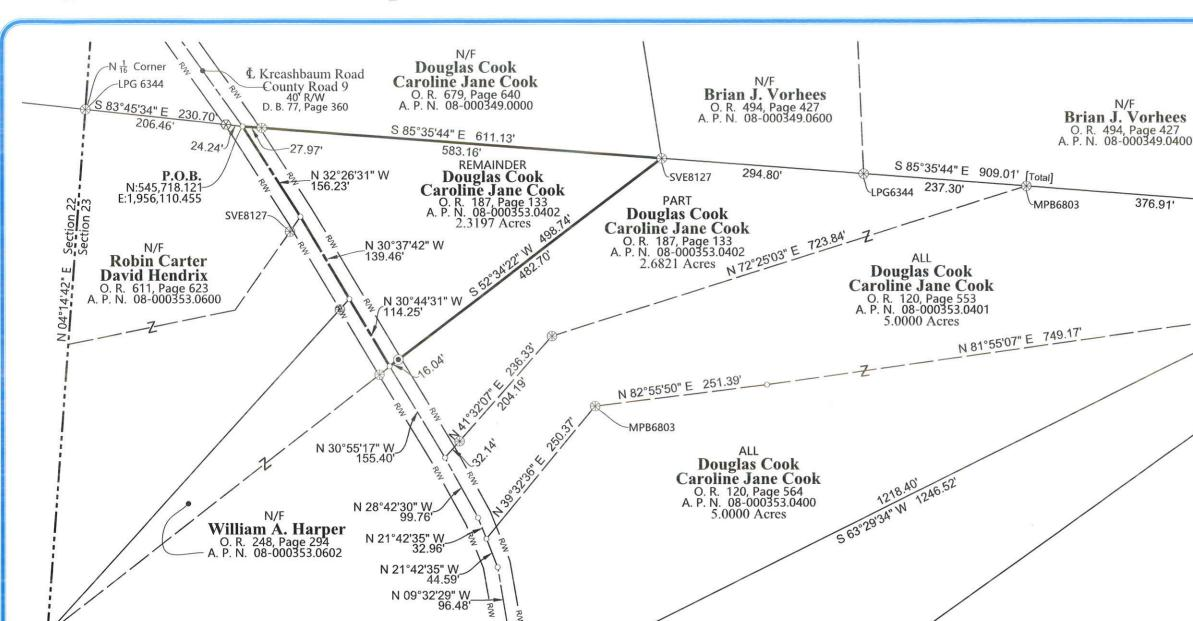
References recorded among the land records of Hocking County, Ohio.

Filed Hocking County Auditor's Office Frank Nelson January 10, 2023

R. Purdom







1.28.12 William A. Harper N 01°40'23" W 90.47' Sams Cabins, LTD O. R. 248, Page 294 A. P. N. 08-000353.0601 O. R. 593, Page 594 A. P. N. 08-000353.0000 MPB 6803 € Kreashbaum Road County Road 9 40' R/W D. B. 77, Page 360 APPROVED MATHEMATICALLY

Hocking County Engineers Office By: 10 Date: M. 06 D. 16 Y. 2023

RECEIVED June 16, 2023 Hocking County Auditor's Office

SURVEY NOTES:

- This is a boundary survey pursuant to Chapter 4733-37 of the Ohio Administrative Code. No Title Report furnished. This survey does not reflect all easements and/or encumbrances affecting the title to the 3.

N/F

- subject property. North & Coordinate based on the Ohio State Plane Coordinate System, South Zone (NAD83, 2011) Utilizing ODOT's VRS Network. Distances are at ground. No zoning requirements were examined or verified for this survey. Visible and subsurface structures and utilities are not located on this survey.

- Evidence of occupation (if any) found along boundary lines are noted. This survey was not checked or reviewed for FEMA (SHFHA) Special Flood Hazard Area 8 Encroachment.
- 9. Monuments found are in good condition or as noted.

ATE OF OH LOREN R. PURDOM RS-6067 BARGISTERES SSIONAL SURVEY

CERTIFICATION

This is to certify that this survey and plat are in accordance with Chapter 4733-37 of the Ohio Administrative Code. The fieldwork was completed on October 24th, 2022.

Joren R. Surdom

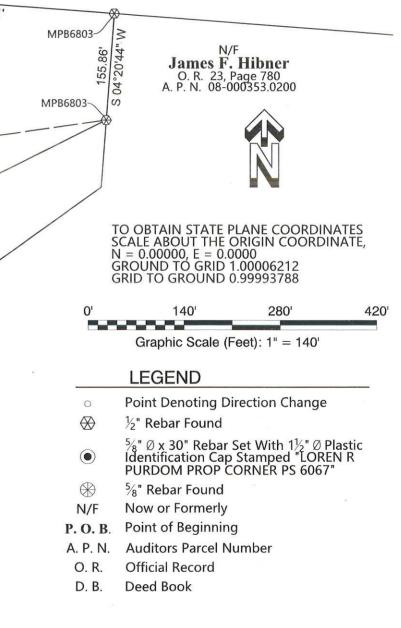
Loren R. Purdom Professional Surveyor #6067 State Of Ohio


Boundary Survey a Division of the Property of Douglas Cook Caroline Jane Cook

Part of W ½ of NW ¼ Section 23, Township 12 North, Range 18 West Congress Lands East of the Scioto River Laurel Township, Hocking County, Ohio

1606 Dogwood Ridge Road, PO Box 220 Wheelersburg, Ohio 45694 Telephone: (740) 574-2534 elecopier: (740) 574-2535 mail: loren.purdom@lrpurdom.com







DESCRIPTION Boundary Survey a Division of the Property of Douglas Cook and Caroline Jane Cook 2.3197 Acres

The following described real estate situated in the Township of Laurel, County of Hocking, State of Ohio and being more particularly described as follows:

Being a part of the west one half of the northwest quarter of Section 23, Township 12 North, Range 18 West of the Congress Lands East of the Scioto River and the remainder of the Douglas and Caroline Jane Cook parcel as recorded in official record 187 at page 133;

Beginning (N:545,718.121~E:1,956,110.455) at a point in the center of asphalt pavement of Kreashbaum Road, County Road 9, marking the northeast corner of said Robin Carter and David Hendrix parcel and the southwest corner of Douglas and Caroline Jane Cook parcel as recorded in official record 679 at page 640, said point bearing, SOUTH 83°45'34" EAST, 230.70 feet from a $\frac{5}{8}$ " rebar with plastic identification cap (LPG6364) marking the north $\frac{1}{16}$ th corner of Section 22 and said Section 23;

Thence with the south line of said Douglas and Caroline Jane Cook parcel **SOUTH 85°35'44'' EAST**, passing a $\frac{5}{8}$ '' rebar found at **27.97 feet**, a total distance of **611.13 feet** to a $\frac{5}{8}$ '' rebar with 1¹/₄'' plastic identification cap (SVE8127) found marking the southeast corner of said Douglas and Caroline Jane Cook parcel as recorded in official record 679 at page 640 and the southwest corner of Brian J. Vorhees parcel as recorded in official record 494 at page 427;

Thence with a line through said Douglas and Caroline Jane Cook parcel, **SOUTH 52°34'22'' WEST**, passing a to a $\frac{5}{8}$ '' rebar 30'' long with $\frac{11}{2}$ '' plastic identification cap (LRP 067 ~ Loren R Purdom) set at **482.70 feet**, a total distance of **498.74 feet** to a point in the center of asphalt pavement of Kreashbaum Road, County Road 9 and the northeast line of William A. Harper parcel as recorded in official record 248 at page 294;

Thence with the said center of asphalt pavement of Kreashbaum Road, County Road 9 and the northeast line of William A. Harper parcel as recorded in official record 248 at page 294, NORTH 30°44'31" WEST, 114.25 feet to a point marking the southeast corner of

Thence continuing with the said center of asphalt pavement of Kreashbaum Road, County Road 9 and the northeast line of Robin Carter and David Hendrix parcel as recorded in official record 611 at page 623, NORTH 30°37'42'' WEST, 139.46 feet to a point;

Thence continuing with the said center of asphalt pavement of Kreashbaum Road, County Road 9 and the northeast line of Robin Carter and David Hendrix parcel, **NORTH 32°26'31'' WEST**, **156.23 feet** to the point of beginning.

Containing 2.3197 Acres.

Remainder of Auditors Parcel Number 08-000353.0402 = 2.3197 acres.

Subject to all legal easements.

North & Coordinate based on the Ohio State Plane Coordinate System, South Zone (NAD83, 2011) Utilizing ODOT's VRS Network, scale factor of 1.0000000. Distances are at ground. PAF: Ground to SPC = $1.00006212 \sim$ SPC to Ground = 0.99993788

Description was prepared in accordance from a field survey under the direct supervision of Loren R. Purdom, Professional Surveyor #6067, dated October 24th, 2022 and delineated on a plat attached hereto, made a part hereof and on file in the county engineer's office.

References recorded among the land records of Hocking County, Ohio.



APPROVED MATHEMATICALLY Hocking County Engineers Office By: DO Date: M. OL D. Le Y.2023

RECEIVED

June 16, 2023 Hocking County Auditor's Office