BEING A PART OF THE NIW/A OF SEC. 31, PERRY TWR., T-121, PERRY31B.T. R-19W, MOCKING CO., OHIO MOTE: CITED BEAZINGS ARE BASED ON A PREVIOUS SURVEY AND ARE FUR 7.4288 Ac Total OUY. LAURELVILLE VOL. RO. P.S. 328 VOL. 1911 . 56. 423 3.25FE VOL. 204, PC. 362 D. RYDOLE FOREST SENDICTS L36.00,01/E 126.28 8 ø X()7'27'03'E 99.72'/ B. STEULSE VOL. 104, 96, 205 JA.13 2 VOI. 195, 96:513 557 50'ZA'E 80.30 592,21 29 53 x.05.08.057x 306.6a 72.22 7.4288 ACRES (TOTAL) Ó (PT. OF VOL. 190, PG. 389, E VOL. 195, TRACT, PG. 483) g 873 07. 355 , Y (5.072 Ac., VSHALE OF 8 LAUSELYTLLE) (C) () 446.11 7 2635 18 33 W 595.43 Y. XERR YOL.MI, FC. P 258 D. RIDDLE FOREST PRODUCTS VOL. 190, 96, 389 VOL. 195, PG. 483 REFERENCES: COUNTY TAX SLATS SURVEYS OF RECORD 1880 PLAT RECORDS seem Reduced Cop DREDS (AS MOTED) /2 SEAN PEN(S) W/ID C Zeoni PSU (FD.) = IZON PIPE (FD.) Approved - Mathematically Hocking County Engineer's office

By ## Data 4-26-89 TRON STAKE (FD) \* STONE MONUMENT (FD.) -....សមសង្គមគ្រឹ TE OF OX PLAT PREPARED FROM MICHAEL P APEXL 19, 1989, BY: BERRY \$-6803

### DESCRIPTION OF SURVEY FOR DR. ZACHARY COMEAUX

Being a part of a tract of land last transferred in Vol. 190, Pg. 389, and Vol. 195, Pg. 483, Hocking Co. Deed Records, situated in the NW% of Sec. 31, Perry Twp., T-12N, R-19W, Hocking Co., Ohio, and being more particularly described as follows:

Beginning at an iron pin found on the north corporation line of the Village of Laurelville, said pin being referenced by a stone monument found on the NW corner of a 7.553 acre tract described in Vol. 197, Pg. 873, which bears N 86° 29' 53" W a distance of 592.21 ft.;

Thence with the southeasterly boundary of a 10.0 acre tract described in Vol. 204, Pg. 362 the following four (4) courses:

- 1) N  $50^{\circ}$  58' 44" E a distance of 318.05 ft. to an iron pin found;
- 2) S  $57^{\circ}$  50' 24" E a distance of 80.30 ft. to an iron pin found;
- 3) N  $17^{\circ}$  27' 03" E a distance of 99.72 ft. to an iron pin found;
- 4) N 36° 00' 07" E a distance of 126.28 ft. to a point;

Thence, with a new line, S 44° 19' 03" E, passing an iron pin set at 8.85 ft., going a total distance of 237.63 ft. to a point;

Thence S 38° 04' 04" W, passing an iron pin set at 19.13 ft., going a total distance of 267.38 ft. to an iron pin set on the north corporation line of the Village of Laurel-ville;

Thence, with said north line, S 86° 29' 53" E a distance of 306.64 ft. to an iron pin found:

Thence, with the east corporation line of said Village of Laurelville, S 3° 30' 07" W a distance of 355.07 ft. to an iron pin set;

Thence, with a new line, N 85° 18' 33" W, passing an iron pin found at 446.11 ft., going a total distance of 595.43 ft. to an iron stake found on the east right-of-way line of Laurel St.

Thence, with said east right-of-way line, N  $4^{\circ}$  38' 23" E a distance of 170.84 ft. to an iron pipe found;

Thence, continuing with said right-of-way line and an extension thereof, N  $40^{\circ}$  38' 58" W, passing an iron pin found at 176.00 ft., going a total distance of 218.63 ft. to an iron pin found;

Thence, N 50° 58' 50" E a distance of 22.27 ft. to the place of beginning, containing 7.4288 acres, more or less, of which 5.072 acres are within the corporation limits of the Village of Laurelville, and being subject to the right-of-way of St. Rt. No. 180 and all valid easements.

Cited bearings are based on a previous survey and are for the determination of angles only.

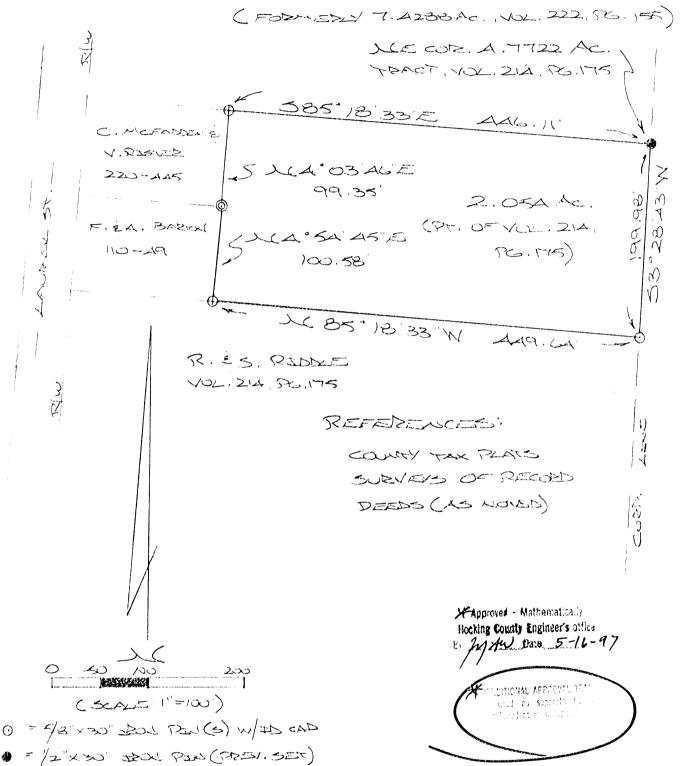
All iron pins described as being set are 1/2" X 30" with an attached plastic identification cap.

The above description is the result of an actual survey made by Michael P. Berry, Ohio Registered Surveyor No. 6803, on April 19, 1989.

Approved - Mathematically
Hocking County Engineer's office
By 441 44-26-81

fichael P. Berry

LAURELVILLE Fraul Pt . BEILE A PART OF FRAC. LOT NO! PETER FULL, R-19W, PETER TUD., VILLAGE
PENER TUD. OF LAURELVILLE, OHSO 2.054Ac. SURE CENTS DEADERS ARE BASED OF WE BEAREN A. TTOD AC. HORET DEXCESSED IN MY. ZIA, S. 175) COMERUX SUBD. PLAT CAB. 2, 565, 9 = 10 (FODMENLY 7.4238 Ac., VOL. 222, SG. 155) 3/12/ NE COR. A. 7722 AC. TEACT, VOL. 212, PG.175 385°/8'33'E C. MCFADDELLE



MICHAEL P.

BERRY
S-6803

SOISTERED

MICHAEL P.

BERRY
S-6803

MICHAEL P.

MIC

W/3D CAP

= xeou PIU (=D.)

= ZEOU PIRE (FD.)

 $\oplus$ 

0

PLAT FREALD FROM ENDISY MADE FEB. 13, 1990, 73%:

ONZO REGISTED SUBVICIONADO CONS

だりなりに

a.

190-389 195-483

### DESCRIPTION OF SURVEY FOR MR. RODNEY RIDDLE

Being a part of a 4.7722 Ac. tract described in Vol. 214, Pg. 175, Hocking Co. Deed Records, situated in Frac. Lot No. 1 of Sec. 31, Perry Twp., T-12N, R-19W, Village of Laurelville, Ohio, and being more particularly described as follows:

Beginning at an iron pin previously set on the NE corner of said 4.7722 Ac. parent tract;

Thence, with the east corporation line of the Village of Laurelville, S 3 degrees 28' 43" W a distance of 199.98 ft. to an iron pin set;

Thence, with a new line, N 85 degrees 18' 33" W a distance of 449.64 ft. to an iron pin found on the SE corner of the tract described in Vol. 110, Pg. 49;

Thence, with the east line of said tract, N 4 degrees 54' 45" E a distance of 100.58 ft. to an iron pipe found on the SE corner of the 0.344 Ac. tract described in Vol. 220, Pg. 445;

Thence, with the east line of said 0.344 Ac. tract, N 4 degrees 03' 46" E a distance of 99.35 ft. to an iron pin found on the south line of the 7.4288 Ac. tract described in Vol. 222, Pg. 155;

Thence, with said south line, S 85 degrees 18' 33" E a distance of 446.11 ft. to the place of beginning, containing 2.054 acres, more or less, and being subject to all valid easements.

Cited bearings are based on the bearing system of the 4.7722 Ac. tract described in Vol. 214, Pg. 175.

All iron pins described as being set are 5/8" X 30" with an attached plastic identification cap.

All iron pins described as being previously set are 1/2" X 30" with an attached plastic identification cap.

The above description is the result of an actual survey made by Michael P. Berry, Ohio Registered Surveyor No. 6803, on February 13, 1990.

> \* Approved - Mathematically Hocking County Engineer's office E AM Dave

Michael P. Berry

\* PROTIONAL APPROVAL TENTLE P used as separate building natured as an independent person tere without Planning Commission c tian Dept. approval.

# THIS PAGE LEFT BLANK

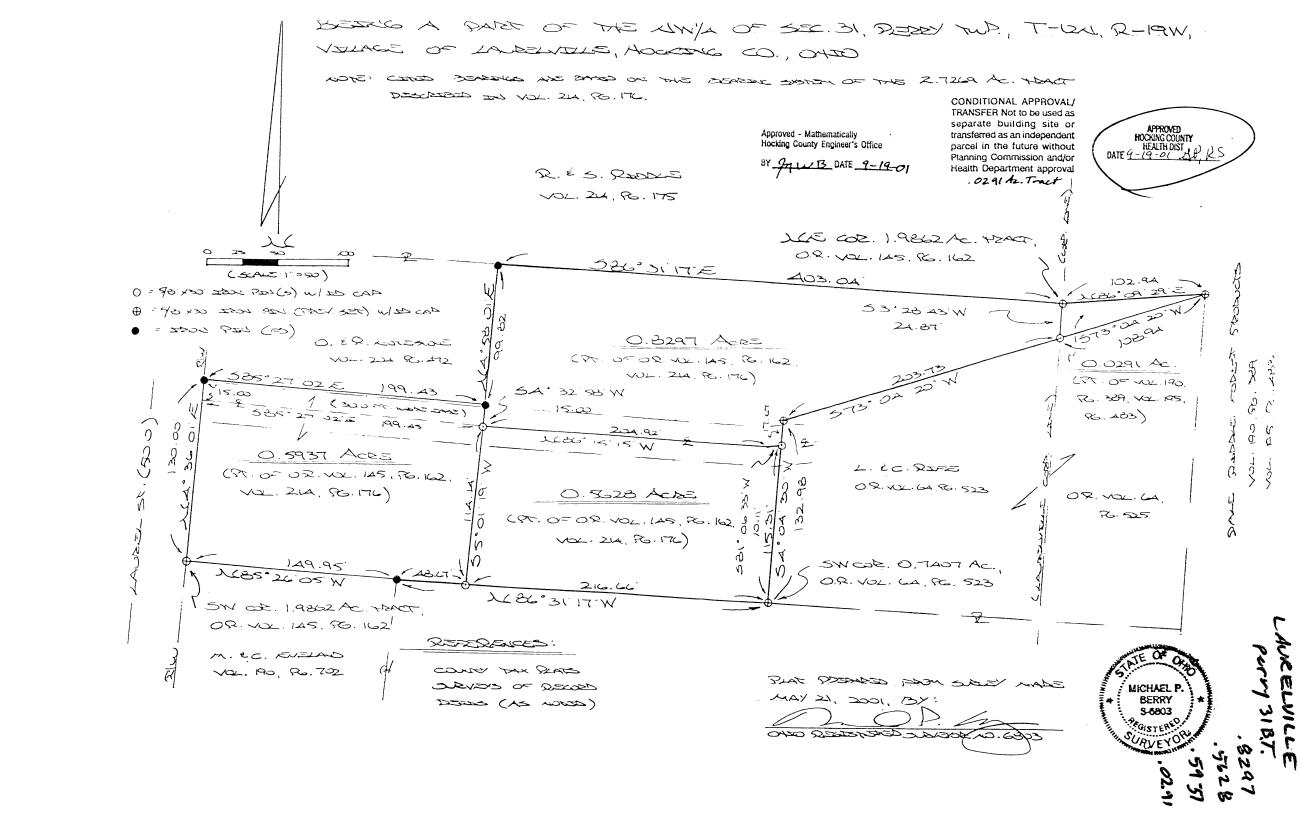
INTENTIONALLY

# THIS PAGE LEFT BLANK

INTENTIONALLY

# THIS PAGE LEFT BLANK

INTENTIONALLY



### **DESCRIPTION OF 0.8297 AC. TRACT**

Being a part of a 1.9862 Ac. tract described in Vol. 145, Pg. 162, Hocking Co. Official Records, situated in the NW 1/4 of Sec. 31, Perry Twp., T-12N, R-19W, Village of Laurelville, Hocking Co., Ohio, and being more particularly described as follows:

Beginning at an iron pin previously set on the NE corner of said 1.9862 Ac. tract; Thence, with the east line of said tract and along the corporation line of the Village of Laurelville, S 3 degrees 28' 43" W a distance of 24.87 ft. to an iron pin set;

Thence with the north and west lines of the 0.7407 Ac. tract described in O.R. Vol. 64, Pg. 523 the following two (2) courses:

- 1) S 73 degrees 04' 20" W a distance of 203.73 ft. to an iron pin previously set;
- 2) S 4 degrees 04' 30" W a distance of 17.67 ft. to an iron pin set;

Thence, with the approximate centerline of an existing drive the following two (2) courses:

- 1) S 81 degrees 06' 33" W a distance of 10.11 ft. to a point;
- 2) N 86 degrees 15' 15" W a distance of 204.92 ft. to an iron pin set;

Thence N 4 degrees 32' 58" W a distance of 15.00 ft. to an iron pin found on the SE corner of the 0.46 Ac. tract described in Vol. 204, Pg. 472;

Thence, with the east line of said 0.46 Ac. tract, N 4 degrees 58' 01" E a distance of 99.82 ft. to an iron pin found;

Thence, with the north line of the previously cited 1.9862 Ac. tract, S 86 degrees 31' 17" E a distance of 403.04 ft. to the place of beginning, containing 0.8297 acre, more or less, and being subject to all valid easements.

Cited bearings are based on the bearing system of the 2.7269 Ac. tract described in Vol. 214, Pg. 176.

All iron pins described as being set or previously set are 5/8" X 30" with an attached plastic identification cap.

The above description is the result of an actual survey made by Michael P. Berry, Ohio Registered Surveyor No. 6803, on May 21, 2001.

Approved - Mathematically Hocking County Engineer's Office

W Jy WB DATE 9-19-01

Michael P. Berry

#6803

### **DESCRIPTION OF 0.5628 AC. TRACT**

Being a part of a 1.9862 Ac. tract described in Vol. 145, Pg. 162, Hocking Co. Official Records, situated in the NW 1/4 of Sec. 31, Perry Twp., T-12N, R-19W, Village of Laurelville, Hocking Co., Ohio, and being more particularly described as follows:

Beginning at an iron pin previously set on the SW corner of the 0.7407 Ac. tract described in O.R. Vol. 64, Pg. 523;

Thence, with the south line of the previously cited 1.9862 Ac. parent tract, N 86 degrees 31' 17" W a distance of 216.66 ft. to an iron pin set;

Thence, with a new line, N 5 degrees 01' 19" E a distance of 114.14 ft. to an iron pin set in the approximate centerline of an existing roadway;

Thence with said approximate centerline the following two (2) courses:

- 1) S 86 degrees 15' 15" E a distance of 204.92 ft. to a point;
- 2) N 81 degrees 06' 33" E a distance of 10.11 ft. to an iron pin set;

Thence, with the west line of the previously cited 0.7407 Ac. tract, S 4 degrees 04' 30" W a distance of 115.31 ft. to the place of beginning, containing 0.5628 acre, more or less, and being subject to all valid easements.

Cited bearings are based on the bearing system of the 2.7269 Ac. tract described in Vol. 214, Pg. 176.

All iron pins described as being set or previously set are 5/8" X 30" with an attached plastic identification cap.

The above description is the result of an actual survey made by Michael P. Berry, Ohio Registered Surveyor No. 6803, on May 21, 2001.

Approved - Mathematically Hocking County Engineer's Office.

17 mB WAIL 9-11-01

Michael P. Ber

#6803

### **DESCRIPTION OF 0.5937 AC. TRACT**

Being a part of a 1.9862 Ac. tract described in Vol. 145, Pg. 162, Hocking Co. Official Records, situated in the NW 1/4 of Sec. 31, Perry Twp., T-12N, R-19W, Village of Laurelville, Hocking Co., Ohio, and being more particularly described as follows:

Beginning at an iron pin previously set on the SW corner of said 1.9862 Ac. tract; Thence, with the east right-of-way line of Laurel Street, N 4 degrees 36' 01" E a distance of 130.00 ft. to an iron pin found;

Thence, with the south line of the 0.46 Ac. tract described in Vol. 204, Pg. 472, S 85 degrees 27' 02" E a distance of 199.43 ft. to an iron pin found on the SE corner of said 0.46 Ac. tract;

Thence with new lines the following two (2) courses:

- 1) S 4 degrees 32' 58" W a distance of 15.00 ft. to an iron pin set;
- 2) S 5 degrees 01' 19" W a distance of 114.14 ft. to an iron pin set;

Thence with the south line of said 1.9862 Ac. parent tract the following two (2) courses:

- 1) N 86 degrees 31' 17" W a distance of 48.67 ft. to an iron pin found;
- 2) N 85 degrees 26' 05" W a distance of 149.95 ft. to the place of beginning, containing 0.5937 acre, more or less, and being subject to all valid easements.

Cited bearings are based on the bearing system of the 2.7269 Ac. tract described in Vol. 214, Pg. 176.

All iron pins described as being set or previously set are 5/8" X 30" with an attached plastic identification cap.

The above description is the result of an actual survey made by Michael P. Berry, Ohio Registered Surveyor No. 6803, on May 21, 2001.

Approved - Mathematically Hocking County Engineer's Office

1-24 WB HATE 9-19-01

Michael P. Berry

### **DESCRIPTION OF 30.0 FT. WIDE EASEMENT**

Being a non-exclusive 30.0 ft. wide easement for the purpose of ingress & egress across the 1.9862 Ac. tract described in Vol. 214, Pg. 176, situated in Sec. 31 of Perry Twp., T-12N, R-19W, Hocking Co., Ohio. The centerline of said easement is described as follows:

Beginning at a point on the east right-of-way of Laurel St. of the village of Laurelville, said point being referenced by an iron pin found on the SW corner of the 0.46 Ac. tract described in Vol. 204, Pg. 472, which bears N 4 degrees 36' 01" E a distance of 15.00 ft.;

Thence with said easement centerline the following three (3) courses:

- 1) S 85 degrees 27' 02" E a distance of 199.45 ft. to a point;
- 2) S 86 degrees 15' 15" E a distance of 204.92 ft. to a point;
- 3) N 81 degrees 06' 33" E a distance of 10.11 ft. to a point of termination of the west line of the 0.7407 Ac. tract described in O.R. Vol. 64, Pg. 523.

The above description is the result of an actual survey made by Michael P. Berry, Ohio Registered Surveyor No. 6803, on May 21, 2001.

Approved - Mathematically Hocking County Engineer's Office

Ensement Only

Michael P. Berry

#6803

### **DESCRIPTION OF 0.0291 AC. TRACT**

Being a part of a tract of land last transferred in Vol. 95, Pg. 483, Hocking Co. Deed Records, situated in the NW 1/4 of Sec. 31, Perry Twp., T-12N, R-19W, Hocking Co., Ohio, and being more particularly described as follows:

Beginning at an iron pin previously set on the NE corner of the 1.9862 Ac. tract described in O.R. Vol. 145, Pg. 162;

Thence, with a new line, N 86 degrees 09' 29" E a distance of 102.94 ft. to an iron pin previously set on the northeast corner of the 0.5227 Ac. tract described in Vol. 195, Pg. 483;

Thence, with the north line of said 0.5227 Ac. tract, S 73 degrees 04' 20" W a distance of 108.94 ft. to an iron pin set;

Thence N 3 degrees 28' 43" E a distance of 24.87 ft. to the place of beginning, containing 0.0291 acre, more or less, and being subject to all valid easements.

Cited bearings are based on the bearing system of the 2.2769 Ac. tract described in Vol. 241, Pg. 176.

All iron pins described as being set or previously set are 5/8" X 30" with an attached plastic identification cap.

The above description is the result of an actual survey made by Michael P. Berry, Ohio Registered Surveyor No. 6803, on May 21, 2001.

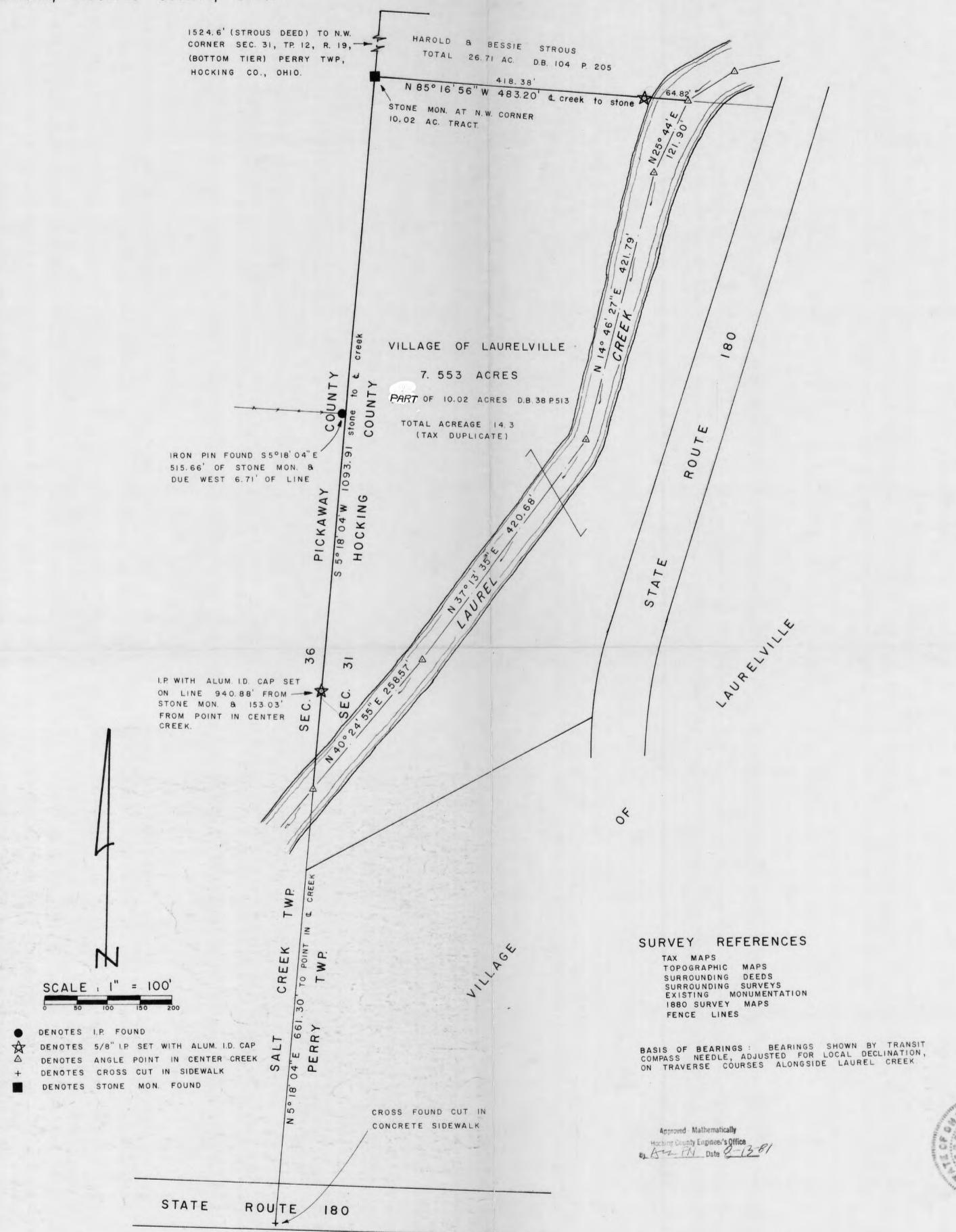
Approved - Mathematically Hocking County Engineer's Office

EY 7- WB DATE 9-19-01

CONDITIONAL APPROVAL/ TRANSFER Not to be used as separate building site or transferred as an independent parcel in the future without Planning Commission and/or Health Department approval Michael P. Berry

#6803

VILLAGE OF LAURELVILLE, OHIO TO DELINEATE THAT PORTION OF THIER 10.02 ACRE TRACT (D.B. 38 P. 513) LYING WEST OF THE CENTERLINE OF LAUREL CREEK, SITUATED IN WEST HALF OF SECTION 31, TWP 12, R. 19, (Bottom Tier), PERRY TOWNSHIP, HOCKING COUNTY, OHIO.



CERTIFY THAT THIS I HEREBY PLAT CONFORMS TO MOORE IN AUGUST A SURVEY MADE BY ME AND BOB HAVE FOUND THE LINES HEREON. 1981, AND THAT WE AND MARKED THEM AS SHOWN

DATED : AUGUST 13, 1981

BY HENRY N. JONES, JR. REGISTERED SURVEYOR NO. 4027.

### Deed Description for Village Laurelville 7,553 He in Very, Sec 31.

Being all that portion of a 10.02 acre tract of land transferred to the Village of Laurelville as shown of record in Deed Book 38 page 513 lying west of the center line of Laurel Creek as it exists at this time (August 1981), situated in the west Half of Section 31, Two 12, Range 19, (Bottom Tier) Perry Township, Hocking County, Ohio and more particularly described as follows;

Beginning for a point of reference at the north west Corner of Section 31, Tp 12, Range 19, (Bottom Tier) Perry Township,

Hocking County, Ohio;

Thence Southwardly and along the County Line between Hocking and Pickaway County for a distance of 1524. 6 Feet (according to Harold & Bessie Strous deed, D.B. 104 p. 205) to a stone Monument tound at the northwest corner of the Grantor's herein 10.02 acre tract; the true place of beginning of this description;

Thence continuing 5 5° 18' 04" W with and along the West line of Section 31 and the county line between Hocking and Pickaway County for a distance of 1093.91 feet to a point In the Center of Laurel Creek, passing an Iron pin found at 515.66 feet and 6.71 feet due west of line and passing a 5/8 inch Iron pin with an aluminum identification cap, set on line at 940.88 feet; this said point in the center of Laurel Creek is witnessed by a cut Cross tound in concrete sidewalk on 1 side State Route 180, 5 5° 18' 04" E a distance of 661. 30 feet, Thence N 40° 24' 55" E with and along the center

of Laurel Creek for a distance of 258.57 feet;

Thence N 37° 13' 35" E with and along the center of Laurel Creek for a distance of 420.68 feet;

Thence N 14° 46' 27" E with and along the center of Laurel Creek for a distance of 421.79 feet;

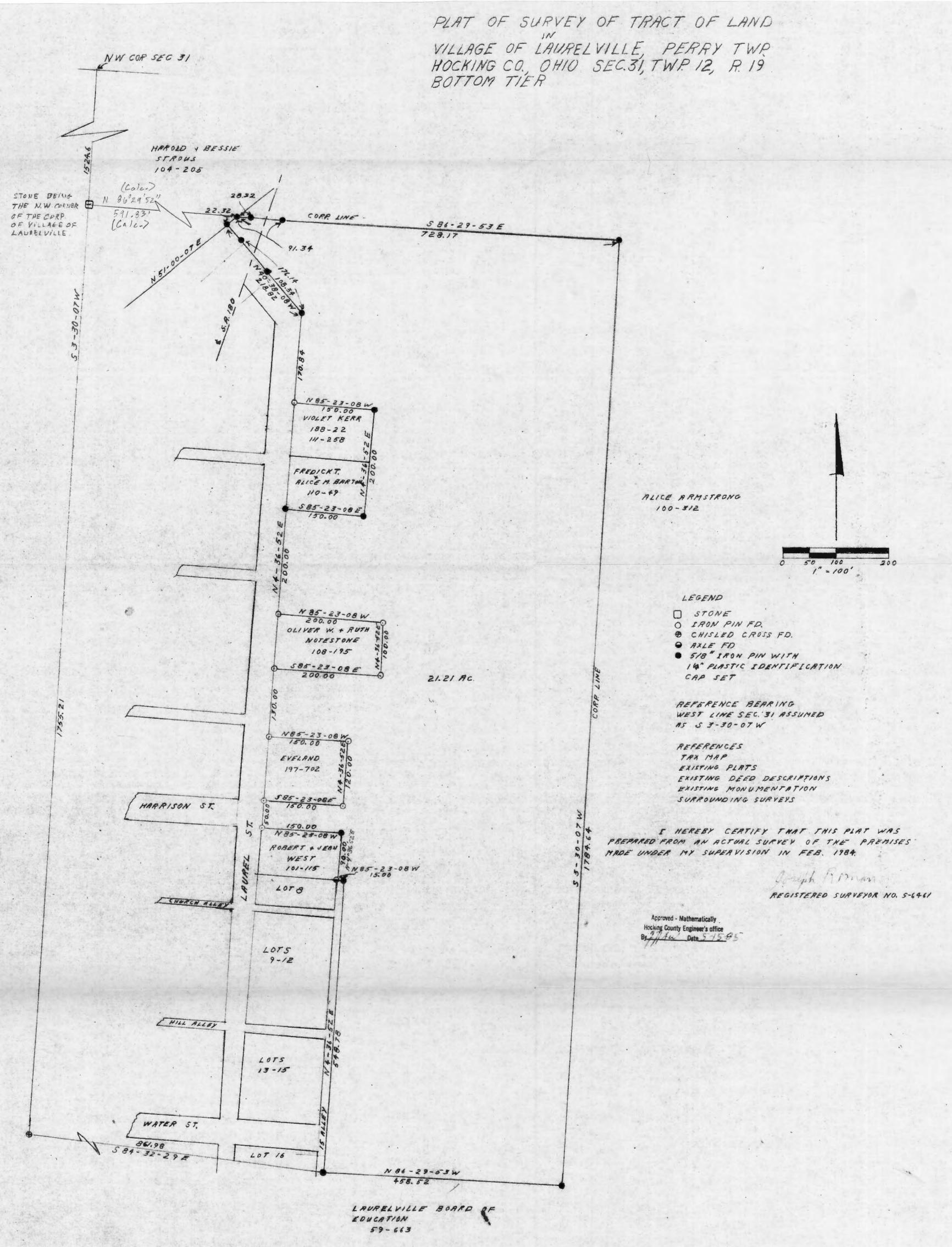
Thence N 25° 44' E with and along the center of Laurel Creek for a distance of 121.90 feet;

Thence leaving the creek N 85° 16' 56" W for a distance of 483.20 to the Stone Monument at the true

place of beginning of this description, passing a 5/8 meh 1100 pin, with an aluminum identification cap, set on line at 64.82 feet and containing 7.553 acres, more or less, of land and water and subject to any easements of record. This description prepared by Henry N. Jones, Jr., Reg. Survey. No 4027, from a survey of the premises made in August 1981. The basis of bearings used in this description is the observed Transit Compass needle bearings, adjusted for local declination, on traverse courses alongside Laurel Creek.

Hocking County Engineer's Office

By Date B-/3-8/



Situated in Section 31, Township 12, Range 19, Bottom Tier, Village of Laurelville, Township of Perry, County of Hocking, State of Ohio and further described as follows:

Beginning at a stone in the West line of Section 31, being the northwest corner of the Corporation of the Village - of Laurelville and South 3 degrees 30 minutes 07 seconds West 1524.6 feet from the northwest corner of Section 31; thence, South 3 degrees 30 minutes 07 seconds West 1755.21 feet to a chisled cross in concrete sidewalk; thence, South 84 degrees 32 minutes 29 seconds East a distance of 861.98 feet to an iron pin set, said iron pin being the true point of beginning: thence, North 4 degrees 36 minutes 52 seconds East a distance of 548.78 feet to an iron pin set; thence, North 85 degrees 23 minutes 08 seconds West a distance of 15.00 feet to an axle found; thence, North 4degrees 36 minutes 52 seconds East a distance of 90.00 feet to an iron pin set; thence, North 85 degrees 23 minutes 08 seconds West a distance of 150.00 feet to an iron pin found; thence, North 4 degrees 36 minutes 52 seconds East a distance of 50.00 feet to an iron pin found; thence, South 85 degrees 23 minutes 08 seconds East a distance of 150.00 feet to an iron pin found; thence, North 4 degrees 36 minutes 52 seconds East a distance of 120.00 feet to an iron pin found; thence, North 85 degrees 23 minutes 08 seconds West a distance of 150.00 feet to an iron pin found; thence, North 4 degrees 36 minutes 52 seconds East a distance of 130.00 feet to an iron pin found; thence, South 85 degrees 23 minutes 08 seconds East a distance of 200.00 feet to an iron pin found; thence, North 4 degrees 36 minutes 52 seconds East a distance of 100.00 feet to an iron pin found; thence, North 85 degrees 23 minutes 08 seconds West a distance of 200.00 feet to an iron pin found; thence, North 4 degrees 36 minutes 52 seconds East a distance of 200.00 feet to an iron pin set; thence, South 85 degrees 23 minutes 08 seconds East a distance of 150.00 feet to an iron pin set; thence, North 4degrees 36 minutes 52 seconds East a distance of 200.00 feet to an iron pin set; thence, North 85 degrees 23 minutes 08 seconds West a distance of 150.00 feet to an iron pin found; thence, North 4degrees 36 minutes 52 seconds East a distance of 170.84 feet to an iron pin set; thence, North 40 degrees 38 minutes 08 seconds West a distance of 218.82 feet to an iron pin, passing through an set at 108.34 feet and an iron pin set at 176.14 feet; thence, North 51 degrees 00 minutes 07 seconds East a distance of 22.32 feet to an iron pin set; thence South 86 degrees 29 minutes 53 seconds East a distance of 728.17 feet to an iron pin set, passing through an iron pin set at 28.22 feet and one set at 91.34 feet; thence South 3 degrees 30 minutes 07 seconds West a distance of 1784.64 feet to an iron pin set; thence, North 86 degrees 29 minutes 53 seconds West a distance of 458.52 feet to the true point of beginning.

Containing 21.21 acres. Subject to all legal right-of-ways and easements of record.

Reference bearing is the West line of Section 31 assumed

as South 3 degrees 30 minutes 07 seconds West.

All pins set are 5/8 in. diameter with 14 in. plastic identification cap.

The above description was prepared from an actual survey made of the premises under my supervision in Feb. 1984.

Joseph C. Roman Registered Surveyor No. S-6464

Joseph R Man

Approved - Mathematically

Hocking County Engineer's office
By 1714W\_Date 5-15-85

SEING A PART OF FRAC. LOT NO. 1 OF SEC. 31, PERRY TWP. IT-121 R-PAW, YILLAGE OF LANDELYTHE, MOCKING CO., OHIO NOTE CATED BEARINGS ARE BASED ON A PREVIOUS SURVEY AND ARE FUR THE DETERMINATION OF AVELES 26 86° 29' 53" W 1320.00 - SALE COE. OF CORP. NEW GOR. FRAC. LOT NO. 2 OF SEC. 31. LIMITS, VILLAGE PERRY TUP, T-124 OF LAURELYTHE R-AW DALE REDDLE FOREST PRODUCTS YOL. 190 96.389 YOL. 195, PG. 483 M. M 585°/8 33 V. KERR. SULA" OB AL'E 188-22 99.35 F. A. A. 5 XLA "51 45 E BARTON 110-49 100.58 149.65 58508507 0 TRACT A 4.7722 Acres (ST. OF YOL.)90, PG. 389, & VOL. 195, PG. 483) 200.03 X(85" 26" 17" W 2686°31')7"W O. ER. NOTESTONE 204-472 5114'58'OI'E 199.43 99.82 TRACT "B" 2.7269 ACRES (ST. OF VOL. 190, 96. 389, & VOL. 149.95 195. PG. 483) AL85° 26'05 W A57.66 X(86°31')7"W TRACT E 0.1719 Ac. EYELAKID 5 XL 4° 36 OR'E 190-702 120.01 (NA' 5A 28 E) 50.01) 385°22 21"E 16.00 ALA 38 55 E) 5 54 54 28"W (HEACT F: 0.0134 Ac.) 50,01 49.93 WOL 12, 5817 16.00 ME colz. SCALE ) "= 100 XLA 28'55'E 54°28 53" W O. 31 Ac. TEACT, 0 = 1/2 " IRON PEN WITH CAP YOL. 101, 56.115 90.05 90.01 (SET OR PREVIOUSE SET) 1 85 30 48 W = SEON PON (FO.) 16.00 = SEOU PSAE (FD.) = S.K. WASL (FD.) 585 30 48 E X X X = EXSTSNG FENCE 1.00 [] = STONE MONUMENT (FD.) TRACT C REFERENCES 10 0 8.4055 ACRES COUNTY TAX SLATS SURVEYS OF REGULD (PT. OF VOL. 190, 96.389. 80 1880 PLAT RECOENS £ VOL. 195, PG. 483) 0 DEEDS (AS NOTED) N 3 Approved - Mathematically Hocking County Engineer's office By Pr FN Date 2-28-90 \* Revised 875-91, 1-6-92 R-JH TPACES D # E, + F
CONDITIONAL APPROVAL/TRANSFER NOT to ue used as separate building site or transferred as an indepe health Dept approval WATER ST. X(86°30'54' LAURENTILE BOARD OF EDUCATION VOL. 59, 96, US MICHAELP PLAT PREPARED FROM SURVEY MADE BERRY 9-6803 FEB. 13, 1990, BY: ONSO RECEISTERED SURVEYOR NO 6803 25V5050: 8-13-91

PERRY 31-BT (ZAURELYLLE)

### DESCRIPTION OF SURVEY FOR DALE RIDDLE FOREST PRODUCTS

TRACT "A"

Being a part of a tract of land last transferred in Vol. 190, Pg. 389, and Vol. 195.

Pg. 483, Hocking Deed Records, situated in the Village of Laurelville, part of Frac. Lot

No. 1 of Sec. 31, Perry Twp., T-12N, R-19W, Hocking Co., Ohio, and being more particularly described as follows:

Beginning, for reference, at an iron pin found on the NE corner of the corporation limits of said Village of Laurelville, said pin being referenced by a stone monument found on the NW corner of Frac. Lot No. 2 of Sec. 31 which bears N 86° 29' 53" W a distance of 1320.00 ft.;

Thence, with the east line of said Laurelville corporation limits, S 3° 30' 07" W a distance of 355.07 ft. to an iron pin set, said pin being the principal place of beginning for the tract herein described;

Thence, continuing with said east corporation line, S  $3^{\circ}$  28' 43" W a distance of 391.22 ft. to an iron pin set;

Thence, with a new line, N  $86^{\circ}$  31' 17" W a distance of 403.04 ft. to an iron pin found on the NE corner of an 0.46 acre tract described in Vol. 204, Pg. 472;

Thence, with the north line of said tract, N 85° 26' 17" W a distance of 200.03 ft. to an iron pin found on the east right-of-way line of Laurel St.;

Thence, with said right-of-way line N 4° 35' 11" E a distance of 200.16 ft. to an iron pin found on the SW corner of an 0.34 acre tract described in Vol. 110, Pg. 49;

Thence, with the south line of said tract, S 85° 18' 50" E a distance of 149.65 ft. to an iron pin found;

Thence N 4° 54' 45" E a distance of 100.58 ft. to an iron pipe found;

Thence, N 4° 03' 46" E a distance of 99.35 ft. to an iron pin found on the NE corner of an 0.34 acre tract described in Vol. 188, Pg. 22;

Thence, with a new line, S 85° 18' 33" E a distance of 446.11 ft. to the principal place of beginning, containing 4.7722 acres, more or less, and being subject to all valid easements.

Cited bearings are based on a previous survey and are for the determination of angles only.

All iron pins described as being set are 1/2" X 30" with an attached plastic identification cap.

The above description is the result of an actual survey made by Michael P. Berry, Ohio Registered Surveyor No. 6803, on February 13, 1990.

Approved - Mathematically
Hocking County Engineer's office
By Property Date 22840

Michael P. Berry

46808

### DESCRIPTION OF SURVEY FOR DALE RIDDLE FOREST PRODUCTS

TRACT "B"

Being a part of a tract of land last transferred in Vol. 190, Pg. 389, and Vol. 195, Pg. 483, Hocking Deed Records, situated in the Village of Laurelville, part of Frac. Lot No. 1 of Sec. 31, Perry Twp., T-12N, R-19W, Hocking Co., Ohio, and being more particularly described as follows:

Beginning, for reference, at an iron pin found on the NE corner of the corporation limits of said Village of Laurelville, said pin being referenced by a stone monument found on the NW corner of Frac. Lot No. 2 of Sec. 31 which bears N 86° 29' 53" W a distance of 1320.00 ft.;

Thence, with the east line of said Laurelville Corporation Limits the following two
(2) courses:

- 1) S  $3^{\circ}$  30' 07" W a distance of 355.07 ft. to an iron pin set;
- 2) S 3° 28' 43" W a distance of 391.22 ft. to an iron pin set, said pin being the principal place of beginning for the tract herein described;

Thence, continuing with said east corporation line, S  $3^{\circ}$  28' 43" W a distance of 228.88 ft. to an iron pin set;

Thence, with a new line, N 86° 31' 17" W a distance of 457.66 ft. to an iron pin found on the NE corner of an 0.41 acre tract described in Vol. 190, Pg. 702;

Thence, with the north line of said tract, N 85° 26' 05" W a distance of 149.95 ft. to an iron pin found on the east right-of-way line of Laurel St.;

Thence, with said right-of-way line, N 4° 36' 01" E a distance of 130.00 ft. to an iron pin found on the SW corner of an 0.46 acre tract described in Vol. 204, Pg. 472;

Thence with the south and east lines of said tract the following two (2) courses:

- 1) S  $85^{\circ}$  27' 02" E a distance of 199.43 ft. to an iron pin found;
- 2) N 4° 58' 01" E a distance of 99.82 ft. to an iron pin found;

Thence, with a new line, S 86° 31' 17" E a distance of 403.04 ft. to the principal place of beginning, containing 2.7269 acres, more or less, and being subject to all valid easements.

Cited bearings are based on a previous survey and are for the determination of angles only.

All iron pins described as being set are  $1/2" \times 30"$  with an attached plastic identification cap.

The above description is the result of an actual survey made by Michael P. Berry, Ohio Registered Surveyor No. 6803, on February 13, 1990.

Approved - Mathematically
Hocking County Engineer's off.
By PLFN Date 2-28-90

Michael P. Berry

TRACT "C"

Being a part of a tract of land last transferred in Vol. 190, Pg. 389, and Vol. 195, Pg. 483, Hocking Deed Records, situated in the Village of Laurelville, part of Frac. Lot No. 1 of Sec. 31, Perry Twp., T-12N, R-19W, Hocking Co., Ohio, and being more particularly described as follows:

Beginning, for reference, at an iron pin found on the NE corner of the corporation limits of said Village of Laurelville, said pin being referenced by a stone monument found on the NW corner of Frac. Lot No. 2 of Sec. 31 which bears N 86° 29' 53" W a distance of 1320.00 ft.;

Thence with the east line of said Laurelville Corporation Limits the following three (3) courses:

- 1) S  $3^{\circ}$  30' 07" W a distance of 355.07 ft. to an iron pin set;
- 2) S 3° 28' 43" W a distance of 391.22 ft. to an iron pin set;
- 3) S 3° 28' 43" W a distance of 228.88 ft. to an iron pin set, said pin being the principal place of beginning for the tract herein described;

Thence, continuing with said corporation line, S 3° 28' 43" W a distance of 808.95 ft. to an iron pipe found on the north line of the Laurelville Board of Education tract described in Vol. 59, Pg. 663;

Thence, with said north line and an extension thereof, N 86° 30' 54" W a distance of 458.33 ft. to an iron pipe found on the east right-of-way line of an existing 15.0 ft. alley;

Thence, with said rightof-way line, N 4° 34' 27" E a distance of 548.72 ft. to an iron pin found;

Thence S 85° 30' 48" E a distance of 1.00 ft. to a point;

Thence N 4° 28' 53" W a distance of 90.01 ft. to an iron pin set;

Thence N 4 54 28 E a distance of 50.01 ft. to an iron pin set:

Thence N 85° 22' 21" W a distance of 16.00 ft. to a P.K. nail found on the SE corner of a 0.41 acre tract described in Vol. 190, Pg. 702

Thence, with the east line of said tract, N  $4^{\circ}$  36' 09" E a distance of 120.01 ft. to an iron pin found;

Thence, with a new line, S 86° 31' 17" E a distance of 457.66 ft. to the principal place of beginning, containing 8.4055 acres, more or less, and being subject to all valid easements.

Cited bearings are based on a previous survey and are for the determination of angles only.

All iron pins described as being set are  $1/2"\ X\ 30"$  with an attached plastic identification cap.

The above description is the result of an actual survey made by Michael P. Berry, Ohio Registered Surveyor No. 6803, on February 13, 1990.

Approved - Mathematically
Hocking County Engineer's office
By Party Date 8-13-91

Fevisop: 1-6-92

Michael P. Berry

- 2 -

### DESCRIPTION OF 0.0331 ACRE TRACT

TRACT "D"

Being a part of a tract of land last transferred in Vol. 190, Pg. 389, and Vol. 195, Pg. 483, Hocking Deed Records, situated in the Village of Laurelville, part of Frac. Lot No. 1 of Sec. 31, Perry Twp., T-12N, R-19W, Hocking Co., Ohio, and being more particularly described as follows:

Beginning at a P.K. nail found on the NE corner of a 0.31 acre tract described in Vol. 101, Pg. 115;

Thence, with a new line, S  $85^{\circ}$  21' 40" E a distance of 16.000 ft. to an iron pin set;

Thence S 4° 28' 53" W a distance of 90.01 ft. to a point;

Thence N 85° 30' 48" W, passing an iron pin found at 1.00 ft., going a total distance of 16.00 ft. to an iron pin found on the SE corner of said 0.31 acre tract;

Thence, with the east line of said tract, N  $4^{\circ}$  28' 53" E a distance of 90.05 ft. to the place of beginning, containing 0.0331 acres, more or less, and being subject to all valid easements.

Cited bearings are based on a previous survey and are for the determination of angles only.

All iron pins described as being set are  $1/2"\ X\ 30"$  with an attached plastic identification cap.

The above description is the result of an actual survey made by Michael P. Berry, Ohio Registered Surveyor No. 6803, on February 13, 1990.

Approved - Mathematically \*Hocking County Engineer's office By Rule Date 9-13-9/

CONDITIONAL APPROVAL/TRANSFER-Not to be used as separate building site or transferred as an independent parcel in the future without Planning Commission and/or health Dept. approval.

Michael P. Berry

### DESCRIPTION OF 0.1719 ACRE TRACT

TRACT "E"

Being a part of a tract of land last transferred in Vol. 190, Pg. 389, and Vol. 195, Pg. 483, Hocking Deed Records, situated in the Village of Laurelville, part of Frac. Lot No. 1 of Sec. 31, Perry Twp., T-12N, R-19W, Hocking Co., Ohio, and being more particularly described as follows:

Beginning at a P.K. nail found on the NE corner of a 0.31 acre tract described in Vol. 101, Pg. 115;

Thence, with the north line of said tract, N 85° 21' 40" W a distance of 149.72 ft. to an iron pin found on the easterly right-of-way line of Laurel Street;

Thence, with said right-of-way line, N  $4^{\circ}$  38' 55" E a distance of 49.93 ft. to an iron pin found on the SW corner of a 0.41 acre tract described in Vol. 190, Pg. 702;

Thence, with the south line of said 0.41 acre tract, S  $85^{\circ}$  23' 31" E a distance of 149.94 ft. to a P.K. nail found;

Thence S  $4^{\circ}$  54' 28" W a distance of 50.01 ft. to the place of beginning, containing 0.1719 acres, more or less, and being subject to all valid easements.

Cited bearings are based on a previous survey and are for the determination of angles only.

All iron pins described as being set are  $1/2"\ X\ 30"$  with an attached plastic identification cap.

The above description is the result of an actual survey made by Michael P. Berry, Ohio Registered Surveyor No. 6803, on February 13, 1990.

CONDITIONAL APPROVAL/TRANSFER-Not to be used as separate building site or transferred as an independent parcel in the future without Planning Commission and/or health Dept. approval.

Michael P. Berry

### DESCRIPTION OF 0,0331 ACRE TRACT

TRACT "F"

Being a part of a tract of land last transferred in Vol. 190, Pg. 389, and Vol. 195, Pg. 483, Hocking Deed Records, situated in the Village of Laurelville, part of Frac. Lot No. 1 of Sec. 31, Perry Twp., T-12N, R-19W, Hocking Co., Ohio, and being more particularly described as follows:

Beginning at a P.K. nail found on the NE corner of a 0.31 acre tract described in Vol. 101, Pg. 115;

Thence N  $4^{\circ}$  54' 28" E a distance of 50.01 ft. to a P.K. nail found on the SE corner of a 0.41 acre tract described in Vol. 190, Pg. 702;

Thence, with a new line, S  $85^{\circ}$  22' 21" E a distance of 16.00 ft. to an iron pin set;

Thence S 4° 54' 28" W a distance of 50.01 ft. to an iron pin set;

Thence N  $85^{\circ}$  21' 40" W a distance of 16.00 ft. to the place of beginning, containing 0.0184 acre, more or less, and being subject to all valid easements.

Cited bearings are based on a previous survey and are for the determination of angles only.

All iron pins described as being set are 1/2" X 30" with at attached plastic identification cap.

The above description is the result of an actual survey made by Michael P. Berry, Ohio Registered Surveyor No. 6803, on February 13, 1990.

Approved - Mathematically
Hocking County Engineer's office
By Date 1-6-92

Michael P. Berry

110000

BETHE A PART OF THE NI/2 OF THE NIVIA OF SEC. 31, T-124, R-PAW, VILLAGE OF LAURELVILLE; AND PART OF THE E/2 OF THE NWILL OF SEC. 31, PERRY TUP. , T-124, R-19W, HOCKENG CO. , OASO MOTE : CORDO DEARDUS ARE CHOSO ON THE DEARDUS SYSTEM OF THE 2.7269 AC. TRACT DESCRIBED IN VOL. 214, PG. 176. 9. ES. REDDUE VOL. 24, 96,175 108.00° (SUD ENGE.S) SW COZ. O. 46 Ac., 2481°00 95 YOL. 204 56.472 B. ES. 23FE VOL. 24 36.176 5 15/00 585 27 02 E 199.45 586° 15 15 E 204.92 161° 06 33 € 44.39 TEAT 0.7407 Ac. (ST. OF VOL. 211, B. 176) 192.33 16.987 M · (SCALE 1"= 60) 0 = 98 200 sau(s) SE COR. 2.7219 Ac. WIDOCAP HEACT, VOL. 24 96.176 # = 1/2" EEON, PEN CADEV. SET) WIED CAP 0 = 27000 Paul (pa) REFERENCES: COUNTY TAX FLATS SURVEYS OF RECORD DATE 9-14-45 PENDING CARONINE DEEDS (AS NOTES) Village Apparel. See Deed PLAT DECPARED FROM SURVEY MADE MICHAEL F BERRY JULY 31, 1995, BY: S-66X33 EOSS, DIV SOVERED SUBJECTOR NO. LEOS

### DESCRIPTION OF SURVEY FOR LES RIFE

### TRACT "1"

Being a part of a tract of land last transferred in Vol. 214, Pg. 176, situated in the W 1/2 of the NW 1/4 of Sec. 31, Perry Twp., T-12N, R-19W, Village of Laurelville, Hocking Co., Ohio, and being more particularly described as follows:

Beginning at an iron pin previously set on the SE corner of the 2.7269 Ac. tract described in Vol. 214, Pg. 176;

Thence, with the south line of said tract, N 86 degrees 31' 17" W a distance of 192.33 ft. to an iron pin set;

Thence, with a new line, N 4 degrees 04' 30" E a distance of 132.98 FT. to an iron pin set;

Thence N 73 degrees 04' 20" E a distance of 203.73 ft. to a point on the

east corporation line of the Village of Laurelville;

Thence, with said corporation line, S 3 degrees 28' 43" W a distance of 204.01 ft. to the place of beginning, containing 0.7407 acre, more or less, and being subject to all valid easements.

All iron pins described as being set are 5/8" X 30" with an attached

plastic identification cap.

All iron pins described as being previously set are 1/2" X 30" with an attached plastic identification cap.

Cited bearings are based on the bearing system of the 2.7269 Ac. tract

described in Vol. 214, Pg. 176.

The above description is the result of an actual survey made by Michael P. Berry, Ohio Registered Surveyor No. 6803, on July 31, 1995.

> Approved Mathematically Hocking County Engineer's office

AW Date 1-18-95 pending Laurelville Village

### DESCRIPTION OF SURVEY FOR LES RIFE

### TRACT "2"

Being a part of a tract of land last transferred in Vol. 190, Pg. 389, and Vol. 195, Pg. 483, Hocking Co. Deed Records, situated in the E 1/2 of the NW 1/4 of Sec. 31, Perry Twp., T-12N, R-19W, Hocking Co., Ohio, and being more particularly described as follows:

Beginning at an\_iron pin previously set on the SE corner of the 2.7269

Ac. tract described in Vol. 214, Pg. 176;

Thence, with the east corporation line of the Village of Laurelville, N 3 degrees 28' 43" E a distance of 204.01 ft. to a point;

Thence, with a new line, N 73 degrees 04' 20" E a distance of 108.94

ft. to an iron pin set;

Thence S 3 degrees 28' 43" W a distance of 242.00 ft. to an iron pin set; Thence, N 86 degrees 31' 17" W a distance of 102.11 ft. to the place of beginning, containing 0.5227 acre, more or less, and being subject to all valid easements.

All iron pins described as being set are 5/8" X 30" with an attached plastic identification cap.

All iron pins described as being previously set are  $1/2"\ X\ 30"$  with an attached plastic identification cap.

Cited bearings are based on the bearing system of the 2.7269 Ac. tract

described in Vol. 214, Pg. 176,.

The above description is the result of an actual survey made by Michael P. Berry, Ohio Registered Surveyor No. 6803, on July 31, 1995.

> Approved Mathematically Hocking County Engineer's office

ending Village O+ Laurelville 1AW -18-95

Michael P. Berry

#6/803

### DESCRIPTION OF 30.0 FT. WIDE EASEMENT

Being a non-exclusive 30.00 ft. wide easement for the purpose of ingress & egress across the 2.7269 Ac. tract described in Vol. 214, Pg. 176, and across part of a tract described in Vol. 195, Pg. 483, situated in Sec. 31 of Perry Twp., T-12N, R-19W, Hocking Co., Ohio. The centerline of said easement is described as follows:

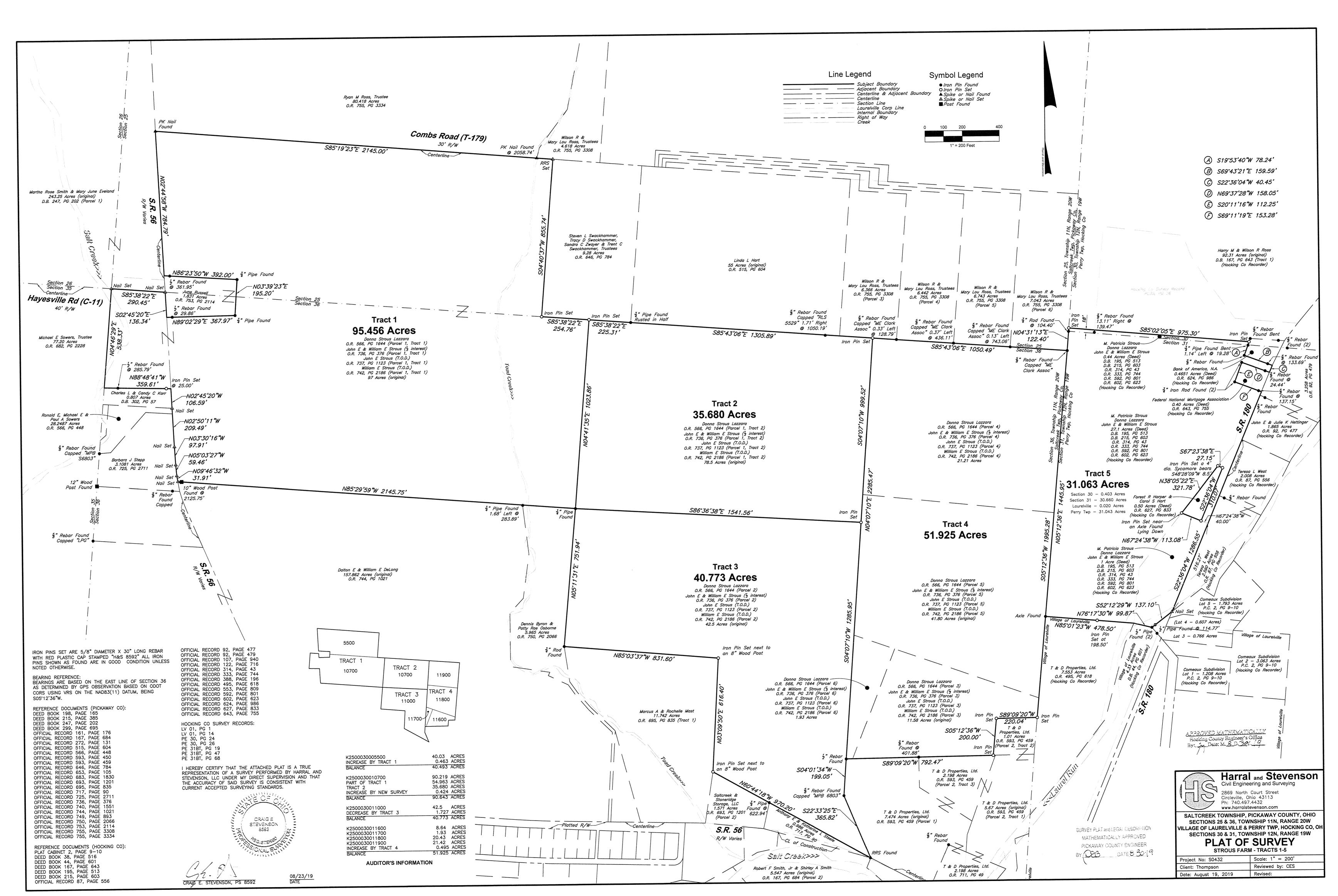
Beginning atma point on the east right-of-way of Laurel St. of the village of Laurelville, said point being referenced by an iron pin found on the SW corner of the 0.46 Ac. tract described in Vol. 204, Pg. 472, which bears N 4 degrees 36' 01" E a distance of 15.00 ft.;

Thence with said easement centerline the following seven: (7) courses:

- 1) S 85 degrees 27' 02" E a distance of 199.45 ft. to a point;
- 2) S 86 degrees 15' 15" E a distance of 204.92 ft. to a point;
  3) N 81 degrees 06' 33" E a distance of 44.39 ft. to a point;
  4) N 69 degrees 23' 15" E a distance of 70.99 ft. to a point;

- 5) N 74 degrees 42' 09" E a distance of 75.53 ft. to a point;
- 6) N 81 degrees 00' 55" E a distance of 73.58 ft. to a point;
- 7) N 85 degrees 24' 23" E a distance of 52.10 ft. to a point of termination.

The above description is the result of an actual survey made by Michael P. Berry, Ohio Registered Surveyor No. 6803, on July 31, 1995.



### Legal Description Village of Laurelville & Perry Township, Hocking County, Ohio Sections 30 & 31, Township 12N, Range 19W Tract 5 – 31.063 Acres

Situated in the Village of Laurelville and the Township of Perry, County of Hocking, and State of Ohio and in the Congress Lands East of the Scioto River Sections 30 & 31, Township 12N, Range 19W being more particularly bounded and described as follows:

Being all of the remainder of a 27.1 acre tract, all of the remainder of a 1 acre tract and all of the remainder of a 0.44 acre tract described in Deed Book 195, Page 513, Deed Book 215, Page 603, Official Record 314, Page 43, Official Record 333, Page 744, Official Record 592, Page 801, and Official Record 602, Page 623, in the Hocking County Recorder's Office;

Beginning at a 5/8" Rebar Found Capped "ME Clark Assoc" at the north east corner of Section 36, Saltcreek Township, Pickaway County, also being on the line between Township 11N Range 20W and Township 12N, Range 19W and the line between Saltcreek Township, Pickaway County and Perry Township, Hocking County, being the **TRUE POINT OF BEGINNING**;

Thence with said Section, Township and Range Line, and with said Municipal Township and County Line, partly with the west line of said 27.1 acre tract and partly with the west line of said 0.44 acre tract N04°31′13″E (passing a ¾″ Rod Found at 104.40 feet) 122.40 feet to an Iron Pin Set at the north west corner of said 0.44 acre tract;

Thence with the north line of said 0.44 acre tract, being 18 feet distant and parallel to the north line of Section 31, S85°02'05"E (passing a 5/8" Rebar Found 13.11 feet Right at 139.47 feet) 975.30 feet to an Iron Pin Set in the west line of a 0.4651 acre tract described in Official Record 624, Page 986;

Thence with the west line of said 0.4651 acre tract S19°53'40"W 78.24 feet to a 5/8" Rebar Found at the south west corner of said 0.4651 acre tract;

Thence with the south line of said 0.4651 acre tract S69°43'21"E (passing a 5/8" Rebar Found at 133.69 feet) 159.59 feet to a point at the south east corner of said 0.4651 acre tract, also being in the centerline of State Route 180;

Thence with the centerline of State Route 180 S22°36'04"W 40.45 feet to a point at the north east corner of a 0.40 acre tract described in Official Record 643, Page 755;

Thence with the north line of said 0.40 acre tract N69°37'28"W (passing a 5/8" Rebar Found at 24.44 feet) 158.05 feet to a 3/4" Iron Rod Found at the north west corner of said 0.40 acre tract;

Thence with the west line of said 0.40 acre tract S20°11'16"W 112.25 feet to a ¾" Iron Rod Found at the south west corner of said 0.40 acre tract:

Thence with the south line off said 0.40 acre tract S69°11'19"E (passing a 5/8" Rebar Found at 137.15 feet) 153.28 feet to a point in the centerline of State Route 180;

Thence with the centerline of State Route 180 S22°36'04"W 1286.55 feet to a PK Nail Set where the centerline of State Route 180 intersects the south line of said 1 acre tract;

Thence with the south line of said 1 acre tract S52°12'29"W (passing a ½" Pipe Found on the north corporation line of the Village of Laurelville at 114.77 feet) 137.10 feet to a ½" Pipe Found at a corner to said 1 acre tract;

Thence continuing with the south line of said 1 acre tract N76°17'30"W 99.87 feet to a point in Laurel Run at the south west corner of said 1 acre tract, also being the south east corner of said 27.1 acre tract and said corporation line;

Thence with the south line of said 27.1 acre tract, said corporation line and the north line of a 7.553 acre tract described in Official Record 495, Page 618 N85°01'23"W (passing an Iron Pin Set at 198.50 feet) 478.50 feet to an Axle Found at the south west corner of said 27.1 acre tract, and the northwest corner of said corporation line, also being the north west corner of said 7.553 acre tract;

Thence with said Section, Township and Range Line, and with said Municipal Township and County Line, and with the west line of said 27.1 acre tract and leaving the north line of said corporation N05°12'36"E 1445.95 feet to the **TRUE POINT OF BEGINNING**;

Containing 31.063 acres, more or less;

Excepting the following tract of land:

Being all of a 0.50 acre tract described in Official Record 627, Page 833 in the Hocking County Recorder's Office;

Beginning for reference at a 5/8" Rebar Found Capped "ME Clark Assoc" at the north east corner of Section 36, Saltcreek Township, Pickaway County, also being on the line between Township 11N Range 20W and Township 12N, Range 19W and the line between Saltcreek Township, Pickaway County and Perry Township, Hocking County;

Thence with said Section, Township and Range Line, and with said Municipal Township and County Line, and with the west line of said 27.1 acre tract S05°12'36"W 1445.95 feet to an Axle Found at the south west corner of said 27.1 acre tract, also being the north west corner of said 7.553 acre tract and on the northwest corner of the incorporated Village of Laurelville;

Thence with the south line of said 27.1 acre tract and the north line of said 7.553 acre tract S85°01'23"E (passing and Iron Pin Set at 280.00 feet) 478.50 feet to a point in Laurel Run at the south west corner of said 1 acre tract, also being the south east corner of said 27.1 acre tract;

Thence with the south line of said 1 acre tract and leaving said corporation line S76°17'30"E 99.87 feet to a ½" Pipe Found at a corner to said 1 acre tract;

Thence continuing with the south line of said 1 acre tract and crossing said corporation line N52°12'29"E (passing a ½" Pipe Found at 22.33 feet) 137.10 feet to a PK Nail Set where the centerline of State Route 180 intersects the south line of said 1 acre tract;

Thence with the centerline of State Route 180 N22°36'04"E 516.27 feet to a point;

Thence on a line through said 1 acre tract N67°24'38"W 40.00 feet to an Iron Pin Set at the south east corner of said 0.50 acre tract, being the **TRUE POINT OF BEGINNING**;

Thence with the south line of said 0.50 acre tract N67°24'38"W 113.08 feet to an Iron Pin Set near an Axle Found Lying Down at the south west corner of said 0.50 acre tract;

Thence with the west line of said 0.50 acre tract N38°05'22"E 321.78 feet to an Iron Pin Set at the north west corner of said 0.50 acre tract (from which a 4 foot diameter Sycamore tree bears S48°28'09"W 8.50 feet);

Thence with the north line of said 0.50 acre tract S67°23'38"E 27.15 feet to an Iron Pin Set at the north east corner of said 0.50 acre tract;

Thence with the east line of said 0.50 acre tract being 40.00 feet distant from and parallel to the centerline of State Route 180 S22°36'04"W 310.07 feet to the TRUE POINT OF BEGINNING;

Exception contains 0.499 acres, more or less;

Containing in total after exception 31.063 acres, 0.403 acres being in Section 30 and 30.660 acres in Section 31, 0.020 acres being in the Village of Laurelville and 31.043 acres in the Township of Perry.

Subject to all existing rights-of-way and easements of record.

Bearings are based on the east line of Section 36 as determined by GPS observation based on ODOT CORS using VRS on the NAD83(11) datum, being S05°12'36"W.

Iron Pins Set are 5/8" diameter x 30" long rebar with red plastic cap stamped "H&S 8592"

I, Craig E. Stevenson P.S. 8592, hereby certify that the foregoing legal description is a true representation of the conditions as they existed on August 22, 2019 and that the accuracy of same is consistent with accepted surveying standards.

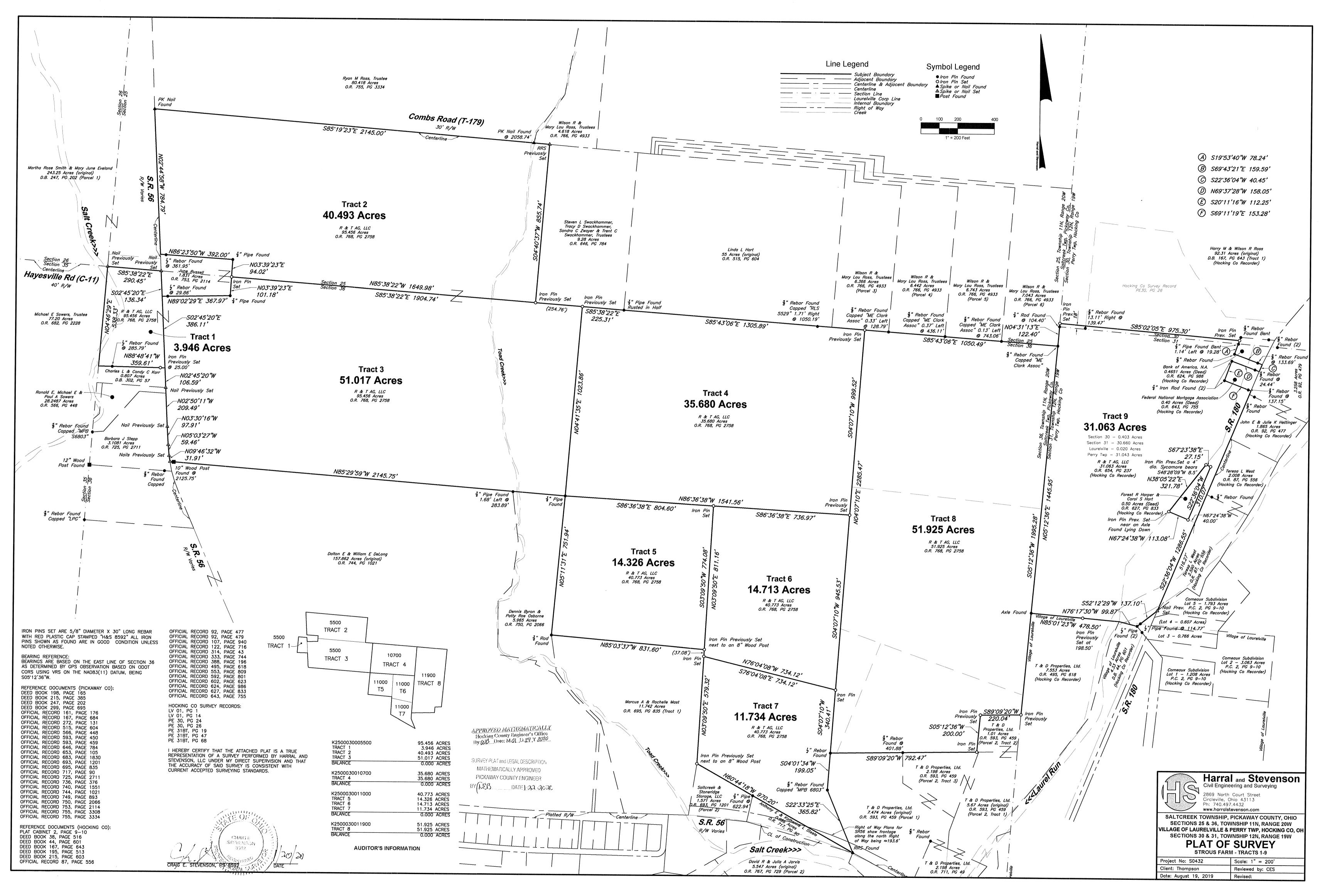
CRAIG E FEVENSON 8592

Craig E. Stevenson P.S. 8592

Hooking County Hagineer's Offices

Harral and Stevenson

Data



### Legal Description Village of Laurelville & Perry Township, Hocking County, Ohio Sections 30 & 31, Township 12N, Range 19W Tract 9 – 31.063 Acres

Situated in the Village of Laurelville and the Township of Perry, County of Hocking, and State of Ohio and in the Congress Lands East of the Scioto River Sections 30 & 31, Township 12N, Range 19W being more particularly bounded and described as follows:

Being all of a 31.063 acre tract described in Official Record 654, Page 237, in the Hocking County Recorder's Office;

Beginning at a 5/8" Rebar Found Capped "ME Clark Assoc" at the north east corner of Section 36, Saltcreek Township, Pickaway County, also being on the line between Township 11N Range 20W and Township 12N, Range 19W and the line between Saltcreek Township, Pickaway County and Perry Township, Hocking County, being the **TRUE POINT OF BEGINNING**;

Thence with said Section, Township and Range Line, and with said Municipal Township and County Line and with the west line of said 31.063 acre tract N04°31'13"E (passing a ¾" Rod Found at 104.40 feet) 122.40 feet to an Iron Pin Previously Set at the north west corner of said 31.063 acre tract;

Thence with the north line of said 31.63 acre tract, being 18 feet distant and parallel to the north line of Section 31, S85°02'05"E (passing a 5/8" Rebar Found 13.11 feet Right at 139.47 feet) 975.30 feet to an Iron Pin Previously Set in the west line of a 0.4651 acre tract described in Official Record 624, Page 986;

Thence with the west line of said 0.4651 acre tract S19°53'40"W 78.24 feet to a 5/8" Rebar Found at the south west corner of said 0.4651 acre tract;

Thence with the south line of said 0.4651 acre tract S69°43'21"E (passing a 5/8" Rebar Found at 133.69 feet) 159.59 feet to a point at the south east corner of said 0.4651 acre tract, also being in the centerline of State Route 180;

Thence with the centerline of State Route 180 S22°36'04"W 40.45 feet to a point at the north east corner of a 0.40 acre tract described in Official Record 643, Page 755;

Thence with the north line of said 0.40 acre tract N69°37'28"W (passing a 5/8" Rebar Found at 24.44 feet) 158.05 feet to a ¾" Iron Rod Found at the north west corner of said 0.40 acre tract;

Thence with the west line of said 0.40 acre tract S20°11'16"W 112.25 feet to a ¾" Iron Rod Found at the south west corner of said 0.40 acre tract;

Thence with the south line off said 0.40 acre tract S69°11'19"E (passing a 5/8" Rebar Found at 137.15 feet) 153.28 feet to a point in the centerline of State Route 180;

Thence with the centerline of State Route 180 S22°36'04"W 1286.55 feet to a PK Nail Previously Set at the south east corner of said 31.063 acre tract;

Thence with the south line of said 31.063 acre tract S52°12'29"W (passing a ½" Pipe Found on the north corporation line of the Village of Laurelville at 114.77 feet) 137.10 feet to a ½" Pipe Found at a corner to said 31.063 acre tract;

Thence continuing with the south line of said 31.063 acre tract N76°17'30"W 99.87 feet to a point in Laurel Run;

Thence continuing with the south line of said 31.063 acre tract, said corporation line and the north line of a 7.553 acre tract described in Official Record 495, Page 618 N85°01'23"W (passing an Iron Pin Previously Set at 198.50 feet) 478.50 feet to an Axle Found at the south west corner of said 31.063 acre tract, and the northwest corner of said corporation line, also being the north west corner of said 7.553 acre tract;

Thence with said Section, Township and Range Line, and with said Municipal Township and County Line, and with the west line of said 31.063 acre tract and leaving the north line of said corporation N05°12'36"E 1445.95 feet to the **TRUE POINT OF BEGINNING**;

Containing 31.063 acres, more or less;

Excepting the following tract of land:

Being all of a 0.50 acre tract described in Official Record 627, Page 833 in the Hocking County Recorder's Office;

Beginning for reference at a 5/8" Rebar Found Capped "ME Clark Assoc" at the north east corner of Section 36, Saltcreek Township, Pickaway County, also being on the line between Township 11N Range 20W and Township 12N, Range 19W and the line between Saltcreek Township, Pickaway County and Perry Township, Hocking County;

Thence with said Section, Township and Range Line, and with said Municipal Township and County Line, and with the west line of said 31.063 acre tract S05°12'36"W 1445.95 feet to an Axle Found at the south west corner of said 27.1 acre tract, also being the north west corner of said 7.553 acre tract and on the northwest corner of the incorporated Village of Laurelville;

Thence with the south line of said 31.063 acre tract and the north line of said 7.553 acre tract S85°01'23"E (passing and Iron Pin Previously Set at 280.00 feet) 478.50 feet to a point in Laurel Run;

Thence continuing with the south line of said 31.063 acre tract and leaving said corporation line S76°17'30"E 99.87 feet to a ½" Pipe Found;

Thence with the south line of said 31.063 acre tract and crossing said corporation line N52°12'29"E (passing a ½" Pipe Found at 22.33 feet) 137.10 feet to a PK Nail Previously Set at the south east corner of said 31.063 acre tract, also being in the centerline of State Route 180;

Thence with the centerline of State Route 180 N22°36'04"E 516.27 feet to a point;

Thence on a line through said 31.063 acre tract N67°24'38"W 40.00 feet to an Iron Pin Previously Set at the south east corner of said 0.50 acre tract, being the **TRUE POINT OF BEGINNING**;

Thence with the south line of said 0.50 acre tract N67°24'38"W 113.08 feet to an Iron Pin Previously Set near an Axle Found Lying Down at the south west corner of said 0.50 acre tract;

Thence with the west line of said 0.50 acre tract N38°05'22"E 321.78 feet to an Iron Pin Previously Set at the north west corner of said 0.50 acre tract (from which a 4 foot diameter Sycamore tree bears S48°28'09"W 8.50 feet);

Thence with the north line of said 0.50 acre tract S67°23'38"E 27.15 feet to an Iron Pin Previously Set at the north east corner of said 0.50 acre tract;

Thence with the east line of said 0.50 acre tract being 40.00 feet distant from and parallel to the centerline of State Route 180 S22°36'04"W 310.07 feet to the **TRUE POINT OF BEGINNING**:

Exception contains 0.499 acres, more or less;

Containing in total after exception 31.063 acres, 0.403 acres being in Section 30 and 30.660 acres in Section 31, 0.020 acres being in the Village of Laurelville and 31.043 acres in the Township of Perry.

Subject to all existing rights-of-way and easements of record.

Bearings are based on the east line of Section 36 as determined by GPS observation based on ODOT CORS using VRS on the NAD83(11) datum, being S05°12'36"W.

Iron Pins Set are 5/8" diameter x 30" long rebar with red plastic cap stamped "H&S 8592"

CRAIG 5

I, Craig E. Stevenson P.S. 8592, hereby certify that the foregoing legal description is a true representation of the conditions as they existed on August 22, 2019 and that the accuracy of same is consistent with accepted surveying standards.

Craig E. Stevenson P.S. 8592

Harral and Stevenson

Date

SURVEY PLAT and LEGAL DESCRIPTION
MATHEMATICALLY APPROVED
PICKAWAY COUNTY ENGINEER

BY (DEB DATE 1.22.2020

APPROVED MATHEMATICALLY
Hocking County Engineer's Office
By: WB Date: M.Ol D.24 Y 2020