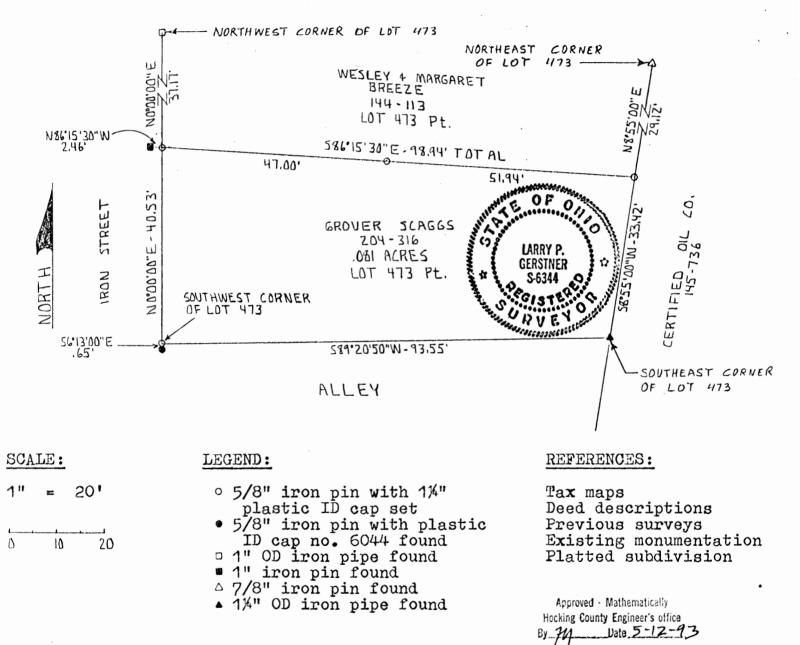
LOGAN CITY LOTA 473Pts

Situated in the City of Logan, Falls Township, Hocking County, Ohio; being part of Lot 473 of the Churchill, Little and Bishop's Addition to the City of Logan as recorded in Village Plat Book 1, Page 55, Hocking County Recorder's Office; and being part of Section 11, Township 14, Range 17.



REFERENCE BEARING:

The West line of Lot 473 of the City of Logan as North O degrees OO minutes OO seconds East.

I hereby/certify that an actual survey was made under my supervision of the premises shown hereon on the 7th day of May, 1993 and that the plat is a correct representation of the premises as described by said survey.

Registered Surveyor No. 6344

Survey by:

Larry P. Gerstner - Engineering and Surveying 119 West Main St., Logan, Ohio 43138 385-4260

SURVEY DESCRIPTION OF .081 ACRE TRACT FOR GROVER SKAGGS

Situated in the City of Logan, Falls Township, Hocking County, Ohio; being part of Lot 473 of the Churchill, Little and Bishop's Addition to the City of Logan as recorded in Village Plat Book 1, Page 55, Hocking County Recorder's Office; being part of Section 11, Township 14, Range 17; and being more particularly described as follows:

Beginning at a 5/8" iron pin set at the Southwest corner of said Lot 473, from which a 5/8" iron pin with plastic ID cap no. 6044 found bears South 6 degrees 13 minutes 00 seconds East at a distance of .65 feet;

thence with the West line of said Lot 473 North 0 degrees 5/8" 00 minutes 00 seconds East a distance of 40.53 feet to a iron pin set, from which a 1" OD iron pipe found atthe Northwest corner of said Lot 473 bears North 0 degrees 00 minutes 00 seconds East at a distance of 37.17 feet and a 1" 30 iron pin found bears North 86 degrees 15 minutes seconds West at a distance of 2.46 feet:

thence leaving the West line of said Lot 473 South 86 degrees 15 minutes 30 seconds East a distance of 98.94 feet to a 5/8" iron pin set on the East line of said Lot 473, passing a 5/8" iron pin set at a distance of 47.00 feet and from which a 7/8" iron pin found at the Northeast corner of said 473 Lot bears North 8 degrees 55 minutes 00 seconds East at distance a of 29.12 feet;

thence with the East line of said Lot 473 South 8 degrees 55 minutes 00 seconds West a distance of 33.42 feet to a 1-1/4" OD iron pipe found at the Southeast corner of said Lot 473;

thence with the South line of said Lot 473 South 89 degrees 20 minutes 50 seconds West a distance of 93.55 feet to the point of beginning containing .081 acres more or less, subject to any public or private easements of record.

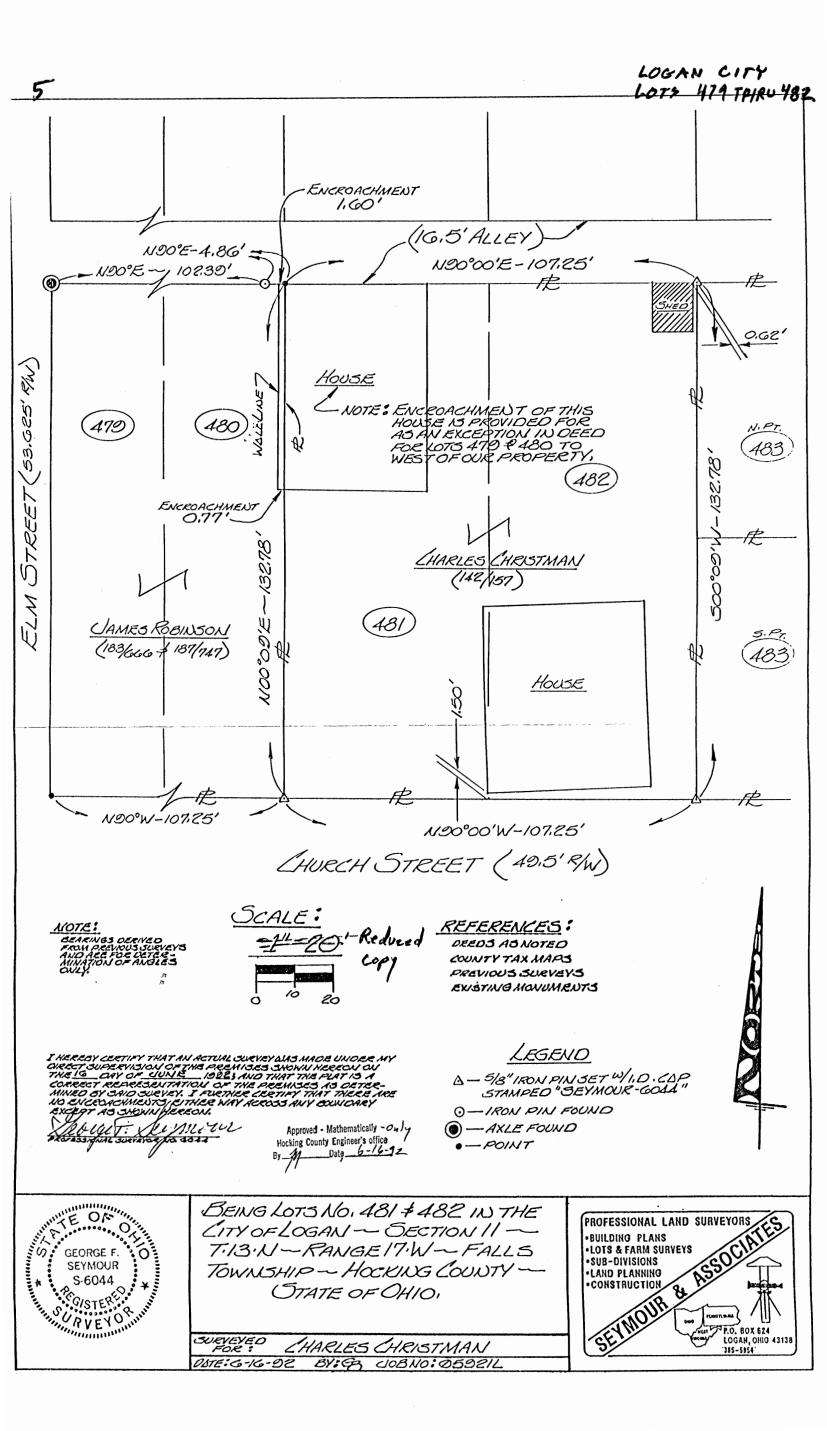
The above .081 acre survey is intended to describe the South half of Lot 473 of the City of Logan as deeded to Grover Skaggs, deed reference Volume 204, Page 316, Hocking County Recorder's Office. This survey was based upon information obtained from tax maps, deed descriptions, previous surveys, existing monumentation, and a platted subdivision. The reference bearing for this survey is the West line of Lot 473 of the City of Logan as North 0 degrees 00 minutes 00 seconds East. All iron pins set by this survey are capped by a 1-1/4" plastic identification cap. The above described property was surveyed by Larry P. Gerstner, Ohio Registered Surveyor No. 6344, on May 7, 1993.

Royther Correspondences Approved - Mathematically Hocking County Engineer's office 5-12-93 () LARRY P. GERSTNFR

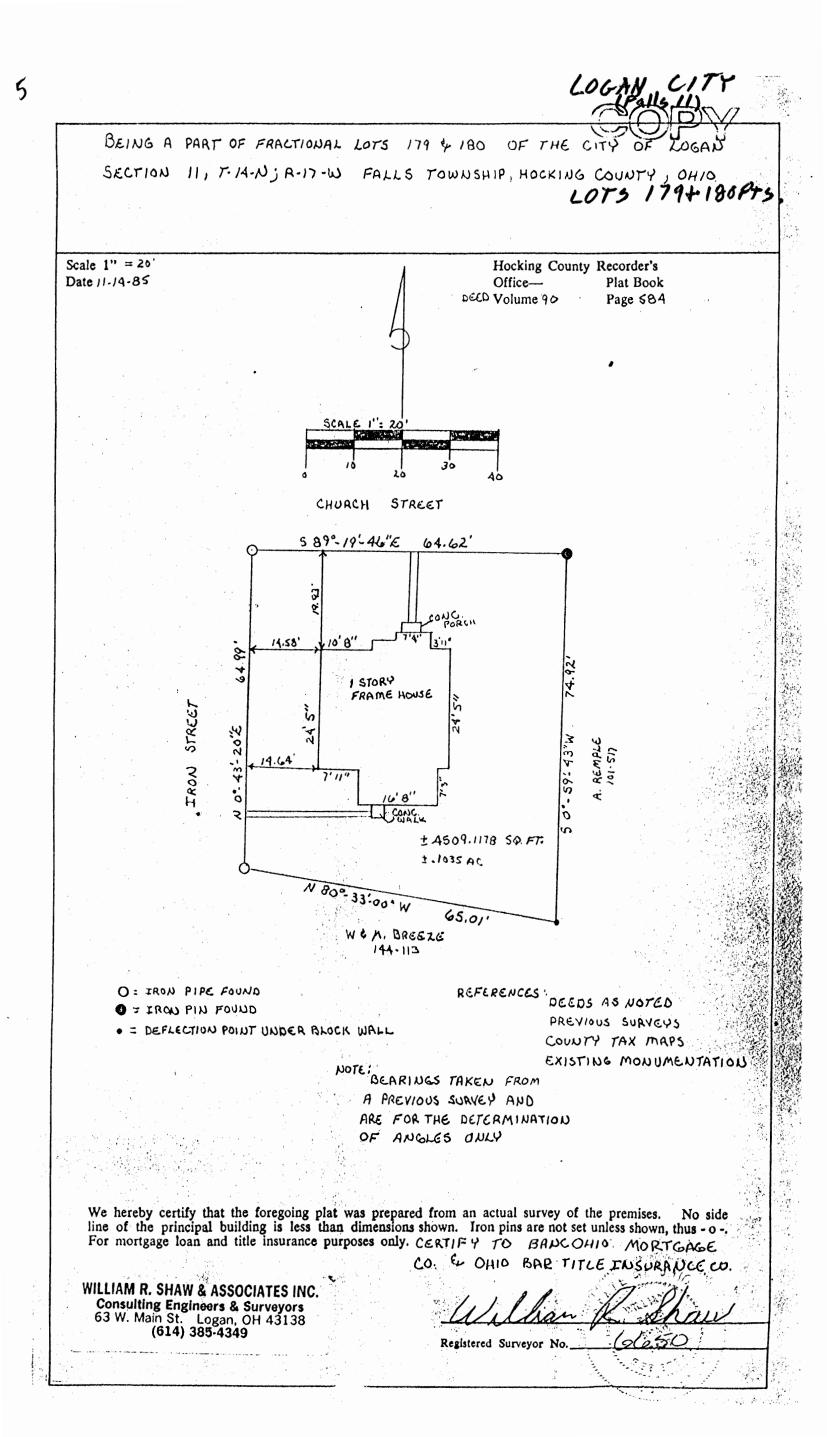
Survey by:


Larry P. Gerstner - Engineering and Surveying

Falls 11 L.C. Third St 190.09 North. alty header 5 Sof 1.P. 5641.P. 102.2 480 419 5° from NECor 480 Sst I. Pirn. Johlak Church. 480 419 Found original Stans 20" Sugar Tru No orerplus 2 5342 Stales 1230 I.P. Donated, Juno 1982, by ALDETT W. SEADRICHT, P.E. COUNTY ENGINEER 1949 - 1 8'Sugar Skatch Showing location Iron Pins Be Stake Lots 479-480 - Churchie ElmSt Lor Miss Josephine Stutz stound original stons Joly 19:45 Hunter Ste aw Laly



. م -21 2--. Overpluss Divided Equally Filley G & West J E. Pin Szenkie strom Cor. (xordes) to a con 34 3 36 Stare S 3 (vaca) 06 000 Par Hunter St-G Annes Draw Yol 14 63-67 Donated, のべき 500 CINEER 1949 June 1982, by ABRICHT, P.E., £ びいい 201 R 97 0 123 5 Schoo CHOOL 45616 Jox 3 ?





PLAT OF .167 ACRE TRACT FOR JIMMIE BARNES (Falls 11, Lot 410 PA.) 5 Situated in Falls Township, Hocking County, Ohio; being 55 feet off of the East side of Lot 410 of the C.W. James Addition to the City of Logan as re-corded in Village Plat Book 1, Page 46, Hocking County Recorder's Office; being part of Section 11, Township 14, Range 17. L. JACKSON HENNIGER 191-122 N 90°00'00"E - 55.00' LOT 410 PT. SCALE: 1" 201 10 20 • • 6 - 3 <u>5</u> 26-061 LEGEND: JIMMIE X • 5/8" iron pin with 1-1/4" THERESA BARNES ģ plastic ID cap set Ó LOT 410 PT. N m TOSEPH AND LEMMA MARINKO **REFERENCES:** 5 132 .167 ACRES 16. ł Tax maps Deed descriptions Ш ۱ Previous surveys 0°00'00'E 00,00 .00 ALLEY Existing monumentation Platted subdivision REFERENCE BEARING: 2 เ Plat of the C.W. James Addition to the City of Logan. Approved - Mathematically Hecking County Engineer's office By 11 AW Date 7-15-8 S 90°00'00"W - 55.00'

THIRD STREET 40.26'

I hereby certify that an actual survey was made under my supervision of the premises shown hereon on the 14th day of July 1988 and that the plat is a correct representation of the premises as described by said survey.

Registored Surveyor No. 6344

Survey by:

Larry P. Gerstner - Engineering and Surveying 119 West Main St., Logan, Ohio 43138 385-4260

SURVEY DESCRIPTION OF .167 ACRE TRACT FOR JIMMIE BARNES

Situated in Falls Township, Hocking County, Ohio; being 55 feet off of the East side of Lot Number 410 of the C.W. James Addition to the City of Logan as recorded in Village Plat Book 1, Page 46, Hocking County Recorder's Office; being part of Section 11, Township 14, Range 17; and being more particularly described as follows:

Beginning at a 5/8" iron pin set at the Northeast corner of Lot 410 of the City of Logan; thence with the East line of said Lot 410 South 0 degrees 00 minutes 00 seconds East a distance of 132.00 feet to a 5/8" iron pin set at the Southeast corner of said Lot 410; thence with the South line of said Lot 410 South 90 degrees 00 minutes 00 seconds West a distance of 55.00 feet to a 5/8" iron pin set; thence North 0 degrees 00 minutes 00 seconds East a distance of 132.00 feet to a 5/8" iron pin set on the North line of said Lot 410; thence with the North line of said lot 410 North 90 degrees 00 minutes 00 seconds East a distance of 55.00 feet to the point of beginning containing .167 acres more or less, subject to any public and private easements of record.

The above .167 acre survey is intended to describe all of a partial Lot 410 as deeded to Jimmie and Theresa Barnes, deed reference Volume 185, Page 842, Hocking County Recorder's Office. This survey was based upon information obtained from tax maps, deed descriptions, previous surveys, existing monumentation, and a platted subdivision. The reference bearing for this survey is the plat of the C.W. James Addition to the City of Logan. All iron pins set by this survey are capped by a 1-1/4" plastic identification cap. The above described property was surveyed by Larry P. Gerstner, Ohio Registered Surveyor No. 6344, on July 13, 1988.

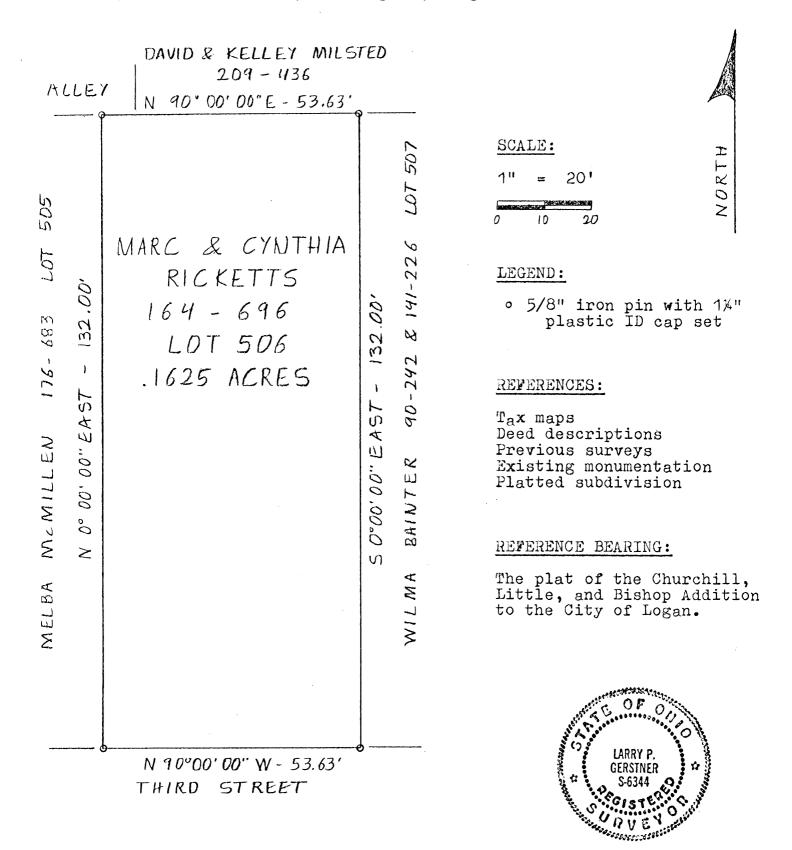


- Lang C. Verstrer

Survey by: Larry P. Gerstner - Engineering and Surveying 119 West Main Street, Logan, Ohio 43138 385-4260

LOGAN CITY

Situated in the City of Logan, Falls Township, Hocking County, Chio; being all of Lot 506 of the Churchill, Little, and Bishop Addition to the City of Logan as recorded in Village Plat Book 1, Page 55, Hocking County Recorder's Office; and being part of Section 11, Township 14, Range 17.



I hereby certify that an actual survey was made under my supervision of the premises shown hereon on the 5th day of February, 1990 and that the plat is a correct representation of the premises as described by said survey.

Approved - Mathematically Hocking County Engineer's off 5, FLFN 2-6-90

Regracered Sarveyor No. 0244

Survey by:

Larry P. Gerstner - Engineering and Surveying 119 West Main St., Logan, Ohio 43138 385-4260

SURVEY DESCRIPTION OF .1625 ACRE LOT 506

OF THE CITY OF LOGAN FOR MARC AND CYNTHIA RICKETTS

Situated in the City of Logan, Falls Township, Hocking County, Ohio; being all of Lot 506 of the Churchill, Little, and Bishop Addition to the City of Logan as recorded in Village Plat Book 1, Page 55, Hocking County Recorder's Office; being part of Section 11, Township 14, Range 17; and being more particularly described as follows:

Beginning at a 5/8" iron pin set at the Northwest corner of Lot 506;

thence with the North line of Lot 506 North 90 degrees 00 minutes 00 seconds East a distance of 53.63 feet to a 5/8" iron pin set at the Northeast corner of Lot 506;

thence with the East line of Lot 506 South 0 degrees 00 minutes 00 seconds East a distance of 132.00 feet to a 5/8" iron pin set at the Southeast corner of Lot 506;

thence with the South line of Lot 506 North 90 degrees 00 minutes 00 seconds West a distance of 53.63 feet to a 5/8" iron pin set at the Southwest corner of Lot 506;

thence with the West line of Lot 506 North 0 degrees 00 minutes 00 seconds East a distance of 132.00 feet to the point of beginning containing .1625 acres more or less, subject to any public and private easements of record.

The above .1625 acre survey is intended to describe all of Lot 506 as deeded to Marc and Cynthia Ricketts, deed reference Volume 164, Page 696, Hocking County Recorder's Office. This survey was based upon information obtained from tax maps, deed descriptions, previous surveys, existing monumentation, and a platted subdivision. The reference bearing for this survey is the plat of the Churchill, Little, and Bishop Addition to the City of Logan. All iron pins set by this survey are capped by a 1-1/4" plastic identification cap. The above described property was surveyed by Larry P. Gerstner, Ohio Registered Surveyor No. 6344, on February 5, 1990.



Lany P. Derter

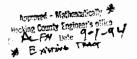
Approved - Mathematically Hocking County Engineer's effect Ey P-FN peter 2-640

Survey by: Larry P. Gerstner - Engineering and Surveying 119 West Main Street, Logan, Ohio 43138 385-4260

Jall Sec 16.5 ALLEY 53.63' ->+ 160.88' Lot No.484 SCALE |"= 30' Lot NO. 485 31.0 set I.P. 100.00' 8"Conc. Retaining Wall 60.88' 74.59' CONG. DRIVE Fençe 80 Lor $\boldsymbol{\Lambda}$ SURVEY OF THE WEST 100 FEET 27' -+ 2'CONC. WALK OF LOT NO. 180 IN THE CITY OF 2'CONO LOGAN, COUNTY OF HOCKING. CONC. WALK NS 2 story BRICK) STATE OF OHIO Frame TRON Res. *THIS SURVEY IS QUESTIONABLE 28.4 SEE PLATS + DEEDS SURVEYED 2-16-66 set I.P. 100.00' 5.80°55'E. by HAROLD D. WHALEY ATHENS, OHIO (ASPHALT) Hawlel D. Whaley CHURCH ST. REG. SURVEYOR 4986 0 Original On File 9

BEING A PART OF IN-LOT NO. 179 OF THE CITY OF LOGAN, FALLS TWA MOCKING CD., OHIO MODE LETES BEARINGS WERE ABBITCHED ASSIGNED AND ARE FOR THE DETERMENTED OF ANGLES ONLY. SOUTHWESTERLY COZ OF LOT NO.ABS OF THE CHURCHILL, LITLE É BISTOR ADD. TO THE CITY OF LOCAL J. ER. SARSNER VOL. 174, PG. 29 (SP(F) BEARS WEST (1527) -1(81° 14 45 W 0.27 Ft. Fton cote.))00.00 5 SB1" 14 ASE 74.57 3.8T < Ń W. LS. CROVES BLOCK VOL. 218, 96.375 GAZAGE R. ES. WEST VOL. 205, 96.375 RIW - 5(W 2(89°55 AL W 73.78 (scare 1=20) (1) = 1/2" 1000 Pari(5) W (2) CAP - CAURCH ST. -(CITY OF LOGAN · = stor Par (FD.) VOL. 82, P. 409) S/W REFERENCES GUNTY TAX PLATS SAUSS OFRENDS SLAT BE. 3 Po. 68

VSULACE PLAT 35.) TE.55 DEEDS (AS MOVES)



PLAT PREDARED FROM SURLEY MIADE AUGUAT 30 1994, BY:

Onto RAZIENCE SUBUROR NO. 6803



DESCRIPTION OF SURVEY FOR MR. DON ALLISON

Being the premises last transferred in Vol. 221, Pgs. 66 & 645, Hocking Co. Deed Records, situated in In-Lot No. 179 of the city of Logan, Falls Twp., Hocking Co., Ohio, and more particularly described as follows:

Beginning at an iron pin set on the north line of Lot. No. 179, said pin being referenced by the southwesterly corner of Lot. No. 485 of the Churchill, Little & Bishop Addition to the city of Logan which bears N 81 14' 45" W a distance of 100.00 ft.;

Thence, with said north line, S 81° 14' 45" E a distance of 74.57 ft. to an iron pin set;

Thence S 0 25' 31" W a distance of 43.70 ft. to an iron pin set;

Thence, with the north line of a tract transferred to the city of Logan in Vol. 82, Pg. 409, N 89 55' 46" W a distance of 73.78 ft. to an iron pin set on the east line of a tract described in Vol. 218, Pg. 375;

Thence, with said east line, N $0^{\circ}25'$ 31" E a distance of 54.96 ft. to the place of beginning, containing 0.0836 Acre, more or less, and being subject to all valid easements.

Cited bearings were arbitrarily assigned and are for the determination of angles only.

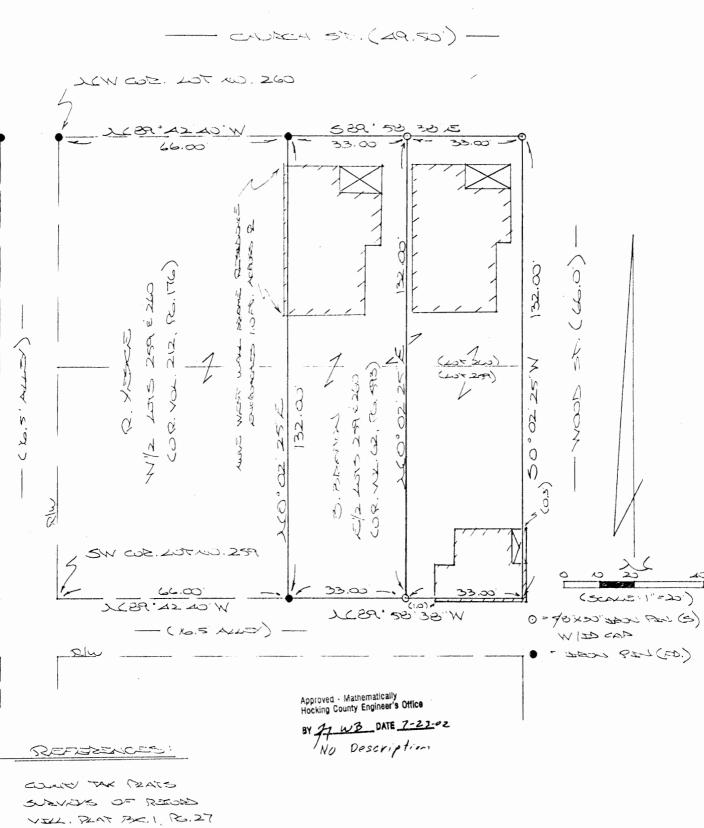
All iron pins described as being set are 1/2" X 30" with an attached plastic identification cap.

The above description is the result of an actual survey made by Michael P. Berry, Ohio Registered Surveyor No. 6803, on August 30, 1994.

Approved - Mathematically * Hocking County Engineer's offices By EPM Date 9-1-94 * Engiting TRACT

RAT SHOWER'S THE DEVERSION OF LOTS AND. 259 & 260 OF F. CASES ADDETIEN TO THE CET OF LOCAN, 97. OF SEE. M. FALLS TUP, T-LAN, R-17W, MORENES CO., ONDO

ENT SA CAA develoop kuissatures ester conserved destan : Igor Destermentation 70 mathematication 20



(aeron er) desed

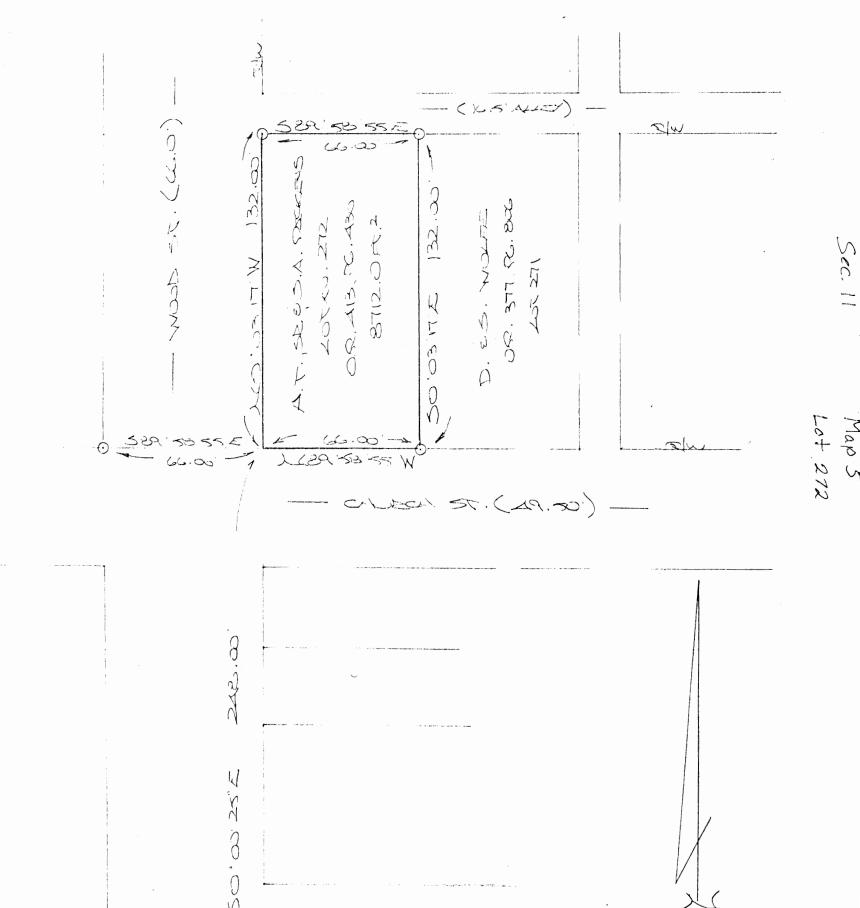
SAN YEAR HAR CAN YAR

JULY 20, 2002, BX: SAVEYOR KO, 6803 ader the arizo

LOGANCITY Falls 11 Lot 242 Pt. 5 E Alley ORT 50 K 45' Sett? here 136130 Pt lot 242 Carl Wahl Sot 1.P. Here la ! 1.W. & aluis Vile hi 40 Part lot 242 di Jet I.P. here Constant, June 1982, by ALEERT W. SEABRIGHT, P.E., P.C. COUNTY ENGINEER 1949 - 1964 Honter Si 4

SITUATED Sel SEC. M., PALLS TWA, T-ILLI, P-17W, HOCKENG CO. 0410, AND BEENG IM-LUT (W) 272 OF THE CITY DELDEN AS 5430 LOTS ARE CONSCIONARY MUNPEDED, SAM LOT FORMERLY LOT LOT LOT ALL SA OF THE F. CLES ADDREDD TO THE CUTTY OF LOTAL SAT PAR. 1. PC. 27(E28).

ON INA CHA LIMATON VILLENA ISON ENVILLED IN THE CALL AND STON



DEEDE (AS NOTED)

(SCALE: 1'=40)) 0 = 5/3° × 20 200 020 (3) 1/1/4" RADUE DO CAD STANDED ~ MPD 5-6803"

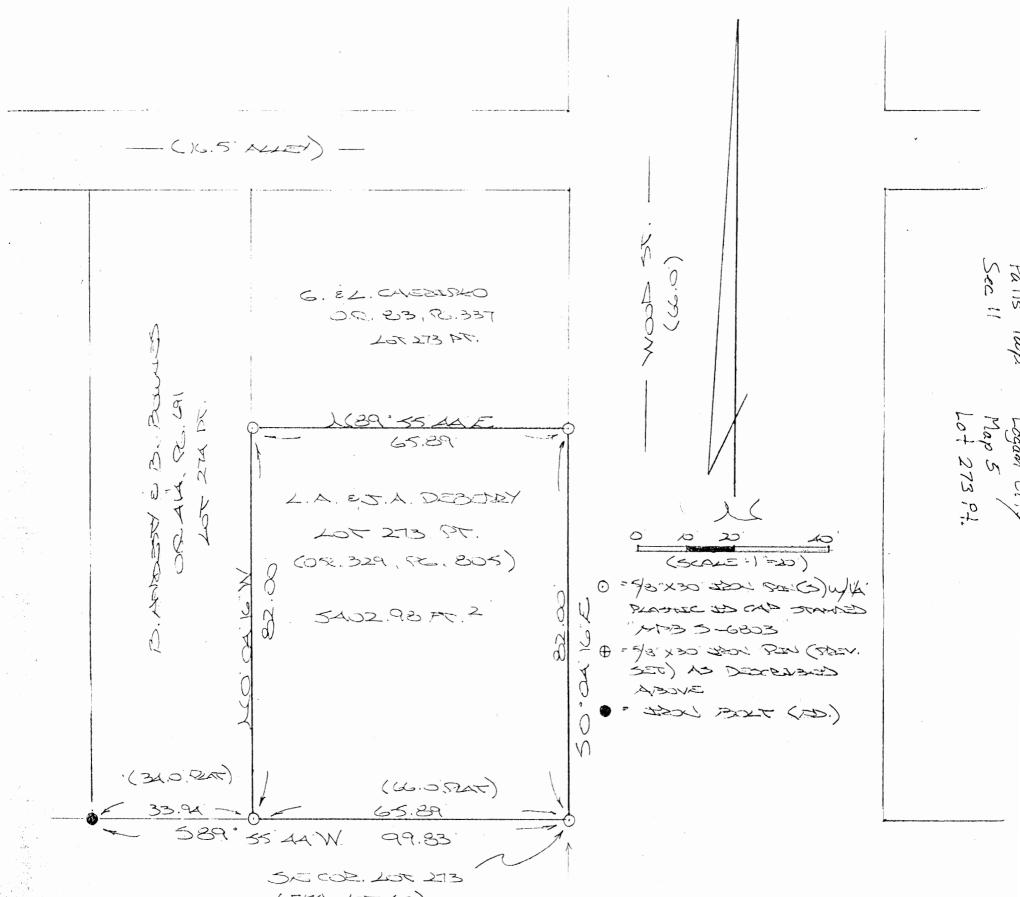
(. dar) hard word " 25 :

APPROVED MATHEMATICALLY Only Hocking County Engineer's Office By: WB Data: M.07 D.28 Y.2008 * No Description-*-

SLAT PREPARED POUL SURVEY MADE JULY 23, 2000, PSY: OHD REELEVED -> V=XJ ~10, 6803

STATED DU SEE M. DALLS TWY, T-IAN, R-ITW, ADORDE CO., OADO, AND BELIG PART OF LOT NO. 273 OF DE CITY OF LOCAN AS SADD LOTS ADE COMPENSATURELY MUMPADD, SADD LOT FORMEDRY LOON AS LOT AD. 60 OF THE F. CASE ADDITION TO THE OWN OF LOGAN (WILL PLAT PRE. 1, PG. 27 E28)

LORMANSSAD SH SA GA ARANSAA WUMAAA SAW MANIMAS GUD BOOM



(FRA LOT 60) 8 JECH ST. (A9.50) zin REFERENCES CONTY TAX SLATD SURVEYS OF RECOOD VILL BLAT BE. 1, 96.27 = 28 DETEN (AS NOVED) EVEN VENE PROPRIATE PROVER SI APPROVED MATHEMATICALLY Only 2000, B) Hocking County Engineer's Office By: WB Date: MO7D 28 Y. 2008 26,0 150 SEGREDED SUDANOS 0.6303 * No Description*

THIS PAGE LEFT BLANK INTENTIONALLY

LOGAN CITY Lor 472 Prese JUKVET LAI UT PROFESSIONAL LAND SURVEYORS 8. ASSOCIAT DIVISION OF LOT 412 OF THE F. SEYMOUR CHURCHILL, LITTLE AND BISHOPS S-6044 ADDITICH TO LOGAH, RECORDED IN VILLIAGE PLAT BOOK 1, PG. 55 CITY OF LOGAN, FALLS TWP. P.O. Box 624 DATE 30 W. Hunter St. (740) 385—4349 Logan, Ohio 43138 SECTION 11, TIYN, RITW, 830 7-16.01 C.T.J. HOCKING COUNTY, OHIO FOR: 10B #: BOB CECIC OSOIL BASIS OF BEAKING IS THE E. LINE OF IRONST, N. 11º ST'OT'E., AND IS TO BE USED FOR THE DETERMINATION OF ANGLES ONLY. Lor 473 REFERENCES: RECORD PLAT TAX PLAT PREVIOUS SURVEYS ALLEY 5.79°03'56"E. 16.5'R/W FRAME ONE STORY 91.31' 1,,= 20 NORTH 823.5 S FT 5 20.00 N.E.COR. 101 472 53.625 R/W 47.48, N. 110 51'07'E 4245.6 39.FT I Cui 84.40 , 20°. 1, 1, 20°. 5.81512.17"5 CERTIFICED Gu IRON SIRFET 145-73C LOT 472 FRAME Jider GARAGE 12 590,539FT 3. SHE 51.57 823.5 * Approved by the city FRAME $\tilde{\sim}$ 800 Service Director 6499.2 SP. FT 1 See deed OR 260-833 3-3-03 RALPH + ELLEN LEGEND DAVIS TRUST EES 02110 - 348 A - JA'X 30" I. PIN W. PLASTIC CAP STAMPED "SEYMOUR + ASSOC." SET N. 79003. 56"W. S.E.COR. O- I.P. W.X' FD. LOT 472 71.55 HUNTER STREET 66'R/W I HEREBY CERTIFY THAT THIS PLAT WAS PREPARED FROM AN ACTUAL FIELD SURVEY OF THE PREMISES IN LIMITS OF THE PARCEL TO BE CONVEYED. THIS CERTIFICATION WAS MADE BY ME ON THIS OL DAY OF OCTOBER, 2001. 000 Lagun Approved - Mathematically Hocking County Engineer's Office GEORGE 🗲 V SFYMOUR OHIO PROFESSIONAL SURVEYOR NO. 6044 5 7 WB DATE 10-3-01 ©2001 SEYMOUR & ASSOCIATES

EXHIBIT "A" 6499.2 SQUARE FEET

Being a part of the tract of land that is now or formerly in the name of Ralph and Ellen Davis, Trustees, as recorded in Official Record 110 at page 348, Hocking County Recorder's Office, said tract being a part of Lot 472 of the Churchill, Little and Bishop's Addition to Logan as recorded in Village Plat Book 1 at page 55, said tract being situated in the City of Logan, Falls Township, Section 11, T14N, R17W, Hocking County, State of Ohio, and being more particularly described as follows:

Beginning at an iron pin with an "X" cut in the top found on the Southeast corner of Lot 472 of the Churchill, Little and Bishop's Addition to Logan on the North right-of-way line of Hunter Street;

Thence along the North right-of-way line of Hunter Street, and the South line of Lot 472, North 79 degrees 03 minutes 56 seconds West a distance of 71.55 feet to a 5/8" X 30" iron pin with a plastic identification cap set;

Thence along the West line of Lot 472 and the East line of Iron Street, North 11 degrees 51 minutes 07 seconds East a distance of 81.97 feet to a 5/8" X 30" iron pin with a plastic identification cap set;

Thence with a new line through Lot 472, South 81 degrees 12 minutes 17 seconds East a distance of 84.40 feet to a 5/8" X 30" iron pin with a plastic identification cap set on the East line of Lot 472;

Thence along the East line of Lot 472, South 20 degrees 20 minutes 34 seconds West a distance of 86.27 feet to the point of beginning containing 6499.2 square feet, more or less, and subject to all easements of record.

All 5/8" X 30" iron pins with plastic identification caps set are stamped "Seymour & Associates".

The bearings used in the above described tract were based on the East line of Iron Street as bearing, North 11 degrees 51 minutes 07 seconds East and are for the determination of angles only.

The above described tract was surveyed by George F. Seymour, Ohio Professional Surveyor No. 6044, in June of 2001.

Approved - Mathematically Hocking County Engineer's Office

BY TAWB DATE 10-3-01

EXHIBIT "A" 4245.6 SQUARE FEET

Being a part of the tract of land that is now or formerly in the name of Ralph and Ellen Davis, Trustees, as recorded in Official Record 110 at page 348, Hocking County Recorder's Office, said tract being a part of Lot 472 of the Churchill, Little and Bishop's Addition to Logan as recorded in Village Plat Book 1 at page 55, said tract being situated in the City of Logan, Falls Township, Section 11, T14N, R17W, Hocking County, State of Ohio, and being more particularly described as follows:

Beginning at a 5/8" X 30" iron pin with a plastic identification cap set on the Northeast corner of Lot 472 of the Churchill, Little and Bishop's Addition to Logan;

Thence along the East line of Lot 472, South 20 degrees 20 minutes 34 seconds East a distance of 47.48 feet to a 5/8" X 30" iron pin with a plastic identification cap set;

Thence leaving the East line of said lot, North 81 degrees 12 minutes 17 seconds West a distance of 84.40 feet to a $5/8" \times 30"$ iron pin with a plastic identification cap set on the West line of said lot and the East line of Iron Street;

Thence along the West line of Lot 472, North 11 degrees 51 minutes 07 seconds East a distance of 50.00 feet to a 5/8" X 30" iron pin with a plastic identification cap set;

Thence leaving the East line of Iron Street, and along the North line of Lot 472, South 79 degrees 03 minutes 56 seconds East a distance of 91.31 feet to the point of beginning containing 4245.6 square feet, more or less, and subject to all easements of record.

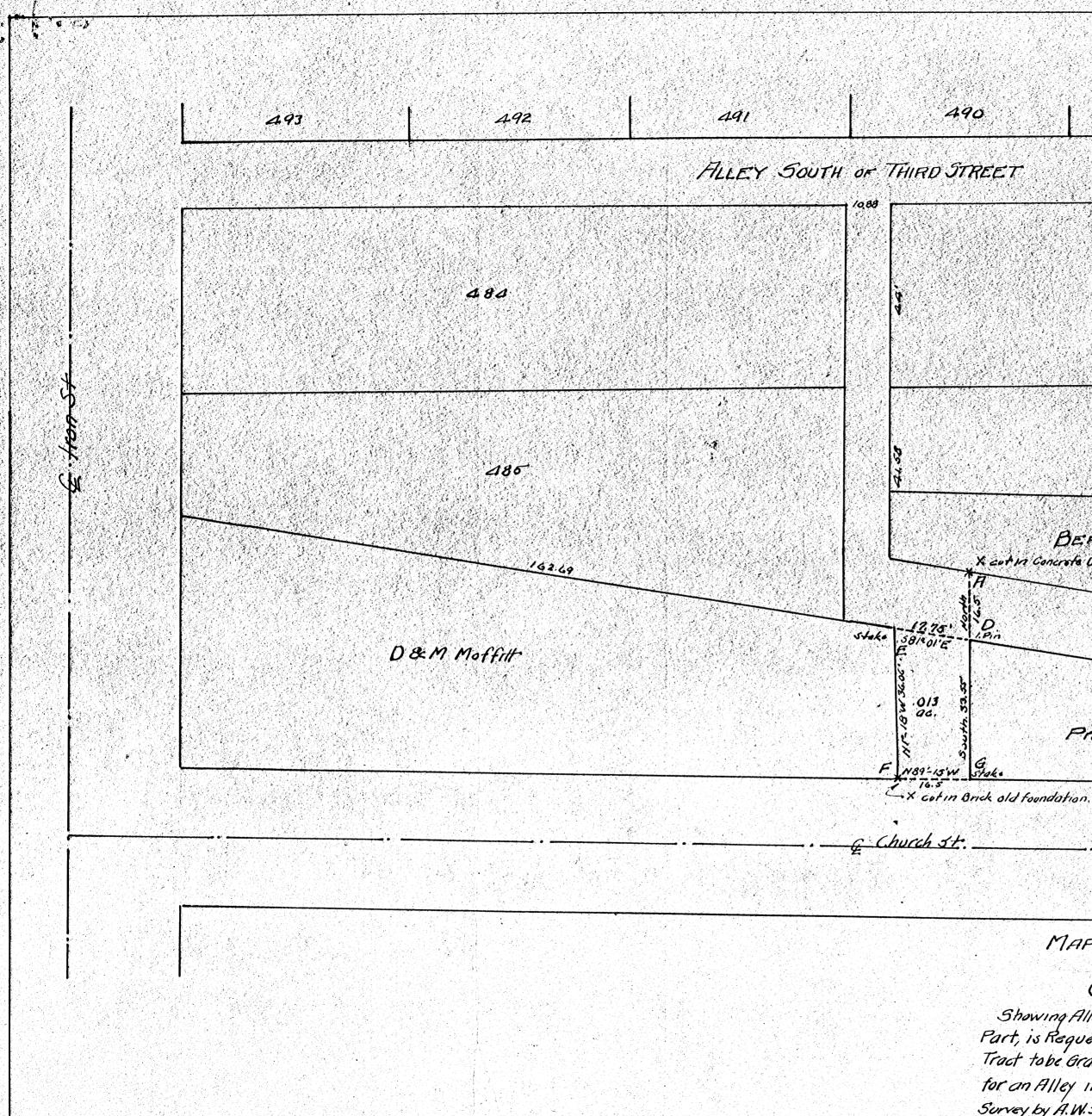
All 5/8" X 30" iron pins with plastic identification caps set are stamped "Seymour & Associates".

The bearings used in the above described tract were based on the East line of Iron Street as bearing, North 11 degrees 51 minutes 07 seconds East and are for the determination of angles only.

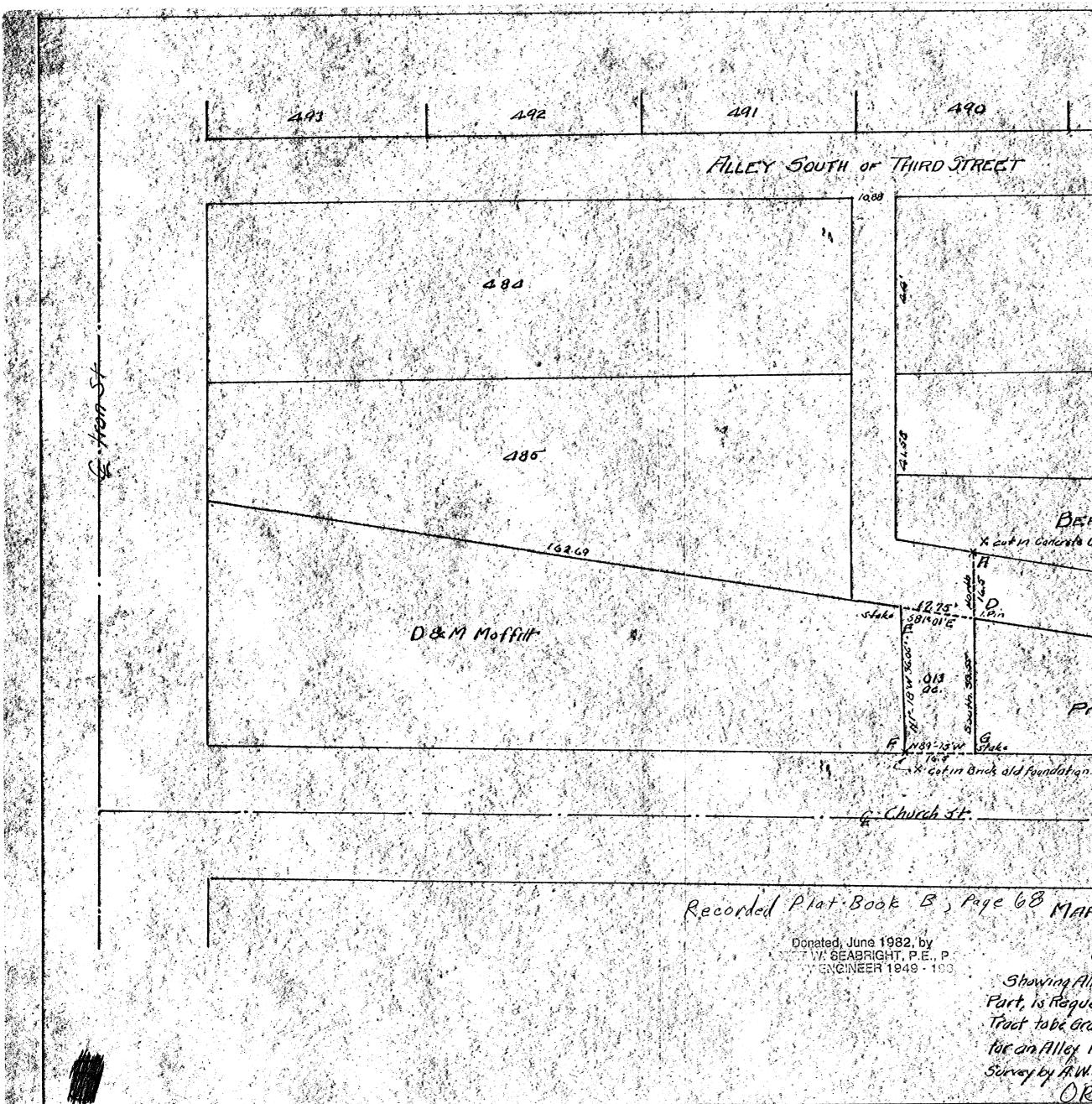
The above described tract was surveyed by George F. Seymour, Ohio Professional Surveyor No. 6044, in June of 2001.

Approved - Mathematically Hocking County Engineer's Office

BY Jun DATE 10-3-01



. . 4.89 488 150.97 487 152.44 486 BERTHA HAMILTON South PtLot ABG Vol 84p All * cut in Concrete Onvoway 153.78. 581401E. 194.68 .050 ac. N81-01'W 134.68 Property of BERTHA HAMILTON N89 -15W 133.0' MAP PREPARED FOR BERTHA HAMILTON Presented to COUNCIL-CITY OF LOGAN Showing Alley immediately South of Lot 486, for which Vacation, in Part, is Requested - Indicated by letters ABCD. Also showing Tract tobe Granted to Council, City of Logan by Bertha Hamilton for an Alley in lieu of ABCD. - Indicated by letters DEFG Survey by A.W. Seabright Scale 1=20' Logan Ohio March 23 1946



1.89 150.91 152.44 486 BERTHA HAMILTON South PtLot 486 Vol 840 411 Xi cut in Concrete Oriveway 153.78 SAILOIF. 13468 .050 ac. N 812 01 W 133.68 Property of BERTHA HAMILTON N89 - 15W 133.0' MAP PREPARED FOR BEATHA HAMILTON 68 COUNCIL-CITY OF LOGAN Showing Alley immediately South of Lot 486 for which Vacation, in Part, is Requested - Indicated by letters ABCD. Also showing Tract tobe Granted to Council, City of Logan by Bertha Hamilton tor an Alley in lieu of ABCD. - Indicated by letters DEFG Survey by AW. Seabright Sealer 20' Lagan Chio March 23 1946 ORIGINAL ON FILE

Motion by Bright sseconded by Cooley that reports be accepted and placed on file.

Vote- All voted yea.

The following ordinance read.

To vacate part of alley between West St. and Iron St, between Third St. and Church St. in the City of Logan, Ohio.

Motion by Eastman seconded by Cooley that ordinance be passed.

Vote- All voted yea.

A number of vistors were present represented by Mr. Christman who requested council that a levy be placed on the ballet this fall for recreation purposed for the city of Logan. five thath mill.

Motion by Bright seconded by E stman that the solicitor be instructed to prepare the necessary legislation that this might be done.

Vote- All voted yea.

Vacation

Happened

DID NOT

70

BUT DEDICATION

Mr. Fred Murry present representing the Logan Foundry and Machine Co and informed xouncil that the Logan Foundry and Machine were building an addition to their plant and requested council for permission to extend their sanitary sewer to Bowen St, at no cost to the City.

The following resolution was read.

A resolution of the city of Logan, Hocking County Ohio, granting permission to the Logan Foundru and Machine Co. to lay, construct and maintain a Sanitary Sewer from its property abbuting Front St. Sount in and under the alley abbuting upon its said property and extending south between lots 464 and 465 to the z sanitary sewer in Bowen Street,

Motion by Deisele seconded by Eastman that resolution be passed .

Vote- All voted yea.

Notion by Meldrim seconded by Deissele that Ordinance to vacate 05 feet off of the east end of Mineral Ave. of said city immediately west of the west line of Walnut St. be reconsidered.

Vote- Hone yes, Meldrim yes, Cooley yes, Eastman no, Bright no, Deissele yes.

Motion carries.

Shall the Ordinance pass.

Vote- Hone yes, Meldrim no, Cooley yes, Eastman no, Bright no, Deissele no.

Motion lost.

Motion by Meldrim seconded by Deissele that the east ent of Mineral Ave. be opened up and graded and made passable. 1200 1200

4 OKUII

N

nK

14

Vote- All voted yea.

A petition was read signed by a mumber of citizens living in the west end of the city for a street light br erected at the corner of Beety Ave. and Third St.

Refferdato the Street Comm.

Motion by Bright seconded by Deissele that Mr. Mcore be excused. Vote- All voted yea.

"otion by Eastman seconded by Bright that Council adjourn. Vote- All voted yea.

FallsII L.C. Nof church St Wor westst Alley

Description of Alley For Which Vacation is Requested by Bertha Hamilton

Being the East part of the alley immediately south of Lot 486 as the lots are consecutively numbered in the City of Logan, Hocking County, State of Ohio, and further described as follows: Beginning at a cross out in the alley concrete header on the West line of West Street, and at the South East corner of said Lot 486; thence South with the said west line of West Street 16.5 feet to a second cross cut in the said alley concrete header; thence with the south line of the said alley immediately south of Lot 486, North 81 degrees - Ol minutes West 134.68 feet to an iron pin; thence North 16.5 feet to a cross cut in the conorete driveway and on the north line of said alley immediately south of Lot 486; thence South 81 degrees - Ol minutes East 134.68 feet along said north line to the place of beginning, containing .050 Acres.

Description of Tract to be Granted to City of Logan by Bertha Hamilton for Use as an Alley

Being a part of Lot 179 as the lots are consecutively numbered in the City of Logan, Hocking County, State of Ohio, and more particularly described as follows: Beginning at an iron pin in the south line of the alley immediately South of Lot 486, in said City of Logan, said iron pin being referenced by the following, the south east corner of said Lot 486, which is marked by a cross out in the alley concrete header, bears North 16.5 foot and South 81 degrees - Ol minutes East 134.68 foot; thence from the said iron pin beginning point, South 33.55 feet to the North line of Church Street; thence with the said north line of Church Street; thence with the said north line of Church Street, North 89 degrees -15 minutes West 16.5 feet, to a cross out in a brick foundation; thence North 2 degrees - 15 minutes West 36.18 feet to the said south line of the alley immediately south of Lot 486; thence with the said south line of the alley, South 81 degrees - Ol minutes East 18.10 feet to the beginning, containing .013 Acres.

LOGAN CITY FALLS 11 Seymour-Shaw & Associates, Inc. Consulting Engineers & Surveyors 615 WALHONDING AVE. PHONE WILLIAM R. SHAW, P.E., P.S. LOGAN, OHIO 43138 GEORGE F. SEYMOUR. P.S. 614 - 385-4349 BETTIG A PART OF LOS NO. 178 CHURCH ST. OF THE CITY OF LOGAN, SEC. 11 CHURCH ST. FALLS JWP, J-HN, R-JTW HOCKING CO. OUISO 2/11 FAST WEST >2.30' 62.45 オイー JRACT | X. SCADADED 0.09238 ACRES 5 メーヤ (PJ. OF VOL. 99 96. 320) (UAS) WEST 3 V. COLLISON 3 0.01816 Ackes J Pr. 05 VOL.99 Approved - Mathematically Hocking County Engineer's Office Date 8-2-82 Ŕ 3 0 5) 62.45 - 12.30 389°50'50"E N 89°50'50'W D. YAN BIBEREP. 148-152 REFERENCES: MOTE BEARINGS TAKEN FROM PREVIOUS SURVEY AND ARE FOR SIGTERMENTEDN GURVEYS OF RECORD OF MILLES ONLY. DEED DESCRIPTIONS (AS AUTED ON PLAT) 60.0 S.E. CORNER. GEORGE F. or 178 SEYMOUR 1342333 S-6044 I hereby certify that an actual survey was made under my supervision of the premises shown hereon on the 25th day of RVEYO N JUN 20 representation of the premises as determined by said survey. I further certify that there are no encroachments either way across que as when a star a any boundary line except as shown hereon. STEPPO SURVISOR NO. 604 = 918E(F)

14월 28일 전 18일 - 18g - 18g - 18g -18일 - 18g - 1

Seymour-Shaw & Associates, Inc.

Consulting Engineers & Surveyors

WILLIAM R. SHAW, P.E., P.S. GEORGE F. SEYMOUR, P.S.

PHONE 614 - 385-4349

615 WALHONDING AVE. LOGAN, OHIO 43138

Description of Tract of Land from Verna Collison to Mary Schrader

Being a part of the tract of land transferred to Verna Collison as recorded in Deed Book 99 at page 320, Hocking County Recorder's Office, said tract being a part of Lot 178 to the City of Logan situated in Section 11, T14N, R17W, Falls Township, Hocking County, State of Ohio, and more particularly described as follows:

Beginning, for reference, at the southeast corner of Lot 178 to the City of Logan on the west line of West Street;

Thence with the west line of West Street, North 0° 09' 10" East a distance of 50.00 feet to an iron pipe found;

Thence leaving the west line of West Street and with the south line of the tract as recorded in Deed Book 99 at page 320, North 89° 50' 50" West a distance of 62.45 feet to a 5/8" iron pin with a 2" aluminum identification cap set for the principal place of beginning of the tract herein described;

Thence continuing with the south line of the tract as recorded in Deed Book 99 at page 320, North 89° 50' 50" West a distance of 12.30 feet to the southeast corner of a tract as recorded in Deed Book 146 at page 19;

Thence leaving said south line and with the east line of the tract as recorded in Deed Book 146 at page 19, North 0° 09' 10" East a distance of 64.33 feet to a point on the south line of Church Street;

Thence with the south line of Church Street, East a distance of 12.30 feet to a point;

Thence leaving the south line of Church Street, South 0° 09' 10" West, passing through a 5/8" iron pin with a 2" aluminum identification cap set at 11.24 feet, going a total distance of 64.36 feet to the principal place of beginning, containing .01816 acre, more or less.

The bearings used in the above described tract were taken from a previous survey and are for the determination of angles only.

The above described tract was surveyed by George F. Seymour, Ohio Registered Surveyor No. 6044, July 15, 1982.

Approved - Mathematically Hocking County Engineer's Office A FAR Date 8-2-82

Seymour-Shaw & Associates, Inc.

Consulting Engineers & Surveyors

WILLIAM R. SHAW, P.E., P.S. GEORGE F. SEYMOUR, P.S. PHONE 614 - 385-4349 615 WALHONDING AVE. LOGAN, OHIO 43138

Description of Tract of Land Retained by Verna Collison

Being a part of the tract of land transferred to Verna Collison as recorded in Deed Book 99 at page 320, Hocking County Recorder's Office, said tract being a part of Lot 178 to the City of Logan situated in Section 11, T14N, R17W, Falls Township, Hocking County, State of Ohio, and more particularly described as follows:

Beginning at an iron pipe found on the west line of West Street from which the southeast corner of Lot 178 to the City of Logan bears South 0° 09' 10" West a distance of 50.00 feet;

Thence leaving the west line of West Street and with the south line of the tract as recorded in Deed Book 99 at page 320, North 89° 50' 50" West a distance of 62.45 feet to a 5/8" iron pin with a 2" alyminum identification cap set;

Thence leaving the south line of said tract, North 0° 09' 10" East, passing through a 5/8" iron pin with a 2" aluminum identification cap set at 53.12 feet, going a total distance of 64.36 feet to a point on the south line of Church Street;

Thence with the south line of Church Street, East a distance of 62.45 feet to a point;

Thence leaving the south line of Church Street and with the west line of West Street, South 0° 09' 10" West, passing through an iron pipe found at 7.56 feet, going a total distance of 64.53 feet to the place of beginning, containing .09238 acre, more or less.

The bearings used in the above described tract were taken from a previous survey and are for the determination of angles only.

The above described tract was suveyed by George F. Seymour, Ohio Registered Surveyor No. 6044, July 15, 1982.

Approved - Mathematically Hocking County Engineer's Office K Huate 8-2-87

- Sugmon logit

Seymour-Shaw & Associates, Inc.

Consulting Engineers & Surveyors

WILLIAM R. SHAW, P.E., P.S. GEORGE F. SEYMOUR, P.S.

PHONE 614 - 385-4349 615 WALHONDING AVE. LOGAN, OHIO 43138

1

Description of Tract of Land from Verna Collison to Mary Schrader

Being a part of the tract of land transferred to Verna Collison as recorded in Deed Book 99 at page 320, Hocking County Recorder's Office, said tract being a part of Lot 178 to the City of Logan situated in Section 11, T14N, R17W, Falls Township, Hocking County, State of Ohio, and more particularly described as follows:

Beginning, for reference, at the southeast corner of Lot 178 to the City of Logan on the west line of West Street;

Thence with the west line of West Street, North 0° 09' 10" East a distance of 50.00 feet to an iron pipe found;

Thence leaving the west line of West Street and with the south line of the tract as recorded in Deed Book 99 at page 320, North 89° 50' 50" West a distance of 62.45 feet to a 5/8" iron pin with a 2" aluminum identification cap set for the principal place of beginning of the tract herein described;

Thence continuing with the south line of the tract as recorded in Deed Book 99 at page 320, North 89° 50' 50" West a distance of 12.30 feet to the southeast corner of a tract as recorded in Deed Book 146 at page 19;

Thence leaving said south line and with the east line of the tract as recorded in Deed Book 146 at page 19, North 0° 09' 10" East a distance of 64.33 feet to a point on the south line of Church Street;

Thence with the south line of Church Street, East a distance of 12.30 feet to a point;

Thence leaving the south line of Church Street, South 0° 09' 10" West, passing through a 5/8" iron pin with a 2" aluminum identification cap set at 11.24 feet, going a total distance of 64.36 feet to the principal place of beginning, containing .01816 acre, more or less.

The bearings used in the above described tract were taken from a previous survey and are for the determination of angles only.

The above described tract was surveyed by George F. Seymour, Ohio Registered Surveyor No. 6044, July 15, 1982.

ZEET Jane DIRECTOR OF SERVICE & SAFETY OHIO. LOGAN.

LOGAN CITY FALLS 11 Church St + West St. 134' Mors or, loss, (indeterminate) ky dood, 95-190. 8.00 N89-15'W 149,5 by dood 84-495 5 153 Donated, June 1982, by M BERT W. SEABRIGHT, P.E. COUNTY ENGINEER 1949 SBLN 178 Note, West Line of 52 Lot 198 is indeterminate. Thore fore Longth of Northside of 8'strip is indeterminate, Adosof written to am plify the doed of Correction Vol95-190, of the. order as follows: Boing a part of Lot 198a. 1 19 and being the strip of land & feet in width and 149.5 Atin longth lying North of and abutting the tract of land conversal by deed recorded in Vol84 127 495 Hocking County Rocard or Ortice - con ting. 0275ac.

E. D. School to Varna Cullison Vol 95 199 190 N.89°-15'W 149.5' E.D.Schagt to Verna Collison Vol 84 pg 495 Matted from deed descriptions. Sente 1"= 20' A.W. Sealinght April 1954 Donated, June 1982, by V. SEABRIGHT, P.E., P.S. ENGINEER 1949 - 1964

NOTE:

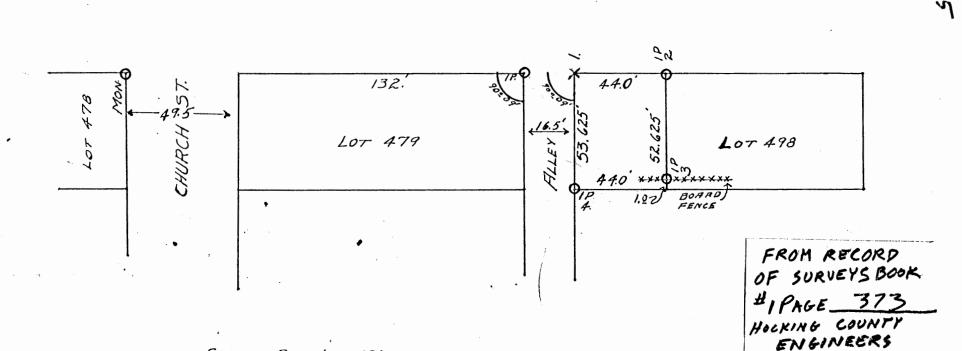
The West Line of Lot 178 is indeterminate. Therefore, the length of the North line of the 8 ft. strip is indeterminate.

South Line Church St 2

Begin

A deed written to amplify the Deed of Correction (Vol. 95, Page 190) of the order as follows: "Being a part of Lots 178-179 and being the strip of land 8 feet in width and 149.5 feet in length. lying North of and abutting the tract of land conveyed by deed recorded in Vol. 84, Page 495, and containing 0.0275 Acres," will definitely describe and give full utility to the Collison land.

E. Schaal to Vorna Collison Vol 95 190 N 89º-15'W 149.5 IIP TE.D. Schaal to Verna Collison Vol 84 pg 495 Begin East 153 IP SECUR. Lot 118 Donated, June 1982, by MBERT W. SEABRIGHT, P.E., P.S. MOLINITY ENGINEER 1949 - 1964



SKETCH. PART LOT 498 ELM ST. LOGAN OHIO SURVEY AND MARKED FOR H.C. MARSHALL, SEPT 18, 1947 SURVEY BASED ON MONUMENT N.W. COR. LOT 478.

REMARKS:

NO 1. 15 + CUT ON CONCRETE AT INTERSECTION OF ALLEY CURB AND HEADER AND IS S.W. COR LOT 498.

NO2. IS I.P. SETON EASTLINE ELM ST. AND 44'FEET NORTH OF S.W. COR. LOT 498.

NO4. 15 I.P. SETON NORTH FILLEY LINE 53.425 FEET EAST OF +" ON HEADER AND IS S.E. COR LOT 498

NO 3.15 1.P. SET 44 FEET NORTH OF NORTH ALLEY LINE AND 52.625 FEET EAST OF EAST LINE ELM ST. AND IS 2 INCHES & WEST OF BOARD FENCE. THE N.E. COR. OF THE MARSHALL PART LOT 498 IS QNE FOOT EAST OF I.P. NO.3 AND IS .8 FOOT EAST OF BOARD FENCE

SIGNED.)

OFFICE

Ø

5

SEPT: 25, 1947.


NUMIN

Sketch Part Lot 498 Elmst Logan Ohio Survey and Marked for Ralph Marshall Board. Scp + 18 1941. 3 6251, P. Survey Based on Monument NW Cor Lot 478 Romarks. Alley 16.5 Nol is + cut on Concrete at intersection of Alley Curband Header and is SWGor Lot 298. No2 is I.P. saton EastLine Elm St and A Afest North of SW Cor Lot 498. No # 45 1.P seton North Alley 25 Line, 53.625 ft East of tom. headir and is SEGr Lot 498 No3 is 1. Pset 44 4 North of North Alley Line, and 52.625 foot East of East s Church St Lins Elm St. and is 2 inches = West of Board Fonce. The NE Cor of the Marshall Mon. Part Lot 498 is ONE Foot East Lotan 8 of I.P. Nos and is . 8 Foot East of Board Foncs. Donated unen 1982; byby ALBERT W. SEABRICT.P. P.E COOUNTY ENGINEER 1949 - 1964 QW Sealing to

LOGAN CITY FALLS 11 ALBERT W. SEABRIGHT EOFElm St MINING ENGINEER LOGAN, OHIO Stetch. Part Lot 498 Elmst Logan Ohio Survey and Marked for 50. RH.C. Marshall Board Sept 18 1941 3 I,R 2 Survey Based on Monument NW Cor Lot 418 53625 Romarks. A1161 Nol is + cut on Concrete at intersection of Alley Curband Header and is SWGor. Lot 498. 90°.0 No2 is 1.P. scton EastLine Elm St and 24 Foot North Ð of SW Cor Lot 298. 32. No:4 115 1.P. seton North Allay Ling, 53.625 Af East of ton header and is SE Cor Lot 498 No3 is 1. Pset 44ft North of North Altsy Ling, and 52.628 foot East of East & Church St LING Elm St. and is 2 inches t West of Board Fance, The NE Cor of the Marshall Mon. Part Lot 498 is ONE Foot East of I.P. Nos and is . 8 foot East Donated, Juno 1982, by of Board Fonce. ALBERT W. SEABRIGHT, P.E., P.S COUNTY ENGINEER 1949 - 1964 a W Sealing W

RETRACEMENT OF SURVEY MADE BY W.H. GAFFNEY, MAR 1915 Galfney Plat shows Tree at SW. Corner, all other corners were marked by stakes. I found hole where tree had rotted; Also found two old pins on West Line, and an Iron Pin at S.E.Cor. This S.E.Cor pin is 0.44 ft North of the Street Line.

NOTE 9. P I mode the south line . 30' short north line B6 short old IR NOTE -Scale 1"= 40' Since these are old pins, Surry by QW. Labuet March 14 1949 Imade them line pins. old I.P SUNBY FOR R. LANNING ORIGINAL ON FILE Donsted, Juno 1092, by COUNTY ENGINEER 1949 - 1934 189. 50'W 11.0 RLAMNING N 840.54 14 130.25 25.02 72.39 Hail 0.44' South of old Pin HUNTER ST.

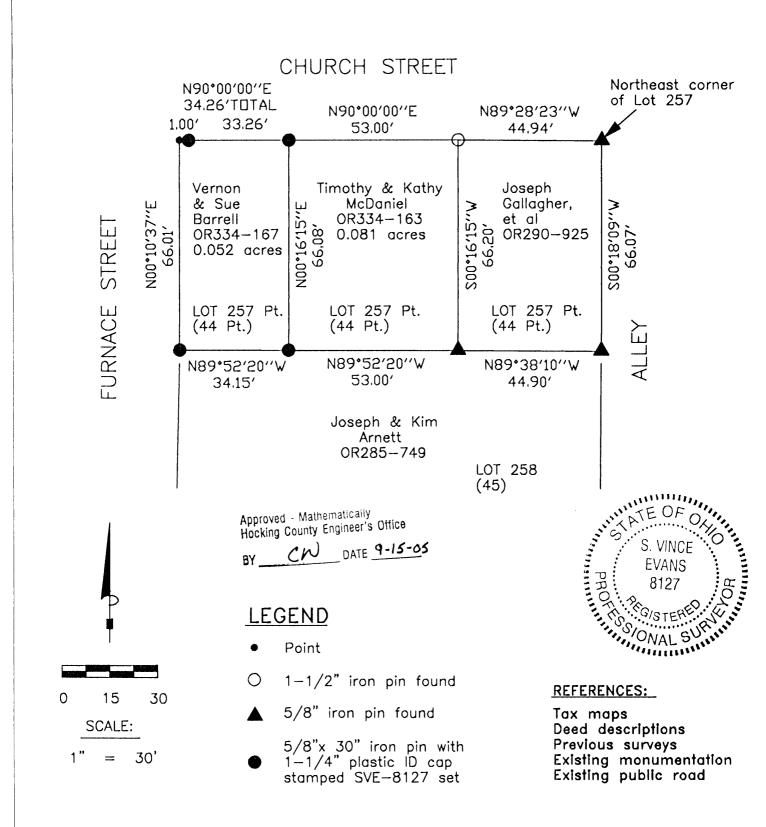


HUNTER

PLAT SHOWING INCOTT NOS 176 & 177, LOGAN, Q.

WH Gallacy Surveyor March 1915

(Map 05) Logan City PLAT OF A 0.052 ACRE TRACT AND A 0.081 ACRE TRACT FOR VERNON BARRELL Falls Twp-Sec. II Situated in the City of Logan, Falls Township, Hocking County, Ohio; being part of Lot 257 of the F. Case Addition to the City of Logan as recorded in Village Plat Book 1, Pages 27 and 28; Section 11, Township 14, Range 17.



REFERENCE BEARING:

The North line of said Lot Lot 257 Pt. as North 90 degrees 00 minutes 00 seconds East. Bearings are based upon an assumed meridian and are to denote angles only.

CERTIFICATION:

I hereby certify that an actual survey was made under my supervision of the premises shown hereon on the 13th day of September, 2005 and that the plat is a correct representation of the premises as described by said survey.

Registered Surveyor No. 8

Survey by:

SVE Surveying — S. Vince Evans P.S. 8127 37381 Davis Chapel Road, Logan, Ohio 43138 Phone (740) 380—3884 FAX (740) 380—0134

SURVEY DESCRIPTION OF A 0.052 ACRE TRACT FOR VERNON BARRELL

Situated in the City of Logan, Falls Township, Hocking County, Ohio; being part of Lot 257 of the F. Case Addition to the City of Logan as recorded in Village Plat Book 1, Pages 27 and 28; Section 11, Township 14, Range 17; and being more particularly described as follows:

Being part of said Lot 257 as described in deed book Volume OR334, Page 167 to Vernon and Sue Barrell.

Commencing at a 5/8" iron pin found at the Northeast corner of said Lot 257;

Thence with the North line of said Lot 257, North 89 degrees 28 minutes 23 seconds West a distance of 44.94 feet to a 1-1/2" iron pin found;

Thence with the North line of said Lot 257, South 90 degrees 00 minutes 00 seconds West a distance of 53.00 feet to a 5/8" iron pin set, and being the point of **Beginning** of the tract of land to be described;

Thence South 00 degrees 16 minutes 15 seconds West a distance of 66.08 feet to a 5/8" iron pin set on the South line of said Lot 257;

Thence with South line of said Lot 257, North 89 degrees 52 minutes 20 seconds West a distance of 34.15 feet to a 5/8" iron pin set at the Southwest corner of said Lot 257;

Thence with the West line of said Lot 257, North 00 degrees 10 minutes 37 seconds East a distance of 66.01 feet to a Point in a concrete sidewalk at the Northwest corner of said Lot 257;

Thence with the North line of said Lot 257, North 90 degrees 00 minutes 00 seconds East a distance of 34.26 feet, passing a 5/8" iron pin set at a distance of 1.00 feet, to the point of beginning and containing 0.052 acres, more or less, subject to any public or private easements of record.

The above 0.052 acre survey was based upon information obtained from tax maps, deed descriptions, previous surveys, existing monumentation, and an existing public road. The reference bearing for this survey is the North line of said Lot 257 Pt. as North 90 degrees 00 minutes 00 seconds East. Bearings are based upon an assumed meridian and are to denote angles only.

All iron pins set by this survey are 5/8" by 30" and are capped by a 1-1/4" plastic identification cap stamped "SVE-8127".

The above described property was surveyed by S. Vince Evans, Ohio Registered Surveyor No. 8127, on September 13, 2005.

S. Vince Evans, P. S. 8127

Survey by: SVE Surveying S. Vince Evans, P. S. 8127 37381 Davis Chapel Road Logan, Ohio 43138 Phone (740) 380-3884 FAX (740) 380-0134



Approved - Mathematically Hocking County Engineer's Office BY CW DATE 9-15-

SURVEY DESCRIPTION OF A 0.081 ACRE TRACT FOR VERNON BARRELL

Situated in the City of Logan, Falls Township, Hocking County, Ohio; being part of Lot 257 of the F. Case Addition to the City of Logan as recorded in Village Plat Book 1, Pages 27 and 28; Section 11, Township 14, Range 17; and being more particularly described as follows:

Being part of said Lot 257 as described in deed book Volume OR334, Page 163 to Timothy and Kathy McDaniel.

Commencing at a 5/8" iron pin found at the Northeast corner of said Lot 257; Thence with the North line of said Lot 257, North 89 degrees 28 minutes 23 seconds West a distance of 44.94 feet to a 1-1/2" iron pin found, and being the point of **Beginning** of the tract of land to be described;

Thence South 00 degrees 16 minutes 15 seconds West a distance of 66.20 feet to a 5/8" iron pin found on the South line of said Lot 257;

Thence with South line of said Lot 257, North 89 degrees 52 minutes 20 seconds West a distance of 53.00 feet to a 5/8" iron pin set;

Thence leaving the South line of said Lot 257, North 00 degrees 16 minutes 15 seconds East a distance of 66.08 feet to a 5/8" iron pin set on the North line of said Lot 257;

Thence with the North line of said Lot 257, North 90 degrees 00 minutes 00 seconds East a distance of 53.00 feet, to the point of beginning and containing 0.081 acres, more or less, subject to any public or private easements of record.

The above 0.081 acre survey was based upon information obtained from tax maps, deed descriptions, previous surveys, existing monumentation, and an existing public road. The reference bearing for this survey is the North line of said Lot 257 Pt. as North 90 degrees 00 minutes 00 seconds East. Bearings are based upon an assumed meridian and are to denote angles only.

All iron pins set by this survey are 5/8" by 30" and are capped by a 1-1/4" plastic identification cap stamped "SVE-8127".

The above described property was surveyed by S. Vince Evans, Ohio Registered Surveyor No. 8127, on September 13, 2005.

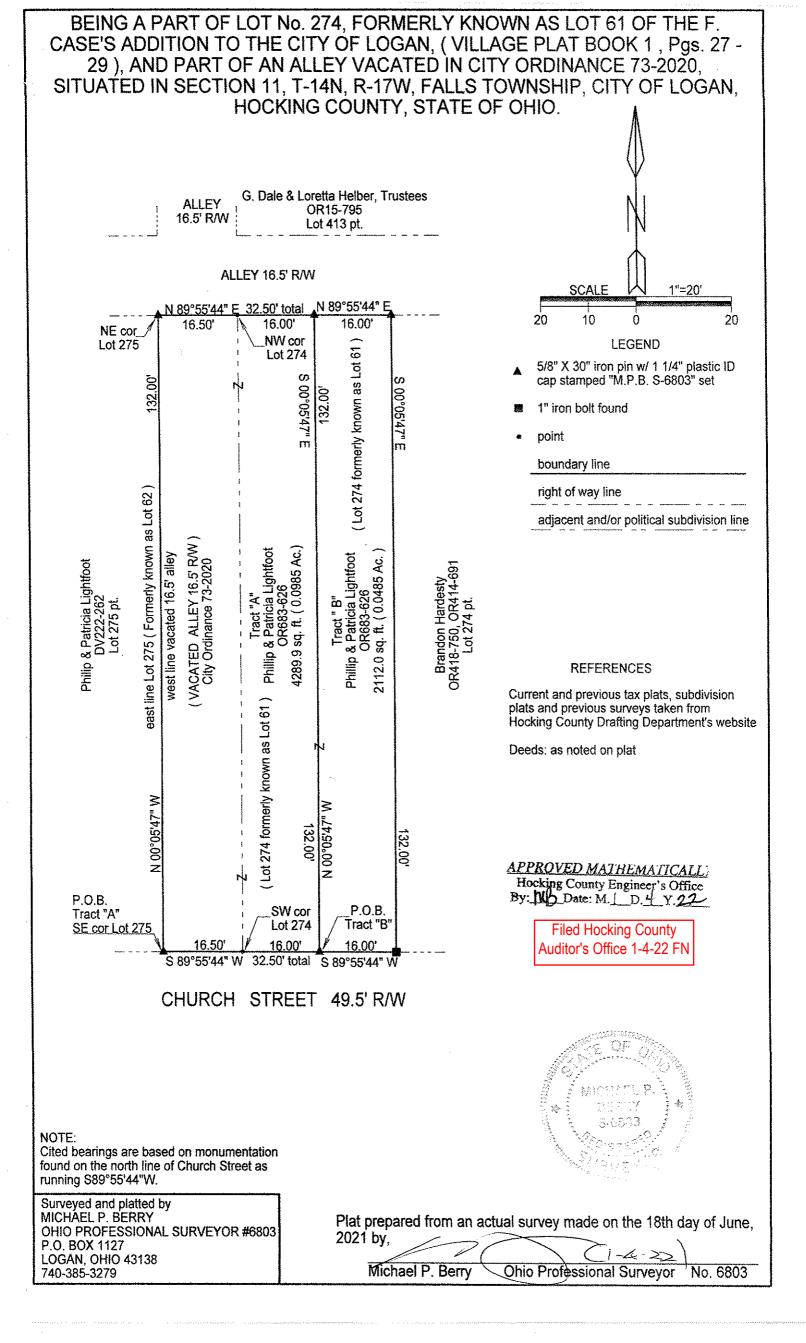
S. Vince Evans, P. S. 8127

Survey by: SVE Surveying S. Vince Evans, P. S. 8127 37381 Davis Chapel Road Logan, Ohio 43138 Phone (740) 380-3884 FAX (740) 380-0134



Approved - Mathematically Hocking County Engineer's Office

CW DATE 9-15-BY



DESCRIPTION OF SURVEY FOR MR. PHIL LIGHTFOOT

TRACT "A":

Being all of a vacated 16.50 ft. north-south alley (Logan City Ordinance 73, 2020) and a part of the adjoining Lot No. 274 of the F. Case's Addition (Village Plat Book 1, Pgs. 27 & 28), said lot described in O.R. Vol. 603, Pg. 626, situated in Sec. 11, Falls Twp., T-14N, R-17W, City of Logan, Hocking County, Ohio, and being more particularly described as follows:

Beginning at an iron pin set on the SE corner of Lot No. 275 formerly known as Lot 62 of the said F. Case's Addition;

Thence with the east line of said lot and with the west line of said vacated alley, N 0 degrees 05 minutes 47 seconds W a distance of 132.00 ft. to an iron pin set on the NE corner of Lot 275;

Thence, with the south line of 16.50 ft. alley, N 89 degrees 55 minutes 44 seconds E, passing a point on the NW corner of said Lot 274 at 16.50 ft., going a total distance of 32.50 ft. to iron pin set;

Thence, with a new line, S 0 degrees 05 minutes 47 seconds E a distance of 132.00 ft. to an iron pin set on the north line of Church St.;

Thence, with said north line, S 89 degrees 55 minutes 44 seconds W, passing a point on the SW corner of Lot 274 at 16.00 ft., going a total distance of 32.50 ft. to the place of beginning, containing 4289.9 ft. sq. (0.0985 Ac.) more or less and being subject to all valid easements.

Cited bearings are based on monumentation found on the north line of Church St. as running S 89 degrees 55 minutes 44 seconds W.

All iron pins described as being set are 5/8" X 30" with a 1 ¼" plastic I.D. cap stamped "M.P.B. S-6803".

The above description is the result of an actual survey made by Michael P. Berry, Ohio Registered Surveyor No. 6803, on June 18, 2021.

Michael P. Berry ¥6803

APPROVED MATHEMATICALLY Hocking County Engineer's Office By: M. Date: M. I. D. 4 Y. 22

> Filed Hocking County Auditor's Office By: FN Date: 1-4-22

DESCRIPTION OF SURVEY FOR PHIL LIGHTFOOT

TRACT "B":

Being a part of the tract described in Vol. 683, Pg. 626, Hocking County Official Records, situated in Lot No. 274 of the F. Case's Addition to the City of Logan (Village Plat Book 1, Pgs. 27-29) formerly known as Lot 61, situated in Sec. 11, Falls Twp., T-14N, R-17W, City of Logan, Hocking County, Ohio, and being more particularly described as follows:

Beginning at an iron pin set on the north line of Church St. from which the SW corner of said Lot 274 bears S 89 degrees 55 minutes 44 seconds W a distance of 16.00 ft.;

Thence, with a new line, N 0 degrees 05 minutes 47 seconds W a distance of 132.00 ft. to an iron pin set on the south line of a 16.50 ft. alley;

Thence, with said alley line, N 89 degrees 55 minutes 44 seconds E a distance of 16.00 ft. to iron pin set;

Thence, with the west line of the tract described in O.R. Vol. 418, Pg. 750, S 0 degrees 05 minutes 47 seconds E a distance of 132.00 ft. to a 1" iron bolt found on the north line of Church St.;

Thence, with said north line, S 89 degrees 54 minutes 44 seconds W a distance of 16.00 ft. to the place of beginning, containing 2112.0 ft. square feet (0.0485 Ac.), more or less, and being subject to all valid easements.

Cited bearings are based on the monumentation found on the north line of Church St. as running S 89 degrees 55 minutes 44 seconds W.

All iron pins described as being set are 5/8" X 30" with a 1 ¹/₄" plastic I.D. cap stamped "M.P.B. S-6803".

The above description is the result of an actual survey made by Michael P. Berry, Ohio Registered Surveyor No. 6803, on June 18, 2021.

Michael P. Berry #6803

APPROVED MATHEMATICALL Hocking County Engineer Date: M.] D.

Filed Hocking County Auditor's Office By: FN Date: 1-4-22

