PLAT OF A .128 ACRE EASEMENT FOR THE CITY OF LOGAN

Situated in Falls Township, Hocking County, Ohio; being part of Fractional Lots 7 and 8 of Section 11, Township 14, Range 17; and being an easement of ingress and egress and for utility purposes.

Section 2
N88'51'17"E-200.68'

N89'07'21"E-

520.85

Fractional Lot 8

Northwest corner of

\* Point

LEGEND

- 5/8" iron pin with 1-1/4" plastic ID cap stamped SEYMOUR & ASSOC found
- ◆ 5/8"x 30" iron pin with 1-1/4" plastic ID cap stamped LPG-6344 set
- 5/8" iron pin not found
- ⊗ 5/8" iron pin found
- © 3<sup>"</sup> axle found

To least the state of the state

City of Logan 109-505 & 23-413

S61'43'46"W 22.59 N61°43'46''E-S22'00'38"E 32.00 24.90 -Point of Beginning Damaged ( S31'15'40''E 80.97 N30'12'49''W 119.75 S35'15'36''E 59.94 Brent and Dean Auker and Anita Roop S35'21'02''E OR117-184 42.64 S26'09'20"E .128 Acres 43.91 S20'10'36"E -S69'13'20''W 51.20 - 19.14' .S77'50'14''E 7.37' Phyllis Nagle N29'42'05''W OR144-669 130.00 N70'59'20''E 34.11

N36'29'11''W

35.00

 $\frac{\text{SCALE:}}{1"} = 100$ 

REFERENCES:

Deed descriptions Previous surveys

Existing driveway

Existing monumentation

Tax maps

LARRY PROGRAMMENT OF ONAL SURVINGENCE OF ONAL

REFERENCE BEARING:

North line of Section 11 as North 88 degrees 51 minutes 17 seconds East. Bearings are based upon an assumed meridian and are to denote angles only.

### **CERTIFICATION:**

I hereby certify that an actual survey was made under my supervision of the premises shown hereon on the 8th day of June, 2001 and that the plat is a correct representation of the premises as described by said survey.  $\sim$ 

Registered Surveyor No. 6344

.S19'00'40''E

9.66

Survey by:

Larry P. Gerstner — Engineering and Surveying 9 East Second Street, Suite A, Logan, Ohio 43138 (740) 385—4260

#### SURVEY DESCRIPTION OF A .128 ACRE EASEMENT FOR THE CITY OF LOGAN

Situated in Falls Township, Hocking County, Ohio; being part of Fractional Lots 7 and 8 of Section 11, Township 14, Range 17; being an easement of ingress and egress and for utility purposes; and being more particularly described as follows:

Commencing for reference at a point at the Northwest corner of Fractional Lot 8; thence with the North line of Section 11 North 88 degrees 51 minutes 17 seconds East a distance of 200.68 feet to a point; thence leaving the North line of Section 11 South 32 degrees 39 minutes 33 seconds East a distance of 406.59 feet to a point; thence North 89 degrees 07 minutes 21 seconds East a distance of 520.85 feet to a 5/8" iron pin not found; thence South 21 degrees 36 minutes 30 seconds East a distance of 142.86 feet to a 5/8" iron pin not found; thence South 21 degrees 17 minutes 20 seconds East a distance of 1189.37 feet to a 5/8" iron pin found and passing 5/8" iron pins with 1-1/4" plastic ID caps stamped SEYMOUR & ASSOC at distances of 896.79 feet and 1034.85 feet; thence South 22 degrees 00 minutes 38 seconds East a distance of 32.00 feet to a point; thence South 61 degrees 43 minutes 46 seconds West a distance of 22.59 feet to a 5/8" iron pin set and being the point of **Beginning** of the easement to be described;

thence South 31 degrees 15 minutes 40 seconds East a distance of 80.97 feet to a 5/8" iron pin set; thence South 35 degrees 15 minutes 36 seconds East a distance of 59.94 feet to a 5/8" iron pin set; thence South 35 degrees 21 minutes 02 seconds East a distance of 42.64 feet to a 5/8" iron pin set; thence South 26 degrees 09 minutes 20 seconds East a distance of 43.91 feet to a 5/8" iron pin set; thence South 69 degrees 13 minutes 20 seconds West a distance of 19.14 feet to a 5/8" iron pin set from which a 5/8" iron pin found bears South 77 degrees 50 minutes 14 seconds East at a distance of 7.37 feet;

thence South 19 degrees 00 minutes 40 seconds East a distance of 9.66 feet to a 5/8" iron pin set from which a 3" axle found bears North 70 degrees 59 minutes 20 seconds East at a distance of 34.11 feet; thence North 36 degrees 29 minutes 11 seconds West a distance of 35.00 feet to a 5/8" iron pin set; thence North 29 degrees 42 minutes 05 seconds West a distance of 130.00 feet to a 5/8" iron pin set;

thence South 20 degrees 10 minutes 36 seconds East a distance of 51.20 feet to a 5/8" iron pin set; thence North 30 degrees 12 minutes 49 seconds West a distance of 119.75 feet to a damaged 5/8" iron pin with 1-1/4" plastic ID cap stamped SEYMOUR & ASSOC. found;

thence North 61 degrees 43 minutes 46 seconds East a distance of 24.90 feet to the point of beginning, containing .128 acres more or less, and subject to any other public or private easements of record.

The above .128 acre surveyed easement of ingress and egress and for utility purposes is intended to describe part of the 1.145 acre tract as deeded to Brent and Dean Auker and Anita Roop, deed reference Volume OR117, Page 184, Hocking County Recorder's Office. This survey was based upon information obtained from tax maps, deed descriptions, previous surveys, existing monumentation, and an existing driveway. The reference bearing for this survey is the North line of Section 11 as North 88 degrees 51 minutes 17 seconds East. Bearings are based upon an assumed meridian and are to denote angles only. All iron pins set by this survey are 5/8" by 30" and are capped by a 1-1/4" plastic identification cap stamped LPG-6344. The above described property was surveyed by Larry P. Gerstner, Surveyor No. 6344, on June 8, 2001.

ng County Engineer's Office

Survey by:

Enskuren + On y Larry P. Gerstner - Engineering and Surveying

Deast Second Street, Suite A, Logan, Ohio 43138 740-385-4260

# THIS PAGE LEFT BLANK

INTENTIONALLY

# THIS PAGE LEFT BLANK

INTENTIONALLY

PLAT OF .384 ACRE LOT 52 OF OAKLAND SUBDIVISION FOR WILLIAM BIEROTSE

Situated in the City of Logan, Falls Township, Hocking County, Chio; being all of Lot 52 of the Oakland Subdivision of the City of Logan as recorded in Village Plat Book 1, Page 94, Hocking County Recorder's Office; being part of Section 12, Township 14, Range 17.

NORTHEAST CORNER OF N 90°00'00" W - 1291.89' WALNUT HILLS SUBDIVISION LEGEND: SCALE: 526° 30'00" E-93.62 ○ 1-3/8" axle found o 5/8" iron pin with 1¼" plas-POPLAR STREET tic ID cap set ヾ S000000 E-412.00 5 7 CLED BIERLY S56° 30'00' W. 212. C' MCM A REFERENCES:

BURGHS 141

BUR S1 141 125-570 , 384 ACRE LOT 51 \_ Deed descriptions Previous surveys Existing monumentation N 26° 30' 00"W Platted subdivision Existing public roads REFERENCE BEARING: North line of Walnut Hills Subdivision as North 90 degrees 00 minutes 00 seconds West.

I hereby certify that an actual survey was made under my supervision of the premises shown hereon on the 25th day of April, 1990 and that the plat is a correct representation of the premises as described by said survey.

Approved - Mothematically
Hocking County Engineer's citie
By 1440 Ents 4-25-90

Registered Surveyor No. 6344

Survey by:

16

Larry F. Gerstner - Engineering and Surveying 119 West Main St., Logan, Ohio 43138 385-4260

#### SURVEY DESCRIPTION OF .384 ACRE LOT 52

#### OF OAKLAND SUBDIVISION FOR WILLIAM BIERLY

Situated in the City of Logan, Falls Township, Hocking County, Ohio: being all of Lot 52 of the Oakland Subdivision of the City of Logan as recorded in Village Plat Book 1, Page 94, Hocking County Recorder's Office; being part of Section 12, Township 14, Range 17; and being more particularly described as follows:

Commencing for reference at a 1-3/8" axle found at the Northeast corner of Walnut Hills Subdivision, which is also the Northeast corner of Lot 57 of Walnut Hills Subdivision; thence with the North lines of Walnut Hills Subdivision and Oakland Subdivision North 90 degrees 00 minutes 00 seconds West a distance of 1291.89 feet to a point; thence leaving the North line of Oakland Subdivision South 0 degrees 00 minutes 00 seconds East a distance of 412.00 feet to a 5/8" iron pin set at the West corner of Lot 52 of Oakland Subdivision, and being the point of Beginning of the tract of land to be described;

thence North 49 degrees 00 minutes 00 seconds East a distance οŕ 217.64 feet to a 5/8" iron pin set at the North corner of said Lot 52;

thence South 26 degrees 30 minutes 00 seconds East a distance 93.62 feet to a 5/8" iron pin set at the East corner of said Lot 52;

thence South 56 degrees 30 minutes 00 seconds. West a distance 212.29 feet to a 5/8" iron pin set at the South corner of said Lot 52;

thence North 26 degrees 30 minutes 00 seconds. West a distance 65.00 feet to the point of beginning containing .384 acres more or subject to any public and private easements of record.

The above .384 acre survey is intended to describe all of Lot 52 of the Oakland Subdivision of the City of Logan as deeded to Cleo Bierly, deed reference Volume 125, Page 570, Hocking County Recorder's Office. This survey was based upon information obtained from tax maps, descriptions, previous surveys, existing monumentation, platted a subdivision, and existing public roads. The reference bearing for this survey is the North line of Walnut Hills Subdivision as North 90 degrees 00 minutes 00 seconds West. All iron pins set by this survey are capped by a 1-1/4" plastic identification cap. The above described property was surveyed by Larry P. Gerstner, Ohio Registered Surveyor No. 6344, April 25, 1990.

Approved - Mathematically

Hocking County Engineer's office

AND BASSOSSION

Survey by:

Larry P. Gerstner - Engineering and Surveying 119 West Main Street, Logan, Ohio 43138

LOGAN CETT (LOT 1079) Falls 12) FROM RECORD

OF SURVEYS BOOK

# 1 PAGE 233

# 1 PAGE 333

194.80

40,5

Walnut az 00

-06' Lt. oft of a -- line to e of Walnut St. as found by Bourn + Yaffung March 5-1914. given on the plat has an error of about 94,50, 63°-26' of the one

SLAT SHOUTERS THE DEVISION OF LOT KILL 1320 OF THE MIXED TEXACE. APPENDING NO & THE CON OF LUCK! (PLAT BK. 2 RES. 203+2M) PUBT OF SEC. / FALLS TWP., T-LM 1200-MW, ACCRITICO CO., OCOO (NOTE CARES DERRICE ASE BASED ON THE DOTAL LOSE OF LOT 1300 AS PLANTING 590°00'00'W.) RETEREVES: . Ly Engaler - Office n WB 18-17-01 CONST YXX DATE CHOSEN TO CYELAND DAT BK. 2, 565, 2036224 DEEDS (A) WES D. ÉG. CEANET OR, NS 96,623 JUE 602.200 132 7C4,500 WIL (90.00 00 E 1300 X6/2 Lot 1300 2640 00 = 2 (90, 0= 0,2, VOL. 55, 56, (2d) 590.00.00.M 5/2 100 1300 2640.00 = 2 (Pa. 05 0.7. VOL. 55, 56. 62A) ( SCACKE : 1 = 201) 120.00 9 = 5/8 XXX Pxx(G) W/ XX CAP 590°00°W 701,500 Enc ( = 2/2004 922 (PD.) 1300 BLAY STEPHED FROM SALTY MADE M. CASTO, EST AL. SW COE. LOT 1300 05 THE MICHAEL P. ゴルベニ 29、2001、3少: 08.55, 96.622 BERRY MINCO TERMES ADD OR. 160, 70,233 ECOS. CON SYDENELLE CONTRACTOR COCKO

### DESCRIPTION OF SURVEY FOR MR. SYD WAHL & MR. HARLEY RITTGERS

Being the S 1/2 of Lot No. 1300 of the Mingo Terrace Addition to the City of Logan as delineated in Plat Bk. 2, Pgs. 203 & 204, Hocking Co. Recorders Office, situated in Sec. 11, Falls Twp., t-14N, R-17W, Hocking Co., Ohio, and being more particularly described as follows:

Beginning at an iron pin found on the SW corner of said Lot 1300;

Thence, with the east line of a 10.0 ft. wide alley, N 0 degrees 00' 00" W a distance of 22.00 ft. to an iron pin set;

Thence, with a new line, N 90 degrees 00' 00" E a distance of 120.00 ft. to an iron pin set on the west right-of-way line of Mingo St.;

Thence, with said right-of-way line, S 0 degrees 00' 00" E a distance of 22.00 ft. to an iron pin found on the SE corner of said Lot 1300;

Thence S 90 degrees 00' 00" W a distance of 120.00 ft. to the place of beginning, containing 2640.00 square feet, more or less, and being subject to all valid easements.

Cited bearings are based on the south line of Lot 1300 as running S 90 degrees 00' 00" W.

All iron pins described as being set are 5/8" X 30" with an attached plastic identification cap.

The above description is the result of an actual survey made by Michael P. Berry, Ohio Registered Surveyor No. 6803, on June 29, 2001.

\* a roved - Mathematically . . . . . . Office

77 WB DATE 8-17-01

Michael P. Berry

### DESCRIPTION OF SURVEY FOR MR. SYD WAHL & MR. HARLEY RITTGERS

Being the N 1/2 of Lot No. 1300 of the Mingo Terrace Addition to the City of Logan as delineated in Plat Bk. 2, Pgs. 203 & 204, Hocking Co. Recorders Office, situated in Sec. 11, Falls Twp., T-14N, R-17W, Hocking Co., Ohio, and being more particularly described as follows:

Beginning at an iron pin found on the NW corner of Lot No. 1300;

Thence N 90 degrees 00' 00" E a distance of 120.00 ft. to an iron pin set on the NE corner of said lot;

Thence, with the west right-of-way line of Mingo St., S 0 degrees 00' 00" E a distance of 22.00 ft. to an iron pin set;

Thence, with a new line, S 90 degrees' 00' 00" W a distance of 120.00 ft. to an iron pin set on the east right-of-way line of a 10.0 ft. wide alley;

Thence, with said right-of-way line, N 0 degrees 00' 00" W a distance of 22.00 ft. to the place of beginning, containing 2640.00 square feet, and being subject to all valid easements.

Cited bearings are based on the south line of Lot 1300 as running S 90 degrees 00' 00" W.

All iron pins described as being set are 5/8" X 30" with an attached plastic identification cap.

The above description is the result of an actual survey made by Michael P. Berry, Ohio Registered Surveyor No. 6803, on June 29, 2001.

Thed - Methematically ing County Engineer's Office

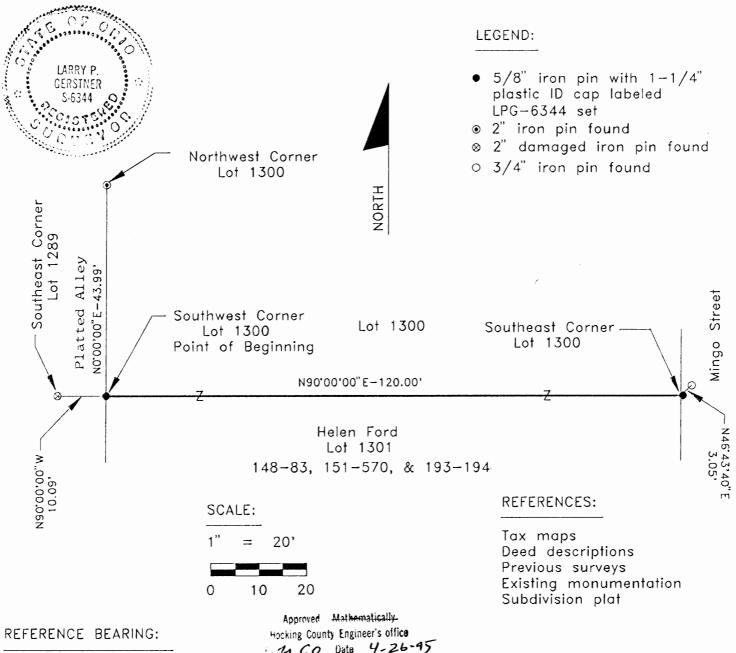
77 W B. DATE 8-17-01

Michael P. Berry

#6803

### PLAT OF A 120.00 LONG PROPERTY LINE FOR DOUGLAS CRANE

Situated in the City of Logan, Falls Township, Hocking County, Ohio; being a 120.00 foot long property line; being the South line of Lot 1300 of the Mingo Terrace Addition to Logan as recorded in Village Plat Book 2, Pages 203 and 204, Hocking County Recorder's Office; being part of Section 11, Township 14, Range 17.



4-26-95 60 Date

The South line of Lot 1300 as North 90 degrees 00 minutes 00 seconds East.

I hereby certify that an actual survey was made under my supervision of the premises shown hereon on the 24th day of April, 1995 and that the plat is a correct representation of the premises as described by said survey.

Registered Surveyor No. 6344

Survey by: Larry P. Gerstner Engineering and Surveying 119 West Main St., Logan, Ohio 43138

Situated in the City of Logan, Falls Township, Hocking County, Ohio; being a 120.00 foot long property line; being the South line of Lot 1300 of the Mingo Terrace Addition to Logan as recorded in Village Plat Book 2, Pages 203 and 204, Hocking County Recorder's Office; being part of Section 11, Township 14, Range 17; and being more particularly described as follows:

Beginning at a 5/8" iron pin set at the Southwest corner of said Lot 1300, from which a 2" iron pin found at the Northwest corner of said Lot 1300 bears North 0 degrees 00 minutes 00 seconds West at a distance of 43.99 feet and a damaged 2" iron pin found at the Southeast corner of Lot 1289 of the City of Logan bears North 90 degrees 00 minutes 00 seconds East at a distance of 10.09 feet;

thence with the South line of said Lot 1300 North 90 degrees 00 minutes 00 seconds East a distance of 120.00 feet to a 5/8" iron pin set at the Southeast corner of said Lot 1300, from which a 3/4" iron pin found bears North 46 degrees 43 minutes 40 seconds East at a distance of 3.05 feet, being the end of a 120.00 foot long property line, and subject

to any public or private easements of record.

The above 120.00 foot long line survey is intended to describe all of the South boundary of Lot 1300 of the City of Logan as deeded to Helen Ford, deed reference Volumes 148, 151, and 193, Pages 83, 570, and 194, Hocking County Recorder's Office. This survey was based upon information obtained from tax maps, deed descriptions, previous surveys, existing monumentation, and a subdivision plat. The reference bearing for this survey is the South line of Lot 1300 as North 90 degrees 00 minutes 00 seconds East. All iron pins set by this survey are capped by a 1-1/4" plastic identification cap labeled LPG-6344. The above described property was surveyed by Larry P. Gerstner, Ohio Registered Surveyor No. 6344, on April 24, 1995.

Approved Mathamatically—
Hocking County Engineer's office

M CO Date 4-26-95

Law & Venter



Survey by:
Larry P. Gerstner - Engineering and Surveying
119 West Main Street, Logan, Ohio 43138 385-4260

16

P+Ld7 Sec 11 Falls Twp

N 72°-19'E 198.00 0.030c

N 72°-19'E 198.00 0.030c

N 72°-19'E 198.00 0.030c

N 18-55'W 5.66'

Donated, June 1982, by ALEERT W. SEABRIGHT, P.E., P.C. COUNTY ENGINEER 1949 - 198

Logan Corp Line

Yyran Radia from Wilson
PH Lot of Socia Falls Township

M.W. Leabright Mand 91955

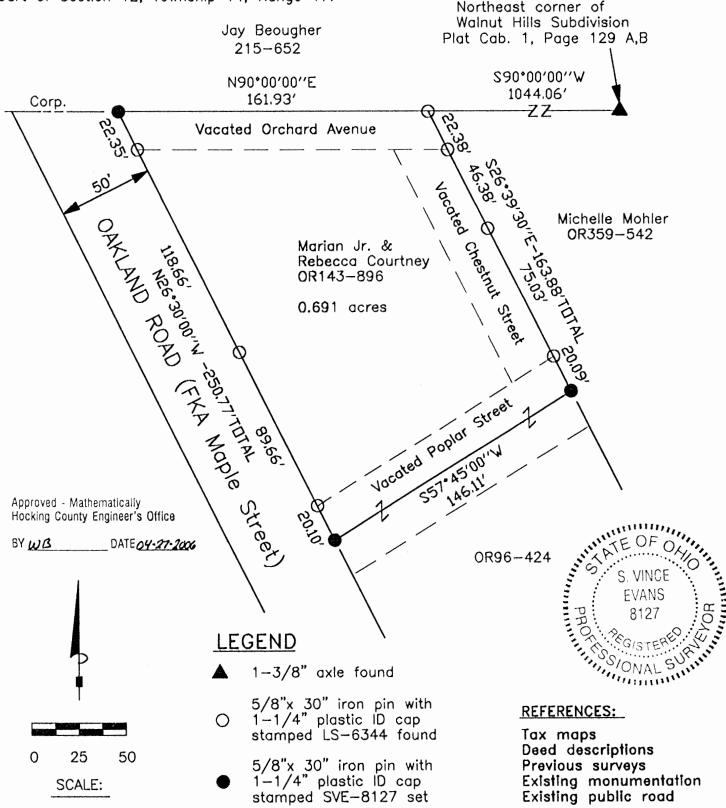
### VYRON REDICK FROM WILSON PART OF LOT 7, SECTION 11, FALLS TWP.

Being a part of Lot 7, Section 11, Falls Township, T14N, R17W, Hocking County and State of Ohio, and further described as follows:

Beginning at the Northeast corner of the tract of land owned by the Grantee herein (Volume 100, Page 85) which bears East 180 feet 7 inches and North 22° - 02' West 152.96 feet from the intersection of the East line of Mulberry Street, Logan, with the Logan Corporation line; thence along the North line of said tract of the Grantee herein, South 74° - 05' West 199 feet and passing an iron pin at 164.89 feet to a point; thence North 15° - 55' West 5.66 feet to a point; thence North 72° - 19' East 198.44 feet to an iron pin; thence South 22° - 17' East 11.10 feet to the place of beginning, containing .03 Acres.

### PLAT OF A 0.691 ACRE TRACT FOR JAY BEOUGHER

Situated in the City of Logan, Falls Township, Hocking County, Ohio; being all of Lots 48, 49 and 50; being part of vacated Chestnut Street; being part of vacated Orchard Avenue; being part of vacated Poplar Street; all of the Oakland Subdivision of the City of Logan as recorded in Village Plat Book 1, Page 94 and 95, Hocking County Recorder's Office; being part of Section 12, Township 14, Range 17.



### REFERENCE BEARING:

50'

The North line of Walnut Hills Subdivision as South 90 degrees 00 minutes 00 seconds West. Bearings are based upon an assumed meridian and are to denote angles only.

### CERTIFICATION:

I hereby certify that an actual survey was made under my supervision of the premises shown hereon on the 24th day of April , 2006 and that the plat is a correct representation of the premises as described by said survey.

Registered Surveyor No. 8127

Survey by:

SVE Surveying — S. Vince Evans P.S. 8127 37381 Davis Chapel Road, Logan, Ohio 43138 Phone (740) 380—3884 FAX (740) 380—0134

# THIS PAGE LEFT BLANK

INTENTIONALLY

### SURVEY DESCRIPTION OF A 0.691 ACRE TRACT FOR JAY BEOUGHER

Situated in the City of Logan, Falls Township, Hocking County, Ohio; being all of Lots 48, 49 and 50; being part of vacated Chestnut Street; being part of vacated Orchard Avenue; being part of Poplar Street; all of the Oakland Subdivision of the City of Logan as recorded in Village Plat Book 1, Page 94 and 95, Hocking County Recorder's Office; being part of Section 12, Township 14, Range 17; and being more particularly described as follows:

Being all of said Lots and said vacated streets as described in deed book Volume OR143, Page 896 to Marian Jr. and Rebecca Courtney.

Commencing at a 1-3/8" axle found at the Northeast corner of Walnut Hills Subdivision as recorded in Plat Cabinet 1, Page 129 A,B;

Thence with the North line of Walnut Hills Subdivision, South 90 degrees 00 minutes 00 seconds West a distance of 1044.06 feet to a 5/8" iron pin with 1-1/4" plastic ID cap stamped LS-6344 found, and being the point of **Beginning** of the tract of land to be described;

Thence with the east line of Oakland Subdivision, South 26 degrees 39 minutes 30 seconds East a distance of 163.88 feet to a 5/8" iron pin set in the centerline of vacated Poplar Street, passing a 5/8" iron pin with 1-1/4" plastic ID cap found at a distance of 22.38 feet, 68.76 feet, and 143.79 feet;

Thence with the centerline of vacated Poplar Street, South 57 degrees 45 minutes 00 seconds West a distance of 146.11 feet to a 5/8" iron pin set on the east line of Oakland Road;

Thence with the east line of Oakland Road, North 26 degrees 30 minutes 00 seconds West a distance of 250.77 feet to a 5/8" iron pin set, passing a 5/8" iron pin with 1-1/4" plastic ID cap stamped LS-6344 found at a distance of 20.10 feet, 109.76 feet, and 228.42 feet;

Thence with the North line of Oakland Subdivision, North 90 degrees 00 minutes 00 seconds East a distance of 161.93 feet to the point of beginning and containing 0.691 acres, more or less, subject to any public or private easements of record.

The above 0.691 acre survey was based upon information obtained from tax maps, deed descriptions, previous surveys, existing monumentation, and an existing public road. The reference bearing for this survey is the North line of Walnut Hills Subdivision as South 90 degrees 00 minutes 00 seconds West. Bearings are based upon an assumed meridian and are to denote angles only.

All iron pins set by this survey are 5/8" by 30" and are capped by a 1-1/4" plastic identification cap stamped "SVE-8127".

The above described property was surveyed by S. Vince Evans, Ohio Registered Surveyor No. 8127, on April 24, 2006.

S. Vince Evans, P. S. 8127

in and

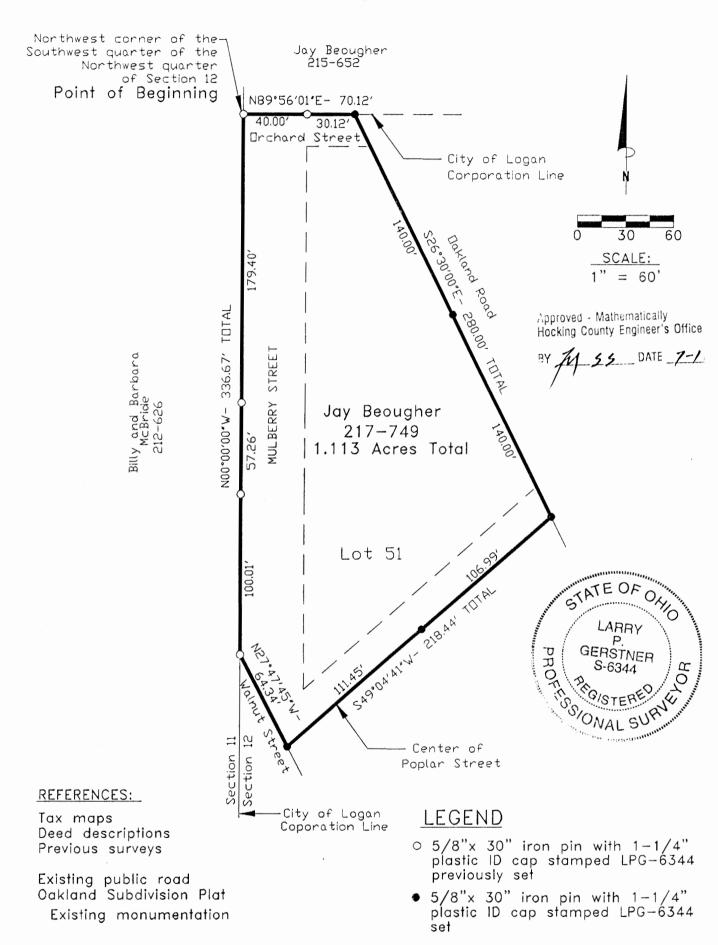
Survey by: SVE Surveying

S. Vince Evans, P. S. 8127 37381 Davis Chapel Road Logan, Ohio 43138 Phone (740) 380-3884 FAX (740) 380-0134 Approved - Mathematically Hocking County Engineer's Office

BY <u>WB</u> DATE <u>04-27-2</u>

PLAT OF A 1.113 ACRE TRACT FOR JAY BEOUGHER LET 51

Situated in the City of Logan, Falls Township, Hocking County, Ohio; being all of Lot 51 of the Oakland Subdivision of the City of Logan as recorded in Village Plat Book 1, Page 94, Hocking County Recorder's Office and being part of Mulberry Street, Poplar Street, Orchard Avenue and all of Section 12, Township 14, Range 17.



### REFERENCE BEARING:

The West Line of the Southwest quarter of the Northwest quarter of Section 12 as North 0 degrees 00 minutes 00 seconds West. Bearings are based upon an assumed meridian and are to denote angles only.

### CERTIFICATION:

I hereby certify that an actual survey was made under my supervision of the premises show hereon on the 22th day of June, 2000 and that the plat is a correct representation of the premises as described by said survey.

Registered Surveyor No. 63

Logan City

Survey by:

Larry P. Gerstner — Engineering and Surveying 9 East Second Street, Suite A, Logan, Ohio 43138 (740) 385-4260

### SURVEY DESCRIPTION OF A 1.113 ACRE TRACT FOR JAY BEOUGHER

Situated in the City of Logan, Falls Township, Hocking County, Ohio; being all of Lot 51 of the Oakland Subdivision of the City of Logan as recorded in Village Plat Book 1, Page 94, Hocking County Recorder's Office and being part of Mulberry Street, Poplar Street, and Orchard Avenue and all of Section 12, Township 14, Range 17; and being more particularly described as follows:

Beginning at a 5/8" iron pin previously set at the Northwest corner of the Southwest quarter of the Northwest quarter of Section 12; thence leaving the West line of Section 12 and with the City of Logan Corporation line and the North line of Mulberry and Orchard Streets North 89 degrees 56 minutes 01 second East a distance of 70.12 feet to a 5/8" iron pin set and passing a 5/8" iron pin previously set at a distance of 40.00 feet;

thence going into the City of Logan and across Orchard Street and with the West line of Oakland Road and the East line of said Lot 51 South 26 degrees 30 minutes 00 seconds East a distance of 280.00 feet to a 5/8" iron pin set in the center of Poplar Street and passing a 5/8" iron pin set at a distance of 140.00 feet;

thence leaving the West line of Oakland Road and with the center of Poplar Street South 49 degrees 04 minutes 41 seconds West a distance of 218.44 feet to a 5/8" iron pin set on the East side of Walnut Street and passing a 5/8" iron pin set at a distance of 106.99 feet;

thence leaving the center of Poplar Street and with the East side of Walnut Street and the South line of Mulberry Street North 27 degrees 47 minutes 45 seconds West a distance of 64.34 feet to a 5/8" iron pin previously set on the West line of Section 12 and the City of Logan Corporation line and the West side of Mulberry Street;

thence with the West line of Section 12 and the City of Logan Corporation line and the West side of Mulberry Street North 0 degrees 00 minutes 00 seconds West a distance of 336.67 feet to the point of beginning, passing 5/8" iron pins previously set at distances of 100.01 feet and 157.27 feet, containing 1.113 acres more or less, and subject to any public easement of Mulberry Street, Poplar Street, Orchard Avenue, and any other public or private easements of record.

The above 1.113 acre survey is intended to describe all of the Lot 51 of Oakland Subdivision as deeded to Jay Beougher, deed reference Volume 217, Page 749, Hocking County Recorder's Office and part of Mulberry Street, Poplar Street, and Orchard Avenue all of the City of Logan. This survey was based upon information obtained from tax maps, deed descriptions, previous surveys, existing monumentation, the Oakland Subdivision Plat, and existing public roads. The reference bearing for this survey is the West line of the Southwest quarter of the Northwest quarter of Section 12 as North 0 degrees 00 minutes 00 seconds West. Bearings are based upon an assumed meridian and are to denote angles only. All iron pins set by this survey or previously set are 5/8" by 30" and are capped by a 1-1/4" plastic identification cap stamped LPG-6344. The above described property was surveyed by Larry P. Gerstner, Ohio Registered Surveyor No. 6344, on June 22, 2000.

> Approved - Mathematically Hocking County Engineer's Office

JEOF ONIO

LARRY

BERSTNER

Survey by:

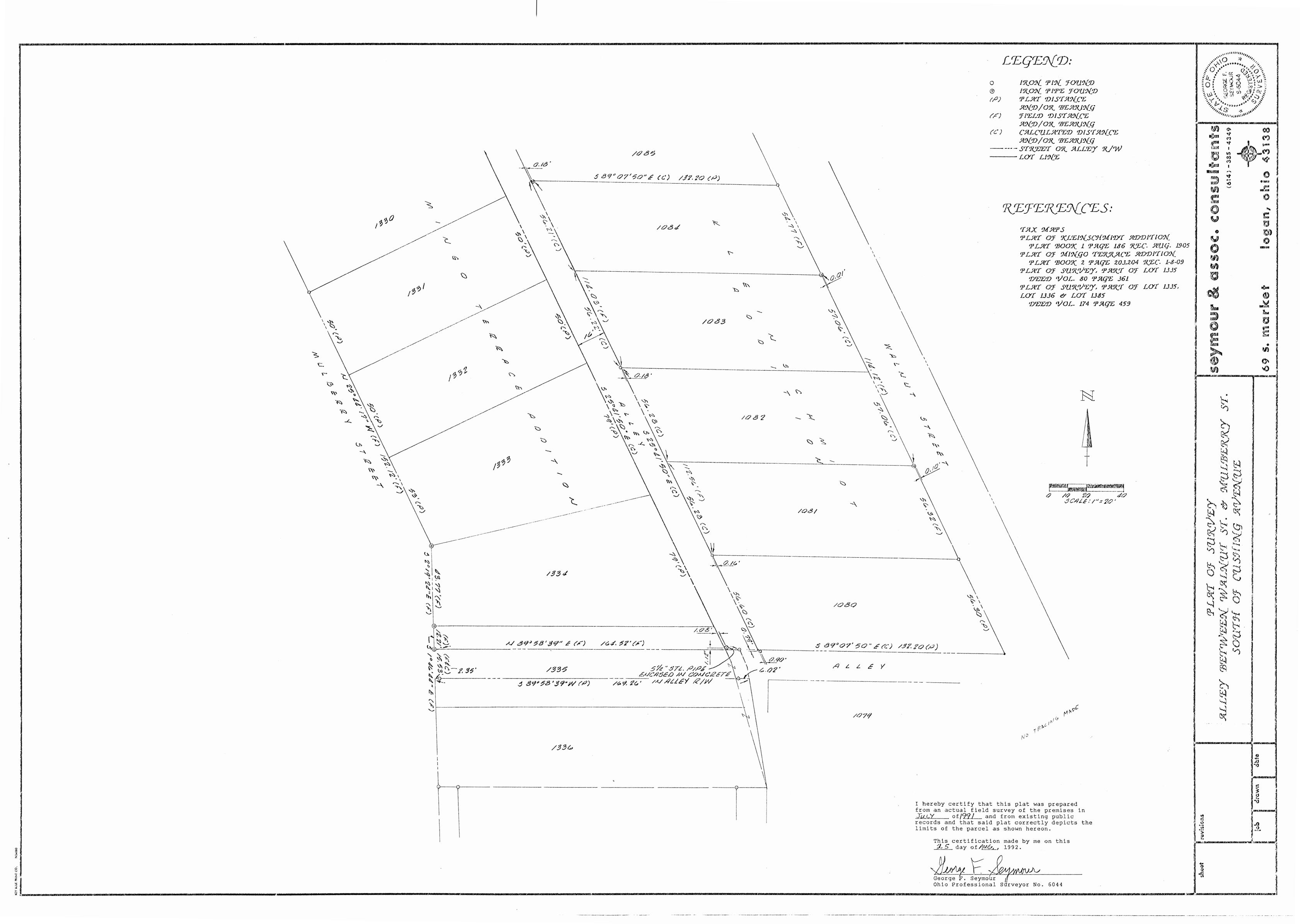
CONNAL SULPHIED Larry P. Gerstner - Engineering and Surveying 9 East Second Street, Suite A, Logan, Ohio 43138

any P. Denter

# THIS PAGE LEFT BLANK

INTENTIONALLY


BEING A PART OF LOT 1335 OF THE MINGO TEARACE ADDITION TO THE CITY OF LOGAN AS RECORDED IN IRON PIPE FOUND N.W. COR. LOT 1334 DEED BOOK 80 AT PAGE 361, HOCKING COUNTY RECORDERS OFFICE; 1"= 20 Approved - Mathematically LOT 1334 Hocking County Engineer's office Date 3-20-84 O: IRON PIN WI.D. CAP SET (MINGO TERRACE ADDITION) \*NOTRANSFER WITHOUT DESCRIPTION STRON PIN OR PIPE OHLO ? KENNETH' SYLVIA STUART 180-84 TRON PIPE FOUND S.W. COR. LOT 1334 LOT 1334 William R. Shaw & Associates, LOT 1335 IRON PIPE IAON PIN SET FOUND N 89° 58' 39"E 164.52 S 25° 17' 20'E CETT OF LOGAN -5 9°00' 58"E 2598.31 sq. FT. EDGE BLACKTOP IRON PIN FRON PIN FOUND 0.0596 Ac. Consulting Engineers S 89° 58' 39" W 169.26 -2.35 LOT 1335 LOT 1334 LEACH 174- 459 LOT 1336 MINGO TERRACE ADDITION TO THE CITY OF LOGAN TRON PIN FOUND 5,w. (or. Lot 1336 2 10.54" H89"59'01"W LOT 1334 LOT 1385 IRON PIN FOUND IRON PIN FOUND N.E. COR. LOT 1385 PLAT PREPARED FROM AN ACTUAL SURVEY MADE MARCH 16,1984 BY: OHTO REGISTERED SURVEYOR NO. 6650



D'H.Kanode East Half. 15 C. Kanode Residue . NORTH PART West Half 1,202500. Residue NORTH PART LOT 1 1.20250 PLAT RESIDUE NORTH PART LOT 7 SECTIONH FALLS TOWNSHIP Hocking County Ohio LIVISION INTO TWO EQUAL PARTS Division Line Parallal to County Road. Donated, June 1982, by Jeale 1"=100' ALBERT W. SEABRIGHT, P.E., P.S. COUNTY ENGINEER 1949 - 1964 115/1/2 Edward Kanode. Propored by Wilealmell. May 201952

## Edvard Kanode West Half of North Part of Lot 7, Section 11 Falls Two.


Being the residue of the West half of the North part of Lot 7, Section 11, Falls To nship, T14N, R17W, Hocking County and State of Ohio, as recorded in Volume 33, Page 553, Hocking County Deed Record, and further described as follows: beginning at the north end of the division line between the said West half of the North part of Lot 7, and the East half of said residue, and being South 64° - 00' West 302.08 feet from the northeast corner of said Lot 7; thence on said division line South 32° - 00' East 229.60 feet to the south line of said north part of Lot 7; thence on the said South line, South 70° -45! West 223.80 feet to the Campbell & Stoughton R/W as recorded in Volume 49, Page 558, said Deed Record; thence on said R/W, North 37° -32' West 106.04 feet and North 32° - 00' West 130.66 feet to the northwest corner of the 32 feet strip conveyed to Mary Kanode by Campbel' as recorded in Volume 49, Page 557, said Deed Record; thence along said 32 feet strip, North 64° - 00' East 113.5 feet; thence on the east side of said 32 feet strip South 32° - 00' East 32 feet to the north line of said Lot 7; thence on the said North line of Lot 7, North 64° - 00' East 116.22 feet to the place of beginning, containing 1.2025 Acres, more or less.



### Edward Kanode East Half, North Part Lot 7, Sec. 11 Falls Tup.

Being the residue of the east part of the north part of Lot 7, Section 11, Falls Township, T14N, R17W, Hocking County, State of Ohio, as recorded in Volume 33, Page 553, Hocking County Deed Record, and further described as follows: Beginning at the Northeast corner of said Lot 7; thence along the County Road, South 32° - 00' East 100.98 feet to the north line of the Herman Kanode lot as recorded in Volume 60, Page 126, said Deed Record; thence South 70° - 45' West 137 feet to the northwest corner of the said Herman Kanode lot; thence on the west line of the said Herman Kanode lot; the west line of the Grace Kanode lot as recorded in Volume 60, Page 59, said Deed Record; and the vest line of the Tom Ucker lot as recorded in Volume 59, Page 503, said Deed Record, South 32° - 00' East 165 feet to the south line of said north part of Lot 7; thence on the said south line of the north part of Lot 7; South 70° - 45' West 171 feet to southwest corner of the tract herein being conveyed; thence North 32° - 00' West 229.60 feet on the division line between the east and west parts of said north part of Lot 7; thence on the north line of said Lot 7, North 64° - 00' East 302.08 feet to the place of beginning, containing 1.2025 Acres, more or less.

Leaning 1.2025 Acres, more or less.



### Seymour-Shaw & Associates, Inc.

Car			F		S.	Surveyor	
Cor	เรนเเน	na	Ena	uneers	$\mathbf{G}$	Surveyor	·S

WILLIAM R. SHAW, P.E. GEORGE F. SEYMOUR. P.S.

PHONE 614 - 385-4349 815 WALHONDING AVE. LOGAN, OHIO 43138

Description of Survey for R. Davis

Being a part of Lot 1082 of the "Kleinschmidt Addition" to the City of Logan situate in Section 12, T14N, R17W, Falls Township, Hocking County, State of Ohio, and more particularly described as follows:

Beginning at an iron pipe found on the southeast corner of Lot 1082 of the "Kleinschmidt Addition" as recorded in Plat Book 1 at page 186, Hocking County Recorder's Office;

Thence with the south line of Lot 1082, North 85° 40' West a

distance of 38.40 feet to a point;

Thence leaving the south line of Lot 1082, North 67% 55' 30" East, passing through a 5/8" iron pin with a 2" aluminum identification cap at 1.43 feet, going a total distance of 34.35 feet to a 5/8" iron pin with a 2" aluminum identification cap set on the east line of Lot 1082;

Thence with the east line of Lot 1082, South 22° 14' East a distance of 17.08 feet to the place of beginning, containing 293.30 square feet, more or less.

The above described tract was surveyed by George F. Seymour, Ohio Registered Surveyor No. 6044, December 11, 1980.

Leong V. Sugmour

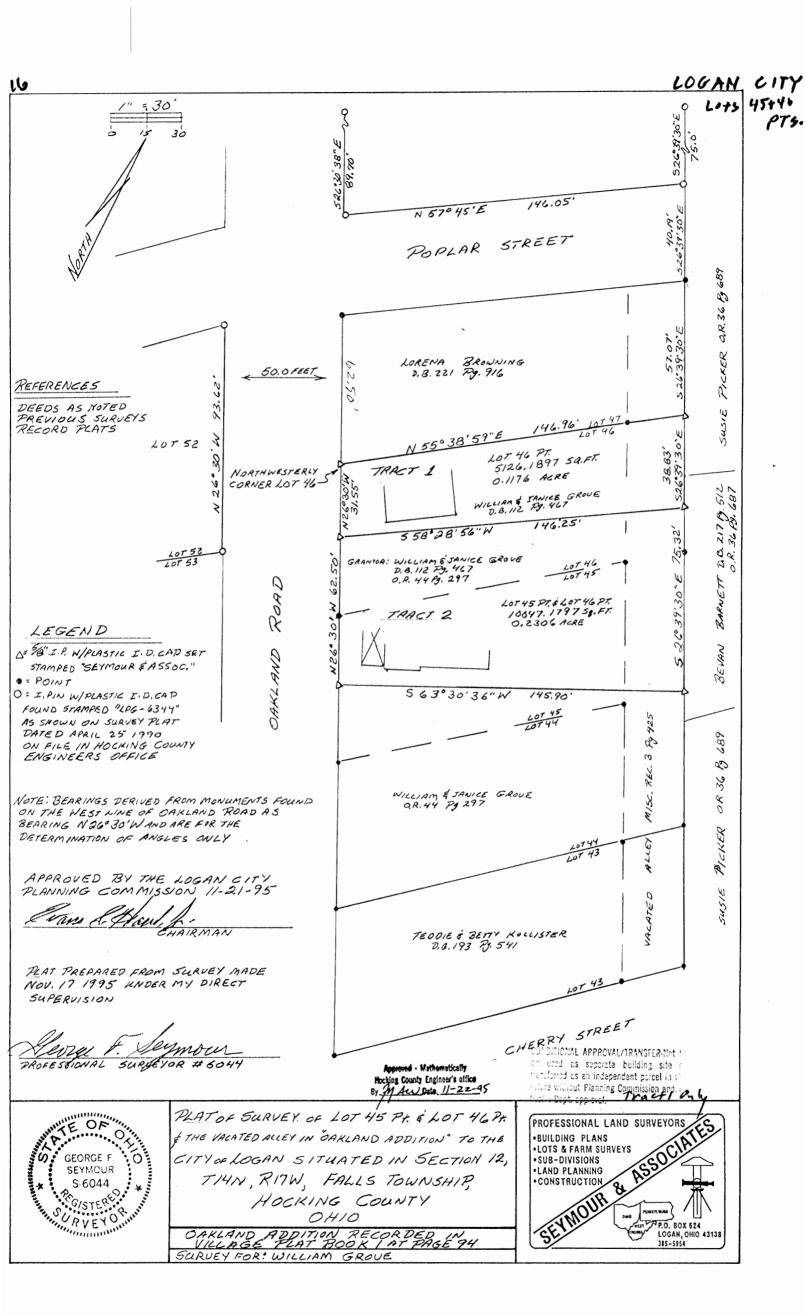
Approved - Mathematically

Hocking County Engineer's Office

6 141-16 Date 1-5-80

\* MUST BE appeared by City Planning Commission of sold s a tract to anyone.

EMPONENT CONTRACTOR OF LANCE OF



#### EXHIBIT "A"

Being a part of the tract of land that is now or formerly in the name of William and Janice Grove as recorded in Deed Book 112 at page 467 and Official Record 44 at page 297, Hocking County Recorder's Office, said tract being part of Lots 45 & 46 in the "Oakland Addition" to the city of Logan as recorded in Plat Book 1 at page 94, and a part of the vacated alley as recorded in Miscellaneous Record 3 at page 424, situated in Section 12, T14N, R17W, Falls Township, Hocking County, State of Ohio and being more particularly described as follows:

Beginning at a 5/8" x 30" iron pin with a plastic identification cap set on the west line of Lot 46 and on the east right of way line of Oakland Road from which the northwest corner of said lot bears North 26 degrees 30 minutes West a distance of 31.55 feet;

Thence leaving said right of way line and the west line of Lot 46, North 58 degrees 28 minutes 56 seconds East a distance of 146.25 feet a  $5/8" \times 30"$  iron pin with a plastic identification cap set on the east line of "Oakland Addition";

Thence along the east line of said addition, South 26 degrees 39 minutes 30 seconds East a distance of 75.32 feet to a 5/8" x 30" iron pin with a plastic identification cap set;

Thence leaving the east line of said addition, South 63 degrees 30 minutes 36 seconds West a distance of 145.90 feet to a 5/8" x 30" iron pin with a plastic identification cap set on the west line of Lot 45;

Thence along the west line of Lot 45 and Lot 46, North 26 degrees 30 minutes West a distance of 62.50 feet to the place of beginning, containing 0.2306 acre, more or less, and subject to all easements of record.

All 5/8" X 30" iron pins with plastic identification caps set are stamped "Seymour & Associates".

The bearings used in the above described tract were based on the monuments found on the west line of Oakland Road as set by Larry P. Gerstner from a plat dated April 25, 1990 and bearing North 26 degrees 30 minutes West and are for the determination of angles only.

The above described tract was surveyed by George F. Seymour, Ohio Professional Surveyor No. 6044, November 17, 1995.

Approved - Mathematically
Hocking County Engineer's office
By 34 Av. Date. 11-22-45

### EXHIBIT "A"

Being a part of the tract of land that is now or formerly in the name of William and Janice Grove as recorded in Deed Book 112 at page 467, Hocking County Recorder's Office, said tract being part of Lot 46 in the "Oakland Addition" to the city of Logan as recorded in Plat Book 1 at page 94 and a part of the vacated alley as recorded in Miscellaneous Record 3 at page 424, situated in Section 12, T14N, R17W, Falls Township, Hocking County, State of Ohio and being more particularly described as follows:

Beginning at a 5/8" x 30" iron pin with a plastic identification cap set on the northwest corner of Lot 46 in the "Oakland Addition" and on the east right of way line of Oakland Road;

Thence leaving said right of way line and along the northerly line of Lot 46 and an extension thereof, North 55 degrees 38 minutes 59 seconds East a distance of 146.96 feet to a 5/8" x 30" iron pin with a plastic identification cap set on the east line of "Oakland Addition";

Thence along the east line of said addition, South 26 degrees 39 minutes 30 seconds East a distance of 38.83 feet to a 5/8" x 30" iron pin with a plastic identification cap set;

Thence leaving the east line of said addition, South 58 degrees 28 minutes 56 seconds West a distance of 146.25 feet to a 5/8" x 30" iron pin with a plastic identification cap set on the west line of Lot 46;


Thence along the west line of Lot 46, North 26 degrees 30 minutes West a distance of 31.55 feet to the place of beginning, containing 0.1176 acre, more or less, and subject to all easements of record.

All 5/8" X 30" iron pins with plastic identification caps set are stamped "Seymour & Associates".

The bearings used in the above described tract were based on the monuments found on the west line of Oakland Road as set by Larry P. Gerstner from a plat dated April 25, 1990 and bearing North 26 degrees 30 minutes West and are for the determination of angles only.

The above described tract was surveyed by George F. Seymour, Ohio Professional Surveyor No. 6044, November 17, 1995.

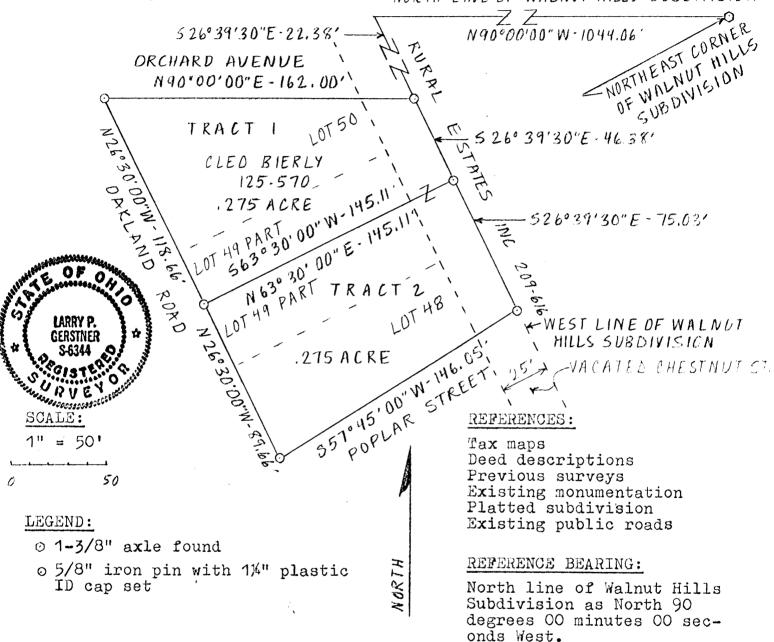
the DITTO ML APPROVAL/IRANOPER-M of the discount of the superate English size of the superate and the superate of the superate



FOR MARVIN MONROE Oakland

Situated in the City of Logan, Falls Township, Hocking County, Ohio; being all of Lot 48, 49 and 50, and part of a vacated Chestnut Street, all of the Oakland Subdivision of the City of Logan as recorded in Village Plat Book 1, Page 94, Hocking County Recorder's Office; being part of Section 12, Township 14, Range 17.

NORTH LINE OF WALNUT HILLS SUBLIVISION



I hereby certify that an actual survey was made under my supervision of the premises shown hereon on the 25th day of April, 1990 and that the plat is a correct representation of the premises as described by said survey.

Approved - Mathematically
Hooking County To the Add

By #1.4 W. 4-25-40

CONDITIONAL APPROVAL/TRANSFER-Not to be used as separate building site or transferred as an independent parcel in the future without Planning Commission and/crhealth Dept. approval. On Lot 49713

Registered Surveyor No. 6344

Survey by:

Larry P. Gerstner - Engineering and Surveying 119 West Main St., Logan, Ohio 43138 385-4260

Situated in the City of Logan, Falls Township, Hocking County, Ohio; being all of Lot 50, part of Lot 49, and part of a vacated Chestnut Street, all of the Oakland Subdivision of the City of Logan as recorded in Village Plat Book 1, Page 94, Hocking County Recorder's Office; being part of Section 12, Township 14, Range 17; and being more particularly described as follows:

Commencing for reference at a 1-3/8" axle found at the Northeast corner of Walnut Hills Subdivision, which is also the Northeast corner of Lot 57 of Walnut Hills Subdivision; thence with the North line of Walnut Hills Subdivision North 90 degrees 00 minutes 00 seconds West a distance of 1044.06 feet to a point; thence leaving the North line of Walnut Hills Subdivision and with the West line of Walnut Hills Subdivision South 26 degrees 39 minutes 30 seconds East a distance of 22.38 feet to a 5/8" iron pin set and being the point of Beginning of the tract of land to be described:

thence continuing with the West line of Walnut Hills Subdivision South 26 degrees 39 minutes 30 seconds East a distance of 46.38 feet to a 5/8" iron pin set;

thence leaving the West line of Walnut Hills Subdivision South 63 degrees 30 minutes 00 seconds West a distance of 145.11 feet to a 5/8" iron pin set on the West line of Lot 49 of the Oakland Subdivision;

thence with the West line of Lots 49 and 50 of the Oakland Subdivision North 26 degrees 30 minutes 00 seconds West a distance of 118.66 feet to a 5/8" iron pin set at the Northwest corner of Lot 50 of the Oakland Subdivision;

thence with the North line of Lot 50 of the Oakland Subdivision extended North 90 degrees 00 minutes 00 seconds East a distance of 162.00 feet to the point of beginning containing .275 acres more or less, subject to any public and private easements of record.

The above .275 acre survey is intended to describe all of Lot 50, part of Lot 49, and part of a vacated Chestnut Street, all of Oakland Subdivision of the City of Logan as deeded to Cleo Bierly, deed reference Volume 125, Page 570, Hocking County Recorder's Office. This survey was based upon information obtained from tax maps, deed descriptions, previous surveys, existing monumentation, a platted subdivision, and existing public roads. The reference bearing for this survey is the North line of Walnut Hills Subdivision as North 90 degrees 00 minutes 00 seconds West. All iron pins set by this survey are capped by a 1-1/4" plastic identification cap. The above described property was surveyed by Larry P. Gerstner, Ohio Registered Surveyor No. 6344, on April 25, 1990.

Yang P. Vanha

Approved - Malhematically
Hooking County Engineer's office
By MAW Solo 4-25-90

CONDITIONAL APPROVAL/TRANSFER-Not to be used as separate building site or transferred as an independent parcel in the future without Planning Commission and co-

Py E Survey by:

Larry P. Gerstner - Engineering a

Larry P. Gerstner - Engineering and Surveying 119 West Main Street, Logan, Ohio 43138 385-4260

mentalista per foil

LARRY P.

Situated in the City of Logan, Falls Township, Hocking County, Ohio; being all of Lot 48, part of Lot 49, and part of a vacated Chestnut Street, all of the Oakland Subdivision of the City of Logan as recorded in Village Plat Book 1, Page 94, Hocking County Recorder's Office; being part of Section 12, Township 14, Range 17; and being more particularly described as follows:

Commencing for reference at a 1-3/8" axle found at the Northeast corner of Walnut Hills Subdivision, which is also the Northeast corner of Lot 57 of Walnut Hills Subdivision; thence with the North line of Walnut Hills Subdivision North 90 degrees 00 minutes 00 seconds West a distance of 1044.06 feet to a point; thence leaving the North line of Walnut Hills Subdivision and with the West line of Walnut Hills Subdivision South 26 degrees 39 minutes 30 seconds East a distance of 68.76 feet to a 5/8" iron pin set, passing a 5/8" iron pin set at a distance of 22.38 feet, and being the point of Beginning of the tract of land to be described;

thence continuing with the West line of Walnut Hills Subdivision South 26 degrees 39 minutes 30 seconds East a distance of 75.03 feet to a 5/8" iron pin set;

thence leaving the West line of Walnut Hills Subdivision and with the South line of Lot 48 of Oakland Subdivision South 57 degrees 45 minutes 00 seconds West a distance of 146.05 feet to a 5/8" iron pin set at the Southwest corner of Lot 48 of Oakland Subdivision;

thence with the West line of Lots 48 and 49 of the Oakland Subdivision North 26 degrees 30 minutes 00 seconds West a distance of 89.66 feet to a 5/8" iron pin set;

thence North 63 degrees 30 minutes 00 seconds. East a distance of 145.11 feet to the point of beginning containing .275 acres more or less, subject to any public and private easements of record.

The above .275 acre survey is intended to describe all of Lot 48, part of Lot 49, and part of a vacated Chestnut Street, all of Oakland Subdivision of the City of Logan as deeded to Cleo Bierly, deed reference Volume 125, Page 570, Hocking County Recorder's Office. This survey was based upon information obtained from tax maps, deed descriptions, previous surveys, existing monumentation, a platted subdivision, and existing public roads. The reference bearing for this survey is the North line of Walnut Hills Subdivision as North 90 degrees 00 minutes 00 seconds West. All iron pins set by this survey are capped by a 1-1/4" plastic identification cap. The above described property was surveyed by Larry P. Gerstner, Ohio Registered Surveyor No. 6344, on April 25, 1990.

Approved - Mathematically

Hecking County Engineer's of

LARRY P.

GERSTNER

LOS AVEY

Es / AW 4-25-90

CONDITIONAL APPROVAL/TRANSFER-Not to be used as separate building site or transferred as an independent parcel in the future without Planning Commission and/or health Dept. approval. Ou Lot 41PPs

Survey by:

Hany P. Vests

Larry P. Gerstner - Engineering and Surveying 119 West Main Street, Logan, Ohio 43138 385-4260

522°-17'E 401' " Corp. Line East 180'. 7" Donated, June 1982, by 418ERT W. SEABRIGHT, P.E., P COUNTY ENGINEER 1949 - 190 SKETCH B. Redick From Kennoth Deken trip off South side Reter Land

reporation

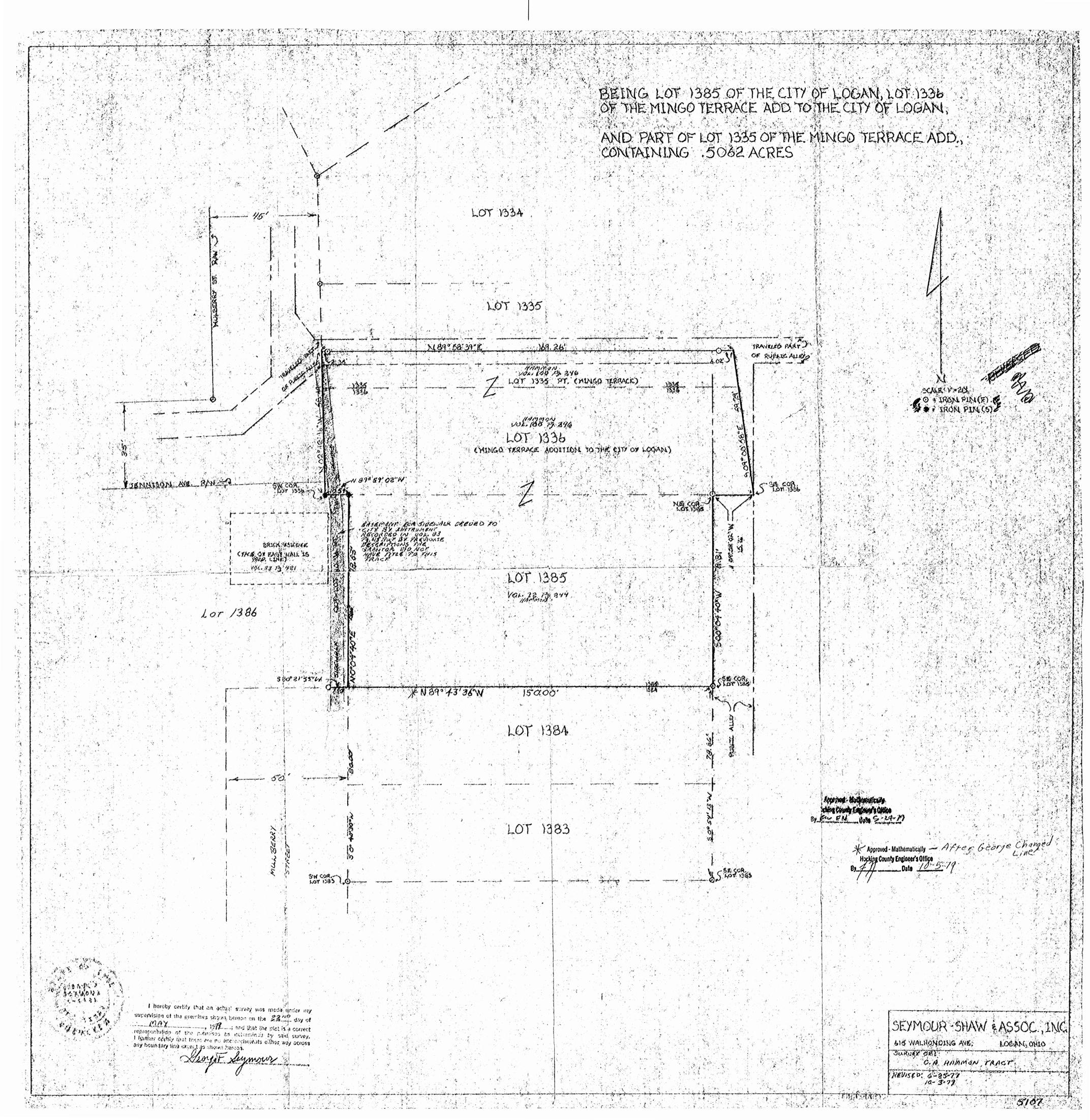
Seull Falls Tu

TO Vyron B. Redick PROM Kenneth Acker Pt. Lot 7, Sec. 11, Falls

Being a part of Lot 7, Section 11, Fails Township,
T15N, R17W, Hocking County and State of Ohio, and further
described as follows: Commencing at the iron pin set at
the northeast corner of the Grantee's land as recorded in
Vol. 11, Page 568, Hocking County Deed Record; thence South
72° - 19' West 198.44 feet on the north line of said strip
of land of the Grantee to a point; thence North 15° - 55'
West 4.00 feet to a point; thence North 72° - 19' East
198.00 feet to a point in the fence row; thence South 22° 17' East 4.01 feet to the place of beginning, containing
.018 Acres, more or less, and subject to road or street right
of way.

Also the right of ingress and egress over the Stoughton-Campbell right of way recorded in Vol. 49, Page 550.

Donated, June 1982, by ALEERT W. SEABRIGHT, P.E., P. COUNTY ENGINEER 1949 100



Seymour-Shaw & Associates, Inc. LOGAN City

Consulting Engineers & Summer Consulting Engineers & Engineers &

WILLIAM R. SHAW, P.E. GEORGE F. SEYMOUR, P.S. PHONE 614 - 385-4349 615 WALHONDING AVE. LOGAN, OHIO 43138

Description of Survey of the C.A. Hammon Tract

Being Lot 1385 to the City of Logan and a part of Lot 1335 and all of Lot 1336 in the "Mingo Terrace Addition" to the City of Logan situate in Section 12, T14N, R17W, Falls Township, Hocking County, State of Ohio, and more particularly described as follows:

Beginning at an iron pin found on the southeast corner of Lot 1385 to the City of Logan from which an iron pin found on the southeast corner of Lot 1383 bears South 0° 54' 13" West a distance of 78.86 feet;

Thence with an existing fence line, North 89° 43° 36" West a distance of 150.00 feet to a point on the west line of Lot 1385 said point being witnessed by an iron pin found which bears South 80° 21° 55" West a distance of 7.80 feet;

Thence with the west line of Lot 1385, North 0° 04' 40" East a distance of 78.63 feet to a 5/8" iron pin set on the northwest corner of Lot 1385;

Thence with the south line of Lot 1336, North 89° 59° 02" West a distance of 10.54 feet to a 5/8" iron pin set on the southwest corner of Lot 1336;

Thence with the west line of Lot 1336, North 2° 12' 16" West a distance of 58.49 feet to a point;

Thence with the south line of an alley, North 89° 58' 39" East, passing through an iron pin found at 2.35 feet and another iron pin found at 163.24 feet, going a total distance of 169.26 to a point on the east line of Lot 1335;

Thene with the east line of Lot 1335, South 9° 00' 58" East a distance of 59.29 feet to the southeast corner of Lot 1336;

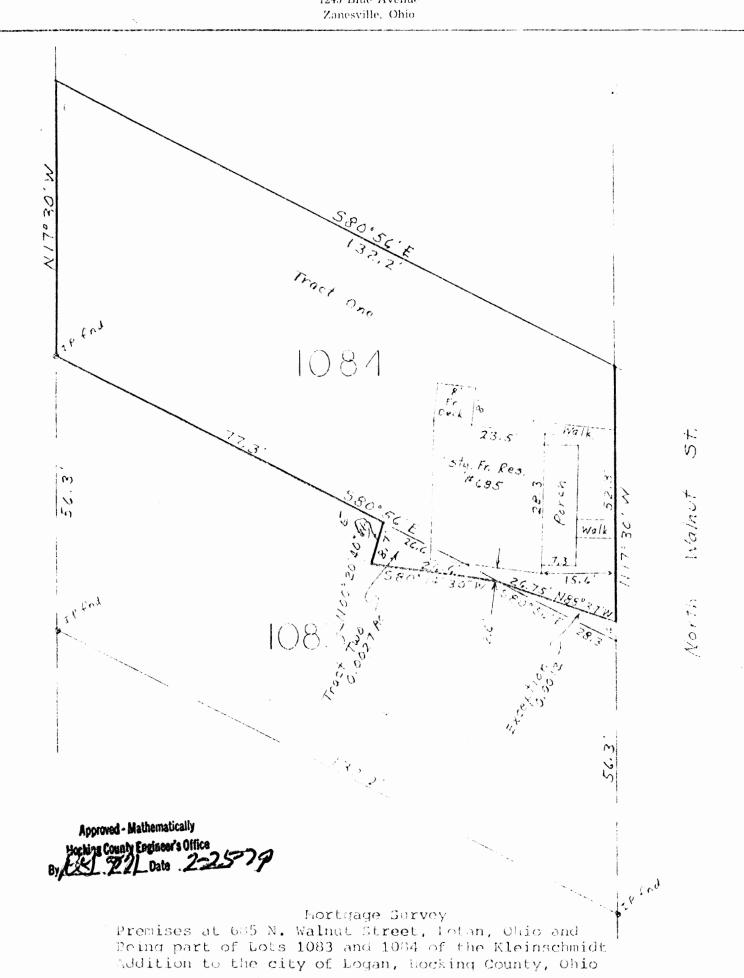
Thence with the south line of Lot 1336, North 89° 59' 02" West a distance of 15.76 feet to an iron pin found on the northeast corner of Lot 1385;

Thence with the east line of Lot 1385, South 0° 04' 40" West a distance of 79.31 feet to the place of beginning, containing .50398 acre, more or less.

The above described tract was surveyed by George F. Seymour, Ohio Registered Surveyor No. 6044, May 22, 1979.

Approved - Mathematically
Hocking County Engineer's Office
Date

Jerry L. Gamble REGISTERED SURVEYOR 1245 Blue Avenue Logan City



Buyers: Allen R. Vorhees and Barbara J. Vorhees

I hereby certify that the foregoing plat was prepared from an actual survey of the premises; that the same shows the location of the boundaries and all improvements thereon; that the dimensions of the improvements and the location thereof with respect to the boundaries are shown; that there are no encroachments by improvements appurtenant to the adjoining premises upon subject premises, nor from subject premises unless shown on the plat; and that any easements apparent from a visual inspection are delineated thereon. Iron pins are not set unless shown. For mortgage loan and title insurance purposes only.

DATE: 7/19/79

Jerry Lee Gamble, Registered Surveyor
No. 5737

Situated in the City of Logan, in the Country of Hocking, and in the State of Ohio, and bounded and described as follows:

Tract One:
Being Fot Mr. 1084 of the
said City of Fogan, Chir, as said
lots are consecutively numbered on the
plat of said City of Fogan (see
Village Plat Book 2, Page 186,
Kleinschmidt Addition).

Freezewing, however, the following prortion of said lot?

Corner of said Lot No. 1084 and

running themes North 17 degrees 30

minutes West 4 feet to a point;

theree Morth 88 degrees 37 minutes
West 26,75 feet to a point on the
South line of said Lot No. 1084;
theree South 80 degrees 56 minutes
East along the South line of said
Lot 28,3 feet to the Place of
Beginning, containing 0,0012
acres, more or less.

Tract Two:

Being a part of Lot No.

1083 of the Kleinschmidt Addition
to the City of Logan (see Village
Plat Book 2, Page 186) and
beginning at the Northeast corner
of said Lot No. 1083; theree
North 17 degrees 30 minutes belest 4

containing 0.0027 sous, mon de , formmeled for with the st. 1083 a distance of 26,6 ful along the Morth him of Gest Mr. Lowth 80 chagues 56 munich East Line of Lat 12. 1083; then 8,7 feet to a point on the Mouth elegrees 20 minutes to secous thent fort to a point; them Houth 00 14 monutes 30 seconds blest 26.6 described; them. South 80 degrues Beginning of the truet Leun of 424 M. 1083, Ih. Plus of feet to a point on the Mouth line 88 dayren 37 muntes blut 26,75 feet to a point; theme Morth

less.


Surveyed and description written by Jerry Lee Mandl, Registered Surveyor No. 5737 on July 19, 1979.

Approved - Mathematically

Healing County Engineer's Office

B/C/F// Date 2-25-79


DETUS LOTS 10.136 AD 1317 AND DE ADDRIGNES PORTED OF VACATED MORED OF THE MAKED TRADACE ADD! TO THE CITY OF LOCAN ( VILLACE PLAT DK. 2, 965. 203 & 204), PART OF SEE. 11 PAUS TUP., T-LW, R-17W, HOCK ING CO., OHTO. SARET WAS OF THE BEADER OF THE COMES CENTS : STONE ADD. 2075 1323, 1324, É 1325 REVIDED AS DIDING TO PLAT CAS. 2, 86.167. APPROVED MATHEMATICALLY-Only Hocking County Engineer's Office By: 1/4 Date: M. OLD UN. 12 No Descripton . GROWN AVE. (40.0) -75.08 (SCA4E:1 = 201) N 20.18 0 = 5/8"X30" TENCS) WILL BLASTER ID COLD 0.1942 AC SCANDED YND SLADE 2000 1316,1317, AND LES MESE OEX 8 = 0 CENTROAN ENTERTOTERA PREU. SET (AS DE-MSWC0 5T. (EVICEA CERLEDE (PT. OF O.R. MS, R. 152) = 78 200 Pal (S) (LOT 1317) (2)(5) 5W COR. LOT 13K X 89.54, 34, M S. SWAZY 0.52.175,52.152 READENCES: COUNTY PAX PLATS SURVEYS OF RESIDE VILL. PLAT BE. 2, 85. 20,200 DUAT CY3. 2, PE. 167 DEADS (AS NOTES) DUT DESKED BOM STEEL LANG MARCH 13,2012, 1931: ECODO SOCIAS ASSOCIES COLO



### MORTGAGE LOCATION SURVEY

874 Oakland Road, Logan, Ohio 43138

Situated in the State of Ohio, County of Hocking, Hocking, City of Logan and being all of Lot 46 and part of Lot 45 of Oakwood Addition to the City of Logan, Plat Book 1, Page 94.

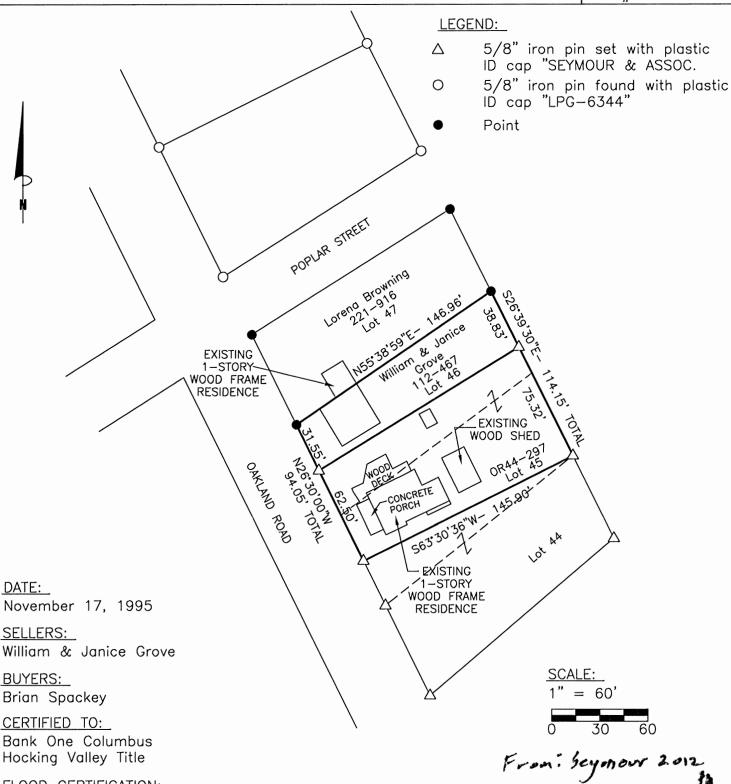


DATE: 11/21/95

DRAWN BY: RAC

JOB #: 16951L

FOR: WILLIAM & JANICE GROVE



FLOOD CERTIFICATION:

This entire property is located in FEMA flood zone C which is outside of the 100—year flood elevation as per FIRM Community Panel Number 390274—001C.

### NOTES:

- 1.) Linear errors are +/- .2 feet for improvement dimensions and +/- .5 feet for improvement locations.
- 2.) Measurements of improvements are taken to the most extreme overhang of the structure.
- 3.) It is the intent of this survey to show all of the 11.75 acre existing deed description as surveyed Jun 26, 1995 by registered surveyor No. 6344.

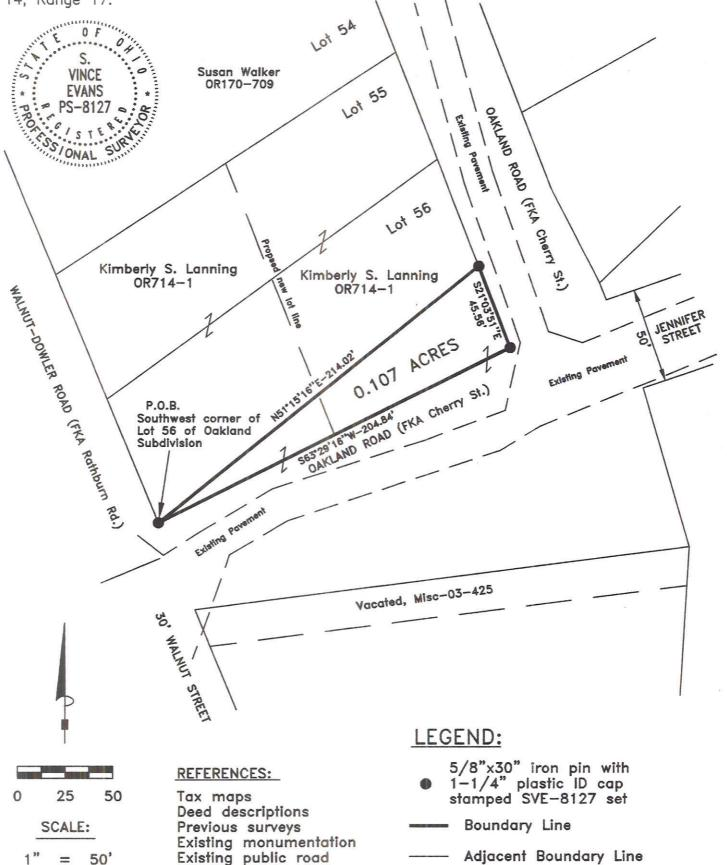
#### CERTIFICATION:

I hereby certify that the foregoing Mortgage Location Survey was prepared from actual field measurements in accordance with Chapter 4733—38, Ohio Administrative Code, and is not a Boundary Survey pursuant to Chapter 4733—37 of said code.

Registered Surveyor No. 6044

### PLAT OF A 0.107 ACRE TRACT

Situated in the City of Logan, Falls Township, Hocking County, Ohio; being part of Oakland Road (FKA Cherry Street) of Oakland Subdivision of the City of Logan as recorded in Village Plat Book 1, Page 94, Hocking County Recorder's Office; being part of Section 12, Township 14, Range 17.



### REFERENCE BEARING:

The south line of said Lot 56 as North 51 degrees 15 minutes 16 seconds East. Bearings are based upon an assumed meridian and are to denote angles only.

### **CERTIFICATION:**

I hereby certify that an actual survey was made under my supervision of the premises shown hereon on the 14th day of March, 2023 and that the plat is a correct representation of the premises as described by said survey.

Registered Surveyor No. 8127

APPROVED MATHEMATICALLY County Engineer's Office Date: MO3 DI5 Y. 2023

Survey by:

S. Vince Evans Surveying — S. Vince Evans P.S. 8127 64103 Woodgeard Road, Creola, Ohio 45622 Phone (740) 380—3884 FAX (740) 596—5831

Filed Hocking County Auditor's Office Frank Nelson

March 17, 2023

### SURVEY DESCRIPTION OF A 0.107 ACRE TRACT

Situated in the City of Logan, Falls Township, Hocking County, Ohio; being part of Oakland Road (FKA Cherry Street) of Oakland Subdivision of the City of Logan as recorded in Village Plat Book 1, Page 94, Hocking County Recorder's Office; being part of Section 12, Township 14, Range 17; and being more particularly described as follows:

Beginning at a 5/8" iron set at the Southwest corner of Lot 56 of Oakland Subdivision as recorded in Village Plat Book 1, Page 94;

Thence with the north line of Oakland Road (FKA Cherry Street), North 51 degrees 15 minutes 16 seconds East a distance of 214.02 feet to a 5/8" iron pin set on the Southeast corner of Lot 56 of Oakland Subdivision;

Thence South 21 degrees 03 minutes 51 seconds East a distance of 45.56 feet to a 5/8" iron pin set;

Thence South 63 degrees 29 minutes 16 seconds West a distance of 204.84 feet to the point of beginning and containing 0.107 acres, more or less, subject to any public or private easements of record.

The above 0.107 acre survey was based upon information obtained from tax maps, deed descriptions, previous surveys, existing monumentation, and an existing public road. The reference bearing for this survey is the south line of said Lot 56 as North 51 degrees 15 minutes 16 seconds East. Bearings are based upon an assumed meridian and are to denote angles only.

All iron pins set by this survey are 5/8" by 30" and are capped by a 1-1/4" plastic identification cap stamped "SVE-8127".

The above described property was surveyed by S. Vince Evans, Ohio Registered Surveyor No. 8127, on March 14, 2023.

S. Vince Evans, P. S. 8127

Survey by: S. Vince Evans Surveying S. Vince Evans, P. S. 8127 64103 Woodgeard Road Creola, Ohio 45622 Phone (740) 380-3884 FAX (740) 596-5831

la los

VINCE EVANS PS-8127 PS-8127

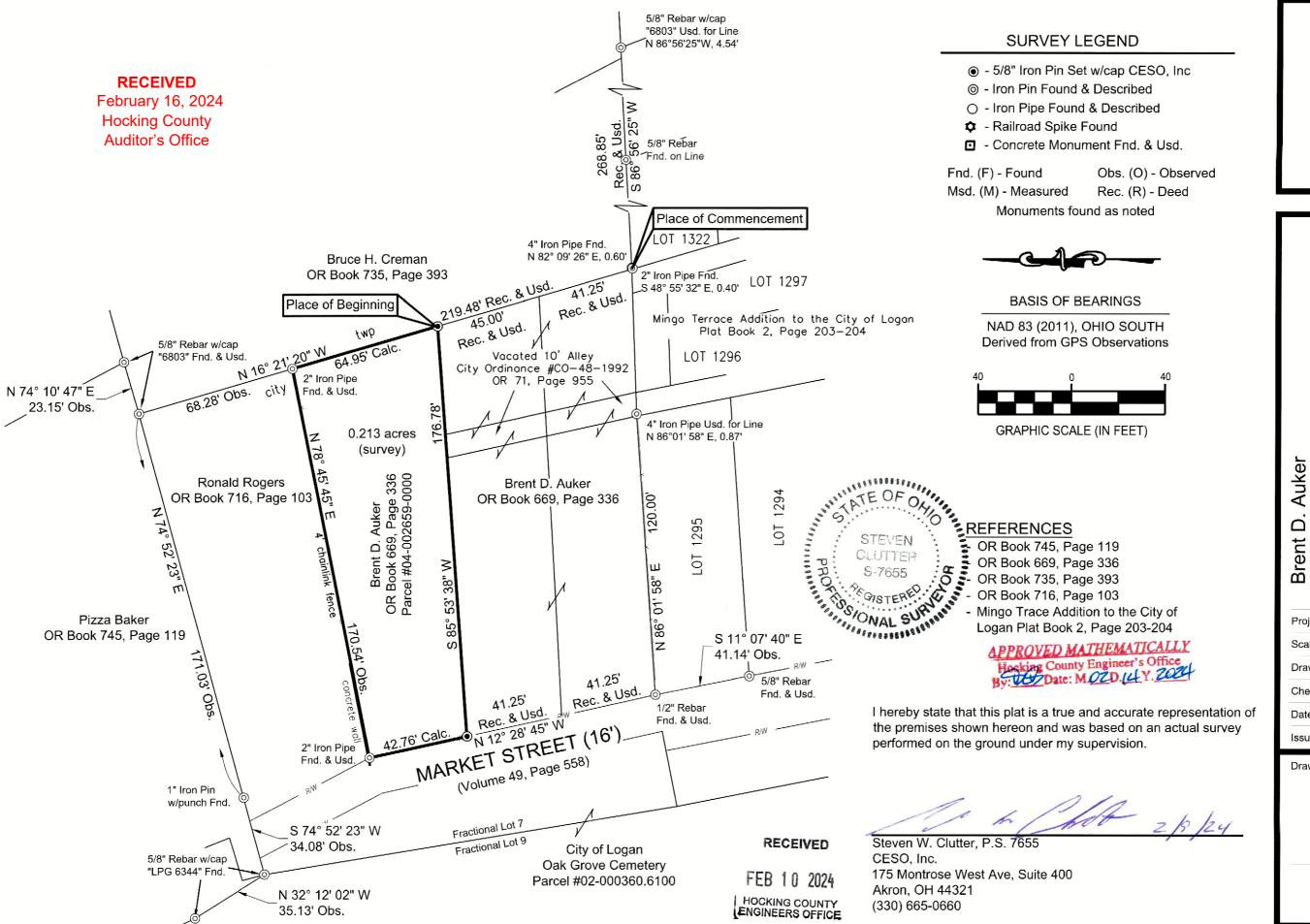
0

APPROVED MATHEMATICALLY
Hosking County Engineer's Office
By 200 Date: MO3 D15 Y. 2023

Filed Hocking County Auditor's Office

Frank Nelson

March 17, 2023





# Sections Plat

SURVEY Plat of 8 R17W, 0 7 of the Levi Davis CEMENT Fractional Lot

**ETRA**( ~

ō

Brent D. Part o Book © 2024 CESO, INC. Project Number: 763790 Scale: 1" = 40' Drawn By: Checked By: SWC Date: 2/9/2024 Issue:

Drawing Title:

of 1

### **LEGAL DESCRIPTION**

### **Containing 0.213 Acres**

Situated in the City of Logan, County of Hocking, State of Ohio, being part of Fractional Lot 7 as described in Levi Davis Plat of Sections in 1877 and recorded in Plat Book "A", Page 199, Section 11, T14N, R17W, Congress Lands East of the Scioto River and being cited as the Fifth Tract (Parcel #04-002659-000) as conveyed to Brent D. Auker, OR Book 669, page 336-337 (7/14/2020) of the Hocking County Recorder's records being more fully described as follows:

Commencing at the northwest corner of Lot 1322 of Mingo Terrace Addition to the City of Logan, Plat Book 2, Page 203-204, said corner also being the southwest corner of a parcel conveyed to Bruce H. Creman, OR Book 735, Page 393 of the Hocking County Recorder's records, referenced by a 4" Iron Pipe found N 82°09'26" E, 0.60' and a 2" Iron Pipe found S 48°55'32" E, 0.40';

thence **N 16°21'20" W**, with the westerly line of said Creman parcel, a distance of **86.25 feet** to a pin set at the northeast corner of a parcel cited as the Fourth Tract as conveyed to Brent D. Auker, OR Book 669, page 336-337, said corner also being **TRUE PLACE OF BEGINNING**;

thence **S 85°53'38" W**, with the northerly line of said Auker parcel (Fourth Tract), a distance of **176.78 feet** to the northwesterly corner thereof, the easterly right-of-way line of Volume 49, Page 558 Market Street (16') and a pin set;

thence **N 12°28'45" W**, with the easterly right-of-way line of Market Street, a distance of **42.76 feet** to the southwesterly corner of a parcel conveyed to Ronald Rogers, OR Book 716, Page 103 and a 2" iron pipe found;

thence **N 78°45'45" E**, with the southerly line of said Rogers parcel, a distance of **170.54 feet** to the southwesterly corner thereof, the westerly line of the aforementioned Creman parcel and a 2" iron pipe found;

thence **S 16°21'20" E**, with the westerly line of said Creman parcel, a distance of **64.95 feet** to the **TRUE PLACE OF BEGINNING** and containing **0.213 acres**, more or less, as surveyed by Steven W. Clutter, PS 7655, for and on behalf of CESO, Inc. in February 2024.

All pins set are 5/8"x 30" rebar with yellow cap marked "CESO, INC"

Documents referenced are on file with the Hocking County Recorder's office.

KNTEOF

The basis of bearings for this description is Ohio State Plane South Zone (NAD 83, 2011) derived from GPS

Observations.

RECEIVED

FEB 10 2024
HOCKING COUNTY
ENGINEERS OFFICE

CESO, Inc.

Steven W. Clutter, PS

PPROVED MATHEMATICA

Registered Surveyor No. 7655

Date

**RECEIVED** 

February 16, 2024 Hocking County Auditor's Office