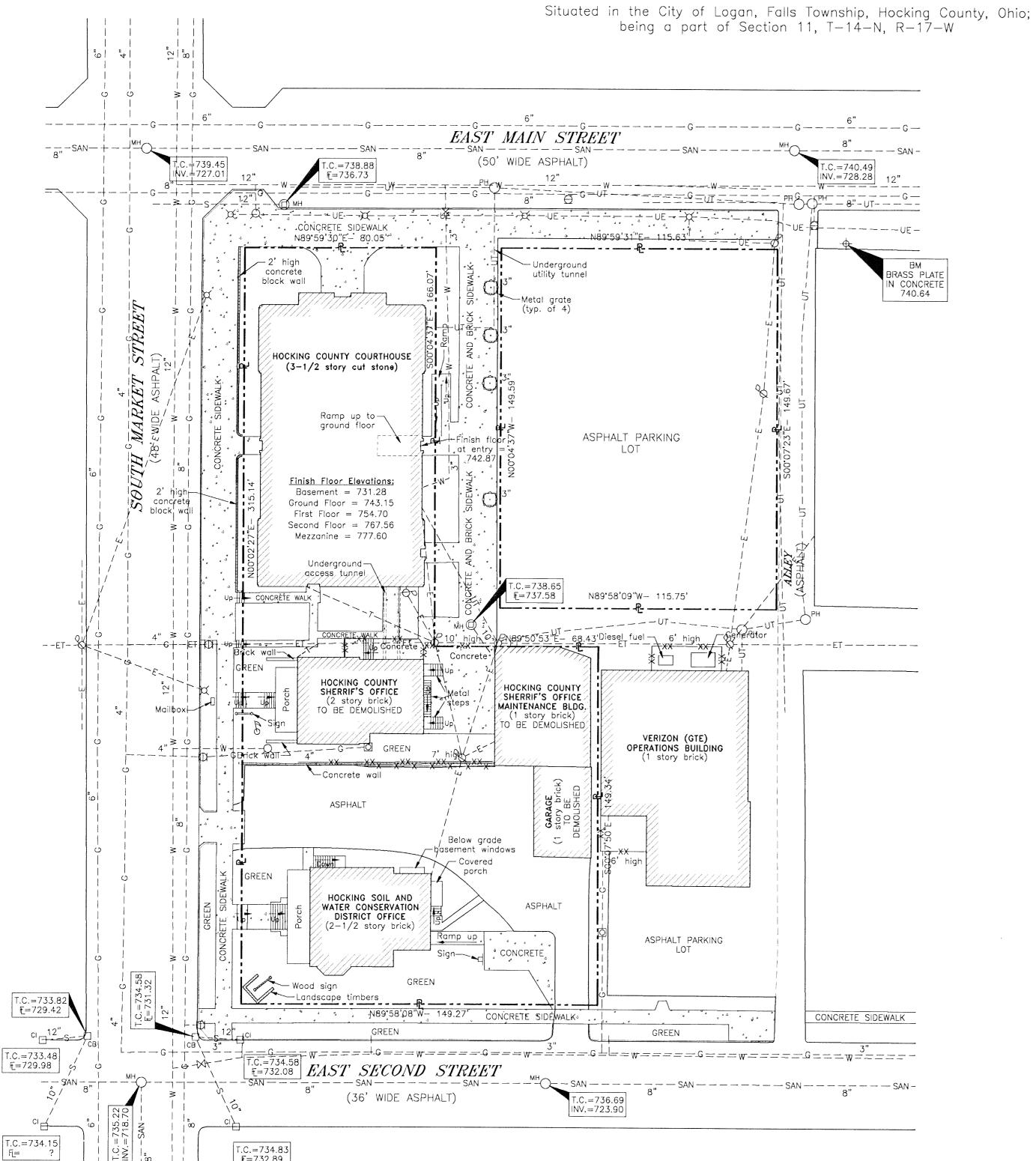
# HOCKING COUNTY JUSTICE CENTER

EAST MAIN STREET, LOGAN, OHIO 43138

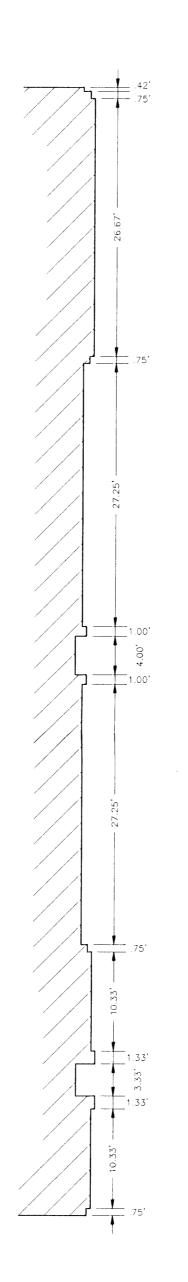


SITE PLAN 1" = 30'

I HEREBY CERTIFY THAT THIS PLAT WAS PREPARED FROM AN ACTUAL FIELD SURVEY OF THE PREMISES IN MARCH OF 2001 AND FROM EXISTING PUBLIC RECORDS AND THAT SAID PLAT CORRECTLY SHOWS THE LIMITS OF THE PARCEL.

THIS CERTIFICATION WAS MADE BY ME ON THIS \_\_\_\_\_ DAY OF

GEORGE F. SEYMOUR OHIO PROFESSIONAL SURVEYOR NO. 6044 ©2001 SEYMOUR & ASSOCIATES



COURTHOUSE EAST WALL DETAIL

# Notes:

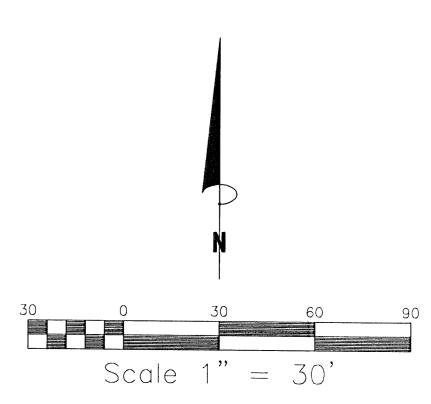
1.) The underground utilities shown have been located from field survey information and existing drawings. The surveyor makes no guarantee that the underground utilities shown comprise all such utilities in the area, either in service or abandoned. The surveyor further does not warrant that the underground utilities shown are in the exact location indicated although he does certify that they are located as accurately as possible from information available. The surveyor has not physically located the underground utilities.



LOCATION MAP 1" = 500'

LEGEND

- 🛛 Gas meter
- D Gas valve
- E Electric box  $\mathscr{O}$  Utility pole
- PH□ Telephone riser
- Telephone manhole
- MH Sanitary sewer manhole <sup>CB</sup>□ Storm sewer catch basin
- <sup>3</sup> □ Storm sewer curb inlet
- MH Storm sewer manhole
- > Fire hydrant
- ₩ Water meter
- X Water valve
- O Deciduous tree (size as noted) X Pole light
- & Flag pole
- ---G--- Existing gas line (approximate location)
- Size as noted ---E--- Existing electric line
- ---UE--- Existing underground electric line (approximate location)
- ---T--- Existing telephone line
- ---uT--- Existing underground telephone line (approximate location)
- ---san--- Existing sanitary sewer line ---s--- Existing storm sewer line
- ---W--- Existing water line
- ---R/W--- Right-of-way line
- XXX 6' high wood fence -XX-XX-XX- Chain link fence (height as noted)



2 WORKING DAYS BEFORE YOU DIG CALL TOLL FREE 800-362-2764 OHIO UTILITIES PROTECTION SERVICE

STREET JUSTICE COCIN HOCKING

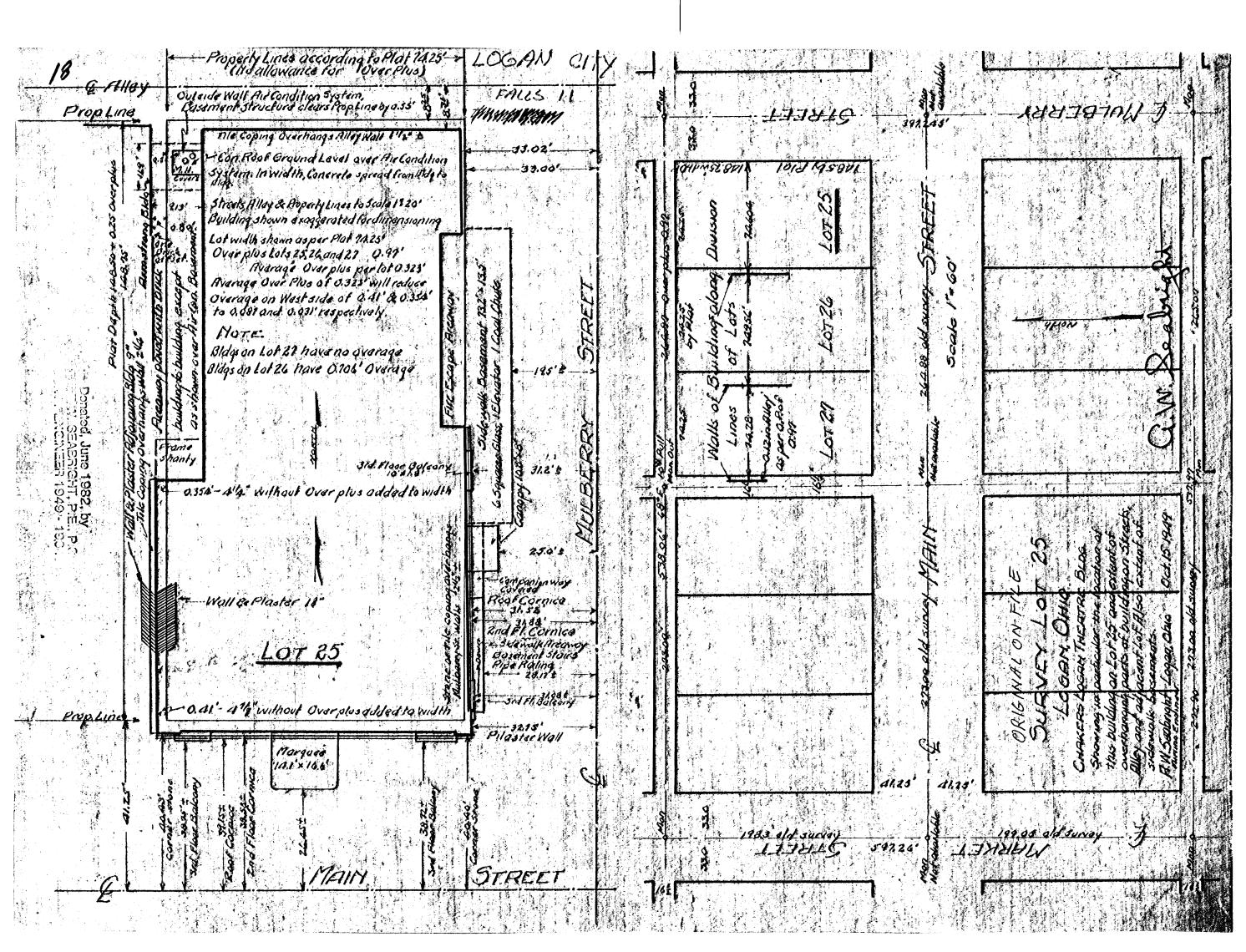
SHEE

~

Grooves Cut in sidewalks sidewalk. 4-305 C-3/2' 60 40' Goode cut in drivens O 12" Charry Tree House Denated, June 1982, by CEASRIGHT, P.E., P.S. COLEER 1949 - 1964

Hunter Street Grooves Cut in sidewalk-Sidewalks -315 ~30c' -31L' 602 400 11. - Grove Cut in drive way I.P. 12"Cherry Tree House Donated, June 1982, by

Reset of Hub in Alla,	yway Between Mai	in - Second & Mulberry  Huls Blog.	
4 3		N	
S X	ano c		
73	I.P.	P	
	25.00	<u> </u>	
Logan Home Telephone Bldg.		Redd Motor Sales	FROM RECORD  OF SURVEYS BOOK  #1PAGE 382
			HOLKING COUNTY ENGINEERS OFFICE
The original intersect.	ion hub, locust p	oost with mail in it, wa	is located in alleyway
between Main St. and Second S			,
The original locust post	was taken out a	nd replaced by an iron	pin 3feet long driver
down to the base of the brick		a return i della sella di inche i se primaria di madali della di inche i se della collectiva di collectiva di madali della collectiva di colle	
The new pin was wit	nessed as indicate	ted by drawing	Control of the Contro
Original nates in Engineer	rs Field Book 1891	1-48 Page 67 (	W. Sealund
			Jan 8 1949



LOGAN CITY Falls 12

Don Iles
North Part of East 45 Ft. of Lot 96
Second Street, Logan

Being 69.51 Ft. off the North or Second Street end of the East 45 Ft. of Lot 96 as the lots are consecutively numbered in the City of Logan, Hocking County and State of Ohio, and further more particularly described by the following:

Commencing at an iron pin set on the East line of said Lot 96, and being 80.62 Ft. from the Southeast corner of said lot; thence with the said East line of Lot 96, North 69.51 Ft. to the Northeast corner of said Lot 96; thence West 45 Ft. to an iron pin; thence South, parallel with said East line of Lot 96, a distance of 69.51 Ft. to an iron pin; thence East 45 Ft. to the place of beginning, containing .08 Acres.

Donated, June 1982, by A BERT W. SEABRIGHT, P.E., P.S. COUNTY ENGINEER 1949 - 1964

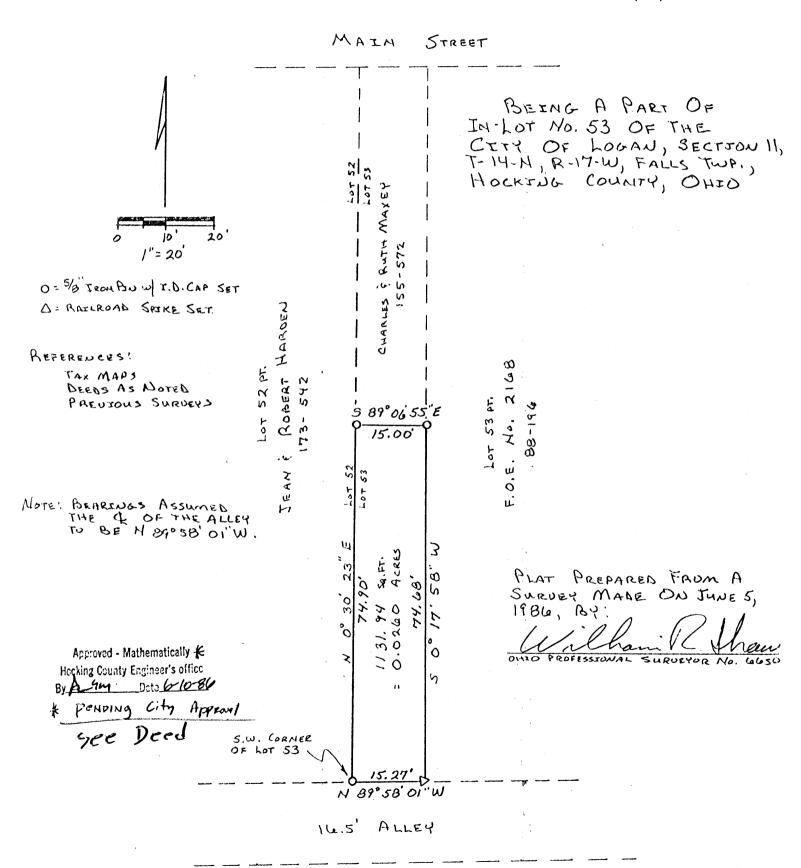
Phone: 614/385-4349 **GEORGE F. SEYMOUR & ASSOCIATES** Engineering, Surveying & Mapping Service P. O. Box 26 Logan, Ohio 43138 ALLEY .59'(FIELD) 74.25'(PLAT) LOT 104 LOT 1105 74.59 (FIELD) 74.25 (PLAT) 7459'(F) & FRONT ST. PLAT SHOWING LOT 105 PART TO THE CITY OF LOGAN, OHIO SURVEYED BY: APPROVED FOR TRANSFER BY THE HOCKING COUNTY ENGINEER'S OFFICE DATE 8-1-

(FALLS 11)

William R. Shaw & Associates, Inc.

CONSULTING ENGINEERS & SURVEYORS WILLIAM R. SHAW, P.E., P.S.

63 WEST MAIN STREET LOGAN OHIO 43138 (614) 385-4349



# William R. Shaw & Associates, Inc.

CONSULTING ENGINEERS & SURVEYORS WILLIAM R. SHAW, P.E., P.S.

63 WEST MAIN STREET LOGAN OHIO 43138 (614) 385-4349

## Description of Survey for Charles Maxey

Being a part of the tract of land last transferred to Charles and Ruth Maxey as recorded in Deed Book 155 at page 572, Hocking County Recorder's Office, said tract being a part of In- Lot No. 53 of the City of Logan, situated in Section 11, T14N, R17W, Falls Township, Hocking County, State of Ohio, and being more particularly described as follows:

Beginning at a 5/8" iron pin with I.D. cap set at the southwest corner of said In- Lot No. 53 on the north side of a 16.5 foot alley;

Thence with the west line of said lot, North 0° 30' 23" East a distance of 74.90 feet to a 5/8" iron pin with I.D. cap seti

Thence leaving the west line of said lot, South 89° 06' 55" East a distance of 15.00 feet to a 5/8" iron pin with I.D. cap set on the east line of the tract recorded in Deed Book 155 at page 572;

Thence with the east line of said tract, South 0° 17' 58" West a distance of 74.68 feet to a railroad spike set on the north line of the alley; D'year ou

Thence North 89° 58' 01" West a distance of 15.27 feet to the place of beginning, containing 1131.94 square feet or 0.0260 acres, more or less, subject to all easements of record.

The bearings used assumed the centerline of the alley to be North 89° 58' 01" West.

The above description was prepared from a survey made on June 5, 1986, by William R. Shaw, Ohio Professional Surveyor No. 6650.

Approved - Mathematically \* Hocking County Engineer's office By Date 6-10-80

\* pending city Apprount

See Dend

Wille

Logan City
(Fa'll > 11)
(Lots 34440Pts.)
William R. Shaw & Associates, Inc.

	— Consulting Engineers & Surveyors ————	
WILLIAM R. SHAW, P.E., P.S.	PHONE 614 · 385 · 4349	63 WEST MAIN ST LOGAN, OHIO 43131
	BEING A PART OF LOTS 89 A THE ORIGINAL PLAT OF LOGA T-14N, R-17-W, FALLS TOWN SHIF LOGAN, HOCKING COUNTY, OF	NO 90 OF N, SEC. 11, P, CITY OF HIO
	SECOND STREET (66.00)	
	S 89° 59' 18" E 149.19'	
STREET	1 27 89 00 0	
MARKET STE	Lor 90	
	86.00' × 63.60' 3 ALLEY	(16.5')
	Approved - Mathematically Hocking County Auditor's Office By 10 1 Date 3-28-86	
_	Part of These Lots For	
REFERENCES TAX MAPS ONIGINAL PLAT OF LOGAN	City Approval.	
PREVIOUS SURVEYS	0 25	50
DERIVED FROM A PREVIOUS SURVEY	0=96° IRON PE. O=9K NAIL S	U WI.D. CAP SET. ET

PLAT PREPARED FROM A SURVEY MADE ON MARCH 28, 1986, BY:

OHIO PROFESSIONAL SURVEYOR NO.

# William R. Shaw & Associates, Inc.

CONSULTING ENGINEERS & SURVEYORS WILLIAM R. SHAW, P.E., P.S.

63 WEST MAIN STREET LOGAN OHIO 43138 (614) 385-4349

## Description of Survey for Raymond Keairns

Being a part of Lots 89 and 90 of the original plat of the City of Logan, said lots last transferred to Raymond and Alice Keairns as recorded in Deed Book 105 at page 569, Hocking County Recorder's Office, being situated in Section 11, T14N, R17W, Falls Township, City of Logan, Hocking County, State of Ohio, and being more particularly described as follows:

Beginning at a 5/8" iron pin with I.D. cap set at the northeast corner of said Lot 89;

Thence with the east line of Lots 89 and 90, South 0° 00° 54" West a distance of 150.99 feet to a PK nail set at the southeast corner of Lot 90 on the north line of a 16.5 foot alley;

Thence with the south line of Lot 90 and the north line of said alley, North 89° 59' 49" West a distance of 63.60 feet to a PK nail set;

Thence leaving the south line of Lot 90, North 0° 10' 08" East a distance of 150.99 feet to a 5/8" iron pin with I.D. cap set on the north line of Lot 89 on the south right of way line of Second Street;

Thence with the north line of Lot 89 and the south line of Second Street, South 89° 59' 49" East a distance of 63.19 feet to the place of beginning, containing 0.2198 acres, more or less, subject to all easements of record.

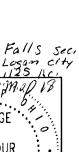
The bearings used were derived from a previous survey and are for the determination of angles only.

The above description was prepared from a survey made on March 28, 1986, by William R. Shaw, Ohio Professional Surveyor No. 6650.

William P Shaw

Approved - Mathematically
Hocking County Auditor's Office
By a Date 3-28-86

\* See Plat For West Part Of These Lots For City Approval





# PLAT OF SURVE

Situated in the State of Ohio, County of Hocking, T-14-N, R-17-W, Township of Falls, City of Logan and being Lot No.'s 135 and 136 of the Culver and Hunsicker Addition as recorded in Village Plat Book 1, Page 2.

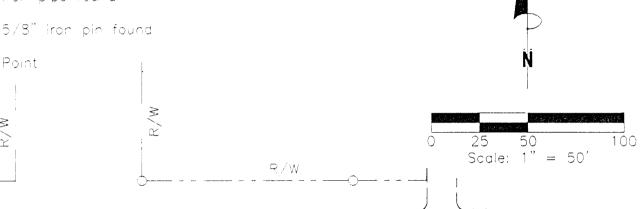
**GEORGE** SEYMOUR S-6044

Stanley Tansky PROJ. No.: 18001L BY: JLC

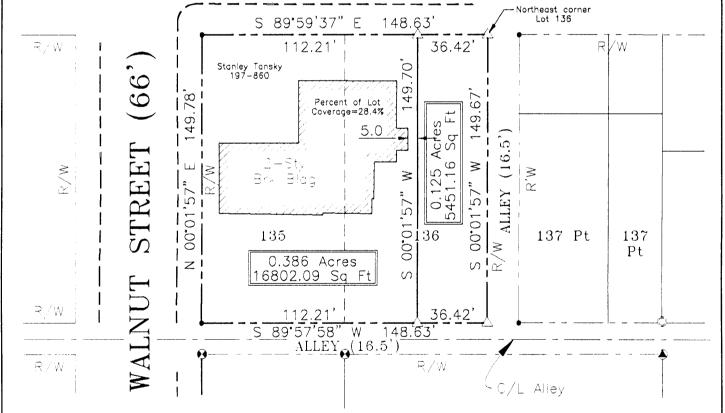
DATE: 8/16/01

## EGEND 5/8" iron pin set 30" in length with plastic ID cap inscribed "SEYMOUR & ASSOC. Axle 0 Iron pipe found





# MAIN STREET (82.50')



## REFERENCES:

Deeds as Noted

Mathematically king County Engineer's Office

77 WB DATE 8-20-01

A G + E /
The bearing system for this plat is based on evidence found on the South right of way line of Main Street and bears S 89° 59′ 37″ E and is for the determination of angles only.

HEREBY CERTIFY THAT THIS PLAT WAS PREPARED FROM AN ACTUAL FIELD SURVEY OF THE PREMISES PECORDS AND THAT SAID PLAT CORRECTLY THE LIMITS OF THE PARCEL TO BE

THIS CERTIFICATION WAS MADE BY ME ON THIS 16 DAY OF HUG , 2001

OHIO PROFESSIONAL SURVEYOR NO. 6044 \$2000 SEYMOUR & ASSOCIATES

## EXHIBIT "A" 0.125 ACRE TRACT

Being a part of the tract of land that now or formerly in the name of Stanley Tansky, as recorded in Deed Book 197 at page 860, Hocking County Recorder's Office, said tract being a part of Lot 136 of the Culver and Hunsicker Addition, as recorded in Village Plat Book 1 at page 2, Hocking County Recorder's Office, said lot being situated in The City of Logan, Falls Township, T14N, R17W, Hocking County, State of Ohio, and being more particularly described as follows:

Beginning at a 5/8" X 30" iron pin with a plastic identification cap set on the Northeast corner of Lot 136 of the Culver and Hunsicker Addition;

Thence along the East line of Lot 136, and the West line of the 16.50 foot wide alley, South 00 degrees 01 minute 57 seconds West a distance of 149.67 feet to a 5/8" X 30" iron pin with a plastic identification cap set on the Southeast corner of Lot 136;

Thence along the South line of Lot 136, and the North line of a 16.50 foot wide alley, South 89 degrees 57 minutes 58 seconds West a distance of 36.42 feet to a 5/8" X 30" iron pin with a plastic identification cap set;

Thence leaving the South line of Lot 136, North 00 degrees 01 minute 57 seconds East a distance of 149.70 feet to a 5/8" X 30" iron pin with a plastic identification cap set on the North line of Lot 136 and the South line of Main Street;

Thence along the North line of Lot 136, South 89 degrees 59 minutes 37 seconds East a distance of 36.42 feet to the point of beginning containing 0.125 acres (5,451.16 sq. ft.), more or less, and subject to all easements of record.

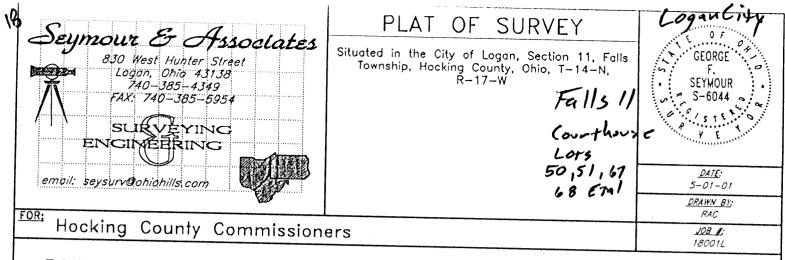
All 5/8" X 30" iron pins with plastic identification caps set are stamped "Seymour & Associates".

The bearings used in the above described tract were based on monumentation found on the South right-of-way line of Main Street as bearing, South 89 degrees 59 minutes 37 seconds East and are for the determination of angles only.

The above described easement was surveyed by George F. Seymour, Ohio Professional Surveyor No. 6044, in April of 2000.

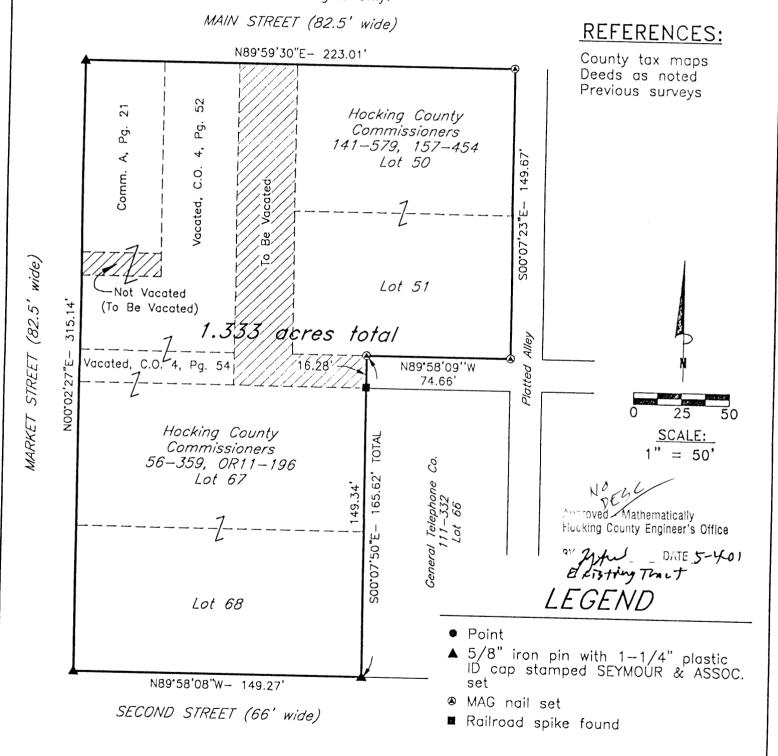
Approved - Mathematically Approximg County Engineer's Office

RV 77 WB DATEB-20-01



# BASIS OF BEARINGS:

Bearings derived from monumentation found on the South right—of—way of Main Street as bearing North 89 degrees 59 minutes 30 seconds East and are for the determination of angles only.



I HEREBY CERTIFY THAT THIS PLAT WAS PREPARED FROM AN ACTUAL FIELD SURVEY OF THE PREMISES IN APRIL OF 2001 AND FROM EXISTING PUBLIC RECORDS AND THAT SAID PLAT CORRECTLY SHOWS THE LIMITS OF THE PARCEL TO BE CONVEYED.

THIS CERTIFICATION WAS MADE BY ME ON THIS \_\_\_\_\_ DAY OF \_\_\_\_\_\_, 2001.

SECONDET. SULLY MADE BY ME ON THIS \_\_\_\_\_ DAY OF \_\_\_\_\_\_, 2001.

GEORGE F. SEYMOUR OHIO PROFESSIONAL SURVEYOR NO. 6044

©2001 SEYMOUR & ASSOCIATES

	Consulting Engineers & Surveyors	
WILLIAM R. SHAW, P.E., P.S.	PHONE 614 - 385-4349	63 WEST MAIN ST. LOGAN, OHIO 43138
,	BEING A PART OF LOTS 89 AN THE ORIGINAL PLAT OF LOGAL T-14-N, R-17-W, FALLS TOWNSHIP LOGAN, HOCKING COUNTY, OH	b 90 Of 1, SEC.11, 1, CITY OF
	SECOND STREET (66.00')	
MARKET STREET (82.50°)	CHARLES LYKE 106-201	(165)
REFERENCES:  TAX MAPS ORICINAL PLAT OF LOGAN PREUTOUS SURVEYS  BASIS OF BEARINGS;	1''= 50' 25' 5	<b>1</b> ,
DERIVED FROM A PREVIOUS " SUNJEY,	O=5/8 IEON PIN	
ENTECTOR OF SERVICE & SAFETY LOGAN, OHIO	PLAT PREPARED FROM A SURVEY ON MARCH 19, 1986, BY:	MADE

Approved - Mathematically Hocking County Auditor's Office

By Date 3-20-86

NO PLAT REQUIRED

## William R. Shaw & Associates, Inc.

Consulting Engineers & Surveyors

WILLIAM R. SHAW, P.E., P.S.

PHONE 614 - 385-4349 63 WEST MAIN ST. LOGAN, OHIO 43138

Description of Survey for Raymond Keairns

Being 86 feet off the west end of Lots 89 and 90 of the original plat of Logan, said lots last transferred to Raymond and Alice Keairns as recorded in Deed Book 105 at page 569, Hocking County Recorder's Office, being situated in Section 11, T14N, R17W, Falls Township, City of Logan, Hocking County, State of Ohio, and being more particularly described as follows:

Beginning at a 5/8" iron pin with I.D. cap set at the north-west corner of said Lot 89;

Thence with the north line of said lot, South 89° 59' 49" East a distance of 86.00 feet to a 5/8" iron pin with I.D, cap set;

Thence leaving the north line of said lot, South 0° 10° 08" West a distance of 150.99 feet to a PK nail set on the south line of Lot 90, also being the north right of way line of a 16.5 foot alley;

Thence with the south line of said Lot 90, North 89° 59' 49" West a distance of 86.00 feet to a 5/8" iron pin with I.D. cap set at the southwest corner of said Lot 90;

Thence with the west line of Lots 89 and 90, also being the east right of way line of Market Street, North 0° 10' 08" East a distance of 150.99 feet to the place of beginning, containing 0.2981 acres, more or less, subject to all easements of record.

The bearings used were derived from a previous survey and are for the determination of angles only.

The above description was prepared from a survey made on March 19, 1986, by William R. Shaw, Ohio Professional Surveyor No. 6650.

Approved - Mathematically
Hocking County Auditor's Office
By A. Date 3 - 20:36

\* See Plat For City ApprovaL

William P Shar

3'x29' Out of Lot 60 to JOE COSE. City of Logan @ DIKEY South of Main St Set 3 iron pins. North & Lot 59

> Donated, June 1982, by ALBERT W. SEASHIOTH P.E. O COUNTY ENGINEER 1949 - 198

Falls 12 L.C.

### JOE CASE

## Pt Lot 60 City of Logan

Being a part of Lot 60 as the lots in the City of Logan are consecutively numbered, situate Section 12 Falls Township, Hocking County and State of Chio and further described as beginning at an iron pin set at the north east corner of said Lot 60; thence south on the east line of said Lot 60 a distance of 29 feet to an iron pin; thence west 3 feet parallel with the alley line to an iron pin; thence north 29 feet parallel with the said east line of Lot 60 to an iron pin set on the alley line; thence East 3 feet on the alley line to the place of beginning, containing only, 87 square feet.

# ORIGINAL ON FILE PUBLIC PROPERTY HOCKING, COUNTY OHIO. South of Main St., and East of Market St., Logan, Ohio.

Falls 11

Courthouse + 3

Parking

Prepared for Architects Donated July NIBERT W. SEABRICHE COUNTY ENGINEER 1946 DESIGN PLANS FOR ANNEX TO COURT HOUSE. 5cala 1" = 20' AN Scabright Sur153 Nov 12, 1976 M.H.Ring 737.11 EMain St 82.5 wide, & & Sanitary Sewer M.H Ring 738.51' Invert 125,23 Invert 726.55' City Water Line M. Holas Man-haight Tunnel for telephone cables.  $\Theta$ C 737.68 121. Co. 137.10 Curb O -- Available Water Meter. JP. × 738./4" South edge Concrete Side Walk Lot Line × 137,44 138,43' x 13884 LOW Concrete Wall 738.48 for elevated lawn. Wit to IP Break in Corb ME 12' MW Cor Hulls Bldg. Con a.T.G Fastmast M.H. 15' 3'A Cor Good Con. Side walk 6.6' 0 U. S.G.S. BM. Vol. 141 pg 579 Court House 741' .0 + 118.84 17.H. Site set apart in original plat of Logan Tel. Wires tor Public use Lots 50 & 51 purchased by Hocking County. +100.51 First Floor 74139 15 " Dis Secona Floor 752.28' Third Floor 765.84 Alley Basement 729.6 = LOT 50 Nominal size 115.5 × 14.25 25.18 & 6.8 Wide Doorway LOTSI +m.0' Metal Siding to Lobby 12º010 +15.60 hars only 65/3 20 One Story & 6.0 wide Door way Wit. to RR spike Cen GT. Com. HSE 9.8" +31.02 to Court Room 24 "Dia SECOC.H. HW 26.6' NECor Sail 5W32.5 SW CONHULLS Blog HE 12.3' Original E. %. Tunnall - C.H to Jaul -> 7.33 +8.25 Lot Line Conc. Top of RRSpike Allay Surface B.T. & Weak Concrete 0+00 Alley & 16'2' Wide Tunnall C.B. 736.89' M.H. Ted Tonnel Tonnel Tonnel to Tel. Aldy Drain 10" Tile Sub soil in Alley 3ft below sorface - Moist and soft. Invert 135.30 East to Original Monument Allay closed to Grass & Concrate. 4 Mulberry St. Onio Power Co. Lancaster, Onio Downsports Two Buildings E Followed Orain Brick 28.17 to here County Jail - width forshortened. Bldg. Istory. Stairway CB. invert 729. Grass Down Spout Low Conc. Wall, Property LineNOVE: CARED BENEARS ARE BASED ON THE WEST LIVE OF IN-LOT NO.95 AS DIMULIUS DIE NORTH & SOOM.

# - SECOND ST. (66.0) -

2P. CUX TOL. SCD WILL 20.0N 701.50 JLC 189°59 00"E 2/W タス・スで 0.8. VOL. THE RESERVE OF THE PARTY OF THE J. E. B. CAME (SCALE!) = 30) 0 = 12" JROV PIN (5) W VOL. 195,96.856 SO CE = 2800 PEN (FD.) 0 = S.K. NATL(S) 52.27 589,59,00" (16.5 ALLEY) -2/W

SEFELEXES:

COUNTY TAX PLATS
SUBJECTS OF RECORD
DEED YOL, A, 96, A61
DEEDS (AS MOTED)

Approved Mathematic — 0.1/4
Hooking County Engineer's office

Dy Muste 5-11-94

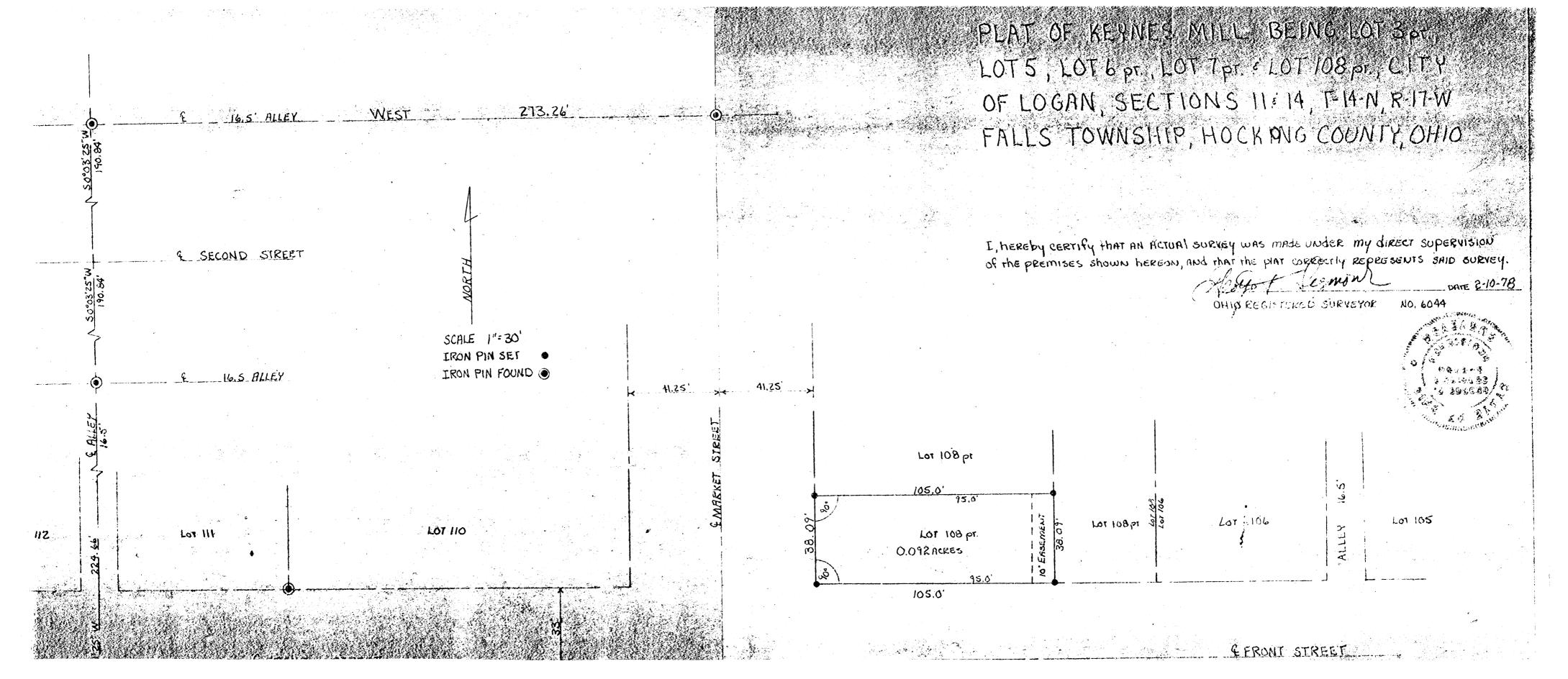
SLAT DREDARID FROM SURVIEY
MADE MAY 2, PAY, BY:

ONDO RECESTE DE SURVEYUR 40.6803

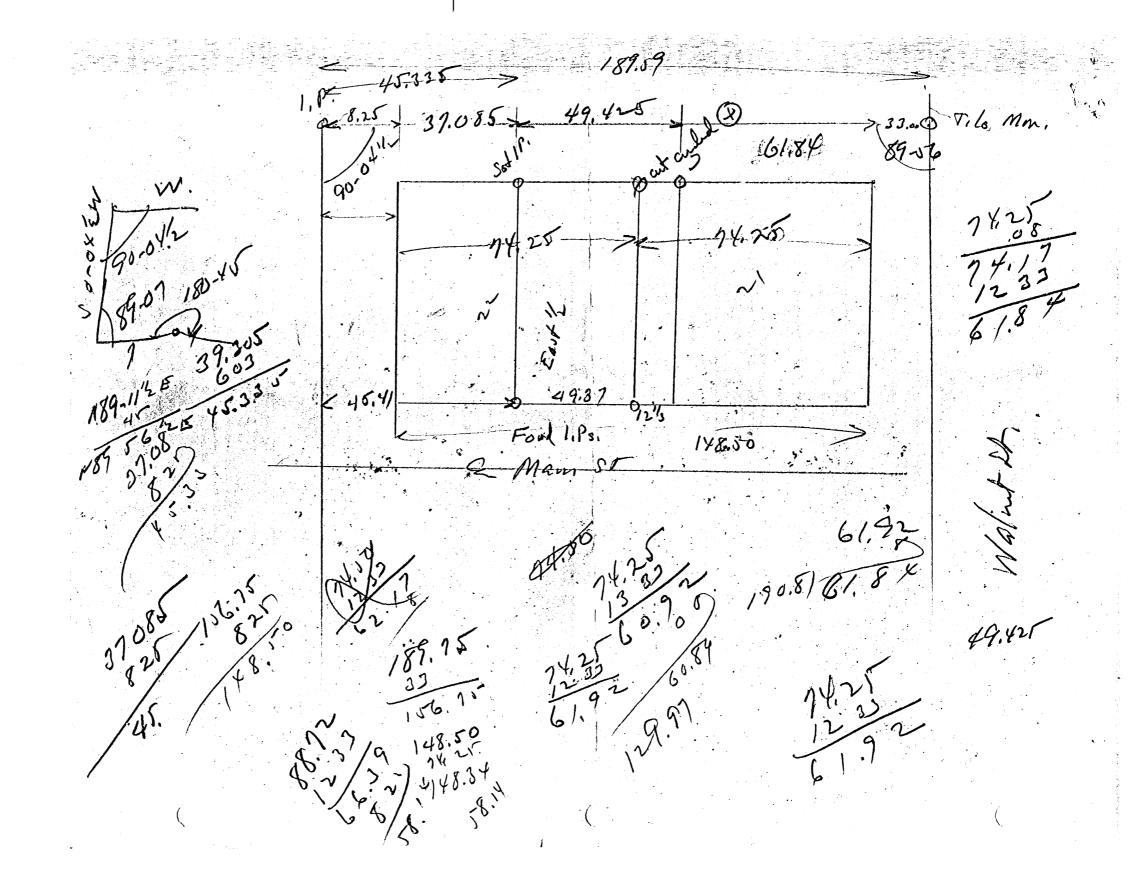


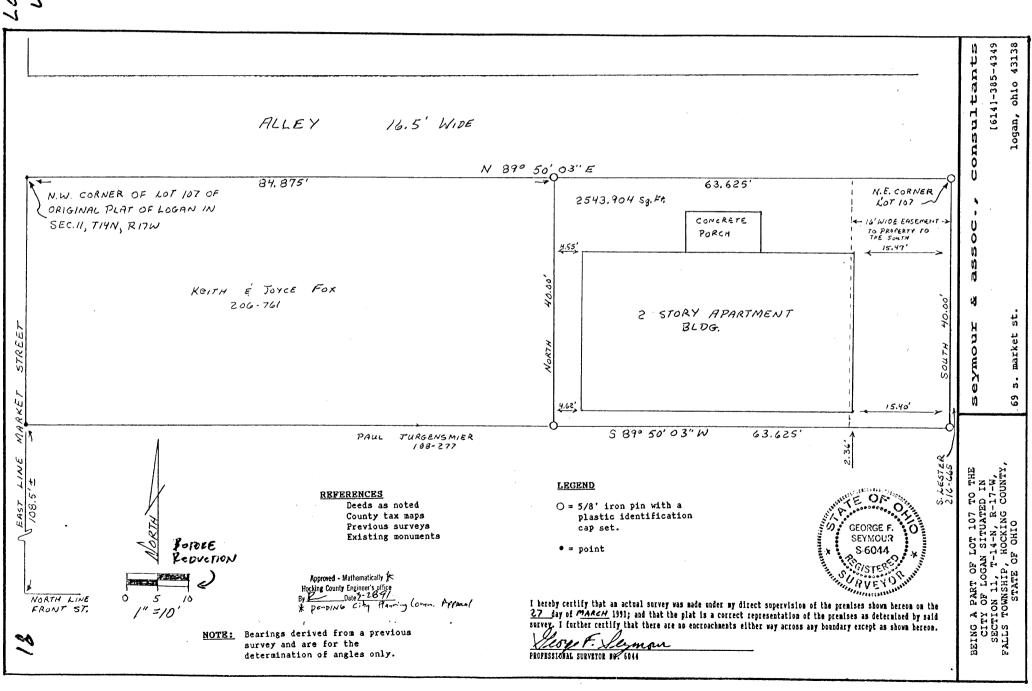
Market Hards F9/15/17 18 53/5-4 54 30 - 493. 1-4 18-54 Plat nade fin Burgar Main Heavy hus 10/18 Tugt Ines 54 PHLO+53. East Line Indefinite Allay c=21 Donated, June ALBERT W. SEABING COUNTY ENGINEER 1949 - 196 Sketch. Pt Lot 53 Desd Record Volles pg 300 City of Logon Hocking County Ohio. Note aamest work out distance. Deeds distances land a lidge.

March 10 1947



45.335'	orth of Main 5+	East -> 61.84'	Mon.
Set I.P.		2 - Cut ⊕ in Conc. Driveway	
		[ - 사용 기업 등 기업	
			709:
			27/
		Donated, June 1982, by ALSERT W. SEABRIGHT, P.E. COUNTY ENGINEER 1949 - 1964	
	H.M. Boocks Vol 74 page 606	COUNT LIVE	, s
기 기계	101 /41 page 1606		
	22		
	z, c,		3.63 () 3.63 (
	90		\ \ \ \ \ \ \ \ \ \ \ \ \ \ \ \ \ \ \
	15/2		7. 60 7. 88 83
, <u>, , , , , , , , , , , , , , , , , , </u>	10. 20. 20. 3. 3. 3. 3. 3. 3. 3. 3. 3. 3. 3. 3. 3.		2 2 2 3
9.			
<b>0</b>	7/37		
	7. 2		25 / F / S / S / S / S / S / S / S / S / S
Lot	22	Lot 21.	Z 0 2 %
Found I.P.	189° 56' 30"E 49.32'	North Line Main 3+2	





### EXHIBIT "A"

Being a part of the tract of land that is now or formerly in the name of Keith & Joyce Fox as recorded in Deed Book 206 at page 761, Hocking County Recorder's Office, said tract being a part of Lot 107 to the City of Logan situated in Section 11, T14N, R17W, Falls Township, Hocking County, State of Ohio, and more particularly described as follows:

Beginning at a 5/8 iron pin with a plastic identification cap set on the northeast corner of lot 107;

Thence along the east line of said lot, South a distance of 40.0 feet to a 5/8 iron pin with plastic identification cap set.

Thence leaving said lot line, South 89 degrees 50 minutes 03 seconds West a distance of 63.625 feet to a 5/8" iron pin with a plastic identification cap set;

Thence North a distance of 40.00 feet to a 5/8" iron pin with a plastic identification cap set on the north line of Lot 107;

Thence along said north line, North 89 degrees 50 minutes 03 seconds East a distance of 63.625 feet to the place of beginning, containing 2543.904 square feet, more or less, subject to a 16 foot wide easement off of the east side for ingress and egress to the property to the south and all other easements of record.

The bearings used in the above described tract were derived from a previous survey and are for the determination of angles only.

The above described tract was surveyed by George F. Seymour, Ohio Professional Surveyor No. 6044, March 27, 1991.

Approved - Mathematically \*

Hocking County Engineer's office

By Date 3-20-7/

Planning Comm. Approved

\* Pending City Planning Comm. Approved

offset in Sidowalles South Line Becord St FA11512 CC 10798 Lot 91 GAIASO SEGO -> 8.25 Platwidth Lot 74.25 24,12/2 under Hos . 125 36.622 I.P. Buried Monument a Dilau South of Second

14.25 Nominal Plat. 015.74.25 37,50 under llus. Note Longth of lots O. Plus 1,24' width of Lots Under Plus 1/2 110.76 36,63 31.50 14.13

Control 18. Survey for Charles Lyke
Lot 98 and Pt Lot 97 Second St west of Orchard St-(south and West)

Dos 19- July 16 1968 4 Second St Nomminal Width Lots 74.13 Actual 3663 37.50 0.12 Under Plus nonated, June 1982, by CEABRIGHT, P.E., P.S. -Lot Control Mon. 32.50 14,13 16.5

P. O. Box 26

## GEORGE F. SEYMOUR & ASSOCIATES Engineering, Surveying & Mapping Service Logan, Ohio 43138

Phone: 614/385-4349

Description of Tract being Transfered from Thelma Montgomery to the Trustees of the V.F.W. & D.A.V.

Being a part of Lot 64 to the City of Logan, situate in Section 11, T14N, R17W, Falls Township, Hocking County, State of Ohio, and more particularly described as follows:

Beginning, for reference, at the northeast corner of Lot 64to the City of Logan;

Thence with the north line of said Lot 64, North 89° 58' 01" West a distance of 41.42 feet to a 5/8" iron pin;

Thence leaving the north line of said Lot 64, South 0° 17' 10" East a distance of 24.50 feet to a point, said point being the principal place of beginning of the tract herein described;

Thence South 89° 58' 01" East a distance of 6.00 feet to a point; Thence South 0° 17' 10" East a distance of 25.00 feet to a point; Thence North 89° 58' 01" West a distance of 6.00 feet to a 5/8". iron pin;

Thence North 0° 17' 10" West a distance of 25.00 feet to the principal place of beginning, containing 150.00 square feet.

The above described tract was surveyed by George F. Seymour, Ohio Registered Surveyor No. 6044, July 7, 1977.

**APPROVED** 

HOURING COUNTY ENGINEER'S OFFICE

Thence North 0° 17'  $10^{\prime\prime}$  West a distance of 25.00 feet to the principal place of beginning, containing 150.00 square feet.

The above described tract was surveyed by George F. Seymour, Ohio Registered Surveyor No. 6044, July 7, 1977.

## TRACT TWO:

Situated in the County of Hocking, in the State of Ohio and in the City of Logan, and bounded and described as follows:

Being a part of Lot 64 to the City of Logan, situate in Section 11, T14N, R17W, Falls Township, Hocking County, State of Ohio, and more particularly described as follows:

Beginning at a 5/8" iron pin set on the north line of Lot 64, from which the northeast corner of said Lot 64 bears South 89° 58' 01" East a distance of 41.42 feet;

Thence with the north line of said Lot 64, North 89° 58' 01" West a distance of 6.00 feet to a point;

Thence leaving the north line of said Lot 64, South 0° 17' 10" East a distance of 24.50 feet to a point;

Thence South 89° 58' 01" East a distance of 6.00 feet to a point;

Thence North  $0^{\circ}$  17'  $10^{\circ}$  West a distance of 24.50 feet to the place of beginning, containing 147.00 square feet.

The above described tract was surveyed by George F. Seymour, Ohio Registered Surveyor No. 6044, July 7, 1977.

(see back for continuation)

LAST TRANSFER: Deed Record Volume, 158, Page 404 for Tract One; Volume 166, Page 583 for Tract Two, Records of Deeds, Hocking County, Ohio.

To have and to hold said premises, with all the privileges and appurtenances

thereunto belonging, to the said Grantee , ALICE J. MONTGOMERY

her heirs and assigns forever.

And the said Granter, THELMA E. MONTGOMERY,

for herself und her

heirs,

do es hereby covenant with the said Grantee, ALICE J. MONTGOMERY,

her heirs and assigns, that

she is

lawfully seized of the premises

aforesaid; that the said premises are Fre and Clear from all Incombrances whatsvever except accrued, determined taxes for the year 1979, which shall be paid by the Grantor, and accrued, undetermined taxes for the year 1980, which shall be prorated between the parties to the date hereof with Grantor paying all that portion thereof prior thereto, and Grantee assuming and agreeing to pay all that portion accruing thereafter; and further excepting easements, rights-of-way and because it is a second of the same of the same and the same of the sa

Approved - Mathematically ocking County Enginesi's Office

15°

.?

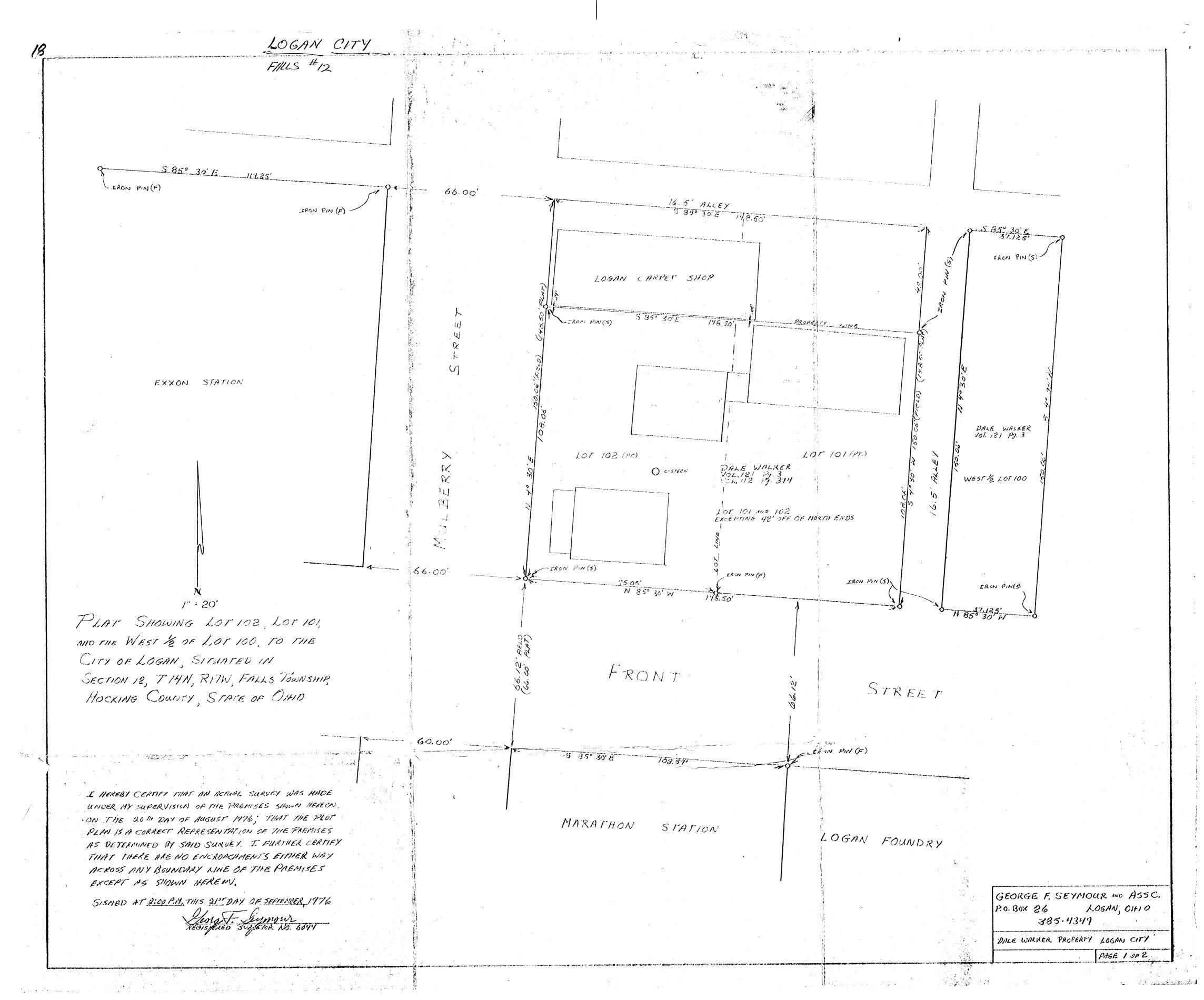
non Alley Intersection Falls/26.Cho.1 90-043 13 PIP East 37.08 LOYZZPt. Food Carlos Galfin Survey - Monuments Lor Wilot22 Cityot Logan Wiz Lot 22 City of Logan March 23 Ab1 AWScobushtles in Ohio Donated, Juno 1982, by OCUNTY ENGINEER 1949 - 196 x Cotin Footer Conc. Foundation Kell Cut in Horth Edge Side Walk & Mainst april 196; Mon. Allog Intersection with of Mainst.

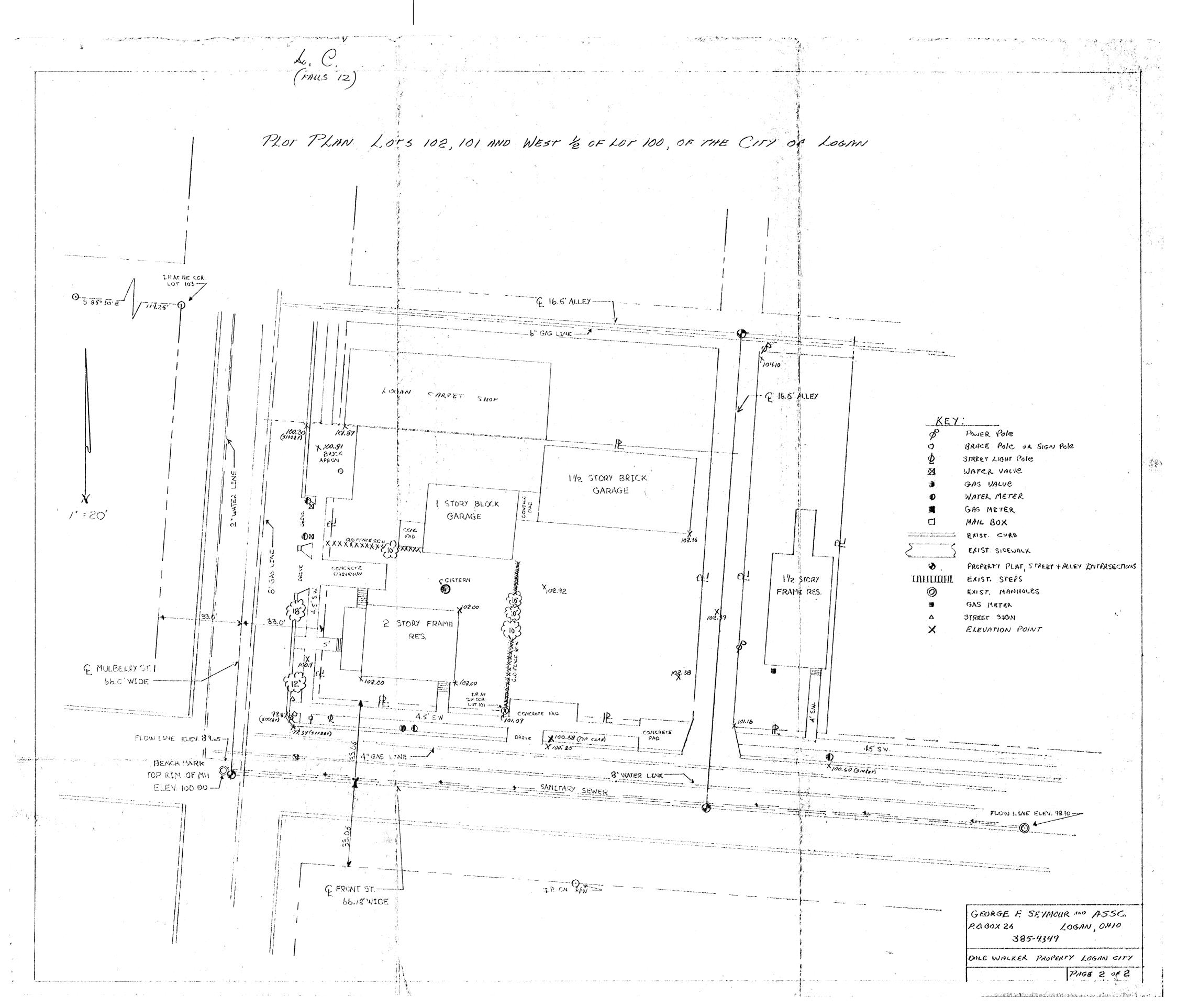
# CARLOS GAFFIN Wa Lot 22, Logan

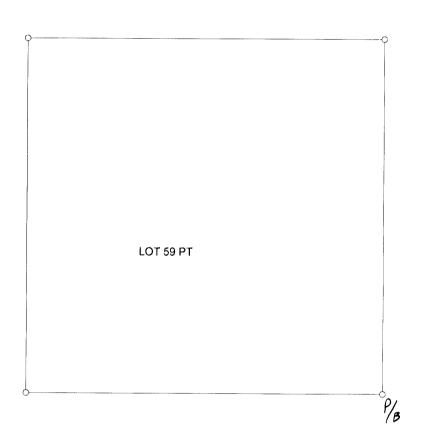
Being the West half of Lot 22 as the lots are consecutively numbered in the City of Logan, Section 12, Falls Township, T14N, R17W, Hocking County and State of Ohio, and further described as beginning at a cross cut in the sandstone curb for the east line of the alley immediately west of said Lot 22 and the north line of Main Street, in said City of Logan; thence North O degrees -04 minutes - 30 seconds East 148.50 feet on said east line of the alley to its intersection with the south line of the alley immediately north of said Lot 22, and now marked with an iron pin; thence East on said south line of the alley 37.08 feet to an iron pin; thence South O degrees - 04 minutes - 30 seconds West across said Lot 22, to the said north line of Main Street, a distance of 148.50 feet and marked by a cross cut in the footer of a concrete foundation for a steel pole, a kerf is also cut in the concrete sidewalk at the north edge of said walk; thence West 37.08 feet to the place of beginning, containing 5506 Sq.Ft., more or less.

Carlos Saffin Wiz Dogen

meenthely muchuled in the aty of Joges Setus 12, Hook Falls Tourship (TIN) RINW Hohing Courty and Clate of Olis, and Juther alserted as! beginning at a cross cut in the sand atme out for the east live of the ally immediately west of said Lut 22 and the Me mith line of Main Street in said lift of Logar, there North 0°-04'-30' Bart 148.50 pt In would east lie of the alley to its intersection with the south hie of the alley immediately routh of said Lof 22, and now would with an view pen; Other teas East on said south lie of the allow 37.08 1/ to on un pin Thema South 0°-04 - 30" West acoss said dot 22, to thiswith line of Heavy Eteel, a distance of 148,50 ft and marked Sundatur for steel pole, a keef is also cut of in the concrete side walk at the north edge of said walk; thene West 37.08 ft to the place! beging, onland 5506 east more or less,







ALNUT ST

SECOND ST

LOGAN CITY FALLS 12

# GESLIN LOT 59

Being the South part of Lot 59 in the City of Logan, Hocking County and State of Ohio and further described as follows:

Beginning at an iron pin set at the intersection of the West line of Walnut Street and the North line of Second Street, said iron pin being the South east corner of said lot 59; thence on the said West line of Walnut Street North 73.50 ft. to an iron pin, thence across said lot 59, West 74.19 ft. to an iron pin on the West line of said lot 59; thence on the said West line of Lot 59, South 73.50 ft. to an iron pin set on the said North line of Second Street; thence on the said North line of Second Street; thence on the said North line of Second Street; thence of beginning, containing 0.12 acres more or less.

Consted, June 1982, by MERT W. SEABRIGHT, P.E., P.S. COUNTY ENGINEER 1949 - 1964

. .

GEORGE F. SEYMOUR & ASSOCIATES Engineering, Surveying & Mapping Service Logan, Ohio 43138

Phone: 614/385-4349

HN-107 SHOWING NO. 3 TO THE CITY THE PARTITION

Logan Sec.

FALLS

LOGAN

0

JI O

O T ARON PIN (S)

MULBERRY

57.

ステスト

57 a. .

A MERCEN CENTER THAY AN ACTOR UNDER THE TOTAL OF THE CERTAIN AND THE CENTER OF CHARGE OF CHARGE AND ACTOR OF CHARGE OF CHARGE

子子を

HONTE TIPIN - Q

1-074

74.25' NORTH

S89° 59' 50" E 39.95'

Approved - Mathematical Hocking County Engineer's Office

Date 25

HUNTER ST

3845 57 50°E 108,65

B/W->

8075.35 SQ. FI TRACT NO. N

N 89° 59 50 W 108.97'

STERRING SAFEREN No. No.

500" 19" 36"W

TRACT MO.

2950.69 SQ.FT

39.53° N 89°59 50° N

## Seymour-Shaw & Associates, Inc.

Consulting Engineers & Surveyors

WILLIAM R. SHAW, P.E. GEORGE F. SEYMOUR, P.S.

PHONE 614 - 385-4349 615 WALHONDING AVE. LOGAN, OHIO 43138

Description of Survey of In-Lot 3, Pt.

Being a part of In-Lot 3 situate in the City of Logan, Section 11, T14N, R17W, Falls Township, Hocking County, State of Ohio, and more particularly described as follows:

Beginning at a 5/8" iron pin set on the northwest corner of

In-Lot 3 to the City of Logan;

Thence with the north line of said lot, South 89° 59' 50" East a distance of 39.95 feet to a 5/8" iron pin;

Thence leaving said north line, South 0° 19' 30" West a distance of 74.25 feet to a point on the south line of said In-Lot 3;

Thence with the south line of said lot, North 89° 59' 50" West a distance of 39.53 feet to the southwest corner of said In-Lot 3;

Thence with the west line of said lot, North a distance of 74.25 feet to the place of beginning, containing 2950.69 square feet, more or less.

The above described tract was surveyed by George F. Seymour, Ohio Registered Surveyor No. 6044, October 16, 1978.

Approved - Mathematically Hocking County Engineer's Office

By 1772.6 Date 11-38-7

BETHE THE W/2 OF LOT NO. 61 OF THE ORIGINAL TOWN OF LOCAN, SEE. 12 FALLS TWP., T-IAN, R-17W, HOCKETHE CO., OHTO MORE: CETTED BENEFIES ARE 130000 ON THE MOREN R/W LTHE OF SECOND ST. AS RUMBING 389.57.17."W.

