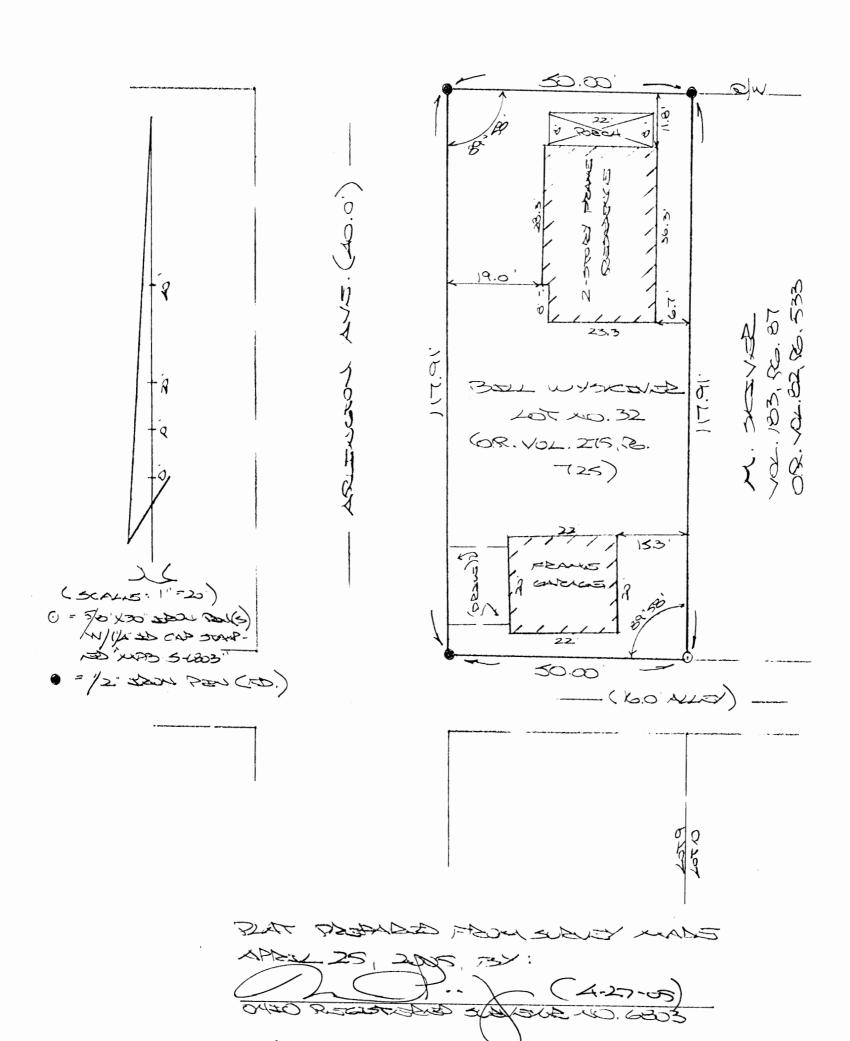
FORMS TUP. T-1M, R-MW, MONTER CO., OHE

### - SECOND ST. (40.0)



Fall 4/2 + 136 North Fred Rochester Lots | (in Maine Spippa Redustry) The same of the sa Note these inside Donated, June 1982, by ALBERT W. SEABRICHT, P.E., R. COUNTY ENGINEER 1949 - 190. Plat of

OIL, CHEMICAL & ATOMIC WORKERS UNION LOCALT-630 Logar Ohio Part JE'4 Jec 12 & Part Lot 12 Sec 13 Falls Trys TIAN RITH Hocking County Chio Check Survey by A.W. Jeabright Marzo-271469

# HARRY FREEMAN Division of Lot 57 and 58 Raygerl Addition South part

Being the south part of Lots No. 57 and 58 of Raygerl Addition to the City of Logan, situate Section 12, Falls Township, T14N, R17W, Hocking County and State of Ohio, and further described as follows: Beginning at an iron pin set at the southwest corner of said Lot 57; thence on the north line of Second Street, North 89 degrees - 23 minutes East 105 feet to an iron pin set at the southeast corner of said Lot 58; thence North and parallel with Norwood Avenue on the east line of said Lot 58, a distance of 51.66 feet to an iron pin; thence South 89 degrees - 23 minutes West 105 feet to an iron pin on the east line of said Lot 57; thence South 51.66 feet to the place of beginning, containing 0.1245 Acres.

Donated, June 1982, by ALEERT W. SEABRICHT P.E. COUNTY ENGINEER 1940

Falls 12 L, C.

HARRY FREEMAN
Division of Lot 57-58
Raygerl Addition
North Part

Being the north part of Lots No. 57 and 58 of Raygerl Addition to the City of Logan, situate Section 12, Falls Township, Thin, R17W, Hocking County and State of Ohio, and further described as follows:

Beginning at an iron pin set on the west line of said Lot 57 a distance of 51.66 feet from the southwest corner of said lot; thence

North on the east line of Norwood Avenue, 66.34 feet to the northwest corner of said Lot 57; thence North 89 degrees - 23 minutes East on the north line of said Lot 57 and parallel with Second Street, 105 feet to the northeast corner of said Lot 58; thence South on the east line of said Lot 58 and parallel with said Norwood Avenue, 66.34 feet to an iron pin; thence South 89 degrees - 23 minutes West parallel to the north line of SecondsStreet 105 feet to the place of beginning, containing 0.1599 Acres.

Donated, June 1982, by ALBERT W. SEABRIGHT, P.H. COUNTY ENGINEER 1949 Metal Powder Products, Inc.
Dayton, Ohio
From John Dougherty
Pt. Lot 19, Sec. 12, Falls

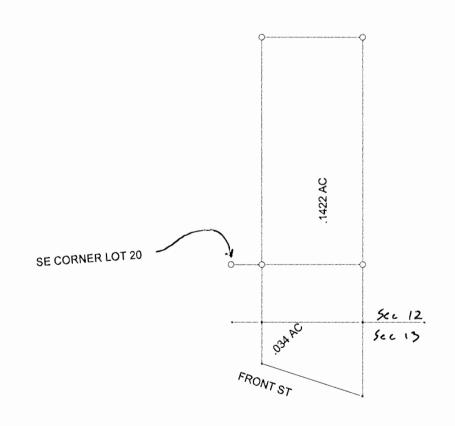
Being a part of Lot 19, Section 12, Falls Township, T14N, R17W, Hocking County and State of Ohio, and further described as follows: Beginning at an iron pin on the rest line of said Lot 19 at the southeast corner of the Hocking County Board of Commissioners land (known as the Fair Grounds) from which iron pin the southwest corner of the southeast quarter, said Section 12, bears South 721 feet and west 1372.85 feet; thence from said iron pin and on the east line of said Hocking County Board of Commissioners land, North 0° - 06' - 30" East 190.27 feet to an iron pin; thence South 89° - 56' - 30" East 250.13 feet to an iron pin; thence South 89° - 52' West 250 feet to an iron pin on the east line of Raygerl Allotment; thence on said east line of Raygerl Allotment North 0° - 08' West 267.74 feet to the place of beginning, containing 2.6293 Acres, more or less.

1217/92 BY JC PROJ. Nº 27921 L

LOGAN CITY
Lot 18 Pt + 19+20
Rayger1 Add
(Falls 12+13)

Approved - Mathematically - On 17
Hocking County Engineer's office
By An Date 12-31-62

FALC 1422 Ac



## Donated, Juno 1992 by ALBERT W. SEABRICHT, P. S. COUNTY ENGINEER 1949 - 195

LOGAN

Fred Rochester
Part SE Quarter, Sec. 12, Falls
East of Raygerl Add.
Also tract between Highway and above Lot

#### FIRST PARCEL

Being a part of the Southeast quarter of Section 12, Falls Township, T14N, R17W, Hocking County and State of Ohio, and further described as beginning at an iron pin set South 85° - 49' - 30" East 16 feet from the iron pin markingthher Southeast corner of Lot 20, Raygerl Allotment as platted on Page 211, Village Plat Book #1, Hocking County Recorder's Office; thence South 85° - 49' - 30" East 52.5 feet to an iron pin; thence North 4° - 05' - 30" East 118 feet to an iron pin; thence North 85° - 49' - 30" West 52.5 feet to an iron pin; thence South 4° - 05' - 30" West 118 feet to the place of beginning, containing .1422 acres.

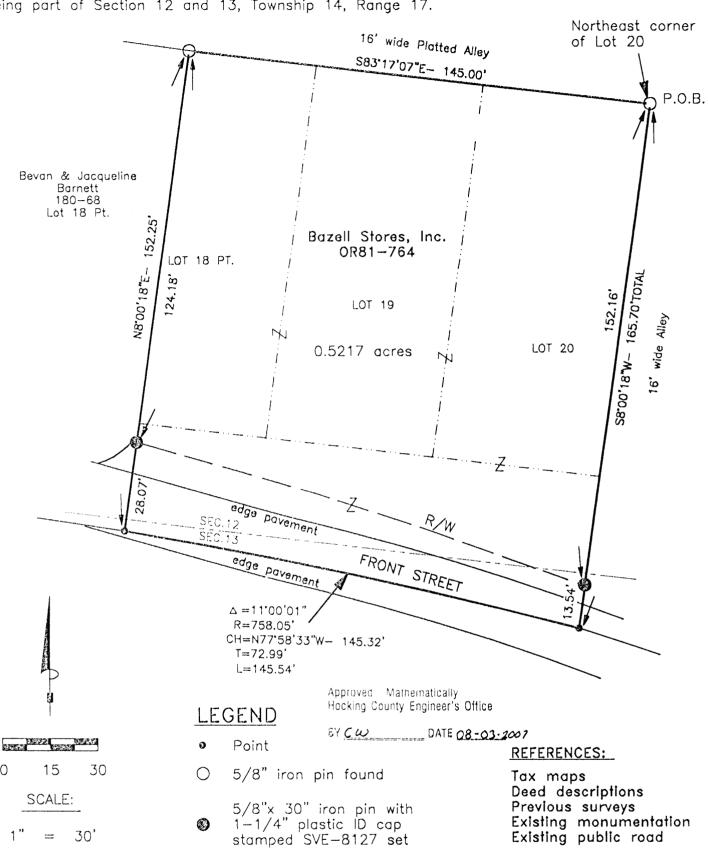
#### SECOND PARCEL

Being a part of the Southeast quarter of Section 12, and part of
Lot 12 of Section 13, Falls Township, Hocking County, and State of Ohio,
and further described as beginning at an iron pin set South 85° - 49' - 30"
East 16 feet from the iron pin marking the Southeast corner of Lot 20,
Raygerl Allotment as platted on Page 211, Village Plat Book #1, Hocking
County Recorder's Office: thence South 85° - 49' - 30" East 52.5 feet to
an iron pin; thence South 4° - 05' - 30" West 68.30 feet, (crossing the
north line of said Section 13 at 30 feet) to a point in the center line
of the State Highway: thence with the said center line (the long chord
being North 68° - 07' west 55.11 feet) to a point: thence North 4° - 05' 30" East 51.55 feet (passing the said north line of Section 13 at 21.55
feet) to the place of beginning, containing .07 Acres, 0.036 Acres being
in Section 12 and 0.034 Acres being in Section 13.

Sec. 12+13 Falls Twp.

PLAT OF A 0.5217 ACRE TRACT FOR BAZELL STORES, INC. Map 27 Logun Lity

Situated in the City of Logan, Falls Township, Hocking County, Ohio; being all of Lots 19 and 20 and part of Lot 18, all of the Raygerl Allotment as recorded in Village Plat Book 2, Page 211, Hocking County Recorder's Office and part of a tract south of said Raygerl Allotment; being part of Section 12 and 13, Township 14, Range 17.



#### REFERENCE BEARING:

The east line of said Lot 20 as South 08 degrees 00 minutes 18 seconds West. Bearings are based upon an assumed meridian and are to denote angles only.

#### **CERTIFICATION:**

I hereby certify that an actual survey was made under my supervision of the premises shown hereon on the 1st day of August , 2007 and that the plat is a correct representation of the premises as described by said survey.

Registered Surveyor No. 8127

Survey by:

S. Vince Evans Surveying — S. Vince Evans P.S. 8127 64103 Woodgeard Road, Creola, Ohio 45622 Phone (740) 380-3884 FAX (740) 596-5831

#### SURVEY DESCRIPTION OF A 0.5217 ACRE TRACT FOR BAZELL STORES, INC.

Situated in the City of Logan, Falls Township, Hocking County, Ohio; being all of Lots 19 and 20 and part of Lot 18, all of the Raygerl Allotment as recorded in Village Plat Book 2, Page 211, Hocking County Recorder's Office and part of a tract south of said Raygerl Allotment; being part of Section 12 and 13, Township 14, Range 17; and being more particularly described as follows:

Being all of said tracts as described in deed book Volume OR81, Page 764 to Bazell Stores, Inc.

Beginning at a 5/8" iron pin found at the Northeast corner of said Lot 20;

Thence with the west line of an alley, South 08 degrees 00 minutes 18 seconds West a distance of 165.70 feet to a Point in the pavement of Front Street, passing a 5/8" iron pin set on the north right of way line of Front Street at a distance of 152.16 feet;

Thence along a curve to the left having the delta angle of 11 degrees 00 minutes 01 seconds, a radius of 758.05 feet, an arc distance of 145.54 feet, a tangent of 72.99 feet, and the chord of which bears North 77 degrees 58 minutes 33 seconds West a distance of 145.32 feet to a Point in the pavement of Front Street;

Thence North 08 degrees 00 minutes 18 seconds East a distance of 152.25 feet to a 5/8" iron pin found on the south line of an alley, passing a 5/8" iron pin set on the north right of way line of Front Street at a distance of 28.07 feet;

Thence with the south line of an alley, South 83 degrees 17 minutes 07 seconds East a distance of 145.00 feet to the point of beginning and containing 0.5217 acres, more or less, subject to the public right of way of said Front Street and any public or private easements of record.

The above 0.5217 acre survey was based upon information obtained from tax maps, deed descriptions, previous surveys, existing monumentation, and an existing public road. The reference bearing for this survey is the east line of said Lot 20 as South 08 degrees 00 minutes 18 seconds West. Bearings are based upon an assumed meridian and are to denote angles only.

All iron pins set by this survey are 5/8" by 30" and are capped by a 1-1/4" plastic identification cap stamped "SVE-8127".

The above described property was surveyed by S. Vince Evans, Ohio Registered Surveyor No. 8127, on August 1, 2007.

**EVANS** 

5. 65 6w S. Vince Evans, P. S. 8127

Survey by: S. Vince Evans Surveying S. Vince Evans, P. S. 8127 64103 Woodgeard Road Creola, Ohio 45622 Phone (740) 380-3884

FAX (740) 596-5831

Approved - Mathematically Hocking County Engineer's Office

BY CW DATE 08-03-2007

· neg

Small Building
about 12
over line Place with doed Bottom Stop Porch Sketch showing Location Iron Pins Lot 93. & Main St.

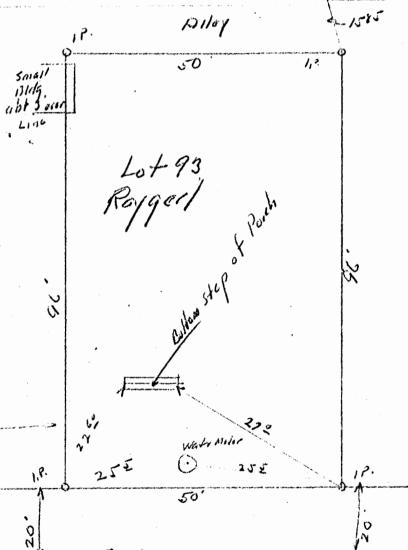
27

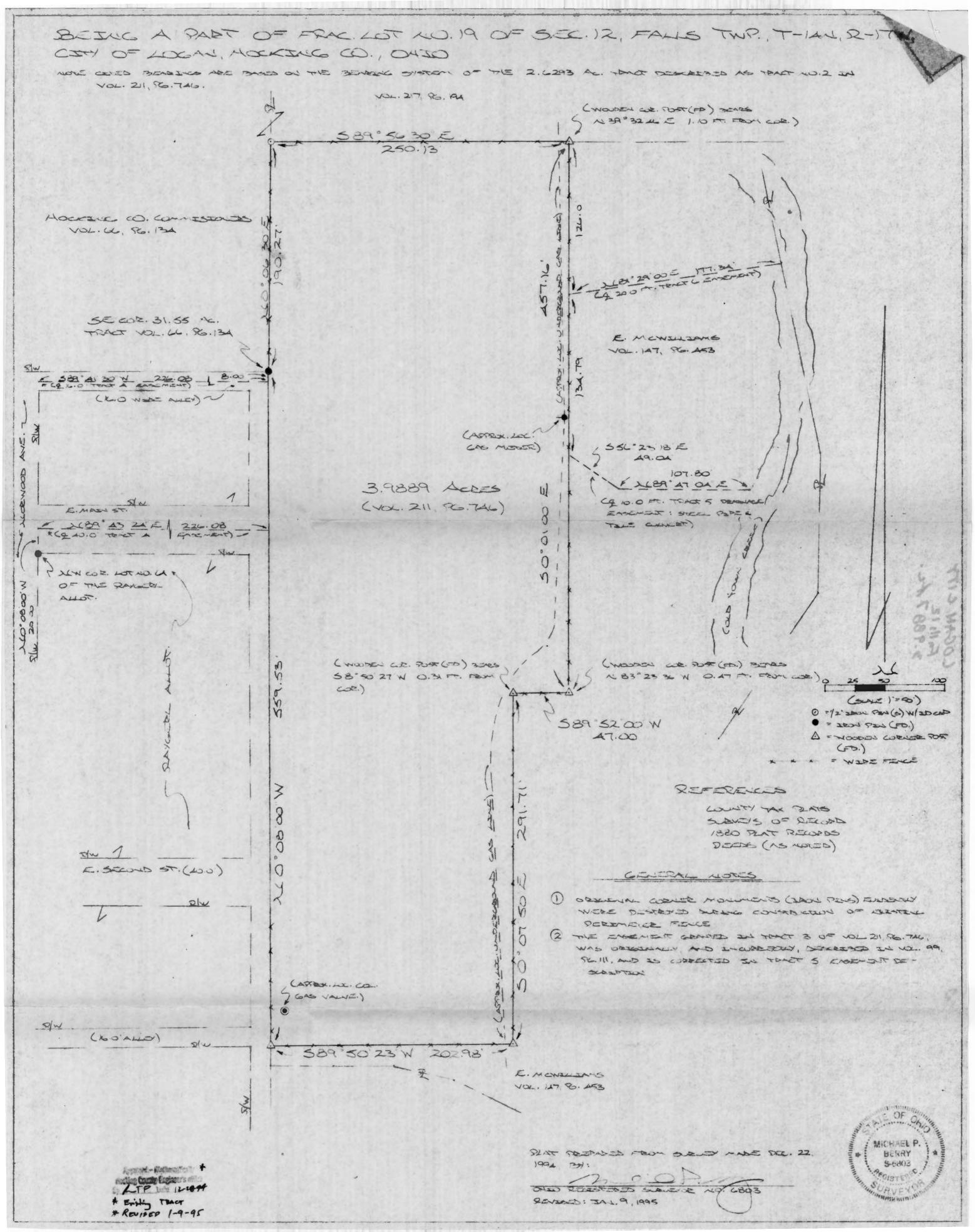
Original to Cross
Survey July 8 1946

and Rednight

Donated, June 1982 by ALBERT W. SEABRIGHT COUNTY ENGINEER 194

Fair Crowd





#### DESCRIPTION OF 40.0 FT WIDE EASEMENT

Being a 40.0 ft. wide easement for the purpose of ingesss & egress, construction of and maintainence of utility pipelines as convexed in and approximately described in Vol. 211, Pg. 746. The centerline of said easement is described as follows:

Beginning at a point on the east right-of-way line of Norwood Ave. of the City of Logan, said point being referenced by an iron pin found on the NW corner of Lot No. 64 of the Raygerl Allotment to said City of Logan which bears S 0°08' 00" E a distance of 20.00 ft.;

Thence, with the centerline of East Main Street, of said City of Logan, N 89 43' 24" E a distance of 226.08 ft. to a point of termination on the west line of the 2.6293 Ac. tract described in Vol. 211, Pg. 746.

The above description is the result of an actual survey made by Michael P. Berry, Ohio Registered Surveyor NO. 6803, on January 9, 1995.

Michael P. Berry #680

Mente Cosposite 1-9-45

#### DESCRIPTION OF 16.0 FT. WIDE EASEMENT

Being a 16.0 ft. easement for the purpose of ingress & egress, construction of and maintainence of utility pipelines as converted in and approximately described in Vol. 211, Pg. 746. The centerline of said easement is described as follows:

Beginning at a point on the west line of the 2.6293 Ac. tract described in Vol. 211, Pg. 746, said point being referenced by an iron pin found on the SE corner of a 31.55 Ac. tract described in Vol. 66, Pg. 134, which bears N 0 06' 30" E a distance of 8.00 ft.;

Thence, with said easement centerline and along the centerline of a dedicated 16.0 ft. wide alley of the City of Logan, S 89 41' 30" W a distance of 226.08 ft. to a point on the east right-of-way line of Norwood Ave. of said City.

The above description is the result of an actual survey made by Michael P. Berry, Ohio Registered Surveyor No. 6803, on January 9, 1995.

Michael P. Berry

#6803

M County Cognocias Village 1-9-95

#### DESCRIPTION OF 10.0 FT. WIDE EASEMENT

Being a 10.0 ft. wide easement across part of the tract described in Vol. 147, Pg. 453, and being the same easement conveyed for the purpose of water discharge as approximately described in tract No. 5 of Vol. 211, Pg. 746. The centerline of said easement is described as follows:

Beginning at a point on the east line of the 2.6293 Ac. tract described in Vol. 211, Pg. 746, said point being referenced by the NE corner of said 2.6293 Ac. tract which bears N  $0^{\circ}$  O1' 00" W a distance of 260.79 ft.;

Thence, with an existing steel pipe and tile culvert the following two (2) courses:

- 1) S 56°23' 18" E a distance of 49.04 ft. to a point;
- 2) N 89°47' 04" E a distance of 107.80 ft. to a point of discharge on the west bank of Old Town Creek.

The above description is the result of an actual survey made by Michael P. Berry, Ohio Registered Surveyor No. 6803, on January 9, 1995.

74 1-9-95

Michael P. Berry

#### DESCRIPTION OF 20.0 FT. WIDE EASEMENT

Being a 20.0 ft. wide easement for the purpose of construction and maintainence of a drainage pipeline across part of the tract described in Vol. 147, Pg. 453, said easement conveyed and approximately described in tract No. 6 of Vol. 211, Pg. 746.

The centerline of said easement is described as follows:

Beginning at a point on the east line of the 2.6293 Ac. tract described in Vol. 211, Pg. 746, said point being referenced by the NE corner of said 2.6293 Ac. tract which bears N  $0^{\circ}$  Ol' OO' W a distance of 126.00 ft.;

Thence, with said easement centerline, N 81°29' 00' E a distance of 177.34 ft. to a point of termination on the west line of said tract described in Vol. 147, Pg. 453.

The above description is the result of an actual survey made by Michael P. Berry, Ohio Registered Surveyor No. 6803, on January 9, 1995.

Michael P. Berry

(

#### DESCRIPTION OF SURVEY FOR METAL POWDER SPECIALTIES, INC.

Being a tract of land last transferred in Vol. 211, Pg. 746, Hocking Co. Deed Records, situated in Frac. Lot No. 19 of Sec. 12, Falls Twp., T-14N, R-17W, City of Logan, Hocking Co., Ohio, and being more particularly described as follows:

Beginning at an iron pin found on the SE corner of a 31.55 Ac. tract described in Vol. 66, Pg. 134;

Thence, with part of the east line of said 31.55 Ac. tract, N 0 06' 30" E a distance of 190.27 ft. to an iron pin set;

Thence, with part of the south line of a 0.85 Ac. tract described in Vol. 217, Pg. 194, S 89° 56' 30" E a distance of 250.13 ft. to a point, said point being referenced by a wooden corner post found which bears N 39° 32' 46" E a distance of 1.10 ft.;

Thence, with the westerly boundary of a 5.1664 Ac. tract described in Vol. 147, Pg. 453, the following four (4) courses:

- 1) S 0 01' 00" E a distance of 457.16 ft. to a point, said point being referenced by a wooden corner post found which bears N 83 23' 36" W a distance of 0.47 ft.;
- 2) S 89° 52' 00" W a distance of 47.00 ft. to a point, said point being referenced by a wooden corner post found which bears S 8° 50' 27" W a distance of 0.31 ft.;
  - 3) S 0°07' 50" E a distance of 291.71 ft. to a wooden corner post found;
- 4) S 89° 50' 23" W a distance of 202.98 ft. to a wooden corner post found; Thence, with the east line of a 16.0 ft. alley along the east boundary of the Raygerl Add. to the City of Logan, N 0°08' 00" W a distance of 559.53 ft. to the place of beginning, containing 3.9889 acres, more or less, and being subject to all valid easements.

Cited bearings are based on the bearing system of the 2.6293 Ac. tract described as tract No. 2 in Vol. 211, Pg. 746.

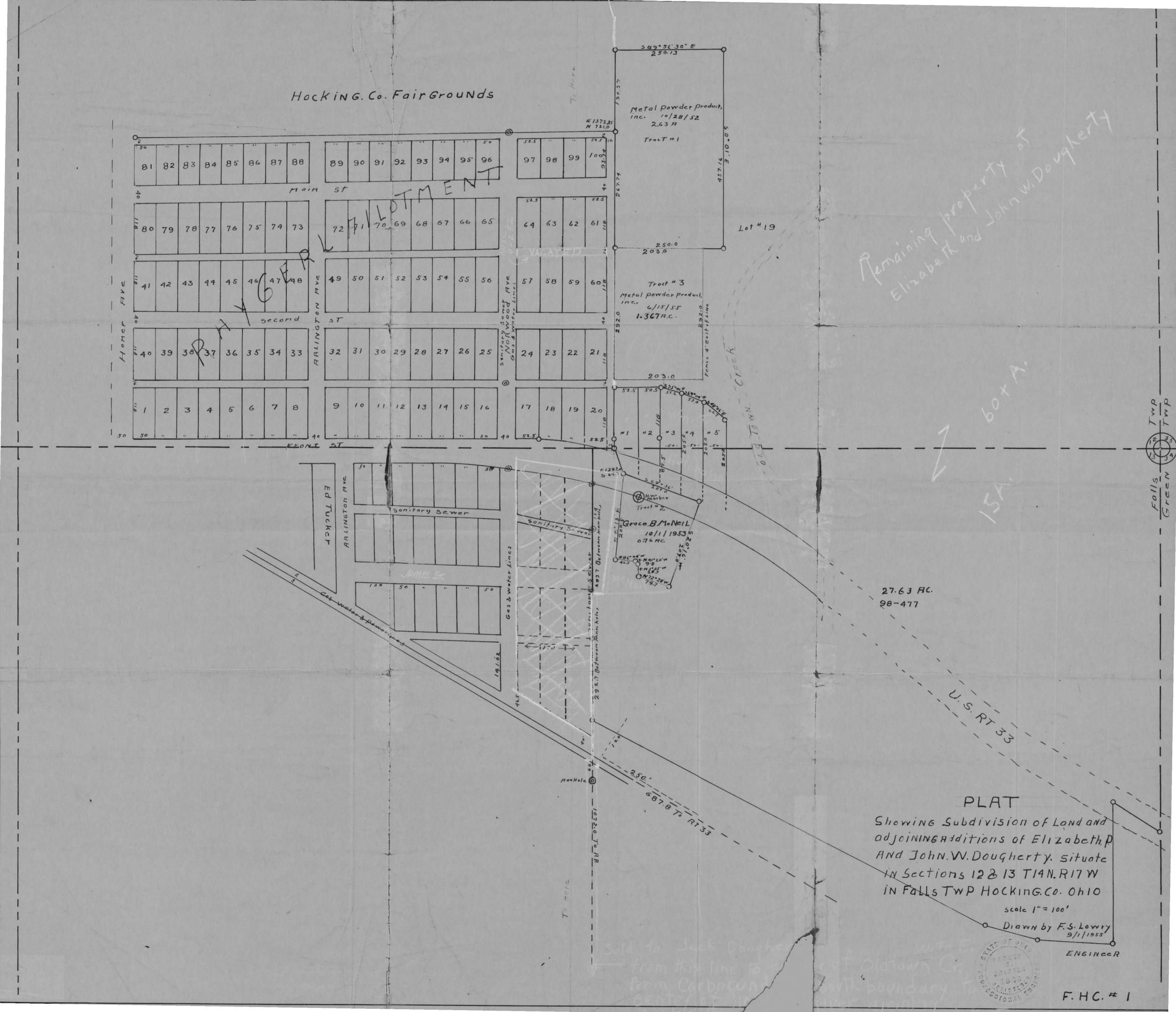
All iron pins described as being set are 1/2" X 30" with an attached plastic identification cap.

The above description is the result of an actual survey made by Michael P. Berry, Ohio Registered Surveyor No. 6803, on December 22, 1994.

Appropried - Malacamidically of the Hocking County Engineer's office to the 12-18-94.

The Links Tract

Gabaal D. Payer



Sanatory Sower (End) Ungraded Alley 16' 100,67 100.09 5 85° 49-30"E 145" WT40 1 Lot 19 Lot 20 P+Lo+18 Lot 17 James Daugherty K100.27 × 99.79 Average Elev 100.63 No pronounced changes in Elex exist on property norto the North or East Approx Ave Build Line X 100.68 1 N 85°-49'-30'W 145 101.22 101.07. S Water Valve North Plu Line 99.98 74" Storm Sever V.S.P. State HY 101.09 . 102.10 4º Curve Sec. 12 500/3 & State 101.74 101.92 Long Chord N 80° 31-30"W 145.4 MAYGERL HILLOTMENT LOTS. 20-19&P+18 And Small Tract between Lots & & State Highway 33. Sec 12813 Falls Trup TI4 RIT Hacking Co Ohio. Surrey by a. W. Labright Logan Ohio Apr 8-17, 1950 For Lerry Conkla Logan Ohio

Scal6 1'= 20'

LOGAN CITY Falls 12

16 Alley Unimproved 585° 49'-30'E PHLot 18 Lot 20 Lot 19 40.05-30" E Donated, June 1982, by ALBERT W. SEABRICHT P.B. COUNTY ENGINEER 1949 - 1064 N 850-49'-30'W 145' Morth R/W Line Proposed New Come State 14 \* 33 E. State Hy # 33. Black Tag. Long Chord N 80°-31-30'W 145.62'

ORIGINAL ON FILE

Sanatory Sower (end) Ungraded Alley 16' 100.09 white ! 5 85 49-30'E 145 Lot 19 P+Lo+18 Lot 20 James Daugherty 100.639 No pronounced changes in Elev exist on property nor to the North or East 22 Approx Axe Build Line 100.68 N 85". 49'-30"W 145" 01.22 a Water Valve 101.07. North Plw Line State HY 174" Sterm Sower V.S.P. 4º Corve 101.09 102.09 101.92 Long Chord N 80° 31-30"W 1 45.42 PAYGERL HILDTMENT LOTS 20-19&PHIS

And Small Tract between Lots & & State Highway \*33.

Sec 12813 Falls Two T14-R17 Hocking Co Ohio.

Survey by G.W. Labught Logan Ohio Apr 8 11. 1950

For Lerry Coakle Logan Ohio

original on File20-80

LOGHN CITY FALLS 12 \$137

LeRoy Conkle
Reygerl Addition Lot 20-19 and 40' off East Side Lot 18
Also strip North of State Route 33

#### FIRST PARCEL

Being a part of the Southeast quarter of Section 12, Falls Township, Tl4N, Rl7W, Hocking County and State of Ohio, and being Lots 20 - 19 and 40 feet off the East side of Lot 18, all in the Raygerl Allotment as platted on Page 211, Village Plat Book #1, Hocking County Recorder's Office, and further described as beginning at an iron pin set at the southeast corner of said Lot 20; thence on the south line of said Lots 20 - 19 and part Lot 18, North 85° - 49' - 30" West 145 feet to an iron pin, set 40' west 6f the southeast corner of said Lot 18; thence North 4° - 05' - 30" East 118.00 feet to an iron pin set on the north line of said Lot 18; thence on the north line of said part Lot 18, and Lots 19 and 20, South 85° - 49' - 30" East 145 feet to an iron pin set on the Northeast corner of said Lot 20; thence South 4° - 05' 30" West 118 feet to the place of beginning, containing .3928 Acres.

#### SECOND PARCEL

Situate in Section 12 and Lot 12 of Section 13, Falls Township, Hocking County, Ohio, and beginning at the Southeast corner of Lot 20 of Raygerl Allotment in said Section 12; thence South 4° - 05' - 30" West 47.70 feet (crossing the north line of said Section 13 at 30 feet) to the center line of the State Highway; thence with the center line of the said State Highway, the long chord being North 80° - 31' - 30" West 145.62 feet to a point; thence North 4° - 05' - 30" East 34.25 feet (crossing said north line of Section 13 at 4.25 feet) to an iron pin on

### Reygerl Addition Lot 20-19 and 40' off East Side Lot 18 Also strip North of State Route 33

#### FIRST PARCEL

Being a part of the Southeast quarter of Section 12, Falls Township, T14N, R17W, Hocking County and State of Ohio, and being Lots 20, 19 and 40 feet off the East side of Lot 18, all in the Raygerl Allotment as platted on Page 211, Village Plat Book #1, Hocking County Recorder's Office, and further described as beginning at an iron pin set at the southeast corner of said Lot 20; thence on the south line of said Lots 20, 19, and Part Lot 18, North 85° - 49' - 30" West 145 feet to an iron pin, set 40' west of the southeast corner of said Lot 18; thence North 4° - 05' - 30" East 118.00 feet to an iron pin set on the north line of said Lot 18: thence on the north line of said Part Lot 18, and Lots 19 and 20, south 85° - 49' - 30" East 145 feet to an iron pin set on the northeast corner of said Lot 20; thence South 4° - 05' - 30" West 118 feet to the place of beginning, containing .3928 Acres.

#### SECOND PARCEL

Situate in Section 12 and Lot 12 of Section 13, Falls Township, Hocking County, Ohio, and beginning at the southeast corner of Lot 20, of Raygerl Allotment in said Section 12; thence South 4° - 05' - 30" West 47.70 feet (crossing the north line of said Section 13 at 30 feet) to the center line of the State Highway; thence with the center line of the said State Highway, the long chord being North 80° - 31' - 30" west 145.62 feet to a point; thence North 4° - 05' - 30" East 34.25 feet (crossing said north line of Section 13 at 4.25 feet to an iron pin on the south line of

Lot 18 in the said Raygerl Allotment; said iron pin being 40 feet west of the southeast corner of said Lot 18; thence with the south line of Part Lot 18, Lots 19 and 20, south 85° - 49' - 30" east 145 feet to the place of beginning, containing 0.136 acres: 0.10 acres being in Section 12; and .036 acres being in Section 13.

ALTA/ACSUL PROPERTY SLEVEY OF 3.9889 AC. TRACT, PART OF FRAC. LOT NO. 19 OF SEC. 12, FALLS TWP. T-IAN. R-ITW, CITY OF LOGAN, HOCKING CO., OHSO NOTE: CARD BENETICS ARE BASED ON THE BEARING SYSTEM OF THE 2. LZB AC TRACT DESCRIBED AS TRACT NO. 2 IN VOL. 21, 96.746. HOCKERG CO. COMMESSEDICES VOL. 217, 96, 194 (WOODEN CORNE POST (FD) BEARS VOL. 66, 96, 134 N 39° 32 AUE 1.10 FT. FROM COE) 589°56 30 E 250.13' (SURVE) & DEED) 102.1 CONCRETE CONSTENE SE COR. 31.55 Ac. VICILITY MAP TRACT, VOL. 66, PG. 134 XO.O.FT. TENT 3 EAST. 1189" 41 30 W 226.08 MEAL SOND 2 5 (4 10.0 FT. WEAT DEDENAGE ENSEMBLY, STEEL & TELE CHICE) 1689° AT' OA'E, 05.70( SHW. 5 EAST MASS ST. (40.0) -AD. O. FAST. TRACT 3 2689° 24 43 226.08 LONDENCE DOCK) SENSON SHELL - LEANS (قىعىدىنى) (GRAVEL PARIORIC) DAYCERL ALLOWING TO (WODEL CORNIE POST (FD) BEARS CITY OF LOGAN ( NB3° 23 36 W O.AT FT, FROM CUE) - LICKERT SHEW - MECHO) (R-2 2015/6) sociations and ENCOSEE) 589'32 00"W A7.00 (SURVEY & DEED) ( SHADE - LOVE AND BLOCK HOROCO THIKE E CONDEL-(MODEL CORES POST (FD.) BEARS SOR ENGINEE) 58°50'27" W 0.31 FT. FROM COR.) METAL POWDER PRODUCTS CO. 0.2. VOL. 57, 96.902 3.9889 Ac (SUEVEY) (3.9963 Ac. DEED) SITE ZOUSIG: M-2 (GENERAL JUDUSTRIAL) - EAST SECOND ST. (AD.O') -FLOOD ZONE : FLOOD ZONE B' YTESOEAN) 8-A ENCE COOLT & (5A) = 30') "IN FLOOD ZONE "AB") ACCORDING 0 = 1/2 × 30 2804 Pau (5) W 30 CAP TO ESEM MAP 390274 0002 B • = 3001 PD1 (FD.) A = WOODEN CORNER POST (FD.) O = EXESTENCE MALVE " EXASTENG POLLETE POLE " = EXASTING TELEPHONE POLE D = EXTEND WAREN VALUE -6- -6- = UNDIECEDUAD GAS LONG -W- -W- = UNDER CROWD WAVER LINE () = EXESTENDE GAS RECURATE \* \* \* \* \* = EXESTANG FENCE (AS MORES) ( COWN BLA GAS VALVE) REFERENCES COUNTY TAX PLATS SURVISIOF RETURN - (16.0 ALLEY) -STRONG TALL COSSI · CHOUSE WARE FENCE DEEDS (AS NOWD) 589 50'23 W 202.98 (SUE) -590°00 00 W 203.00 (DED) MOTE ORSCENIL CORNER MOUNTAINS (2804 PENS) EVENSONO WIRE DESIRONS DURING CONSTRUCTION OF DEASTING LEGAL DESCRIPTION PERMETER FENCE. Being a tract of land last transferred in O.R. Vol. 57, Ps. 902 Hocking Co. Deed E. MCWILLIA'S Records, situated in Frac. Lot No. 19 of Sec. 12, Falls Twp., T-14N, R-17W, City of VOL. 147 PC.453 Logan, Hocking Co., Ohio, and being more particularly described as follows: Beginning at an iron pin found on the SE corner of a 31.55 Ac. tract described Approved - Mathematically in Vol. 66, Pg. 134; Acting Courty Engineer's office Thence, with part of the east line of said 31.55 Ac. tract, N O degrees 06' 30" 7 Aw 1310 7-15-97 E a distance of 190.27 ft. to an iron pin set; Thence, with part of the south line of a 0.85 Ac. tract described in Vol. 217, Pg. 194, S 89 degrees 56' 30" E a distance of 250.13 ft. to a point, said point being CERTIFICATION referenced by a wooden corner post found which bears N 39 degrees 32' 46" E a distance of 1.10 ft.; TO: METAL POUDER PRODUCTS CO. AND MATROUAL CETY BANK, INDIANA, Thence, with the westerly boundary of a 5.1664 Ac. tract described in Vol. 147, Pg. 453, the following four (4) courses: THE IS TO CEETERY THAT THE PLAT AND THE SURVEY ON WHICH 1) S O degrees 01' 00" E a distance of 457.16 ft. to a point, said point being IT IS BASED WERE MADE IN ACCORDANCE WITH MILLING STANDING referenced by a wooden corner post found which bears N 83 degrees 23' 36" W a distance DETAIL REQUIREMENTS FOR ALTA ACST LAND TITLE SLEVEYS" JOETHY ESTABLISHED AND ADOPTED BY ALTA AND ACSM IN 1992 AND INCLUSES 2) S 89 degrees 52' 00" W a distance of 47.00 ft. to a point, said point being INENS 1,2,3,4, TA B,9,10,11 OWN OF TABLE A THEREOF, AND FURreferenced by a wooden corner post found which bears S 8 degrees 50' 27" W a distance SUALT TO THE ACCURACY STANDARDS (AS APOPLED BY ALTA AND ACSYL AND of 0.31 ft.; IN EFFECT ON THE DAVE OF THIS CERTIFICATION) OF AN URBAN SUBJECT. 3) S O degrees 07' 50" E a distance of 291.71 ft. to a wooden corner post found; 4) S 89 degrees 50' 23" W a distance of 202.98 ft. to a wooden corner post found; Thence, with the east line of a 16.0 ft. alley along the east boundary of the DATE: \_ Raygerl Add. to the City of Logan, N O degrees 08' 00" W a distance of 559.53 ft. to the place of beginning, containing 3.9889 acres, more or less, and being subject to all valid easements. Cited bearings are based on the bearing system of the 2.6293 Ac. tract described as tract No. 2 in Vol. 211, Pg. 746. All iron pins described as being set are 1/2" X 30" with an attached plastic MECHAS P. BEDRY OND RECENTED SE-VEXOR NO. 6803 The above description is the result of an actual survey made by Michael P. Berry, Ohio Registered Surveyor No. 6803, on December 22, 1994.

#### DESCRIPTION OF SURVEY FOR METAL POWDER SPECIALTIES, INC.

Being a tract of land last transferred in O.R. Vol. 57, Pg. 902, Hocking Co. Official Records, situated in Frac. Lot No. 19 of Sec. 12, Falls Twp., T-14N, R-17W, City of Logan, Hocking Co., Ohio, and being more particularly described as follows:

Beginning at an iron pin found on the SE corner of a 31.55 Ac. tract described in Vol.

66, Pg. 134;

Thence, with part of the east line of said 31.55 Ac. tract, N 0 degrees 06' 30" E a distance of 190.27 ft. to an iron pin set;

Thence, with part of the south line of a 0.85 Ac. tract described in Vol. 217, Pg. 194, S 89 degrees 56' 30" E a distance of 250.13 ft. to a point, said point being referenced by a wooden corner post found which bears N 39 degrees 32' 46" E a distance of 1.10 ft.;

Thence, with the westerly boundary of a 5.1664 Ac. tract described in Vol. 147, Pg. 453, the following four (4) courses:

1) S 0 degrees 01' 00" E a distance of 457.16 ft. to a point, said point being referenced by a wooden corner post found which bears N 83 degrees 23' 36" W a distance of 0.47 ft.;

2) S 89 degrees 52' 00" W a distance of 47.00 ft. to a point, said point being referenced by a wooden corner post found which bears S 8 degrees 50' 27" W a distance of 0.31 ft.;

3) S O degrees 07' 50" E a distance of 291.71 ft. to a wooden corner post found;

4) S 89 degrees 50' 23" W a distance of 202.98 ft. to a wooden corner post found;

Thence, with the east line of a 16.0 ft. alley along the east boundary of the Raygerl Add. to the City of Logan, N O degrees 08' 00" W a distance of 559.53 ft. to the place of beginning, containing 3.9889 acres, more or less, and being subject to all valid easements.

Cited bearings are based on the bearing system of the 2.6293 Ac. tract described as tract No. 2 in Vol. 211, Pg. 746.

All iron pins described as being set are 1/2" X 30" with an attached plastic identification cap.

The above description is the result of an actual survey made by Michael P. Berry, Ohio Registered Surveyor No. 6803, on December 22, 1994.

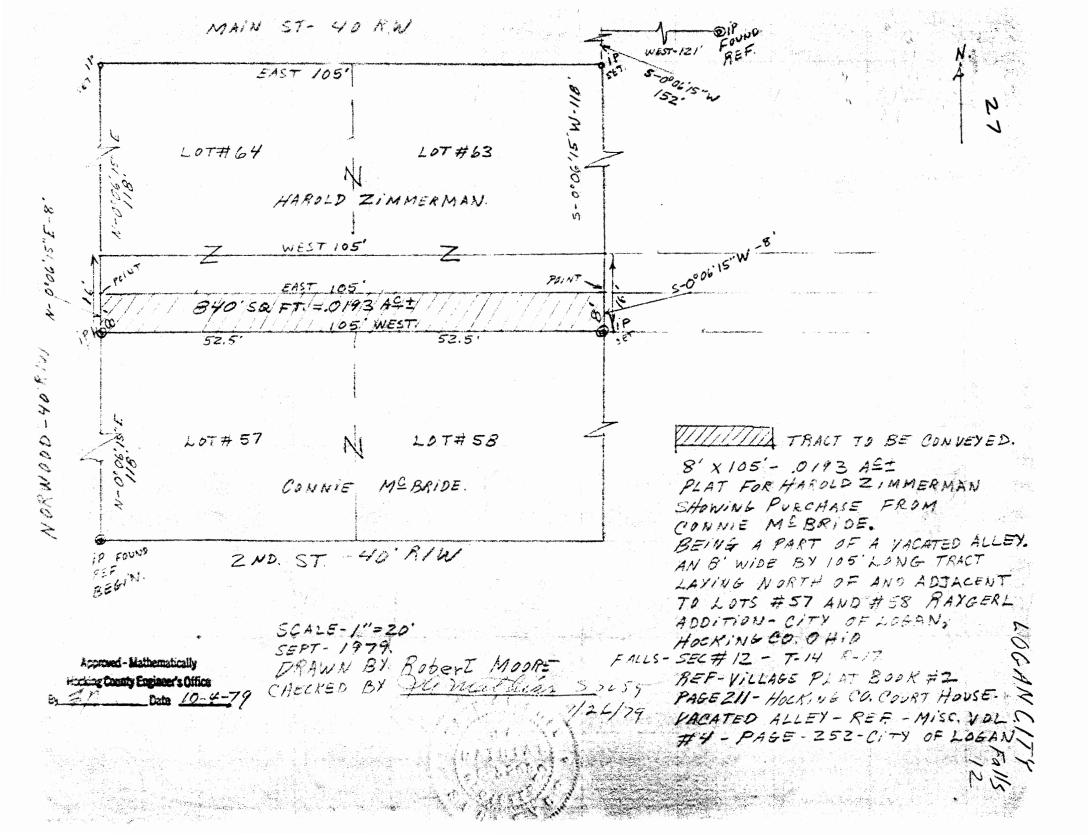
Approved - Mathematically

Hooking County Engineer's office

Hocking County Engineer's office M & Oato 7-15-97

Michael P. Berry

#6803



Logan City Falls 12.

promiption of one half of a vacated Alley for Connie NoBride to Harold Timmerman.

Being a part of a Vacated Alley in the Raygorl Addition to the City of Logan, Hocking County, Chio and in Falls Township Section 12, Township 14, Range 17 and recorded in Village Flat Fook #2 page 211, in the Hocking County Recorders Office and further described as follows: Being the South Half of the Vecated Alley adjacent to Lots #57 and #58 in the said Raygerl Addition and beginning at an Iron Pin at the Northwest Corner of said lot #57; thence North O degrees Q6 minutes 15 seconds East 8 feet to a point: thence East 105 feet to a point; thence South O degrees Q6 minutes 15 seconds West 8 feet to an Iron Fin at the Northeast Corner of said lot #58; thence with the North Line of said lots #57 and #58 West 105 feet to the place of beginning containing 0.0193 Acre more or less

Surveyed by

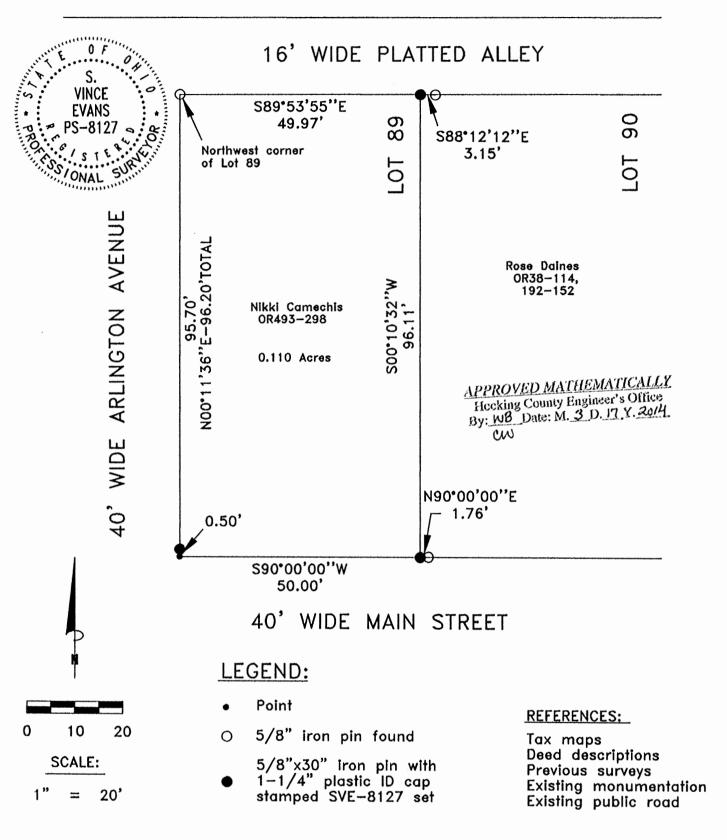
Robert Moore September 1979.

Survey Chacked by /

Approved - Mathematically Hocking County Engineer's Office By 177 \_\_\_\_\_ Date 10-4-71

#### PLAT OF A 0.110 ACRE TRACT FOR NIKKI CAMECHIS

Situated in the City of Logan, Falls Township, Hocking County, Ohio; being all of Lot 89 of the Raygerl Allotment to the City of Logan, Village Plat Book 2, Page 211; being part of Section 12, Township 14, Range 17.



#### REFERENCE BEARING:

The south line of said Lot 89 as South 90 degrees 00 minutes 00 seconds West. Bearings are based upon an assumed meridian and are to denote angles only.

#### **CERTIFICATION:**

I hereby certify that an actual survey was made under my supervision of the premises shown hereon on the 11th day of March, 2014 and that the plat is a correct representation of the premises as described by said survey.

Registered Surveyor No. 8127

Survey by:

S. Vince Evans Surveying — S. Vince Evans P.S. 8127 64103 Woodgeard Road, Creola, Ohio 45622 Phone (740) 380—3884 FAX (740) 596—5831

#### SURVEY DESCRIPTION OF A 0.110 ACRE TRACT FOR NIKKI CAMECHIS

Situated in the City of Logan, Falls Township, Hocking County, Ohio; being all of Lot 89 of the Raygerl Allotment to the City of Logan, Village Plat Book 2, Page 211; being part of Section 12, Township 14, Range 17; and being more particularly described as follows:

Being all of said Lot 89 of the Raygerl Allotment to the City of Logan, as described in Volume OR493, Page 298.

Beginning at a 5/8" iron pin found at the Northwest corner of said Lot 89;

Thence South 89 degrees 53 minutes 55 seconds East a distance of 49.97 feet to a 5/8" iron pin set at the Northeast corner of said Lot 89, from which a 5/8" iron pin found bears South 88 degrees 12 minutes 12 seconds East at a distance of 3.15 feet;

Thence South 00 degrees 10 minutes 32 seconds West a distance of 96.11 feet to a 5/8" iron pin set at the Southeast corner of said Lot 89, from which a 5/8" iron pin found bears North 90 degrees 00 minutes 00 seconds East at a distance of 1.76 feet;

Thence South 90 degrees 00 minutes 00 seconds West a distance of 50.00 feet to a Point in the edge of a sidewalk at the Southwest corner of said Lot 89;

Thence North 00 degrees 11 minutes 36 seconds East a distance of 96.20 feet, passing a 5/8" iron pin set at a distance of 0.50 feet, to the point of beginning and containing 0.110 acres, more or less, subject to any public or private easements of record.

The above 0.110 acre survey was based upon information obtained from tax maps, deed descriptions, previous surveys, existing monumentation, and an existing public road. The reference bearing for this survey is the south line of said Lot 89 as South 90 degrees 00 minutes 00 seconds West. Bearings are based upon an assumed meridian and are to denote angles only.

All iron pins set by this survey are 5/8" by 30" and are capped by a 1-1/4" plastic identification cap stamped "SVE-8127".

The above described property was surveyed by S. Vince Evans, Ohio Registered Surveyor No. 8127, on March 11, 2014.

S. Vince Evans, P. S. 8127

Survey by: S. Vince Evans Surveying S. Vince Evans, P. S. 8127 64103 Woodgeard Road Creola, Ohio 45622 Phone (740) 380-3884 FAX (740) 596-5831

APPROVED MATHEMATICALLY
Flocking County Engineer's Office
By: NB Date: M. 3 D.17 Y.2014

CN