30 BEING A PART OF LOT 2 IN THE SOUTHEAST WILLIAM WALLACE Co. QUARTER OF SECTION 1, T-14-N, R-17-W, 80° 59' 24" E 615 WALHONDING AVE 5 LOGAN, OHIO 43138 31.17 FALLS TOWNSHIP, HOCKING COUNTY, OHIO "Bh, 7h ohz 165.92 31,13 134.75' 4 0.1446 ACRES S.R. 93 LEVE lnc. 139.56 N 80°59'24"W Associates, 154.56' & Surveyors X ઉ 5.2 ALLISON RITTGERS FLLEAN WALLACE 39. 79.02 Consulting Engineers PHONE - 385-43 NORT w U NOTE: BEARINGS WERE DERIVED FROM 00 Seymour-Shaw MAGNETTL NORTH AND ARE FOR 00'W 514 <u> ೧ ಕಿ</u> 9.58 CONDITIONAL APPROVAL/TRANSFERAte to be used as separate building site c transferred as an independent parcel in the future without Planning Commission cont onthy Dept. cpprovel THE DETERMENATION OF ANGLES ONLY 1=20 Hocking County Aut. Work office REFERENCES: DEEDS AS NOTED PREVIOUS SURVEYS S.R. 93 (75) R/W PLANS Approved - Mathematically Ŷ 5 10 ົ້ອ \$ Q= 578 IRON PIN W/I.D. CAP SET Ø - IRON PIN FOUND 5 A= 1" IRON PIPE FOUND (SUCKER ROD) ы. С. ğ 20.00 ທ. ບ ы. Ш N 81°09' 25"W 807.67 I hereby certify that an actual survey was made under my SEYMOUR. supervision of the premises shown hereon on the \_\_\_\_\_ \_ day of SHAW. \_\_\_\_\_, 1983; and that the plat is a correct N 32°20'45'E 19.43' SEPTEMBER CENTERLENE CO. ROTHIS representation of the premises as determined by said survey. I further certify that there are no encroachments either way across ċ 8.57.36 any boundary line except as shown hereon. WILLIAM GEORGE . Anall PS. #4650 S.E. COR. OF SEC. 1, T-14 693.77 N BIOTOTW R-17-4

.

# Seymour-Shaw & Associates, Inc.

Consulting Engineers & Surveyors

WILLIAM R. SHAW, P.E., P.S. GEORGE F. SEYMOUR, P.S. PHONE 614 - 385-4349 615 WALHONDING AVE. LOGAN, OHIO 43138

Decription of Survey for the William Wallace Co.

Being a part of a 25.5 acre tract last transferred to Wallace Murray Corporation in Deed Book 111 at page 22, Hocking County Recorder's Office, said tract being a part of Lot 2 in the southeast guarter of Section 1, T14N, R17W, Falls Township, Hocking County, State of Ohio, and more particularly described as follows:

Beginning for reference at the southeast corner of Section 1, T14N, R17W;

Thence North 81° 07' 04" West a distance of 693.77 feet to a point; Thence North 8° 52' 56" East a distance of 1218.05 feet to a sucker rod found on the lot line between Fractional Lots 1 and 2;

Thence North 32° 20' 45" East a distance of 19.43 feet;

Thence North 81° 09' 25" West a distance of 807.67 feet to a point, said point being the principal place of beginning for the tract herein described;

Thence continuing North 81° 09' 25" West, 20.00 feet to a 1" iron pipe found at the southeast corner of a 0.15 acre tract recorded in Deed Book 111 at page 472;

Thence with the east line of said 0.15 acre tract, North 8° 41' 00" East a distance of 59.58 feet to a 1" iron pipe found;

Thence with the north line of said tract, North 80° 59' 24" West, passing a 5/8" iron pin with I.D. cap set on the right of way of State Route 93 at 123.39 feet, and a 1" iron pipe found at 139.56 feet, going a total distance of 154.56 feet to the centerline of State Route 93;

Thence with the centerline, North 24° 46' 48" East a distance of 31.17 feet to a point;

Thence leaving the said centerline, South 80° 59' 24" East, passing on recarcor of way a 5/8" iron pin with I.D. cap set at 31.17 feet, going a total distance of 165.92 feet to a 5/8" iron pin with I.D. cap set;

Thence South 8° 41' 00" West, passing a 5/8" iron pin with I.D. cap set at 79.02 feet, going a total distance of 89.52 feet to the principal place of beginning, containing 0.1446 acres, more or less, subject to all easements of record.

The bearings used in the above described tract were taken from magnetic north (8/1/83) and are for the determination of angles only.

The above description was prepared from a survey made by William R. Shaw, Ohio Registered Surveyor No. 6650, on September 1, 1983.

1


Approved - Mathematically Com 'y Aust to roffice 99 -<u>:29.2.83</u>

CONDITIONAL APPROVAL/TRANSFER-Not t. be used as separate building site cr transferred as an independent parcel in the future without Planning Commission and/c: health Dept. epproval.

Ţ

CENTERLINE PLAT OF A 457.12 FEET LONG BY 30.00 FEET WIDE EASEMENT FOR DRAINAGE PURPOSES FOR SELKIRK, INC.

Situated in Falls Township, Hocking County, Ohio; being part of Fractional Lot 2 of Section 1, Township 14, Range 17; being a 457.12 feet long by 30.00 feet wide centerline easement for drainage purposes.



East line of Fractional Lot 2 as North 0 degrees 00 minutes 00 seconds East. Bearings are based upon an assumed meridian and are to denote angles only.

#### CERTIFICATION:

I hereby certify that an actual survey was made under my supervision of the premises shown hereon on the 15th day of August, 2001 and that the plat is a correct representation of the premises as described by said survey.

Registered 6344 No. Survevor

Survey by:

Larry P. Gerstner - Engineering and Surveying 9 East Second Street, Suite A, Logan, Ohio 43138 (740) 385-4260 Falls Sec. 1

#### **CENTERLINE SURVEY DESCRIPTION OF A 457.12 FEET LONG BY 30.00 FEET WIDE**

#### EASEMENT FOR DRAINAGE PURPOSES FOR SELKIRK, INC.

Situated in Falls Township, Hocking County, Ohio; being part of Fractional Lot 2 of Section 1, Township 14, Range 17; being a 457.12 feet long by 30.00 feet wide centerline easement for drainage purposes; and being more particularly described as follows:

Commencing for reference at a 3/4" iron pin found in the center of Township Road 415, Sutton Road, at the Southeast corner of Fractional Lot 2 on the East line of Section 1; thence leaving the East line of Section 1 North 11 degrees 48 minutes 17 seconds West a distance of 350.96 feet to a point in the center of Old Town Creek and being the point of **Beginning** of the easement to be described;

thence North 33 degrees 41 minutes 58 seconds West a distance of 457.12 feet to a point on the West property line of a 11.31 acre second tract described in deed reference Volume OR38, Page 103, which is the previous East line of the Hocking Valley Railway Company, from which a 5/8" iron pin found at the Northeast corner of a 25 acre first tract described in deed reference Volume OR119, Page 333, bears North 13 degrees 12 minutes 04 seconds East at a distance of 324.17 feet, and being the end of a 457.12 feet long by 30.00 feet wide centerline easement for drainage purposes subject to any other public or private easements of record.

The above 457.12 feet long by 30.00 feet wide centerline easement survey is intended to describe part of the 11.31 acre tract as deeded to William A. and Sharon K. Kaeppner, deed reference Volume OR38, Page 103, Hocking County Recorder's Office. This survey was based upon information obtained from tax maps, deed descriptions, previous surveys, existing monumentation, a previous railroad, and a proposed replacement 12" drainage pipe. The reference bearing for this survey is the East line of Fractional Lot 2 as North 0 degrees 00 minutes 00 seconds East. Bearings are based upon an assumed meridian and are to denote angles only. No iron pins were set by this survey. The above described easement was surveyed by Larry P. Gerstner, Ohio Registered Surveyor No. 6344, on August 15, 2001.

oved a sumernatically ang County Engineer's Office

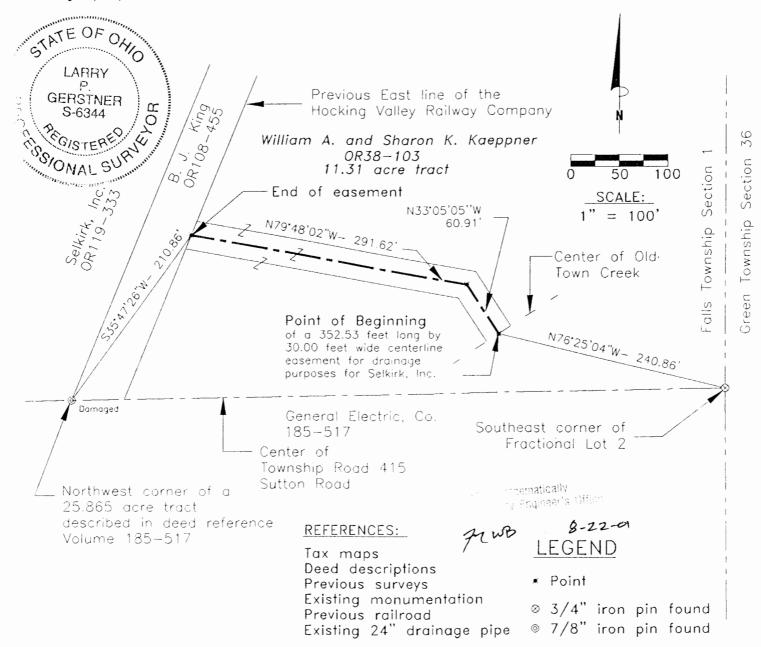
7WB DATE 8-22-01



Laury P. Jante

Survey by: Larry P. Gerstner - Engineering and Surveying 9 East Second Street, Suite A, Logan, Ohio 43138 740-385-4260

Situated in Falls Township, Hocking County, Ohio; being part of Fractional Lot 2 of Section 1, Township 14, Range 17; being a 352.53 feet long by 30.00 feet wide centerline easement for drainage purposes.



#### REFERENCE BEARING:

East line of Fractional Lot 2 as North 0 degrees 00 minutes 00 seconds East. Bearings are based upon an assumed meridian and are to denote angles only.

#### CERTIFICATION:

hereby certify that an actual survey was made under my supervision of the premises shown hereon on the 15th day of August, 2001 and that the plat is a correct representation of the premises as described by said survey.

au Surveyor No. 6344 Registère

Survey by:

Larry P. Gerstner - Engineering and Surveying 9 East Second Street, Suite A, Logan, Ohio 43138 (740) 385-4260 Falls Seci 1

### **CENTERLINE SURVEY DESCRIPTION OF A 352.53 FEET LONG BY 30.00 FEET WIDE**

#### EASEMENT FOR DRAINAGE PURPOSES FOR SELKIRK, INC.

Situated in Falls Township, Hocking County, Ohio; being part of Fractional Lot 2 of Section 1, Township 14, Range 17; being a 352.53 feet long by 30.00 feet wide centerline easement for drainage purposes; and being more particularly described as follows:

Commencing for reference at a 3/4" iron pin found in the center of Township Road 415, Sutton Road, at the Southeast corner of Fractional Lot 2 on the East line of Section 1; thence leaving the East line of Section 1 North 76 degrees 25 minutes 04 seconds West a distance of 240.86 feet to a point in the center of Old Town Creek and being the point of **Beginning** of the easement to be described;

thence North 33 degrees 05 minutes 05 seconds West a distance of 60.91 feet to a point;

thence North 79 degrees 48 minutes 02 seconds West a distance of 291.62 feet to a point on the West property line of a 11.31 acre second tract described in deed reference Volume OR38, Page 103 which is the previous East line of the Hocking Valley Railway Company, from which a damaged 7/8" iron pin found in the center of said Township Road 415 at the Northwest corner of a 25.865 acre tract described in deed reference Volume 185, Page 517, bears South 35 degrees 47 minutes 26 seconds West at a distance of 210.86 feet, and being the end of a 352.53 feet long by 30.00 feet wide centerline easement for drainage purposes subject to any other public or private easements of record.

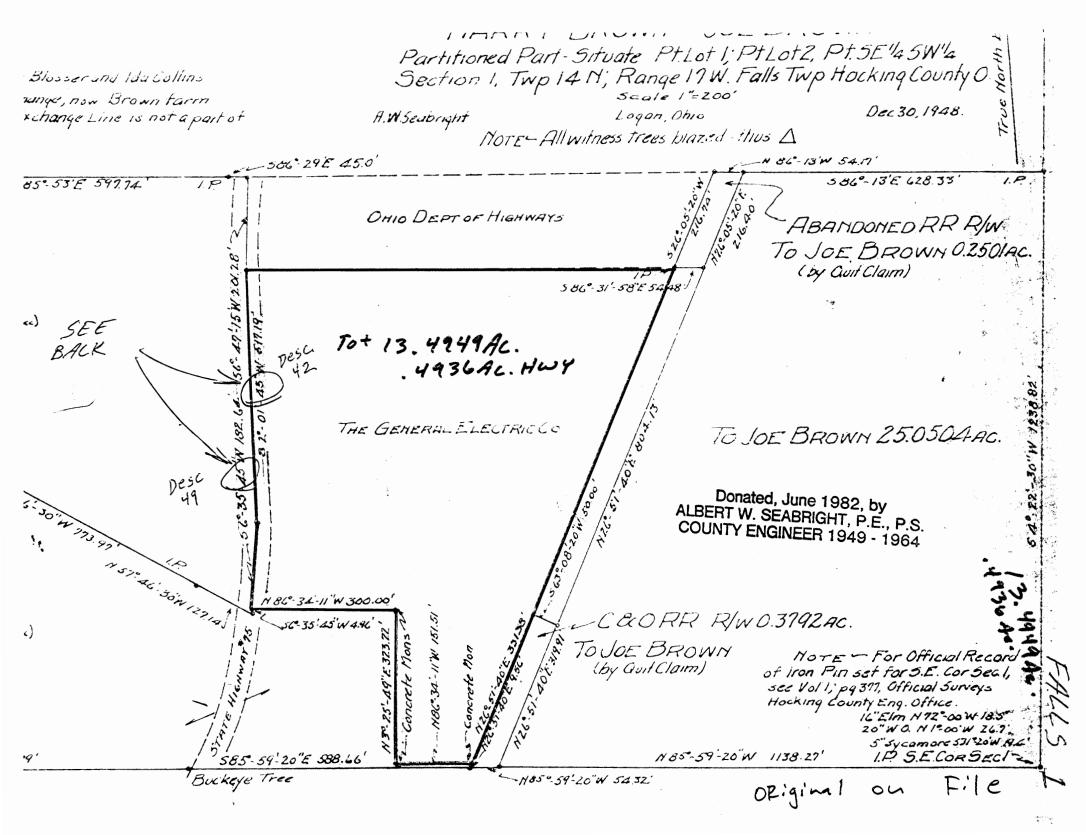
The above 352.53 feet long by 30.00 feet wide centerline easement survey is intended to describe part of the 11.31 acre tract as deeded to William A. and Sharon K. Kaeppner, deed reference Volume OR38, Page 103, Hocking County Recorder's Office. This survey was based upon information obtained from tax maps, deed descriptions, previous surveys, existing monumentation, a previous railroad, and an existing 24" drainage pipe. The reference bearing for this survey is the East line of Fractional Lot 2 as North 0 degrees 00 minutes 00 seconds East. Bearings are based upon an assumed meridian and are to denote angles only. No iron pins were set by this survey. The above described easement was surveyed by Larry P. Gerstner, Ohio Registered Surveyor No. 6344, on August 15, 2001.


renatioany y Engineer's Office 5. ES 8-22-01



Lawy P. Jester

Survey by: Larry P. Gerstner - Engineering and Surveying 9 East Second Street, Suite A, Logan, Ohio 43138 740-385-4260



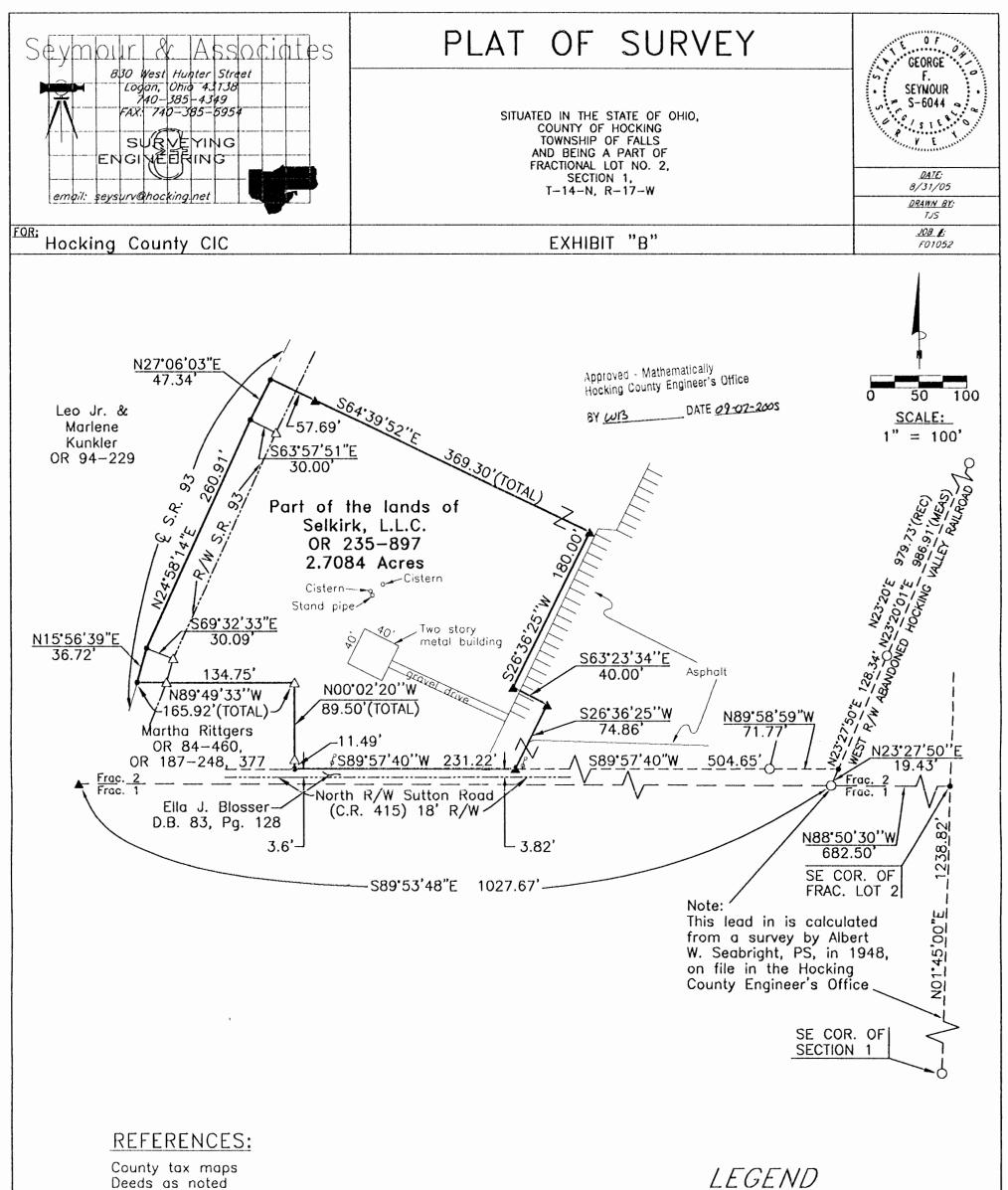


Falls#1

Part of Joe & Harry Brown Farm Pt. Lot 1, Sec. 1, Falls Township, Hocking County, Ohio

Being a part of Lot 1 of Section 1, Falls Township, 7 14 N, R 17 N, O.R.S., Hocking County and State of Ohio, and being the tracts of land bounded on the North by the South boundary line of the Ohio Department of Highways tract as recorded in Volume 79, Page 140, Hooking County Recorder's Office, on the West by the center line of the State Highway, on the East by the West right of way line of the Straitsville Branch of the Chesapeake and Ohio Railroad, and on the South as hereinafter described, and the tract herein conveyed being further described as commencing at the iron pin now set for the Southeast corner of said Section 1, said iron pin being recorded in Volume 1, Page 377, of the Survey Record in Hocking County Engineer's Office; thence with the South line of said Section 1, North 85 degrees - 59 minutes - 20 seconds West, 1192.59 feet to said West right of way line of the railroad; thence with the said West right of way line of the railroad, North 26 degrees - 51 minutes -40 seconds East 9.56 feet to the intersection of said West right of way line with the Joe Brown fence, said intersection being the beginning point for the tract herein conveyed; thence continuing with said bearing North 26 degrees - 51 minutes - 40 seconds East and on said West right of way line of the railroad, 1113.89 feet to an iron pin, said iron pin being the Southeast corner of said Ohio Department of Highways tract; thence North 86 degrees - 31 minutes - 58 seconds Nest 897.08 feet on the said South boundary line of the Ohio Department of Highways tract; and passing over a concrete marker at plus 289.12 feet, and passing over a second concrete marker at plus 722.78 feet and passing over an iron pin at plus 867.12 feet to the center line of said State Highway; thence with the said center line of the State Highway, South 2 degrees -1 minute - 42 seconds West 517.19 feet to a point of curve to the right or Nest; thence with said curve 182.81 feet, the long chord of the curve bears South 6 degrees - 35 minutes - 49 seconds West 182.84 feet, the said curve being a five degree curve with a radius of 1146.26 feet; thence leaving said center line of the State Highway, South 86 degrees -34 minutes - Il seconds East 300.00 feet to a point; thence South 3 degrees - 25 minutes - 49 seconds West 323.22 feet to a point under the said fence of Joe Brown; thence with the said fence, South 86 degrees -34 minutes - 11 seconds East 151.51 feet to the place of beginning at the said West right of way line of the railroad, containing 13.4949 Acres of which 0.4936 Acres are within the right of way of said State Highway.

ANA MAN \* SEE Attached



Previous surveys

# BASIS OF BEARINGS:

Bearings based on monuments found on the South line of Fractional Lot No. 2 as bearing South 89 degrees 53 minutes 48 seconds East and are for the determination of angles only.

- Point
- ▲ 5/8" x 30" iron pin with 1-1/4" plastic ID cap stamped SEYMOUR & ASSOC. set or previously set
- $\Delta$  5/8" iron pin with plastic ID cap stamped S-6650 found

O Iron pin found

\$ Existing power pole

I HEREBY CERTIFY THAT THIS PLAT WAS PREPARED FROM AN ACTUAL FIELD SURVEY OF THE PREMISES IN \_\_\_\_\_\_ OF 2005 AND FROM EXISTING PUBLIC RECORDS AND THAT SAID PLAT CORRECTLY SHOWS THE LIMITS OF THE PARCEL TO BE CONVEYED.

THIS CERTIFICATION WAS MADED BY ME ON THIS \_\_\_\_ DAY OF SEPTEMBER, 2005.

Knon in

GEORGE F. SEYMOUR OHIO PROFESSIONAL SURVEYOR NO. 6044 ©2005 SEYMOUR & ASSOCIATES

## EXHIBIT "A" 2.7084 ACRE TRACT

Being a part of the tract of land that is now or formerly in the name of Selkirk, L.L.C., as recorded in Official Record 235 at page 897, Hocking County Recorder's Office, said tract being part of Fractional Lot No. 2 in Section 1, T14N, R17W, Falls Township, Hocking County, State of Ohio, and being more particularly described as follows:

Beginning for reference at an iron pin on the Southeast corner of the Section 1 as shown on a plat of survey by Albert W. Seabright, PS, in 1948 on file in the Hocking County Engineer's Office:

Thence following the Seabright plat, along the East line of Section 1, North 01 degrees 45 minutes 00 seconds East a distance of 1238.82 feet to a point, being the Southeast corner of Fractional Lot No. 2;

Thence along the South line of Fractional Lot No. 2, North 88 degrees 50 minutes 30 seconds West a distance of 682.50 feet to an iron pin found;

Thence leaving said South line, North 23 degrees 27 minutes 50 seconds East a distance of 19.43 feet to a point;

Thence North 89 degrees 58 minutes 59 seconds West a distance of 71.77 feet to an iron pin found on the Grantor's Southeast corner;

Thence along the Grantor's South line, South 89 degrees 57 minutes 40 seconds West a distance of 504.65 feet to a 5/8" X 30" iron pin with a 1 1/4" plastic identification cap stamped "Seymour & Associates" set on the Grantor's South line, said pin being the principal place of beginning of the tract herein described:

Thence continuing along the Grantor's South line, South 89 degrees 57 minutes 40 seconds West a distance of 231.22 feet to a point;

Thence leaving said South line and along the Grantor's line the following two courses:

- North 00 degrees 02 minutes 20 seconds West, passing through a 5/8" iron pin with a plastic ID cap stamped "S-6650" found at 11.49 feet, going a total distance of 89.50 feet to a 5/8" iron pin with a plastic ID cap stamped "S-6650" found and;
- (2) North 89 degrees 49 minutes 33 seconds West, passing through a 5/8" iron pin with a plastic ID cap stamped "S-6650" found at 134.75 feet, going a total distance of 165.92 feet to a point in the centerline of State Route 93;

Thence along the centerline of State Route 93, the following three courses:

- (1) North 15 degrees 56 minutes 39 seconds East a distance of 36.72 feet to a point, said point being referenced by a 5/8" iron pin with a plastic ID cap stamped "S-6650" found which bears South 69 degrees 32 minutes 33 seconds East a distance of 30.09 feet:
- (2) North 24 degrees 58 minutes 14 seconds East a distance of 260.91 feet to a point, said point being referenced by a 5/8" iron pin with a plastic ID cap stamped "S-6650" found which bears South 63 degrees 57 minutes 51 seconds East a distance of 30.00 feet and;
- (3) North 27 degrees 06 minutes 03 seconds East a distance of 47.34 feet to a point;

Thence leaving the center of State Route 93 and with a new line through the Grantor's land the following four courses:

- South 64 degrees 39 minutes 52 seconds East, passing through a 5/8" X 30" iron pin with a 1 1/4" plastic identification cap stamped "Seymour & Associates" set at 57.69 feet, going a total distance of 369.30 feet to a 5/8" X 30" iron pin with a 1 1/4" plastic identification cap stamped "Seymour & Associates" set;
- (2) South 26 degrees 36 minutes 25 seconds West a distance of 180.00 feet to a 5/8" X 30" iron pin with a 1 1/4" plastic identification cap stamped "Seymour & Associates" set;
- (3) South 63 degrees 23 minutes 34 seconds East a distance of 40.00 feet to a 5/8" X 30" iron pin with a 1 1/4" plastic identification cap stamped "Seymour & Associates" set and;
- (4) South 26 degrees 36 minutes 25 seconds West a distance of 74.86 feet to the principle place of beginning containing 2.7084 acres, more or less, and subject to the right-of-way of State Route 93 and all easements of record.

Seymour & Associates 830 W. Hunter St. Logan, Ohio 43138 All 5/8" X 30" iron pins with 1 1/4" plastic identification caps set are stamped "Seymour & Associates".

The bearings used in the above described tract were based on monumentation found on the South line of Fractional Lot No. 2 as bearing South 89 degrees 53 minutes 48 seconds East and are for the determination of angles only.

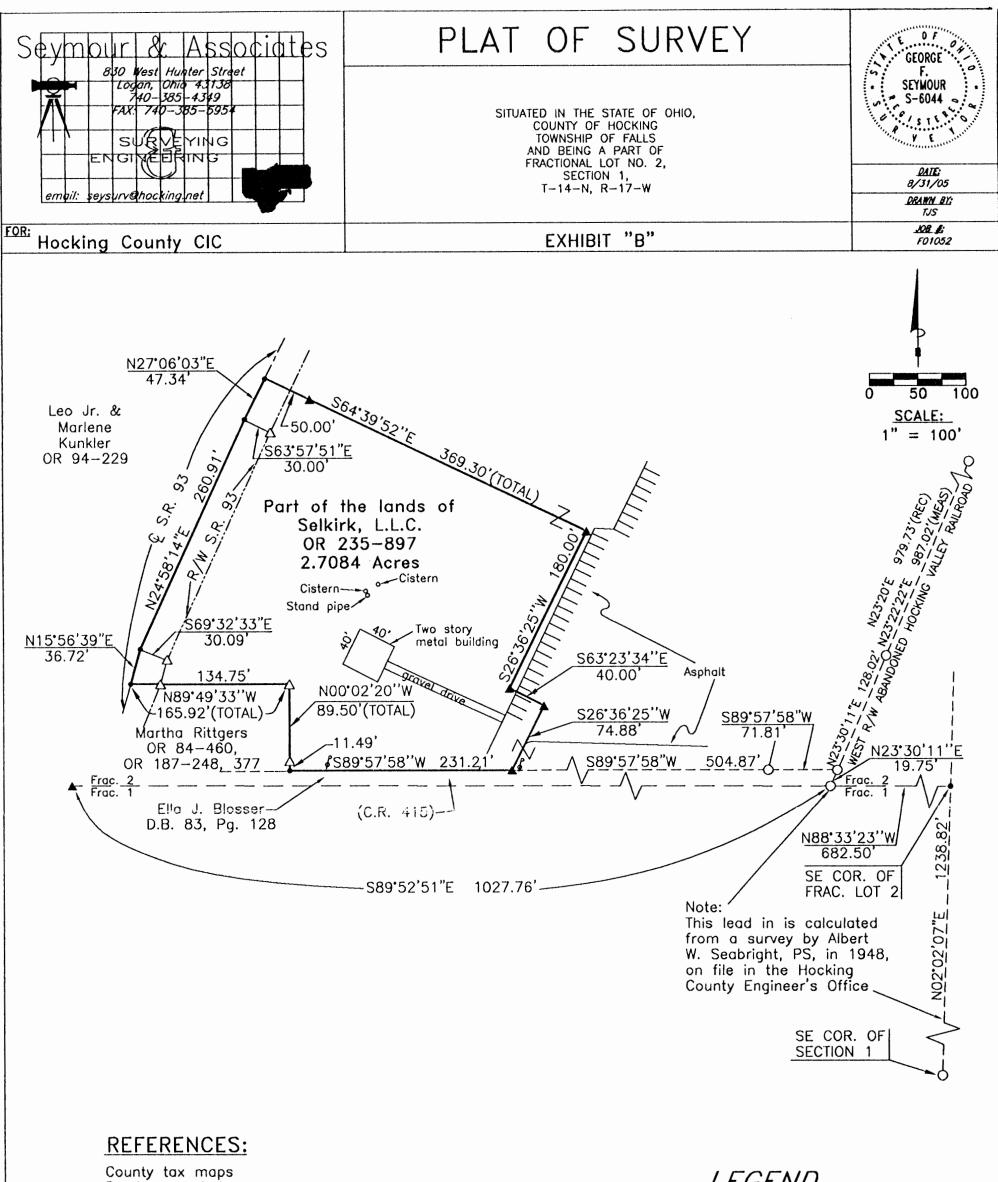
The above described tract was surveyed by George F. Seymour, Ohio Professional Surveyor No. 6044, in August of 2005.

Leorge 0410 GEORGE F. SEYMOUR S-6044 S-6044 George F. Seymour, P.S. 6044

Sept 6 Date 05

Approved - Mathematically Hocking County Engineer's Office

6Y WB DATE 09-07-2005



Deeds as noted Previous surveys

# **BASIS OF BEARINGS:**

Bearings based on monuments found on the South line of Fractional Lot No. 2 as bearing South 89 degrees 52 minutes 51 seconds East and are for the determination of angles only.

LEGEND

- Point
- ▲ 5/8" x 30" iron pin with 1-1/4" plastic ID cap stamped SEYMOUR & ASSOC. set or previously set
- $\Delta$  5/8" iron pin with plastic ID cap stamped S-6650 found

O Iron pin found

f Existing power pole

I HEREBY CERTIFY THAT THIS PLAT WAS PREPARED FROM AN ACTUAL FIELD SURVEY OF THE PREMISES IN <u>August</u> OF 2005 AND FROM EXISTING PUBLIC RECORDS AND THAT SAID PLAT CORRECTLY SHOWS THE LIMITS OF THE PARCEL TO BE CONVEYED.

THIS CERTIFICATION WAS MADE BY ME ON THIS 12 DAY OF OCTOBER . 2005.

Lemon

GEORGE F. SEYMOUR OHIO PROFESSIONAL SURVEYOR NO. 6044 ©2005 SEYMOUR & ASSOCIATES Approved - Mathematically Hocking County Engineer's Office

EY W13 DATE 10-13-2005

## EXHIBIT "A" 2.7084 ACRE TRACT

Being a part of the tract of land that is now or formerly in the name of Selkirk, L.L.C., as recorded in Official Record 235 at page 897, Hocking County Recorder's Office, said tract being part of Fractional Lot No. 2 in Section 1, T14N, R17W, Falls Township, Hocking County, State of Ohio, and being more particularly described as follows:

Beginning for reference at an iron pin on the Southeast corner of the Section 1 as shown on a plat of survey by Albert W. Seabright, PS, in 1948 on file in the Hocking County Engineer's Office:

Thence following the Seabright plat, along the East line of Section 1, North 02 degrees 02 minutes 07 seconds East a distance of 1238.82 feet to a point, being the Southeast corner of Fractional Lot No. 2;

Thence along the South line of Fractional Lot No. 2, North 88 degrees 33 minutes 23 seconds West a distance of 682.50 feet to an iron pin found;

Thence leaving said South line, North 23 degrees 30 minutes 11 seconds East a distance of 19.75 feet to an iron pin found;

Thence South 89 degrees 57 minutes 58 seconds West a distance of 71.81 feet to an iron pin found on the Grantor's Southeast corner;

Thence along the Grantor's South line, South 89 degrees 57 minutes 58 seconds West a distance of 504.87 feet to a 5/8" X 30" iron pin with a 1 1/4" plastic identification cap stamped "Seymour & Associates" set on the Grantor's South line, said pin being the principal place of beginning of the tract herein described:

Thence continuing along the Grantor's South line, South 89 degrees 57 minutes 58 seconds West a distance of 231.21 feet to a point;

Thence leaving said South line and along the Grantor's line the following two courses:

- (1) North 00 degrees 02 minutes 20 seconds West, passing through a 5/8" iron pin with a plastic ID cap stamped "S-6650" found at 11.49 feet, going a total distance of 89.50 feet to a 5/8" iron pin with a plastic ID cap stamped "S-6650" found and;
- (2) North 89 degrees 49 minutes 33 seconds West, passing through a 5/8" iron pin with a plastic ID cap stamped "S-6650" found at 134.75 feet, going a total distance of 165.92 feet to a point in the centerline of State Route 93;

Thence along the centerline of State Route 93, the following three courses:

- (1) North 15 degrees 56 minutes 39 seconds East a distance of 36.72 feet to a point, said point being referenced by a 5/8" iron pin with a plastic ID cap stamped "S-6650" found which bears South 69 degrees 32 minutes 33 seconds East a distance of 30.09 feet:
- (2) North 24 degrees 58 minutes 14 seconds East a distance of 260.91 feet to a point, said point being referenced by a 5/8" iron pin with a plastic ID cap stamped "S-6650" found which bears South 63 degrees 57 minutes 51 seconds East a distance of 30.00 feet and;
- (3) North 27 degrees 06 minutes 03 seconds East a distance of 47.34 feet to a point;

Thence leaving the center of State Route 93 and with a new line through the Grantor's land the following four courses:

- South 64 degrees 39 minutes 52 seconds East, passing through a 5/8" X 30" iron pin with a 1 1/4" plastic identification cap stamped "Seymour & Associates" set at 50.00 feet, going a total distance of 369.30 feet to a 5/8" X 30" iron pin with a 1 1/4" plastic identification cap stamped "Seymour & Associates" set;
- (2) South 26 degrees 36 minutes 25 seconds West a distance of 180.00 feet to a 5/8" X 30" iron pin with a 1 1/4" plastic identification cap stamped "Seymour & Associates" set;
- (3) South 63 degrees 23 minutes 34 seconds East a distance of 40.00 feet to a 5/8" X 30" iron pin with a 1 1/4" plastic identification cap stamped "Seymour & Associates" set and;
- (4) South 26 degrees 36 minutes 25 seconds West a distance of 74.88 feet to the principle place of beginning containing 2.7084 acres, more or less, and subject to the right-of-way of State Route 93 and all easements of record.

Seymour & Associates 830 W. Hunter St. Logan, Ohio 43138 All 5/8" X 30" iron pins with 1 1/4" plastic identification caps set are stamped "Seymour & Associates".

The bearings used in the above described tract were based on monumentation found on the South line of Fractional Lot No. 2 as bearing South 89 degrees 52 minutes 51 seconds East and are for the determination of angles only.

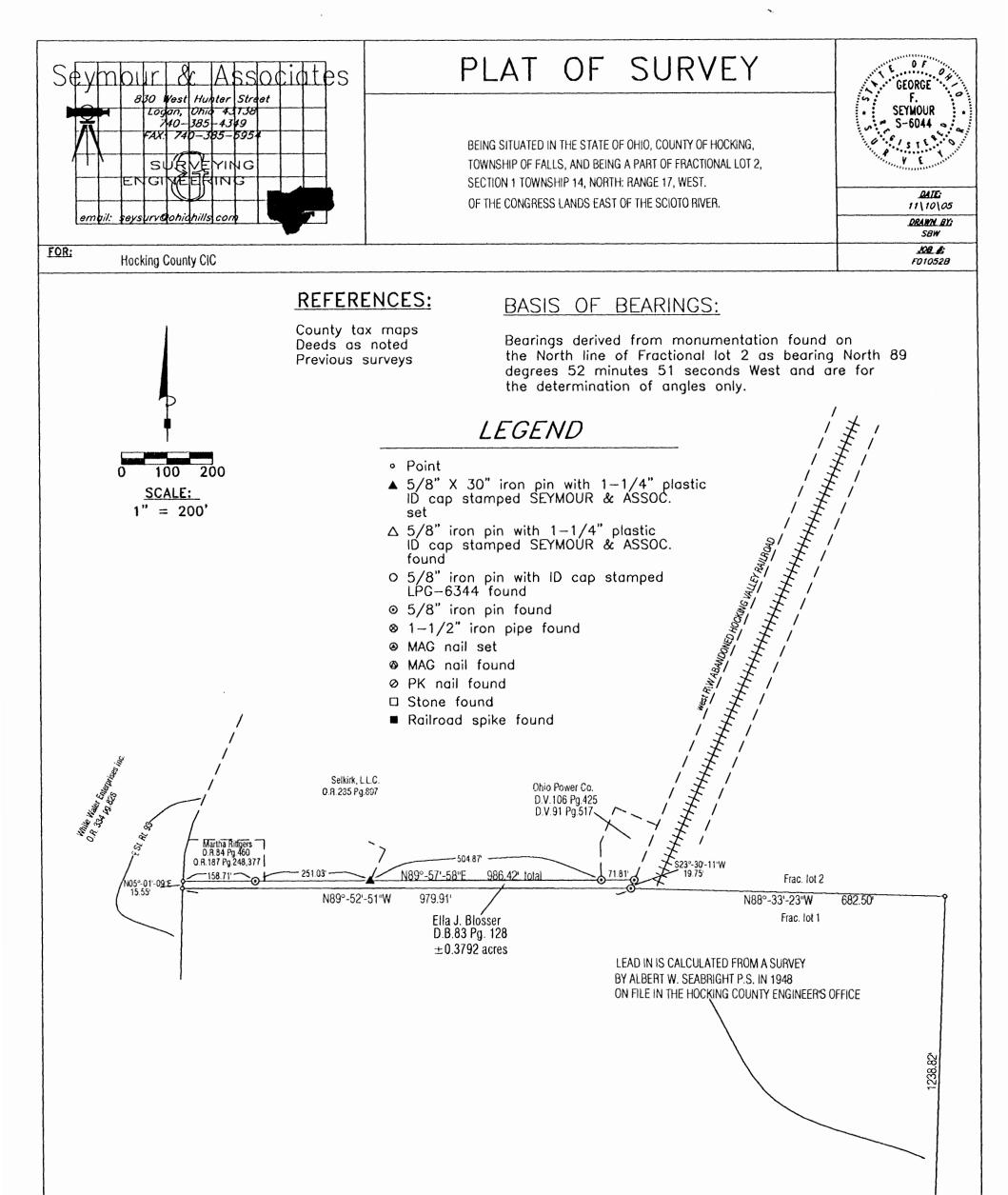
The above described tract was surveyed by George F. Seymour, Ohio Professional Surveyor No. 6044, in August of 2005.

George V. Seymour, P.S. 6044

Oct 12 05 Date

Approved - Mathematically Hocking County Engineer's Office

EY WB DATE 10-13-2005



I HEREBY CERTIFY THAT THIS PLAT WAS PREPARED FROM AN ACTUAL FIELD SURVEY OF THE PREMISES IN <u>SEPT</u> OF 2005 AND FROM EXISTING PUBLIC RECORDS AND THAT SAID PLAT CORRECTLY SHOWS THE LIMITS OF THE PARCEL TO BE CONVEYED. N02°-02'-07"E

S.E. Corner Section 1

THIS CERTIFICATION WAS, MADE BY ME ON THIS \_12 DAY OF OCTOBER\_, 2005.

emore

GEORGE É. SEYMOUR // OHIO PROFESSIONAL SURVEYOR NO. 6044

©2005 SEYMOUR & ASSOCIATES

Approved - Mathematically Hocking County Engineer's Office

BY WB DATE 10-13-2005

CONDITIONAL APPROVAL/ TRANSFER Not to be used as separate building site or transferred as an independent parcel in the future without Planning Commission and/or Health Department approval

## EXHIBIT "A" 0.3792 ACRE TRACT

Being a part of the tract of land that is now or formerly in the name of Ella J. Blosser, as recorded in Deed Book 83 at page 128, Hocking County Recorder's Office, said tract being part of Fractional Lot No. 2 in Section 1, T14N, R17W, Falls Township, Hocking County, State of Ohio, and being more particularly described as follows:

Beginning for reference at an iron pin on the Southeast corner of the Section 1 as shown on a plat of survey by Albert W. Seabright, PS, in 1948 on file in the Hocking County Engineer's Office:

Thence following the Seabright plat, along the East line of Section 1, North 02 degrees 02 minutes 07 seconds East a distance of 1238.82 feet to a point, being the Southeast corner of Fractional Lot No. 2;

Thence along the South line of Fractional Lot No. 2, North 88 degrees 33 minutes 23 seconds West a distance of 682.50 feet to an iron pin found on the west line of the abandoned Hocking Valley Railroad and the principal place of beginning of the tract herein described;

Thence continuing along the south line of Fractional Lot 2, North 89 degrees 52 minutes 51 seconds West a distance of 979.91 feet to a point in the center of State Route 93;

Thence leaving the south line of Fractional Lot 2 North 05 degrees 01 minute 09 seconds East a distance of 15.55 feet to a point being the southwest corner of a tract of land in the name of Martha Rittgers as recorded in Official Record 84 at page 460 and Official Record ;

Thence along the south line of the Rittgers tract and the tract in the name of Selkirk, L. L. L. as recorded in Official Record 235 at page 897 and the tract of land in the name of Ohio Power Company as recorded in Deed Book 106 at page 425 and Deed Book 91 at page 517, North 89 degrees 57 minutes 58 seconds East, passing through an iron pin found at 158.71 feet, and passing through a  $5\8^{\circ}$  iron pin with a 1-1\4" plastic I. D. cap stamped "Seymour & Associates set at 409.74 feet, and passing through an iron pin found at 914.61 feet, going a total distance of 986.42 feet to an iron pin found on the west line of the abandoned Hocking Valley Railroad;

Thence along the west line of said railroad, South 23 degrees 30 minutes 11 seconds West a distance of 19.75 feet to the principal place of beginning, containing 0.3792 acre, more or less subject to the right of way of County Road 415, State Route 93 and all easements of record.

All 5/8" X 30" iron pins with 1 1/4" plastic identification caps set are stamped "Seymour & Associates".

The bearings used in the above described tract were based on monumentation found on the South line of Fractional Lot No. 2 as bearing South 89 degrees 52 minutes 51 seconds East and are for the determination of angles only.

The above described tract was surveyed by George F. Seymour, Ohio Professional Surveyor No. 6044, in September of 2005.

George F. Seymour, P.S. 6044

Approved - Mathematically Hocking County Engineer's Office

BY WB DATE 10-13-2005

Z Date 11 CONDITIONAL APPROVAL/

CONDITIONAL APPROVAL/ TRANSFER Not to be used as separate building site or transferred as an independent parcel in the future without Planning Commission and/or Health Department approval

**Seymour & Associates** 830 W. Hunter St. Logan, Ohio 43138 PLAT PREPARED FOR-LAND TITLE GUARANTEE & TRUST CO General Elec. Co. Prop Line Cleveland Ohio 586º 34-11"E 300.00 The Joe M Brown 2.4 ac tract to Gen. Elec. Co Showing Locations of R/Ws and Lease as Described by Order 246064 in Letter Mar. 18, 1964 JOE BROWN to GEN. ELEC. CO Seale 1'= 50' H.W.Seabright E.M. Logan Ohio June 13, 1964 I Certify and to the best of my knowledge believe. this Plat and Information thereon, is Correct State Hy Parcel #29A 10 Additional 30+50 illen & Seabright to 32+50'Right side (to East) Sworn to before me, a Notary Public this Vol69, pg 13. Your Letter 3/18/64 day of April 1965 ORIGINAL ON FILE State Hy. Parcel #28 Vol. 69 pg 13. Your Letter 3/18/ca Approved - Mathematically \* See Plat + Desc -Item #2-R/W 30' to East Hocking County Engineer's Office

28×35 H- 570, ×

51.36

Oil & Gas Lease Wm N. Tipka assigned to Erna S. Tinka and Genevievez. Adger und wided half interest each; 181ac, Val 58 pg 448

N 82°-38'-11"W 381.88'

Genevieve Adger assigned undwided half interest to William NTipka 1810c, Vol 64 pg 439, dated June 16, 1964

Brick Milk House

Wood Cattle Barn with I off Farm Equipment Bldg

2,3918ac.

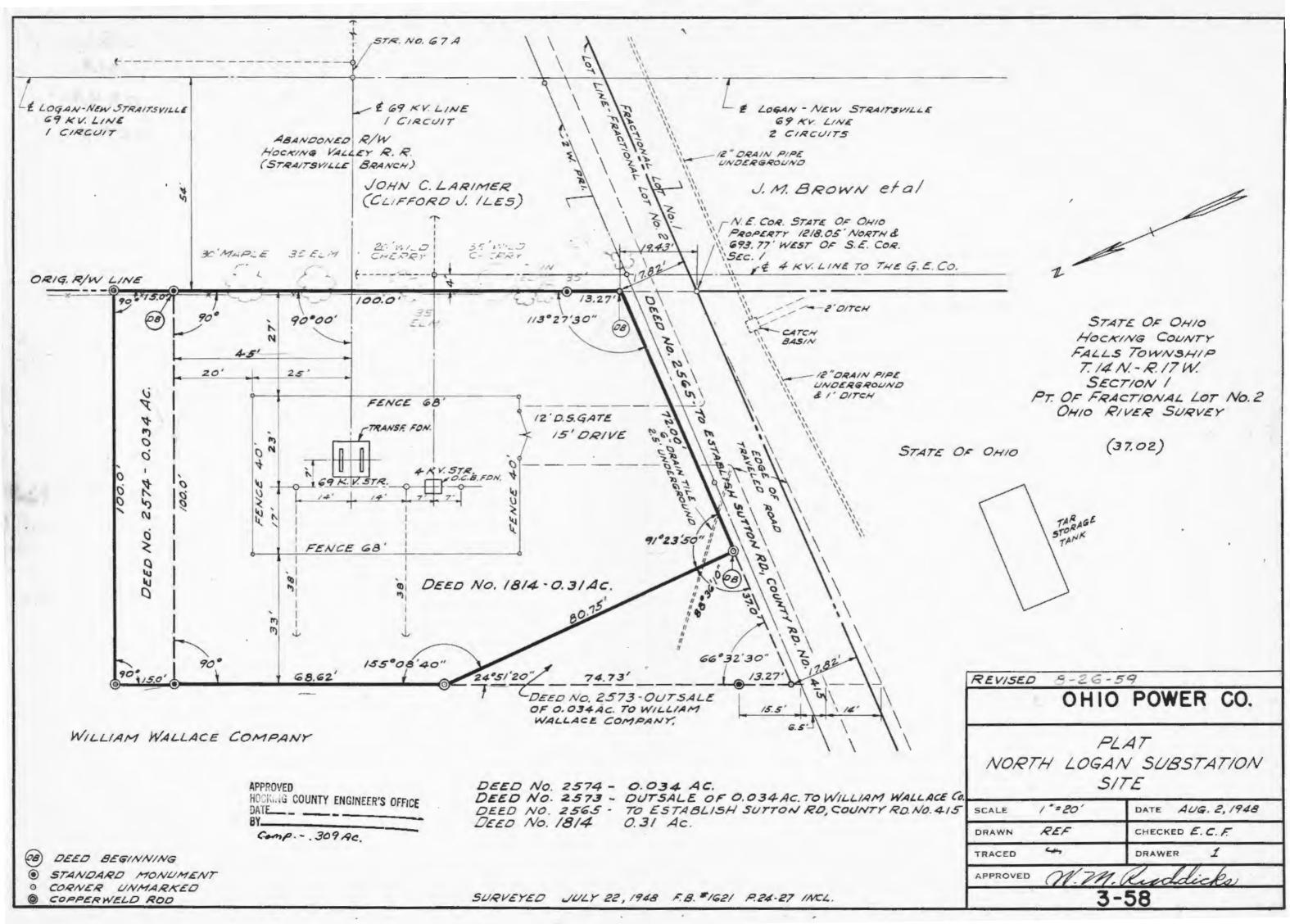
Donated, June 1982, by ALBERT W. SEABRIGHT, P.E., P.S. COUNTY ENGINEER 1949 - 1964

IP. In Concrete Pt Lot I Sec / Falls Twp. Hocking Co. Ohio 5.E N86-34-11'W 151.51' In. Conc. COR SEC NZ60-51- 40"E 9.56

#### Donated, June 1982, by ALBERT W. SEABRIGHT, P.E., P.S. COUNTY ENGINEER 1949 - 1964

GENERAL BLECTRIC CO. (second purchase) JOB BROWN Pt. Lot 1, Section 1, Falls Twp., Hocking County, Ohio

Being a part of Lot 1 of Section 1. Fails Township. T14N. R17W, O.R.S., Hocking County and State of Ohio, and further described as follows: Commencing at the iron pin set at the southeast corner of said Section 1; thence on the south line of said Section 1, North 85° - 59' - 20" West 1192.59 feet; thence leaving said section line, North 26° - 51' - 40" East 9.56 feet: thence North 86° - 34' - 11" West 151.51 feet to an iron pin set in concrete at a south corner of the grantee's land as recorded in Volume \_\_\_\_, Page \_\_\_\_, Hocking County Deed Records, and being the place of beginning for the tract of land herein conveyed: thence North 82° - 38' - 11" West 381.88 feet to the center of the state highway leading from Logan to New Straitsville and passing an iron pin at 367.29 feet; thence on the center line of said state highway and on a curve to the west or left, two courses, the long chords in turn, being North 22° - 38' - 30" East 157.51 feet and North 14° - 33' East 151.13 feet to the point in the said center line of state highway marking the southwest corner of the grantee's land abutting said highway; thence on a south line of the grantee's land. South 86° - 34' - 11" East 300.00 feet to an iron pin corner set in concrete; thence on a west line of the Grantee's land, South 3° - 25' - 49" West 323.22 feet to the place of beginning. containing 2.3978 Acres, more or less, but subject to the right of way of said public road.



Falls 1 19106Az . 2700+3932 South bounday Ohio Dept Highways. 5 86 - 31'- 58 E I.P. 27.20 start for Jos & Hainy Brown 13. 4949au Tract. Revised Sketch. Abandonsel. R/W. 0.9106ac to be Quit Claimerla Jan 18 1948 Supercedes sketch clated Dec 21- 47 A.W. Scabine) 2732+46 Point of Abandonman San Note in title 1-74V 250 see Note intitle office Valuation Erg. Ream Forces 1.P. SE.Gr. 20 2729+152 <u>south Line Sect</u> N 85° 59'-20 1164.9' Donated, June 1982, by ALBERT W. SEABRIGHT, P.E., P.S. Approved - Mathematically COUNTY ENGINEER 1949 - 1964 Hocking County Engineer's Office Date ١,

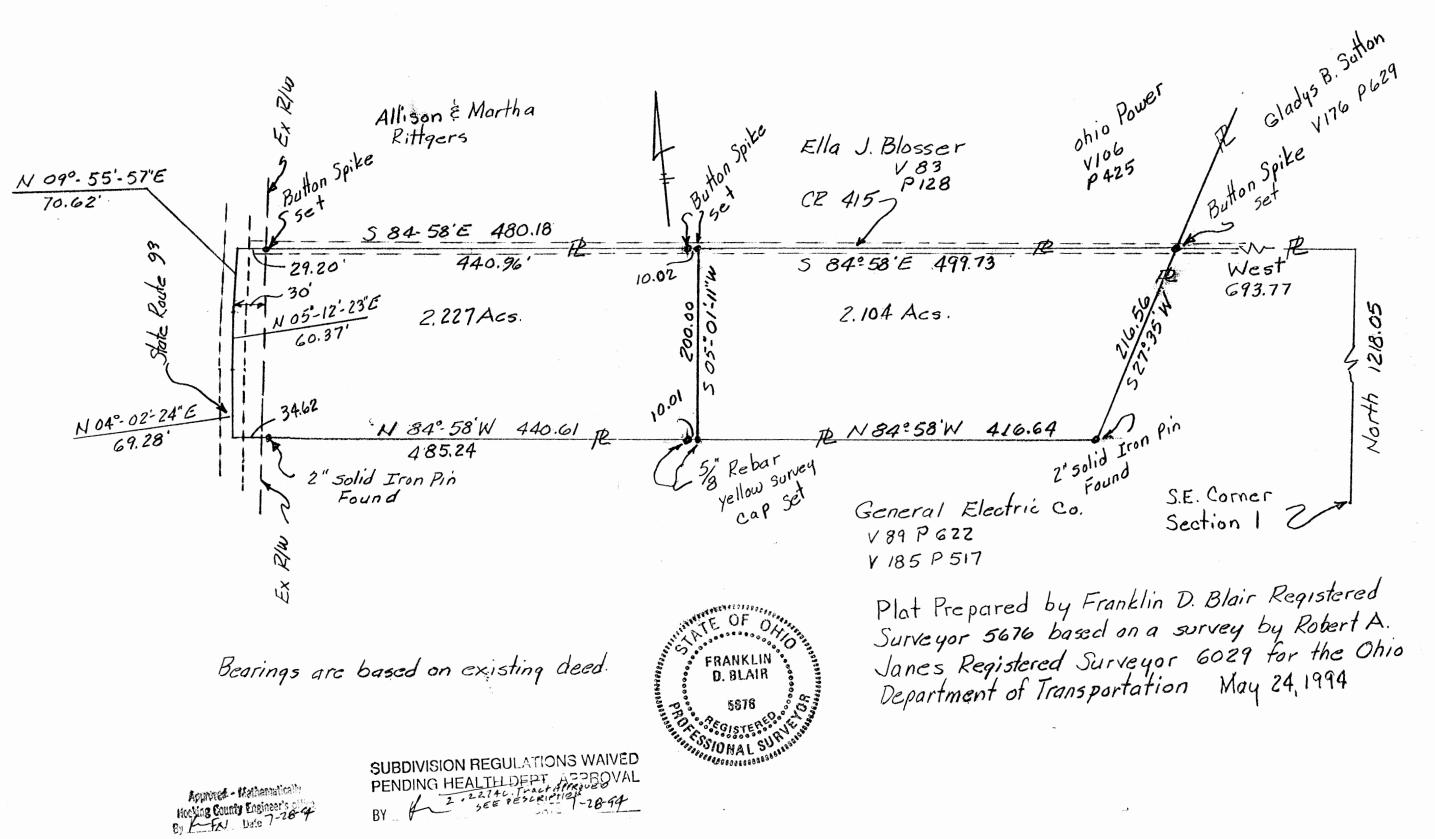
LE TOMARIO ANTE LIBBIZ, DV REARENCHT PRESIDENT MATY ENGINEER 1949 - 1964

QUIT CLAIM Abandoned C. & O. R/W, Straitsville Branch Joe & Harry Brown Farm Fart Lot 1, Section 1, Falls Township, Hocking County.

Being the full width of a part of the abandoned Straitsville Branch Right-of-Way of the C. & O. Railroad, situate Lot 1 of Section 1, Falls Township, T 14 N, R 17 N, O.R.S., Hocking County and State of Ohio, and beginning at the point of abandonment at center line stationing 2732 plus 46 feet as shown on the Right of Way Map in Office of Valuation Engineer of said Railroad, and extending Northward and ending at a point at center line stationing 2740 plus 39.32 feet, said point being on the South boundary line of the Ohio Department of Highways land as recorded in Volume 79, Page 140, Hocking County Recorder's Office extended South 86 degrees - 31 minutes - 58 seconds East 27.24 feet from the Southeast corner of said Ohio Department of Highways land, and further described as commencing at an iron pin now set for the Southeast corner of said Section 1, said iron pin being recorded in Volume 1, Page 377, of the Survey Record in Hocking County Engineer's Office; thence with the South line of said Section 1, North 85 degrees - 59 minutes - 20 seconds West, 1164.9 feet to the center line of said Straitsville Branch and at stationing 2729 plus 15.8 fest; thence with the said center line of railroad North 26 degrees - 51 minutes - 40 seconds East 330.20 feet to stationing 2732 plus 46 feet the said point of abandonment and the said beginning point for the tract of land herein quit claimed; thence North 63 degrees - 08 minutes - 20 seconds West, 25 feet at right angle to said center line to the West right of way line; thence with the said West right of way line, North 26 degrees - 51 minutes - 40 seconds East 782.60 feet to an iron pin, being the Southeast corner of said Ohio Department of Highways land; then ce South 86 degrees - 31 minutes - 58 seconds East 54.48 feet to the east right of way line of said railroad; thence with the said East right of way line South 26 degrees - 51 minutes -40 seconds West 804.13 feet; thence North 63 degrees - 08 minutes - 20 seconds West 25 feet to the center line of said railroad and the place of beginning, containing 0,9108 Acres.

FALLS 100 2,10442 SCALE~ 1'= 100

State of Ohio Hocking County Falls Township Section 1, TI4N, RI7W Fractional Lot 1



Situated in the State of Ohio, Hocking County, Falls Township, Section 1, T 14 N, R 17 W and being a part of Fractional Lot 1 bounded and described as follows:

Commencing at the Southeast corner of Section 1; thence, North along the East line of said section a distance of 1218.05 feet to a point said point being in the North line of Fractional Lot 1; thence West along said line a distance of 693.77 feet to a button spike set, marking the Northeast corner of the Grantor's property; thence, North 84° 58' West along the Grantor's North line a distance of 499.73 feet to a button spike set and being the Place of Beginning; thence, South 05° 01' 11" West a distance of 200.00 feet to a 5/8 inch rebar set with a yellow survey cap; thence, North 84° 58' West along the Grantor's South property line a distance of 485.24 feet to a point in or near the center of existing State route No. 93, marking the Southwest corner of the Grantor's property, and passing through 5/8 inch rebar set with a yellow cap at a distance of 10.01 feet and a 2 inch solid iron pin found at a distance of 450.62 feet; thence, the following courses along or near the center of existing State Route No. 93, North 04° 02' 24" East a distance of 69.28 feet to a point North 05° 12' 23" East a distance of 60.37 feet to a point, North 09° 55' 57" East a distance of 70.62 feet to a point, marking the Northwest comer of the Grantor's property: thence, South 84° 58' East along the Grantor's North property line (giving said parcel access to County Road 415 right of way) a distance of 480.18 feet to the Place of Beginning, and passing through a button spike set at a distance of 29.20 feet and 470.16 feet, containing 2.227 acres, more or less, of which the Right of Way of State Route 93 occupies 0.14 acre, more or less.

Bearings are based on existing deed.

The above described parcel is presently owned by the State of Ohio as recorded in Volume 79 Page 140 in the Deed Records of Hocking County on August 10, 1940.

Subject to all easements and Rights of Way record.

Descriptions prepared by Franklin D. Blair, Registered Surveyor No. 5676 based on a survey by Robert A. Janes, Registered Surveyor No. 6029 for the Ohio Department of Transportation.

Approves - Mathematically Hocking County Engineer's office By <u>M-FN</u> Liate 7-2694			GULATIONS WAIVED
LOGAN-HC	PROVED OCKING COL	JNTY	
Date	<u>) 2 5 1994</u>	Kem	

Situated in the State of Ohio, Hocking County, Falls Township, Section 1, T 14 N, R 17 W and being a part of Fractional Lot 1 bounded as described as follows:

Commencing at the Southeast comer of Section 1; thence, North along the East line of said Section a distance of 1218.05 feet to a point being in the North line of Fractional Lot 1; thence, West along said line a distance of 693.77 feet to a button spike set, marking the Northeast comer of the Grantor's property and the Place of Beginning; thence, South 27° 35' West along the General Electric Company property line and the Grantor's East property line a distance of 216.56 feet to a 2 inch solid iron pin found, marking the Southeast comer of the Grantor's property; thence, North 84° 58' West along the Grantor's South property line a distance of 416.64 feet to a 5/8 inch rebar set with a yellow survey cap; thence, North 05° 01' 11" East a distance of 200.00 feet to a button spike set in the Grantor's North line; thence, South 84° 58' East along the Grantor's North line (giving said parcel access to County Road 415 right of way) a distance of 499.73 feet to the Place of Beginning containing 2.104 acres, more or less.

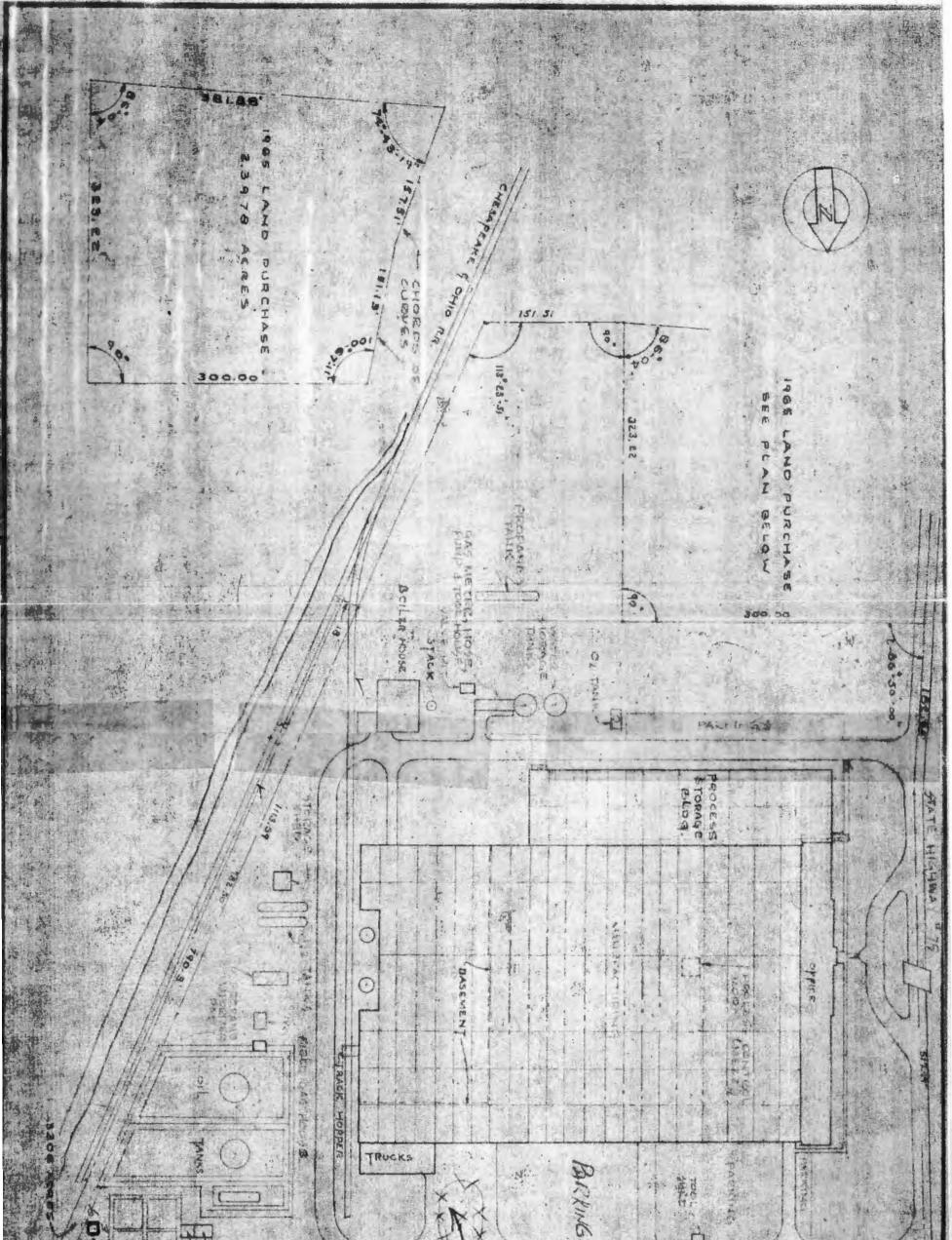
Bearings are based on existing deed.

The above described parcel is presently owned by the State of Ohio as recorded in Volume 79 Page 140 r in the Deed Records of Hocking County on August 10, 1940.


Subject to all easement and Rights of Ways record.

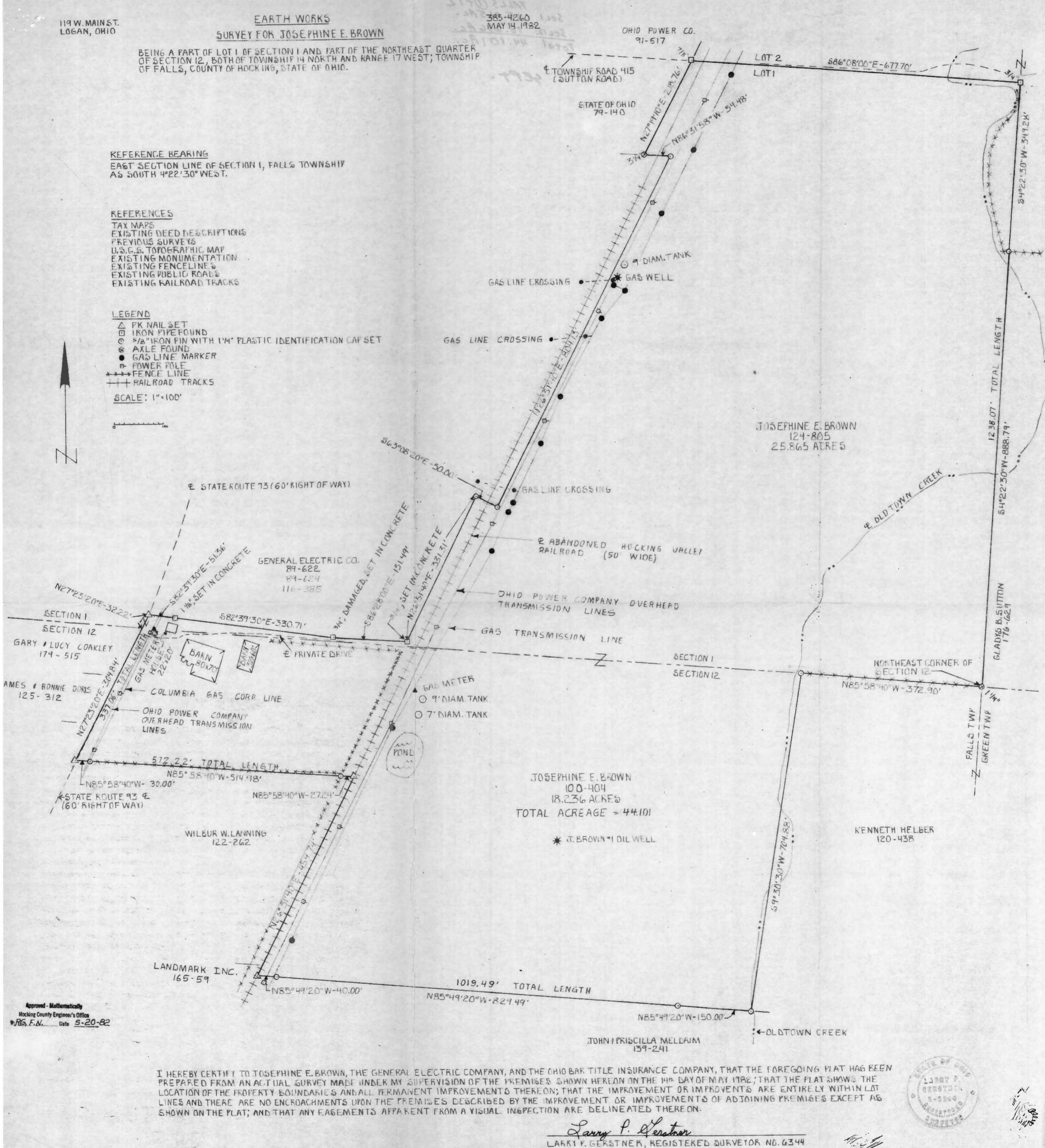
Description prepared by Franklin D. Blair, Registered Surveyor No. 5676 based on a survey by Robert A. Janes Registered Surveyor No. 6029 for the Ohio Department of Transportation.

Approved - Mathematically Hocking County Engineer's office By K-FN\_ late 7-26-94



- SP





REGISTERED SURVEYOR NO. 6344 LARKY

119 W. Main St. Logan, Ohio 385-4260 June 14, 1982

## DESCRIPTION OF SURVEYED BOUNDARY AGREEMENT BETWEEN JOSEPHINE E. BROWN AND GLADYS B. SUTTON

Situated in the Townships of Falls and Green, County of Hocking, and State of Ohio; being an agreed upon boundary located part between lots 1 and 2 in Section 1 of Falls Township and part between Section 1 of Falls Township and Section 35 of Green Township, Falls Township being Township 14, Range 17, and Green Township being Township 13, Range 16; and being more particularly described as follows:

<u>Beginning</u> at a 1<sup>#</sup>" axle found at the Southeast Corner of Section 1 of Falls Township; thence along the Township line between Section 1 of Falls Township, and Section 35 of Green Township North 4<sup>0</sup>22'30" East 1238.07 feet to a 3/4" iron pin found at the Northeast corner of Lot 1 of Section 1 of Falls Township and passing a 3/4" iron pin with 1<sup>#</sup> plastic identification cap set at 888.79 feet; thence leaving said Township Line and following the North line of Lot 1, Section 1, Falls Township which is also partly the centerline of Township Road 415, Sutton Road, North 86<sup>0</sup>08'00" West 677.70 feet to a 7/8" iron pin found and the end of an agreed upon boundary, subject to the public easement of Township Road 415, Button Road, and all private easements of record.

The above 1915.77 foot long agreed upon boundary line is intended to describe the line between Josephine E. Brown, deed reference Volume 124, Fage 805, and Gladys B. Button, deed reference Volume 176, Page 629, both of Hocking County Recorder's Office. This survey was based upon information obtained from tax maps, existing deed descriptions, previous surveys, a U.S.G.S. Topographic Map, existing monumentation, existing fence lines, an existing public road, and existing railroad tracks. The reference bearing for this survey is the East Section Line of Section 1 of Falls Township as North 4<sup>0</sup>22'30" East. The above described property was surveyed by Larry P. Gerstner, Ohio Registered Surveyor No. 6344 on May 14, 1982.

Registered/Surveyor

#### EARTH WORKS

119 W. Main St. Logan, Ohio 385-4260 May 14, 1982

#### SURVEY DESCRIPTION OF 44.101 ACRE TRACT FOR JOSEPHINE E. BROWN

Situated in the Township of Falls, County of Hocking, and State of Ohio; being part of Lot 1 of Section 1 and part of the Northeast Quarter of Section 12, both of Township 14 North and Range 17 West; and being more particularly described as follows:

Beginning at a 1 1/4" axle found at the Northeast Corner of Section 12 of Falls Township; thence along the Section Line between Sections 1 and 12 North 85°58'40" West 372.90 feet to a 5/8" iron pin set at the edge of Oldtown Creek; thence South 9°30'30" West 704.88 feet to a 5/8" iron pin set at the edge of said Oldtown Creek; thence leaving said Oldtown Creek North 85°49 20" West 1019.49 feet to a PK nail set in a railroad tie in the center of the abandoned Hocking Valley Railroad and passing 5/8" iron pins set at 150.00 feet and 979.49 feet; thence along said abandoned Hocking Valley Railroad centerline North 26°51'40" East 454.74 feet to a PK nail set in a railroad tie; thence leaving said abandoned Hocking Valley Railroad North 85°58'40" West 572.22 feet to a PK nail'set in State Route 93 and passing 5/8" iron pins set at 27.24 feet and 542.22 feet; thence along said State Route 93 North 27°23'20" East 337.06 feet to a PK nail set and passing into said Section 1 at 304.84 feet; thence South 82°39'30" East 51.36 feet to a 1 1/8" iron pin found set in concrete; thence continuing South 82°39'30" East 330.71 feet to a damaged 3/4" iron pin found set in concrete; thence South 86°28'00" East 151.49 feet to a 3/4" iron pin found set in concrete at the West right of way of the abandoned Hosking Valley Railroad; thence continuing along said West right of way of the abandoned Hocking Valley

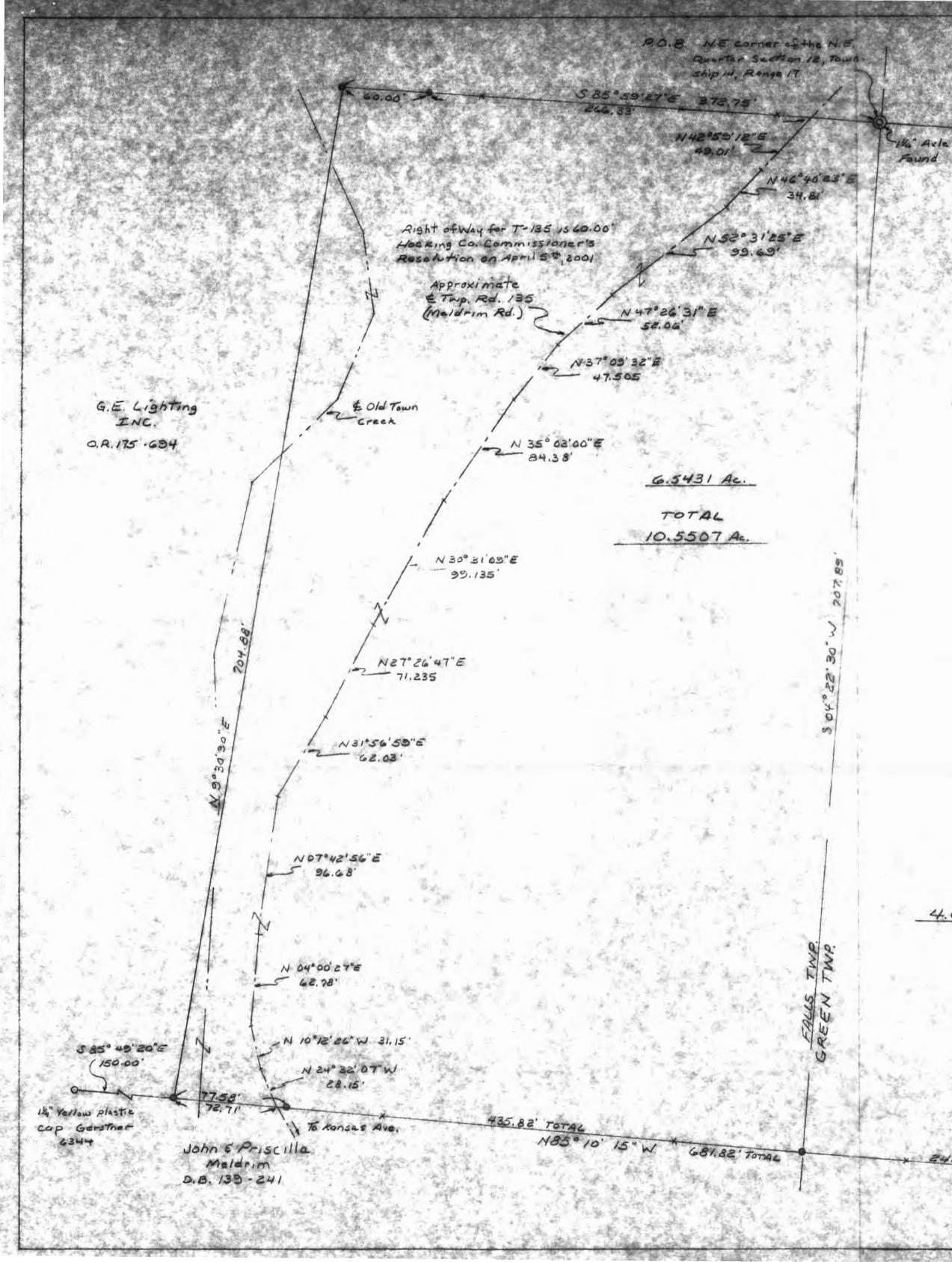
-- Page 2, Survey for Josephine E. Brown --

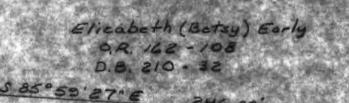
Railroad North 26°51'40" East 331.31 feet to a 5/8" iron pin set; thence South 63°08'20" East 50.00 feet to a 5/8" iron pin set at the East right of way of the abandoned Hocking Valley Railroad; thence continuing along said East right of way of the abandoned Hocking Valley Railroad North 26°51'40" East 804.13 feet to a 5/8" iron pin set; thenee North 86°31'58" West 54.48 feet to a 3 1/4" axle found on the West right of way of the abandoned Hocking Valley Railroad; thence continuing along said West right of way of the abandoned Hocking Valley Railroad North 27°19'10" East 218.76 feet to a 7/8" iron pin found in Township Road 415. Sutton Road; thence along said Township Road 415 and the North line of said Lot 1, Section 1 South 86°08'00" East 677.70 feet to a 3/4" iron pin found off of said Township Road 415; thence along the East Section Line of said Section 1 South 4°22'30" West 1238.07 feet to the point of beginning and passing a 5/8" iron pin set in a fence line at 349.28 feet containing 44.101 acres more or less of which 25.865 are located in Section 1 and 18.236 acres are located in Section 12, subject to the public easements of State Route 93 and Township Road 415, Sutton Road, and all private easements of record.

The above 44.101 acre survey description is intended to describe all of the acreage East of the center of State Route 93 belonging to Josephine E. Brown, being all of the Second Tract and part of the Third Tract deed reference Volume 124, Page 805, and all of deed reference Volume 100, Page 404, all of Hooking County Recorder's Office. This survey was based upon information obtained from tax maps, existing deed descriptions, previous surveys, U.S.G.S. Topograpic map, existing monumentation, existing fence lines, existing public roads, and existing railroad tracks. The -- Page 3, Survey for Josephine E. Brown --

reference bearing for this survey is the East Section Line of Section 1, Falls Township as South 4°22'30" West. All iron pins set by this survey are capped by a 1 1/4" plastic identification cap. The above described property was surveyed by Larry P. Gerstner, Ohio Registered Surveyor No. 6344 on May 14, 1982.

Approved - Mathematically Hocking County Engineer's Office





246,00'

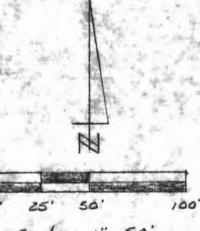
PART OF THE NORTHWEST QUARTER OF SECTION 35, TOWNSHIP 13, RANGE 16 AND PART OF THE NORTHEAST QUARTER OF SECTION 12, TOWNSHIP 14, RANGE 17. STATE OF OHIO, COUNTY OF HOCKING, TOWN-

PLAT OF SURVEY

ELIZABETH EARLY

PART OF LOT & IN THE DIVISION OF WILLIAW WRIGHT ESTATE.

SHIPS OF GREEN AND FALLS.



Scale : 1":50'

LEGEND

Iron Pin Found : 0 Iron Pin Set : . 1/4" Axle Found : 0

Iron Pin Found was set by Lorry Gerstner on the G.E. Lighting Property with a plastic cap "5-6344

ALL IRON PINS SET ARE SIS" X 30" REBAR WITH 1/2" YELLOW PLASTIC CAP "GROVE S-6547". THE BASTS OF BEARING IS THE SOUTH LINE OF THE GE. LIGHTING PROPERTY AS BEING N 35° 49'20"W AS DETERMINED BY A SURVEY BY LARRY P. GERSTNERREG. SURVEYOR No. 6344 .

# REFERENCES :

Tax maps Deed descriptions Previous Surveys

Existing monumentation Existing public road

THE ABOVE PLAT IS A TRUE AND ACCURATE REPRESENTATION OF A SURVEY MADE BY MALCOLM A GROVE ON MARCH 12TH, 2005



Malok Atine Malcolm A. Grove Reg. Surveyor S-6547

Date Signed : Mar. 27, 2005

Malcolm A. Grove 1641 N Memorial Dr. P.M.B. 119 Lancaster, Oh. 43130 740.536-7030

4.0076 Ac.

646.00

Wood Fence Post N.E. Corner Meldrim Prop S 85°10'15"E N 627.11

Approved - Mathematically Hocking County Engineer's Office EY 10-13 DATE 3-29-05

## EARLY DESCRIPTION 10.5507 ACRES

Situated in the State of Ohio, County of Hocking and in the Townships of Green and Falls, and bounded and described as follows:

Being a part of Lot 2, in the Division of the William Wright Estate and being a part of the Northwest Quarter of Section 35, Township 13, Range 16 Green Township and being part of the Northeast Quarter of Section 12, Township 14, Range 17 Falls Township also being a part of the Elizabeth (Betsy ) Early property as described in O.R.162-108, Hocking County Deed Records and being more particularly bounded and described as follows:

Beginning at a 1 1/4" axle found, marking the Northeast corner of the Northeast Quarter of said Section 12.

Thence S 85 degrees 59 minutes 27 seconds E 246.00 feet an iron pin set.

Thence S 04 degrees 22 minutes 30 seconds W 711.41 feet to an iron pin set.

Thence N 85 degrees 10 minutes 15 seconds W 681.82 feet, along the south line of the aforementioned Early property and the north line of the John W. and Priscilla B. Meldrim property as described in Vol.139-241 of the Hocking County Deed Records and passing an iron pin set at 246.00 feet on the line between Green and Falls Township and passing an iron pin set at 614.24 feet, to an iron pin set marking the Southwest corner of the aforementioned Early property.

Thence along the westerly and northerly lines of the aforementioned Early property and along the easterly and southerly lines of the G.E. Lighting property as described in O.R. 175-694 of the Hocking County Deed Records, the following two courses :

N 09 degrees 30 minutes 30 seconds E 704.88 feet to an iron pin set

S 85 degrees 59 minutes 27 seconds E 372.75 feet, passing an iron pin set at 60.00 feet, to the Place of Beginning, containing 10.5507 acres; 4.0076 acres in Green Township and 6.5431 acres in Falls Township.

Reference: easements leases, and right of way of record; Vol. 154 Pg.280; Vol. 199 Pg. 297; Vol. 200 Pg. 55 of the Hocking County Deed Records and Vol. 57 Pg.545; Vol. 89 Pg. 436 and Vol. 61 Pg. 228 of the Hocking County Lease Records and Township Road 135 (Meldrim Road).

All iron pins set are 5/8"x30" rebar with a 1 1/4" yellow plastic cap (GROVE S-6547). The bearings are based on the south line of the G.E. Lighting property N 85 degrees 49 minutes 20 seconds W, as determined by a survey by Larry P. Gerstner Reg. Surveyor S-6344.

EARLY DESCRIPTION

Page 2

References : Deed Descriptions, Tax maps, Previous surveys, Existing monumentation and Existing Public Roads.

The above description was prepared by Malcolm A. Grove and based on a survey made by same on March 12th, 2005.

Approved - Mathematically Hocking County Engineer's Office

BY LOB DATE 03-22-05



Malush Altime

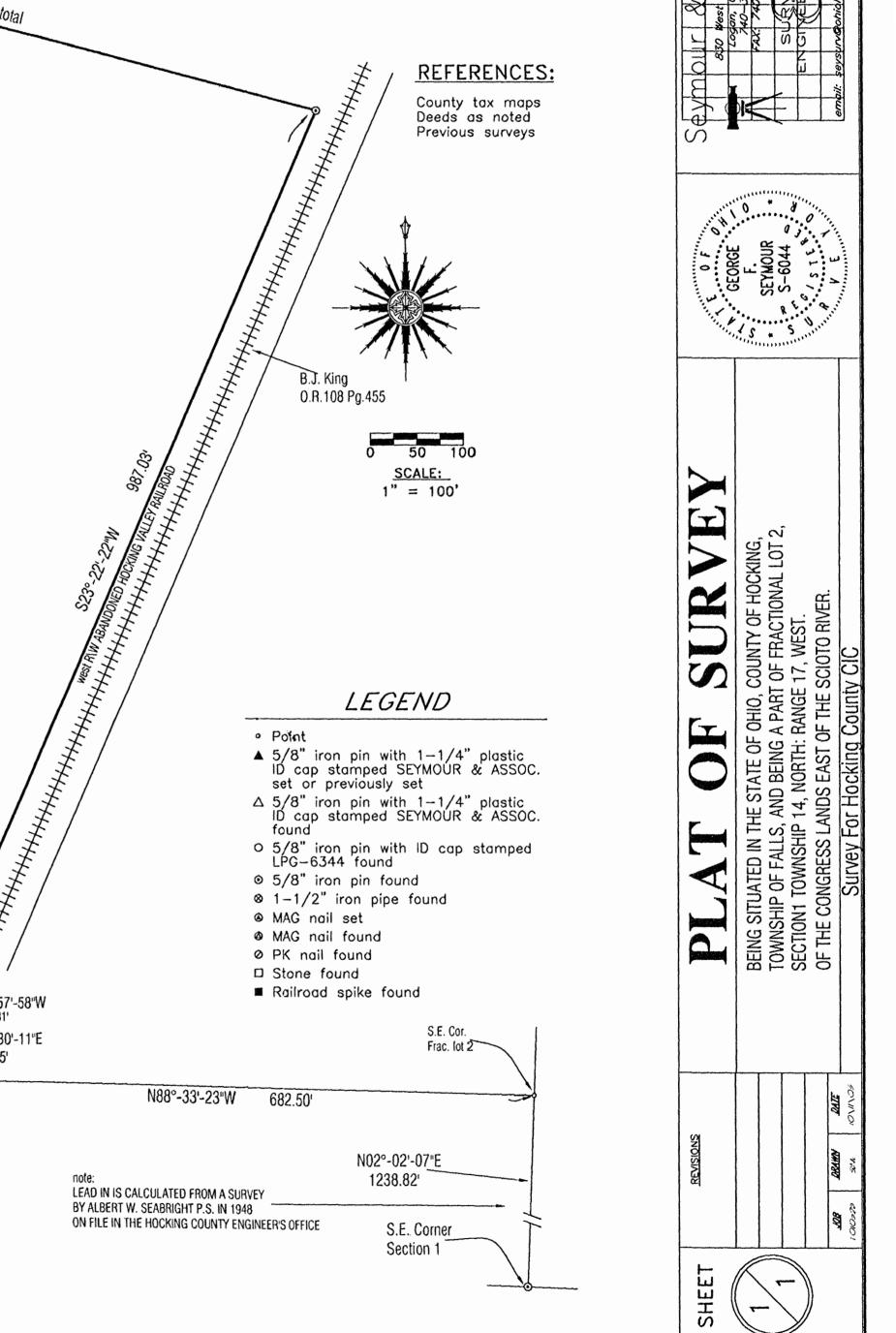
Malcolm A. Grove Reg. Surveyor S-6547

March 20, 2005

Laura D.V.220 White Water Enterprises ind O.R.334 Pg.826	Tharp 1 Pg. 185	B.J. King 0.R.108 Pg.455
		9.84' S75°-08'-44''E 867.81
Joseph Contraction of the state		Part of the lands of Selkirk, L.L.C. O.R.235 Pg.897 22.4076 acres
N64°-39'-52''W 50.00, 319.30' W 319.30'	Mar. 201. 100.001 100.001	N66°-29'-10"W 99.97' S23°-29'-36"W 83.63' Ohio Power Co.
Fractional lot 2. Fractional lot 1 S89°-52'-51"E 1027.67'	N63°-23'-34"W 40.00' N26°-36'-25"E 74.88' Ella J. Blosser	S01°-31'-29"E 80.66' D.V.106 Pg.425 / D.V.91 Pg.517 / N23 19
I HEREBY CERTIFY THAT THIS PLAT WAS PREPARED F SEPTEMBER OF 2005 AND FROM EXISTING PUBLIC R LIMITS OF THE PARCEL TO BE CONVEYED. THIS CERTIFICATION WAS MADE BY ME ON THIS /4		
GEORGE F. SEYMOUR OHIO PROFESSIONAL SURVEYOR NO. 6044	Approved - Mathematically Hocking County Engineer's Office BY <u>WB</u> DATE <u>10-14-20</u> 05	

# BASIS OF BEARINGS:

Bearings derived from monumentation found on the South line of Fractional lot 2 as bearing South 89 degrees 52 minutes 51 seconds East and are for the determination of angles only. 4 C S



## EXHIBIT "A" 22.4076 ACRE TRACT

Being a part of the tract of land that is now or formerly in the name of Selkirk, L.L.C., as recorded in Official Record 235 at page 897, Hocking County Recorder's Office, said tract being part of Fractional Lot No. 2 in Section 1, T14N, R17W, Falls Township, Hocking County, State of Ohio, and being more particularly described as follows:

Beginning for reference at an iron pin on the Southeast corner of the Section 1 as shown on a plat of survey by Albert W. Seabright, PS, in 1948 on file in the Hocking County Engineer's Office:

Thence following the Seabright plat, along the East line of Section 1, North 02 degrees 02 minutes 07 seconds East a distance of 1238.82 feet to a point, being the Southeast corner of Fractional Lot No. 2;

Thence along the South line of Fractional Lot No. 2, North 88 degrees 33 minutes 23 seconds West a distance of 682.50 feet to an iron pin found;

Thence leaving said South line, North 23 degrees 30 minutes 11 seconds East a distance of 19.75 feet to a 5/8" iron pin found;

Thence South 89 degrees 57 minutes 58 seconds West a distance of 71.81 feet to a 5/8" iron pin found on the Grantor's Southeast corner and the principal place of beginning of the tract herein described;

Thence along the Grantor's South line, South 89 degrees 57 minutes 58 seconds West a distance of 504.87 feet to a 5/8" X 30" iron pin with a 1 1/4" plastic identification cap stamped "Seymour & Associates" set on the Grantor's South line;

Thence leaving said South line and through the grantor's land the following four courses:

- (1) North 26 degrees 36 minutes 25 seconds East a distance of 74.88 feet to a 5/8" X 30" iron pin with a 1 1/4" plastic ID cap stamped "Seymour & Associates" set;
- (2) North 63 degrees 23 minutes 34 seconds West a distance of 40.00 feet to a 5/8" X 30" iron pin with a 1 1/4" plastic identification cap set;
- (3) North 26 degrees 36 minutes 25 seconds East a distance of 180.00 feet to a 5/8" X 30 " iron pin with a 1 1/4" plastic identification cap stamped "Seymour & Associates" set and,
- (4) North 64degrees 39 minutes 52 seconds West, passing through a 5/8" X 30"iron pin with a 1 11/4" plastic identification cap stamped "Seymour & Associates" set at 319.30 feet, going a total distance of 369.30 feet to a point in the center of the traveled portion of State Route 93;

Thence along the centerline of the traveled portion of State Route 93, the following two courses:

- (1) North 27 degrees 06 minutes 03 seconds East a distance of 543.95 feet to a point and:
- (2) North 27 degrees 42 minutes 10 seconds East a distance of 404.56 feet to a point:

Thence leaving the center of the traveled portion of said road and along the grantor's north line, South 75 degrees 08 minutes 44 seconds East, passing through a 5/8" iron pin found at 29.84 feet, going a total distance of 867.81 feet to a 5/8" iron pin found on the grantor's northeast corner on the west line of the abandoned Hocking Valley Railroad;

Thence along the grantor's east line, South 23 degrees 22 minutes 22 seconds West a distance of 987.03 feet to a 5/8" iron pin found on the northeast corner of a tract in the name of Ohio Power Company recorded in Deed Volume 91 at page 517 and Deed Volume 106 at page 425;

Thence along the property line of said Ohio Power Company tract the following three courses:

- (1) North 66 degrees 29 minutes 10 seconds West a distance of 99.97 feet to a 5/8" iron pin found,
- (2) South 23 degrees 29 minutes 36 seconds West a distance of 83.63 feet to a 5/8" iron pin found, and
- (3) South 01 degree 31 minutes 29 seconds East a distance of 80.66 feet to the principal place of beginning containing 22.4076 acres, more or less, subject to the right of way of State Route 93 and all easements of record.

EXHIBIT "A" (continued)

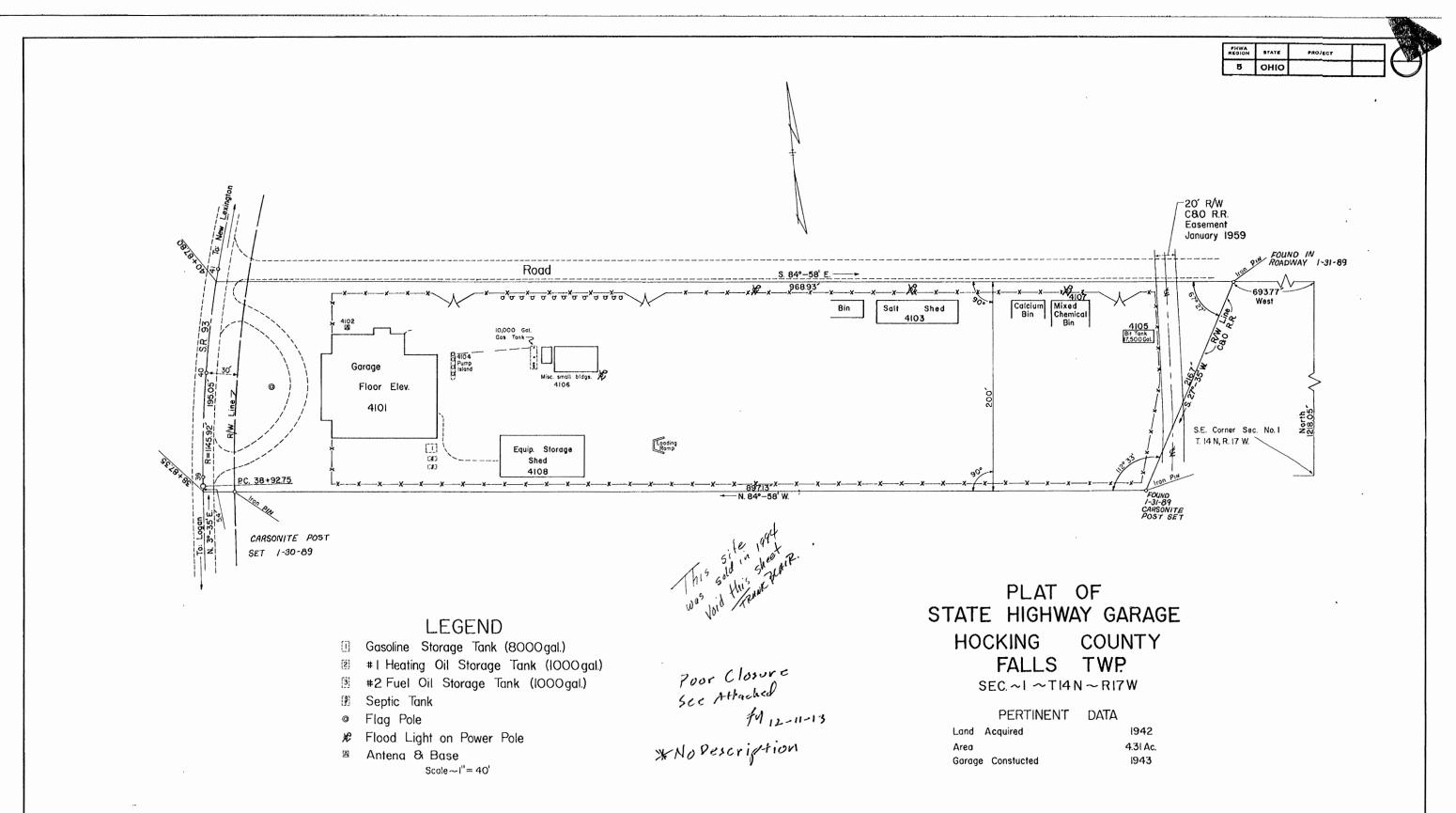
The bearings used in the above described tract were based on monumentation found on the South line of Fractional Lot No. 2 as bearing South 89 degrees 52 minutes 51 seconds East and are for the determination of angles only.

The above described tract was surveyed by George F. Seymour, Ohio Professional Surveyor No. 6044, in September of 2005.

George F. Seymour, P.S. 6044

BEYMC SEYMC SEYMC S-6044 Date Approved - Mathematically Hocking County Engineer's Office

BY 103 DATE 10-18-2005



# HOCKING COUNTY GARAGE

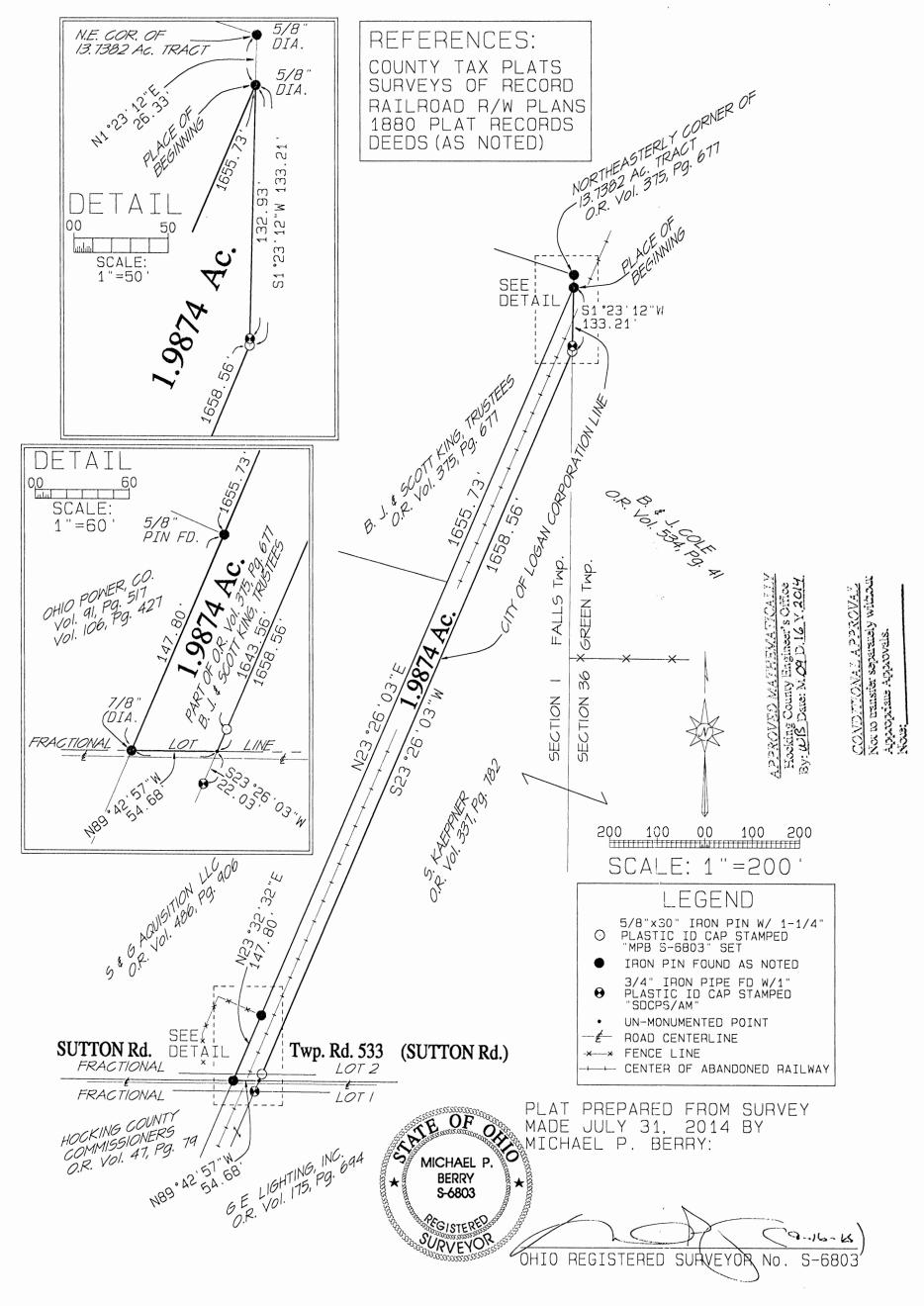
DESCRIPTION: DISTANCE UNITS: Feet POINT OF BEGINNING: N=316.68381', E=-756.68683' TYPE DIRECTION DISTANCE NORTHING EASTING DESCRIPTION LINE S 84°58'00" E 968.93' 231.67446' 208.50680' LINE S 27°35'00" W 216.70' 39.60495' 108.16642' LINE N 84°58'00" W 897.13' 118.31491' -785.50409' LINE N 03°35'00" E 5.40' 123.70435' -785.16659' CURVE RIGHT Central Angle: 9°45'09" Radius: 1145.92' Radial In: S 86°25'00" E Arc length: 195.05' Radial Out: N 76°39'51" W Tangent: 97.76' Chord Bearing: N 08°27'34" E Chord length: 194.81' Center Northing: 52.08412' Easting: 358.51308' Ending Northing: 316.39938' Easting: -756.50714'

Area: 187,291 Sq. Feet, 4.300 Acres (Un-balanced) Perimeter: 2283.21' Closing line: N 32°16'59" W, 0.34' Error in closure: 1:6786

TRACT NAME:

# BEING A PART OF THE ABANDONED STRAITSVILLE SUBDIVISION OF THE CHESAPEAKE & OHIO RAILWAY, AS DESCRIBED IN O.R. Vol. 375, Pg. 677, HOCKING COUNTY OFFICIAL RECORDS, SITUATED IN FRACTIONAL LOT No. 2, SECTION 1, FALLS TOWNSHIP, T-14N, R-17W, CITY OF LOGAN, HOCKING COUNTY, OHIO

NOTE: CITED BEARINGS ARE BASED ON THE CENTERLINE OF THE ABANDONED RAILWAY RIGHT-OF-WAY AS RUNNING N 23°26'03" E



#### **DESCRIPTION OF SURVEY FOR MR. & MRS. WILLIAM KAEPPNER**

Being a part of the abandoned Straitsville Subdivision of the Chesapeake and Ohio railway as described in Vol. 375, Pg. 677, Hocking County Official Records, situated in Frac. Lot No. 2 of Sec. 1, Falls Twp., T-14N, R-17W, Hocking County, City of Logan, Ohio, and being more particularly described as follows:

Beginning at a 5/8" iron pin found at the intersection of the east line of Sec. 1 with the westerly line of said railroad, said pin being referenced by a 5/8" iron pin found on the northeasterly corner of the 13.7382 Ac. tract described in O.R. Vol. 375, Pg. 677, which bears N 1 degree 23" 12" E a distance of 26.33 ft.;

Thence, with said east section line and along the City of Logan Corporation line, S 1 degree 23' 12" W, passing an iron pipe found at 132.93 ft., going a total distance of 133.21 ft. to an iron pin set on the easterly line of the railroad tract of which this survey is a part;

Thence, with said easterly line and with the City of Logan Corporation line, S 23 degrees 26' 03" W, passing an iron pin set at 1643.56 ft., going a total distance of 1658.56 ft. to a point on the south line of Frac. Lot No. 2, said point being referenced by an iron pipe found which bears S 23 degrees 26' 03" W a distance of 22.03 ft.;

Thence, with said south line and within the right-of-way of Sutton Rd., N 89 degrees 42' 57" W a distance of 54.68 ft. to a 7/8" iron pin found;

Thence leaving Sutton Rd. and with the westerly boundary of said railroad tract the following two (2) courses:

- 1) N 23 degrees 32' 32" E a distance of 147.80 ft. to a 5/8" iron pin found;
- 2) N 23 degrees 26' 03" E a distance of 1655.73 ft. to the place of beginning, containing 1.9874 acres, more or less, and being subject to all valid easements.

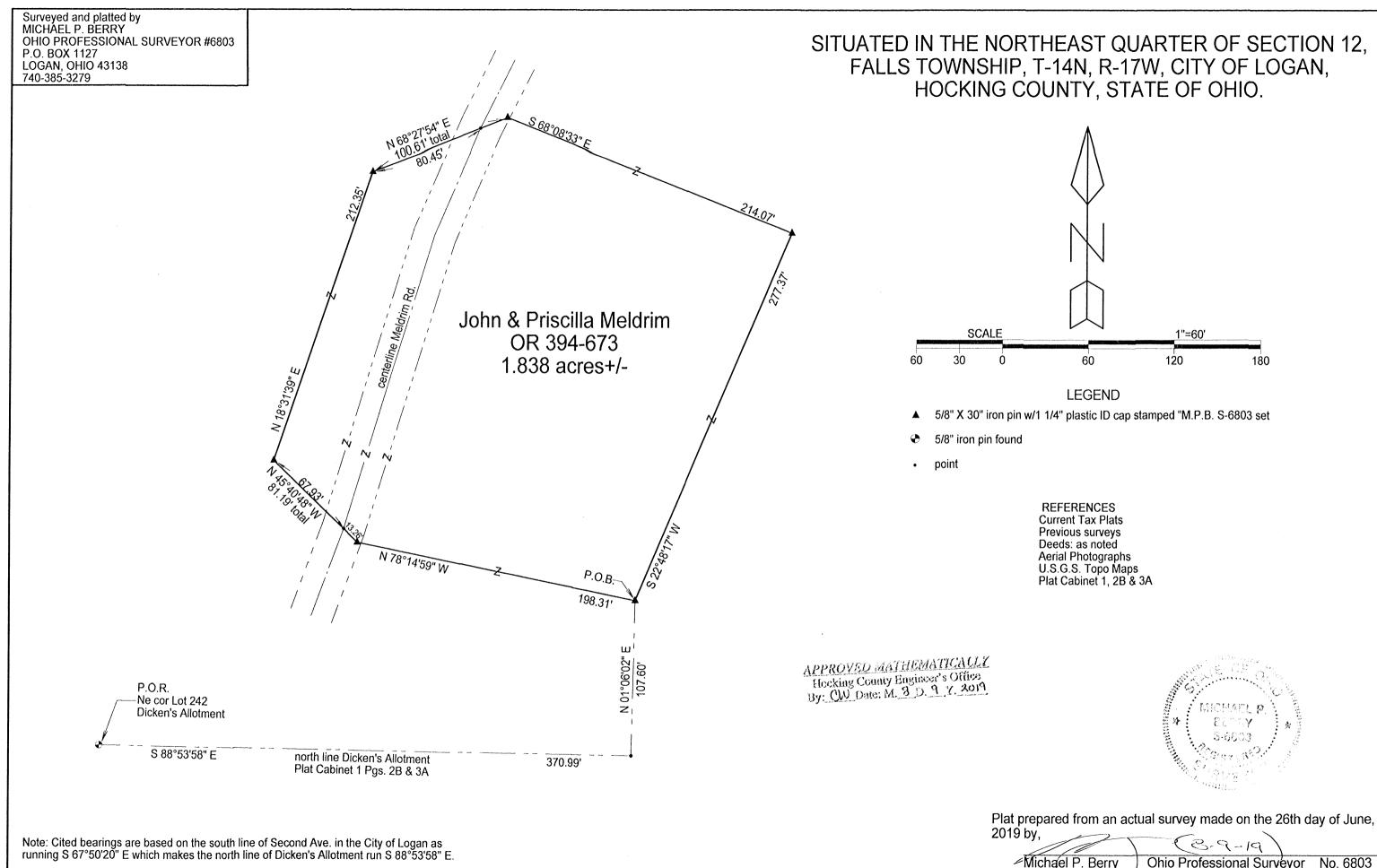
Cited bearings are based on the centerline of the abandoned railroad right-of-way described herein as running S 23 degrees 26' 03" W.

All iron pins described as being set are 5/8" X 30" with a 1 <sup>1</sup>/<sub>4</sub>" plastic I.D. cap stamped "M.P.B. S-6803".

All iron pins described as being found are <sup>3</sup>/<sub>4</sub>" with a 1" plastic I.D. cap stamped "SDCPS/AM".

The above description is the result of an actual survey made by Michael P. Berry, Ohio Registered Surveyor No. 6803, on July 31, 2014.

, manner and the second APPROVED MATHEMATICALISE OF Hocking County Engineer's Office By: (UB Date: M. 09 D. 16 Y. 201 MICHAEL BERRY MILLING SURVEN CONDITIONAL APPROVAL Not to transfer separately without Acceptiate Accrovals. Note: Michael P. Berry #680 (9-16-K



	(3-9-19)	
chael P. Berry	Ohio Professional Surveyor	No. 6803

#### **DESCRIPTION OF SURVEY FOR MR. & MRS. JOHN MELDRIM**

Being a part of the 33.97 Ac. tract described in Vol. 394, Pg. 673, Hocking County Official Records, situated in the NE ¼ of Sec. 12, Falls Twp., T-14N, R-17W, City of Logan, Hocking County, Ohio, and being more particularly describes as follows:

Beginning, for reference, at a 5/8" iron pin found on the NE corner of Lot No. 242 of "Dicken's Allotment" (Plat Cab. 1 Pgs. 2B & 3A);

Thence, with the north line of said "Dicken's Allotment" and along the south line of the 33.97 Ac. tract of which this survey is a part, S 88 degrees 53' 58" E a distance of 370.99 ft. to a point;

Thence, leaving said boundary line, N 1 degrees 06' 02" E a distance of 107.60 ft. to an iron pin set, said pin being the principal place of beginning for the tract herein described;

Thence with new lines the following six (6) courses:

- 1) N 78 degrees 14' 59" W a distance of 198.31 ft. to an iron pin set;
- 2) N 45 degrees 40' 48" W, passing a point in the centerline of Meldrim Rd. at 13.26 ft., going a total distance of 81.19 ft. to an iron pin set;
- 3) N 18 degrees 31' 39" E a distance of 212.35 ft. to an iron pin set;
- 4) N 68 degrees 27' 54" E, passing a point in the centerline of Meldrim Rd. at 80.45 ft., going a total distance of 100.61ft. to an iron pin set;
- 5) S 68 degrees 08' 33" E a distance of 214.07 ft. to an iron pin set;
- 6) S 22 degrees 48' 17" W a distance of 277.37 ft. to the principal place of beginning, containing 1.838 acres, more or less, and being subject to the right-of-way of Meldrim Rd. and all valid easements.

Cited bearings are based on the south line of Second Ave. in the City of Logan as running S 67 degrees 50' 20" E which makes the north line of "Dicken's Allotment" run S 88 degrees 53' 58" E.

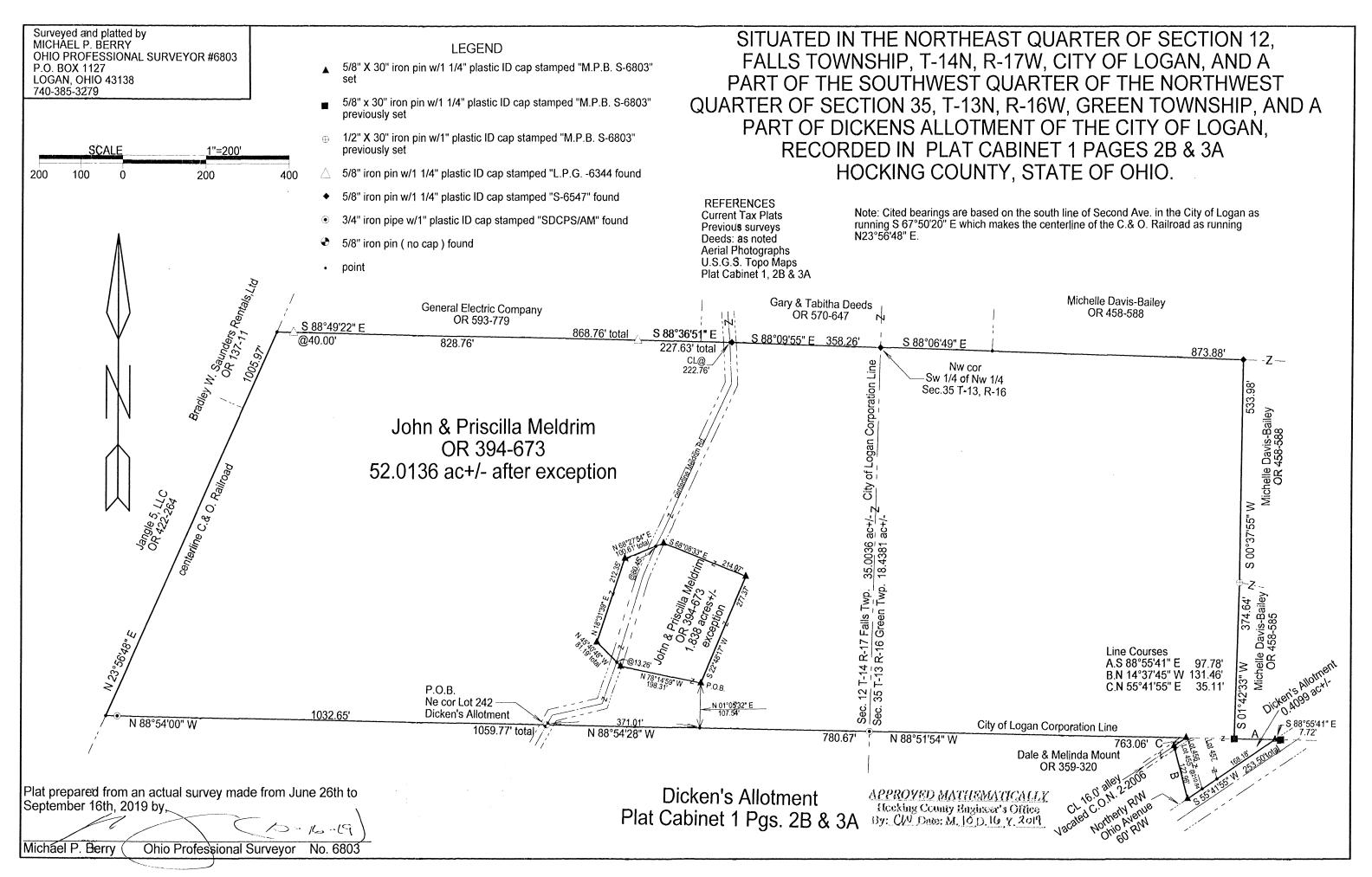
All iron pins described as being set are 5/8" X 30" with a 1 <sup>1</sup>/<sub>4</sub>" plastic I.D. cap stamped "M.P.B. S-6803".

The above description is the result of an actual survey made by Michael P. Berry, Ohio Registered Surveyor No. 6803, on June 26, 2019.

APPROVED MATHEMATICALLY Hocking County Engineer's Office By: UN Date: M. & D. 9. Y. 2019.



Michael P. Berry #6803



#### **DESCRIPTION OF SURVEY FOR MR. & MRS. JOHN MELDRIM**

Being a part of tract 2 and all of tracts 3 & 4 of the premises described in Vol. 394, Pg. 673, Hocking County Official Records, situated, respectively, in the NE ¼ of Sec. 12, Falls Twp., T-14N, R-17W, City of Logan, and part of the SW ¼ of the NW ¼ of Sec. 35, Green Twp., T-13N, R-16W, and all of lots 455, 456, and 457 of Dicken's Allotment of the City of Logan (Plat Cab.1, Pgs. 2B and 3A), all situated in Hocking County, Ohio, and being more particularly described as follows:

Beginning at a 5/8" iron pin found on the NE corner of Lot No. 242 of said "Dicken's Allotment", said pin being in the centerline of Meldrim Rd.;

Thence, with the north line of said allotment, N 88 degrees 54' 00" W, passing a Sands-Decker pipe found at 1032.65 ft., going a total distance of 1059.77 ft. to a point in the centerline of the C.&O. Railroad right-of-way;

Thence, with said railroad centerline, N 23 degrees 56' 48" E a distance of 1005.97 ft. to a point;

Thence, leaving said railroad and with the south lines of the 18.236 Ac. tract described in O.R. Vol. 593, Pg. 779 and the 6.5431 Ac. tract described in O.R. Vol. 570, Pg. 647, the following three (3) courses:

- 1) S 88 degrees 49' 22" E, passing a Gerstner pin found at 40.00 ft., going a total distance of 868.76 ft. to a Gerstner pin found;
- 2) S 88 degrees 36' 51" E passing a point in the centerline of Meldrim Rd. at 222.76 ft., going a distance of 227.63 ft. to a Groves pin found;
- 3) S 88 degrees 09' 55" E, a distance of 358.26 ft. to a Groves pin found on the NW corner of the SW ¼ of the NW ¼ of said Sec. 35 of Green Twp.;

Thence, with the north line of tract 3 of O.R. 394, Pg. 673, S 88 degrees 06' 49" E a distance of 873.88 ft. to a Groves pin found;

- Thence with the east line of said Tract 3 the following two (2) courses:
  - 1) S 0 degrees 37' 55" W a distance of 533.98 ft. to a <sup>1</sup>/<sub>2</sub>" iron pin previously set on the NW corner of the 1.8193 Ac. tract described in O.R. Vol. 458, Pg. 585;
  - S 1 degrees 42' 33" W a distance of 374.64 ft. to a 5/8" iron pin previously set on the SW corner of said 1.8193 Ac. tract and being on the north line of Lot No. 457 of said "Dicken's Allotment";

Thence with said north lot line and with the City of Logan Corporation line, S 88 degrees 55' 41" E a distance of 97.78 ft. to an iron pin set on the northerly right-of-way line of Ohio Ave., said pin being referenced by a 5/8" iron pin previously set which bears S 88 degrees 55' 41" E a distance of 7.72 ft.;

Thence with said Ohio Ave. right-of-way, S 55 degrees 41' 55" W, passing a point on the SW corner of Lot 457 at 168.18 ft., a point on the SW corner of Lot 456 at 210.84 ft., going a total distance of 253.50 ft. to an iron pin set on the SW corner of Lot 455;

Thence, with the west line of said Lot 455, N 14 degrees 37' 45" W, passing a point on the NW corner of said lot at 122.96 ft., going a total distance of 131.46 ft. to an iron pin set in the center of a vacated 16.0 ft. alley, (City Ordinance No. 2-2006);

Thence, with the centerline of said vacated alley, N 55 degrees 41' 55" E a distance of 35.11 ft. to an iron pin set on the north line of "Dicken's Allotment";

Thence with said north line and along the City of Logan Corporation line, N 88 degrees 51' 54" W a distance of 763.06 ft. to a Sands-Decker pipe found on the east line of Sec. 12, Falls Twp.;

Thence, leaving said corporation line and continuing with the north line of Dicken's Allotment, N 88 degrees 54' 28" W a distance of 780.67 ft. to the place of beginning, containing 35.0036 acres in the City of Logan portion of Sec. 12 of Falls Twp., 18.4381 acres in Sec. 35 of Green Twp., and 0.4099 acre in Lots 455,456, and 457 of "Dicken's Allotment", making a total of 53.8516 acres, more or less, and being subject to the right-of-way of Meldrim Rd. and all valid easements.

Excepting from above description the following tract.

Being a part of the 33.97 Ac. tract described in Vol. 394, Pg. 673, Hocking County Official Records, situated in the NE ¼ of Sec. 12, Falls Twp., T-14N, R-17W, City of Logan, Hocking County, Ohio, and being more particularly described as follows:

Beginning, for reference, at a 5/8" iron pin found on the NE corner of Lot No. 242 of "Dicken's Allotment" (Plat Cab. 1 Pgs. 2B & 3A);

Thence, with the north line of said "Dicken's Allotment" and along the south line of 33.97 Ac. tract of which this survey is a part, S 88 degrees 54' 28" E a distance of 371.01 ft. to a point; Thence, leaving said boundary line N 1 degrees 05' 32" E a distance of 107.54 ft. to an iron

pin set, said pin being the principal place of beginning for the tract herein described;

Thence with new lines the following six (6) courses:

- 1) N 78 degrees 14' 59" W a distance of 198.31 ft. to an iron pin set;
- 2) N 45 degrees 40' 48" W, passing a point in the centerline of Meldrim Rd. at 13.26 ft., going a total distance of 81.19 ft. to an iron pin set;
- 3) N 18 degrees 31' 39" E a distance of 212.35 ft. to an iron pin set;
- 4) N 68 degrees 27' 54" E, passing a point in the centerline of Meldrim Rd. at 80.45 ft., going a total distance of 100.61 ft. to an iron pin set;
- 5) S 68 degrees 08' 33" E a distance of 214.07 ft. to iron pin set;
- 6) S 22 degrees 48' 17" W a distance of 277.37 ft. to the principal place of beginning, containing 1.838 acres, more or less, and being subject to the right-of-way of Meldrim Rd. and all valid easements.

The above described tract, after exception, contains 52.0136 acres, more or less.

Cited bearings are based on the south line of Second Ave. in the City of Logan as running S 67 degrees 50' 20" E which makes the centerline of the C. & O. Railroad right-of-way run N 23 degrees 56' 48" E.

All iron pins described as being set are 5/8" X 30" with a 1 <sup>1</sup>/<sub>4</sub>" plastic I.D. cap stamped "M.P.B. S-6803".

All 5/8" iron pins described as being previously set are 5/8" X 30" with a 1 <sup>1</sup>/<sub>4</sub>" plastic I.D. cap stamped "M.P.B. S-6803".

All  $\frac{1}{2}$ " iron pins described as being previously set are  $\frac{1}{2}$ " X 30" with a 1" plastic I.D. cap stamped "M.P.B. S-6803".

All Gerstner iron pins described as being found are 5/8" with a 1 <sup>1</sup>/<sub>4</sub>" plastic I.D. cap stamped "L.P.G.-6344".

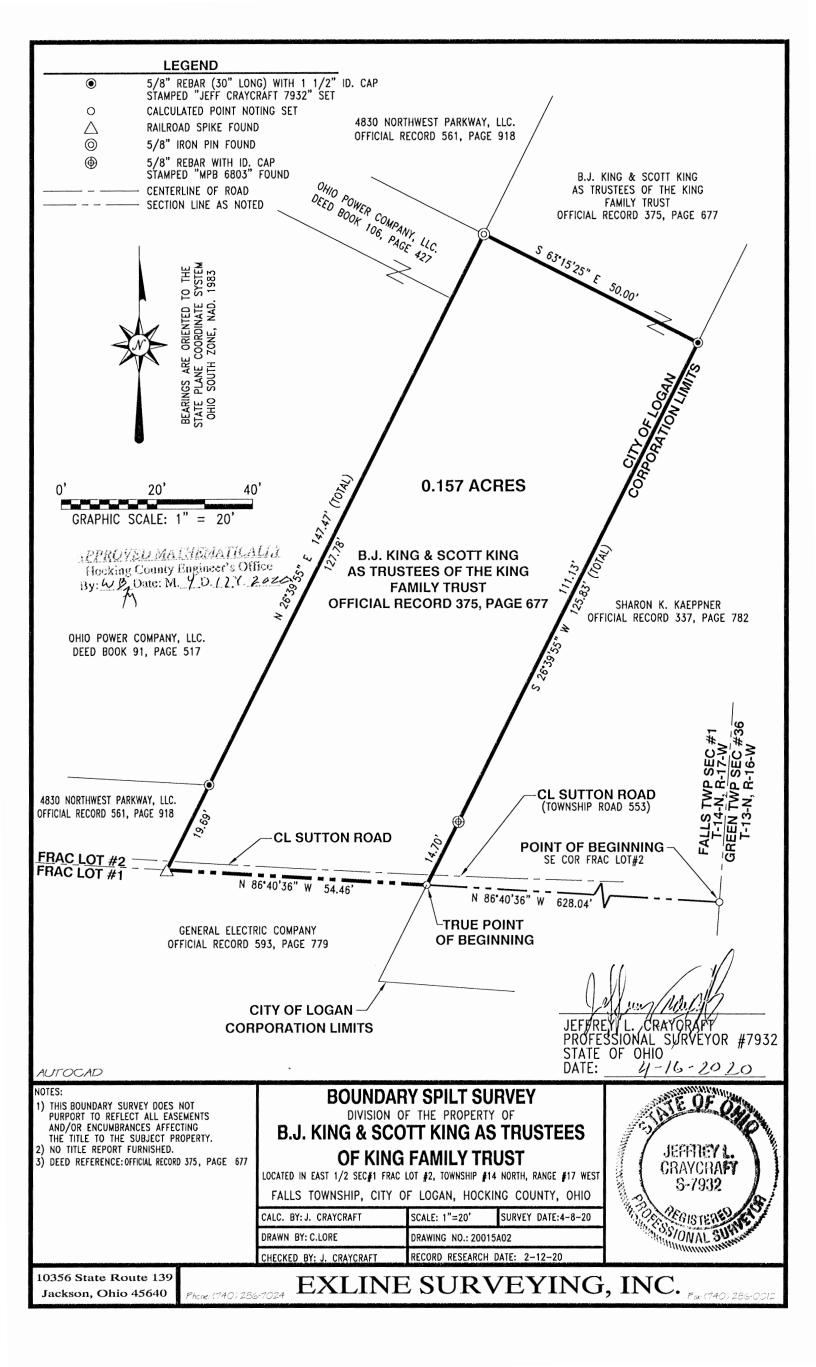
All Groves iron pins described as being found are 5/8" with a 1 <sup>1</sup>/<sub>4</sub>" plastic I.D. cap stamped "S-6547";

All Sands-Decker iron pipes described as being found are <sup>3</sup>/<sub>4</sub>" with a 1" plastic I.D. cap stamped "SDCPS/AM;

The above description is the result of an actual survey made by Michael P. Berry, Ohio Registered Surveyor No. 6803, from June 26 to Sept. 16, 2019.

APPROVED MATHEMATICALLY Hecking County Buginser's Office By: CW Date: M. 16, D. 16, Y. 2019

C100-16-19 #6803 Michael P. Berry



### DESCRIPTION OF 0.157 ACRES A DIVISION OF THE PROPERTY OF B.J. KING AND SCOTT KING AS TRUSTEES OF THE KING FAMILY TRUST

The following described parcel situated in Township of Falls City of Logan, County of Hocking, State of Ohio and being more accurately described as follows;

Being in Fractional Lot #2 of the East ½ Section #1, Township #14 North, Range #17 West, and being part of the B.J. King and Scott King as Trustees of the King Family Trust as recorded in official record 375 at page 677. Beginning at a point marking the southeast corner of Fractional Lot #2 and being in the easterly line of Falls Township, thence leaving the East line of said Falls Township and along the south line of Fractional Lot #2, North 86°40'36" West, a distance of 628.04 feet to a point marking the southeasterly corner of the Sharon K. Kaeppner parcel as recorded in official record 337 at page 782 and being the **TRUE POINT OF BEGINNING** for the herein described parcel;

Thence continuing along the south line of Fractional Lot #2, North 86°40'36" West, a distance of 54.46 feet to a rail road spike found marking the southeast corner of 4830 Northwest Parkway, LLC. parcel as recorded in official record 561 at page 918;

Thence leaving the south line of Fractional Lot #2 and along the east line of the said 4830 Northwest Parkway, LLC. and the east line of Ohio Power Company, LLC. parcel as recorded in deed book 91 at page 517 and deed book 106 at page 427, North 26°39'55" East, passing a 5/8" rebar (30" long)with id. cap set marking the southeasterly corner of said Ohio Power Company, LLC. parcel at a distance of 19.69 feet, a total distance of 147.47 feet to a 5/8" iron pin found marking the northeast corner of the said Ohio Power Company, LLC. parcels and a southeasterly corner of the said 4830 Northwest Parkway, LLC. parcel as recorded in official record 561 at page 918;

Thence through the tract of which this description is a part with a new division line, South  $63^{\circ}15'25''$  East, a distance of 50.00 feet to a 5/8" rebar (30" long) with id. cap set on the west line of the said Sharon K. Kaeppner parcel;

Thence along the said west line of the Sharon K. Kaeppner parcel, South 26°39'55" West, passing a 5/8" rebar with id. cap stamped "MPB 6803" found at a distance of 111.13 feet, a total distance of 125.83 feet to the true point of beginning,

#### Containing 0.157 total acres.

Being more particularly described and delineated on a 8½" x 14" plat (drawing #20015A02) attached hereto and made a part hereof. This description is valid only if the plat is attached and recorded with the description as a complete document in its original form and not retyped or altered in anyway.

Subject to all easements and/or encumbrances.

All 5/8" rebar (30" long) with 1 <sup>1</sup>/<sub>2</sub>" id. cap set are stamped "Jeff Craycraft 7932."

Bearings are oriented to the U.S. State Plane Coordinate System, Ohio South Zone, NAD 1983.

The above description was prepared from an actual field survey completed in April of 2020 by Jeffrey L. Craycraft, Ohio Professional Surveyor #7932.

AF PROYED MATHEMATICALLA Hocking County Engineer's Office By. W. & Date: M. Y.D. 17. Y 2020

Jeffrey/L. ravcraft

Professional Surveyor/#7932 State of Ohio 4-16-2020 Date:

#### ORDINANCE NO. <u>5</u>, 2022 CITY OF LOGAN, OHIO

### AN ORDINANCE AMENDING THE OFFICIAL ZONING MAP BY CHANGING THE ZONING FROM AN R-3 MULTI-FAMILY RESIDENTIAL DISTRICT TO AN M-2 GENERAL MANUFACTURING DISTRICT FOR A PARCEL OF LAND CONTAINING 18.5222 ACRES, MORE OR LESS.

WHEREAS, after publishing notice and having a public hearing pursuant to sections 157.062 and 157.063 of the Codified Ordinances the Planning Commission has recommended that the zoning map be amended to change the zoning from an R-3 Multi-Family Residential District to an M-2 General Manufacturing District for the property described as follows:

Situated in the NE ¼ of Section 12, Falls Twp., T-14N, R-17W, City of Logan, Hocking County, Ohio, and being more particularly described as follows:

See Exhibit "A" (legal) and plat map attached hereto and incorporated as if fully set forth herein.

WHEREAS, Council has held a public hearing pursuant to sections 157.067 and 157.068 of the Codified Ordinance;

NOW, THEREFORE, BE IT ORDAINED BY THE COUNCIL OF THE CITY OF LOGAN, STATE OF OHIO:

SECTION 1: That the Official Zoning Map of the City of Logan, Ohio be and hereby is amended to change the zoning from an R-3 Multi-Family Residential District to an M-2 General Manufacturing District for the property described in Exhibit A, incorporated herein as if fully set forth.

SECTION 2: That the Director of Services is directed to make the change on the original zoning map in Council Chambers and cause all subsequent copies thereof to reflect said zoning change.

SECTION 3: This Ordinance shall take effect and be in force from and after the earliest period allowed by law.

Date Passed Denise Whalen, President of Council Attest: Approved: Merrilee Carlson, Clerk Greg Fraumelter. Mayor

Date of Approval:

1-22-22

## APPROVED AS TO FORM:

Abigail M. Saving, Law Director

PUBLISH

BERE A SURT OF THE NEW OF SEC. 12, FALLS TOD, THAN, R-TW, CET OF LOCAL, i can boreaus are save on the service systems. or the 33.16% Ar. There DESCERED AN OR. W. GI, R. S.L. Sec. CO.  $\langle \chi /$ GENERAL CLECKINTY 588'49'22'E 0.2.593 2: 58636512 843.76 +40.00 This Is cap 165.63 5/0-W/14-20 CAD 5/3 W Smars 2 PC-636 sources- 202 - contract 55-K 52-W. 196.37 STEWARD STELLO SEAMETS SITICIA"W\_ 276.93 18.5222 Ac. = (PT OF DR. VOL CTG, PG. SAL) SEALE 1 1 = 100' asing wate = \*Filed Hocking County Auditor's Office (As words) 3 - JEans Cast (mb) 2-23-22 FN (as rooms) For Information Purposes Only 572'33 AT W )= 78' x >> 2024 Not A Complete Survey. 396.48 Proves) willight STORE TO CAS Edit course 563° 13 38 W 5-603 100.44 JONNY COMPA 372.0V 32.W SAS IS ABW Kde. 32: K1. 69 福记出421 EEREN 516:59:25W 97.45 3/2- W/1 JD CAD 50005 3000 /AN . 529'05 33'W ル 35.58 NE COR. LOT 242. earn verse not accreten the P.O.B. 494 KL Decontrais Aller. 0 15,2021 LEO SLOOM Lag-521.78 -3.22 - OSCIERS ALLOR 5.603

#### **DESCRIPTION OF 18.5222 ACRE ZONING TRACT**

Being a part of the tract of and transferred to Stimmel Construction, LLC in Vol. 676, Pg. 546, Hocking County Official Records, situated in the NE ¼ of Section 12, Falls Twp., T-14N, R-17W, City of Logan, Hocking County, Ohio, and being more particularly described as follows:

Beginning at the intersection of the north line of "Dicken's Allotment" with the centerline of Old Town Creek, said point being referenced by a 5/8" iron pin found on the NE corner of Lot No. 242 said "Dicken's Allotment" which bears S 88 degrees 54' 00" E a distance of 537.99 ft.;

Thence, with said south line of "Dicken's Allotment", N 88 degrees 54' 00" W, passing a <sup>3</sup>/<sub>4</sub>" iron pipe with a 1" plastic I.D. cap stamped "SDCPS/AM" found at 494.66 ft., going a total distance of 521.78 ft. to a point in the centerline of the C. & O. Railroad right-of-way;

Thence, with said railroad centerline, N 23 degrees 56' 48" E a distance of 1005.97 ft. to a point;

Thence with the north boundary of the tract of which this survey is a part the following two (2) courses:

- 1) S 88 degrees 49' 22" E, passing a Gerstner pin found at 40.00 ft., going a total distance of 868.76 ft. to a Gerstner pin found;
- 2) S 88 degrees 36' 51" E a distance of 165.63 ft. to a point in the center of Old Town Creek;

Thence with the meanderings of the centerline of said creek the following eight (8) courses:

- 1) S 15 degrees 16' 52" W a distance of 196.37 ft. to a point;
- 2) S 17 degrees 16' 14" W a distance of 276.93 ft. to a point;
- 3) S 72 degrees 33' 47" W a distance of 396.48 ft. to a point;
- 4) S 63 degrees 13' 18" W a distance of 100.44 ft. to a point;
- 5) S 72 degrees 01' 32" W a distance of 166.32 ft. to a point;
- 6) S 45 degrees 15' 48" W a distance of 161.69 ft. to a point;
- 7) S 16 degrees 59' 25" W a distance of 97.65 ft. to a point;

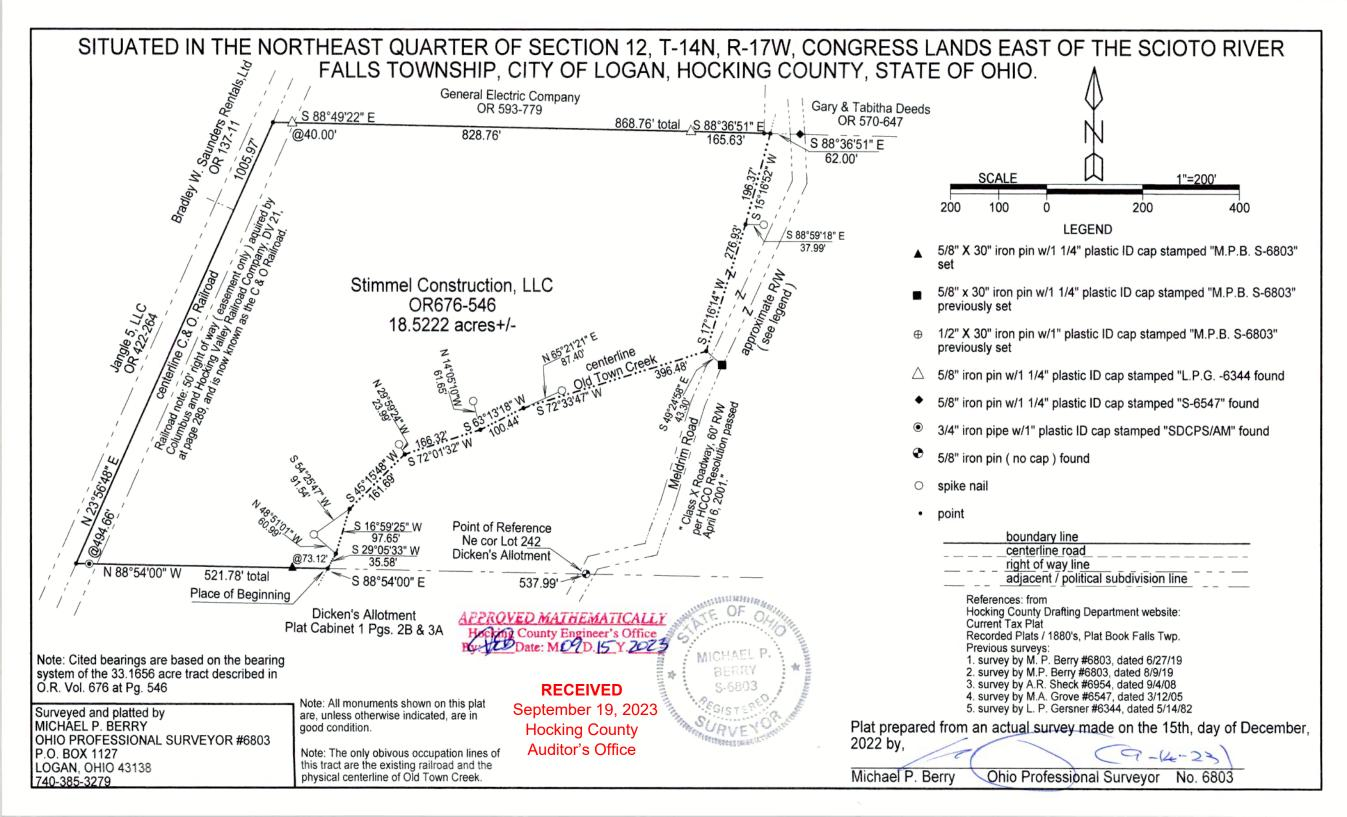
8) S 29 degrees 05' 33" W a distance of 35.58 ft. to the Place of Beginning, containing 18.5222 acres, more or less, and being subject to all valid easements.

Cited bearings are based on the bearing system of the 33.1656 Ac. tract described in O.R. Vol. 676, Pg. 546.

All Gerstner pins described as being found are 5/8" with a 1 ¼" plastic I.D. cap stamped "LPG-6344".

The above description is the result of an actual survey made by Michael P. Berry, Ohio Registered Surveyor No. 6803, on Dec. 15, 2021.

1-3.221 Michael P. Berry 1:16:168:1580/5e #6803



#### **DESCRIPTION OF 18.5222 ACRE STIMMEL AND MELDRIM TRACT**

Being a part of the 52.0136 acre tract of and transferred to Stimmel Construction, LLC in Vol. 676, Pg. 546, Hocking County Official Records, situated in the NE 1/4 of Section 12, Falls Twp., T-14N, R-17W, City of Logan, Hocking County, Ohio, and being more particularly described as follows:

Beginning at the intersection of the north line of "Dicken's Allotment" with the centerline of Old Town Creek, said point being referenced by a 5/8" iron pin found on the NE corner of Lot No. 242 said "Dicken's Allotment" which bears S 88 degrees 54' 00" E a distance of 537.99 ft.;

Thence, with said south line of "Dicken's Allotment", N 88 degrees 54' 00" W, passing an iron pin set at 73.12 ft. and passing a 3/4" iron pipe with a 1" plastic I.D. cap stamped "SDCPS/AM" found at 494.66 ft., going a total distance of 521.78 ft. to a point in the centerline of the C. & O. Railroad right-of-way, as described in Deed Vol. 21, Pg. 289;

Thence, with said railroad centerline, N 23 degrees 56' 48" E a distance of 1005.97 ft. to a point;

Thence, with south line of the 18.236 acre tract conveyed to General Electric Company in O.R Vol 593, Pg. 779, and the 6.5431 acre tract conveyed to Gary & Tabitha Deeds described in O.R. Vol. 570, Pg. 647, the following two (2) courses;

- 1) S 88 degrees 49' 22" E, passing a Gerstner pin found at 40.00 ft., going a total distance of 868.76 ft. to a Gerstner pin found;
- S 88 degrees 36' 51" E a distance of 165.63 ft. to a point in the center of Old Town Creek, said point being referenced by a 5/8" iron pin found with 1 ¼" I.D, cap stamped "S-6547", which bears S 88 degrees 36' 51" E a distance of 62.00 ft.;

Thence with the meanderings of the centerline of said creek the following eight (8) courses:

- 1) S 15 degrees 16' 52" W a distance of 196.37 ft. to a point from which a spike nail set bears S 88 degrees 59' 18" E as distance of 37.99 ft.;
- 2) S 17 degrees 16' 14" W a distance of 276.93 ft. to a point from which an iron previously set bears S 49 degrees 24' 58" E a distance of 43.30 ft.;
- 3) S 72 degrees 33' 47" W a distance of 396.48 ft. to a point from which a spike nail set bears 65 degrees 21' 21" E a distance of 87.40 ft.;
- 4) S 63 degrees 13' 18" W a distance of 100.44 ft. to a point from which a spike nail set bears N 14 degrees 05' 10" W a distance of 61.65 ft.;
- 5) S 72 degrees 01' 32" W a distance of 166.32 ft. to a point from which a spike nail set bears N 29 degrees 59' 24" W a distance of 23.99 ft.;
- 6) S 45 degrees 15' 48" W a distance of 161.69 ft. to a point from which a spike nail set bears S 54 degrees 25' 47" W a distance of 91.54 ft.;
- 7) S 16 degrees 59' 25" W a distance of 97.65 ft. to a point from which a spike nail set bears N 48 degrees 51' 01" W a distance of 60.99 ft.;
- 8) S 29 degrees 05' 33" W a distance of 35.58 ft. to the Place of Beginning, containing 18.5222 acres, more or less, and being subject to all valid easements.

Cited bearings are based on the bearing system of the 33.1656 Ac. tract described in O.R. Vol. 676, Pg. 546.

All iron pins described as being set are 5/8" X 30" with a 1 1/4" plastic I.D. cap stamped "M.P.B. S-6803".

All Gerstner pins described as being found are 5/8" with a 1 1/4" plastic I.D. cap stamped "LPG-6344".

The above description is the result of an actual survey made by Michael P. Berry, Ohio Registered Surveyor No. 6803, on Dec. 15, 2021.

RECEIVED September 19, 2023 Hocking County Auditor's Office



9-14-23 #6803 Michael P. Berry

County Engine Date: MOD.