MARION 27 20 Easement NEPT.

#### MICHAEL BERRY & ASSOCIATES

Professional Land Surveyor P.O.Box 71 - E. Hunter St. 385-3279 or (Res. 385-2500) LOGAN, OHIO 43138

SAT SHOWERLE CONTRACTOR OF 200 FT. WEDE EASEMENT ACKNES 3. AB A. YEACT (VOL. 216, PG. LAG), SITUATED IN THE NEX OF SEC. 27, MARTON TWP., T-154, R-MW, HOWENGS CO., ONID

SE col. 2.1129 Ac. 5. US, SCREBHER Va. 218,56.859 512'13'21"W 10.32 è ecres なけるのとなる M. E.P. CULSTILLER VOL. 216, 56,699 Approved - Mathematically Hocking County Engineer's office /#Date\_12-8-92 SLAT PREPARED FROM SLAVEY MADERILLATE OF OX

APRIL 17, 1990, 134:

MICHAEL P.

BERRY

S.6803

MEGISTERED

SUBJEVER AND GEOS onso registered subjeyee hid. 6803

(ECALE 1"= 100")

#### DESCRIPTION OF PROPOSED 20.0 FT, WIDE INGRESS & EGRESS EASEMENT

Being a 20.0 ft, wide easement for the purpose of ingress & egress across part of a 3.84 acre tract described in Vol. 216, Pg. 699, Hocking Co. Deed Records, and situated in the NE% of Sec. 27, Marion Twp., T-15N, R-17W, Hocking Co., Ohio. The centerline of said easement is described as follows:

Beginning at a point in the center of St. Rt. 664, said point being referenced by the SE corner of the 2.1129 acre tract described in Vol. 218, Pg. 859, which bears N  $14^{\circ}$  13' 41'' E a distance of 10.32 ft.;

Thence, with a line parallel to and 10.0 ft. southerly of the north line of the previously cited 3.84 acre tract, West a distance of 407.06 ft. to a point of termination on the west line of said 3.84 acre tract.

The above description is the result of an actual survey made by Michael P. Berry, Ohio Registered Surveyor No. 6803, on April 17, 1990.

Approved - Mathematically
Hocking County Engineer's office
By Afficiate 12-8-92

Michael P. Berry

#6803

DEILE A SURT OF THE NEW OF THE NWY OF 0/20

SIE. 27 MARION TWP., THISN, RHTW, HOCKING CO., 589° 44 31 E - 3622 60.00 MOVED COULD PREATURE ARE PARTS ON THE BEARDING STATES OF THE Q. 6768 Ac. HEACT DECENTED IN VOL. 215, 82 AM. 25/15/15/15 COLMIY THAX PLATS astoria of piecoba DELLE CAS WOLED) 5. ES. SCRIBUEL 0.8. VOL.9, 96,930 3 } 53°09 52 E 78,119 576, 10 J. 575 12.845 ACRES ST. 0= 05. VOL.9, PE. 930) M. & P. Cussing 5年,377元 () 10 0 = 20,000, 2000 be-(Co) of TO CVE Approved - Mathematically Hocking County Engineer's Office ●= 5/81×30 エンン いか(できいくだけ) 97 tuss DATE 2-28-00 MAS CEIN = xxxx Px (cts.)

SH CF OF YE WE'M OF WE OF SEC. 27. 

1580, 3-1, 51, M

R. EM. DOUDEN 09.103,96.690

PLAT PREPARED FROM SUBJETY MARE 304 75, 2000, 137: Out of the control of BERRY S-6603

#### DESCRIPTION OF SURVEY FOR MR. STEVE SCRIBNER

Being a part of the tract of land last transferred in Vol. 9, Pg. 930, Hocking Co. Official Records, situated in the NE 1/4 of the NW 1/4 of Sec. 27, Marion Twp., T-15N, R-17W, Hocking Co., Ohio, and being more particularly described as follows:

Beginning, for reference, at a point on the SW corner of the NE 1/4 of the NW 1/4 of Sec. 27;

Thence, with the south line of said NE 1/4 of the NW 1/4, S 89 degrees 37' 21" E a distance of 245.42 ft. to a point, said point being the principal place of beginning for the tract herein described and being referenced by an iron pin set which bears S 0 degrees 28' 14" W a distance of 1.96 ft.;

Thence with new lines the following four (4) courses:

- 1) N 0 degrees 28' 14" E a distance of 710.20 ft. to an iron pin set;
- 2) N 77 degrees 24' 48" E a distance of 359.33 ft. to an iron pin set;
- 3) N 81 degrees 48' 22" E a distance of 545.20 ft. to an iron pin set;
- 4) N 0 degrees 23' 44" E, passing an iron pin set at 446.60 ft., going a total of 456.60 ft. to a point on the north line of Sec. 27;

Thence, with said north line and within the right-of-way of Twp. Rd. No. 412, S 89 degrees 44' 31" E a distance of 60.00 ft. to a point;

Thence, leaving said north section line and along the west lines of tracts described in O.R. Vol. 60, Pg. 90 and O.R. Vol. 6, Pg. 105, S 0 degrees 23' 44" W, passing iron pins found at 0.76 ft. and 271.74 ft., going a total distance of 617.96 ft. to an iron pin found;

Thence with the north and west boundaries of the 7.7512 acre tract described in O.R. Vol. 74, Pg. 64, the following six (6) courses:

- 1) S 3 degrees 09' 52" E a distance of 19.34 ft. to an iron pin previously set;
- 2) S 78 degrees 28' 37" W a distance of 58.28 ft. to an iron pin previously set,
- 3) S 69 degrees 56' 03" W a distance of 55.50 ft. to an iron pin previously set;
- 4) S 62 degrees 16' 29" W a distance of 197.07 ft. to an iron pin previously set;
- 5) S 71 degrees 31' 54" W a distance of 117.44 ft. to an iron pin previously set;
- 6) S 3 degrees 20' 27" E, passing an iron pin previously set at 492.36 ft., going a total distance of 530.48 ft. to a point on the south line of the NE 1/4 of the NW 1/4;

Thence, with said south line, N 89 degrees 37' 21" W a distance of 591.98 ft. to the principal place of beginning, containing 12.845 acres, more or less, and being subject to the right-of-way of Twp. Rd. No. 412 and all valid easements.

Cited bearings are based on the bearing system of the 9.6768 Ac. tract described in Vol. 215, Pg. 444.

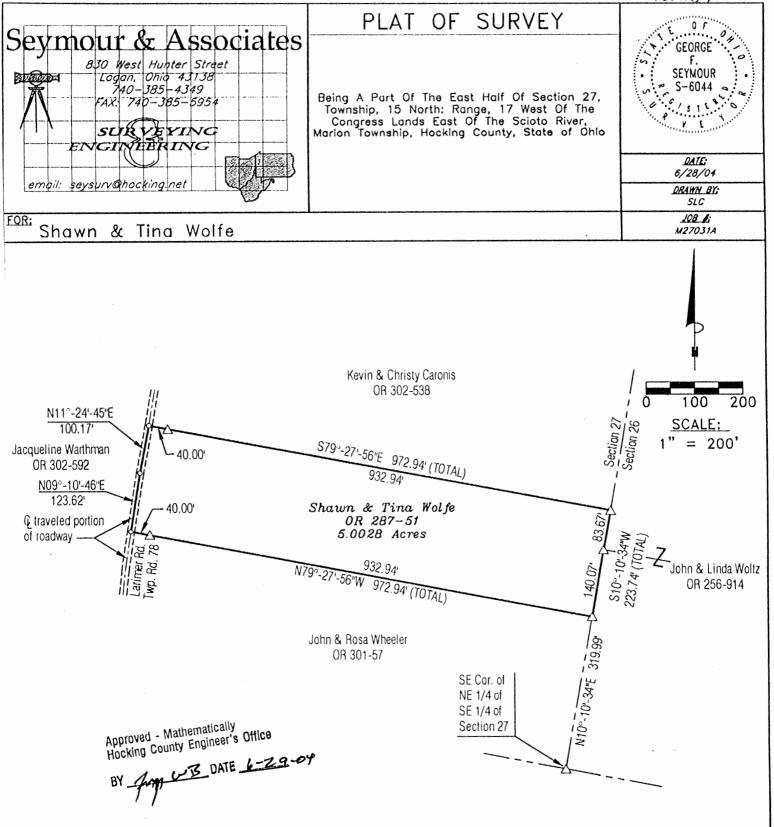
All iron pins described as being set or previously set are 5/8" X 30" with an attached plastic identification cap.

The above description is the result of an actual survey made by Michael P. Berry, Ohio Registered Surveyor No. 6803, on July 25, 2000.

Sproved - Mathematically Hocking County Engineer's Office

Michael P. Berry

#6803



#### **REFERENCES:**

County tax maps Deeds as noted Previous surveys

### BASIS OF BEARINGS:

Bearings derived from monumentation found on the East line of Section 27 as bearing South 10 degrees 10 minutes 34 seconds West and are for the determination of angles only.

Segmon

## LEGEND

- Point
- 5/8" x 30" iron pin with 1-1/4" plastic ID cap stamped SEYMOUR & ASSOC.
- $\Delta$  5/8" iron pin with 1-1/4" plastic ID cap stamped SEYMOUR & ASSOC. found

I HEREBY CERTIFY THAT THIS PLAT WAS PREPARED FROM AN ACTUAL FIELD SURVEY OF THE PREMISES IN MARCH OF 2004 AND FROM EXISTING PUBLIC RECORDS AND THAT SAID PLAT CORRECTLY SHOWS THE LIMITS OF THE PARCEL TO BE CONVEYED.

THIS CERTIFICATION WAS MADE BY ME ON THIS 29 DAY OF JUNE

GEORGE F. SEYMOUR OHIO PROFESSIONAL SURVEYOR NO. 6044

©2004 SEYMOUR & ASSOCIATES

# EXHIBIT "A" 5.0028 ACRE TRACT

Being a part of the tract of land that is now or formerly in the name of Shawn and Tina Wolfe, as recorded in Official Record 287 at page 51, Hocking County Recorder's Office, said tract being part of the East half of Section 27, T15N, R17W, Marion Township, Hocking County, State of Ohio, and being more particularly described as follows:

Beginning for reference at a 5/8" iron pin with a 1 1/4" plastic identification cap stamped "Seymour & Associates" found on the Southeast corner of the Northeast quarter of the Southeast quarter of Section 27;

Thence along the Grantor's East line, and the East line of Section 27, North 10 degrees 10 minutes 34 seconds East a distance of 319.99 feet to a 5/8" iron pin with a 1 1/4" plastic identification cap stamped "Seymour & Associates" found for the principle place of beginning of the tract herein described;

Thence leaving the East line of Section 27, North 79 degrees 27 minutes 56 seconds West, passing through a 5/8" iron pin with a 1 1/4" plastic identification cap stamped "Seymour & Associates" found at 932.94 feet, going a total distance of 972.94 feet to a point in the center of the traveled portion of Larimer Road (Township Road 78);

Thence along the center of the traveled portion of said road, the following two courses:

- 1. North 09 degrees 10 minutes 46 seconds East a distance of 123.62 feet to a point, and;
- 2. North 11 degrees 24 minutes 45 seconds East a distance of 100.17 feet to a point;

Thence leaving the center of the traveled portion of said road, South 79 degrees 27 minutes 56 seconds East, passing through a 5/8" iron pin with a 1 1/4" plastic identification cap stamped "Seymour & Associates" found at 40.00 feet, going a total distance of 972.94 feet to a 5/8" iron pin with a 1 1/4" plastic identification cap stamped "Seymour & Associates" found on the East line of Section 27;

Thence along the East line of Section 27, South 10 degrees 10 minutes 34 seconds West, passing through a 5/8" iron pin with a 1 1/4" plastic identification cap stamped "Seymour & Associates" found at 83.67 feet, going a total distance of 223.74 feet to the principle place of beginning containing 5.0028 acres, more or less, and subject to the right-of-way of Larimer Road (Township Road 78) and all easements of record.

The bearings used in the above described tract were based on monumentation found on the East line of Section 27 as bearing, South 10 degrees 10 minutes 34 seconds West and are for the determination of angles only.

The above described tract was surveyed by George F. Seymour, Ohio Professional Surveyor No. 6044, in March of 2004.

Approved - Mathematically Hocking County Engineer's Office

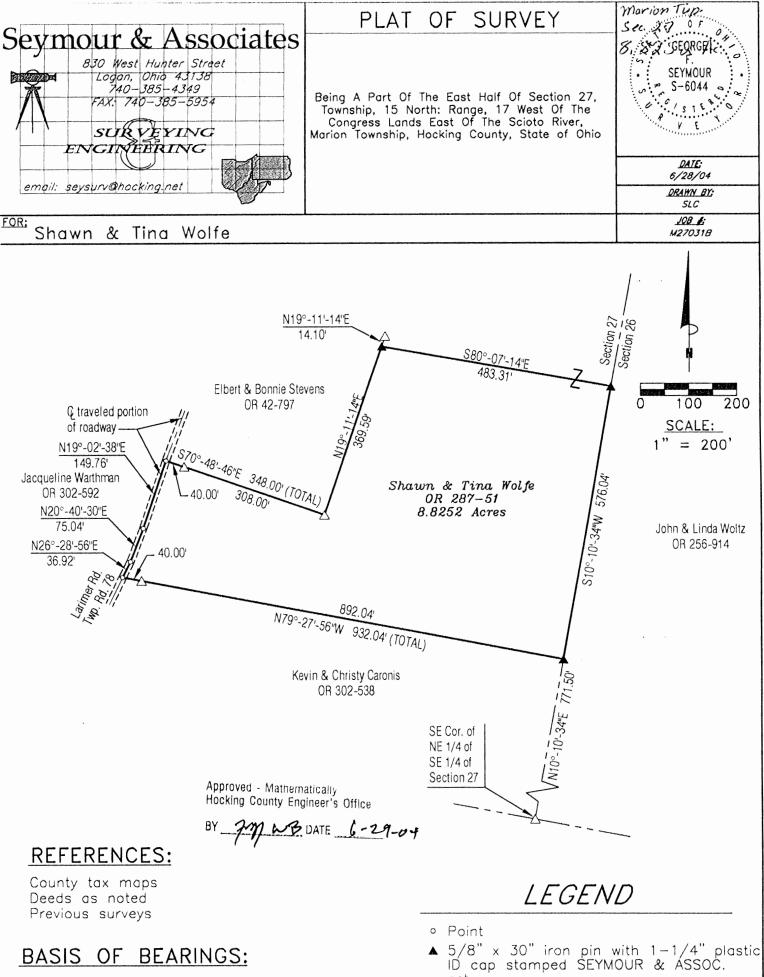
BY 77 WB DATE 6-29-0

George F. Seymour, P.S. 6044

SEYMOUR S-6044

Date

Seymour & Associa



Bearings derived from monumentation found on the East line of Section 27 as bearing South 10 degrees 10 minutes 34 seconds West and are for the determination of angles only.

moun

- set
- $\Delta$  5/8" iron pin with 1-1/4" plastic ID cap stamped SEYMOUR & ASSOC.

I HEREBY CERTIFY THAT THIS PLAT WAS PREPARED FROM AN ACTUAL FIELD SURVEY OF THE PREMISES IN MARCH OF 2004 AND FROM EXISTING PUBLIC RECORDS AND THAT CARE OF 2004 AND FROM EXISTING PUBLIC RECORDS AND THAT SAID PLAT CORRECTLY SHOWS THE LIMITS OF THE PARCEL TO BE CONVEYED.

THIS CERTIFICATION WAS MADE BY ME ON THIS 29 DAY OF JUNE

GEORGE F. SEYMOUR

OHIO PROFESSIONAL SURVEYOR NO. 6044

©2004 SEYMOUR & ASSOCIATES

#### EXHIBIT "A" 8.8252 ACRE TRACT

Being a part of the tract of land that is now or formerly in the name of Shawn and Tina Wolfe, as recorded in Official Record 287 at page 51, Hocking County Recorder's Office, said tract being part of the East half of Section 27, T15N, R17W, Marion Township, Hocking County, State of Ohio, and being more particularly described as follows:

Beginning at a 5/8" X 30" iron pin with a 1 1/4" plastic identification cap stamped "Seymour & Associates" set on the East line of Section 27, from which a 5/8" iron pin with a 1 1/4" plastic identification cap stamped "Seymour & Associates" found on the Southeast corner of the Northeast quarter of the Southeast quarter of Section 27 bears, South 10 degrees 10 minutes 34 seconds West a distance of 771.50 feet;

Thence leaving the East line of Section 27, North 79 degrees 27 minutes 56 seconds West, passing through a 5/8" iron pin with a 1 1/4" plastic identification cap stamped "Seymour & Associates" found at 892.04 feet, going a total distance of 932.04 feet to a point in the center of the traveled portion of Larimer Road (Township Road 78);

Thence along the center of the traveled portion of said road, the following three courses:

- 1. North 26 degrees 28 minutes 56 seconds East a distance of 36.92 feet to a point;
- 2. North 20 degrees 40 minutes 30 seconds East a distance of 75.04 feet to a point, and;
- 3. North 19 degrees 02 minutes 38 seconds East a distance of 149.76 feet to a point;

Thence leaving the center of the traveled portion of said road, South 70 degrees 48 minutes 46 seconds East, passing through a 5/8" iron pin with a 1 1/4" plastic identification cap stamped "Seymour & Associates" found at 40.00 feet, going a total distance of 348.00 feet to a 5/8" iron pin with a 1 1/4" plastic identification cap stamped "Seymour & Associates" found;

Thence North 19 degrees 11 minutes 14 seconds East a distance of 369.59 feet to a 5/8" X 30" iron pin with a 1 1/4" plastic identification cap stamped "Seymour & Associates" set, from which a 5/8" iron pin with a 1 1/4" plastic identification cap stamped "Seymour & Associates" found bears, North 19 degrees 11 minutes 14 seconds East a distance of 14.10 feet;

Thence South 80 degrees 07 minutes 14 seconds East a distance of 483.31 feet to a 5/8" X 30" iron pin with a 1 1/4" plastic identification cap stamped "Seymour & Associates" set on the East line of Section 27;

Thence along the East line of Section 27, South 10 degrees 10 minutes 34 seconds West a distance of 576.04 feet to the point of beginning containing 8.8252 acres, more or less, and subject to the right-of-way of Larimer Road (Township Road 78) and all easements of record.

The bearings used in the above described tract were based on monumentation found on the East line of Section 27 as bearing, South 10 degrees 10 minutes 34 seconds West and are for the determination of angles only.

The above described tract was surveyed by George F. Seymour, Ohio Professional Surveyor No. 6044, in March of 2004.

George F. Seymour, P.S. 6044

Approved - Mathematically Hocking County Engineer's Office

Jun 29 04 Date

Seymour & Asso 830 W. Hunter St. Logan, Ohio 43138

BETHE A PART OF THE NE/A OF THE SE/A OF SEC. 27, MARION TUD, THISH R-ITW, ACKING CO., OHTO NOTE: CITYOD DEAR DICO ARE BADED ON THE DORENCE SHATEN OF THE 1.3382 AC, YEART DESCESSED SU O.R. VOL. IN. PG. 312. REFERENCES: COUNTY THE PLATS SURLEYS OF RESORD DEEDS (AS NOTED) REF. AUSTON VOL. 201, 86, 102 384° 50' 58" E 565.77 N 18. 33. JC12°53'26'W -75.32 1.8738 Ac (St. 0= vol. 201, Rs. 102) N. 65, 81, 87 515°26'06'E 82.62' 3:01:25,181 SAKE (574) 150.71 23.92 pt. son ac) JC85° 26'02"W> (SCALE 1)=100) 561.25. SW COR. OF THE NEW 0 = 18 x20 200 Par(Cs) CING BERRY SISZE OF E OF THE SEL OF SEC. 27 W = 000 12.28 Et. From WE.) T-15W, R-17W [ = STONE MONUMENT (F) ipproved - Mathematically Hocking County Engineer's Office ブルコミシャ・ノ人 VOL. 216,95.911 0.Q.A. R. BA できてのできるいできまして SUBDIVISION REGULATIONS WAIVED APPROVED PENDING HEALTH DEPT. APPROVAL MANE MAY 2, 2000, BY: LOGAN-HOCKING COUNTY DATE 5-22-00 HEALTH DEPT

5-23-00 KRM

#### DESCRIPTION OF SURVEY FOR MR. RICHARD HUSTON

Being a part of the tract of land last transferred in Vol. 201, Pg. 102, Hocking Co. Deed Records, situated in the NE 1/4 of the SE 1/4 of Sec. 27, Marion Twp., T-15N, R-17W, Hocking Co., Ohio, and being more particularly described as follows:

Beginning, for reference, at a stone monument found on the SW corner of said NE 1/4 of the SE 1/4;

Thence, with the south line of said quarter-quarter section, S 85 degrees 26' 02" E a distance of 551.41 ft. to a point in the center of Twp. Rd. No. 78, said point being the principal place of beginning for the tract herein described and being referenced by an iron pin set which bears N 81 degrees 25' 10" E a distance of 23.92 ft.;

Thence with the center of Twp. Rd. 78 the following two (2) courses:

- 1) N 19 degrees 18' 59" W a distance of 82.62 ft. to a point;
- 2) N 12 degrees 53' 26" W a distance of 75.32 ft. to a point;

Thence, leaving Twp. Rd. 78 and with new lines the following two (2) courses:

- 1) S 84 degrees 50' 58" E, passing an iron pin set at 18.33 ft., going a total distance of 565.77 ft. to an iron pin set;
- 2) S 15 degrees 26' 06" E a distance of 150.71 ft. to a point on the south line of the NE 1/4 of the SE 1/4, said point being referenced by an iron pin set which bears S 15 degrees 26' 06" E a distance of 12.28 ft.;

Thence, with said south line, N 85 degrees 26' 02" W a distance of 561.25 ft. to the principal place of beginning, containing 1.8738 acres, more or less, and being subject to the right-of-way of Twp. Rd. No. 78 and all valid easements.

Cited bearings are based on the bearing system of the 1.3382 Ac. tract described in O.R. Vol. 140, Pg. 342.

All iron pins described as being set are 5/8" X 30" with an attached plastic identification cap.

The above description is the result of an actual survey made by Michael P. Berry, Ohio Registered Surveyor No. 6803, on May 2, 2000.

**#6803** 

Michael P. Berry

Approved - Mathematically Hocking County Engineer's Office

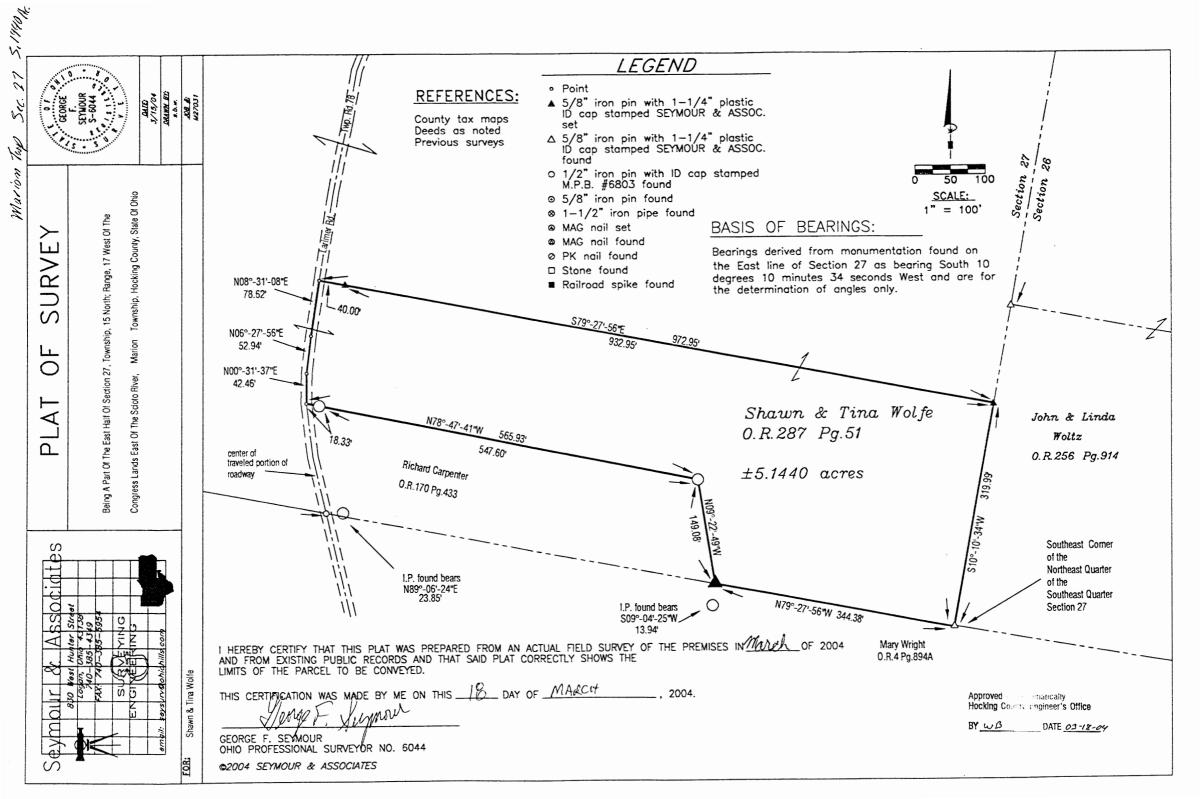
SUBDIVISION REGULATIONS WAIVED PENDING HEALTH DEPT. APPROVAL

DATE 5-22-00

BY 1 DATE 5-2200

APPROVED LOGAN-HOCKING COUNTY HEALTH DEPT

Date 5:23-00 KRM



## EXHIBIT "A" 5.1440 ACRE TRACT

Being a part of the tract of land that is now or formerly in the name of Shawn and Tina Wolfe, as recorded in Official Record 287 at page 51, Hocking County Recorder's Office, said tract being part of the East half of Section 27, T15N, R17W, Marion Township, Hocking County, State of Ohio, and being more particularly described as follows:

Beginning at a 5/8" iron pin with a 1 1/4" plastic identification cap stamped "Seymour & Associates" found on the Southeast corner of the Northeast quarter of the Southeast quarter of Section 27;

Thence along the Grantor's South line, North 79 degrees 27 minutes 56 seconds West a distance of 344.38 feet to a 5/8" X 30" iron pin with a 1 1/4" plastic identification cap stamped "Seymour & Associates" set, from which a 1/2" iron pin with a plastic identification cap stamped "MPB-6803" found bears, South 09 degrees 04 minutes 25 seconds West a distance of 13.94 feet;

Thence North 09 degrees 22 minutes 59 seconds West a distance of 149.08 feet to a 1/2" iron pin with a plastic identification cap stamped "MPB-6803" found;

Thence North 78 degrees 47 minutes 41 seconds West, passing through a 1/2" iron pin with a plastic identification cap stamped "MPB-6803" found at 547.60 feet, going a total distance of 565.93 feet to a point in the center of the traveled portion of Larimer Road (Township Road 78);

Thence along the center of the traveled portion of said road, the following three courses:

- 1. North 00 degrees 31 minutes 37 seconds East a distance of 42.46 feet to a point;
- 2. North 06 degrees 27 minutes 56 seconds East a distance of 52.94 feet to a point, and;
- 3. North 08 degrees 31 minutes 08 seconds East a distance of 78.62 feet to a point;

Thence leaving the center of the traveled portion of said road, South 79 degrees 27 minutes 56 seconds East, passing through a 5/8" X 30" iron pin with a 1 1/4" plastic identification cap stamped "Seymour & Associates" set at 40.00 feet, going a total distance of 972.95 feet to a 5/8" X 30" iron pin with a 1 1/4" plastic identification cap stamped "Seymour & Associates" set on the Grantor's East line and the East line of Section 27;

Thence along the Grantor's East line, and the East line of Section 27, South 10 degrees 10 minutes 34 seconds West a distance of 319.99 feet to the point of beginning containing 5.1440 acres, more or less, and subject to the right-of-way of Larimer Road (Township Road 78);

The bearings used in the above described tract were based on monumentation found on the East line of Section 27 as bearing, South 10 degrees 10 minutes 34 seconds West and are for the determination of angles only.

The above described tract was surveyed by George F. Seymour, Ohio Professional Surveyor No. 6044, in March of 2004.

GEORGE F SEYMOUR S-6044 S-6044 S-6044 S-6044

Approved - Mathematically Hocking County Engineer's Office

BY WB

DATE CB-18-04

George F. Seymour, P.S. 6044

March 18 04 Date

Seymour & Associates 830 W. Hunter St. Logan, Ohio 43138 (740) 385—4349

Associates Str Ohio 43138 MYING S বীদহ G

FOR:

Rick Moore

## PLAT OF SURVEY

Being A Part Of The East Half Of Section 27, Township, 15 North; Range, 17 West Of The Congress Lands East Of The Scioto River, Marion Township, Hocking County, State Of Ohio



DATE DRAWN BY; S.B.W.

<u> 108 fi</u> 1127041

**BASIS OF BEARINGS:** LEGEND Bearings derived from monumentation found on Point the North line of the Southeast Quarter as bearing South 80 degrees 07 minutes 14 seconds East 5/8"X30"iron pin with 1-1/4" plastic ID cap stamped SEYMOUR & ASSOC. and are for the determination of angles only. set Southwest Corner  $\Delta$  5/8" iron pin with 1-1/4" plastic ID cap stamped SEYMOUR & ASSOC. Southeast Quarter found 1/2" iron pin with ID cap stamped M.P.B. #6803 Northeast Quarter Section 27 ○ 1" iron pin found○ 1-1/2" iron pipe found center of traveled portion] /// of roadway 100 SCALE: O PK nail found ☐ Stone found = 200 2 3/4" x 33 1/2" Berntsen #A2BR30 break-off monument with 3 1/4" Shawn & Tina Wolfe 0.R.287 Pg.51 aluminum cap stamped SEYMOUR & ASSOCIATES 6044 Found ±16.2597 acres Elbet & Bonnie Stevens S21°-15'-58'W O.R.42 Pg.797 110.81 S19°-02'-38"W 149.76 S20°-40'-30'W 75.04 \$26°-28'-56"W 100.02 George & Donna Meadows D.V.151 Pg.156 S26°-47'-01W 48.63 S17°-19'-43'W 39.19 S13°-16'-06"W S11°-24'-45'W 81.58 100.17 S09°-10'-46'W REFERENCES: 123.62 County tax maps Deeds as noted Previous surveys S08°-31'-08'W 78.62 \$06°-27'-56'W S00°-31'-37'W 52.94 42.46' S06°-50'-09'E 75.32 N79°-27'-56"W S13°-26'-22'E Richard Carpenter O.R.170 Pg. 133 81.98 40.00 551.41 Charles & Rebecca Helber O.R.10 Pg.121 Ned & Mona I.P. found bears

I HEREBY CERTIFY THAT THIS PLAT WAS PREPARED FROM AN ACTUAL FIELD SURVEY OF THE PREMISES IN MARCH OF 2004 AND FROM EXISTING PUBLIC RECORDS AND THAT SAID PLAT CORRECTLY SHOWS THE LIMITS OF THE PARCEL TO BE CONVEYED.

THIS CERTIFICATION WAS MADE BY ME ON THIS \_\_ B DAY OF \_\_\_\_\_\_\_

Approved - Mathematically Hocking County Engineer's Office

N89°-06'-24"E 23.85

> BY WB DATE 03-18-09

GEORGE F. SEYMOUR

OHIO PROFESSIONAL SURVEYOR NO. 6044

©2004 SEYMOUR & ASSOCIATES

#### EXHIBIT "A" **16.2597 ACRE TRACT**

Being a part of the tract of land that is now or formerly in the name of Shawn and Tina Wolfe, as recorded in Official Record 287 at page 51, Hocking County Recorder's Office, said tract being part of the East half of Section 27, T15N, R17W, Marion Township, Hocking County, State of Ohio, and being more particularly described as follows:

Beginning at a stone found and taken to be on the Southwest corner of the Southeast quarter of the Northeast quarter of Section 27, T15N, R17W;

Thence South 80 degrees 07 minutes 14 seconds East, passing through a 5/8" X 30" iron pin with a 1 1/4" plastic identification cap stamped "Seymour & Associates" set at 583.75 feet, going a total distance of 623.75 feet to a point in the center of the traveled portion of Larimer Road (Township Road 78);

Thence along the center of the traveled portion of said road, the following fifteen courses:

- 1. South 18 degrees 18 minutes 58 seconds West a distance of 202.00 feet to 60 Penny spike
- 2. South 21 degrees 15 minutes 58 seconds West a distance of 110.81 feet to a 60 Penny spike found:
- 3. South 19 degrees 02 minutes 38 seconds West a distance of 149.76 feet to a point;
- 4. South 20 degrees 40 minutes 30 seconds West a distance of 75.04 feet to a point;
- 5. South 26 degrees 28 minutes 56 seconds West a distance of 100.02 feet to a point;
- South 26 degrees 47 minutes 01 second West a distance of 48.63 feet to a point;
- 7. South 17 degrees 19 minutes 43 seconds West a distance of 39.19 feet to a point;
- South 13 degrees 16 minutes 06 seconds West a distance of 81.58 feet to a point;
- South 11 degrees 24 minutes 45 seconds West a distance of 100.17 feet to a point:
- 10. South 09 degrees 10 minutes 46 seconds West a distance of 123.62 feet to a point;
- 11. South 08 degrees 31 minutes 08 seconds West a distance of 78.62 feet to a point;
- 12. South 06 degrees 27 minutes 56 seconds West a distance of 52.94 feet to a point;
- 13. South 00 degrees 31 minutes 37 seconds West a distance of 42.46 feet to a point;
- 14. South 06 degrees 50 minutes 09 seconds East a distance of 75.32 feet to a point, and;
- 15. South 13 degrees 26 minutes 22 seconds East a distance of 81.98 feet to a point on what is taken to be the South line of the Northeast quarter of Section 27, from which a 1/2" iron pin with a plastic identification cap stamped "MPB-6803" found bears, North 89 degrees 06 minutes 24 seconds East a distance of 23.85 feet;

Thence leaving the center of the traveled portion of said road, along the Grantor's South line and along what is taken to be the South line of the Northeast quarter of Section 27, North 79 degrees 27 minutes 56 seconds West, passing through a 5/8" X 30" iron pin with a 1 1/4" plastic identification cap stamped "Seymour & Associates" set at 40.00 feet, going a total distance of 551.41 feet to a stone found on the Grantor's Southwest corner;

Thence along the Grantor's West line, North 10 degrees 05 minutes 11 seconds East a distance of 1,330.87 feet to the point of beginning containing 16.2597 acres, more or less, and subject to the right-of-way of Larimer Road (Township Road 78) and all easements of record.

The bearings used in the above described tract were based on monumentation found on the North line of the Southeast quarter as bearing, South 80 degrees 07 minutes 14 seconds East and are for the determination of angles only.

The above described tract was surveyed by George F. Seymour, Ohio Professional Surveyor No.

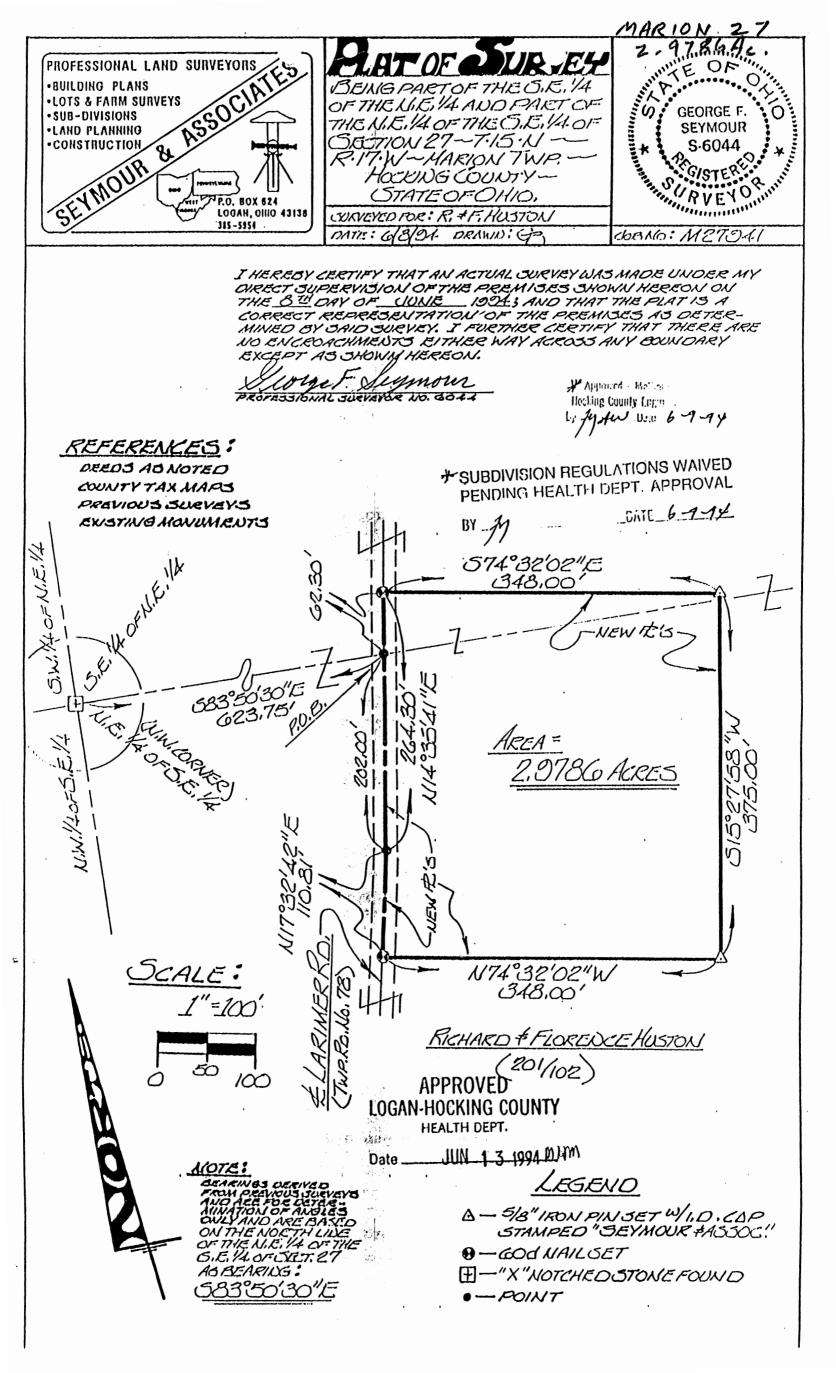
6044, in March of 2004.

Approved - Mathematically Hocking County Engineer's Office

DATE 03-18-04

F. Seymour, P.S. 6044

Associates



Being a part of the tract of land that is now or formerly in the name of Richard and Florence Huston as recorded in Deed Book 201 at page 102, Hocking County Recorder's Office, said tract being part of the southeast quarter of the northeast quarter and part of the northeast quarter of the southeast quarter of Section 27, T15N, R17W, Marion Township, Hocking County, State of Ohio and being more particularly described as follows:

Beginning at a point in the center of Township Road No. 78 from which an "x" notched stone found on the northwest corner of the northeast quarter of the southeast quarter of Section 27 bears South 83 degrees 50 minutes 30 seconds East a distance of 623.75 feet;

Thence along the center of said road, North 14 degrees 35 minutes 41 seconds East a distance of 62.30 feet to a 60d nail set;

Thence leaving the center of said road, South 74 degrees 32 minutes 02 seconds East a distance of 348.00 feet to a 5/8" iron pin with a plastic identification cap set;

Thence South 15 degrees 27 minutes 58 seconds West a distance of 375.00 feet to a 5/8" iron pin with a plastic identification cap set;

Thence North 74 degrees 32 minutes 02 seconds West a distance of 348.00 feet to a 60d nail set in the center of Township Road No. 78;


Thence along the center of said road the following two courses:
[1] North 17 degrees 32 minutes 42 seconds East a distance of 110.81 feet to a point, and;

110.81 feet to a point, and;
[2] North 14 degrees 35 minutes 41 seconds East a distance of 202.00 feet to the place of beginning, containing 2.9786 acres, more or less, and subject to the right of way of Township Road No. 78 and all easements of record.

All 5/8" iron pins with plastic identification caps set are stamped "Seymour & Associates".

The bearings used in the above described tract were based on the north line of the northeast quarter of the southeast quarter of Section 27 as bearing South 83 degrees 50 minutes 30 seconds East and are for the determination of angles only.

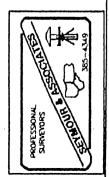
The above described tract was surveyed by George F. Seymour, Ohio Professional Surveyor No. 6044, June 8, 1994.



★ SUBDIVISION REGULATIONS WAIVED PENDING HEALTH DEPT. APPROVAL

BY \_\_\_\_\_\_\_\_\_

DATE 6-9-44



Situated in Marion Township, Hocking County, Ohio; being part of Fractional Lots 1, 2, and 3 of Section 27, Township 15, Range 17.

I hereby certify that an actual survey was made under my supervision of the premises shown hereon on the 5th day of January, 1990 and that the plat is a correct representation of the premises as described by said survey. esmen Surveyor No. 6344 SCALE: GERSTNER 100' 0 25 50 75 100 LEGEND: 5/8" iron pin found △ PK nail set I PK nail previously set 5/8" iron pin with 1¼" plastic ID cap set æ 0 2 REFERENCES: Tax maps Deed descriptions Previous surveys Existing monumentation Existing public road REFERENCE BEARING: 0 South line of Section 27 as North 88 degrees 19 minutes 50 seconds 5 West. 477 Approved - Mathematically 2 flecking County Engineer's of 50 4 7/14W Dite 1-9-90 لذا ≥ 0 CLARENCE & BARBARA KORNMILLER 110 - 257 $\square Z$ 528° 12'10"E - 56.13' 5 25° 14' 20'E - 59.20' DANNY & MONA 5 22" 02' 30" E - 68.02' GREEN 113-79 & 172-665 6744 ACRES · 5 21° 44' 20"E - 99.25' DON HELBER 212-202 S 27° 17'50"E - 69.74' 00-501 -N 1°29′50″W - 86,28′ 531°46'20"E SECTION 27 505.95 63.18' 35.00 SECTION 34 N 88° 19' 50" W - 540.95' TOTAL E STATE SOUTHWEST CORNER FRACTIONAL LOT I RDNALD L. FLOOD 168-248 ROUTE 664

Survey by:

Larry P. Gerstner - Engineering and Surveying 119 West Main St., Logan, Ohio 43138

et. al.

Situated in Marion Township, Hocking County, Ohio; being part of Fractional Lots 1, 2 and 3 of Section 27, Township 15. Range being more particularly described as follows:

Beginning at a 5/8" iron pin set Fractional Lot 1 of Section 27; the Southwest corner

thence North 1 degree 29 minutes 50 seconds West a distance of 86.28 feet to a 5/8" iron pin found;

thence North O degrees 06 minutes 00 seconds East a distance 1000.03 feet to a PK nail set in the center of State Route 664 and passing a 5/8" iron pin set at a distance of 925.03 feet;

thence with the center of State Route 664 the following bearings and distances:

- 1) South 26 degrees 26 minutes 20 seconds East a distance of 218.62 feet to a PK nail set;
- 2) South 25 degrees 38 minutes 20 seconds East a distance of 165.91
- feet to a PK nail set;
  3) South 24 degrees 43 minutes 10 seconds East a distance of 199.07 feet to a PK nail set;
- 4) South 26 degrees 50 minutes 10 seconds East a distance of 78.87
- feet to a PK nail set;
  5) South 29 degrees 19 minutes 40 seconds East a distance of 150.93 feet to a PK nail set;
- 6) South 28 degrees 12 minutes 10 seconds East a distance of 56.13
- feet to a PK nail set;
  7) South 25 degrees 14 minutes 20 seconds East a distance of 59.20 feet to a PK nail set;
- 8) South 22 degrees 02 minutes 30 seconds East a distance of 68.02
- feet to a PK nail previously set;
  9) South 21 degrees 44 minutes 20 seconds East a distance of 99.25
- feet to a PK nail previously set;
  10) South 27 degrees 17 minutes 50 seconds East a distance of 69.74
- feet to a PK nail previously set;
  11) South 31 degrees 46 minutes 20 seconds East a distance of 63.18 feet to a PK nail set on the South line of Section 27;

thence leaving the center of State Route 664 and with the South line of Section 27 North 88 degrees 19 minutes 50 seconds West a distance of 540.95 feet to the point of beginning, passing a 5/8" iron pin set at a distance of 35.00 feet, and containing 6.744 acres more or less, subject to the public easement of said State Route 664 and any private easements of record.

The above 6.744 acre survey is intended to describe all of the tracts as deeded to Danny and Mona Green, deed references Volumes 113 and 172, Pages 79 and 665. Hocking County Recorder's Office. This survey was based upon information obtained from tax maps, deed descriptions, previous surveys, existing monumentation, and an existing public road. The reference bearing for this survey is the South line of Section 27 as North 88 degrees 19 minutes 50 seconds West. All iron pins set by this survey are capped by a 1-1/4" plastic identification cap. The above described property was surveyed by Larry P. Gerstner, Ohio Registered Surveyor No. 6344, on January 5, 1990. ourvey

Anarosis - Mothematically

THE OF OF

LARRY P.

GERSTNER

VEY O THE OPVEY

nationing County Engineer's office 1 Au Date/- 9-90

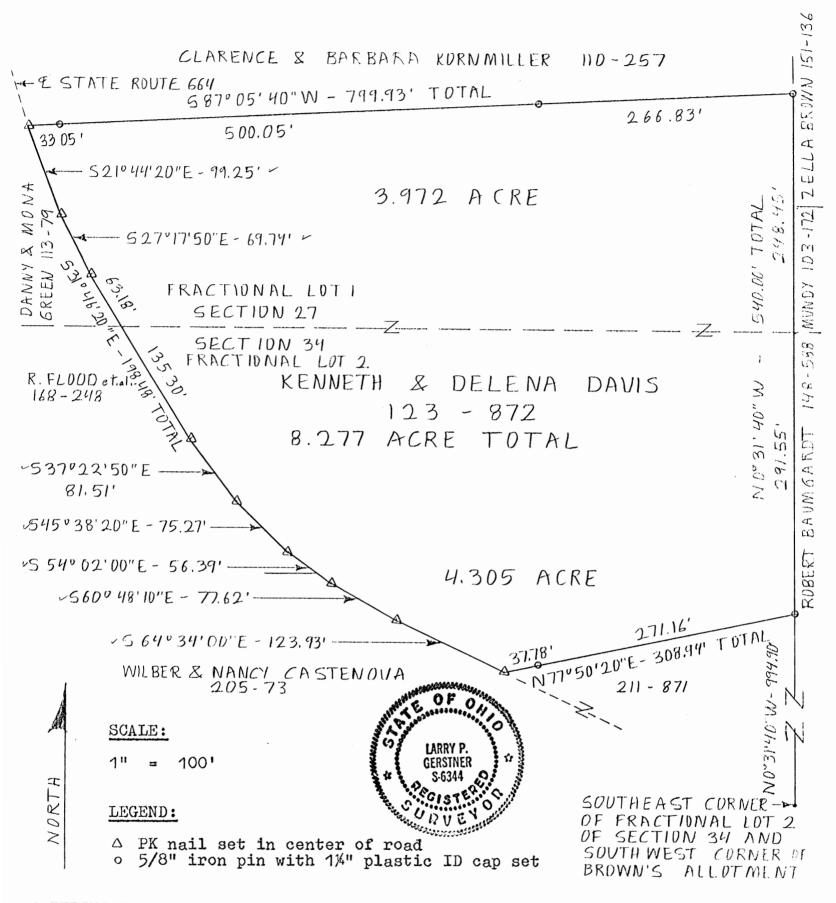
Survey by:

Larry P. Gerstner - Engineering and Surveying 119 West Main Street, Logan, Ohio 43138 385-4260

MARION (27)+34 VIS Total 8.277Ac.

PLAT OF 8.277 ACRE TRACT FOR KENNETH DAVIS

Situated in Marion Township, Hocking County, Ohio; being part of Fractional Lot 2 of Section 34 and part of Fractional Lot 1 of Section 27, Township 15, Range 17.



#### REFERENCES:

Tax maps
Deed descriptions
Previous surveys
Existing monumentation
Platted subdivision
Existing fence lines
Existing public road

#### REFERENCE BEARING:

North line of Section 34 as North 90 degrees 00 minutes 00 seconds East.

Approved - Mathematically
Hocking County Engineer's office

I hereby certify that an actual survey was made under my supervision of the premises shown hereon on the 21st day of September, 1989 and that the plat is a correct representation of the premises as described by said survey.

Registered Surveyor No. 6344

Survey by:

Larry P. Gerstner - Engineering and Surveying 119 West Main St., Logan, Ohio 43138 385-4260

#### SURVEY DESCRIPTION OF 8.277 ACRE TRACT FOR KENNETH DAVIS

Situated in Marion Township, Hocking County, Ohio; being part of Fractional Lot 2 of Section 34 and part of Fractional Lot 1 of Section 27,

Township 15, Range 17; and being more particularly described as follows: Commencing for reference at the Southeast corner of Fractional Lot of Section 34 which is also the Southwest corner of Brown's Allotment; thence with the East line of said Fractional Lot 2 North 0 degrees 31 minutes 40 seconds West a distance of 994.90 feet to a 5/8" iron pin set and being the point of Beginning of the tract of land to be described; thence continuing North O degrees 31 minutes 40 seconds West

distance of 540.00 feet to a 5/8" iron pin set and passing into Section 27

at a distance of 291.55 feet;

thence South 87 degrees 05 minutes 40 seconds West a distance of 799.93 feet to a PK nail set in the center of State Route 664 and passing 5/8" iron pins set at distances of 266.83 feet and 766.88 feet;

thence with the center of State Route 664 the following eight bearings

and distances:

LARRY P.

S-6344

VEY

Treese Strike

- 1) South 21 degrees 44 minutes 20 seconds East a distance feet to a PK nail set;
- 2) South 27 degrees 17 minutes 50 seconds East a 69.74 distance of feet to a PK nail set;
- 3) South 31 degrees 46 minutes 20 seconds East a distance of 198.48 feet to a PK nail set and passing back into Section 34 at distance a 63.18 feet;
- 4) South 37 degrees 22 minutes 50 seconds East 81.51 distance feet to a PK nail set;
- 5) South 45 degrees 38 minutes 20 seconds East distance of 75.27 feet to a PK nail set;
- 6) South 54 degrees 02 minutes 00 seconds East 56.39 distance feet to a PK nail set;
- 7) South 60 degrees 48 minutes 10 seconds East distance of 77.62 feet to a PK nail set;
- 8) South 64 degrees 34 minutes 00 seconds East a distance of 123.93 feet to a PK nail set;

thence leaving State Route 664 North 77 degrees 50 minutes 20 seconds East a distance of 308.94 feet to the point of beginning, passing a 5/8" iron pin set at a distance of 37.78 feet, containing 8.277 acres more or less with 4.305 acres being in Section 34 and 3.972 acres being in Section 27, and subject to the public easement of said State Route 664 and any

private easements of record.

The above 8.277 acre survey is intended to describe all of a 6.7 tract of land as deeded to Kenneth and Delena Davis, deed reference Volume 123, Page 872, Hocking County Recorder's Office. This survey was based upon information obtained from tax maps, deed descriptions, previous surveys, existing monumentation, a platted subdivision, existing fence lines, and an existing public road. The reference bearing for this survey is the North line of Section 34 as North 90 degrees 00 minutes 00 seconds East. All iron pins set by this survey are capped by a 1-1/4" plastic Gammatager, Ohio Registered Surveyor No. 6344, on September 21, 1989. identification cap. The above described property was surveyed by Larry P.

THE OF OF

Hocking County Engineer's office

By An 12/ Octo 9-22-89 Survey by:

Larry P. Gerstner - Engineering and Surveying 119 West Main Street, Logan, Ohio 43138 385-4260

Lang P. a

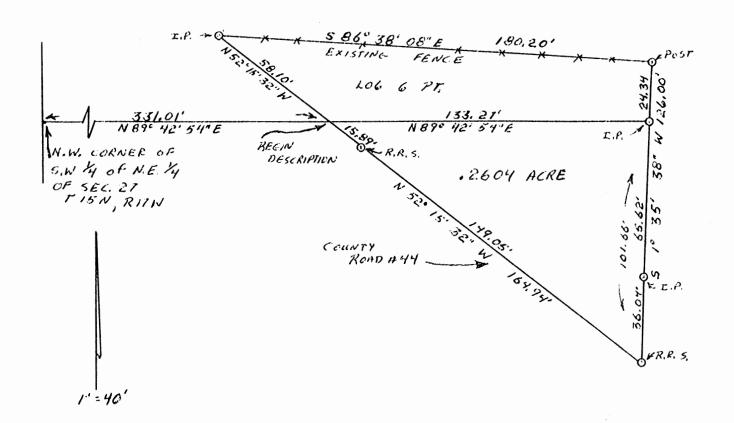
# MARION #27

P.O. Box 26

GEORGE F. SEYMOUR & ASSOCIATES Engineering, Surveying & Mapping Service 1013 West Hunter Street Logan, Ohio 43138

Phone: 614/385-6150

PART of the Southwest Quarter of the Northeast Quarter and Part of Fractional Lot 6 of Section 27, TISN, RITW MARION TWP, HOCKING CO., OHIO



SURVEY FOR MAXINE BURNS

BY

SOLUTION TO SURVEYOR #6014

APPROVED HOCKING	) COUNTY	engineer's	OFFICE
DATE	3-3	0-76	***************************************
BY	K.	21	

P.O. Box 26

# GEORGE F. SEYMOUR & ASSOCIATES Engineering, Surveying & Mapping Service 1013 West Hunter Street Logan, Ohio 43138

Phone: 614/385-6150

PART OF THE NORTHWEST AND SOUTHWEST QUARTER'S OF THE NORTHEAST QUARTER OF SECTION 27, TISN, RITW, MARION TOWNSHIP, HOCKING COUNTY, STATE I.A (5) 1" = 20' S.N. CORNER OF THE N.N. MY OF THE I.P. (3) N.E. 14 OF SECTION 27 517º 06'29"E TIEN, RITH BEGIN 428.72 N.N. COANER OF THE B.N. Ky of THE R.R. N.E. Ky of SECTION 27 .196 ACRE COUNTY ROAD 44 PLAT SHOWING WILLIAMS TRACT SURVEYED REGISTERED SURVEYOR NO. 6044 **APPROVED** HOCKING COUNTY, ENGINEER'S OFFICE

P.O. Box 26

GEORGE F. SEYMOUR & ASSOCIATES Engineering, Surveying & Mapping Service 1013 West Hunter Street

Logan, Ohio 43138

Phone: 614/385-6150

5 68 21'02'5

£ (0.(s)

PART C NORTHEA R17W,

PART OF THE NORTHWEST QUARTER OF THE NORTHERST QUARTER OF SECTION 27, TISN, RITH, MARION TOWNSHIP, HOCKING COUNTY, STATE OF OHIO

S.W.CORNER delle (27.44)

S.W.CORNER delle (27.44)

M.S. M. G. M.

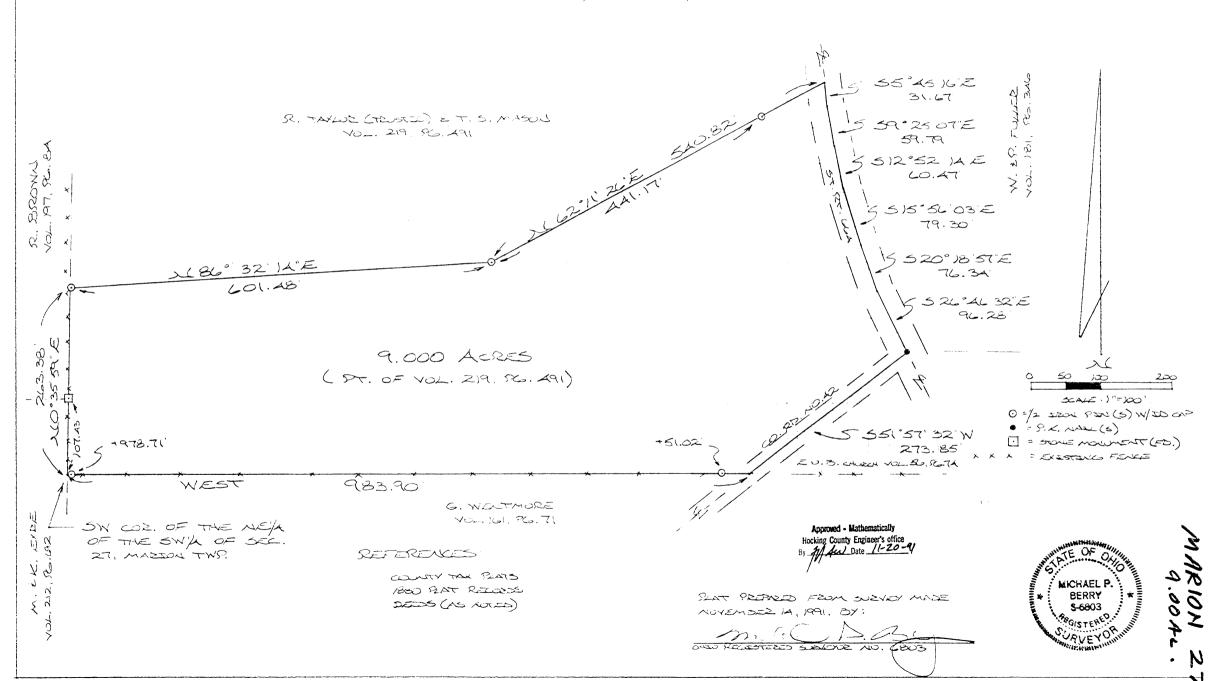
PLAT SHOWING SURVEYED TRACT OF LAND to be TRANSFERED FROM KOITH HARTMAN to WILLIAMS

SURVEYED BY
SLEOTERED SURPEYOR NI. 6044

APPROVED
HOCKING COUNTY ENGINEER'S OFFICE
DATE 6-76-76
BY R.H.

# BEING A PART OF THE NE'S OF THE SWY OF SEC. 27, MARION TWP.

NOWE LITTLE BEARINGS ARE BASED ON THE SOUTH LINE OF THE NEW OF THE SWILL OF SIC. 27 AS RUMBING DUE EAST & WEST.



Being a part of a tract of land last transferred in Vol. 219, Pg. 491, Hocking Co. Deed Records, situated in the NE% of the SW% of Sec. 27, Marion Twp., T-15N, R-17W, Hocking Co., Ohio, and being more particularly described as follows:

Beginning at the SW corner of said NE4 of the SW4;

Thence, with the west line of said quarter-quarter section, N  $0^{\circ}$  35' 59" E, passing a stone monument found at 107.43 ft., going a total distance of 263.38 ft. to an iron pin set;

Thence, with a new line, N  $86^{\circ}$  32' 14" E a distance of 601.48 ft. to an iron pin set; Thence N  $62^{\circ}$  11' 26" E, passing an iron pin set at 441.17 ft., going a total distance of 540.82 ft. to a point in the center of St. Rt. No. 664;

Thence with the center of said state route the following six (6) courses:

- 1) S 5° 45' 16" E a distance of 31.67 ft. to a point;
- 2) S  $9^{\circ}$  25 to 07" E a distance of 59.79 ft. to a point;
- 3) S  $12^{\circ}$  52' 14" E a distance of 60.47 ft. to a point;
- 4) S  $15^{\circ}$  56' 03" E a distance of 79.30 ft. to a point;
- 5) S  $20^{\circ}$  18' 57" E a distance of 76.34 ft. to a point;
- 6) S  $26^{\circ}$  46' 32" E a distance of 96.28 ft. to a P.K. nail set;

Thence, leaving St. Rt. 664 and with the center of Co. Rd. No. 42, S  $51^{\circ}$  57' 32'' W a distance of 273.85 ft. to a point on the south line of said NE½ of the SW½;

Thence, with said south line, West, passing iron pins set at 51.02 ft. and 978.71 ft., going a total distance of 983.90 ft. to the place of beginning, containing 9.000 acres, more or less, and being subject to the right-of-way of St. Rt. 664, Co. Rd. No. 42, and all valid easements.

Cited bearings are based on the south line of the NE $\frac{1}{2}$  of the SW $\frac{1}{2}$  of Sec. 27 as running due east & west.

All iron pins described as being set are 1/2" X 30" with an attached plastic identification cap.

The above description is the result of an actual survey made by Michael P. Berry, Ohio Registered Surveyor No. 6803, on November 14, 1991.

Approved - Mathematically
Hocking County Engineer's office
By MAw Date 11-20-91

Michael P. Berry

KELK A WE OF SELECTION OF SELECTION OF MUCKING CU., UNDO WHEN CETED BEADELOS AZE BASED ON THE BEADENG SYSTEM OF THE 9,000 M. TRACT DEXCEDED IN VOL. 27,92, 347. 581°58'25'E 117.73 5 5 4°07'27'W 40.97 S. TAYLUE, TELISTEE, ET. AL. 51°14'24"W VOL. 219, 56.491 76.86 651°35'50"E 283.53 SCALE: 1 = 100' 0 = 1/2" SEON SEN(S) W/ED CAP )4.000 ACE=> 554°21'09'E 6 = 12" IRON STU (PRIVEDENY SET) W/SD CAP (St. 0= VOL. 219, 56, 291) 57.76 55° 45 16 E REFERENCES: 46.53 COUNTY THE PLATS SURVEYS OF RECORD DEEDS (16 NOTES) Approved - Mathematically Hocking County Engineer's office SLAT PROPADED FRUIT SURVEY MADE 601.48 MARCA 3, 1992, 737: - 586° 32 )A'W M. EC. SPACKEY XLW COR OF 9 000 AC. VOL. 221, 86.347 TRACT, VOL. 221,96,347

#### DESCRIPTION OF 14.000 ACRE TRACT (TRACTS "B" & "C")

Being a part of a tract of land last transferred in Vol. 219, Pg. 491, Hocking Co. Deed Records, situated in the NE% of the SW% of Sec. 27, Marion Twp., T-15N, R-17W, Hocking Co., Ohio, and being more particularly described as follows:

Beginning at an iron pin previously set on the NW corner of a 9.000 acre tract described in Vol. 221, Pg. 347;

Thence, with the west line of said NE $\frac{1}{4}$  of the SW $\frac{1}{4}$ , N 0 $^{\circ}$  27' 46" E a distance of 603.17 ft.;

Thence, with a new line, S  $79^{\circ}$  18'  $02^{\circ}$  E a distance of 359.14 ft. to an iron pin set; Thence N  $65^{\circ}$  11' 35" E a distance of 652.18 ft. to an iron pin set;

Thence S 81° 58' 25" E, passing an iron pin set at 94.13 ft., going a total distance of 117.78 ft. to a point in the centerline of St. Rt. 664;

Thence with the centerline of said state route the following five (5) courses:

- 1) S  $4^{\circ}$  07' 27" W a distance of 40.97 ft. toda point;
- 2) S 1° 14' 24" W a distance of 76.86 ft. to a point;
- 3) S 1° 35' 50" E a distance of 283,53 ft, to a point;
- 4) S  $4^{\circ}$  21' 09" E a distance of 57.76 ft. to a point;
- 5) S  $5^{\circ}$  45' 16" F'a distance of 46.53 ft. to a point;

Thence, leaving St. Rt. 664 and with the north boundary of the previously cited 9.000 acre tract the following two (2) courses:

- 1) S 62° 11' 26" W, passing an iron pin previously set at 99.65 ft., going a total distance of 540.82 ft. to an iron pin previously set;
- 2) S 86° 32' 14" W a distance of 601.48 ft. to the place of beginning, containing 14.000 acres, more or less, and being subject to the right-of-way of St. Rt. 664 and all valid easements.

Cited bearings are based on the bearing system of the 9.000 acre tract described in Vol. 221, Pg. 347.

All iron pins described as being set or previously set are 1/2" X 30" with an attached plastic identification cap.

The above description is the result of an actual survey made by Michael P. Berry, Ohio Registered Surveyor No. 6803, on March 3, 1992.

Approved • Mathematically
Hocking County Engineer's office
By 4914wDate 3-5-92

Michael P. Berry

SDEING A PART OF THE W/2 OF THE MW/A OF SEC. 27, MARION TWP., T-15M, R-17W, HOCKING CO., 0450 2.468Ar.

MONE COMED BEARDING ARE BARED ON THE BEARDING SHITTER OF THE B.000 AC. HRACT DESCRIPTED IN O.R. VILLIB, 96, 869.

K. ES. WOLFE 02. VOL. 13,86.859 5W COE, B. COO AC. YEACT, 02, VOL. 18, 96,859 5 89° 44'31'E A75.00 TI " AQ AA" W 2.468 ACRES 128.68 CST. 0= 02, VOL, 9, 522°27'43"W 86.930) 159.40 43°19'46'W 297.85 J. ES, SCREBUIL 02. VOL.9, 96.930 570° 18' 54' W 95.11 حجح ( SCALE: 1 = 100) REFERENCES: 0 = \$8"x30" IRON PDI(5) W CONTY TAX PLATS CAD CLE SURVIEWS OF RECORD 0 = /2" x30" 2200 53 DESDE (ASMORED) CTREW, SET) W/ ED CAP

Approved - Mathematically Hocking County Engineer's Office

BY 1 Aw DATE 5-6-98

or read as an independent paired in the william of the william Planning Comment of the Comment o

PLAT PREPARED FROM SUBJEY

MADE MAY 1, 1998, BY:

OUTO DESTINATO DE NO. GENZ



#### DESCRIPTION OF SURVEY FOR MR. & MRS. STEVE SCRIBNER

Being a part of a tract of land last transferred in Vol. 9, Pg. 930, Hocking Co. Official Records, situated in the W 1/2 of the NW 1/4 of Sec. 27, Marion Twp., T-15N, R-17W, Hocking Co., Ohio, and being more particularly described as follows:

Beginning at a 1/2" iron pin previously set on the SW corner of the 8.000 Ac. tract described in 0.R. Vol. 18, Pg. 859;

Thence, with the south line of said 8.000 Ac. tract, S 89 degrees 44' 31'' E a distance of 475.00 ft. to a 1/2'' iron pin previously set;

Thence with a series of new lines the following four (4) courses:

- 1) S 71 degrees 49' 44" W a distance of 128.68 ft. to an iron pin set;
- 2) S 22 degrees 27' 43" W a distance of 159.40 ft. to an iron pin set;
- 3) S 43 degrees 19' 46" W a distance of 297.85 ft. to an iron pin set;
- 4) S 70 degrees 18' 54" W, passing an iron pin set at 80.01 ft., going a total distance of 95.11 ft. to a point on the west line of Sec. 27;

Thence, with said west line, N O degrees 16' 27" E a distance of 438.28 ft. to the place of beginning, containing 2.468 acres, more or less, and being subject to all valid easements.

Cited bearings are based on the bearing system of the 8.000 Ac. tract described in O.R. Vol. 18, Pg. 859.

All iron pins described as being set are 5/8" X 30" with an attached plastic identification cap.

The above description is the result of an actual survey made by Michael P. Berry, Ohio Registered Surveyor No. 6803, on May 1, 1998.

Approved - Mathematically Hocking County Engineer's Office

BY Jy Aw DATE 5-6-98

red se sensite, briding en color sensite de color de colo

Michael P. Berry

#6803

## BEING A PART OF THE NW/A OF SEC. 27, MARROW TUP. T-194 R-MW, MOCKZIG CO., ONTO

O.D. VOL. 13, PG. 859.

LLW COR. SEC. 27, 7-154, R-17W A17.94 267.5t J. MYERS 0.52.39 56.184 0.9.NS SG.131 RETERENCES: 5.000 Ac. (St. OF CR. COUNTY TAX PLACE VOL. 9, PG. CHOSER TO EVENSE DEEDS (AS WOOD) (930) (LESP "AA" 31"W/ - OT COTE WELL) 5. ès. scrubuel O.R. VOL. 9, 56, 930 ( CFLEX FEE) ( SCALLE: 1'= 200.) Approved - Mathematically

0 = 98, x30, 2501 BZ(P) m/ TP CVE

Hocking County Engineer's Office

BY Jy fw DATE 7-8-99

PLAT DESPASED FROM SOLEY MADE カレレニ 30,1995, 37:

ONE SOURCE CECETARES (UPPO



#### DESCRIPTION OF SURVEY FOR MR. & MRS. STEVE SCRIBNER

Being a part of a tract of land last transferred in Vol. 9, Pg. 930, Hocking Co. Official Records, situated in the NW 1/4 of Sec. 27, Marion Twp., T-15N, R-17W, Hocking Co., Ohio, and being more particularly described as follows:

Beginning at a point on the north line of Sec. 27, said point being referenced by an iron pin found on the NW corner of said section which bears N 89 degrees 44' 31" W a distance of 1267.51 ft.;

Thence, with the north line of Sec. 27 and within the right-of-way of Twp. Rd. 412, S 89 degrees 44' 31" E a distance of 417.94 ft. to a point;

Thence with new lines the following three (3) courses:

- 1) S 0 degrees 15' 29" W, passing an iron pin set at 20.00 ft., going a total distance of 521.13 ft. to an iron pin set;
  - 2) N 89 degrees 44' 31" W a distance of 417.94 ft. to an iron pin set;
- 3) N 0 degrees 15' 29" E, passing an iron pin set at 501.13 ft., going a total distance of 521.13 ft. to the place of beginning, containing 5.000 acres, more or less, and being subject to the right-of-way of Twp. Rd. 412 and all valid easements.

Cited bearings are based on the bearing system of the 8.000 Ac. tract described in O.R. Vol. 18, Pg. 859.

All iron pins described as being set are 5/8" X 30" with an attached plastic identification cap.

The above description is the result of an actual survey made by Michael P. Berry, Ohio Registered Surveyor No. 6803, on June 30, 1999.

Approved - Mathematically Hocking County Engineer's Office

BY Jy A DATE 2-8-99

Michael P. Berry

MARION 5,00 AL PART OF THE SE'A OF THE NWYA CC. 27, MARION TWP., T-15W, R-17W, MOCKING D., 04120 CLIVED BICHELLIGS ARE BASED ON THE BEALTH SYSTEM OF THE 9.000 AC. TEACT DESCRIBED IN VOL. 221, 86.347. M. & P. GUISINGER VOL. 216, 80. 699 IJ) 195° 41 52\_\_\_ 16.20 ... 203, 56,310 TWP, RD, NO. 44 26,50.69 5.000 ACRES (St. OF VOL. 219, 56.491) 521°39(28"W 189.16 521°01'27"W 30.00 1685°01'24"W 67.95 511.37 R. TAYLOR, TRUSTEE, ET.AL. VOL. 219, 56. 491 REFERENCES: COUNTY THE PLATS SURVEYS OF RECORD DEEDS (AS NOTED) 0 50 100 SCALLE :) "= 100" Approved - Mathematically Hocking County Engineer's office = /2'x30" IROU PLN(5) W/IDCAP MAWbate 3 William Chillian 2)R SPEKE (-D.) SLAY TRIPARED FROM SURL MADE MARCH 3, 1992 BY:

SUEVIEVOE 40. 6803

#### DESCRIPTION OF TRACT "F"

Being a part of a tract of land last transferred in Vol. 219, Pg. 491, Hocking Co. Deed Records, situated in the SE% of the NW% of Sec. 27, Marion Twp., T-15N, R-17W, Hocking Co., Ohio, and being more particularly described as follows:

Beginning at a point in the center of Twp. Rd. No. 44, said point being the NE corner of said SE% of the NW4;

Thence, with the west line of a 0.1441 acre tract described in Vol. 216, Pg. 699, S 1° 54' 53" E, passing an iron pin set at 16.20 ft. and a railroad spike found at 190.96 ft., going a total distance of 204.58 ft. to a point in the centerline of St. Rt. 664; Thence with the center of said state route the following two (2) courses:

- 1) S 21° 39' 28" W a distance of 189.16 ft. to a point;
- 2) S 21° 01' 27" W a distance of 67.95 ft. to a point;

Thence, leaving St. Rt. 664 and with a new line, N 85° 01' 24" W, passing an iron pin set at 30.00 ft., going a total distance of 511.37 ft. to an iron pin set;

Thence N  $10^{\circ}$  46' 28" E, passing an iron pin set at 323.98 ft., going a total distance of 348.98 ft. to a point in the center of Twp. Rd. No. 44;

Thence with the centerline of said township road the following three (3) courses:

- 1) N  $80^{\circ}$  51' 49" E a distance of 99.17 ft. to a point;
- 2) N 83° 37' 18" E a distance of 194.15 ft. to a point;
- 3) N 81° 45' 53" E a distance of 134.02 ft. to a point on the north line of said  $SE^{1}_{4}$  of the NW4;

Thence, with said north line and continuing along the centerline of Twp. Rd. No. 44, East a distance of 108.06 ft. to the place of beginning, containing 5.000 acres, more or less, and being subject to the rights-of-way of St. Rt. 664, Twp. Rd. No. 44, and all valid easements.

Cited bearings are based on the bearing system of the 9.000 acre tract described in Vol. 221, Pg. 347.

All iron pins described as being set are 1/2" X 30" with an attached plastic identification cap.

The above description is the result of an actual survey made by Michael P. Berry, Ohio Registered Surveyor No. 6803, on March 3, 1992.

Approved • Mathematically
Hocking County Engineer's office
By 4 Au Date 3-5-9

Michael P. Berry

#6803

MARION 27 PLAT OF SURVEY 0 F PROFESSIONAL LAND SURVEYORS GEORGE BEING PART OF THE S.E 1/4, OF THE SEYMOUR N.E14, SEC. 27, T-15, R, 17, MARION S-6044 a OHIO TWP, HOCKING CO., 2-347Ac P.O. Box 624 830 W. Hunter St. 740-385-4349 REV. - 6-4-99 RICHARD + FLORENCE HUSTON PROJ. No.: Nr-21992 BY: EWH DATE: 5-17-99 BASIS OF BEARING IS THE S.LINE OF THE N.E.V4, 1"N 100' SEC. 27, 5.83°50'30"E, AND IS TO BE USED FOR 50 100 THE DETERMINATION OF ANGLES ONLY. 5. 27006' 42"5-34.93' REFERENCES: 1.9°22'25"5 73.21 DEEDS AS NOTED 5.24°28' 42"E. TAX MAPS 97.83' PREVIOUS SURVEYS 5.32° 33'40"E. 95.16' 8 5. 28° 16'31" E. N. 9º 14'09 Ô. 106.96' 164.35 dmi Ó. J. 24°30'45"E. N. 10°57'56"E. — 99.70' 125.551 LARINER 2.3471 5. 28°57'06"E. N. 13º 19' 26"E. 114.88' 109.44' W Q P.O.B. Z N. 740 32'02"W. 30,0, 5.15°28'05"W. 5.83°50'30"E. 348.0'(TOTAL) 318.0 84.20' 623.75 N. 14035'41"E. S.W. COR, S.E. 14, N.E. 14, SEC. 27, T-15, 62.301 R-17, MARION TWP. HOCKING CO. ELBERT + BONNIE STEVENS OR 42-191 STONE FO. 2.981 RICHARD + FLORENCE = I.PIN W. / PLASTIC CAP STAMPED HUSTON 201-102 SEYMOUR +ASSOC." SET (77.029) = STONE FD. 0 = 60d SPK.FD. APPROVED = I.PIN W. PLASTIC CAP STAMPED LOGAN-HOCKING COUNTY "SEVMOUR + ASSOC," FD. HEALTH DEPT. POINT Date 5-27-99 Approved - Mathematically Hocking County Engineer's Office BY 16-FR DATE 5-21-99 PLAT PREPARED FROM SURVEY MADE 5-15-99 Revised 6-7-19 SUBDIVISION ALG LA PENDING HEALTH DEET ARENUVAL BY DATE 5.21-99 more PROFESSIONAL SURVEYOR # 6011 1999 Seymour & Associates

#### EXHIBIT "A"

Being a part of the tract of land that is now or formerly in the name of Richard and Florence Huston as recorded in Deed Book 201 at page 102, Hocking County Recorder's Office, said tract being a part of the southeast quarter of the northeast quarter of Section 27, T15N, R17W, Marion Township, Hocking County, State of Ohio, and being more particularly described as follows:

Beginning for reference at a stone found on the southwest corner of the southeast quarter of the northeast quarter of Section 27, T15N, R17W;

Thence South 83 degrees 50 minutes 30 seconds East a distance of 623.75 feet to a point;

Thence North 14 degrees 35 minutes 41 seconds East a distance of 62.30 feet to a 60 penny spike found in the center of Township Road 78, Larimer Road, at the northwest corner of a 2.98 acre tract as recorded in Official Record 42 at page 797, said 60 penny spike being the principal point of beginning for the tract herein described;

Thence along the center of Township Road 78 the following four courses:

- 1. North 13 degrees 19 minutes 26 seconds East a distance of 109.44 feet to a point;
- 2. North 10 degrees 57 minutes 56 seconds East a distance of 99.70 feet to a point;
- 3. North 09 degrees 14 minutes 09 seconds East a distance of 164.35 feet to a point, and;
- 4. North 09 degrees 02 minutes 23 seconds East a distance of 133.21 feet to a point;

Thence leaving the center of said road and with a new line, South 27 degrees 06 minutes 42 seconds East a distance of 34.93 feet to a 5/8" X 30" iron pin with a plastic identification cap set;

Thence South 24 degrees 28 minutes 42 seconds East a distance of 97.83 feet to a 5/8" X 30" iron pin with a plastic identification cap;

Thence South 32 degrees 33 minutes 40 seconds East a distance of 95.76 feet to a 5/8" X 30" iron pin with a plastic identification cap set;

Thence South 28 degrees 16 minutes 31 seconds East a distance of 106.96 feet to a 5/8" X 30" iron pin with a plastic identification cap set;

Thence South 24 degrees 30 minutes 45 seconds East a distance of 125.55 feet to a 5/8" X 30" iron pin with a plastic identification cap set;

Thence South 28 degrees 57 minutes 06 seconds East a distance of 114.88 feet to a 5/8" X 30" iron pin with a plastic identification cap set;

Thence South 15 degrees 28 minutes 05 seconds West a distance of 84.20 feet to a 5/8" X 30" iron pin with a plastic identification cap found on the northeast corner of a 2.98 acre tract as recorded in Official Record 42 at page 797;

Thence along the north line of said 2.98 acre tract North 74 degrees 32 minutes 02 seconds West passing through a 5/8" X 30" iron pin with a plastic identification cap set at 318.00 feet going a total distance of 348.00 feet to the principal point of beginning containing 2.347 acres, more or less, and subject to the right-of-way of Township Road 78 and all easements of record;

All 5/8" X 30" iron pins with plastic identification caps set and found are stamped "Seymour & Associates".

The bearings used in the above described tract were based on the south line of the northeast quarter of Section 27 as bearing South 83 degrees 50 minutes 30 seconds East and are for the determination of angles only.

The above described tract was surveyed by George F. Seymour, Ohio Professional Surveyor No. 6044, in May, 1999.

Approved - Mathematically Hocking County Engineer's Office

SUBDIVISION REGULATIONS WAIVED PENDING HEALTH DEPT. APPROVAL

BY 1.1 See DATE 6-2-9

MARION 27 PLAT OF SURVEY PROFESSIONAL LAND SURVEYORS GEORGE BEING PART OF THE S. 12, N.W. 14, **SEYMOUR** N.E. 1/4, SEC. 27, T-15, R-17, S-6044 MARION TWP., HOCKING CO. 2-62 Ac. OHIO P.O. Box 624 830 W. Hunter St. 740-385-4349 DATE: 8-26-99 BY: EWN PROJ. No.: M27990 FOR: MICK BONLBY BASIS OF BEARING IS THE S.LING, N.W. 1/4 N.E. 1/4
SEC. 21, T.15, R-17, S.89°51'34"E., AND IS TOBE
USED FOR THE DETERMINATION OF ANGLES ONLY. 1"~100' THE PERSON NAMED IN COLUMN by selva Ν REFERENCES: DEEDS AS SHOWN PREVIOUS SURVEYS RICHARD + KIMBERLY NIHISER 272 - 391 5.81° 28'05"E. 366.81 23.171 343.64 MICHAGE + PHYLLIS GUISINGER 216-699 2.6209 5,43°57'08"W, 67.23" W. 39.37' N. 16042'17"W. 8.13 S.W. COR. N. W. 1/4, 33.08 N.69°45'ZI"W. N.E. 1/4 SEC. 27, T. 15, R-17  $\mathbb{Z}_{\mathbb{Z}}$ 7 Rd.44 - 16.70 POINT M.89°57'34"W. 138.23 242.16' (TOTA N 89° 51'34"W 5.89°51'34 75.69' 5. LING, N. W. 1/4, N.E14, SEC. 27. TABERNACLE MARTHA COSEY GUYLA MCCUNG 210.814 DIRK GREEN 0830-822 NANCY+ ZICHARD BELT 220-377 0211-653,655,657,659 OR 8-648 LEGEND A = 5/6"x30" I. PIN W. PLASTIC CAP STAMPED "SEYMOUR + ASSOC." SET ENCROACHMENTS NOTE: T = R.R. SPK FO. 1) EXIST. TRAILER O.67' ACROSS 0 = I. PIN FO. PROPERTY LINE. = POINT 2) EXIST. 12'X 10' SHED LOCATED ON THIS TRACT Approved - Mathematically Hocking County Engineer's Office BY KUFN DATE 9-2-99 SUBDIVISION REGULATIONS WAIVED PENDING HEALTH DEPT. APPROVAL \_\_\_\_ DATE 9-2-99 I HEREBY CERTIFY THAT THIS PLAT WAS PREPARED FROM AN ACTUAL FIELD SURVEY OF THE PREMISES IN <u>AUGUST</u> OF 1979 AND FROM EXISTING PUBLIC RECORDS AND THAT SAID PLAT CORRECTLY SHOWS THE LIMITS OF THE PARCEL TO BE CONVEYED. THIS CERTIFICATION WAS MADE BY ME ON THIS <u>31</u> DAY OF <u>August</u>, 1999. Leonge +. Leymour GEORGE F. SEYMOUR OHIO PROFESSIONAL SURVEYOR NO. 6044 1999 Seymour & Associates

# EXHIBIT "A"

Being a part of the tract of land that is now or formerly in the name of Richard and Kimberly Nihiser as recorded in Deed Book 222 at page 397, Hocking County Recorder's Office, said tract being a part of the south half of the northwest quarter of the northeast quarter of Section 27, T15N, R17W, Marion Township, Hocking County, State of Ohio, and being more particularly described as follows:

Beginning for reference at a point taken to be the southwest corner of the northwest quarter of the northwest quarter of Section 27, T15N, R17W;

Thence along the south line of said northwest quarter, South 89 degrees 51 minutes 34 seconds East a distance of 75.69 feet to a point in the centerline of State Route 664, said point being the principal place of beginning of the tract herein described;

Thence along the center of State Route 664, North 26 degrees 46 minutes 52 seconds East a distance of 327.89 feet to a point;

Thence leaving the center of State Route 664, South 81 degrees 28 minutes 05 seconds East passing through a 5/8" X 30" iron pin with a plastic identification cap set at 23.17 feet, going a total distance of 366.81 feet to a 5/8" X 30" iron pin with a plastic identification cap set;

Thence South 04 degrees 35 minutes 35 seconds West a distance of 240.28 feet to a 5/8" X 30" iron pin with a plastic identification cap set on the south line of the northwest quarter of the northwest quarter of Section 27 and the grantor's south line;

Thence along the south line of the northwest quarter of the northeast quarter, North 89 degrees 51 minutes 34 seconds West a distance of 138.23 feet to an iron pin found;

Thence continuing along the south line of the grantor, and leaving the south line of the northwest quarter of the northeast quarter, North 69 degrees 45 minutes 21 seconds West a distance of 16.70 feet to an iron pin found;

Thence North 16 degrees 42 minutes 17 seconds West a distance of 8.13 feet to an iron pin found;

Thence North 77 degrees 04 minutes 02 seconds West a distance of 67.23 feet to an iron pin found;

Thence South 43 degrees 57 minutes 08 seconds West a distance of 39.37 feet to a 5/8" X 30" iron pin with a plastic identification cap set on the south line of the northwest quarter of the northwest quarter of Section 27;

Thence along said south line, North 89 degrees 51 minutes 34 seconds West passing through a 5/8" X 30" iron pin with a plastic identification cap set at 212.16 feet, going a total distance of 242.16 feet to the principle point of beginning containing 2.620 acres, more or less, and subject to the right-of-way of County Road 44 and State Route 664 and all easements of record.

All 5/8" X 30" iron pins with plastic identification caps set and found are stamped "Seymour & Associates".

The bearings used in the above described tract were based on the south line of the northwest quarter of the northeast quarter of Section 27, T15N, R17W, as bearing South 89 degrees 51 minutes 34 seconds East and are for the determination of angles only.

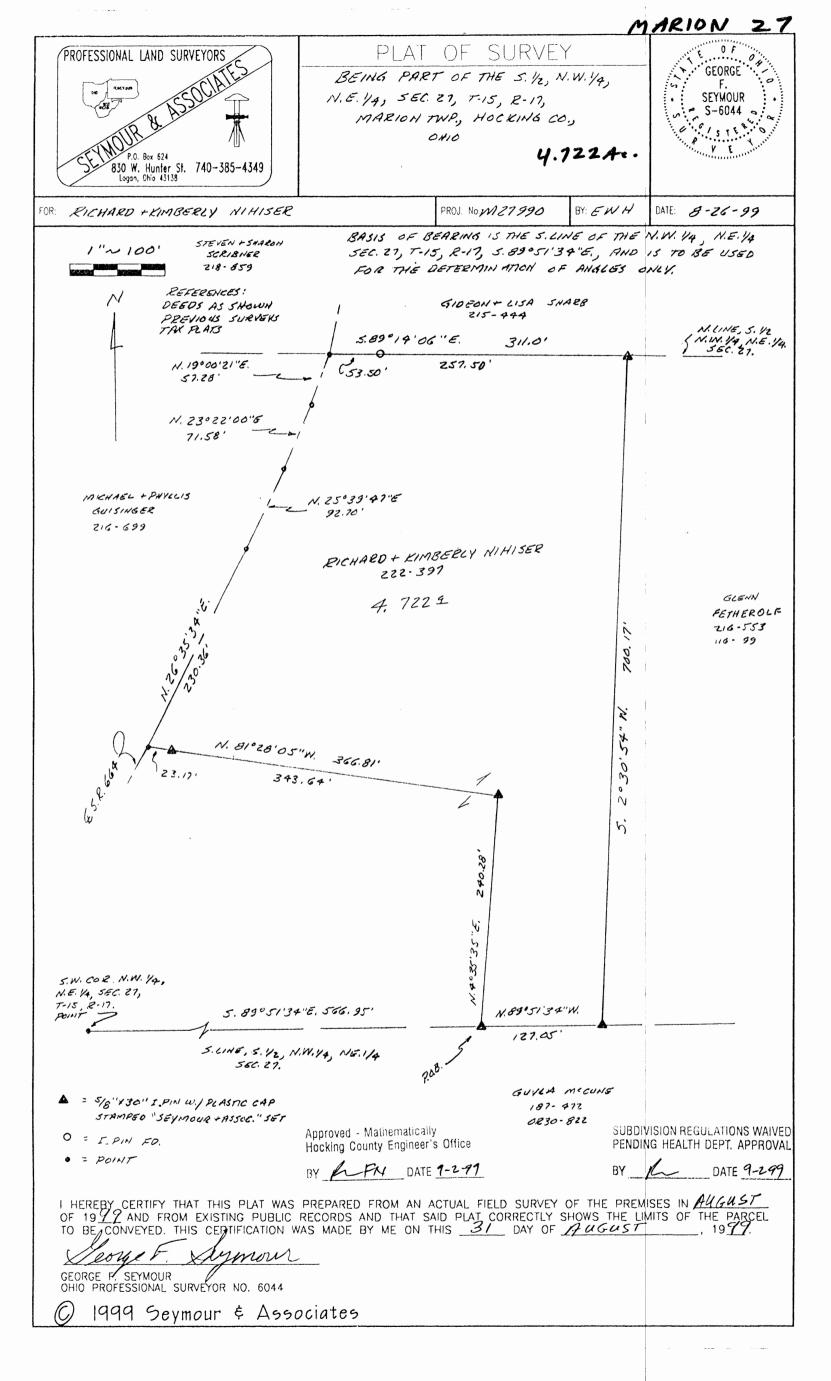
The above described tract was surveyed by George F. Seymour, Ohio Professional Surveyor No. 6044, in August of 1999.

Approved - Mathematically Hocking County Engineer's Office

BY MAN DATE 9-10-94 SUBDIVISION REGULATIONS WAIVED PENDING HEALTH DEPT. APPROVAL

BY M DATE 9-10-9





## EXHIBIT "A"

Being a part of the tract of land that is now or formerly in the name of Richard and Kimberly Nihiser as recorded in Deed Book 222 at page 397, Hocking County Recorder's Office, said tract being a part of the south half of the northwest quarter of the northeast quarter of Section 27, T15N, R17W, Marion Township, Hocking County, State of Ohio, and being more particularly described as follows:

Beginning for reference at a point taken to be the southwest corner of the northwest quarter of the northeast quarter of Section 27, T15N, R17W;

Thence South 89 degrees 51 minutes 34 seconds east a distance of 566.95 feet to a 5/8" X 30" iron pin with a plastic identification cap set for the principal place of beginning of the tract herein described;

Thence North 04 degrees 35 minutes 35 seconds East a distance of 240.28 feet to a 5/8" X 30" iron pin with a plastic identification cap set;

Thence North 81 degrees 28 minutes 05 seconds West passing through a 5/8" X 30" iron pin with a plastic identification cap set at 343.64 feet, going a total distance of 366.81 feet to a point in the center of State Route 664;

Thence along the center of State Route 664, the following four courses:

- 1. North 26 degrees 35 minutes 34 seconds East a distance of 230.36 feet to a point;
- 2. North 25 degrees 39 minutes 47 seconds East a distance of 92.70 feet to a point;
- 3. North 23 degrees 22 minutes East a distance of 71.58 feet to a point, and;
- 4. North 19 degrees 00 minutes 21 seconds East a distance of 57.28 feet to a point on the north line of the south half of the northwest quarter of the northeast quarter of Section 27, and the grantor's northwest corner;

Thence along the grantor's north line and the north line of the south half of the northwest quarter of the northeast quarter, leaving the center of said road, South 89 degrees 14 minutes 06 seconds East passing through an iron pin found at 53.50 feet, going a total distance of 311.00 feet to a 5/8" X 30" iron pin with a plastic identification cap set on the northeast corner of the grantor;

Thence along the east line of the grantor, South 02 degrees 30 minutes 54 seconds West a distance of 700.17 feet to a 5/8" X 30" iron pin with a plastic identification cap set on the southeast corner of the grantor on the south line of the northwest quarter of the northeast quarter of Section 27;

Thence along said south line, North 89 degrees 51 minutes 34 seconds West a distance of 127.05 feet to the principal place of beginning containing 4.722 acres, more or less, and subject to the right-of-way of State Route 664 and all easements of record.

All 5/8" X 30" iron pins with plastic identification caps set and found are stamped "Seymour & Associates".

The bearings used in the above described tract were based on the south line of the northwest quarter of the northeast quarter of Section 27, T15N, R17W, as bearing South 89 degrees 51 minutes 34 seconds East and are for the determination of angles only.

The above described tract was surveyed by George F. Seymour, Ohio Professional Surveyor No. 6044, in August of 1999.

Approved - Mathematically Hocking County Engineer's Office

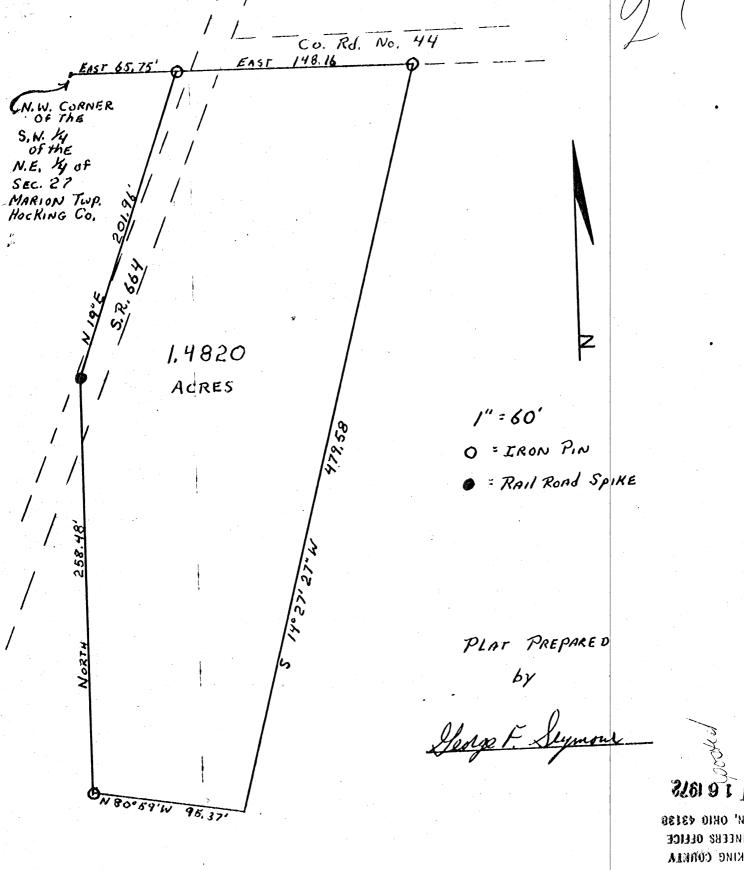
BY Jufu DATE 9-2-99

SUBDIVISION ACCOUNTIONS WHIVED PENDING HEALTH BEZT, AZTROVAL

BY 44 DATE 9-2-99



Marion 2.7.300 Co. Rd. No. 44 EAST 65.75' N. W. GORNER S.W. 14 Of the 1065 • 750 N.E. 14 of Sec. 27 MARION TWP. .1441 ACRE 65 . 751 209.043 999 • 998 0.000 0.000  $0 \cdot 0 0 0$ 0.000 = 30' 1000 - 003 0.003 0.001 0 0 0 0 0 Plat PREPARES RAIL ROAD SPIKE 29 • 000 37 . 0000 ធ•១៩០ 0.003 459 • 670 6277 - 275



Stel 9 t 198

FORW ONIO 43138 FREINCERS OFFICE HOCKING CONKIA



SURUEY FOR: JERRY

EXHIBIT

LARGENT

#### EXHIBIT "A"

Being a part of the tract of land that is now or formerly in the name of Herman Farmer as recorded in Deed Book 211 at page 721 and Deed Book 79 at page 297, Hocking County Recorder's Office, said tract being situated in the northeast quarter of the northwest quarter of Section 27, T15N, R17W, Marion Township, Hocking County, State of Ohio and more particularly described as follows:

Beginning at a stone found on the northeast corner of the northeast quarter of the northwest quarter of Section 27 from which an iron pin with a plastic identification cap found bears, South 0 degrees 01 minute 25 seconds East a distance of 25.74 feet;

Thence along the east line of the northwest quarter and the west line of Fractional Lot No. 7, South 0 degrees 14 minutes 08 seconds West a distance of 626.92 feet to a point from which an iron pin with a plastic identification cap found bears, West a distance of 2.36 feet;

Thence leaving said east line and the west line of Fraction Lot 7 and with a new line, North 87 degrees 56 minutes 18 seconds West a distance of 150.07 feet to a 5/8" iron pin with a plastic identification cap set;

Thence North 0 degrees 14 minutes 08 seconds East a distance of 621.23 feet to a 5/8" iron pin with a plastic identification cap set in Township Road No. 412 and the north line of Section 27;

Thence along the north line of Section 27, North 89 degrees 53 minutes 18 seconds East a distance of 150.00 feet to the place of beginning, containing 2.1490 acres, more or less, and subject to the right of way of Township Road No. 412 and all easements of record.

The bearings used in the above described tract were derived from a previous survey and are for the determination of angles only.

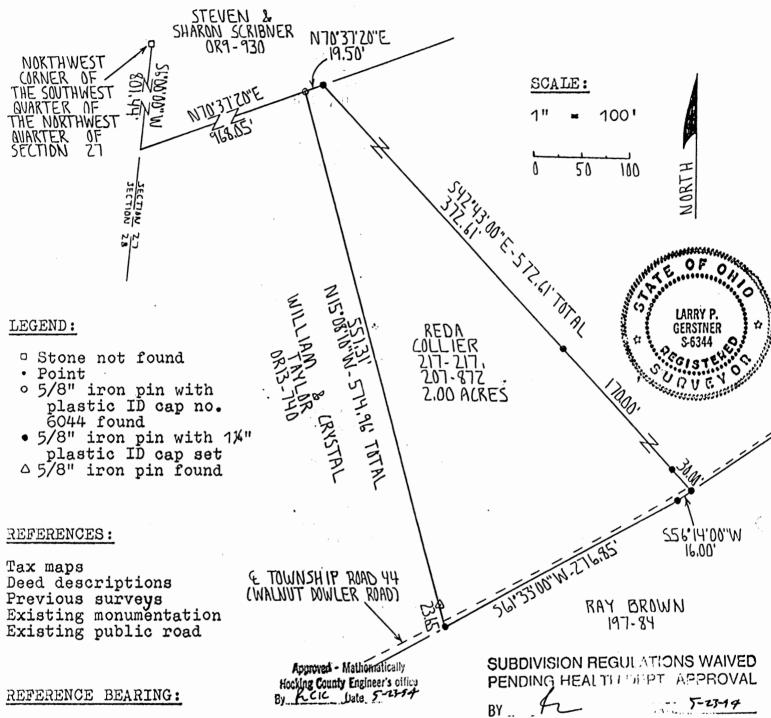
The above described tract was surveyed by George F. Seymour, Ohio Professional Surveyor No. 6044, July 27, 1992.

Approved • Mathematically
Hocking County Engineer's office
By Appload Date 7-30-9 Z

CONDITIONAL APPROVAL/TRANSFER-Not to be used as separate building site or transferred as an independent parcel in the future without Planning Commission and/or health Dept. approval.

# PLAT OF A 2.00 ACRE TRACT FOR JASON CLIFTON MARION 27

Situated in Marion Township, Hocking County, Ohio; being part of the Southwest quarter of the Northwest quarter of Section 27, Township 15, Range 17.



A previous survey by registered surveyor no. 753 done June 30, 1967 making the West line of Section 27 South 6 degrees 00 minutes 00 seconds West.

I hereby certify that an actual survey was made under my supervision of the premises shown hereon on the 19th day of May, 1994 and that the plat is a correct appropriation of the premises as described by said survey.

LOGAN-HOCKING COUNTY

Registered Surveyor No. 6344

Surbate by: Larry P. Gerstner - Engineering and Surveying 119 West Main St., Logan, Ohio 43138 385-4260

#### SURVEY DESCRIPTION OF A 2.00 ACRE TRACT FOR JASON CLIFTON

Situated in Marion Township, Hocking County, Ohio; being part of the Southwest quarter of the Northwest quarter of Section 27, Township 15, Range 17; and being more particularly described as follows:

Commencing for reference at a stone not found at the corner of the Southwest quarter of the Northwest quarter of Section 27; thence with the West line of Section 27 South 6 degrees 00 minutes 00 seconds West a distance of 801.44 feet to a point; thence leaving the West line of Section 27 North 70 degrees 37 minutes 20 seconds East a distance of 968.05 feet to a 5/8" iron pin with plastic ID cap no. 6044 found and being the point of Beginning of the tract of land to be described:

thence continuing North 70 degrees 37 minutes 20 seconds East a distance of 19.50 feet to a 5/8" iron pin set;

thence South 42 degrees 43 minutes 00 seconds East a distance of 572.61 feet to a 5/8" iron pin set in the South occupied edge of Township Road 44, Walnut Dowler Road, and passing 5/8" iron pins set a distances of 372.61 feet and 542.61 feet;

thence with said South occupied edge of Township Road following two bearings and distance's:

- 1) South 56 degrees 14 minutes 00 seconds West a distance of feet to a 5/8" iron pin set;
- 2) South 61 degrees 33 minutes 00 seconds West a distance of 276.85 feet to a 5/8" iron pin set;

thence leaving said Township Road 44 North 15 degrees 08 minutes 10 seconds West a distance of 574.96 feet to the point of beginning, passing a 5/8" iron pin found at a distance of 23.65 feet, and containing 2.00 acres more or less, subject to the public easement of said Township Road 44 and any private easements of record.

The above 2.00 acre survey is intended to describe part of the 6.964 acre surveyed tract as deeded to Reda Collier, deed reference Volumes 207 and 217, Pages 872 and 217, Hocking County Recorder's Office. was based upon information obtained survey from tax maps, descriptions, previous surveys, existing monumentation, and an existing public road. The reference bearing for this survey is a previous survey by registered surveyor no. 753 done June 30, 1967 making the West line of Section 27 South 6 degrees 00 minutes 00 seconds West. All iron pins set by this survey are capped by a 1-1/4" plastic identification cap. above described property was surveyed by Larry P. Gerstner, Registered Surveyor No. 6344, on May 19, 1994.

> APPROVED LOGAN-HOCKING COUNTY HEALTH DEPT.

JUN 1 6 1994 M HM

Survey by:

Larry P. Gerstner - Engineering and Surveying 119 West Main Street, Logan, Ohio 43138 385-4260

Approved - Mathematically Hocking County Engineer's office By LL Date 5-27-14

LARRY P.

SUBDIVISION REGULATIONS WAIVED PENDING HEALTH DEPT. APPROVAL

DATE 5-23-54

stone NW Cor JW14 NW14 JEC 27 584º 00'E 617.26' N70 104.60 6,10 0424 1160 To Stantayle N 46° 40 € 11.9' 112" Buch N23 W 10.4' 6" Wild Chary 52° 30'89' 5" Ironwood 521'E 10.3'

Donated, June 1982, by ALBERT W. SEABRIGHT, P.E., P.S. COUNTY ENGINEER 1949 - 1964

1.

SURVEY for Edgar Henderle

PH SWY NWY SEC 29

Marion Try. Hocking County Ohio

June 13.301967

alberty suprison

## H. FARMER SELL OUT to STANLEY HENDERLE SW<sup>1</sup>4 NW<sup>1</sup>4 Sec. 27, Marion

Being a part of the Southwest quarter of the Northwest quarter of Section 27, Marion Township, T15N, R17W, Hocking County and State of Ohio, and further described as commencing at the stone at the northwest corner of said Southwest quarter of the Northwest quarter; thence South 6 degrees - 00 minutes West 537.53 feet; thence South 84 degrees - 00 minutes East 617.26 feet to an iron pin and the place of beginning for the tract of land herein conveyed; thence South 7 degrees - 34 minutes East 636.08 feet to an iron pin in the township road; thence on the center line of said township road South 62 degrees - 50 minutes West 20.76 feet to a spike, a 12-inch Birch bears North 23 degrees West 10.4 feet and a six-inch Wild Cherry bears South 2 degrees - 30 minutes East 9 feet; thence continuing on said center line, South 77 degrees - 16 minutes West 181.36 feet to a spike, a five-inch Ironwood bears South 21 degrees East 10.3 feet; thence leaving said township road North 7 degrees - 35 minutes West 617.77 feet to an iron pin; thence North 70 degrees - 42 minutes East 204.60 feet to the place of beginning, containing 2.8929 Acres, more or less, but subject to the rights of the public road.

The description herein was prepared from survey by Albert Seabright June 13-30, 1967.

Donated, June 1982, by ALBERT W. SEABRIGHT, P.E., P.C. COUNTY ENGINEER 1949 - 1964

Stone NATO SWY NATO Sec 29 Marron Top

5×40 00 € 617.26

Donated, June 1982, by ALBERT W. SEABRIGHT, P.E., P.S. COUNTY ENGINEER 1949 - 1964 Stantog Handerte Trangular Parcel abotting 2.89ac Track on East, Manus Top Mackinglandy by AN Seaboget Soly 2.6 1968

# STANLEY HENDERLE Pt. SW4 NW4, Sec. 27, Marion

Being a part of the Southwest Quarter of the Northwest Quarter of Section 27, Marion Township, T15N, R17W, Hocking County and State of Ohio, and further described as commencing at the stone set at the northwest corner of said quarter quarter: thence South 6 degrees -00 minutes West 537.53 feet to a point; thence South 84 degrees -00 minutes East 617.26 feet to an iron pin set at the northeast corner of a 2.8929 acre tract of land and the place of beginning for the parcel of land herein conveyed; thence on the east line of said tract, South 7 degrees - 34 minutes West 636.08 feet to an iron pin set in the center line of the Township Road and being the southeast corner of said tract; thence on said center line of the Township Road North 62 degrees - 50 minutes East 100 feet to an iron pin, a 12" blazed Beech bears North 88 degrees - 15 minutes East 22 feet; thence North 16 degrees - 27 minutes - 15 seconds West 609.85 feet to the place of beginning, containing 0.6878 acres, more or less, but subject to the rights of said Township Road.

The description for the parcel of land herein conveyed was prepared from survey by Albert Seabright, July 2-6, 1968.

> Donated, June 1982, by ALBERT W. SEABRIGHT, P.E., P.S. COUNTY ENGINEER 1949 - 1964

Lyon of Down Hende

Pt. SWA NWA, Sec. 27, Marion 411-01 Hary and

Being a part of the Southwest Quarter of the Northwest Quarter of Section 27, Marion Township, T15N, R17W, Hocking County and State of Ohio, and further described as commencing at the stone set at the northwest corner of said quarter quarter; thence South 6 degrees 00 minutes West 537.53 feet to a point; thence South 84 degrees -00 minutes East 617.26 feet to an iron pin set at the northeast corner of a 2.8929 acre tract of land and the place of beginning for the parcel of land herein conveyed; thence on the east line of said tract, South 7 degrees - 34 minutes West 636.08 feet to an iron pin set in the center line of the Township Road and being the southeast corner of said tract; thence on said center line of the Township Road North 62 degrees - 50 minutes East 100 feet to an iron pin, a 12" blazed Beech bears North 88 degrees - 15 minutes East 22 feet; thence North 16 degrees - 27 minutes - 15 seconds West 609.85 feet to the place of beginning, containing 0.6878 acres, more or less, but subject to the rights of said Township Road.

The description for the parcel of land herein conveyed was prepared from survey by Albert Seabright, July 2-6, 1968.

· V

Stork 170 DIWCOT 5W"4NW"6 50027 (25) دد" P+5W4NW6 50629 Marion Twp. 19.2549±ac "Elm. Eira Tree 2.00' 10 Beach N 11 4 E 14.9. 8'Beach NL9:30W 129' 0 2750 Market 8"W.Oak 368-15'E 13.4 34 556° 52'W 195.73' Spiks 362° 50 W112,08' Survey for Edgar Henderle Part SW' NW 4 Jec 27 Marion Tryp Hecking Good Obis Donated, June 1982, by ALBERT W. SEABRIGHT, P.E., P.S COUNTY ENGINEER 1949 - 1964 وَحِدْ مُ

### H. FARMER SELL OUT to EDGAR HENDERLE Pt. SW4 NW4 Sec. 27, Marion

Being a part of the Southwest quarter of the Northwest quarter of Section 27, Marion Township, TL5N, R17W, Hocking County and State of Ohio, and further described as commencing at the stone at the northwest corner of said Southwest quarter of the Northwest quarter: thence South 6 degrees - 00 minutes West 801.14 feet to a 10-inch Elm tree and the place of beginning for the tract of land herein conveyed, an iron pin bears South 6 degrees West 2 feet, (said iron pin is witnessed by a 12-inch Hickory tree, South 29 feet); thence from said 10-inch Elm tree, North 70 degrees - 37 minutes - 20 seconds East 1226.63 feet to a stake; thence North 51 degrees - 15 minutes East 460.49 feet to a stump in the fence rows; thence South 6 degrees -02 minutes West 711.54 feet to a spike in the center line of the township road; thence on said center line South 56 degrees - 14 minutes West 161.92 feet to an iron pin, a 10-inch Beech bears North 11 degrees - 45 minutes East 14.9 feet and an 8-inch Beech bears North 69 degrees - 30 minutes West 17.9 feet; thence continuing on said center line South 61 degrees - 33 minutes West 361.85 feet to an iron pin, an 8-inch White Oak bears South 68 degrees - 15 minutes East 13.4 feet; thence continuing on said center line two courses. South 56 degrees - 52 minutes West 195.73 feet to a spike, and South 62 degrees - 50 minutes West 112.08 feet to an iron pin; thence North 7 degrees - 34 minutes West 636.08 feet to an iron pin; thence South

70 degrees - 42 minutes West 204.60 feet to an iron pin; thence South 7 degrees - 35 minutes East 617.77 feet to said center line of the township road; thence on said center line couth 70 degrees - 51 minutes West 250.17 feet to a stake; thence North 89 degrees - 14 minutes West 351.18 feet to a stake; thence leaving said center line and on the west line of said Section 27, North 5 degrees - 53 minutes - 23 seconds East 562.68 feet to the place of beginning, containing 19.2549 Acres, more or less, but subject to the rights of the public road.

This description prepared from survey by Albert Seabright June 13-30, 1967.

Donated, June 1982, by ALEERT W. SEABRIGHT, P.E., P.S. COUNTY ENGINEER 1949 - 1964

20.0 15,72 131 35 36 W 245.03 W 78.28.37 101.0 33.87 Ź 0 Ň 7.7512 Acres 56.930 (ST. OF O.R. VOL.9, 96,930) 252.35 œ. LLER° 37 21 W N 0 M. E.P. とうけいけんしょせん VOL. 216, 86.689 38.12 348,36 252.35 JL89° 37 21 W 入 589°37 ZI'W MORNING COOKINSON O.R. VOL. 7, 86,355

200 (SCALE 1'=100)

943 CE /14 (E) 14 (E) 14 (E) 14 (E) 15 (E) = 1200 Par (820. SET) W/10 CAD = 2000 Par (40.)

في

į O.

J.

SE COR OF THE NEW OF THE NWA OF SEC. 27, MARSON TWP.

( IRON THE ( SELVINOWER SET) BINES 51°54 53 E 6.20 FT. FEW WE.)

REFERENCES.

ないるというと

COUSTY TAX 52ATS SEVENS OF RELIAN 1880 PLAT RECORDS DEFIDE (AS MOVED)

Approved Mathematically Hocking County Engineer's office By fy few Date 3-28-96

ALTHORAL APPROVAL/TRANSFERueed as separate building site assured as an independent parcel in Lete without Planning Commission and a realth Dept. approval.

BLAN YOUR COMPON TANK MARCH 15, 1996, 34:

RECENTED SIENTE NO 6803



#### DESCRIPTION OF SURVEY FOR MR. & MRS. STEVEN SCRIBNER

Being a part of a tract of land last transferred in Vol. 9, Pg. 930, Hocking Co. Official Records, situated in the NE 1/4 of the NW 1/4 of Sec. 27, Marion Twp., T-15N, R-17W, Hocking Co., Ohio, and being more particularly described as follows:

Beginning, for reference, at the SE corner of the NE 1/4 of the NW 1/4, said corner being referenced by an iron pin previously set which bears S 1 degree 54' 53" E a distance of 16.20 ft.;

Thence, with the south line of said NE 1/4 of the NW 1/4, N 89 degrees 37' 21" W a distance of 252.35 ft. to an iron pin set on the SW corner of the 1.50 Ac. tract described in Vol. 216, Pg. 699, said pin being the principal place of beginning for the tract herein described;

Thence, continuing with the south line of said NE 1/4 of the NW 1/4, N 89 degrees 37' 21" W a distance of 348.36 ft. to a point;

Thence, with a new line, N 3 degrees 20' 27" W, passing an iron pin set at 38.12 ft., going a total distance of 530. 48 ft. to an iron pin set;

Thence with a series of lines along the south side of a private drive the following four (4) courses:

- 1) N 71 degrees 31' 54" E a distance of 117.44 ft. to an iron pin set;
- 2) N 62 degrees 16' 29" E a distance of 197.07 ft. to an iron pin set;
- 3) N 69 degrees 56' 03" E a distance of 55.50 ft. to an iron pin set;
- 4) N 78 degrees 28' 37" E a distance of 58.28 ft. to an iron pin set;

Thence N 3 degrees 09' 52" W a distance of 19.34 ft. to an iron pin found on the SW corner of a 1.4048 Ac. tract described in O.R. Vol. 6, Pg. 105;

Thence, with the south line of said 1.4048 Ac. tract and an extension thereof, S 87 degrees 45' 59" E a distance of 246.31 ft. to an iron pin previously set on the SW corner of the 2.1129 Ac. tract described in Vol. 218, Pg. 259;

Thence, with the east line of said NE 1/4 of the NW 1/4, S 0 degrees 41' 38" W a distance of 438.87 ft. to a point on the NE corner of the previously cited 1.50 Ac. tract;

Thence with the north and west lines of said 1.50 Ac. tract the following two (2) courses:

- 1) N 89 degrees 37' 21" W a distance of 252.35 ft. to a point;
- 2) S 0 degrees 41' 38" W a distance of 264.00 ft. to the principal place of beginning, containing 7.7512 acres, more or less, and being subject to all valid easements.

Cited bearings are based on the bearing system of the 9.6763 acre tract described in Vol. 215, Pg. 444.

Iron pins described as being set are 5/8" X 30" with an attached plastic identification cap.

Iron pins described as previously set are  $1/2"\ X\ 30"$  with an attached plastic identification cap.

The above description is the result of an actual survey made by Michael P. Berry, Ohio Registered Surveyor No. 6803, on March 15, 1996.

Approved Mathematically
Hocking County Engineer's office

Date 3-28-96

in a superctal building site and account independent parcel in the sufficient Planning Commission and/or building approval.

Michael P. Berry

#680

#### DESCRIPTION OF EASEMENT

Being a non-exclusive easement for the purpose of ingress & egress across part of a tract described in Vol. 9, Pg. 930, Hocking Co. Official Records, situated in the NE 1/4 of the NW 1/4 of Sec. 27, Marion Twp., T-15N, R-17W, Hocking Co., Ohio. The boundaries of said easement are described as follows:

Beginning at an iron pin found on the SW corner of the 1.4048 Ac. tract described in 0.R. Vol. 6, Pg. 105;

Thence, with the south line of said tract and an extension thereof, S 87 degrees 45' 59" E a distance of 246.31 ft. to an iron pin previously set on the east line of the NE 1/4 of the NW 1/4;

Thence, with said east line, S 0 degrees 41' 38" W a distance of 20.00 ft. to a point;

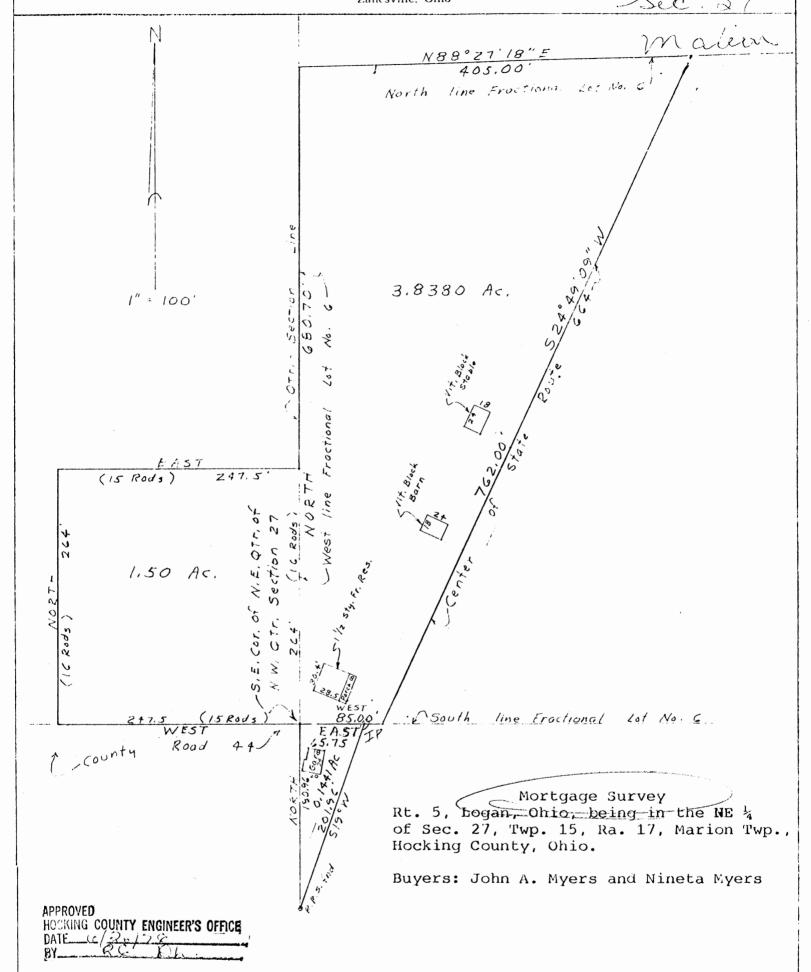
Thence, N 87 degrees 35' 38" W a distance of 245.03 ft. to an iron pin set; Thence, N 3 degrees 09' 52" W a distance of 19.34 ft. to the place of beginning, containing 0.1107 acres, more or less.

The above description is the result of an actual survey made by Michael P. Berry, Ohio Registered Surveyor No. 6803, on March 15, 1996.

Michael P. Berry

#6803

Jerry L. Gamble REGISTERED SURVEYOR 1245 Blue Avenue Zanesville, Ohio Foldre



I hereby certify that the foregoing plat was prepared from an actual survey of the premises; that the same shows the location of the boundaries and all improvements thereon; that the dimensions of the improvements and the location thereof with respect to the boundaries are shown; that there are no encroachments by improvements appurtenant to the adjoining premises upon subject premises, nor from subject premises unless shown on the plat; and that any easements apparent from a visual inspection are delineated thereon. Iron pins are not set unless shown. For mortgage loan and title insurance purposes only.

DATE: 6 1 78

Jerry Lee Gamble, Registered Surveyor
No. 5737

of said Section No. 27; thence West 15 rods; thence North 16 rods; thence East 15 rods; thence South 16 rods to the place of beginning, containing 1.5 acres, more or less.

Tract 3: Being a part of Fractional Lot No. 6, Section 27, Township No. 15, Range No. 17, and being all of that part of said Fractional Lot as lies west of the State Road leading from the Falls of Hocking to Geneva, containing 3.94 acres.

Said tract now more accurately described as follows pursuant to survey of Jerry Lee Gamble, Registered Surveyor No. 5737, on June 1, 1978:

Tract 3: Being a part of the Northwest Quarter of the Northeast Quarter of Section 27, Township 15, Range 17, and more particularly described as follows:

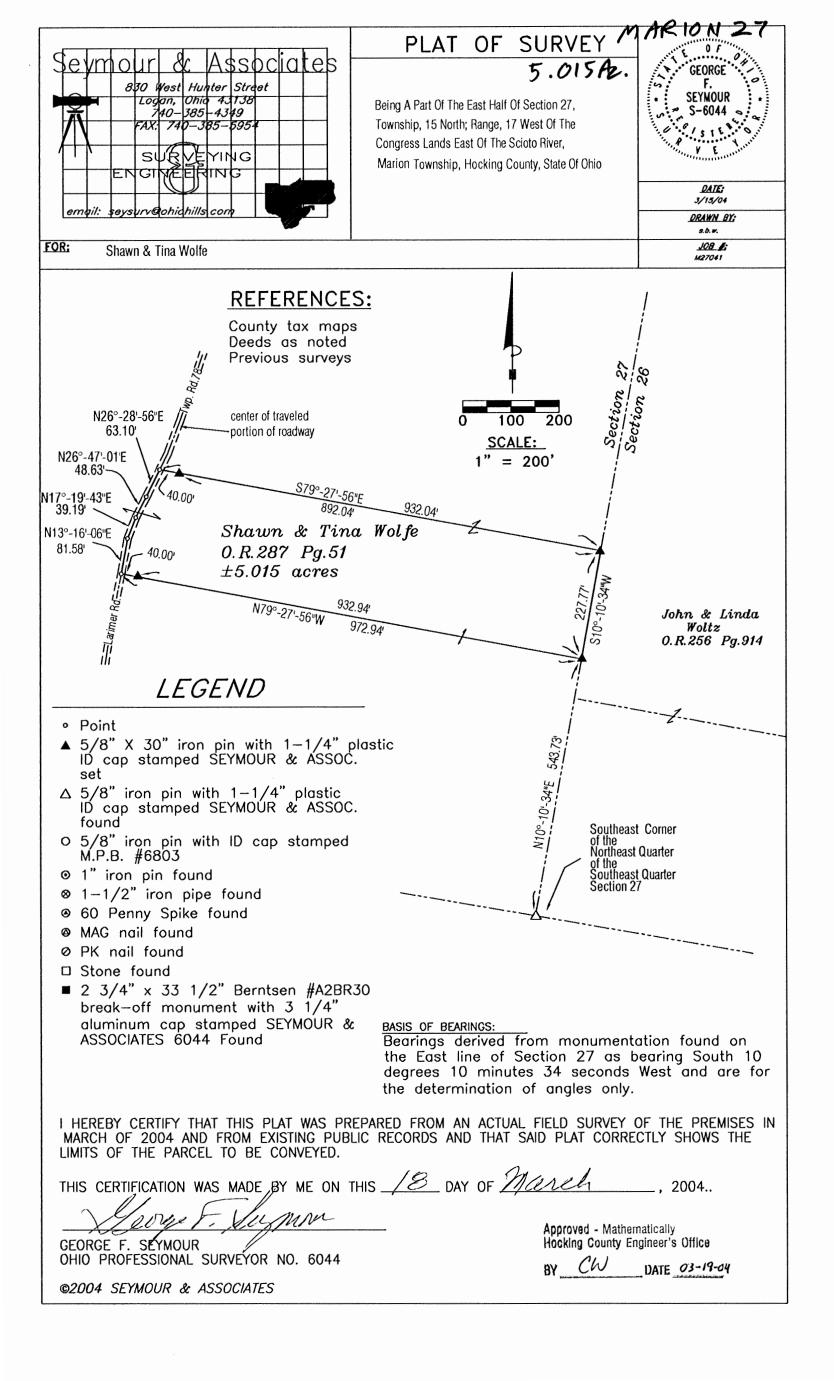
Beginning at the Southwest corner of said Northwest Quarter which point is also the Southwest corner of Fractional Lot No. 6: thence North along the Quarter Section line 680.70 feet to the Northwest corner of said Fractional Lot No. 6; thence North 88° 27' 18" East and along the northerly line of Fractional Lot No. 6 a distance of 405.00 feet to a point in the center of State Route No. 664; thence South 24° 49' 09" West along said centerline 762.00 feet to a point on the south line of said Fractional Lot No. 6; thence West along the south line of Fractional Lot No. 6 a distance of 85.00 feet to the Place of Beginning, containing 3.8380 acres, more or less.

SUBJECT to all legal highways and all easements of record.

Approx.

TICE

APPROVED
HOCKING COUNTY ENGINEER'S OFFICE
DATE 4/20/78



# EXHIBIT "A" 5.015 ACRE TRACT

Being a part of the tract of land that is now or formerly in the name of Shawn and Tina Wolfe, as recorded in Official Record 287 at page 51, Hocking County Recorder's Office, said tract being part of the East half of Section 27, T15N, R17W, Marion Township, Hocking County, State of Ohio, and being more particularly described as follows:

Beginning at a 5/8" X 30" iron pin with a 1 1/4" plastic identification cap stamped "Seymour & Associates" set on the East line of Section 27, and the Grantor's East line, from which a 5/8" iron pin with a 1 1/4" plastic identification cap stamped "Seymour & Associates" found on the Southeast corner of the Northeast quarter of the Southeast quarter of Section 27 bears, South 10 degrees 10 minutes 34 seconds West a distance of 543.73 feet;

Thence leaving the Grantor's East line, and with new lines through the Grantor's land, North 79 degrees 27 minutes 56 seconds West, passing through a 5/8" X 30" iron pin with a 1 1/4" plastic identification cap stamped "Seymour & Associates" set at 932.94 feet, going a total distance of 972.94 feet to a point in the center of the traveled portion of Larimer Road (Township Road 78);

Thence along the center of the traveled portion of said road, the following four courses:

- 1. North 13 degrees 16 minutes 06 seconds East a distance of 81.58 feet to a point;
- 2. North 17 degrees 19 minutes 43 seconds East a distance of 39.19 feet to a point;
- 3. North 26 degrees 47 minutes 01 second East a distance of 48.63 feet to a point, and;
- 4. North 26 degrees 28 minutes 56 seconds East a distance of 63.10 feet to a point;

Thence leaving the center of the traveled portion of said road, with a new line through the Grantor's land, South 79 degrees 27 minutes 56 seconds East, passing through a 5/8" X 30" iron pin with a 1 1/4" plastic identification cap stamped "Seymour & Associates" set at 40.00 feet, going a total distance of 932.04 feet to a 5/8" X 30" iron pin with a 1 1/4" plastic identification cap stamped "Seymour & Associates" set on the East line of Section 27 and the Grantor's East line;

Thence along the East line of Section 27, and the Grantor's East line, South 10 degrees 10 minutes 34 seconds West a distance of 227.77 feet to the point of beginning containing 5.015 acres, more or less, and subject to the right-of-way of Larimer Road (Township Road 78) and all easements of record.

The bearings used in the above described tract were based on monumentation found on the East line of Section 27 as bearing, South 10 degrees 10 minutes 34 seconds West and are for the determination of angles only.

The above described tract was surveyed by George F. Seymour, Ohio Professional Surveyor No. 6044, in March of 2004.

George F. Seymour, P.S. 6044

Date

Seymour & Asso 830 W. Hunter St. Logan, Ohio 43138 (740) 385-4349

Approved - Mathematically Hooking County Engineer's Office

DATE 03-19-04

BEING A PART OF THE SE'A OF THE SWIA OF SEC. 27, MARION TUP. , T-15N. R-17W, HOCKING CO., OHTO NOTE CLEEN BERRICE ARE PROPED ON THE MORN LIVE OF THE SULLY AS RUNING DUE FACT OWEST. C. SPACKEY VOL. 221,86.347 DEW COR OF THE SELA OF (176) BENS 415°53'29"E THE SWIA OF SEC. 27, T-15X, R-17W 3.31 FT. FRUM CUE.) 260,00,00 E 222.92 G. WRELTMOSE VOL. 116, PG.71 3.8426 Ac. (St. OF VOL. 116, PE. 71) (SCALE: 1"=100.) 0 = 90:X20" 2201 SIN (5) WID CAE (DECON ENDS 4) 2 / (2400:000) / 5 (END ENSE. 4) ⊕ = 1/2" × 30, 2000 DZr (SIZEN. SEL) W/2D CAP 0/168.02 REFERENCED: COUNTY TAX PLATS JURIANS OF RECORD DEEDO (AS NOTED) BLAT PRESIDEN LADES TALR DEC. 8, 1997, BY:

## DESCRIPTION OF SURVEY FOR MR. & MRS. LLOYD WRENIMORE

Being a part of a tract of land last transferred in Vol. 116, Pg. 71, Hocking Co. Deed Records, situated in the SE 1/4 of the SW 1/4 of Sec. 27, Marion Twp., T-15N, R-17W, Hocking Co., Ohio, and being more particularly described as follows:

Beginning at the NW corner of said SE 1/4 of the SW 1/4;

Thence, with the north line of said quarter-quarter section, N 90 degrees 00' 00" E, passing an iron pin previously set at 5.19 ft., going a total distance of 555.85 ft. to a point, said point being referenced by an iron pin set which bears N 15 degrees 53' 29" E a distance of 3.31 ft.;

Thence with a series of new lines the following four (4) courses:

- 1) S 15 degrees 53' 29" W a distance of 330.59 ft. to an iron pin set;
- 2) S 83 degrees 35' 17" W a distance of 122.68 ft. to an iron pin set;
- 3) N 89 degrees 48' 06" W a distance of 179.22 ft. to an iron pin set;
- 4) N 84 degrees 17' 09" W, passing an iron pin set at 168.02 ft., going a total distance of 171.45 ft. to a point on the west line of said SE 1/4 of the SW 1/4;

Thence, with said west line, N 1 degree 10' 04" E a distance of 314.03 ft. to the place of beginning, containing 3.8426 acres, more or less, and being subject to all valid easements.

Cited bearings are based on the north line of the SE 1/4 of the SW 1/4 as running due East & West.

All iron pins described as being set are 5/8" X 30" with an attached plastic identification cap.

All iron pins described as being previously set are 1/2" X 30" with an attached plastic identification cap.

The above description is the result of an actual survey made by Michael P. Berry, Ohio Registered Surveyor No. 6803, on December 8, 1997.

Michael P. Berry

#6803

Approved Mathematically
Hocking County Engineer's office
Engineer's Office
Date 1-24.78

SUBDIVISION REGULATIONS WAIVED PENDING HEALTH DEPT. APPROVAL

BY Aa. Co. Planninglam, DATE 12-22-97

#### DESCRIPTION OF 40.0 FT. WIDE EASEMENT

Being a non-exclusive 40.0 ft. wide easement for the purpose of ingress & egress across part of a tract described in Vol. 116, Pg. 71, situated in the SE 1/4 of the SW 1/4 of Sec. 27, Marion Twp., T-15N, R-17W, Hocking Co., Ohio. The centerline of said easement is described as follows:

Beginning at a point in the center of a private roadway from which the NW corner of said SE 1/4 of the SW 1/4 bears N 15 degrees 53' 29" E a distance of 319.05 ft. and N 90 degrees 00' 00" W a distance of 555.85 ft.;

Thence with the center of said roadway the following three (3) courses:

- 1) S 58 degrees 23' 00" E a distance of 20.23 ft. to a point;
- 2) S 87 degrees 23' 16" E a distance of 80.50 ft. to a point;
- 3) S 76 degrees 00' 16" E a distance of 33.16 ft. to a point of termination in the center of Co. Rd. No. 42.

The above description is the result of an actual survey made by Michael P. Berry, Ohio Registered Surveyor No. 6803, December 8, 1997.

Approved Mathematically Hocking County Engineer's office MB Date 1-3098

Michael P. Berry

#6803

IP. wit to Post NN Cor Sec 34 589-18'E 1,50 587-18 E 120 12 viltnessed by
18" Black Oak 5349 15 E 2280
12" Maple 535. 15W 38.8" Lines. Do Nota. Cross When Drawn North Line Sec 34 1 BA2-18-07" W 267.30 1.581 N 63°-36'- 35"W 1231.46' 560 421-36"W 26,581 Roy Brown Jr. Jell-out Pt 11 W' 4 Sec 36 and 39.0821 Ret 5 mall Rand swile Sac 27 0147 ± Marion Trop Noching County ofin 39.552101 & 1 Apr 27- June 19 1972 N31°33'-03"E-19.20' DIP wit 18" B.Ook 506". 30'W 29.3' N 13º 57: 482 352.92 79.20 121.081 113,0384:42-19" 501° 50'-06'E E. Trasura Walber Co Road Nows 216.73.16 N 1:26-23'E 17.921 SWG. NWENWY stone to 1141 Cor Post. NG-541-08'E 1316.16

ALDER'S W. SEADINGHT MINING ENGINEER LOGAN, OHIO



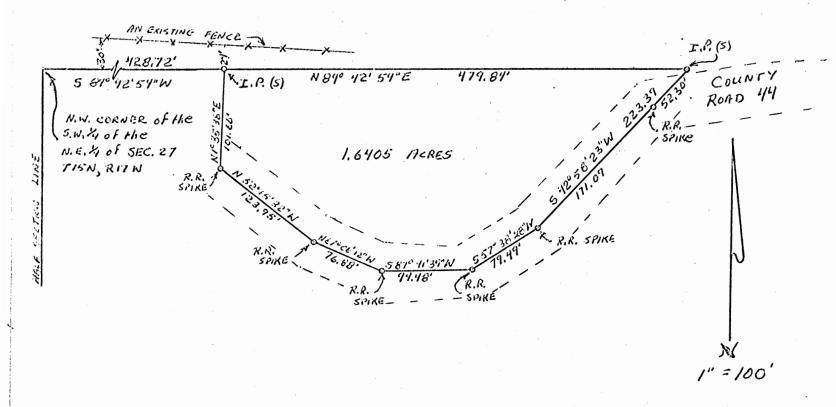
Roy Brown, Jr. Sellout
Pt. NW Sec. 34 & Pt. SW Sec. 27, Marion Twp.
Hocking County, Ohio

Being a part of the Northwest Quarter of Section 34 and a part of the Southwest Quarter of Section 27, Marion Township, T15N, R17W, Hocking County and State of Ohio, and more particularly described as beginning at the post set at the northwest corner of said Section 34, an iron pin bears South 84 degrees - 18 minutes - 02 seconds East 1.58 feet and the southwest corner of the northwest quarter of the northwest quarter bears South 6 degrees -54 minutes - 08 seconds West 1316.16 feet, (the said iron pin is witnessed by an 18-inch Black Oak South 34 degrees - 15 minutes East 22.8 feet and a 12-inch Maple bears South 35 degrees - 15 minutes West 38.8 feet); thence from said post South 6 degrees - 54 minutes - 08 seconds West 664.15 feet to a point; thence South 55 degrees - 26 minutes - 16 seconds East 181.62 feet to an iron pin witnessed by an 18-inch Black Oak South 26 degrees -30 minutes West 29.3 feet, and passing an iron pin at 9.26 feet; thence South 46 degrees - 23 minutes - 02 seconds West 186.00 feet to the center line of County Road No. 42 and passing a fence post at 141.58 feet; thence on the said center line of the road three courses - South 75 degrees - 20 minutes - 03 seconds East 328.61 feet, South 83 degrees - 43 minutes - 29 seconds East 456.14 feet and South 77 degrees - 15 minutes - 06 seconds East 434.41 feet to a point; thence leaving said road North 8 degrees - 44 minutes East 18.30 feet to an iron pin marking the west line of the parcel of land conveyed to Tim & Jan Jones, Volume 133, Page 507; thence on said west line North 14 degrees - 03 minutes - 56 seconds East 232.40 feet to

an iron pin; thence on the north line of said parcel South 84 degrees - 42 minutes - 19 seconds East 216.73 feet to an iron pin in said road; thence North 1 degree - 26 minutes - 23 seconds East 17.92 feet to a point in the center line of said road; thence again on the said center line of the road four courses - South 84 degrees - 50 minutes - 08 seconds East 352.92 feet; North 73 degrees - 57 minutes - 48 seconds East 79.20 feet; North 31 degrees -33 minutes - 03 seconds East 79.20 feet and North 10 degrees - 21 minutes -06 seconds East 644.13 feet to an iron pin set for the northeast corner of the tract herein conveyed; thence along the fence, North 83 degrees - 36 minutes - 35 seconds West 1231.46 feet to a stone; thence South 6 degrees -42 minutes - 36 seconds West 26.53 feet to a stone on the north line of said Section 34; thence continuing along said fence North 84 degrees - 18 minutes - 02 seconds West 767.30 feet to the said post, the place of beginning, and passing the first cited iron pin at 765.72 feet; containing 39.5521 acres, more or less, of which 39.0821 acres are in said Section 34 and 0.47 acres are in said Section 27, both more or less. Subject to the rights of said county road, and a lane along the west line of tract herein conveyed, and reserving to said Tim and Jan Jones, their heirs and/or assigns, the spring to the north of said parcel recorded in Volume 135, Page 507, and also the rights to use, maintain, repair, or replace the existing underground pipe line from said spring to said parcel, their heirs and assigns, all without remuneration to the grantees herein.

GEORGE F. SEYMOUR & ASSOCIATES
Engineering, Surveying & Mapping Service
1013 West Hunter Street
Logan, Ohio 43138

Phone: 614/335-6150



PART OF THE SOUTHWEST QUARTER OF THE

NORTHEAST QUARTER OF SECTION 27, TISN, RITW

MARION TOWNSHIP, HOCKING COUNTY, OHIO

	SURVEY MADE FOR MR. WILLIAMS BY
anapausii.	REGISTERED SURVEYER NO. 6044
APPROVED HOCKING COUNTY ENGINEER'S OFFICE	REGISTERED SURVEYER NO. 6044
DATE BY	

Marion #27

#### P.O. Box 26

# GEORGE F. SEYMOUR & ASSOCIATES Engineering, Surveying & Mapping Service 1013 West Hunter Street Logan, Ohio 43138

Phone: 614/385-6150

Being a part of the Southwest Quarter of the Northeast Quarter of Section 27, T15N, R17W, Marion Township, Hocking County, Ohio, and more particularly described as follows:

Beginning at an iron pin set on the north line of the Southwest Quarter of the Northeast Quarter of Section 27, T15N, R17W, from which the northwest corner of said quarter, quarter section bears South 89° 42' 54" West 428.72 feet; thence along the north line of said quarter, quarter section North 89° 42' 54" East 479.84 feet to an iron pin; thence leaving said north line and along the center of County Road 44 the following five courses:

- (1) South42° 58' 23" West, passing through a rail road spike at 52.30 feet, going a total distance of 223.39 feet to a rail road spike,
  - (2) South 57° 38' 28" West 79.49 feet to a rail road spike,
  - (3) South 87° 41' 39" West 94.48 feet to a rail road spike,
  - (4) North 67° 06' 12" West 76.88 feet to a rail road spike, and
- (5) North 52% 15' 32" West 123.95 feet to a rail road spike; thence leaving said road North 1° 35' 38" East 101.66 feet to the place of beginning, containing 1.6405 acres, more or less, subject to all legal highways.

The above described tract was surveyed by George F. Seymour, Registered Surveyor No. 6044, February 17. 1976.

10

APPROVED
HOCKING COUNTY ENGINEER'S OFFICE
DATE
BY

GEORGE F. SEYMOUR & ASSOCIATES Phone: 614/385-6150 Engineering, Surveying & Mapping Service 1013 West Hunter Street P.O. Box 26 Logan, Ohio 43138 PART OF THE S.E. "4 OF THE S.W. "4 OF SEC. 27 AND PART OF THE ME. 4 OF THE N.W. 14 OF SEC. 34, T 15N, R 17W, MARJON TWP. HOCKING CO., OHTO 1" = 100' 0 = IRON PIN M = STONE **APPROVED** HOCKING COUNTY ENGINEER'S OFFICE SURVEYED BY 1-31-74

, P.O. Box 26

# GEORGE F. SEYMOUR & ASSOCIATES Engineering, Surveying & Mapping Service 1013 West Hunter Street Logan, Ohio 43138

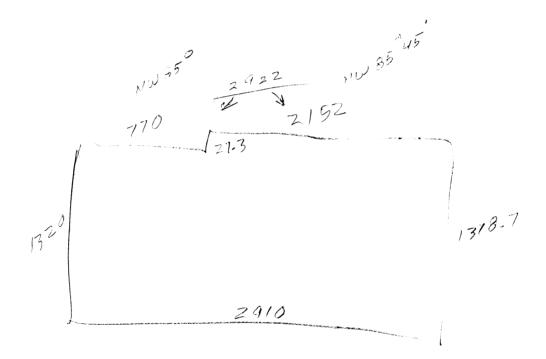
Phone: 614/385-6150

Being a part of the Northwest Quarter of Section 34, and a part of the Southwest Quarter of Section 27, T15N, R17W, Marion Township, Hocking County, Ohio, and more particularly described as follows: Beginning, for reference, at the post set at the northwest corner of Section 34, T15N, R17W; thence with the north line of Section 34 South 84° 18' 02" East 767.30 feet to a stone; thence leaving said north line North 6° 42' 36" East26.53 feet to a stone; thence South 83° 36' 35" East 1231.46 feet to an iron pin in the center of County Road No. 42, said iron pin being the principal place of beginning of the tract herein described; thence with an existing fence South 86° 17' 08" East 910.28 feet to an iron pin; thence South 5° 46' 27" West 149.09 fe feet to an iron pin; thence North 86° 17' 08" West 922.26 feet to an iron pin in the previously mentioned county road; thence along the center of said county road North 10° 21' 06" East 150.00 feet to the principal place of beginning, containing 3.134 acres, more or less, subject to all legal highways.

The above described tract was surveyed by George F. Seymour, Registered Surveyor No. 6044, January 31, 1974.

Containing .5461 acre in Section 27 Containing2.5879 acres in Section 34 3.1340 acres

APPROVED
HJCKING COUNTY ENGINEER'S OFFICE
DATE
BY



Consulting Engineers & Surveyors			
WILLIAM R. SHAW, P.E. GEORGE F. SEYMOUR, P.S.	PHONE 614 - 385-4349	615 WALHONDING AVE. LOGAN, OHIO 43138	
		W COR. OF THE SELA OF THE ELA OF SEC. 27, T-15N, R-17W	
PART OF THE SELA OF THE A	JE/A OF N		
SEC. 27, MARION TWP., HOCKING CONTAINING O. 27414 ACRES	121.4	G. FETHEDOUF	
CALE:)"=100" NORTH		VO116 RS.99	
= IRON PIN(S) = RIR SPIKE(S)	9		
= PK NAZL(S)	14.27°		
	R. HUSTON 200		
	YOL. 126 PG. 638		
	0.00		
	8		
	/ <b>/</b>		
	do under my	Approved - Mathematically Hocking County Engineer's Office	
I hereby certify that an actual survey was ma pervision of the premises shown hereon on the SOME, 1980; and that the plants of the premises as determined by	day of State of the state of th	Date 7-31-80	
urther certify that there are no encroachments eith y boundary line except as shown hereon.	er way across	SUBDIVISION REGULATIONS WAIVED	
Lovey F. Degy	ent la la	PENDING HEALTH DEPT. APPROVAL	
REGISTIED SURVEY NO. 6	5/ 10	BY 7/1 AW DATE 7-31-	
The state of the s	18/2/0	/ "	
9 - 5 - 03 0	18 Z 18		
ROE SOL			
	(a)		

G. STECKERRY YOU HE PG. 597

Marien Sic. 27

# Seymour-Shaw & Associates, Inc.

Consulting Engineers & Surveyors

WILLIAM R. SHAW, P.E. GEORGE F. SEYMOUR, P.S. PHONE 614 - 385-4349 615 WALHONDING AVE. LOGAN, OHIO 43138

Description of Survey for Richard Huston

Being a part of the southeast quarter of the northeast quarter of Section 27, T15N, R17W, Marion Township, Hocking County, State of Ohio, and more particularly described as follows:

Beginning at a point on the north line of the southeast quarter of the northeast quarter of Section 27, T15N, R17W, from which the northwest corner of said quarter quarter section bears South 89° 40° 52" West a distance of 276.65 feet;

Thence with the north line of the southeast quarter of the northeast quarter of said section, North 89° 40' 52" East a distance of 670.03 feet to a 5/8" iron pin;

Thence leaving said north line, South 2° 17' 25" East a distance of 65.71 feet to a railroad spike set in the center of County Road 44;

Thence with the center of said road the following four courses:

- (1) North 76° 08' 35" West a distance of 121.11 feet to a P.K. nail,
- (2) North 81° 07' 56" West a distance of 151.87 feet to a P.K. nail.
- (3) North 88° 44° 27" West a distance of 271.51 feet to a P.K. nail, and
- (4) North 88° 28' 47" West a distance of 133.61 feet to the place of beginning, containing .27414 acre, more or less, subject to the right of way of County Road 44.

The above described tract was surveyed by George F. Seymour, Ohio Registered Surveyor No. 6044, June 12, 1980.

Leony . Segmour

Approved - Mathematically

Hocking County Engineer's Office


B 77 A W Date 7-31-80

SUBDIVISION REGULATIONS WAIVED PENDING HEALTH DEPT. APPROVAL

1 11 AW DATE 7-31-

PLAT OF 9.867 ACRE TRACT FOR DANNY AND MONA GREEN

Situated in Marion Township, Hocking County, Ohio; being part of Fractional Lots 1, 2, and 3 of Section 27 and part of Fractional Lot 2 of Section 34, both of Township 15, Range 17.



### LEGEND:

- 5/8" iron pin found
- △ PK nail set
- PK nail previously set 5/8" iron pin with 14" plastic ID cap set

### REFERENCE BEARING:

South line of Section 27 of Marion Township as North 88 degrees 19 minutes 50 seconds West.

I hereby certify that an actual survey was made under my supervision of the premises shown hereon on the 5th day of January, 1990 and that the plat is a correct representation of the premises as described by said survey. This survey was done on January 31, 1991 by combining two actual field surveys.

Registered Surveyor No. 6344

Survey by: Larry P. Gerstner - Engineering and Surveying 119 West Main St., Logan, Ohio 43138

Situated in Marion Township, Hocking County, Ohio; being part of Fractional Lots 1, 2 and 3 of Section 27 and part of Fractional Lot 2 of Section 34, both of Township 15, Range 17; and being more particularly described as follows:

Beginning at a 5/8" iron pin set at the Southwest corner of Fractional Lot 1 of Section 27;

thence North 1 degree 19 minutes 50 seconds West a distance of 86.28 feet to a 5/8" iron pin found;

thence North O degrees 06 minutes 00 seconds East a distance of 1000.03 feet to a PK nail set in the center of State Route 664 and passing a 5/8" iron pin set at a distance of 925.03 feet;

thence with the center of State Route 664 the following fourteen bearings and distances:

- 1) South  $\overline{2}6$  degrees 26 minutes 20 seconds East a distance of 218.62 feet to a PK nail set;
- 2) South 25 degrees 38 minutes 20 seconds East a distance of 165.91 feet to a PK nail set;
- 3) South 24 degrees 43 minutes 10 seconds East a distance of 199.07 feet to a PK nail set;
- 4) South 26 degrees 50 minutes 10 seconds East a distance of 78.87 feet to a PK nail set;
- 5) South 29 degrees 19 minutes 40 seconds East a distance of 150.93 feet to a PK nail set;
- 6) South 28 degrees 12 minutes 10 seconds East a distance of 56.13 feet to a PK nail set;
- 7) South 25 degrees 14 minutes 20 seconds East a distance of 59.20 feet to a PK nail set;
- 8) South 22 degrees 02 minutes 30 seconds East a distance of 68.02 feet to a PK nail previously set;
- 9) South 21 degrees 44 minutes 20 seconds East a distance of 99.25 feet to a PK nail previously set;
- 10) South 27 degrees 17 minutes 50 seconds East a distance of 69.74 feet to a PK nail previously set;
- 11) South 31 degrees 46 minutes 20 seconds East a distance of 63.18 feet to a PK nail set on the South line of Section 27, from which a 5/8" iron pin set bears North 88 degrees 19 minutes 50 seconds West at a distance of 35.00 feet;
- 12) Continuing South 31 degrees 46 minutes 20 seconds East a distance of 135.30 feet to a PK nail previously set;
- 13) South 37 degrees 22 minutes 50 seconds East a distance of 81.51 feet to a PK nail previously set;
- 14) South 45 degrees 38 minutes 20 seconds East a distance of 24.62 feet to a PK nail set;

thence leaving the center of State Route 664 South 86 degrees 37 minutes 20 seconds West a distance of 671.77 feet to a 5/8" iron pin set and passing a 5/8" iron pin set at a distance of 25.00 feet;

thence North 2 degrees 41 minutes 00 seconds West a distance of 89.60 feet to a 5/8" iron pin set;

thence North 1 degrees 29 minutes 50 seconds West a distance of 100.00 feet to a 5/8" iron pin found;

thence continuing North 1 degrees 29 minutes 50 seconds West a

distance of 62.93 feet to the point of beginning containing 9.867 acres more or less, with 6.744 acres being in Section 27 and 3.123 acres being in Section 34, and subject to the public easement of said State Route 664 and any private easements of record.

The above 9.867 acre survey is intended to describe all of the tracts as deeded to Danny and Mona Green, deed references Volumes 113, 172, and 215, Pages 79, 665, and 895, Hocking County Recorder's Office. This survey was based upon information obtained from tax maps, deed descriptions, previous surveys, existing monumentation, and an existing public road. The reference bearing for this survey is the South line of Section 27 as North 88 degrees 19 minutes 50 seconds West. All iron pins set by this survey are capped by a 1-1/4" plastic identification cap. The above described property was office surveyed by Larry P. Gerstner, Ohio Registered Surveyor No. 6344, on January 31, 1991 by combining two actual field surveys done on January 5, 1990.

LARRY P.
GERSTINER
S-6344

Approved - Mathematically
Hocking County Engineer's office
By ### Date Z-6-9/

Survey by:
Larry P. Gerstner - Engineering and Surveying
119 West Main Street, Logan, Ohio 43138 385-4260

MARION 27

5/2 27 MASCOU TUP., T-15N, R-17W, MOXX 2000.

YORK CITIED BEARINGS ARE BASED ON THE BEARING SYSTEM OF THE 9.6763 AC.

NCE CODE OF THE NEW OF THE NIW/A OF SEC. 27, T-15N, R-17W 309.00 TUP RD. A12 SFC. 22 (89° AA 31 W) SEC. 22 SEL. 27 536.69 J 1 273.73' 'AA' ESS' 5.000 Acres Ö CST. OF OR. VOL. 9 トンかられて 96,930) 00 CX S. ES. SCRIBULE 0.2.9,56,930 SEFERENCES: COUNTY TAX SLATS SURVEYS OF RECORD 1880 PLAY RECORDS DEEDS (ASNUTED) 100 200 (SCALE )"=200") 0 = 1/2" LEW PIN (5) W/ID CAP

Hocking County Engineer's Office

By Ja Aug Viete 4-5-94

Revised 4-19-1444

SLAT SRIPARED FROM GURUEY

MADS , LPRIL A, 1994, 734:

ONZO RECZORENZO SURVEYOR NO. 6803 REVISED: A-18-94

MICHAEL P.

MICHAEL P.

BERRY

S-6803

SGISTERED.

MICHAEL P.

MIC

DESCRIPTION OF SURVEY FOR MR. STEWES

BERUS A SART OF A TRACT OF LAND

LAST TRANSFERED IN VOL. 9, 76, 930, MOCKING

CO. OFTENAL DECORDS, SETURISD IN THE

NE'/A OF THE NW'/A OF SEC. 27, MARION

TUP, T-15M, R-17W, HOCKENG CO., OHTO,

AND PRESIGN MORE PARTICULARLY DESCRIPTED

AS FOLLOWS:

DECEMBER AT AN SEAN SET ON
THE NORTH LINE OF SEC. 27, SAED PIN
BETTUD REFERENCED BY THE ME CORNER
OF THE MELL OF THE MW/A OF SAED
SECTION WHICH BENES SOOP JA'SI'E A
DISTANCE OF BOOR, OO FT.;

THEREOF, WITH A NEW LINE 60.0 FT.

WESTERLY OF AND PARALLEL TO THE

WEST LINE OF A 1.40 Ac. TRACT DESCRIPT
ED IN 08. YOL. 6, PG. 105, SO° 23' AA" W A

DISTANCE OF 273.73 FT. TO AN IRON PW.

SET :

A FIELD FINGE CORNER;

FINCE, NETH AN EXENTED FELLS
FINCE, NO° 39' 52' E, PASSEUG AND SEON

SEN SIET AT 521. IA FT., WELLS A TOTAL

DISTANCE OF 536. GA FT. TO A POENT ON

THIS MARCH LINES OF SEC. 27;

THEOLE, WETH SASD NOTETH LEVES AND WETHER THE RECHT-OF-WAY OF TWP. DD.

NO. A12, SER "AA" 31" E A DESTANCE OF BEGINNERG,

CONTADURIG 5.000 ACRES, MORE OR LESS,

AND BEDGE SUBSTERT TO THE PIGHT-OF-WAY OF TWP. RD. NO. A12 AND ALL VALID EASIENTED. CITIED BEARENCES ARE BASED ON THE BEARDIS SYSTEM OF THE 9.6763 AC. TRACT DESCRIPTION ON VOL. 215, 86, AAA.

ALL SECON SINS DESCRIBED AS BEING SET

ARE "Z"X 30" WITH AN ATTACHED PLASTIC SDEN
TIFICATION CAP.

THE ABOUE DESCROPTION IS THE RESULT OF AN ACUAL SURVEY MADE BY MISCHAEL P. BELDY, OHOO REGISTEDED SURVEYOR MO. 6803, ON APRIL A, 1994.

Approved - Mathematically
Hocking County Engineer's office
By 19 Au Date 1 - 5 - 9.4
Raviscol 4-19-14 19

MUSCHELL P. MEDRY
RESSED: A-18-94

40.6803

MARION 27


BETTING A PART OF THE W/2 OF THE NW/2 OF SEC.

27. MARTION TWP., T-15N, R-17W, MOCKING CD., OHTO

MOTE CITED BEADINGS ARE BASED ON THE BEADING SYSTEM OF THE 9.6763 AC.

TRACT DESCRIBED TH VOL. 215, PG. AM.

JUN COE, SEC. 27, T-154, R-17W 2(89° 44' 31" W 589°44'31'E- 624.56 22.84.7 515° 36 25"W 133.14 5.986 ACRES 5 527°33 27"W (PT. OF O.S. VOL. 9, 56.930) 526'57'AO'W 15.77 K. ES, WOLFIE 102,61 O.R. VOL. 18, 56.859 553° 30'01"W 183.42 558 A3 22 W 177.73 S'557°39'55"W 130.69 530° 22 48 W 193.29 5. ES, SCRIBULED O.R. VOL.9, 96,930 REFERENCES: COLUTY TAX PLATS SUBJEYS OF RECORD (SCALE: 1"=200") 1880 SLAT RECORDS 0 = /2" IRON PEN (S) W/ID. CAP DEEDS (AS NOTED) O = 1/2" DEON PIN (PREVIOURLY SET) AD CALW = IROU PIN (IED.)



DESCRIPTION OF SURVEY FOR MR. EMES. STEVE

BEDGE A PART OF A TRACT OF

LAND LAST TRANSFERDED SO O.R. YUL. 9,

RE. 930, MOCKING CO. OFFICEN RECORDS,

SITUATED IN THE W/2 OF THE MW/A OF

SEC. 27, MARLON TUP., T-ISU, R-ITW,

HOCKING CO., OHO, AND BEDGE MORE

PARTICULARLY DEARLOSED AS FOLLOWS:

BECHNING AT A POSINT ON THE MORN

LINE OF GARD SEC. 27, SASD POSIT PESUS

THE ME CORNER OF AN B. 000 AC. TRACT

DESKEDBED TH O.R. VOL. 18, PG. 859, AND

BESTELS REFERENCED PLY AND SECN PEN

FOUND ON THE MW CORNER OF SEC. 27

WHISEM BEARS M89° MA' 31"W A DISTANCE

OF A75.00 FT.;

THEMICE, WITH THE MORTH LIKE OF

SEC. 27 AND WETHEN THE RESULT OF WAY

OF TUP, DD. MO. AIZ, SO9° AA 31" & A

DISTANCE OF 62A. 56 FT. TO A POINT;

THEMICE WITH A SERIES OF MEN

LIMES THE FOLLOWING SEVEN (7) CONSES:

1)

5)5° 36' 25" W, PAGSTUG" AN SPON PEN SET AT 22. BA' FT., GOTUG A TOTAL DISTANCE OF 133. 1A FT., IO AN TRON STA SET; 527° 33' 27" W A DISTANCE OF 76. AB FT.

2)

526° 57' AO"W A DISTANCE OF 108.61 FT. TO MI IDON SET;

4)

553° 30 01"W A DISTANCE OF 183. AZ FT.

- 5) 558° 43 22°W A DISTANCE OF 177.73 FT.
- 6) 557° 39'55'W A DISTANCE OF 130.69 FT. 70
- 7) 530° 2A' AB'W A DISTANCE OF 193.29FT. TO
  AN SECN SIN PREVIOUSLY SET ON THE
  SOUTHEAST CODINED OF THE 8.000 AC. "TRACT
  DESCRIBED IN OR. YOL. 18, 86, 869;

THENCE, WETTH TITE ENST. LINE OF SAID

8.000 Ac. TRACT, NO° 16' 27" E, PACETIC AN

IRON SIN PREVIOUSLY SET AT 715. 77 FT.,

GOING A TOTAL DISTANCE OF 733. GA FT.

10 THE PLACE OF BEGINNING, CONTAINING,

5.986 ACRES, MORE OR LESS, AND PRINCE

SUBJECT TO THE RIGHT-OF-WAY OF TWP. DD.

CITIED BEARINGS ARE BANGED ON THE BEARING SYSTEM OF THE 9.6763 AC. TRACT DESCRIBED IN VOL. 215, 86. AM.

ALL ERON PEUS DESCRIBED AS BESUG SET OR SREVISIONS SIST ADS /2"X DO" WITH AN ATTACHED PLASTIC EDENITIFICATION CAP.

THE ADDUS DESCRIPTION IS THE DEALT OF AN ACTUAL SURVEY MADE BY MITCHAFTL P. BEDRY, ONIO REGISTEDIAD SURVEYOR MO. 6803, ON APRIL A, AGA.

Hocking County Engineer's office

Ly 14 AW Date 4-5-94

Revised 19 4-19-94

MEINEL P. BEDRY

REUZ350: A-18-94

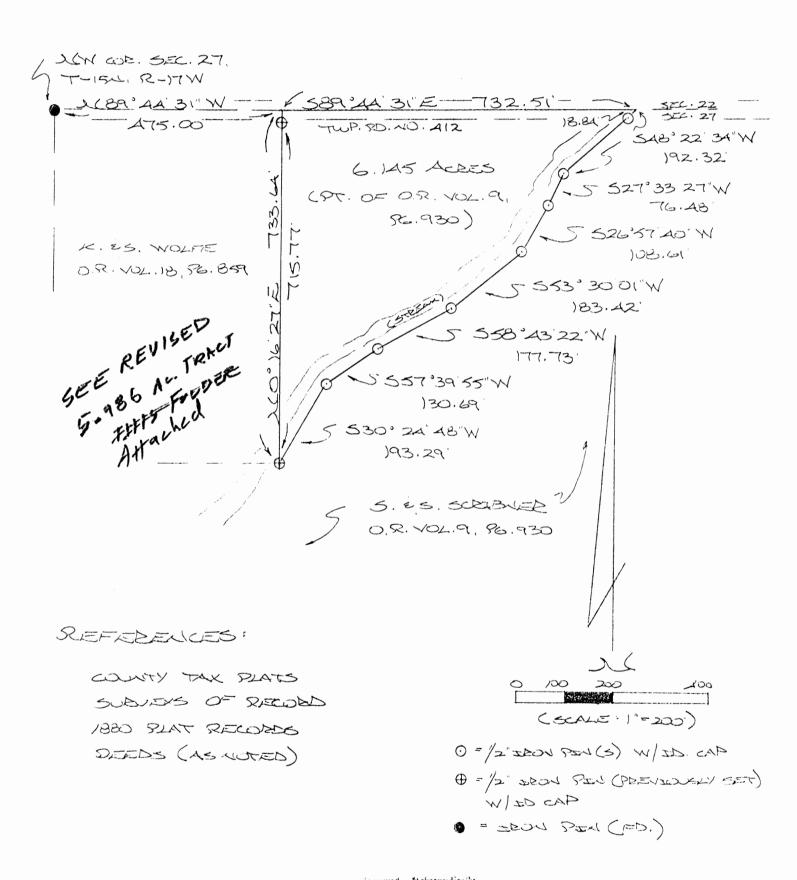
ND: 10203


SEINE A PART OF THE W/2 OF THE NW/2 OF SEC.

27. MARTION TWP., T-15N, R-17W, MOCKING CO., OHIO

MOVE: CITED BEADINGS ARE BASED ON THE BEADING SYSTEM OF THE 9.6763 AC.

TRACT DESCRIBED TH VOL. 215, R. AM.





DESCRIPTION OF SURVEY FOR MR EMPS. STEUE SCRIPTIER

BELLO A PART OF A HEACT OF

LAND LAST TRANSFERDED NO O.R. VUL. 9,

RE. 930, MOCKING CO. OFFICIAL RECORDS,

SITUATED IN THE W/2 OF THE MW/A OF

SEC. 27, MARGON TUP., TIEL, R-17W,

HOCKING CO., OND, AND BERG MORE

PARTICULARLY DESCRIPTION AS FOLLOWS:

BEGINNING AT A POINT ON THE MORN LIVE OF SAID SEC. 27, SAID POINT PENC. THE ME CODNED OF AN B. 000 AC. TRACT DESCRIPTION TO OR. VOL. 18, PG. 859, AND BETWEE DESFERENCED BY AN BROW PEN FOUND ON THE MW CORNER OF SEC. 27 WHISEM BEARS M89° MA' BI'W A DIESTANCE OF A75.00 FT.;

THEREE, WENT THE RESTRENCE OF TUP, AND WENTED AT SERVENT OF AND ADTRIBUTED THE RESTRENT OF AND ADTRIBUTED A SERVENT OF AND ADTRIBUTED A SERVENT THE FOLLOWING SEVEN (T) COURSES:

548° 22' 34"W, PASSING" AN SIRON PIN SET AT 1884 Ft., 60506 A TOTAL DISTANCE OF 192.32 Ft. TO AN IRON PIN SET; 527° 33' 27"W A DISTANCE OF 76.48 Ft. TO AN IRON PIN SET;

526° 57' AO"W A DISTANCE OF 108.61 FT.

553° 30' 01" W A DISTANCE OF 183. AZ FT.

1)

2)

- 5) 558° 43' 22' W A DISTANCE OF 177.73 FT.
- 6) 557° 39'55'W A DISTANCE OF 130,69 FT. 10
- 7) 530° 2A' AB'W A DSSTANCE OF 193, 29FT. TO
  AN SECN STU PREVIOUSLY SET ON THE
  SOUTHEATT CORNER OF THE 8,000 AC. TRACT
  DESCRIBED TO OR. YOL. 18, 86,869;

THENCE, WETH THE EAST LIVE OF SAID

BOW AC TRACT, MO° 16' 27" B, PASSELLE AN

JEON SEN PREVIOUSLY SET AT 715, 77 FT.,

GOING A TOTAL DISTANCE OF 733. GA FT.

10 THE PLACE OF REGIMENTS, CONTRIBUTES.

G. 145 ACRES, MORS OR LESS, AND RETUCE

SUBJECT TO THE RIGHT-OF-WAY OF TWP. DD.

CITED BEARING ADS BASED ON THE BEARING SYSTEM OF THE 9.6763 AC. TRACT DESCRIBED IN VOL. 215, 86. AM.

ALL ERON PERS DESCRIBED AS BESIG SET

O'R PREVIOUSLY SIST ARE 1/2"X DO" WITH AN

ATTACHED PLASTIC SDENTIFICATION CAP.

THE ACOUS DESCRIPTION IS THE PENUT

THE ADDED DESCRIPTION IS THE DENUT OF AND ACTUAL SURVEY MADE BY MITCHARIL P. BEDRY, OUTO RESISTED SURVEYOR MO. 6803, ON APRIL A, 1994.

Mathematically County Engineer's office May Date 4-5-94

MITCHAEL Q. POETANY

MARION 27 8,00 Ac- 8.00 AL.

BESIG A PART OF THE W/2 OF THE NW/A OF

DIC. 27, MARSON TWP., T-15N, R-17W, HOCKENG

CO., ONSO

9.6763 A., TRACT DESCRIBED TO YOU. 215, 90, AAA.

LLW COR. SEC. 27, MARION TUD., T-15N, R-17W

13: E 19:59' FRACT A TRACT B' IN B. 000 AC.

13: E 19:59' FROM

14: E 19:59' FROM

15: E 19:59' FROM

16: E 19:59' FROM

17: E 19:59' FROM

18: E 19: E

5, &5, SCRABALER. O.R. VOL. 9, Ro. 930 0 100 200 400 (SCALE:)"= 200)

4 = 1/2 (3) W/ID CAE "S/ = 0

0 = 2801 PIN (FD.)

REFERENCES:

COUNTY TAX PLATS

SLEVELYS OF RECORDS

1880 PLAT PLECORDS

DEEDS (AS MORED)

Approved - Mathematically
Hocking County Engineer's office
By Ju Date 777-93

344



SLAT PROPRIED FROM DELEY MADE APRIL 10, 1993, BY:

M. O.O. P. OZ.

OURO RECENSED SURVEYOR NO. 6803

#### DESCRIPTION OF SURVEY FOR MR. & MRS. STEVE SCRIBNER

TRACT "A"

Being a part of a tract of land last transferred in Vol. 9, Pg. 930, Hocking Co. Official Records, situated in the  $W_2^{1}$  of the NW $_2^{1}$  of Sec. 27, Marion Twp., T-15N, R-17W, Hocking Co., Ohio, and being more particularly described as follows:

Beginning at an iron pin found on the NW corner of said Sec. 27, said corner being referenced by an iron pin found which bears S  $81^{\circ}$  19' 13" E a distance of 19.59 ft.;

Thence, with the north line of said section, S 89° 44' 31" E a distance of 475.00 ft.;

Thence, with a new line, S  $0^{\circ}$  16' 27" W, passing an iron pin set at 17.87 ft., going a total distance of 733.64 ft. to an iron pin set;

Thence N 89° 44' 31" W a distance of 475.00 ft. to an iron pin set on the west line of Sec. 27;

Thence, with said west line, N  $0^{\circ}$  16' 27" E a distance of 733.64 ft. to the place of beginning, containing 8.000 acres, more or less, and being subject to the right-of-way of Twp. Rd. No. 412 and all valid easements.

Cited bearings are based on the bearing system of the 9.6763 acre tract described in Vol. 215, Pg. 444.

All iron pins described as being set are 1/2" X 30" with an attached plastic identification cap.

The above description is the result of an actual survey made by Michael P. Berry, Ohio Registered Surveyor No. 6803, on April 10, 1993.

Michael P. Berry

6803

#### DESCRIPTION OF SURVEY FOR MR. & MRS. STEVE SCRIBNER

TRACT "B"

Being a part of a tract of land last transferred in Vol. 9, Pg. 930, Hocking Co. Official Records, situated in the W½ of the NW¼ of Sec. 27, Marion Twp., T-15N, R-17W, Hocking Co., Ohio, and being more particularly described as follows:

Beginning at a point on the north line of Sec. 27, said point being within the right-of-way of Twp. Rd. No. 412 and being referenced by an iron pin found on the NW corner of said Sec. 27 which bears N 89° 44' 31" W a distance of 475.00 ft.;

Thence, continuing with said north line, S 89° 44° 31" E a distance of 475.00 ft. to a point;

Thence, with a new line, S  $0^{\circ}$  16' 27" W, passing an iron pin set at 19.62 ft., going a total distance of 733.64 ft. to an iron pin set;

Thence N 89° 44' 31" W a distance of 475.00 ft. to an iron pin set;

Thence N  $0^{\circ}$  16' 27" E, passing an iron pin set at 715.77 ft., going a total distance of 733.64 ft. to the place of beginning, containing 8.000 acres, more or less, and being subject to the right-of-way of Twp. Rd. No. 412 and all valid easements.

Cited bearings are based on the bearing system of the 9.6763 acre tract described in Vol. 215, Pg. 444.

All from pins described as being set are 1/2" X 30" with an attached plastic identification cap.

The above description is the result of an actual survey made by Michael P. Berry, Ohio Registered Surveyor No. 6803, on April 10, 1993.

Approved - Mathematically
Hocking County Engineer's office
By. 71 Date 4-19-93

Michael P. Berry

#6803

MARION 27

SEEKS A SART OF THE NEW OF THE NWILL OF 6.1318ALL SEC. 27, MARKON TUP., T-15N, R-17W, MOXX SUG

MOTE: CITIED BEARINGS ARE BASED ON THE BEARING SYSTEM OF THE 9.6763 AC. TRACT DESCRIBED IN VOL. 215, 76, AAA.

ICE COR OF THE NEW OF THE NIW/A OF SEC. 27, T-154, R-17W 309.00 5EC. 22 (89°4A)31"W SEC. 22 SEC. 27 ---DEC. 27 536.69 J 1 6.1318 ACRES 0.0 (94.0= O.R. VOL.9, 00.00 1010101 SEE REVISED 96.930) G.OD AL. TRACT X THIS FOLDER eH S. E.S. SCATBLER. 0.2.9,56,930 SEFERENCES: COUNTY TAX SLATES SURVEYS OF RECORD 1880 PLAT RECURDS DEEDS (ASNUTED) (SCALE: )"=200") 0 = 1/2" 2001 PIU (5) W/ID CAD

Approved - Methematical States
Hocking County Engineer's office
By Ja Au Viets 4-5-94

SLAT SRIPARED FROM SURVEY
MADE LAPRIL A, 1994, BY:

ONZO RECEDED SURVEYOR NO. 6803



DESCRIPTION OF SURVEY FOR MR. STORIES

PERUS A SART OF A TRACT OF ZALD

LAST TRANSFERRED IN VOL. 9, 86. 930, MOCKING

CO. OFFICIAL DECORDS, SITUATED IN THE

NE'/A OF THIS NW/A OF SEE IT, MARION

TUP., T-ISN, R-ITW, MOCKING CO., OHTO,

AS FOLLOWS:

PEGELLUSING AT AN SEON SET ON
THE MORTH LINE OF SEC. 27, SASD SIN
BETTUG REFERENCED BY THE ME CORNER
OF THE MEYA OF THE MINA OF SAID
SECTION WHICH BENES SUR! AN SI'E A
DISTANCE OF 309.00 FT.;

THERESE, WETH A NEW LEWE 60.0 FT.

WESTERLY OF AND PARALLEL TO THE

WEST LINE OF A 1.40 Ac. TRACT DESCRIB
ED IN O.R. VOL. 6, 86.105, 50° 23' AA" W A

DESTANCE OF AGE. WO FT. TO AN IRON BEN

SET :

THENCE SOLO AP'10"W A DESTANCE OF

FAS. 30 FT TO AU DROU SEU SET EU

A FIELD FELCE CORNER;

FINCE, WETH AN EXENTED OF SEC. 27;

THEORY, WETH SALD MORTH LEVE AND WETHER, WETHER OF TWO. DD.

NO. A12, SER "AA" 31" E A DISTANCE OF BEGINNER,

636. GR FT., TO THE PLACE OF BEGINNER,

CONTAINING 6.1318 ACRES, MORE OR LESS,

AND BETTLE SUBJECT TO THE DIGHT-OF-WAY OF TWP. RD. MO. A12 AND ALL VALID EASEMENTS.

CITIED BEARINGS ARE BASED ON THE BEARINGS SYSTEM OF THE 9.6763 AC. TRACT DESCRIPTION ON VOL. 215, 86, AAA.

ALL EDON SOUS DESCRIBED AS BEING SET

ARE /2"X 30" WITH AN ATTACHED PLASTIC IDEN
TIFICATION CAP.

THE ABOUE DESCRIPTION IS THE REDUCT OF AND ACOUNT. SURVEY MADE BY MISCHAEL P. BELDY, OHSO REGISTEDED SURVEYOR NO. 6803, ON APRIL A, 1994.

Approved - Mathemalisally
Hooking County Engineer's office
By Ty Au Liste 7-5-94

MUSCHEL P. BERRY

MARION 27 1 0 PROFESSIONAL LAND SURVEYORS PLAT OF SURVEY GEORGE BEING PART OF THE N.E. 1/4. SEYMOUR OF THE S.E VA, SEC. 27, T-15, S-6044 R-17, MARICW TWR., HOCKING CO., P.O. Box 624 0410 830 W. Hunler St. 740-385-4349 Logan, Ohio 43138 3.03 Az. FOR: RICHARD + FLORENCE HUSTON PROJ. No.: 17 - 27992 BY: 51114 DATE: 5-17-99 BASIS OF BEARING IS THE N.LINE OF THE S.E.V4 111~1001 SEC. 27, S. 83°50'30"E, AND IS TO BE USED FOR THE DETERMINATION OF ANGLES ONLY. 50 5.83°50'30"E REFERENCES: 1 623,75 DEEDS AS NOTED TAX MAPS PREVIOUS SURVEYS N.W.COE, N. 5. 14, 5.E. 14 SEC. 27, T-15, 12-17, MARION TWY. HOCKING CO. 5,14°35'41"W. 202.0' STONE FD. 5.17°32'42"W. 110.81' ELBERT + BONNIE ROB. STEVENS 74. ED. # 23 OR 42.797 2,981 318.0. N. 15019'22"E. 149.76' 8 LAPINED N.16057'14"E. 75.04' N. 220 45'40"E. 100.02' N.20°35'36"E. 50.23' 3.030 A RICHARD + FLORENCE HUSTON Q 30.0. 201-102 N. 740 22' 45"W. (77.029) 366.76 (TOTAL) Approved - Mathematically A = I. PIN W. | PLASTIC CAP STAMPE Hocking County Engineer's Office "SEYMOUR + ASSOC." SET. BY R-FN DATE 5-21-99 = STONE FO. 0 = GOD SPK. FD. SUBDIVISION REGULATIONS WAIVED PENDING HEALTH DEPT. APPROVAL A = I. PIN W. | PLASTIC CAP STAMPER DATE 5-11-99. "SEYMOUR + ASSOC" FD. POINT PLAT PREPARED FROM SURVEY MADE 5-15-99 PROFESSIONAL SURVEYOR #6044 1999 Seymour & Associates

Being a part of the tract of land that is now or formerly in the name of Richard and Florence Huston as recorded in Deed Book 201 at page 102, Hocking County Recorder's Office, said tract being a part of the northeast quarter of the southeast quarter of Section 27, T15N, R17W, Marion Township, Hocking County, State of Ohio, and being more particularly described as follows:

Beginning for reference at a stone found on the northwest corner of the northeast quarter of the southeast quarter of Section 27, T15N, R17W.;

Thence South 83 degrees 50 minutes 30 seconds East a distance of 623.75 feet to a point;

Thence South 14 degrees 35 minutes 41 seconds West a distance of 202.00 feet to a point;

Thence South 17 degrees 32 minutes 42 seconds West a distance of 110.81 feet to a 60 penny spike found in the center of Township Road 78, Larimer Road at the southwest corner of a 2.98 acre tract as recorded in Official Record 42 at page 797, said 60 penny spike being the principal point of beginning of the tract herein described;

Thence leaving the center of Township Road 78 and along the south line of said 2.98 acre tract South 74 degrees 32 minutes 02 seconds East passing through a 5/8" X 30" iron pin with a plastic identification cap set at 30.0 feet going a total distance of 348.00 feet to a 5/8" X 30" iron pin with a plastic identification cap found previously set at the southeast corner of said 2.98 acre tract;

Thence with a new line through the grantor's land South 15 degrees 27 minutes 58 seconds West a distance of 375.00 feet to a 5/8" X 30" iron pin with a plastic identification cap set;

Thence North 74 degrees 22 minutes 45 seconds West passing through a 5/8" X 30" iron pin with a plastic identification cap set at 336.76 feet going a total distance of 366.76 feet to a point in the center of Township Road 78;

Thence along the center of said road the following four courses:

- 1. North 20 degrees 35 minutes 36 East a distance of 50.23 feet to a point;
- 2. North 22 degrees 45 minutes 40 seconds East a distance of 100.02 feet to a point;
- 3. North 16 degrees 57 minutes 14 seconds East a distance of 75.04 feet to a point, and;
- 4. North 15 degrees 19 minutes 22 seconds East a distance of 149.76 to the principal point of beginning containing 3.030 acres, more or less, and subject to the right-of-way of Township Road 78 and all easements of record;

All 5/8" X 30" iron pins with plastic identification caps set and found are stamped "Seymour & Associates".

The bearings used in the above described tract were based on the north line of the southeast quarter of Section 27 as bearing South 83 degrees 50 minutes 30 seconds East and are for the determination of angles only.

The above described tract was surveyed by George F. Seymour, Ohio Professional Surveyor No. 6044, in May, 1999.



Approved - Mathematically
Hocking County Engineer's Office
BY APPROVED
LOGAN-HOCKING COUNTY
HEALTH DEPT.
SUBDIVISION REGULATIONS WAIVED
PENDING HEALTH DEPT. APPROVAL
BY DATE 5-21-99

MAKION Approved - Mathematically 7.604 Ac. Horking County Auditores office 4.00 Ac. Date 7-21-83 Seymour-Shaw & Associates, Inc. 6.964Ac. Consulting Engineers & Surveyors 615 WALHONDING AVE. PHONE WILLIAM R. SHAW, P.E., P.S. GEORGE F. SEYMOUR, P.S. TRAC LOGAN, OHIO 43138 614 - 385-4349 CONDITIONAL APPROVAL/TRANSFER-Not ( be used as separate building site cr transferred as an independent parcel in the future without Planning Commission and/cr health Dept. approval. ROSS-HOCKING EXTENSION CAMP ASSOCIATION INC. 118-201 6000 W N 5° 53' 23"E 562.68 801.14 STONE FOUND @ H.W. COR.

OF THE SW. "4 OF THE

HW. "4 SECTION 27,

T-15-W, RIT-W 3.00 W RACT (DOROTHY E. HENDERLY) #1= 7.604 Acres BEING A PART OF THE SOUTHWEST QUARTER OF THE NORTHWEST QUARTER OF SECTION 27, T-15-N, R-17-W, MARKON TOWNSHER, HOCKENG COUNTY, STATE OF CHIO TOWNERS ROAD #UE TLDRED 158 The Charles That Know A Kap TRACT # 2 (DOGOTHY E, HENDERSY) TO BE TRANSFERAGE TO 4.000 Acres - 12 WASTE DAK TO BE TRANSFERED TO TRACT = 3 = 6.964 ACRES PERSORMED OF THE DIVISION LINE BETWEEN REGISTERED CERTIFY THAT 10"35ACW N 11°45E 711.54 PREJECUS SURVEY BY A.W. SEABRECHT ON JUNE 13-30,1867. REFERENCES: 6º 02 W 5 SURVEYOR HOWARD TUBBS SEPTEMBER 19, 1983, I FURTH STONE O = RAILROAD SPIKE SET 0 = IRON PIN (A.W. SEAGRIGHT) O= % IRON PIN W/I.D. CAP SET o = SPIKE (A.W. SEAGRIGHT) D = STAKE (QW. SEABRIGHT) No. 6650 PREUXOUS SURVEY BY A.W. SEABRIGHT JUNE 13-30,1967 TREE STUMP 5 )" = 200 ACREACES WERE HORTH 700 PERFORMED

FURTHER

Consulting Engineers & Surveyors

WILLIAM R. SHAW, P.E., P.S. GEORGE F. SEYMOUR, P.S.

PHONE 614 - 385-4349 615 WALHONDING AVE. LOGAN, OHIO 43138

Description of Survey for Dorothy E. Henderly

### TRACT #1

Being a part of the tract of land last transferred to Edgar Henderly as recorded in Deed Book 121 at page 405, Hocking County Recorder's Office, said tract being situated in the southwest quarter of the northwest quarter of Section 27, T15N, R17W, Marion Township, Hocking County, State of Ohio, and more particularly described as follows:

Beginning at a 10" Elm tree, from which a stone found at the northwest corner of the southwest quarter of the northwest quarter bears North 6° 00° East a distance of 801.14 feet, and from which an iron pinAbears South 6° 00° West a distance of 2.00 feet, said iron pin is witnessed by a 12" hickory tree which bears South 29.00 feet;

Thence from said 10" Elm tree, North 70° 37' 20" East a distance of 676.10 feet along the north line of a 18.57 tract recorded in Deed Book 121 at page 405, to a point;

Thence South 7° 34' East a distance of 26.94 feet to an iron pin set by A.W. Seabright at the northeast corner of a 2.89 acre tract recorded in Deed Book 158 at page 408;

Thence with the north line of said 2.89 acre tract, South 70° 42° West a distance of 204.60 feet to an iron pin set by A.W. Seabright;

Thence with the west line of said 2.89 acre tract, South 7° 35' East a distance of 617.77 feet to a spike set by A.W. Seabright in the centerline of Township Road No. 44;

Thence with the centerline of said road the following two courses:

- (1) South 70° 51' West a distance of 250.17 feet to a stake set by A.W. Seabright, and
- (2) North 89° 14' West a distance of 351.18 feet to a stake set by A.W. Seabright on the west line of Section 27;

Thence leaving said centerline and with the west line of Section 27, North 5° 53° 23" East a distance of 562.68 feet to the place of beginning, containing 7.604 acres, more or less, subject to the right of way of Township Road No. 44.

The above description was prepared from a survey made by A.W. Seabright, Ohio Registered Surveyor No. 0753, on June 13-30, 1967, by William R. Shaw, Ohio Registered Surveyor No. 6650, on September 20, 1983.

Wilham R. Shan

Approved - Mathematically
Hocking County Auditexs office

By By Date Date Poly Date Date

Consulting Engineers & Surveyors

WILLIAM R. SHAW, P.E., P.S. GEORGE F. SEYMOUR, P.S.

PHONE 614 - 385-4349 615 WALHONDING AVE

Description of Survey for Dorothy E. Henderly

### TRACT #2

Being a part of the tract of land last transferred to Edgar Henderly as recorded in Deed Book 121 at page 405, Hocking County Recorder's Office, said tract being situated in the southwest quarter of the northwest quarter of Section 27, T15N, R17W, Marion Township, Hocking County, State of Ohio, and more particularly described as follows:

Beginning for reference at a stone found at the northwest corner of the southwest quarter of the northwest quarter of Section 27, T15N, R17W:

Thence South 6° 00' West a distance of 801.14 feet to a 10" Elm tree, from which an iron pin set by A.W. Seabright bears South 6° 00' West a distance of 2.00 feet, said iron pin being witnessed by a 12" Hockory tree which bears South a distance of 29.00 feet;

Thence with the north line of a 10.57 acre tract recorded in Deed Book 121 at page 405, North 70° 37' 20" East a distance of 676.10 feet to a point, said point being the principal place of beginning for the tract herein described;

Thence continuing with the north line of said 18.57 acre tract, North 70° 37° 20" East a distance of 291.95 feet to a 5/8" iron pin with I.D. cap set;

Thence South 15° 08' 10" East, passing a 12" white Oak at 50.23 feet and a 5/8" iron pin with I.D. cap set at 551.77 feet, going a total distance of 575.42 feet to a railroad spike set in Township Road No. 44 on the south line of said 18,57 acre tract;

Thence with the south line of said 18.57 acre tract and with the centerline of said road, South 61° 33' West a distance of 85.00 feet to an iron pin set by A.W. Seabright, said iron pin being witnessed by an 8" White Oak which bears South 68° 15' East a distance of 13.4 feet;

Thence continuing with the south line of said 15.68 acre tract and the centerline of said road the following two courses:

- (1) South 56° 52' West a distance of 195.73 feet to a spike set by A.W. Seabright, and
- (2) South 62° 50° West a distance of 12.08 feet to an iron pin set by A.W. Seabright at the southeast corner of a 0.69 acre tract as recorded in Deed Book 158 at page 408;

(cont.)

Consu	lting	Engineers	હ	Surveyors	
Consu	uurigi	Ligineers	$\mathbf{G}$	Surveyors	

WILLIAM R. SHAW, P.E., P.S. GEORGE F. SEYMOUR, P.S.

PHONE 614 - 385-4349 615 WALHONDING AVE. LOGAN, OHIO 43138

### TRACT #2 (continued)

Thence leaving the centerline of said road and with the east line of said 0.69 acre tract, North 16° 27' 15" West a distance of 609.85 feet to an iron pin set by A.W. Seabright at the northeast corner of a 2.89 and 0.69 acre tract recorded in Deed Book 158 at page 408;

Thence North 7° 34' West a distance of 26.94 feet to the principal place of beginning, containing 4.000 acres, more or less, subject to the right of way of Township Road No. 44.

The above description was prepared from surveys made by A. W. Seabright, Ohio Registered Surveyor No. 0753, on June 13-30, 1967, and by William R. Shaw, Ohio Registered Surveyor No. 6650, on September 20, 1983.

William R Shaw

Approved - Mathematically
Hocking County Auditors office
By Date 921-83

CONDITIONAL APPROVAL/TRANSFER-Not to be used as separate building site or transferred as an independent parcel in the future without Planning Commission and/ health Dept. approval.

---

Consulting Engineers & Surveyors

WILLIAM R. SHAW, P.E., P.S. GEORGE F. SEYMOUR, P.S.

PHONE 614 - 385-4349 615 WALHONDING AVE. LOGAN, OHIO 43138

Description of Survey for Edgar E. Henderly

### TRACT #3

Being a part of the tract of land last transferred to Edgar Henderly as recorded in Deed Book 121 at page 405, Hocking County Recorder's Office, said tract being situated in the southwest quarter of the northwest quarter of Section 27, T15N, R17W, Marion Township, Hocking County, State of Ohio, and more particularly described as follows:

Beginning for reference at a stone found at the northwest corner of the southwest quarter of the northwest quarter of Section 27, T15N, R17W,

Thence South 6° 00' West a distance of 801.14 feet to a 10" Elm tree, from which an iron pin set by A.W. Seabright bears South 6° 00' West a distance of 2.00 feet, said iron pin being witnessed by a 12" Hickory tree which bears South a distance of 29.00 feet;

Thence with the north line of a 18.57 acre tract recorded in Deed Book 121 at page 405, North 70° 37' 20" East a distance of 968.05 feet to a 5/8" iron pin with I.D. cap set;

Thence continuing with the north line of said 18.57 acre tract the following two courses:

- (1) North 70° 37' 20" East a distance of 258.58 feet to a stake set by A.W. Seabright, and
- (2) North 51° 15° East a distance of 460.49 feet to a stump in the fence rows;

Thence with the east line of said 18.57 acre tract, South 6° 02° West a distance of 711.54 feet to a spike set in the centerline of Township Road No. 44 by A.W. Seabright;

Thence with the south line of said 15.68 acre tract and the centerline of said road the following two courses:

- (1) South 56° 14' West a distance of 161.92 feet to an iron pin set by A.W. Seabright, said iron pin being referenced by an 8" Beach which bears North 69° 30' West a distance of 17.9 feet and a 10" Beach which bears North 11° 45' East a distance of 14.9 feet, and
- (2) South 61° 33' West a distance of 276.85 feet to a railroad spike set;

Thence North 15° 08' 10" West, passing a 5/8" iron pin with I.D. cap set at 23.65 feet and a 12" White Oak at 525.19 feet, going a total distance of 575.42 feet to the principal place of beginning, containing 6.964 acres, more or less, and subject to the right of way of Township Road No. 44.

The above description was prepared from surveys made by A.W. Seabright Ohio Registered Surveyor No. 0753, on June 13-30, 1967, and by William R. Shaw, Ohio Registered Surveyor No. 6650, on September 20, 1983.

William R. Shaw

BEING A PART OF THE SOUTHWEST QUARTER OF THE NORTHWEST QUARTER OF SECTION 27, T-15-4, R-17-W, MARION TOWNSHIP, STONE FOUND @ N.W. COR.

OF THE SW. YY OF THE

NW. YY SECTION 27,

T-15-W, R17-W HOCKING COUNTY, STATE OF OHIO 1" = 200 O = % IRON PEN W, I.C. CAP SET TRACT = 3 = 6.964 ACRES TO BE TRANSFERED TO O = IROM PIN ( a W. SEAGRIEST) (EDGAR E. HENDERLY) Q = RATIROAD STITE SET Q = STAKE (AW. SEABRIGHT) TRACT A = STUMP 4.000 ACRES E TREE TO BE TRANSFERRED TO (DOGOTHY E, HENDERLY) 10 ELM Z = STONE 19.00 ARS " = SPIKE (A.W. SEAGRIGHT) REFERENCES: PREVIOUS SURVEY BY A.W. SEABRICHT JUNE 13-30.19. TAX MAPS THE BEARINGS WERE DERIVED FROM A = 7.604 ACRES PREJECUS SURVEY BY A.W. SEA BRIGHT (DOROTHY E. HENDERLY) ON JUNE 13-30, 1947, I HEREBY CERTIFY THAT AN ACTUAL SURVEY WAS PERFORMED OF THE DIVISION LINE BETWEEN TRACT #2 AND TRACT = 3 BY ME DN SEPTEMBER 19, 183. I FURTHER CERTIFY THAT ALL OTHER LINES AND ACREACES WERE CALCULATED BY ME FROM A PREVIOUS SURVEY PERFORMED BY A.W. SEABOTCHT ON JUNE 13-30, 1967. ON FILE (AT THE HOCKENG CHATTY ENGENEERS , OFFICE, ONTO REGISTERED SURVEYOR No. 6450

Associates, Seymour-Shaw

97 JH County processes affice

MARION 27 1.9549Ac. / 2.00Ac. BEING A PART OF FRAC. LOT NO. 7 OF SE TWP., T-15U, R-17W, MOCKING CO., LOZSAM 02/20 YOUR CERED THEN SALES ARE TRAFED ON THE GOUTH LEWIS OF FRIC. LUT NO. 7 AS RUMING DUE EAST & WEST. APPROVED ŁÓGAN-HOCKING COUNTY Approved - Mathematically HEALTH DEPT. Hocking County Engineer's office M. BM Date 7-15-91 JUL 15 1991 MUM SUBDIVISION REGULATIONS WAIVED PENDING HEALTH DEPT. APPROVAL DATE 7-15-91 BY 7/1 SC. 22 SEC. 27 211.03 188.15' \_ R. & D. PITMAN VOL.72,56.167 335 800 4°31'13"だ 213.97 3 (4) 52\_ 33°35'∞'€ 181.01 K. G. E.L. SHARB YOL. 215, 56.44 50°30'21'W 184°24'09"W 24.76 (84°24'09'W 40.35 21214 220.151 S. ES. OCRIBUER YOL. 218, 96,859 SW COE, FRAC. LOT NO. 7. SEC. 27, MARION TWP. LEWISH OF OF 50 100 SEFERENCES: SCALE: 1 =100' MICHAEL P. COUNTY THE PLANS BEKMY 0 = 1/2" 2804 PZ4(6) W/2DCND SURVEYS OF RECORD € = 1/2" LEUN PIN (PREVSONAL) 1880 PLAY RECORDS AVEYO SET) W/SD CAP DEEDS (ASNOTED) - EXESTENCE FENCE FRE. MASL (PREN. SET) SLAT PREDICED FROM SLEVEY MADE JUHIN, 1991, BY: OND RECESTED SURVEYOR MONGOODS

### DESCRIPTION OF SURVEY FOR JERRY LARGENT

TRACT "B"

Being a part of a tract of land last transferred in Vol. 201, Pg. 800, Hocking Co. Deed Records, situated in Frac. Lot No. 7 of Sec. 27, Marion Twp., T-15N, R-17W, Hocking Co., Ohio, and being more particularly described as follows:

Beginning at an iron pin set on the north line of a 2.1129 acre tract described in Vol. 218, Pg. 859, said pin being referenced by the NW corner of said 2.1129 acre tract which bears N 84° 24' 09" W a distance of 212,14 ft.

Thence, with a new line, N  $0^{\circ}$  26  $^{\circ}$  02" E, passing an iron pin set at 393.35 ft., going a total distance of 413,35 ft, to a point on the assumed north line of said Sec. 27, said point being within the right-of-way of Twp. Rd. No. 412;

Thence, with said nominal section line and along the approximate centerline of said Twp. Rd. No. 412, S 89° 50' 48" E a distance of 188.15 ft. to a P.K. nail previously set in the center of St. Rt. No. 664;

Thence with the center of said St. Rt. 664 the following three (3) Courses:

- 1) S  $4^{\circ}$  31 13" E a distance of 213.97 ft. to a point;
- 2) S 3° 35' 00" E a distance of 181,01 ft, to a point;
- 3) S  $0^{\circ}$  30  $^{\circ}$  21  $^{\circ}$  W a distance of 40,35 ft, to a point;

Thence, leaving St. Rt. 664 and with the north line of the previously cited 2.1129 acre tract, N 84° 24' 09" W, passing an iron pin previously set at 24.76 ft., going a total distance of 220.15 ft. to the place of beginning, containing 2.00 acres, more or less, and being subject to the rights-of-way of Twp. Rd. No. 412, St. Rt. No. 664 and all valid easements.

Cited bearings are based on the south line of Frac. Lot No. 7 as running due East & West.

All iron pins described as being set are 1/2" X 30" with an attached plastic identification cap.

The above description is the result of an actual survey made by Michael P. Berry, Ohio Registered Surveyor No. 6803, on July 11, 1991.

> Approved - Mathematically Hocking County Engineer's office By # 8/7 Date.

> > Date.

SUBDIVISION REGULATIONS WAIVED PENDING HEALTH DEPT. APPROVAL

DATE\_7-15-9/

LOGAN-HOCKING COUNTY HEALTH DEPT.

JUL 15 1991 MAKIM

Berry

#### DESCRIPTION OF SURVEY FOR JERRY LARGENT

TRACT "A"

Being a part of a tract of land last transferred in Vol. 201, Pg. 800, Hocking Co. Deed Records, situated in Frac. Lot No. 7 of Sec. 27, Marion Twp., T-15N, R-17W, Hocking Co., Ohio, and being more particularly described as follows:

Beginning at a point on the west line of said Frac. Lot No. 7, said point being referenced by an iron pin previously set on the SW corner of said Frac. Lot which bears S  $0^{\circ}$  28' 16" W a distance of 237.37 ft.;

Thence, with said west line, N  $0^{\circ}$  28\* 16" E, passing an iron pin previously set at 368.73 ft., going a total distance of 393.22 ft. to a point on the assumed north line of said Sec. 27, said point being within the right-of-way of Twp. Rd. No. 412;

Thence, with said nominal section line and along the approximate centerline of said Twp. Rd. No. 412, S  $89^{\circ}$  50' 48'' E a distance of 211.03 ft. to a point;

Thence, leaving said section line, S  $0^{\circ}$  26' 02" W, passing an iron pin set at 20.00 ft., going a total distance of 413.35 ft. to an iron pin set on the north line of a 2.1129 acre tract described in Vol. 218, Pg. 859;

Thence, with said north line, N 84° 24' 09" W, passing an iron pin previously set at 211.34 ft., going a total distance of 212.14 ft. to the place of beginning, containing 1.9549 acres, more or less, and being subject to the rights-of-way of Twp. Rd. No. 412, St. Rt. No. 664, and all valid easements.

Cited bearings are based on the south line of Frac. Lot No. 7 as running due East & West.

All iron pins described as being set are 1/2" X 30" with an attached plastic identification cap.

The above description is the result of an actual survey made by Michael P. Berry, Ohio Registered Surveyor No. 6803, on July 11, 1991.

Approved - Mathematically
Hocking County Engineer's office
By ## ### B/1 Date 7-15-9/

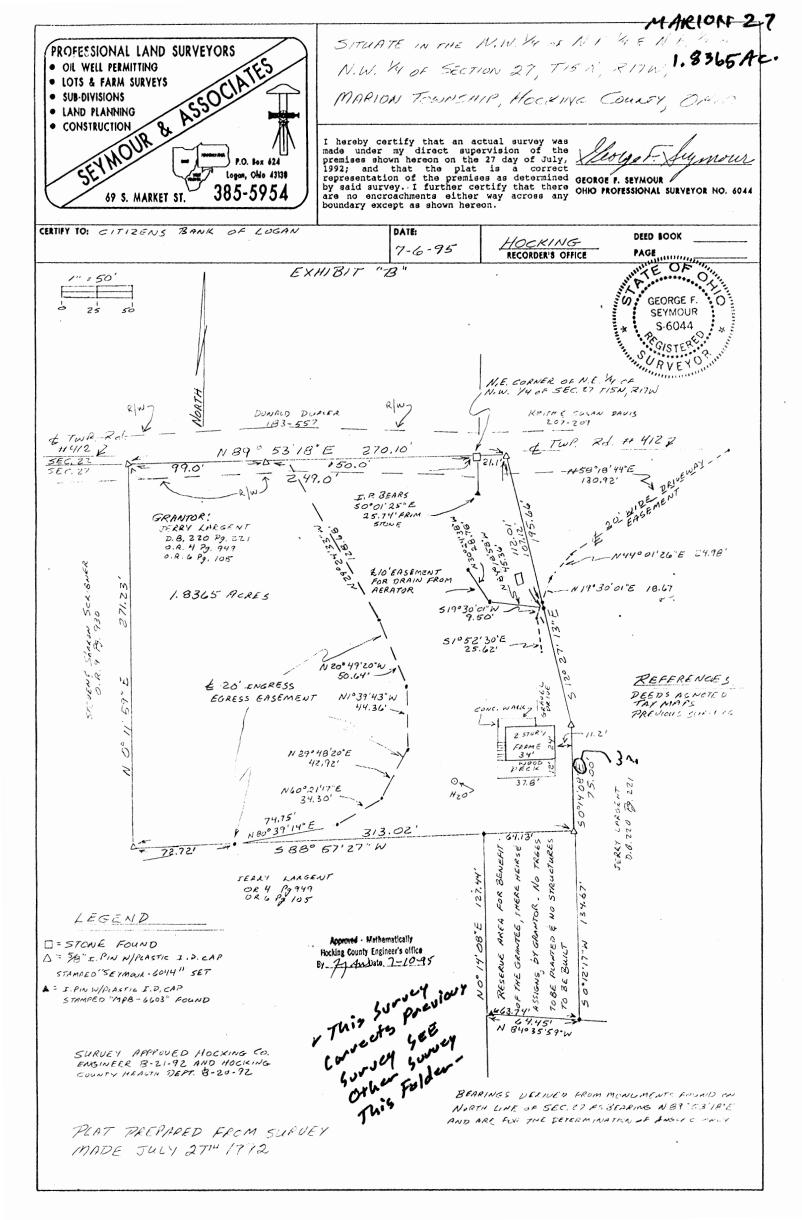
Michael P. Berry

#803

SUBDIVISION REGULATIONS WAIVED PENDING HEALTH DEPT. APPROVAL

\_DATE\_7-15-91

APPROVED LOGAN-HOCKING COUNTY HEALTH DEPT.



Being a part of the tract of land that is now or formerly in the name of Jerry Largent as recorded in Deed Book 220 at page 221, Official Record 4 at page 949 and Official Record 6 at page 105, Hocking County Recorder's Office, said tract being situated in the northeast quarter and the northwest quarter of Section 27, T15N, R17W, Marion Township, Hocking County, State of Ohio and more particularly described as follows:

Beginning at a stone found on the northeast corner of the northeast quarter of the northwest quarter of Section 27 and within the right of way of Township Road No. 412 from which an iron pin with plastic identification cap stamped "M.P.B.-6603" found bears, South 00 degrees 01 minute 25 seconds East a distance of 25.74 feet;

Thence along the north line of Section 27 and within the right of way of Township Road No. 412, North 89 degrees 53 minutes 18 seconds East a distance of 21.10 feet to a 5/8" iron pin with a plastic identification cap set;

Thence leaving said north line and the right of way of said road, South 12 degrees 27 minutes 13 seconds East a distance of 195.66 feet to a 5/8" iron pin with a plastic identification cap set;

Thence South 00 degrees 14 minutes 08 seconds East a distance of 75.00 feet to a 5/8" iron pin with a plastic identification cap set;

Thence South 88 degrees 57 minutes 27 seconds West a distance of 313.02 feet to a 5/8" iron pin with a plastic identification cap set on the grantor's west line;

Thence along the grantor's west line, North 00 degrees 11 minutes 59 seconds East a distance of 271.23 feet to a 5/8" iron pin with a plastic identification cap set within the right of way of Township Road No. 412 and the north line of Section 27;

Thence along the north line of Section 27 and within the right of way of Township Road No. 412, North 89 degrees 53 minutes 18 seconds East, passing through a 5/8" iron pin with a plastic identification cap set at 99.00 feet, going a total distance of 249.00 feet to the place of beginning, containing 1.8365 acres, more or less, and subject to the right of way of Township Road No. 412 and all easements of record.

Also included with the above described tract is a 20.0 foot wide easement for ingress and egress as shown on the attached plat marked Exhibit "B" and made a part hereof, the centerline being more particularly described as follows:

Beginning at a point on the east line of the above described tract from which a 5/8" X 30" iron pin with a plastic identification cap set on the northeast corner of said tract bears North 12 degrees 27 minutes 13 seconds West a distance of 107.12 feet;

Samuel Sa

[continued on page 2]

Page 1 of 3

Thence leaving the east line of said tract and along the center of said easement the following three courses:

North 19 degrees 30 minutes 01 second East a distance of 18.67 feet to a point;

North 44 degrees 01 minute 26 seconds East a distance of 24.98 feet to a point, and;

[3] North 58 degrees 18 minutes 44 seconds East a distance of 130.92 feet to a point in Township Road No. 412, said point being the termination of the easement.

The grantor reserves a 20.0 wide easement for ingress and egress as shown on the attached plat marked Exhibit "B" and made a part hereof, the centerline being more particularly described as follows:

Beginning at a point on the east line of the above described 1.8365 acre tract from which a 5/8" X 30" iron pin with a plastic identification cap set on the northeast corner of said tract bears North 12 degrees 27 minutes 13 seconds West a distance of 107.12 feet;

Thence leaving the east line of said tract and along the center of said easement the following two courses:

South 19 degrees 30 minutes 01 second West a distance of

9.50 feet to a point, and; South 01 degree 52 minutes 30 seconds East a distance of 25.62 feet to a point being the termination of the easement. .

The grantor also reserves the right to a 20.0 foot wide easement for ingress and egress as shown on the attached plat marked Exhibit "B" and made a part hereof, the centerline being more particularly described as follows:

Beginning at a point on the south line of the above described 1.8365 acre tract from which a 5/8" X 30" iron pin with a plastic identification cap set on the southwest corner of said tract bears South 88 degrees 57 minutes 27 seconds West a distance of 72.72 feet;

Thence leaving the south line of said tract and along the center of said easement the following six courses:

North 80 degrees 39 minutes 14 seconds East a distance of 74.75 feet to a point;

[2] North 60 degrees 21 minutes 17 seconds East a distance of 34.30 feet to a point;

[3] North 29 degrees 48 minutes 20 seconds East a distance of

42.92 feet to a point; North 01 degree 39 minutes 43 seconds West a distance of [4] 44.36 feet to a point;

[5] North 20 degrees 49 minutes 20 seconds West a distance of 50.64 feet to a point, and;

North 29 degrees 24 minutes 33 seconds West a distance of [6] 128.68 feet to a point on the north line of the above described tract and within the right of way of Township Road No. 412, said point being the termination of said easement.



[continued on page 3]

Also included with the above described 1.8365 acre tract is a reserve area for the benefit of the grantee, their heirs and assigns, said area to be kept clear of trees and no structures to be built thereon, said area being more particularly described as follows:

Beginning at a 5/8" X 30" iron pin with a plastic identification cap set on the southeast corner of the above described 1.8365 acre tract;

Thence South 00 degrees 12 minutes 17 seconds West a distance of 134.67 feet to a point on a southerly line to the grantor;

Thence along said southerly line, North 84 degrees 35 minutes 59 seconds West, passing through an iron pin with a plastic identification cap stamped "M.P.B. 6603" found at 63.74 feet, going a total distance of 64.45 feet to a point;

Thence with a new line, North 00 degrees 14 minutes 08 seconds East a distance of 127.44 feet to a point on the south line of the above described tract;

Thence along the south line of said tract, North 88 degrees 57 minutes 27 seconds East a distance of 64.13 feet to the place of beginning.

The above described 1.8365 acre tract is also subject to a 10.0 foot wide easement for an aerator drain as shown on the attached plat marked Exhibit "B" and made a part hereof, the centerline being more particularly described as follows:

Beginning at a point on the east line of the above described tract from which a 5/8" X 30" iron pin with a plastic identification cap set on the northeast corner of said tract bears North 12 degrees 27 minutes 13 seconds West a distance of 112.01 feet;

Thence leaving the east line of said tract and along the center of said easement the following two courses:


- [1] North 84 degrees 18 minutes 58 seconds West a distance of
- 45.36 feet to a point, and;
  [2] North 30 degrees 24 minutes 38 seconds West a distance of 28.78 feet to a point being the termination of said easement;

All 5/8" X 30" iron pins with plastic identification caps set are stamped "Seymour - 6044".

The bearings used in the above described tract were based on monuments found on the north line of Section 27 as bearing North 89 degrees 53 minutes 18 seconds East and are for the determination of angles only.

The above described tract was surveyed by George F. Seymour, Ohio Professional Surveyor No. 6044, July 27, 1992.

Approved - Mathematically
Hocking County Engineer's office
By Jacks Date 7-10-97



	Consulting Engineers & .	Surveyors	ter tell varrakent ers värlikkaslikt radi väkit kuusa. Tälän syrvantiin krystiin oh armaisekuunkenna yhdesaalam
WILLIAM R. SHAW. P.E., P.S. GEORGE F. SEYMOUR. P.S.	PHONE 614 - 365-4349	/ /	615 WALHONDING AVE. LOGAN, OHIO 43138
PART OF THE WEST HALF	OF SECTION 2	7 / 3/	Λ
TION, RITW, MARION	TOWNSHIP,		
HOCKING COUNTY, S	TATE OF OHIO		
SURVEY FOR PAUL PROCTOR		V 8aut 161-2	ORT#
			SCALE 1"=100"
Approved - Mathematically Hocking County Engineer's Office  14718 Date 5-15-81	16 is		50 100 200
	/ <b>%</b> .x <sup>x</sup> /	1	: BEARINGS DERIVED FROM IOUS SURVEY AND ARE FOR
SUBDIVISION REGULATIONS WAR	AIVED / /	1	RMINATION OF ANGLES ON
BY R. S. DATE 5-		A Dec	- A - 1 - 1 - C
		SKEP	ERENCES; INTY TAY PLATS
	1 th	1	BO PUT RECORDS
	\$/ /	,	s.G.S. Topo MAPS
6.		la la	EED BOOK ILL PAGE LOG
/s <sup>X</sup> /	/ /	2,0	57 - 60
30 16 /		25/25	118 - 462
~ · · · · · · · · · · · · · · · · · · ·	· /	\$ . \$	130 - 191 120 - 258
/ <b>,</b> v/; /		\\ \stransformation \( \stransformation \)	151 - 156
/ 🐧 /			,,,
N2104404.E	0.0400	7-258	DGEND
/ 45	3.8639 ACRES	4 O-	POST
/ ×/ PA	oul Proctor 166-609	N. K.	1/8" IRON PIN W/ 2" I.D. CAP
/ <b>*/</b> ~ /	· · · · · · · · · · · · · · · · · · ·	Δ-	P.K. NAIL
/ /		30	HINTE OKNING
		l w	GEORGE F.
/ \$\\\&\\\		×1,4	SEYMOUR
/ <u>;</u> }\\$` /		12	S-6044
1 3/ /		E43	THE CONTERVATION OF THE PROPERTY OF THE
1 30.08 pt 291.8 N 870 30' 55"	N 351'85	SEARS N 70 27'07"	W. VELOUIN
1	321,82	FROM CORNER	62' REFERENCE
			that an actual survey was made un
	is in the second	supervision of the pro	emises shown hereon on the 2 ND
	S.E. GORNER OF THE	representation of the	, 1981; and that the plat is a premises as determined by said
	715, RIT	any boundary line exce	here are no encroachments either way
	The state of the s	\$	Leong V- Seymon

Consulting Engineers & Surveyors

WILLIAM R. SHAW, P.E., P.S. GEORGE F. SEYMOUR, P.S. PHONE 614 - 385-4349 615 WALHONDING AVE.

Description of Survey for Paul Proctor

Being a part of a 13.83 acre tract transferred to Paul Proctor as recorded in Deed Book 166 at page 609, Hocking County Recorder's Office, situated in the west half of Section 27, T15N, R17W, Marion Township, Hocking County, State of Ohio, and more particularly described as follows:

Beginning at a point on the east line of the northwest quarter of Section 27, T15N, R17W, from which a post found on the southeast corner of said northwest quarter bears South 4° 58' 43" West a distance of 166.23 feet also said beginning point being referenced by a 5/8" iron pin with a 2" aluminum identification cap which bears North 70° 29' 07" East a distance of .62 feet;

Thence leaving the east line of said northwest quarter, North 87° 30' 55" West, passing through a 5/8" iron pin with a 2" aluminum identification cap set at 291.82 feet, going a total distance of 321.82 feet to a P.K. nail set in the center of State Route 664;

Thence with the center of said road the following six courses: (1) North 16° 34' 31" East a distance of 159.93 feet to a P.K. nail,

- (2) North 18° 42' East a distance of 72.77 feet to a P.K. nail,
- (3)North 221° 44' 04" East a distance of 57.22 feet to a P.K. nail,
- (4)North 24° 12' 49" East a distance of 96.44 feet to a P.K. nail,
- (5)North 25° 32' 16" East a distance of 441.59 feet to a P.K. nail, and
- (6)North 26° 10' 17" East, passing through a P.K. nail set at 174.92 feet, going a total distance of 190.19 feet to a point on the east line of the northwest quarter;

Thence leaving the center of said road and with the east line of said northwest quarter, South 4° 58' 43" West a distance of 950.00 feet to the place of beginning, containing 3.8639 acres, more or less, subject to the right of way of State Route 664.

Leoy V. Seymour

The bearings used in the above described tract were taken from a previous survey and are for the determination of angles only.

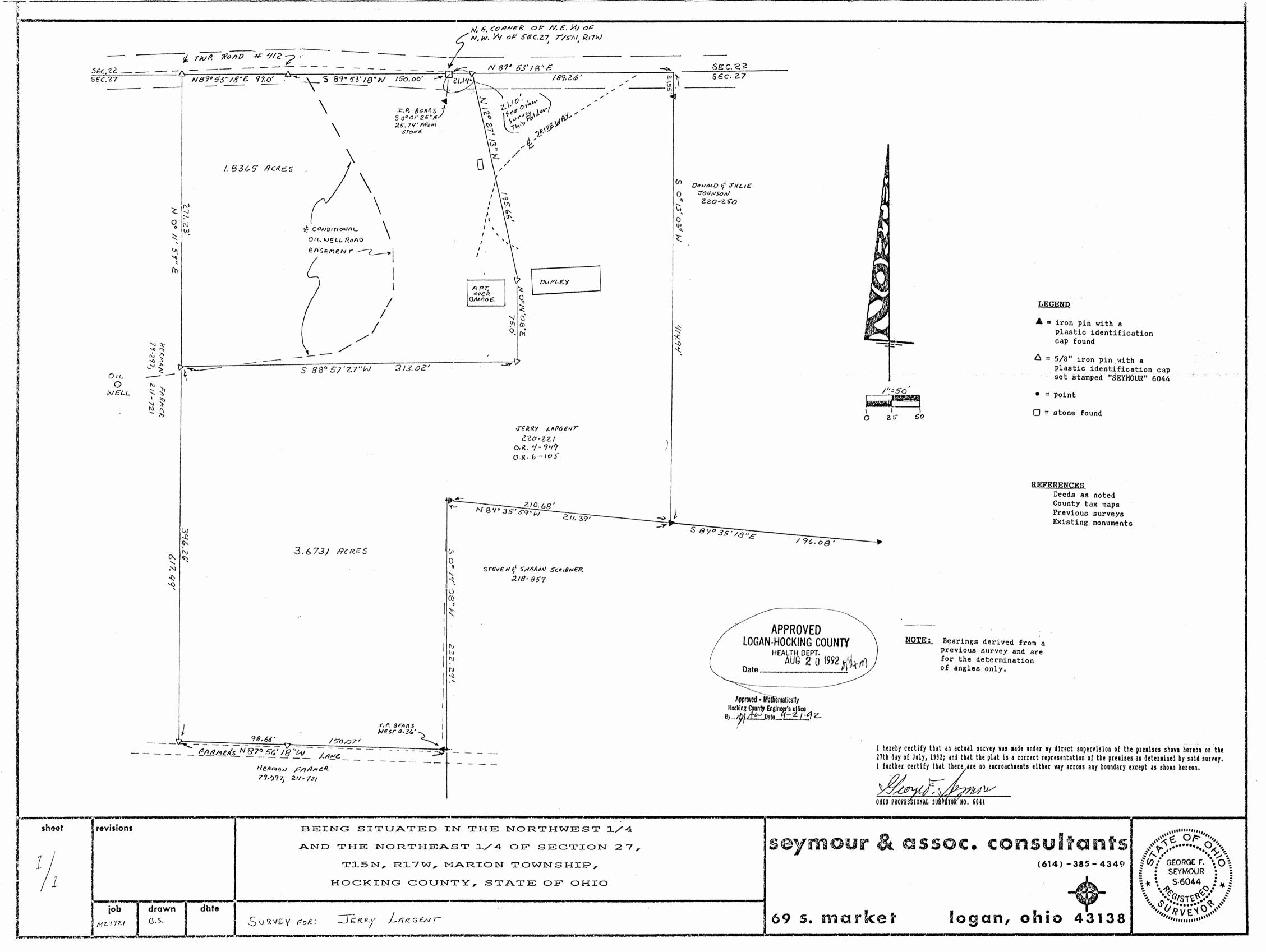
The above described tract was surveyed by George F. Seymour, Ohio Registered Surveyor No. 6044, May 2, 1981.

Approved - Mathematically
Hocking County Engineer's Office
By FA Ref Date 5-15-8/

SUBDIVISION REGULATIONS WAIVED PENDING HEALTH DEPT. APPROVAL

BY R. St

DATE 5-15-81



### EXHIBIT "A"

Being a part of the tract of land that is now or formerly in the name of Jerry Largent às recorded in Deed Book 220 at page 221, Official Record 4 at page 949 and Official Record 6 at page 105, Hocking County Recorder's Office, said tract being situated in the northeast quarter and the northwest quarter of Section 27, T15N, R17W, Marion Township, Hocking County, State of Ohio and more particularly described as follows:

Beginning at a 5/8" iron pin with a plastic identification cap set on the north line of Section 27 from which a stone found on the northeast corner of the northeast quarter of the northwest quarter of Section 27 bears, South 89 degrees 53 minutes 18 seconds West a distance of 21/14 feet, said stone being referenced by an iron pin with plastic identification cap found which bears, South 0 degrees 01 minute 25 seconds East a distance of 25.74 feet, said beginning point also being in Township Road No. 412;

Thence along the north line of Section 27 and Township Road No. 412, North 89 degrees 53 minutes 18 seconds East a distance of 189.26 feet to a point being the grantor's northeast corner;

Thence leaving said north line and Township Road No. 412 and with the grantor's east line, South 00 degrees 13 minutes 03 seconds West, passing through a 5/8" iron pin with a plastic identification cap set at 21.55 feet, going a total distance of 414.94 feet to an iron pin with a plastic identification cap found;

Thence North 84 degrees 35 minutes 59 seconds West, passing through an iron pin with a plastic identification cap found at 210.68 feet, going a total distance of 211.39 feet to a point;

Thence South 00 degrees 14 minutes 08 seconds West a distance of 232.29 feet to a point from which an iron pin with a plastic identification cap found bears West a distance of 2.36 feet:

Thence North 87 degrees 56 minutes 18 seconds West, passing through a 5/8" iron pin with a plastic identification cap set at 150.07 feet, going a total distance of 248.73 feet to a 5/8" iron pin with a plastic identification cap set on the grantor's southwest corner;

Thence along the grantor's west line, North 00 degrees 11 minutes 59 seconds East a distance of 346.26 feet to a 5/8" iron pin with a plastic identification cap set;

Thence leaving the grantor's west line, North 88 degrees 57 minutes 27 seconds East a distance of 313.02 feet to a 5/8" iron pin with a plastic identification cap set;

Thence North 00 degrees 14 minutes 08 seconds East a distance of 75.00 feet to a 5/8" iron pin with a plastic identification cap set;

Thence North 12 degrees 27 minutes 13 seconds West a distance of 195.66 feet to the place of beginning, containing 3.6731 acres, more or less, and subject to the right of way of Township Road No. 412 and all easements of record.

The bearings used in the above described tract were derived from a previous survey and are for the determination of angles only.

The above described tract was surveyed by George F. Seymour, Ohio Professional Surveyor No. 6044, July 27, 1992.

Approved - Mathematically Hocking County Engineer's office by Andro Date 1-2-1

### EXHIBIT "A"

Being a part of the tract of land that is now or formerly in the name of Jerry Largent as recorded in Deed Book 220 at page 221, Official Record 4 at page 949 and Official Record 6 at page 105, Hocking County Recorder's Office, said tract being situated in the northeast quarter and the northwest quarter of Section 27, T15N, R17W, Marion Township, Hocking County, State of Ohio and more particularly described as follows:

Beginning at a stone found on the northeast corner of the northeast quarter of the northwest quarter of Section 27 from which an iron pin with plastic identification cap found bears, South 0 degrees 01 minute 25 seconds East a distance of 25.74 feet;

Thence along the north line of Section 27, North 89 degrees 53 minutes 18 seconds East a distance of 21.14 feet to a 5/8" iron pin with a plastic identification cap set;

Thence leaving said north line and with a new line, South 12 degrees 27 minutes

Thence leaving said north line and with a new line, South 12 degrees 27 minutes 13 seconds East a distance of 195.66 to a 5/8" iron pin with a plastic identification cap set;

Thence with a new line, South 00 degrees 14 minutes 08 seconds West a distance of 75.00 feet to a 5/8" iron pin with a plastic identification cap set;

Thence with a new line, South 88 degrees 57 minutes 27 seconds West a distance of 313.02 feet to a 5/8" iron pin with a plastic identification cap set on the grantor's west line;

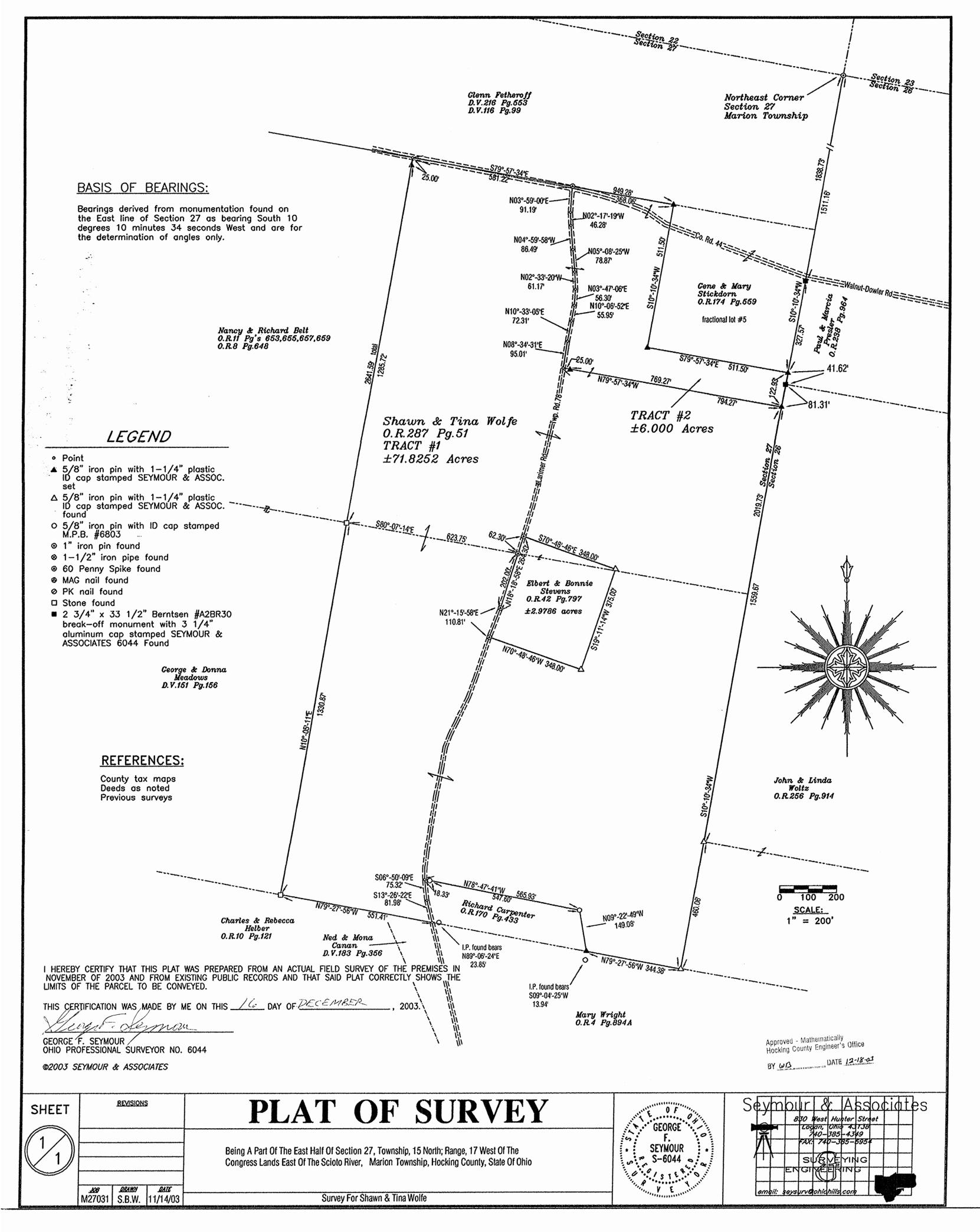
Thence along the grantor's west line, North 00 degrees 11 minutes 59 seconds East a distance of 271.23 feet to a 5/8" iron pin with a plastic identification cap set in Township Road No. 412 and the north line of Section 27;

Thence along the north line of Section 27, North 89 degrees 53 minutes 18 seconds East, passing through a 5/8" iron pin with a plastic identification cap set at 99.00 feet, going a total distance of 249.00 feet to the place of beginning, containing 1.8365 acres, more or less, and subject to the right of way of Township Road No. 412 and all easements of record.

The bearings used in the above described tract were derived from a previous survey and are for the determination of angles only.

The above described tract was surveyed by George F. Seymour, Ohio Professional Surveyor No. 6044, July 27, 1992.

Approved - Mathematically
Hocking County Engineer's office
By Mathematically
Date 9-21-9-2



# EXHIBIT "A" TRACT II – 6.000 ACRES

Being a part of the tract of land that is now or formerly in the name of Shawn and Tina Wolfe, as recorded in Official Record 287 at page 51, Hocking County Recorder's Office, said tract being part of the East half of Section 27, T15N, R17W, Marion Township, Hocking County, State of Ohio, and being more particularly described as follows:

Beginning at a 5/8" X 30" iron pin with a plastic identification cap set on the Southeast corner of a tract in the name of Gene and Mary Stickdorn recorded in Official Record 174 at page 559, on the East line of Section 27, from which a 2 3/4"X 33 1/2" Berntsen #A2BR30 break-off monument with a 3 1/4" aluminum cap stamped "Seymour & Associates 6044" found bears, North 10 degrees 10 minutes 34 seconds East a distance of 327.57 feet and from which a 1" iron pin found (and taken to be on the Northeast corner of Section 27) bears, North 10 degrees 10 minutes 34 seconds East a distance of 1,838.73 feet;

Thence along the Grantor's East line, and the East line of Section 27, South 10 degrees 10 minutes 34 seconds West, passing through 2 3/4"X 33 1/2" Berntsen #A2BR30 break-off monument with a 3 1/4" aluminum cap stamped "Seymour & Associates 6044" found at 41.62 feet, going a total distance of 122.93 feet to a 5/8" iron pin with a plastic identification cap stamped "Seymour & Associates" set;

Thence leaving the East line of Section 27, and with a new line through the Grantor's land, North 79 degrees 57 minutes 34 seconds West, passing through a 5/8" iron pin with a plastic identification cap stamped "Seymour & Associates" set at 769.27 feet, going a total distance of 794.27 feet to a point in the center of Larimer Road (Township Road 78);

Thence along the centerline of said road, and with new lines through the Grantor's land, the following nine courses:

- 1. North 08 degrees 34 minutes 31 seconds East a distance of 95.01 feet to a point;
- 2. North 10 degrees 33 minutes 05 seconds East a distance of 72.31 feet to a point;
- 3. North 10 degrees 06 minutes 52 seconds East a distance of 55.95 feet to a point;
- 4. North 03 degrees 47 minutes 06 seconds East a distance of 56.30 feet to a point;
- 5. North 02 degrees 33 minutes 20 seconds West a distance of 61.17 feet to a point;
- 6. North 05 degrees 08 minutes 25 seconds West a distance of 78.87 feet to a point;
- 7. North 04 degrees 59 minutes 58 seconds West a distance of 86.49 feet to a point;
- 8. North 02 degrees 17 minutes 19 seconds West a distance of 46.28 feet to a point, and;
- North 03 degrees 59 minutes 00 seconds East a distance of 91.19 feet to a 60d Spike set within the right-of-way of Walnut-Dowler Road (County Road 44) and on the Grantor's North line;

Thence along the Grantor's North line, South 79 degrees 57 minutes 34 seconds East a distance of 368.06 feet to a 5/8" iron pin with a plastic identification cap stamped "Seymour & Associates" set on the Grantor's Northeast corner and the Northwest corner of the Gene and Mary Stickdorn tract;

Thence along the Grantor's East line, and the West line of the Gene and Mary Stickdorn tract, South 10 degrees 10 minutes 34 seconds West a distance of 511.50 feet to a 5/8" iron pin with a plastic identification cap stamped "Seymour & Associates" set;

Thence along the South line of said tract, South 79 degrees 57 minutes 34 seconds East a distance of 511.50 feet to the principle place of beginning containing 6.000 acres, more or less, and subject to the rights-of-way of Larimer Road (Township Road 78), Walnut-Dowler Road (County Road 44) and subject to all easements of record.

All 5/8" X 30" iron pins with plastic identification caps set are stamped "Seymour & Associates".

The bearings used in the above described tract were based on monumentation found on the East line of Section 27 as bearing, South 10 degrees 10 minutes 34 seconds West and are for the determination of angles only.

The above described tract was surveyed by George D Seymour, Ohio Professional Surveyor No. 6044, in November of 2003.

SO/ONAL SURVICION

George F. Seymour, P.S. 6044

Date Date

# EXHIBIT "A" TRACT I – 71.8252 ACRES

Being a part of the tract of land that is now or formerly in the name of Shawn and Tina Wolfe, as recorded in Official Record 287 at page 51, Hocking County Recorder's Office, said tract being part of the East half of Section 27, T15N, R17W, Marion Township, Hocking County, State of Ohio, and being more particularly described as follows:

Beginning at a 5/8" X 30" iron pin with a plastic identification cap set on the East line of Section 27, from which 2 3/4" X 33 1/2" Berntsen #A2BR30 break-off monument with a 3 1/4" aluminum cap stamped "Seymour & Associates 6044" found bears, North 10 degrees 10 minutes 34 seconds East a distance of 81.31 feet, from which a 5/8" iron pin with a plastic identification cap stamped "Seymour & Associates" set bears, North 10 degrees 10 minutes 34 seconds East a distance of 122.93 feet, from which 2 3/4" X 33 1/2" Berntsen #A2BR30 break-off monument with a 3 1/4" aluminum cap stamped "Seymour & Associates 6044" found bears, North 10 degrees 10 minutes 34 seconds East a distance of 450.50 feet and from which a 1" iron pin found on the Northeast corner of Section 27 bears, North 10 degrees 10 minutes 34 seconds East a distance of 1,961.66 feet;

Thence along the East line of Section 27, South 10 degrees 10 minutes 34 seconds West, passing through a 5/8" iron pin with a plastic identification cap stamped "Seymour & Associates" found at 1,559.67 feet, going a total distance of 2,019.73 feet to a 5/8" iron pin with a plastic identification cap stamped "Seymour & Associates" found on the Grantor's Southeast corner;

Thence along the Grantor's South line, North 79 degrees 27 minutes 56 seconds West a distance of 344.38 feet to a 5/8" iron pin with a plastic identification cap stamped "Seymour & Associates" set, from which an iron pin with a plastic identification cap stamped "MPB-6803" found bears, South 09 degrees 04 minutes 25 seconds West a distance of 13.94 feet;

Thence leaving the Grantor's South line, and along the East line of a tract in the name of Richard Carpenter, as recorded in Official Record 170 at page 433, North 09 degrees 22 minutes 49 seconds West a distance of 149.08 feet to an iron pin with a plastic identification cap stamped "MPB-6803" found;

Thence along the North line of the Richard Carpenter tract, North 78 degrees 47 minutes 41 seconds West, passing through an iron pin with a plastic identification cap stamped "MPB-6803" found at 547.60 feet, going a total distance of 565.93 feet to a point in the center of Larimer Road (Township Road 78);

Thence along the center of said road, the following two courses:

- 1. South 06 degrees 50 minutes 09 seconds East a distance of 75.32 feet to a point, and;
- 2. South 13 degrees 26 minutes 22 seconds East a distance of 81.98 feet to a point on the Grantor's South line, from which an iron pin with a plastic identification cap stamped "MPB-6803" found bears, North 89 degrees 06 minutes 24 seconds East a distance of 23.85 feet;

Thence leaving the center of said road, and along the Grantor's South line, North 79 degrees 27 minutes 56 seconds West a distance of 551.41 feet to a stone found on the Grantor's Southwest corner;

Thence along the Grantor's West line, North 10 degrees 05 minutes 11 seconds East, passing through a stone found at 1,330.87 feet and passing through a 5/8" iron pin with a plastic identification cap stamped "Seymour & Associates" set at 2,616.59 feet, going a total distance of 2,641.59 feet to a point being the Grantor's Northwest corner and in the right-of-way of Walnut-Dowler Road (County Road 44);

Thence along the Grantor's North line, South 79 degrees 57 minutes 34 seconds East a distance of 581.22 feet to a 60d spike set within the right-of-way of Walnut-Dowler Road (County Road 44);

Thence leaving the Grantor's North line, with a new line through the Grantor's land and along the centerline of Larimer Road (Township Road 78), the following nine courses:

- 1. South 03 degrees 59 minutes 00 seconds West a distance of 91.19 feet to a point;
- 2. South 02 degrees 17 minutes 19 seconds East a distance of 46.28 feet to a point;
- 3. South 04 degrees 59 minutes 58 seconds East a distance of 86.49 feet to a point;

Seymour & Associates 830 W. Hunter St. Logan, Ohio 43138

# EXHIBIT "A" TRACT I – 71.8252 ACRES (Con't)

- 4. South 05 degrees 08 minutes 25 seconds East a distance of 78.87 feet to a point;
- 5. South 02 degrees 33 minutes 20 seconds East a distance of 61.17 feet to a point;
- 6. South 03 degrees 47 minutes 06 seconds West a distance of 56.30 feet to a point;
- 7. South 10 degrees 06 minutes 52 seconds West a distance of 55.95 feet to a point;
- 8. South 10 degrees 33 minutes 05 seconds West a distance of 72.31 feet to a point, and;
- 9. South 08 degrees 34 minutes 31 seconds West a distance of 95.01 feet to a point;

Thence leaving the center of said road, and with a new line through the Grantor's land, South 79 degrees 57 minutes 34 seconds East, passing through a 5/8" iron pin with a plastic identification cap stamped "Seymour & Associates" set at 25.00 feet, going a total distance of 794.27 feet to the point of beginning, after excepting out a 2.9786 acre tract in the name of Elbert and Bonnie Stevens recorded in Official Record 42 at page 797, making a total of 71.8252 acres, more or less, and subject to the rights-of-way of Larimer Road (Township Road 78), Walnut-Dowler Road (County Road 44) and subject to all easements of record.

All 5/8" X 30" iron pins with plastic identification caps set are stamped "Seymour & Associates".

The bearings used in the above described tract were based on monumentation found on the East line of Section 27 as bearing, South 10 degrees 10 minutes 34 seconds West and are for the determination of angles only.

The above described tract was surveyed by George F. Seymour, Ohio Professional Surveyor No. 6044, in November of 2003.

George F. Seymour, P.S. 6044

December 16-03
Date

Approved - Mathematically Hocking County Engineer's Office

DATE 12-18-03

# Seymour & Associates 830 West Hunter Street Logan, Onio 43138 740-385-4349 FAX: 740-385-5954 SURVEYING ENGINEERING email: seysurv@ohiahills.com

### PLAT OF SURVEY

Being A Part Of The East Half Of Section 27, Township, 15 North; Range, 17 West Of The

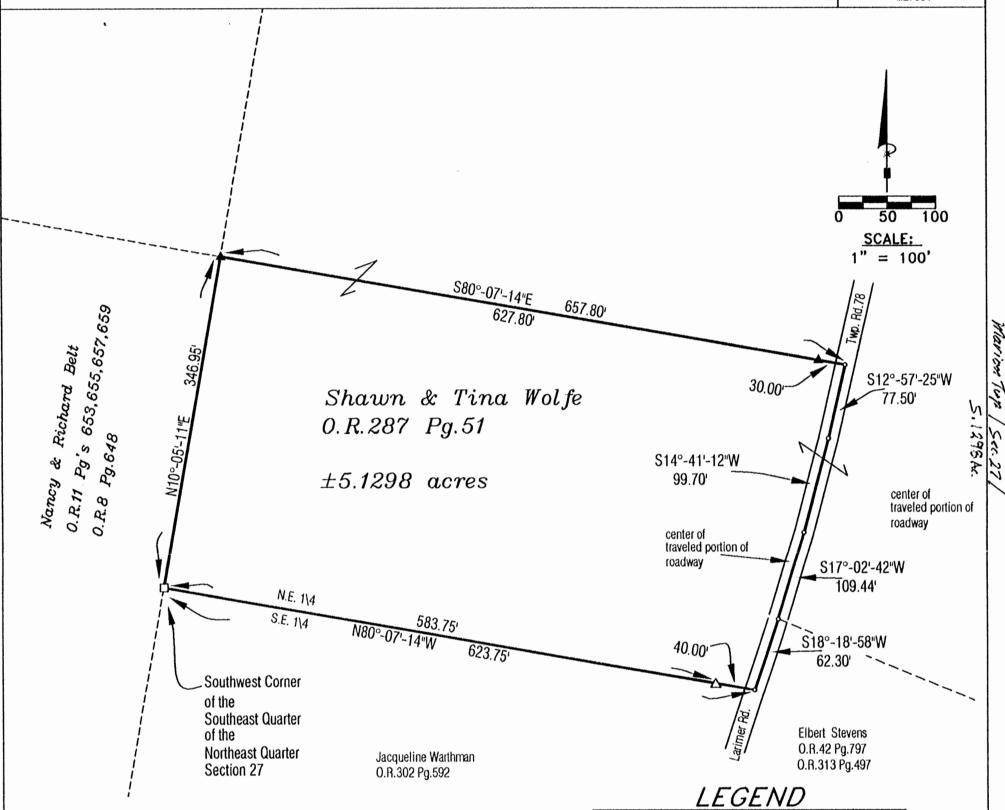
Congress Lands East Of The Scioto River, Marion Township, Hocking County, State Of Ohio



DATE: 5/2/04

DRAWN BY: 3. b. w.

R: Shawn & Tina Wolfe Shawn & Tina Wolfe



### BASIS OF BEARINGS:

Bearings derived from monumentation found on the North line of the Southeast Quarter as bearing South 80 degrees 07 minutes 14 seconds East and are for the determination of angles only.

- Point
- ▲ 5/8" X 30" iron pin with 1-1/4" plastic ID cap stamped SEYMOUR & ASSOC. set
- △ 5/8" iron pin with 1-1/4" plastic ID cap stamped SEYMOUR & ASSOC. found
- 0 1/2" iron pin with ID cap stamped M.P.B. #6803 found
- $\otimes$  1-1/2" iron pipe found
- MAG nail set
- MAG nail found
- Ø PK nail found
- ☐ Stone found
- Railroad spike found

I HEREBY CERTIFY THAT THIS PLAT WAS PREPARED FROM AN ACTUAL FIELD SURVEY OF THE PREMISES IN APRIL OF 2005 AND FROM EXISTING PUBLIC RECORDS AND THAT SAID PLAT CORRECTLY SHOWS THE LIMITS OF THE PARCEL TO BE CONVEYED.

THIS CERTIFICATION WAS MADE BY ME ON THIS \_\_\_\_\_ DAY OF \_\_\_\_\_\_\_\_, 2005.

GEORGE F. SEYMOUR OHIO PROFESSIONAL SURVEYOR NO. 6044

©2005 SEYMOUR & ASSOCIATES

Approved - Mathematically Hocking County Engineer's Office

BY WB DATE 05-06-05

# EXHIBIT "A" 5.1298 ACRE TRACT

Being a part of the tract of land that is now or formerly in the name of Shawn and Tina Wolfe, as recorded in Official Record 287 at page 51, Hocking County Recorder's Office, said tract being part of the East half of Section 27, T15N, R17W, Marion Township, Hocking County, State of Ohio, and being more particularly described as follows:

Beginning at a stone found on the Southwest corner of the Southeast quarter of the Northeast quarter of Section 27;

Thence along said quarter quarter line and the Grantor's West line, North 10 degrees 05 minutes 11 seconds East a distance of 346.95 feet to a 5/8" X 30" iron pin with a 1 1/4" plastic identification cap stamped "Seymour & Associates" set;

Thence with a new line through the Grantor's land, South 80 degrees 07 minutes 14 seconds East, passing through a 5/8" X 30" iron pin with a 1 1/4" plastic identification cap stamped "Seymour & Associates" set at 627.80 feet, going a total distance of 657.80 feet to a point in the center of the traveled portion of Larimer Road (Township Road 78);

Thence along the center of the traveled portion of said road, the following four courses:

- 1. South 12 degrees 57 minutes 25 seconds West a distance of 77.50 feet to a point,
- 2. South 14 degrees 41 minutes 12 seconds West a distance of 99.70 feet to a point;
- 3. South 17 degrees 02 minutes 42 seconds West a distance of 109.44 feet to a point and;
- 4. South 18 degrees 18 minutes 58 seconds West a distance of 62.30 feet to a point;

Thence leaving the center of the traveled portion of said road, North 80 degrees 07 minutes 14 seconds West, passing through a 5/8" X 30" iron pin with a 1 1/4" plastic identification cap stamped "Seymour & Associates" found at 40.00 feet, going a total distance of 623.75 feet to the point of beginning containing 5.1298 acres, more or less, and subject to the right-of-way of Larimer Road (Township Road 78) and all easements of record.

All 5/8" X 30" iron pins with 1 1/4" plastic identification caps set are stamped "Seymour & Associates".

The bearings used in the above described tract were based on monumentation found on the North line of the Southeast quarter of Section 27 as bearing, South 80 degrees 07 minutes 14 seconds East and are for the determination of angles only.

The above described tract was surveyed by George F. Seymour, Ohio Professional Surveyor No. 6044, in April of 2005.

SEYMOUR


George F. Seymour, P.S. 6044

May 5

Approved - Mathematically Hocking County Engineer's Office

EY W/3 DATE OS-06-05

Seymour & Associat 830 W. Hunter St. Logan, Ohio 43138



## PLAT OF SURVEY

Being A Part Of The East Half Of Section 27, Township, 15 North; Range, 17 West Of The

Congress Lands East Of The Scioto River, Marion Township, Hocking County, State Of Ohio



DATE: 5\2\05 DRAWN BY:

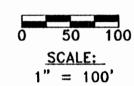
SBW <u>108</u> £: 1127051

FOR:

Shawn & Tina Wolfe

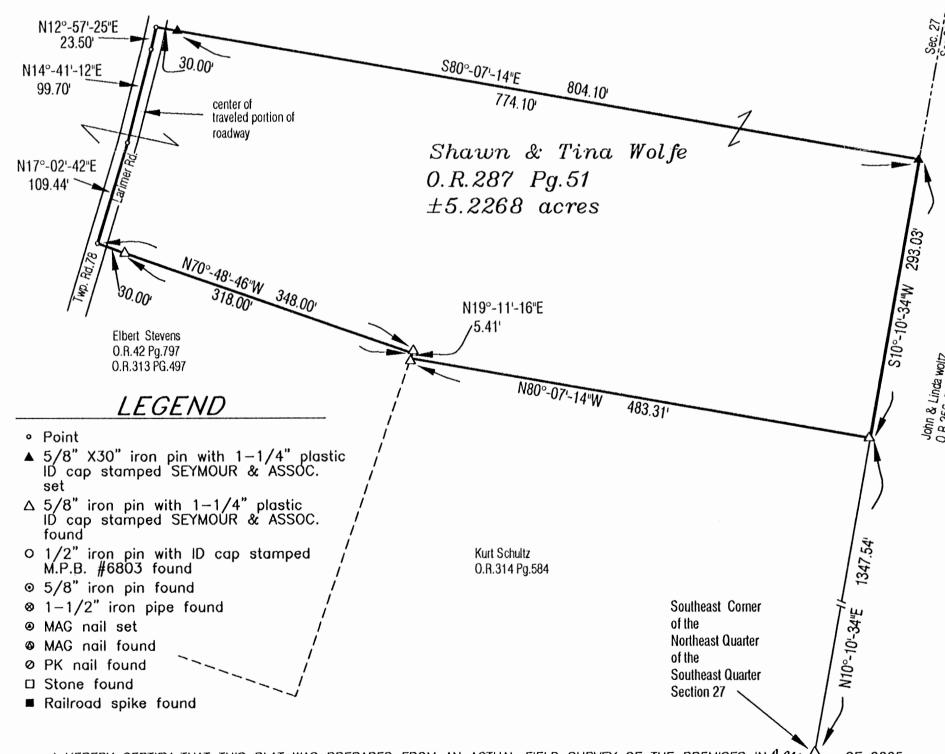
BASIS OF BEARINGS:

Bearings derived from monumentation found on the East line of Section 27 as bearing South 10 degrees 10 minutes 34 seconds West and are for the determination of angles only.



### **REFERENCES:**

County tax maps Deeds as noted Previous surveys



I HEREBY CERTIFY THAT THIS PLAT WAS PREPARED FROM AN ACTUAL FIELD SURVEY OF THE PREMISES IN APRICAL OF 2005 AND FROM EXISTING PUBLIC RECORDS AND THAT SAID PLAT CORRECTLY SHOWS THE LIMITS OF THE PARCEL TO BE CONVEYED.

THIS CERTIFICATION WAS MADE BY ME ON THIS \_\_\_\_\_\_\_\_\_, DAY OF \_\_\_\_\_\_\_\_\_\_, 2005.

GEORGE F. SEYMOUR OHIO PROFESSIONAL SURVEYOR NO. 6044 Approved - Mathematically Hocking County Engineer's Office

©2005 SEYMOUR & ASSOCIATES

BY WIS DATE 05-00-05

# Seymour & Associates 830 W. Hunter St. Logan, Ohio 43138

# EXHIBIT "A" 5.2268 ACRE TRACT

Being a part of the tract of land that is now or formerly in the name of Shawn and Tina Wolfe, as recorded in Official Record 287 at page 51, Hocking County Recorder's Office, said tract being part of the East half of Section 27, T15N, R17W, Marion Township, Hocking County, State of Ohio, and being more particularly described as follows:

Beginning at a 5/8" X 30" iron pin with a 1 1/4" plastic identification cap stamped "Seymour & Associates" found on the East line of Section 27 from which a 5/8" X 30" iron pin with a 1 1/4" plastic identification cap stamped "Seymour & Associates" found on the Southeast corner of the Northeast quarter of the Southeast quarter of Section 27 bears South 10 degrees 10 minutes 34 seconds West a distance of 1347.54 feet;

Thence North 80 degrees 07 minutes 14 seconds West a distance of 483.31 feet to a 5/8" X 30" iron pin with a 1 1/4" plastic identification cap stamped "Seymour & Associates" found;

Thence North 19 degrees 11 minutes 16 seconds East a distance of 5.41 feet to a 5/8" X 30" iron pin with a 1 1/4" plastic identification cap stamped "Seymour & Associates" found;

Thence North 70 degrees 48 minutes 46 seconds West, passing through a 5/8" X 30" iron pin with a 1 1/4" plastic identification cap stamped "Seymour & Associates" found at 318.00 feet, going a total distance of 348.00 feet to a point in the center of the traveled portion of Larimer Road (Township Road 78);

Thence along the center of the traveled portion of said road, the following three courses:

- 1. North 17 degrees 02 minutes 42 seconds East a distance of 109.44 feet to a point;
- 2. North 14 degrees 41 minutes 12 seconds East a distance of 99.70 feet to a point and;
- 3. North 12 degrees 57 minutes 25 seconds East a distance of 23.50 feet to a point;

Thence leaving the center of the traveled portion of said road, and with a new line through the Grantor's land, South 80 degrees 07 minutes 14 seconds East, passing through a 5/8" iron pin with a 1 1/4" plastic identification cap stamped "Seymour & Associates" set at 30.00 feet, going a total distance of 804.10 feet to a 5/8" iron pin with a 1 1/4" plastic identification cap stamped "Seymour & Associates" set on the East line of Section 27;

Thence along the East line of Section 27, South 10 degrees 10 minutes 34 seconds West, a distance of 293.03 feet to the point of beginning containing 5.2268 acres, more or less, and subject to the right-of-way of Larimer Road (Township Road 78) and all easements of record.

All 5/8" X 30" iron pins with 1 1/4" plastic identification caps set are stamped "Seymour & Associates".

The bearings used in the above described tract were based on monumentation found on the East line of Section 27 as bearing, South 10 degrees 10 minutes 34 seconds West and are for the determination of angles only.

The above described tract was surveyed by George F. Seymour, Ohio Professional Surveyor No. 6044, in April of 2005.

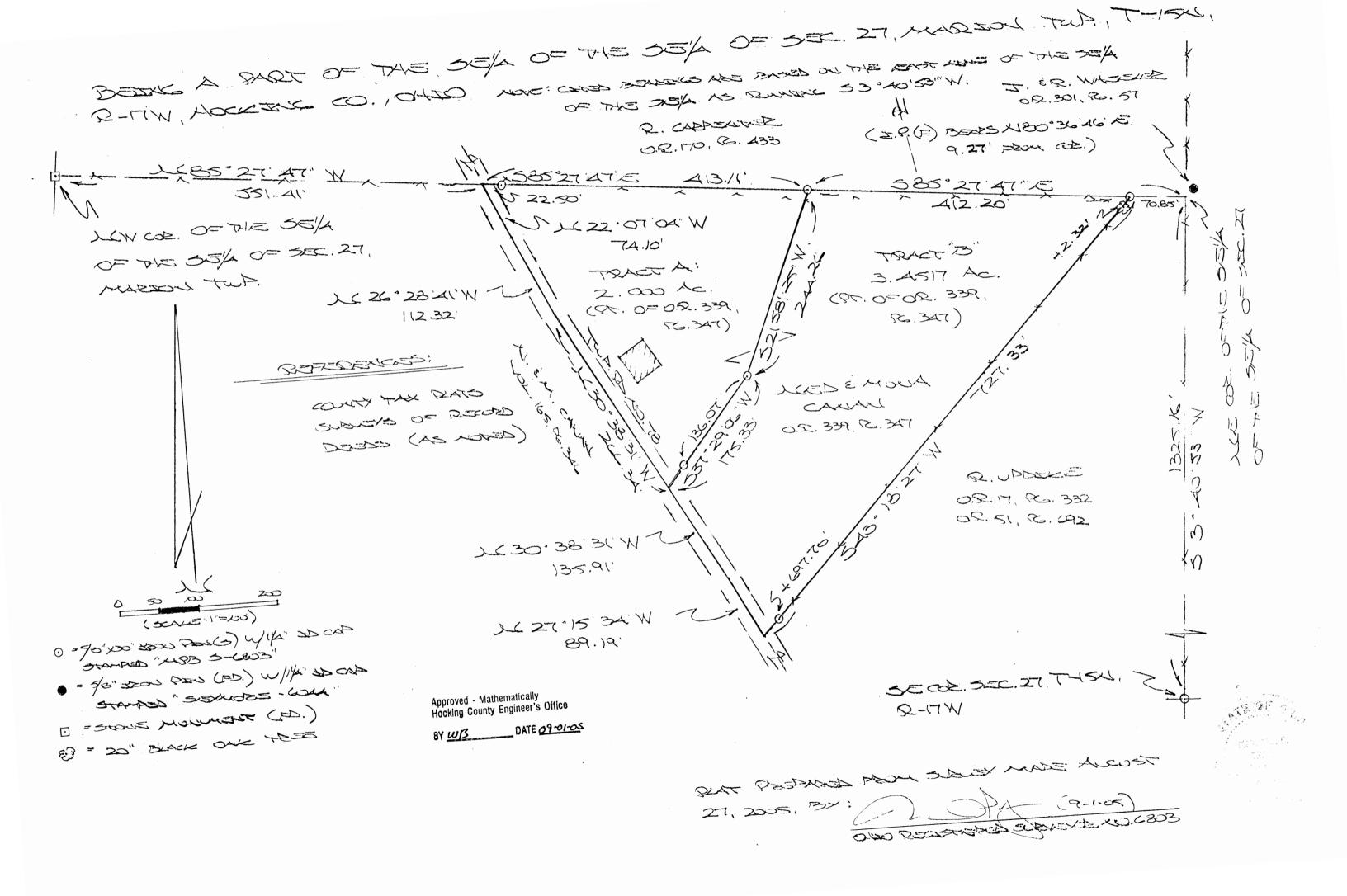
SEYMOUR S-6044

George F. Seymour, P.S. 6044

May 6. 05 Date

Approved - Mathematically Hocking County Engineer's Office

BY <u>W13</u> DATE <u>05060</u>S



### DESCRIPTION OF SURVEY FOR MR. & MRS. NED CANAN

### TRACT "A":

Being a part of the 5.00 Ac. tract described in Vol. 339, Pg. 347, Hocking Co. Official Records, situated in the SE ¼ of the SE ¼ of Sec. 27, Marion Twp., T-15N, R-17W, Hocking Co., Ohio, and being more particularly described as follows:

Beginning at the intersection of the north line of said SE ¼ of the SE ¼ with the centerline of Twp. Rd. No. 78, said point being referenced by a stone monument found on the NW corner of said quarter-quarter section which bears N 85 degrees 27' 47" E a distance of 551.41 ft.;

Thence, with the north line of said quarter-quarter section, S 85 degrees 27' 47" E, passing an iron pin set at 22.50 ft., going a distance of 413.11 ft. to an iron pin set; Thence with new lines the following two (2) courses:

1) S 21 degrees 58' 25" W a distance of 244.26 ft. to an iron pin set;

2) S 37 degrees 29' 06" W, passing an iron pin set at 136.07 ft., going a total distance of 175.33 ft. to a point in the center of Twp. Rd. No. 78;

Thence with the center of said Twp. road the following three (3) courses:

1) N 30 degrees 38' 31" W a distance of 266.34 ft. to a point;

2) N 26 degrees 28' 41" W a distance of 112.32 ft. to a point;

3) N 22 degrees 07' 04" W a distance of 74.10 ft. to the place of beginning, containing 2.000 acres, more or less, and being subject to the right-of-way of Twp. Rd. No. 78 and all valid easements.

Cited bearings are based on the east line of the SE ¼ of the SE ¼ of Sec. 27 as running S 3 degrees 40' 53" W.

All iron pins described as being set are 5/8" X 30" with a 1 1/4" I.D. cap stamped "M.P.B. S-6803".

The above description is the result of an actual survey made by Michael P. Berry, Ohio Registered Surveyor No. 6803, on August 27, 2005.

Approved - Mathematically Hocking County Engineer's Office

BY <u>WB</u> DATE <u>09-01-0</u>5

Michael P. Berry

#6803

### DESCRIPTION OF SURVEY FOR MR. & MRS. NED CANAN

### TRACT "B":

Being a part of the 5.00 Ac. tract described in Vol. 339, Pg. 347, Hocking Co. Official Records, situated in the SE ¼ of the SE ¼ of Sec. 27, Marion Twp., T-15N, R-17W, Hocking Co., Ohio, and being more particularly described as follows:

Beginning, for reference, at a point on the NE corner of said SE ¼ of the SE ¼, said point being referenced by an iron pin found which bears N 80 degrees 36' 46" E a distance of 9.27 ft.;

Thence, with the north line of said SE/14 of the SE ¼, N 85 degrees 27' 47" W a distance of 70.85 ft. to an iron pin set, said pin being the principal place of beginning for the tract herein described;

Thence, with the southeasterly line of the tract of which this survey is a part and along an existing fence, S 43 degrees 18' 27" W, passing a 20" Black Oak tree at 2.32 ft. and an iron pin set at 697.70 ft., going a total of 727.33 ft. to a point in the center of Twp. Rd. No. 78;

Thence with the centerline of said Twp. road the following two (2) courses:

- 1) N 27 degrees 15' 34" W a distance of 89.19 ft. to a point;
- 2) N 30 degrees 38' 31" W a distance of 135.91 ft. to a point;

Thence leaving Twp. Rd. No. 78 and with new lines the following two (2) courses:

- 1) N 37 degrees 29' 06" E, passing an iron pin set at 39.26 ft., going a total distance of 175.33 ft. to an iron pin set;
- 2) N 21 degrees 58' 25" E a distance of 244.26 ft. to an iron pin set on the north line of the SE ¼ of the SE ¼;

Thence, with said north line, S 85 degrees 27' 47" E a distance of 412.20 ft. to the principal place of beginning, containing 3.4517 acres, more or less, and being subject to the right-of-way of Twp. Rd. 78 and all valid easements.

Cited bearings are based on the east line of the SE ¼ of the SE ¼ of Sec. 27 as running S 3 degrees 40' 53" W.

All iron pins described as being set are 5/8" X 30" with a 1 1/4" I.D. cap stamped "M.P.B. S-6803".

All iron pins described as being found are 5/8" with a 1 1/4" I.D. cap stamped "Seymore 6044".

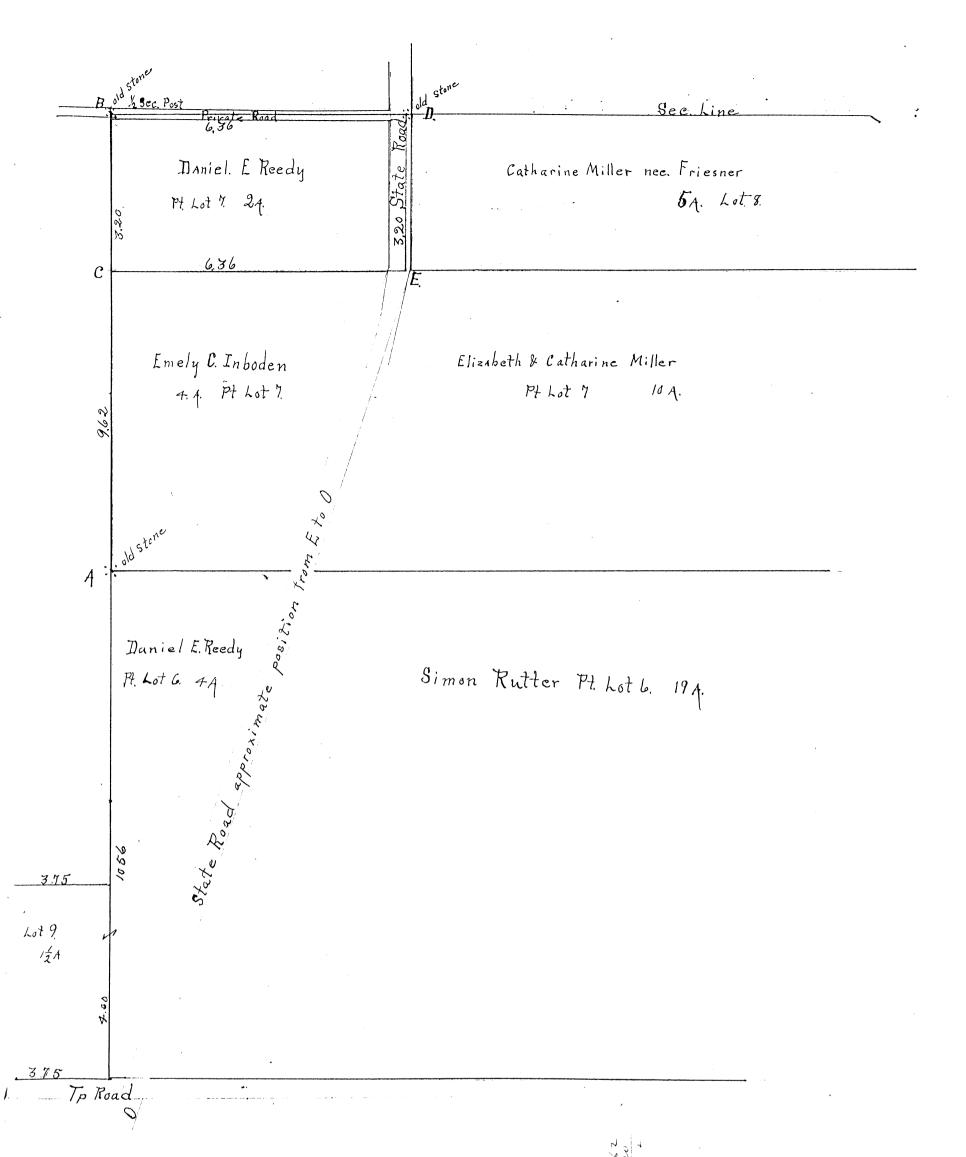
The above description is the result of an actual survey made by Michael P. Berry, Ohio Registered Surveyor No. 6803, on August 27, 2005.

Approved - Mathematically Hocking County Engineer's Office

BY <u>WB</u> DATE 09-01-05

Michael P. Berry

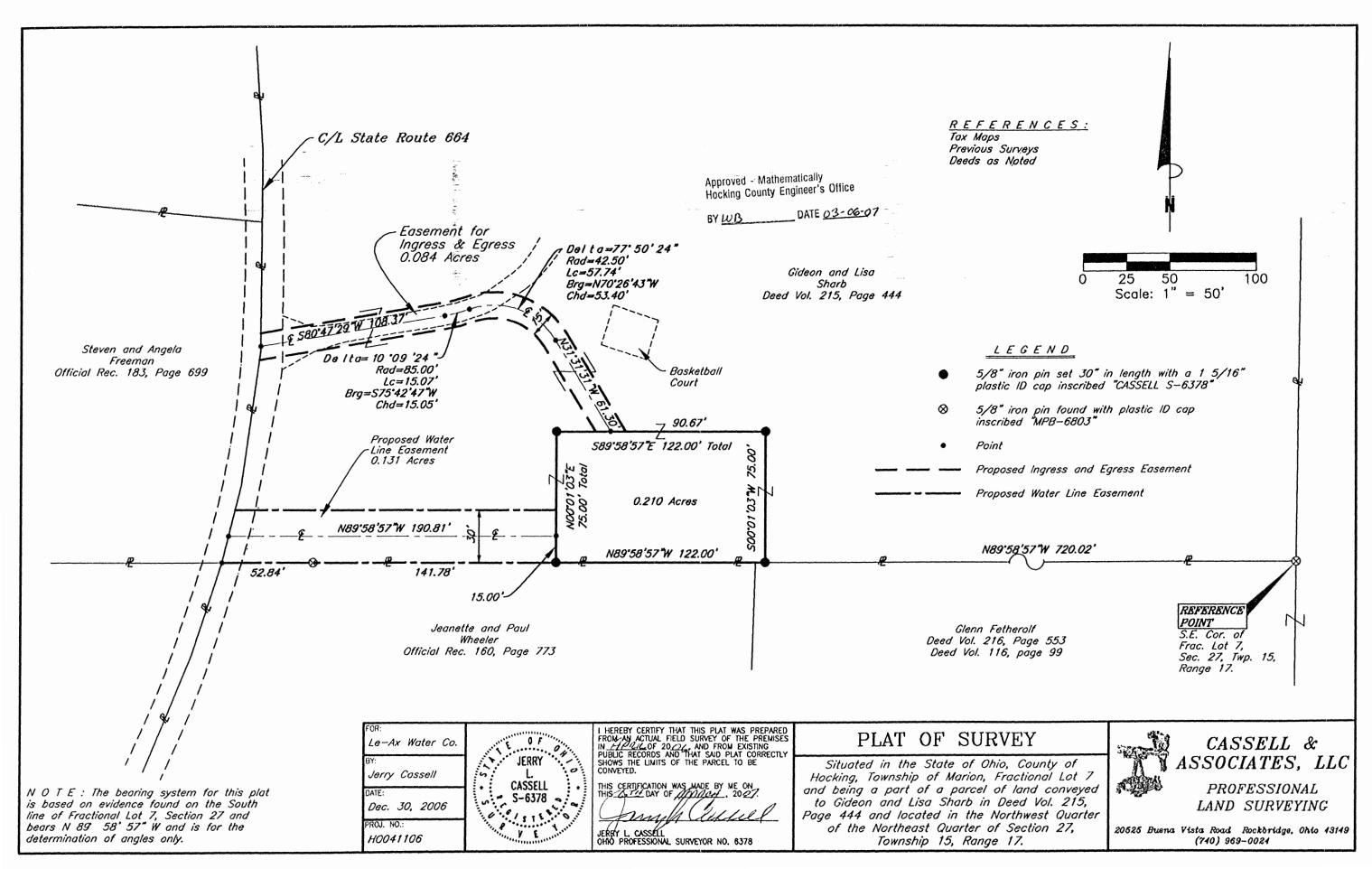
#6803



# Pt. N. W. 4 N. E. 4 Sec. 27 Tp. 15 R. 17

4 4 4 1 7 1 1 7 1	
Atrequest of Nelson Inboden and Daniel	L Reedy made survey to cut of trom
north end of lot 7 rectangular strip co	intaining 2.4. Found old stone at
A 9.W corner of Lot 1. Ran N. returned dist	ance found stone on line 18 Lks too far N.
Stone at B has been at present location for	50 yrs. to the knowledge of reliable witnesses.
	t'book. Found stone at 11 in east line from Ballowing
Var. of 4° W. Found line BD 11/ks. too long. for re	turned distance. This line is 636 chs.
Turne 90° to Rt. off line BD. Made line DE 3.20 chs. 1	
Nelson Inboden) chainmen Sur	^
Janiel Reedy S	James Bebout Surveyor Hæking Co.
FROM RECORD	Consideration to the contraction of the contraction
AT CONTRACT ROAD	

FROM RECORD
OF SURVEYS BOOK
#1 PAGE_176#177
HOCKING COUNTY
ENGINEERS
OFFICE



### **DESCRIPTION OF A 0.210 ACRE PARCEL**

Situated in the State of Ohio, County of Hocking, Township of Marion and being a part of a parcel of land as conveyed to Gideon and Lisa Sharb (hereinafter referred to as "Grantor") in Deed Vol. 215, Page 444 and located in Fractional Lot 7, Section 27, Township 15, Range 17 and being more particularly described as follows:

Commencing for reference at a 5/8 inch iron pin found with a plastic identification cap inscribed "MPB-6803", said iron pin being the Southeast corner of Fractional Lot 7, the Grantor's Southeasterly property corner, and on the Northeasterly property corner of a parcel of land conveyed to Glenn Fetherolf in Deed Volume 216, Page 553 and Deed Volume 116, Page 99;

Thence N 89° 58' 57" W along the Southerly line of Fractional Lot 7, the Grantor's Southerly property line and the Northerly property line of the aforementioned Fetherolf parcel a distance of 720.02 feet to an iron pin set, said iron pin being the <u>TRUE POINT</u> <u>OF BEGINNING</u> for the parcel herein described;

Thence continuing N 89° 58' 57" W along the Southerly line of Fractional Lot 7, the Grantor's Southerly property line, the Northerly property line of the aforementioned Fetherolf parcel and the Northerly property line of a parcel of land conveyed to Jeanette and Paul Wheeler in Official Record 160, Page 773 a distance of 122.00 feet to an iron pin set;


Thence through the Grantor's lands the following three (3) courses:

- 1) N 00° 01' 03" E a distance of 75.00 feet to an iron pin set;
- 2) S 89° 58' 57" E a distance of 122.00 feet to an iron pin set;
- 3) S 00° 01' 03" W a distance of 75.00 feet to the point of beginning, containing 0.210 Acres, more or less, and subject to all legal easements and rights of way of record.

All iron pins set are 5/8-inch iron pins 30" in length with a 1 5/16 inch plastic identification caps inscribed "CASSELL S-6378."

The bearing system for this description is based on the South line of Fractional Lot 7, Section 27 and bears N 89° 58' 57" W and is for the determination of angles only.

This description was prepared on March 3, 2007 by Jerry L. Cassell, Ohio Professional Surveyor No. 6378 and is based on an actual field survey of the premises in April of 2006 and existing public records.



Jerry L. Cassell, P.S.

Approved Mathematically Hocking County Engineer's Office

EY WB DATE 03-06-07

# DESCRIPTION OF A 0.131 ACRE EASEMENT FOR WATER LINE PLACEMENT

Situated in the State of Ohio, County of Hocking, Township of Marion and being a part of a parcel of land as conveyed to Gideon and Lisa Sharb (hereinafter referred to as "Grantor") in Deed Vol. 215, Page 444 and located in Fractional Lot 7, Section 27, Township 15, Range 17 and being more particularly described as follows:

Commencing for reference at a 5/8 inch iron pin found with a plastic identification cap inscribed "MPB-6803", said iron pin being the Southeast corner of Fractional Lot 7, the Grantor's Southeasterly property corner, and on the Northeasterly property corner of a parcel of land conveyed to Glenn Fetherolf in Deed Volume 216, Page 553 and Deed Volume 116, Page 99;

Thence N 89° 58' 57" W along the Southerly line of Fractional Lot 7, the Grantor's Southerly property line, the Northerly property line of the aforementioned Fetherolf parcel and the Northerly property line of a parcel of land conveyed to Jeanette and Paul Wheeler in Official Record 160, Page 773 a distance of 842.02 feet to an iron pin set (passing an iron pin set at 720.02 feet);


Thence N 00° 01' 03" E through the Grantor's lands a distance of 15.00 feet to the <u>TRUE POINT OF BEGINNING</u> of the centerline of an easement 30 feet in width for water line placement;

Thence N 89° 58' 57" W continuing through the Grantor's lands and with the centerline of said easement a distance of 190.81 feet to the Grantor's Westerly property line, the centerline of State Route 664 and the terminus of said easement centerline, containing 0.131 Acres, more or less, and subject to all legal easements and rights of way of record.

All iron pins set are 5/8-inch iron pins 30" in length with a 1 5/16 inch plastic identification caps inscribed "CASSELL S-6378."

The bearing system for this description is based on the South line of Fractional Lot 7, Section 27 and bears N 89° 58′ 57" W and is for the determination of angles only.

This description was prepared on March 3, 2007 by Jerry L. Cassell, Ohio Professional Surveyor No. 6378 and is based on an actual field survey of the premises in April of 2006 and existing public records.



Serry L. Cassell, P.S.

Approved - Mathematically Hocking County Engineer's Office

EY WB DATE 03-06-07

# DESCRIPTION OF A 0.084 ACRE EASEMENT FOR INGRESS AND EGRESS

Situated in the State of Ohio, County of Hocking, Township of Marion and being a part of a parcel of land as conveyed to Gideon and Lisa Sharb (hereinafter referred to as "Grantor") in Deed Vol. 215, Page 444 and located in Fractional Lot 7, Section 27, Township 15, Range 17 and being more particularly described as follows:

Commencing for reference at a 5/8 inch iron pin found with a plastic identification cap inscribed "MPB-6803", said iron pin being the Southeast corner of Fractional Lot 7, the Grantor's Southeasterly property corner, and on the Northeasterly property corner of a parcel of land conveyed to Glenn Fetherolf in Deed Volume 216, Page 553 and Deed Volume 116, Page 99;

Thence N 89° 58' 57" W along the Southerly line of Fractional Lot 7, the Grantor's Southerly property line, the Northerly property line of the aforementioned Fetherolf parcel and the Northerly property line of a parcel of land conveyed to Jeanette and Paul Wheeler in Official Record 160, Page 773 a distance of 720.02 feet to an iron pin set;

Thence N 00° 01' 03" E through the Grantor's lands a distance of 75.00 feet to an iron pin set;

Thence N 89° 58' 57" W continuing through the Grantor's lands a distance of 90.67 feet to the <u>TRUE POINT OF BEGINNING</u> of the centerline of an easement 15 feet in width, for ingress and egress;


Thence continuing through the Grantor's lands and along the centerline of said easement the following four (4) courses:

- 1) N 31° 31' 31" W a distance of 61.30 feet to a point;
- 2) With a curve to the left having a deflection angle of 77° 50' 24", a radius of 42.50 feet and a curve length of 57.74 feet, N 70° 26' 43" W a chord distance of 53.40 feet to a point;
- 3) With a curve to the right having a deflection angle of 10° 09' 24", a radius of 85.00 feet and a curve length of 15.07 feet, S 75° 42' 47" W a chord distance of 15.05 feet to a point;
- 4) S 80° 47' 29" W a distance of 108.37 feet to the Grantor's Westerly property line, the centerline of State Route 664 and the terminus of said easement centerline, containing 0.084 Acres, more or less, and subject to all legal easements and rights of way of record.

All iron pins set are 5/8-inch iron pins 30" in length with a 1 5/16 inch plastic identification caps inscribed "CASSELL S-6378."

The bearing system for this description is based on the South line of Fractional Lot 7, Section 27 and bears N 89° 58' 57" W and is for the determination of angles only.

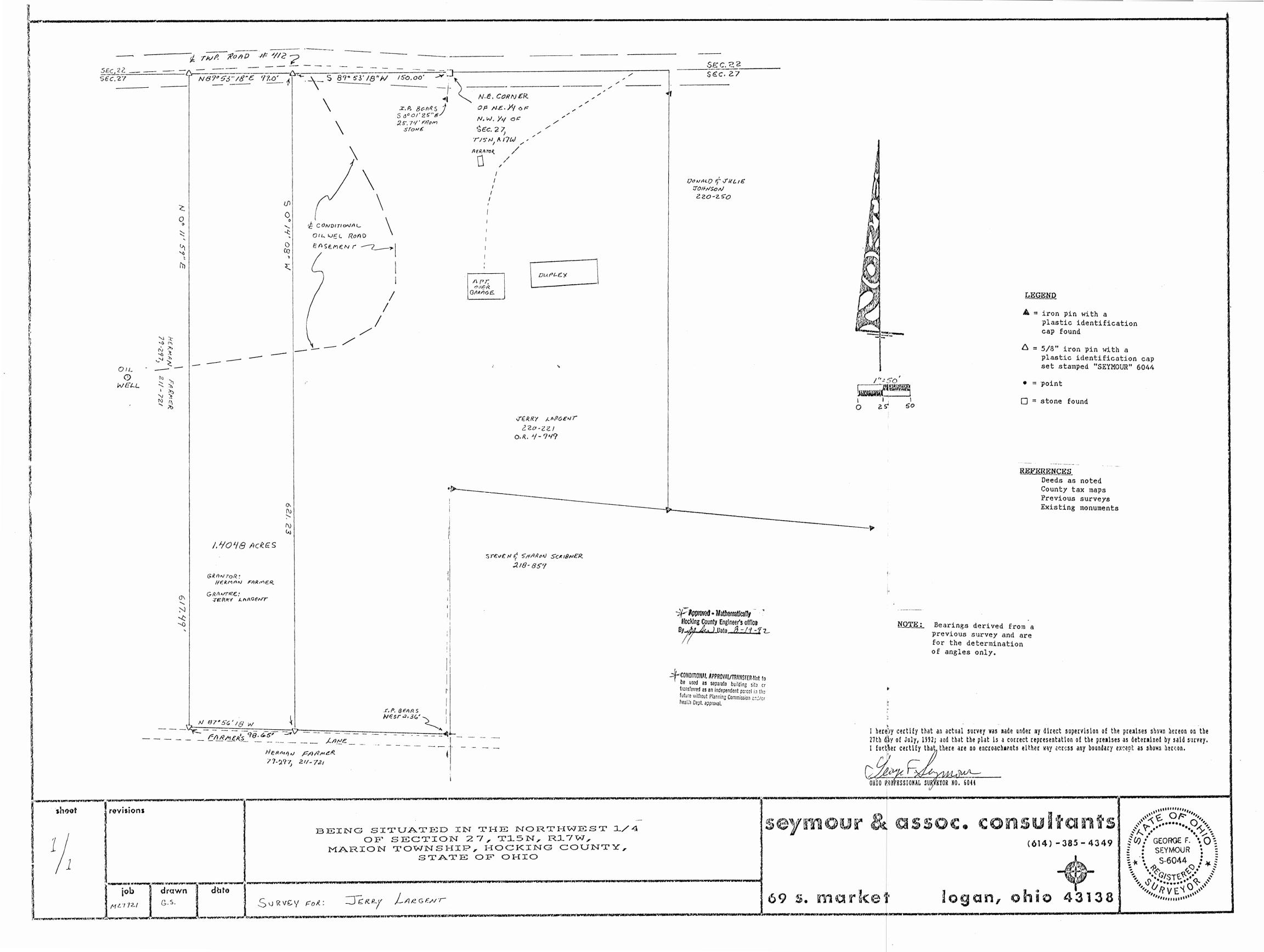
This description was prepared on March 3, 2007 by Jerry L. Cassell, Ohio Professional Surveyor No. 6378 and is based on an actual field survey of the premises in April of 2006 and existing public records.



Jerry L. Cassell, P.S.

Approved Mathematically Hocking County Engineer's Office

EY WB DATE 03-06-07



### EXHIBIT "A"

Being a part of the tract of land that is now or formerly in the name of Herman Farmer as recorded in Deed Book 211 at page 721 and Deed Book 79 at page 297, Hocking County Recorder's Office, said tract being situated in the northeast quarter of the northwest quarter of Section 27, T15N, R17W, Marion Township, Hocking County, State of Ohio and more particularly described as follows:

Beginning, for reference, at a stone found on the northeast corner of the northeast quarter of the northwest quarter of Section 27 from which an iron pin with a plastic identification cap found bears, South 0 degrees 01 minute 25 seconds East a distance of 25.74 feet;

Thence along the north line of Section 27, South 89 degrees 53 minutes 18 seconds West a distance of 150.00 feet to a 5/8" iron pin with a plastic identification cap set for the principal place of beginning of the tract herein described, said beginning point also being the northwest corner of a tract in the name of Jerry Largent as recorded in Official Record 4 at page 949;

Thence leaving said north line and along the west line of the Largent tract, South 0 degrees 14 minutes 08 seconds West a distance of 621.23 to a 5/8" iron pin with a plastic identification cap set on the southwest corner of the Largent tract;

Thence with a new line, North 87 degrees 56 minutes 18 seconds West a distance of 98.65 feet to a 5/8" iron pin with a plastic identification cap set;

Thence with a new line, North 0 degrees 11 minutes 59 seconds East a distance of 617.49 feet to a 5/8" iron pin with a plastic identification cap set in Township Road No. 412 and the north line of Section 27;

Thence along the north line of Section 27, North 89 degrees 53 minutes 18 seconds East a distance of 99.00 feet to the principal place of beginning, containing 1.4048 acres, more or less, and subject to the right of way of Township Road No. 412 and all easements of record.

The bearings used in the above described tract were derived from a previous survey and are for the determination of angles only.

The above described tract was surveyed by George F. Seymour, Ohio Professional Surveyor No. 6044, July 27, 1992.

Approved - Mathematically
Hocking County Engineer's office
By 4 Sul Date 8-19-9-2

be used as separate building sits of transferred as an independent parcel in the future without Planning Commission and/or health Dept. approval.

BEING A SART OF THE NWY OF SEC. 34 AND PART OF THE SWY OF SEE. 27, MARION TUP. T-154 R-174, HOCK ING CO., OHO 4.00 to - sec 34 12 40 -MITE CENTS BETTER USTE ARBEITARDER ASSESSED AND ARE THE DETERMINATION OF ANGLES OUN 9-39 63 Mr. Sec 34 Now PT. C. 49576 BER 64 600 C. M. EK. ERE NEW COE. SOE. SA Vac. 212, Pb. 692 10,0000 AT. TOTAL THOM, Q-ITW NEL "AZ 36 E (DAMMED) G. WRENTMORE 26.53 VOL. 116, 76.71 1.55 (0.6037 Ac. SEC. 27) 583' 42 18" E TRACT'A 7.000 ACKES (97. OF OR. VOL. 132. PG. 302) TRACT B 5 10° 16 86 W 169.05 30 W 10.000 Acres 150.29 (77. OF OR. VOL. 132, 96.302) D. & B. LEIDON VOL. 200, 76, 501 (9.3963 Ac., SEC. 34) TRICT "C" 12.6012 ACKS (ST. OF OR. VOL. 132. 16. 502) SDO, LINA 365.73 5 9 58 25 W 157.42 1686, 22, 4°W 498.23 K 80. 43 AZW 58"31"18"W 69.20 IA.58 581.38 TRACTE A. OW Acres 4510° 17 14 W 55K- 24 A3W TRACT D' 132.22 49.81 CST. OF OR. VOL. 132. 81.79 A. OOD ACRES Pe. 302) (9T. OF OR. VOL 132 15510° A1 29 W Pe. 302) 78.97 299.65 X687° 18 56 W 1638'24 32'W 524° 31 % W M & 70515.00 33.55 36.60 7 15(+5.25) 82.35 LESA ZZ AW H. EL. MEHER 184.20 05 W 1.992 Ac. 580° 03 58 W ( VOL. 221, PG. 167) 51°26 23 W -CORD. 42 17.92 Baund C. EM. MARKE 1.1955 Ac. VOL. 201, PE. AB3 (com 1=100) D.CAMBRUL CYDL. 116. VOL. 171.96.00) Approved Mathematically 514.0 PE. 43) 0 - 90 x 20 200 Par (c) w/ 20 CA Hocking County Engineer's Office · = 2000 Pas (=0.) BY 71 AW DATE 1-5-99 [ . Since mountait (FD.) Sek Health Pert Approval
On Perceiptions for
Tract D+E 13 59 WI -( CONTROL STAND) 58'AA 00 W 217.67 C. ANSTRUCTS 18.30 REFERENCE: 09.14.82.68 S. FSOC 09.60 K. SPANGUEZ E COURTY TAK TENCO 500.922 B SEUTE OF RECORD C. EXITA 0.8.120, 2.73 1860 PLAT REPURS DEEDS (AS MUNES) DEAT PROMISE COMES TAR DEC. 7 HIN DE. 33, 1996, BY:

### **DESCRIPTION OF 12.6012 AC. TRACT**

Being a part of the tract of land last transferred in Vol. 132, Pg. 302, Hocking Co. Official Records, situated in the NW 1/4 of Sec. 34, Marion Twp., T-15N, R-17W, Hocking Co., Ohio, and being more particularly described as follows:

Beginning, for reference, at an iron pin set on the north line of Sec. 34, said pin being referenced by a wooden corner post found on the NW corner of said section which bears N 84 degrees 11' 13" W a distance of 718.31 ft.;

Thence S 51 degrees 26' 28" W a distance of 156.06 ft. to an iron pin set, said pin being the principal place of beginning for the tract herein described;

Thence with a series of new lines the following three (3) courses:

- 1) S 69 degrees 05' 30" E a distance of 941.95 ft. to an iron pin set;
- 2) S 61 degrees 38' 43" E a distance of 336.88 ft. to an iron pin set;
- 3) S 77 degrees 47' 58" E, passing an iron pin set at 117.64 ft., going a total distance of 132.22 ft. to a point in the center of Co. Rd. 42;

Thence with the center of said county road the following four (4) courses:

- 1) S 10 degrees 17' 14" W a distance of 49.81 ft. to a point;
- 2) S 10 degrees 41' 29" W a distance of 78.59 ft. to a point;
- 3) S 24 degrees 31' 16" W a distance of 82.35 ft. to a point;
- 4) S 80 degrees 03' 58" W a distance of 84.70 ft. to a point;

Thence, continuing with the center of Co. Rd. 42 and an extension thereof, N 84 degrees 50' 08" W a distance of 316.32 ft. to a point;

Thence with a series of new lines the following five (5) courses:

- 1) N 38 degrees 24' 32" W, passing an iron pin set at 5.25 ft., going a total distance of 33.55 ft. to an iron pin set;
  - 2) N 9 degrees 47' 45" E a distance of 166.50 ft. to an iron pin set;
  - 3) N 80 degrees 43' 42" W a distance of 581.38 ft. to an iron pin set,
  - 4) N 86 degrees 55' 46" W a distance of 498.23 ft. to an iron pin set;
- 5) S 16 degrees 15' 19" W, passing an iron pin set at 406.21 ft., going a total distance of 421.21 ft. to a point in the center of Co. Rd. 42;

Thence with the center of Co. Rd. 42 the following two (2) courses:

- 1) N 77 degrees 46' 19" W a distance of 87.33 ft. to a point;
- 2) N 73 degrees 54' 50" W a distance of 111.34 ft. to a point;

Thence leaving Co. Rd. 42 and with a series of new lines the following five (5) courses:

- 1) N 22 degrees 31' 23" E, passing an iron pin set at 23.78 ft., going a total distance of 181.41 ft. to an iron pin set;
  - 2) N 16 degrees 24' 43" E a distance of 81.79 ft. to an iron pin set;
  - 3) N 8 degrees 31' 18" E a distance of 69.20 ft. to an iron pin set;
  - 4) N 19 degrees 58' 25" E a distance of 157.42 ft. to an iron pin set;
- 5) N 51 degrees 26' 28" E a distance of 470.52 ft. to the principal place of beginning, containing 12.6012 acres, more or less, and being subject to the right-of-way of Co. Rd. 42 and all valid easements.

Cited bearings were arbitrarily assigned and are for the determination of angles only.

All iron pins described as being set are 5/8" X 30" with an attached plastic identification cap.

The above description is the result of an actual survey made by Michael P. Berry, Ohio Registered Surveyor No. 6803, from December 7 to December 30, 1998.

Approved - Mathematically Hocking County Engineer's Office

BY 7 AW DATE 1-7-99

Michael P. Berry

### **DESCRIPTION OF 7.000 AC. TRACT**

Being a part of the tract of land last transferred in Vol. 132, Pg. 302, Hocking Co. Official Records, situated in the NW 1/4 of Sec.34, Marion Twp., T-15N, R-17W, Hocking Co., Ohio, and being more particularly descirbed as follows:

Beginning at a wooden corner post found on the NW corner of Sec. 34;

Thence, with the north line of said section, S 84 degrees 11' 13" E, passing an iron pin found at 1.58 ft., going a total distance of 718.31 ft. to an iron pin set;

Thence with a series of new lines the following five (5) courses:

- 1) S 51 degrees 26' 28" W, passing an iron pin set at 156.06 ft., going a total distance of 626.58 ft. to an iron pin set;
  - 2) S 19 degrees 58' 25" W a distance of 157.42 ft. to an iron pin set;
  - 3) S 8 degrees 31' 18" W a distance of 69.20 ft. to an iron pin set;
  - 4) S 16 degrees 24' 43" W a distance of 81.79 ft. to an iron pin set;
- 5) S 22 degrees 31' 23" W, passing an iron pin set at 157.63 ft., going a total distance of 181.41 ft. to a point in the center of Co. Rd. 42;

Thence, with the center of said Co. Rd. 42, N 74 degrees 59' 35" W a distance of 137.71 ft. to a point on the southeasterly corner of the tract described in Vol. 139, Pg. 608;

Thence with the easterly and northerly lines of said tract the following two (2) courses:

- 1) N 46 degrees 17' 30" E, passing an iron pin set at 15.00 ft., going a total distance of 186.00 ft. to an iron pin found;
- 2) N 55 degrees 31' 48" W, passing an iron pin found at 172.10 ft., going a total distance of 179.36 ft. to a point on the west line of Sec. 34;

Thence, with said west line, N 6 degrees 46' 27" E a distance of 664.67 ft. to the place of beginning, containing 7.000 acres, more or less, and being subject to the right-of-way of Co. Rd. 42 and all valid easements.

Cited bearings were arbitrarily assigned and are for the determination of angles only.

All iron pins described as being set are 5/8" X 30" with an attached plastic identification cap.

The above description is the result of an actual survey made by Michael P. Berry, Ohio Registered Surveyor No. 6803, from December 7 to December 30, 1998.

Approved - Mathematically Hocking County Engineer's Office

BY JA DATE 1-7-11

Michael D. Borry

#6803

### DESCRIPTION OF 4.000 AC. TRACT

### TRACT"D"

Being a part of the tract of land last transferred in Vol. 132, Pg. 302, Hocking Co. Official Records, situated in the NW 1/4 of Sec. 34, Marion Twp., T-15N, R-17W, Hocking Co., Ohio, and being more particularly described as follows:

Beginning at an iron pin found on the NW corner of the 1.1955 Ac. tract described in Vol. 146, Pg. 43;

Thence with the west boundary of said tract the following two (2) courses:

- 1) S 14 degrees 03' 49" W a distance of 232.45 ft. to an iron pin found;
- 2) S 8 degrees 44' 00" W a distance of 18.30 ft. to a point in the center of Co. Rd. 42:

Thence, with the center of said county road, N 77 degrees 13' 39" W a distance of 217.69 ft. to a point;

Thence leaving Co. Rd. 42 and with part of the east and north lines of the 1.992 Ac. tract described in Vol. 221, Pg. 167, the following two (2) courses:

- 1) N 17 degrees 52' 59" E, passing an iron pin found at 14.01 ft., going a total distance of 255.74 ft. to an iron pin found;
  - 2) N 87 degrees 18' 56" W a distance of 120.54 ft. to an iron pin set;

Thence with a series of new lines the following four (4) courses:

- 1) N 0 degrees 02' 43" W a distance of 225.07 ft. to an iron pin set;
- 2) S 80 degrees 43' 42" E a distance of 581.38 ft. to an iron pin set;
- 3) S 9 degrees 47' 45" W a distance of 166.50 ft. to an iron pin set;
- 4) S 38 degrees 24' 32" E, passing an iron pin set at 28.30 ft., going a total distance of 33.55 ft. to a point in Co. Rd. 42;

Thence N 84 degrees 50' 08" W a distance of 36.60 ft. to an iron pin set;

Thence S 1 degree 26' 23" W a distance of 17.92 ft. to an iron pin set on the NE corner of the 1.1955 Ac. tract described in Vol. 146, Pg. 43;

Thence, with the north line of said tract, N 84 degrees 42' 19" W a distance of 216.73 ft. to the place of beginning, containing 4.000 acres, more or less, and being subject to the right-of-way of Co. Rd. 42 and all valid easements.

Cited bearings were arbitrarily assigned and are for the determination of angles only.

All iron pins described as being set are 5/8" X 30" with an attached plastic identification cap.

The above description is the result of an actual survey made by Michael P. Berry, Ohio Registered Surveyor No. 6803, from December 7 to December 30, 1998.

Michael P. Berry

#6803

Approved - Mathematically Hocking County Engineer's Office

BY R FN DATE 1-899

SUBDIVISION REGULATIONS WAIVED PENDING HEALTH DEPT, APPROVAL

BY R DATE 1-899

LOGAN-HOCKING COUNTY

HEALTH DEPT.

APPROVED

Date.

1-8-49 MAM

### **DESCRIPTION OF 4.000 AC. TRACT**

### TRACTIE

Being a part of the tract of land last transferred in Vol. 132, Pg. 302, Hocking Co. Official Records, situated in the NW 1/4 of Sec. 34, Marion Twp., T-15N, R-17W, Hocking Co., Ohio, and being more particularly described as follows:

Beginning at an iron pin set on the NW corner of the 1.992 Ac. tract described in Vol. 221, Pg. 167;

Thence, with the west line of said tract, S 6 degrees 16' 31" W, passing an iron pin set at 150.01 ft., going a total distance of 200.01 ft. to a point in the center of Co. Rd. 42;

Thence with the center of said county road the following two (2) courses:

- 1) N 84 degrees 29' 32" W a distance of 176.24 ft. to a point;
- 2) N 82 degrees 41' 58" W a distance of 119.96 ft. to a point;

Thence leaving Co. Rd. 42 and with a series of new lines the following three (3) courses:

- 1) N 16 degrees 15' 19" E, passing an iron pin set at 15.00 ft., going a total distance of 421.21 ft. to an iron pin set;
  - 2) S 86 degrees 55' 46" E a distance of 498.23 ft. to an iron pin set;
- 3) S 0 degrees 02' 43" E a distance of 225.07 ft. to an iron pin set on the north line of the 1.992 Ac. tract described in Vol. 221, Pg. 167;

Thence, with said north line, N 87 degrees 18' 56" W a distance of 299.65 ft. to the place of beginning, containing 4.000 acres, more or less, and being subject to the right-of-way of Co. Rd. 42 and all valid easements.

Cited bearings were arbitrarily assigned and are for the determination of angles only.

All iron pins described as being set are 5/8" X 30" with an attached plastic identification cap.

The above description is the result of an actual survey made by Michael P. Berry, Ohio Registered Surveyor No. 6803, from December 7 to December 30, 1998.

Approved - Mathematically Hocking County Engineer's Office

BY Jy AW DATE 1-6-99 Pending Health Dat Approval

APPROVED LOGAN-HOCKING COUNTY

HEALTH DEPT

1-8.99 MAM

Michael P. Berry

#6803

### DESCRIPTION OF 10.000 AC. TRACT

Being a part of the tract of land last transferred in Vol. 132, Pg. 302, Hocking Co. Official Records, situated in the NW 1/4 of Sec. 34 and part of the SW 1/4 of Sec. 27, Marion Twp., T-15N, R-17W, Hocking Co., Ohio, and being more particularly described as follows:

Beginning at a stone monument found on the north line of Sec. 34, said monument being referenced by a wooden corner post found on the NW corner of Sec. 34 which bears N 84 degrees 11' 13" W a distance of 766.28 ft.;

Thence, with the east line of a tract described in Vol. 212, Pg. 692, and passing into Sec. 27, N 6 degrees 42' 36" E a distance of 26.53 ft. to a damaged stone monument found on the SW corner of the 50.39 Ac. tract described in Vol. 116, Pg. 71;

Thence, with the south line of said 50.39 Ac. tract, S 83 degrees 42' 18" E a distance of 1232.34 ft. to an iron pin found in the center of Co. Rd. 42;

Thence, with the center of said county road and passing into Sec. 34, S 10 degrees 16' 56" W a distance of 150.29 ft. to an iron pin found;

Thence, continuing with the center of Co. Rd. 42, S 10 degrees 17' 14" W a distance of 365.73 ft. to a point;

Thence leaving Co. Rd. 42 and with a series of new lines the following four (4) courses:

- 1) N 77 degrees 47' 58" W, passing an iron pin set at 14.58 ft., going a total distance of 132.22 ft. to an iron pin set;
  - 2) N 61 degrees 38' 43" W a distance of 336.88 ft. to an iron pin set;
  - 3) N 69 degrees 05' 30" W a distance of 941.95 ft. to an iron pin set;
- 4) N 51 degrees 26' 28" E a distance of 156.06 ft. to an iron pin set on the north line of Sec. 34;

Thence, with said north line, S 84 degrees 11' 13" E a distance of 47.97 ft. to the place of beginning, containing 0.6037 acres in Sec. 27 and 9.3963 acres in Sec. 34, making a total of 10.000 acres, more or less, and being subject to the right-of-way of Co. Rd. 42 and all valid easements.

Cited bearings were arbitrarily assigned and are for the determination of angles only.

All iron pins described as being set are 5/8" X 30" with an attached plastic identification cap.

The above description is the result of an actual survey made by Michael P. Berry, Ohio Registered Surveyor No. 6803, from December 7 to December 30, 1998.

Approved - Mathematically Hocking County Engineer's Office

BY Jy Aw DATE 1-6-99

Michael P. Berry

BEING THE 5/2 OF THE SE'A OF SEC. 28, FRAC. LOT WO. VO AND PART OF FRAC. LOT NO. IA OF SEC. 27, AND PART OF FRAC. LOT NO. 7 OF SEC. 33, MARION TWP., T-154, R-17W, HOCKING CO., OHTO NOTE CITED DEARDUCE ARE BASED ON THE BENESIL SYSTEM OF THE 7.000 AC. TRACT DESCRIBED IN VOL. 189, St. 500. 36.4789Ac-ROSS MORKING EXT. CAMP ASSCRIPTION, INC. VOL. 118, 96,201 Sec. 33 23.3971A4. R. BROWN YOL. 197, 96.84 NW COR OF THE 5/2 OF 2687.39 THE SELA, SEC. 28 N 8 54 39 E 120.33 NW COZ. FRAC. LOT NO.10 OF SEC. 27 141.0625 ACRES (TOTAL) (ST. OF YOL.)18; 96.201) (36.4789 Ac., SEC. 27) C. WENTMORE VOL. 161, PE.71 (81.1865 Ac., SEC. 28) SW COE, OF S/2 OF THE SE/A. SEC. 28 X(81°53'35'W CO. WELLTONGE YOK. 161,56.71 G. EB. CLIFTON SEC. 34 YOL. 139, St. 169 VOL. 168, 96.422 ALE COR. OF SEC. 33, T-15U, R-17W (23.3971 Ac., SEC. 33) A. EG. MELLER VOL. 139, PG. 169 J. KORLIMELLER VOL. 139, 96.606 0 = 1/2" IRON PINCE) W/ID CAP 573°19'27'W Approved - Mathematically . = IRON PEN (FD.) 73.81 Hocking County Engineer's office [] = STONE MOUNTEUT (FD.) By ALCK 10-10-27-89 X X x 3 EXECTIVE FELLE 588°55'45"W 67.41 REFERENCES: VOL. 26, 56,258 COUNTY TAX PLATS 566°17'17"W 1622 09 32 W SURVEYS OF RECORD 291.46 188.30 1880 PLAT RECOEDS DEEDS (AS MOTED) N. Ec. Rose W. EK. GILLIAM VOL. 189, 96.500 VOL. 202, 96.12 PLAT PREPARED FROM SURVIEW MADIS OCT. 20-24, 1984, 134: BERRY 9-6803

I THE RESIDENCE OF THE STATE OF

### DESCRIPTION OF SURVEY FOR MR. & MRS. MARK EYRE

Being a part of a tract of land last transferred in Vol. 118, Pg. 201, Hocking Co. Deed Records, and being the S½ of the SE¼ of Sec. 28, Frac. Lot No. 10 and part of Frac. Lot No. 14 of Sec. 27, and part of Frac. Lot No. 7 of Sec. 33, Marion Twp., T-15N, R-17W, Hocking Co., Ohio, and more particularly described as follows:

Beginning at an iron pin found on the NE corner of said Sec. 33;

Thence, with the east line of said section, S 8° 02° 21" W, passing an iron pin set at 864.03 ft., going a total distance of 890.14 ft. to a point in the center of Co. Rd. No. 42;

Thence with the center of said Co. Rd. No. 42 the following four(4) courses:

- 1) S 88° 55' 45" W a distance of 67.41 ft. to a point;
- 2) S  $73^{\circ}$  19' 27" W a distance of 73.81 ft. to a point;
- 3) S 64° 51' 31" W a distance of 266.16 ft. to a point;
- 4) S 66° 17' 17" W a distance of 291.46 ft. to a point;

Thence leaving said county road and with the easterly and northerly lines of a 1.30 acre tract described in Vol. 26, Pg. 258, the following two (2) courses:

- 1) N 22<sup>o</sup> 09' 32" W, passing an iron pin set at 17.25 ft., going a total distance of 188.30 ft. to an iron pin set;
- 2) S 79° 22' 54" W a distance of 287.68 ft. to an iron pin set on the east line of an 86.0 acre tract described in Vol. 168, Pg. 422;

Thence, with said east line, N  $9^{\circ}$  23' 17" E a distance of 1142.74 ft. to an iron pin set on the south line of Sec. 28;

Thence, with said south line, N  $81^{\circ}$  53' 35" W a distance of 1702.00 ft. to an iron pin set on the SW corner of the  $S\frac{1}{2}$  of the SE% of said Sec. 28;

Thence with the west and north lines of said  $s_2^1$  the following two (2) courses:

- 1) N 7° 08' 29" E a distance of 1320.62 ft. to an iron pin set;
- 2) S 82° 16' 34" E a distance of 2687.39 ft. to an iron pin set on the west line of Sec. 27, said pin being the NW corner of Frac. Lot No. 10 of said section;

Thence, with said west section line, N  $8^{\rm O}$  54' 39" E a distance of 120.33 ft. to a stone monument found;

Thence S  $81^{\circ}$  45' 50" E a distance of 1444.66 ft. to a stone monument found; Thence, S  $8^{\circ}$  55' 27" W a distance of 728.84 ft. to an iron pin set;

Thence with the southerly boundaries of said Frac. Lot No. 10 the following three

- (3) courses:
- 1) N  $82^{\circ}$  14' 24" W a distance of 689.26 ft. to a stone monument found;
- 2) S 8° 10' 21" W a distance of 689.34 ft. to a stone monument found;
- 3) N 82° 58' 45" W a distance of 764.56 ft. to the place of beginning, containing 81.1865 acres in Sec. 28, 36.4789 acres in Sec. 27, and 23.3971 acres in Sec. 33, making a

total of 141.0625 acres, more or less, and being subject to the right-of-way of Co. Rd. No. 42 and all valid easements.

Cited bearings are based on the bearing system of the 7.000 acre tract described in Vol. 189, Pg. 500.

All iron pins described as being set are  $1/2"\ X\ 30"$  with an attached plastic identification cap.

The above description is the result of an actual survey made by Michael P. Berry, Ohio Registered Surveyor No. 6803, October 20-24, 1989.

Approved - Mathematically
Hecking County Engineer's Community
By Community
Data 10-27-69

Michael P. Berry

BEING A PART OF THE NEW OF THE SWIK AND PART OF THE SEIN OF THE NWIN OF SEC. 27, MARIOU TWP., T-154, R-17W, HOCKING CO., OHTO NOW CENED DEADONGS ARE DANCED ON THE DORELLE SYSTEM OF THE 9.000 AC, TOACT DESCRIBED BY VOL. 221, PC. 347. Q. TAYLUE, TOUSTE, IS AL. VOL. 219, 96, 491 588°21 34 E 1181.85 1151.85 517°13'15'W 57.22 SHINW 72.77 5. PROCTOR VOL. 211, 96, 161 512'03'42'W 159.93 21.319 ACRES \$ 510° 43 09 W (St. OF VOL. 219, 56, 191) )BC.89 WES. FULLER VOL. 181, 96. 346 457'35 23'W 138.40 5 4°07 22 W 82.70 NEBI"58 25"W 117.78 565° 11 35° N SCALE : 1"=/00" 0 = 1/2" 3000 PEN(5) WIED CAP . 5 /2" 1000 Per Creverson DET) WISS CAP REFERENCES" COUNTY THE PLATE SR. TAYLUR, TRUSTER, ET. AL. SUBURYS OF RECORD VOL. 219. 86. A1 1880 PLAT RECUENS D.SEDS (AS NOVED) Approved - Mathematically Hocking County Engineer's office By Bar Date 3-24-92 NEW COR. OF 9.000 AC. TRACT, MICHAEL F YOL. 221, 96.347 SLAT PEDRALD FROM SULLEY MADE BERRY MARCH 3 , 1992, BY: 5-6903

### DESCRIPTION OF 21,319 ACRE TRACT (TRACT "D")

Being a part of a tract of land last transferred in Vol. 219, Pg. 491, Hocking Co. Deed Records, situated in the NE½ of the SW½ and in part of the SE½ of the NW½ of Sec. 27, Marion Twp., T-15N, R-17W, Hocking Co., Ohio, and being more particularly described as follows:

Beginning at an iron pin set on the west line of said NE% of the SW% of Sec. 27, said pin being referenced by an iron pin previously set on the NW corner of a 9.000 acre tract described in Vol. 221, Pg. 347, which bears S 0° 27 46" W a distance of 603.17 ft.;

Thence, with the west lines of said NE $\frac{1}{2}$  of the SW $\frac{1}{2}$  and the SE $\frac{1}{2}$  of the NW $\frac{1}{2}$ , N 0 $^{\circ}$  27' 46" E a distance of 909.28 ft. to an iron pin set;

Thence, with a new line, S 88° 21' 34" E, passing an iron pin set at 1151.85 ft., going a total distance of 1181.85 ft. to a point in the center of St. Rt. 664;

Thence with the center of said state route the following six (6) courses:

- 1) S 17° 13' 15" W a distance of 57.22 ft, to a point;
- 2) S  $14^{\circ}$  11' 11" W a distance of 72.77 ft. to a point;
- 3) S 12<sup>o</sup> 03' 42" W a distance of 159.93 ft. to a point;
- 4) S 10° 43' 09" W a distance of 186.89 ft. to a point;
- 5) S 7° 35' 23" W a distance of 138.40 ft. to a point;
- 6) S 4° 07' 22" W a distance of 82.70 ft. to a point;

Thence leaving St. Rt. 664 and with a series of new lines the following three (3) courses:

- 1) N 81° 58' 25" W, passing an iron pin set at 23.65 ft., going a total distance of 117.78 ft. to an iron pin set;
- 2) S 65° 11' 35" W a distance of 652.18 ft. to an iron pin set;
- 3) N 79° 18' 02" W a distance of 359.14 ft. to the place of beginning, containing 21.319 acres, more or less, and being subject to the right-of-way of St. Rt. 664 and all valid easements.

Cited bearings are based on the bearing system of the 9.000 acre tract described in Vol. 221, pg. 347.

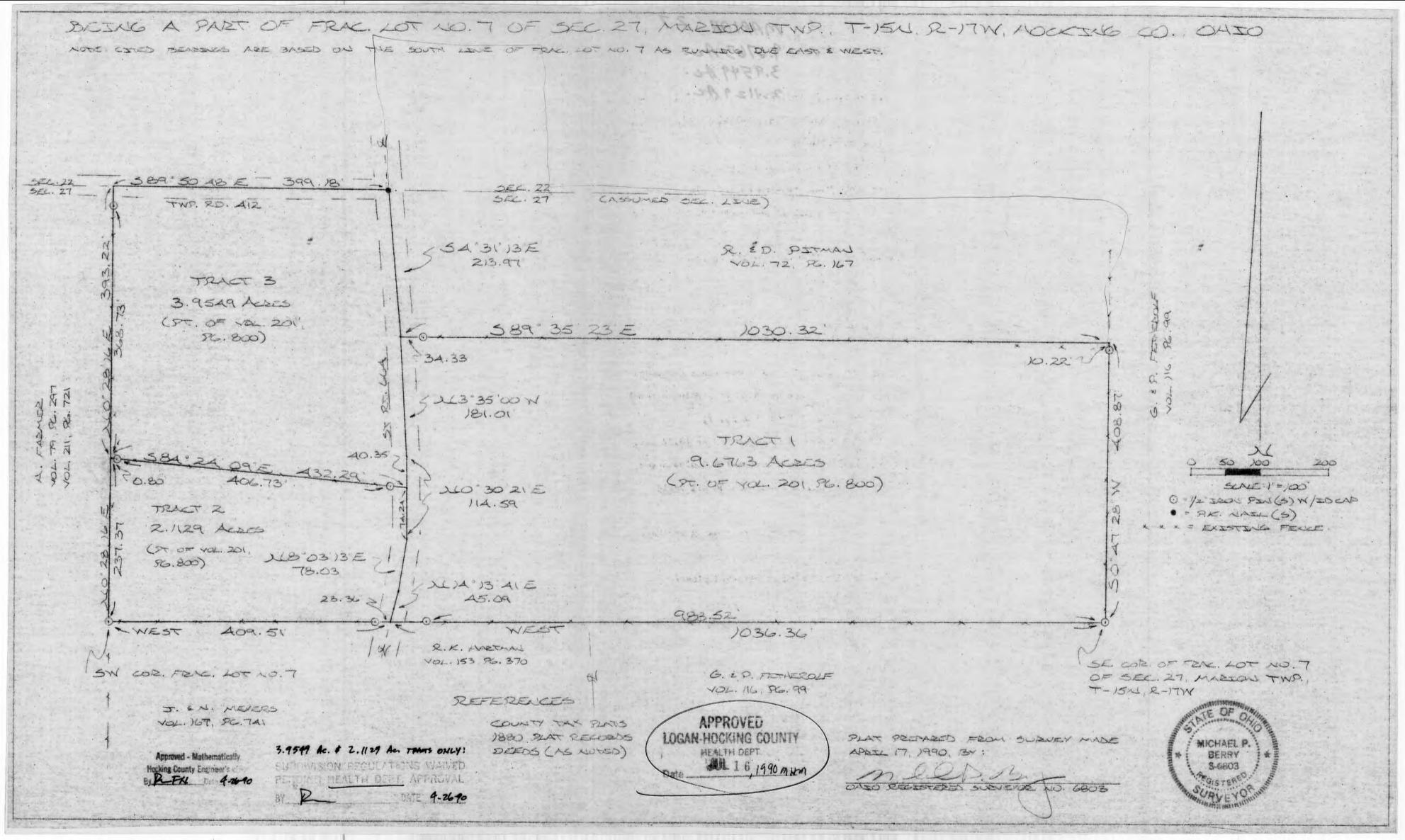
All iron pins described as being set or previously set are 1/2" X 30" with an attached plastic identification cap.

The above description is the result of an actual survey made by Michael P. Berry, Ohio Registered Surveyor No. 6803, on March 3, 1992.

Approved - Mathematically
Hocking County Engineer's office
By Pry Date 22492

Michael P. Berry

#6803



## DESCRIPTION OF SURVEY FOR PATRICK LARGENT

## TRACT 1:

Being a part of a tract of land last transferred in Vol. 201, Pg. 800, Hocking Co. Deed Records, situated in Frac. Lot No. 7 of Sec. 27, Marion Twp., T-15N, R-17W, Hocking Co., Ohio, and being more particularly described as follows:

Beginning at an iron pin set on the SE corner of said Frac. Lot No. 7;

Thence, with the south line of said Frac. Lot, West, passing an iron pin set at 983.52 ft., going a total distance of 1036.36 ft. to a point in the center of St. Rt. No. 664;

Thence with the center of said state route the following four (4) courses:

- 1) N  $14^{\circ}$  13' 41" E a distance of 45.09 ft. to a point;
- 2) N 8° 03' 13" E a distance of 78.03 ft. to a point;
- 3) N  $0^{\circ}$  30' 21" E a distance of 114.59 ft. to a point;
- 4) N 3° 35' 00" W a distance of 181.01 ft. to a point;

Thence, leaving St. Rt. 664 and with the south line of a 5.00 acre tract described in Vol. 72, Pg. 167, S 89 35' 23" E, passing an iron pin set at 34.33 ft., going a total distance of 1030.32 ft. to a point on the east line of said Frac. Lot No. 7;

Thence, with said east line, S  $0^{\circ}$  47' 28" W, passing an iron pin set at 10.22 ft., going a total distance of 408.87 ft. to the place of beginning, containing 9.6763 acres, more or less, and being subject to the right-of-way of St. Rt. No. 664 and all valid easements.

Cited bearings are based on the south line of Frac. Lot No. 7 as running due East & West.

All iron pins described as being set are  $1/2"\ X\ 30"$  with an attached plastic identification cap.

The above description is the result of an actual survey made by Michael P. Berry, Ohio Registered Surveyor No. 6803, on April 17, 1990.

Approved - Mathematically Hocking County Engineer's

Michael P. Berry

#### DESCRIPTION OF SURVEY FOR PATRICK LARGENT

#### TRACT 2:

Being a part of a tract of land last transferred in Vol. 201, Pg. 800, Hocking Co. Deed Records, situated in Frac. Lot No. 7 of Sec. 27, Marion Twp., T-15N, R-17W, Hocking Co., Ohio, and being more particularly described as follows:

Beginning at an iron pin set on the SW corner of said Frac. Lot No. 7;

Thence, with the west line of said Frac. Lot, N  $0^{\circ}$  28' 16" E a distance of 237.37 ft. to a point;

Thence, leaving said west line and with an existing field fence, S 84° 24' 09" E, passing iron pins set at 0.80 ft. and 407.53 ft., going a total distance of 432.29 ft. to a point in the center of St. Rt. No. 664;

Thence with the center of said state route the following three (3) courses:

- 1) S  $0^{\circ}$  30' 21" W a distance of 74.24 ft. to a point;
- 2) S  $8^{\circ}$  03' 13" W a distance of 78.03 ft. to a point;
- 3) S 14<sup>o</sup> 13' 41" W a distance of 45.09 ft. to a point on the south line of said Frac. Lot No. 7;

Thence, with said south line, West, passing an iron pin set at 23.36 ft., going a total distance of 409.51 ft. to the place of beginning, containing 2.1129 acres, more or less, and being subject to the right-of-way of St. Rt. 664 and all valid easements.

Cited bearings are based on the south line of Frac. Lot No. 7 as running due East & West.

All iron pins described as being set are  $1/2"\ X\ 30"$  with an attached plastic identification cap.

The above description is the result of an actual survey made by Michael P. Berry, Ohio Registered Surveyor No. 6803, on April 17, 1990.

Approved - Mathematically Hocking County Englands (1975)

Michael P. Berry #68

\* SUBDIVISION REGULATIONS WAIVED PENDING HEALTH DEPT. APPROVAL

DATE 4-2690

SEEPLAT

#### DESCRIPTION OF SURVEY FOR PATRICK LARGENT

#### TRACT 3:

Being a part of a tract of land last transferred in Vol. 201, Pg. 800, Hocking Co. Deed Records, situated in Frac. Lot No. 7 of Sec. 27, Marion Twp., T-15N, R-17W, Hocking Co., Ohio, and being more particularly described as follows:

Beginning at a point on the west line of said Frac. Lot No. 7, said point being referenced by an iron pin set on the SW corner of said Frac. Lot which bears S  $0^{\circ}$  28'

Thence, with said west line, N  $0^{\circ}$  28' 16" E, passing an iron pin set at 368.73 ft., going a total distance of 393.22 ft. to a point on the assumed north line of said Sec. 27, said point being within the right-of-way of Twp. Rd. No. 412;

Thence, with said nominal section line and along the approximate centerline of said Twp. Rd. No. 412, S  $89^{\circ}$  50' 48'' E a distance of 399.18 ft. to a P.K. nail set in the center of St. Rt. No. 664;

Thence with the center of said St. Rt. 664 the following three (3) courses:

- 1) S 4° 31' 13" E a distance of 213.97 ft. to a point;
- 2) S 3° 35' 00" E a distance of 181.01 ft. to a point;
- 3) S  $0^{\circ}$  30' 21" W a distance of 40.35 ft. to a point;

Thence, leaving St. Rt. 664 and with an existing field fence, N 84° 24' 09" W, passing iron pins set at 24.76 ft. and 431.49 ft., going a total distance of 432.29 ft. to the place of beginning, containing 3.959 acres, more or less, and being subject to the rights-of-way of Twp. Rd. No. 412, St. Rt. No. 664, and all valid easements.

Cited bearings are based on the south line of Frac. Lot No. 7 as running due East & West.

All iron pins described as being set are 1/2" X 30" with an attached plastic identification cap.

The above description is the result of an actual survey made by Michael P. Berry, Ohio Registered Surveyor No. 6803, on April 17, 1990.

Approved - Mathematically
Hecking County Engineer's office
By F-FV Date 4-26-90

SUBDIVISION REGULATIONS WAIVED PENDING HEALTH DEPT. APPROVAL

BY \_\_\_\_\_\_ DATE 4-26-90

GEE PLAT

BEING A PART OF THE SELA OF THE MWILL OF SEC. 27, MARZOU TWP, T-15M, R-17W, MOCKENG (O., OA) NUTT CETED BENEZICE ARE BASED ON THE PEREDIC SHOOP OF THE 9.000 AC. TEXT DESCENTED IN VOL. 221, 96, 347. XL73 14 12 E 104.97 X67'49 12 E 94.43 NA 05 28 E 73,09 165 51 15E S. E.M. SCHMELTZER 112.48 VOL. 222, Po. 24 C. EL. ARMETT XLS4 28 32 E VOL. 203, FE. 318 264. A SW COE. OF 5.000 Ac. XL 54° 28 32 E TRACT, VOL. 222, 96,214 TRACT 6 28,74 58501242 5.000 ACRES 511.37 LLSL'OGOTE 481.37 224.52 (37. OF VOL. 219, 76.41) MA16 4021E 177.99 TRACT E 5.000 ACES 521'01 27'W TRACT "H" 373.64 (ST. OF VOL. 219, 86.491) SENLE -11-100 5.000 ACRES 0 = 1/2" 2004 PZ4(5) W/ ED CAP S. PROCIOE (PT. OF VOL. 219, 96, 491) VOL. 211, 96,161 SEFESENCES COUNTY TAK PLATS SEVEYS OF RECOLD 1880 PLAT RECORDS 6 5 19 '42 00 W ( AS WORDS) 30.00 -96.44 XL88° 21 34 W 749.06 2188 21 34 W JUN COE. OF 21.319 AC. Approved - Mathematically 432.79 Hocking County Engineer's office By 10 Aug Date 4-23-12 TRACT, VOL. 222, St. AGA M. & M. SIGNUS VOL. 222, 96. AGA MICHAEL P SLAT TREPARED TRUM SURVEY MADE MARCH 3, 1992, BY: \$-5803 OLD RELEXANTED WELL AND COURS

#### DESCRIPTION OF TRACT "E"

Being a part of a tract of land last transferred in Vol. 219, Pg. 491, Hocking Co. Deed Records, situated in the SE% of the NW% of Sec. 27, Marion Twp., T-15N, R-17W, Hocking Co., Ohio, and being more particularly described as follows:

Beginning at an iron pin set on the SW corner of a 5.000 acre tract described in Vol. 222, Pg. 214;

Thence, with the south line of said 5.000 acre tract, S 85° 01' 24" E, passing an iron pin set at 481.37 ft., going a total distance of 511.37 ft. to a point in the center of St. Rt. 664;

Thence with the center of St. Rt. 664 the following two (2) courses:

- 1) S  $21^{\circ}$  01' 27" W a distance of 373.64 ft, to a point;
- 2) S  $19^{\circ}$  42' 00" W a distance of 96.44 ft. to a point;

Thence, leaving St. Rt. 664 and with the north line of a 21.319 acre tract described in Vol. 222, Pg. 464, N 88° 21' 34" W, passing an iron pin set at 30.00 ft., going a total distance of 432.79 ft. to an iron pin set;

Thence, with a new line, N  $10^{\circ}$  46' 28" E a distance of 480.00 ft. to the place of beginning, containing 5.000 acres, more or less, and being subject to the right-of-way of St. Rt. 664 and all valid easements.

Cited bearings are based on the bearing system of the 9,000 acre tract described in Vol. 221, Pg. 347.

All iron pins described as being set are 1/2" X 30" with an attached plastic identification cap.

The above description is the result of an actual survey made by Michael P. Berry, Ohio Registered Surveyor No. 6803, on March 3, 1992.

Approved • Mathematically
Hocking County Engineer's office
By - Hy Au Date - V-23-1 z

Michael P. Berry

#### DESCRIPTION OF TRACT "G"

Being a part of a tract of land last transferred in Vol. 219, Pg. 491, Hocking Co. Deed Records, situated in the SE% of the NW% of Sec. 27, Marion Twp., T-15N, R-17W, Hocking Co., Ohio, and being more particularly described as follows:

Beginning at an iron pin set on the SW corner of a 5.000 acre tract described in Vol. 222, Pg. 214;

Thence, with a new line, S 10° 46° 28" W a distance of 480.00 ft. to an iron pin set on the north line of a 21.319 acre tract described in Vol. 222, Pg. 464;

Thence N  $39^{\circ}$  41' 43" W, passing an iron pin set at 624.31 ft., going a total distance of 638.57 ft. to a point in the center of Twp. Rd. No. 44;

Thence with the center of said township road the following five (5) courses:

- 1) N  $54^{\circ}$  28' 32" E a distance of 269.19 ft. to a point;
- 2) N 55<sup>0</sup> 51' 15" E a distance of 112.48 ft, to a point;
- 3) N  $59^{\circ}$  05' 28" E a distance of 73.09 ft. to a point;
- 4) N 67° 49' 12" E a distance of 94.43 ft. to a point:
- 5) N  $73^{\circ}$  14' 12" E a distance of 104.97 ft, to a point;

Thence, leaving Twp. Rd. No. 44 and with the west line of the previously cited 5.000 acre tract (Vol. 222, Pg. 214), S 10° 46' 28" W, passing an iron pin set at 25.00 ft., going a total distance of 348.98 ft. to the place of beginning, containing 5.000 acres, more or less, and being subject to the right-of-way of Twp. Rd. No. 44 and all valid easements.

Cited bearings are based on the bearing system of the 9,000 acre tract described in Vol. 221, Pg. 347.

All iron pins described as being set are 1/2" X 30" with an attached plastic identification cap.

The above description is the result of an actual survey made by Michael P. Berry, Ohio Registered Surveyor No. 6803, on March 3, 1992.

Approved • Mathematically
Hocking County Engineer's office
By And Date 4-23-92

Michael P. Berry

## DESCRIPTION OF TRACT "H"

Being a part of a tract of land last transferred in Vol. 219, Pg. 491, Hocking Co. Deed Records, situated in the SE% of the NW% of Sec. 27, Marion Twp., T-15N, R-17W, Hocking Co., Ohio, and being more particularly described as follows:

Beginning at an iron pin set on the NW corner of a 21.319 acre tract described in Vol. 222, Pg. 464;

Thence, with the west line of said SE% of the NW%, N 0° 27' 46" E, passing an iron pin set at 179.62 ft., going a total distance of 205.86 ft. to a point in the center of Twp. Rd. No. 44;

Thence, with the center of said township road the following three (3) courses:

- 1) N 46° 40' 21" E a distance of 177.99 ft. to a point;
- 2) N  $56^{\circ}$  06' 07" E a distance of 224.52 ft. to a point;
- 3) N  $54^{\circ}$  28 32 E a distance of 28.74 ft. to a point;

Thence, leaving Twp. Rd. No. 44 and with a new line, S 39° 41° 43° E, passing an iron pin set at 14.26 ft., going a total distance of 638.57 ft. to an iron pin set on the north line of the previously cited 21.319 acre tract;

Thence, with said north line, N 88° 21' 34" W a distance of 749.06 ft. to the place of beginning, containing 5.000 acres, more or less, and being subject to the right-of-way of Twp. Rd. No. 44 and all valid easements.

Cited bearings are based on the bearing system of the 9.000 acre tract described in Vol. 221, Pg. 347.

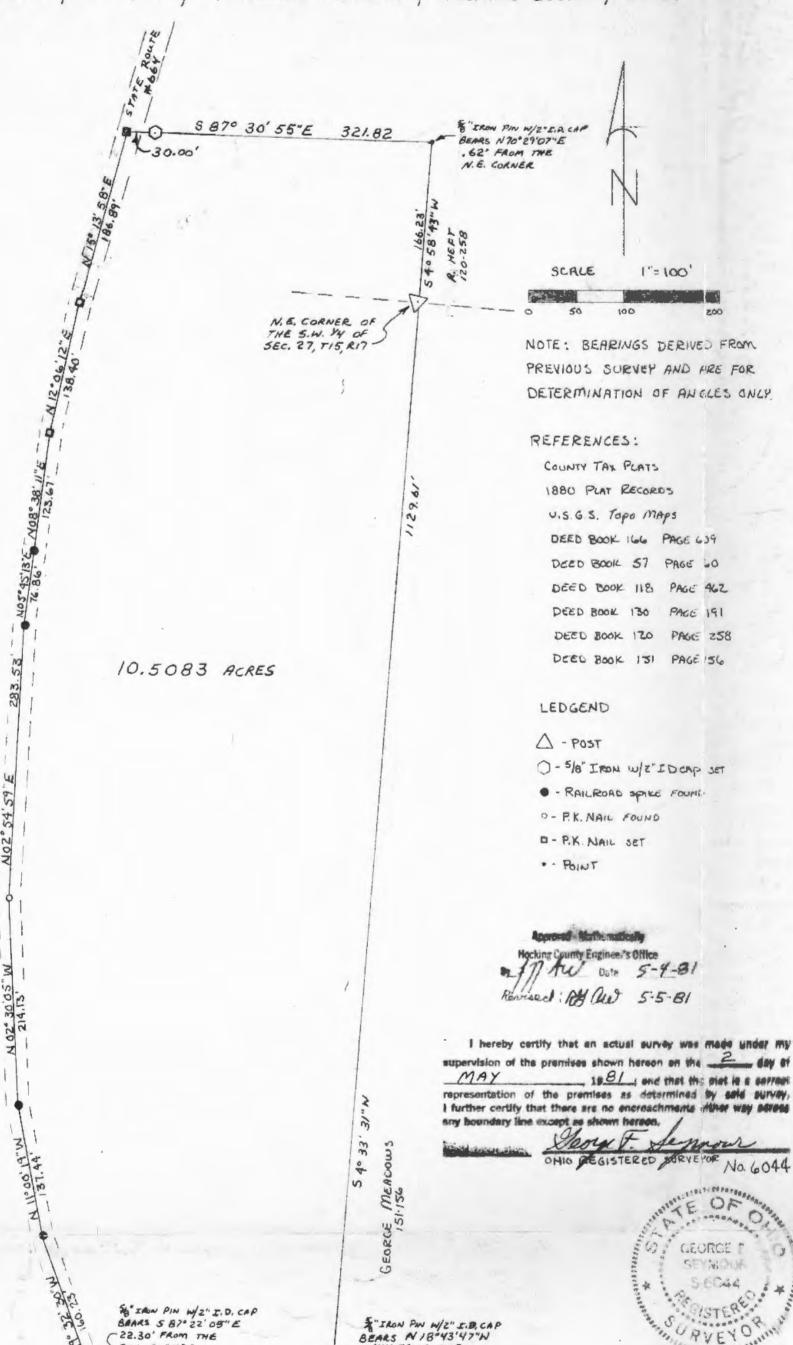
All iron pins described as being set are 1/2" X 30" with an attached plastic identification cap.

The above description is the result of an actual survey made by Michael P. Berry, Ohio Registered Surveyor No. 6803, on March 3, 1992.

Approved • Mathematically
Hocking County Engineer's office
By MacDate 4-23-92

Michael P. Berry

PART OF THE EAST HALF OF THE . WEST HALF OF SECTION 27, T-15-N, R-17-W, MARION TOWNSHIP, HOCKING COUNTY, OHIO.



\$" IRON PW W/2" I.B. CAP BEARS N 18"43"47"N 44' FROM THE S.E. CORNER

Pleasant HILL E U.B. Church 57-60 118-462

247.09

S.W. CORNER

N88°04'42"W

Seymour-Shaw & Associates, Inc. Consulting Engineers & Surveyors 615 Walhonding Ave. (614) 385-4349 LOGAN, OHIO 43138

PVEY

SURVEY MADE AT THE REQUEST OF

PAUL PROCTOR

# Seymour-Shaw & Associates, Inc.

Consulting Engineers & Surveyors

WILLIAM R. SHAW. P.E., P.S. GEORGE F. SEYMOUR. P.S.

PHONE 614 385-4349 615 WALHONDING AVE,

Description of Survey for Paul Proctor

Being a part of a 13.83 acre tract transferred to Paul Proctor as recorded in Deed Book 166 at page 609, Hocking County Recorder's Office, situated in the west half of Section 27, T15N, R17W, Marion Township, Hocking County, State of Ohio, and more particularly described as follows:

Beginning at a post found to be on the northeast corner of the southwest guarter of Section 27, T15N, T17W;

Thence with the east line of the southwest quarter, South 4° 33' 31" West a distance of 1129.61 feet to a post corner from which a 5/8" iron pin with a 2" aluminum identification cap set for reference bears North 18° 43' 47" West a distance of .44 feet;

Thence leaving the east line of said southwest quarter and with an existing fence line, North 88° 04' 42" West a distance of 247.09 feet to a point in the center of State Route 664 from which a 5/8" iron pin with a 2" aluminum identification cap set for reference bears South 87° 22' 05" East a distance of 22.30 feet;

Thence with the center of said road the following eight courses: (1)North 19° 32° 30" West a distance of 160.23 feet to a railroad spike found,

- (2)North 11° 00' 19" West a distance of 137.44 feet to a railroad spike found,
- (3)North 2° 30' 05" West a distance of 214.13 feet to a P.K. nail found,
- (4)North 2° 54° 59" East a distance of 283.53 feet to a railroad spike found,
- (5)North 5° 45' 13" East a distance of 76.86 feet to a railroad spike found,
- (6)North 8° 38' 11" East a disance of 123.67 feet to a 3.K. nail set,
- (7) North 12° 06' 12" East a distance of 138.40 feet to a P.K. nail set,
- (8) North 15° 13' 58" East a distance of 186.89 feet to a P.K. nail set

Thence leaving the center of said road, South 87° 30' 55" East, passing through a 5/8" iron pin with a 2" aluminum identification cap set at 30.00 feet, going a total distance of 321.82 feet to a point on the east line of the northwest quarter of Section 27 from which a 5/8" iron pin with a 2" aluminum identification cap set for reference bears North 70° 29' 07" East a distance of .62 feet;

Thence with the east line of said northwest quarter, South 4° 58' 43" West a distance of 166.23 feet to the place of beginning, containing 10.5083 acres, more or less, subject to the right of way of State Route 664.

The bearings used in the above described tract were taken from a previous survey and are for the determination of angles only.

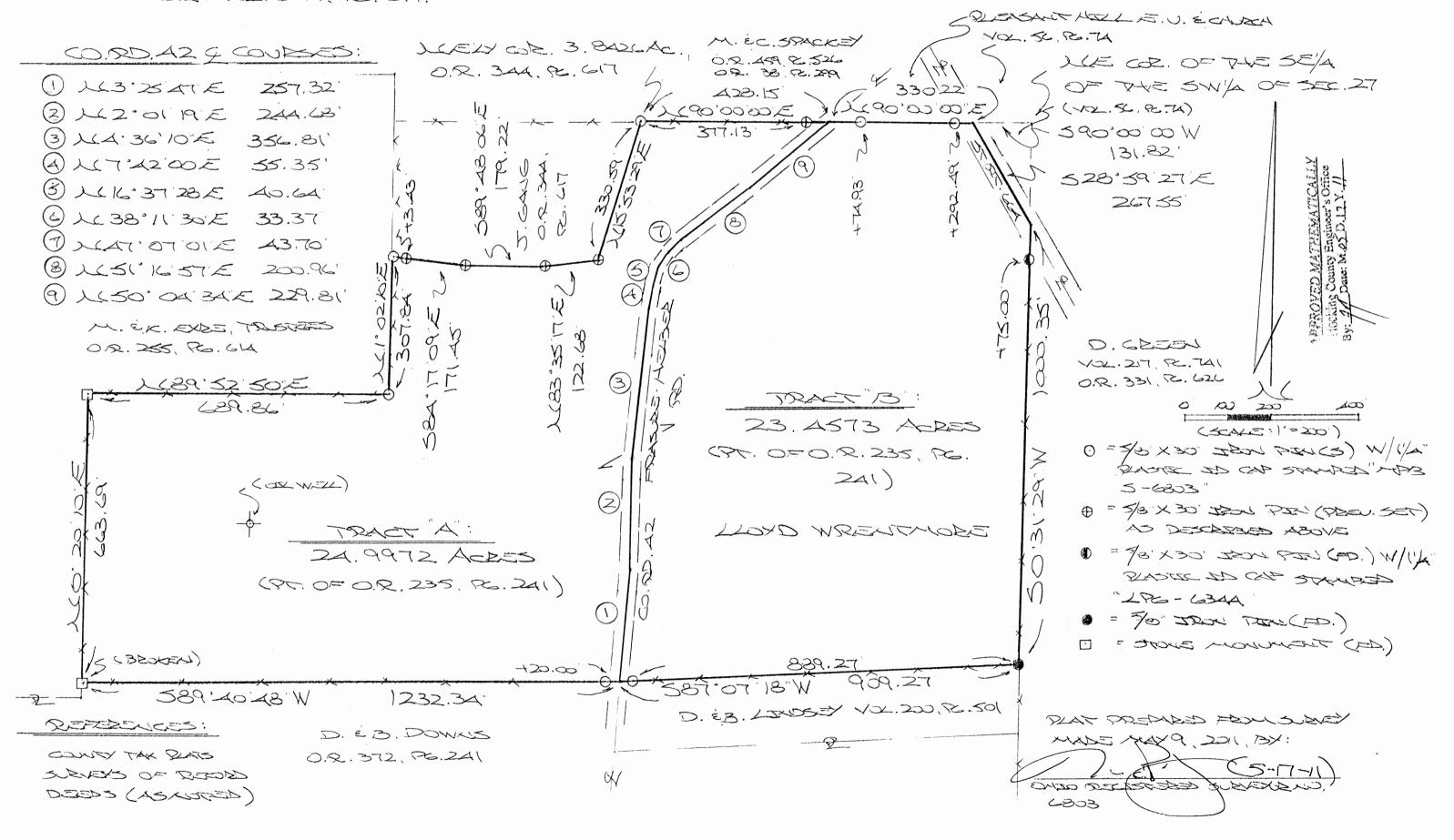
The above described tract was surveyed by George F. Seymour, Ohio Registered Surveyor No. 6044, May 2, 1981.

Approved - Mathematically
Hocking County Engineer's Office
By 1844 Rec., Date 5-5-8/

Sorger. Sulmour

BEING A SART OF THE SELL OF THE SWILL AND THE SWILL OF THE SWILL OF SEC. 27 MARION TWP. THISN, R-17W, HORKING CO., ONLD

LOVE: CTRES BERKES ARE BASED ON THE BERKERIC SYSTEM OF THE 3.8AIL AC. TRACT DESCREBED IN OR. VOL. 3AA, RS. 617.



### DESCRIPTION OF SURVEY FOR MR. LLOYD WRENTMORE

## TRACT "A":

Being a part of the tract of land described in Vol. 235, Pg. 241, Hocking Co. Official Records, situated in the SE ¼ of the SW ¼ and the SW ¼ of the SW ¼ of Sec. 27 Marion Twp., T-15N, R-17W, Hocking Co., Ohio, and being more particularly described as follows:

Beginning at an iron pin set on the northeasterly corner of the 3.8426 Ac. tract described in O.R. Vol. 344, Pg. 617;

Thence, with the north line of said SE ¼ of the SW ¼, N 90 degrees 00' 00" E, passing an iron pin previously set at 377.13 ft., going a total distance of 428.15 ft. to a point in the center of Co. Rd. 42 (Frasure-Helber Rd.);

Thence leaving said north line and with the centerline of said County road the following nine (9) courses:

- 1) S 50 degrees 04' 34" W a distance of 229.81 ft. to a point;
- 2) S 51 degrees 16' 57" W a distance of 200.96 ft. to a point;
- 3) S 47 degrees 07' 01" W a distance of 43.70 ft. to a point;
- 4) S 38 degrees 11' 30" W a distance of 33.37 ft. to a point;
- 5) S 16 degrees 37' 28" W a distance of 40.64 ft. to a point;
- 6) S 7 degrees 42' 00" W a distance of 55.35 ft. to a point;
- 7) S 4 degrees 36' 10" W a distance of 356.81 ft. to a point;
- 8) S 2 degrees 01' 19" W a distance of 244.68 ft. to a point;
- 9) S 3 degrees 25' 47" W a distance of 257.32 ft. to a point;

Thence, leaving Co. Rd. 42 and with the north line of the 10.000 Ac. tract described in O.R. Vol. 372, Pg. 241, S 89 degrees 40' 48" W, passing an iron pin set at 20.00 ft., going a total distance of 1232.34 ft. to a broken stone monument found;

Thence with part of the east boundary of the tract described in O.R. vol. 255, Pg. 614, the following three (3) courses:

- 1) N 0 degrees 20' 10" E a distance of 663.69 ft. to a stone monument found;
- 2) N 89 degrees 52' 50" E a distance of 689.86 ft. to an iron pin set;
- 3) N 1 degrees 02' 10" E a distance of 307.84 ft. to an iron pin set on the SW corner of said 3.8426 Ac. tract described in O.R. 344, Pg. 617;

Thence with the south and east boundaries of said tract the following four (4) courses:

- 1) S 84 degrees 17' 09" E, passing an iron pin previously set at 3.43 ft., going a total distance of 171.45 ft. to an iron pin previously set;
- 2) S 89 degrees 48' 06" E a distance of 179.22 ft. to an iron pin previously set;
- 3) N 83 degrees 35' 17" E a distance of 122.68 ft. to an iron pin previously set;
- 4) N 15 degrees 53' 29" E a distance of 330.59 ft. to the place of beginning, containing 24.9972 acres, more or less, and being subject to the right-of-way of Co. Rd. 42 and all valid easements.

Cited bearings are based on the bearing system of the 3.8426 Ac. tract described in O.R. Vol. 344, Pg. 617.

All iron pins described as being set or previously set are 5/8" X 30" with a 1  $\frac{1}{4}$ " plastic I.D. cap stamped "M.P.B. S-6803".

The above description is the result of an actual survey made by Michael P. Berry, Ohio Registered Surveyor No. 6803, on May 9, 2011.

APPROVED MATHEMATICALLY
Hocking County Engineer's Office
By: 41 Date: M. 05 D. 12 Y. 11

Michael P. Berry

S-17-11

## DESCRIPTION OF SURVEY FOR MR. LLOYD WRENTMORE

## TRACT "B":

Being a part of the tract of land described in Vol. 235, Pg. 241, Hocking Co. Official Records, situated in the SE ¼ of the SW ¼ of Sec. 27 Marion Twp., T-15N, R-17W, Hocking Co., Ohio, and being more particularly described as follows:

Beginning at the intersection of the north line of said SE ¼ of the SW ¼ with the centerline of St. Rt. 664, said point being referenced by the NE corner of said quarter-quarter section which bears N 90 degrees 00' 00" E a distance of 131.82 ft.;

Thence, with the centerline of St Rt. 664, S 28 degrees 59' 27" E a distance of 267.55 ft. to a point on the east line of said SE 1/4 of the SW 1/4;

Thence with said east line, S 0 degrees 31' 29" W, passing a 5/8" iron pin found with a 1 1/4" plastic I.D. cap stamped "L.P.G.-6344" at 75.00 ft., going a total distance of 1000.35 ft. to a 5/8" iron pin found;

Thence, leaving the east line of the SE ¼ of the SW ¼ and with the north line of the 3.134 Ac. tract described in Vol. 200, Pg. 501, S 87 degrees 07' 18" W, passing an iron pin set at 889.27 ft., going a total distance of 909.27 ft. to a point in the center of Co. Rd. 42 (Frasure-Helber Rd.);

Thence with the centerline of said County road the following nine (9) courses:

- 1) N 3 degrees 25' 47" E a distance of 257.32 ft. to a point;
- 2) N 2 degrees 01' 19" E a distance of 244.68 ft. to a point;
- 3) N 4 degrees 36' 10" E a distance of 356.81 ft. to a point;
- 4) N 7 degrees 42' 00" E a distance of 55.35 ft. to a point;
- 5) N 16 degrees 37' 28" E a distance of 40.64 ft. to a point;
- 6) N 38 degrees 11' 30" E a distance of 33.37 ft. to a point;
- 7) N 47 degrees 07' 01" E a distance of 43.70 ft. to a point;
- 8) N 51 degrees 16' 57" E a distance of 200.96 ft. to a point;
- 9) N 50 degrees 04' 34" E a distance of 229.81 ft. to a point on the north line of the SE ¼ of the SW ¼;

Thence, leaving Co. Rd. 42 and with said north line, N 90 degrees 00' 00" E, passing iron pins set at 74.93 ft. and 292.49 ft., going a total distance of 330.22 ft. to the place of beginning, containing 23.4573 acres, more or less, and being subject to the rights-of-way of St. Rt. 664, and Co. Rd. 42, and all valid easements.

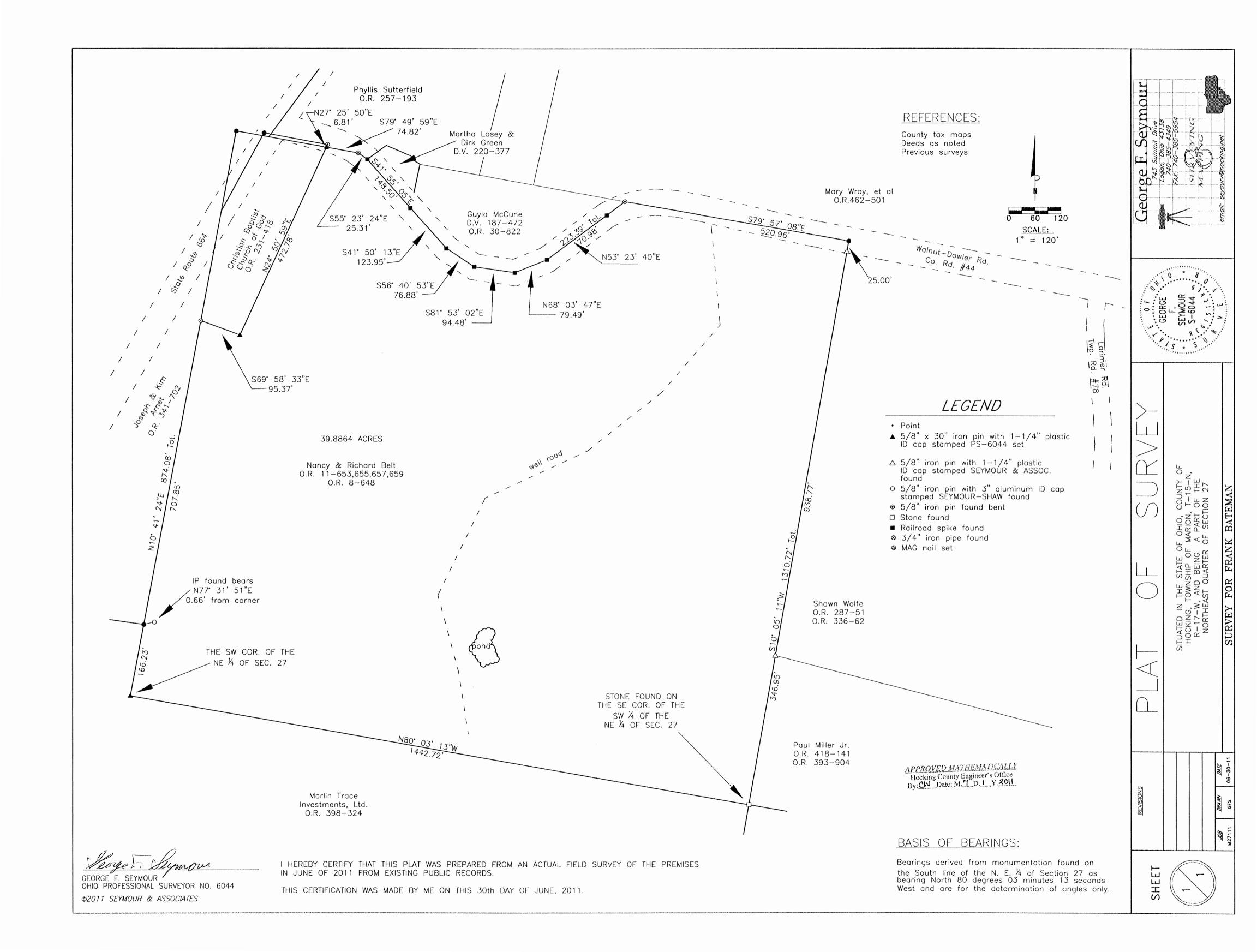
Cited bearings are based on the bearing system of the 3.8426 Ac. tract described in O.R. Vol. 344, Pg. 617.

All iron pins described as being set or previously set are 5/8" X 30" with a 1 1/4" plastic I.D. cap stamped "M.P.B. S-6803".

The above description is the result of an actual survey made by Michael P. Berry, Ohio Registered Surveyor No. 6803, on May 9, 2011.

Hocking County Engineer's Office
By: \_\_\_\_\_Date: M Q J D. 17 Y. 11

Michael P. Berry



## EXHIBIT "A"

Being the tract of land in the name of Nancy and Richard Belt as recorded in Official Record 11 at Pages 653, 655, 657, 659, and Official Record 8 at page 648, Hocking County Recorder's Office, said tract being situated in the northeast quarter of Section 27, Marion Township, T15N, R17W, Hocking County, State of Ohio, and more particularly described as follows:

Beginning at a 5/8" iron pin set on the southwest corner of the northeast quarter of Section 27, Marion Township;

Thence along the west line of said northeast quarter, North 10 degrees 41 minutes 24 seconds East, passing through a corner at 166.23 feet from which a 5/8" iron pin with a 3" aluminum cap stamped "SEYMOUR-SHAW" found bears North 77 degrees 31 minutes 51 seconds East a distance of 0.66 feet, going a total distance of 874.08 feet to a 3/4" iron pipe found;

Thence South 69 degrees 58 minutes 33 seconds East a distance of 95.37 feet to a 5/8" iron pin set;

Thence North 24 degrees 50 minutes 59 seconds East a distance of 472.78 feet to a 5/8" iron pin set, from which a bent 5/8" iron pin found bears North 27 degrees 25 minutes 50 seconds East a distance of 6.81 feet;

Thence along the north line of the grantor South 79 degrees 49 minutes 59 seconds East a distance of 74.82 feet to a Mag nail set in the center of Walnut-Dowler Road(County Road #44);

Thence along the north line of the grantor and the center of Walnut-Dowler Road the following six courses:

- 1. South 55 degrees 23 minutes 24 seconds East a distance of 25.31 feet to a railroad spike found,
- 2. South 41 degrees 55 minutes 05 seconds East a distance of 148.50 feet to a railroad spike found,
- 3. South 41 degrees 50 minutes 13 seconds East a distance of 123.95 feet to a railroad spike found,
- 4. South 56 degrees 40 minutes 53 seconds East a distance of 76.88 feet to a railroad spike found,
- 5. South 81 degrees 53 minutes 02 seconds East a distance of 94.48 feet to a railroad spike found, and
- North 68 degrees 03 minutes 47 seconds East a distance of 79.49 feet to a railroad spike found;

Thence continuing along the north line of the grantor the following two courses:

- 1. North 53 degrees 23 minutes 40 seconds East, passing through a railroad spike found in the center of said road at 170.98 feet, going a total distance of 223.39 feet to a bent 5/8" iron pin found on the north line of the southwest quarter of the northeast quarter within the right of way of Walnut-Dowler Road, and
- 2. South 79 degrees 57 minutes 08 seconds East a distance of 520.96 feet to a point being the northeast corner of the grantor and within the right of way of said road;

Thence leaving said road and said north line and along the east line of the grantor being the east line of the southwest quarter of the northeast quarter, South 10 degrees 05 minutes 11 seconds West, passing through 5/8" iron pins with a 1-1/4" plastic identification stamped Seymour & Assoc. found at 25.00 feet and at 963.77 feet, going a total distance of 1310.72 feet to a stone found on the southeast corner of the southwest quarter of the northeast quarter;

Thence along the south line of the grantor and the south line of the northeast quarter, North 80 degrees 03 minutes 13 seconds West a distance of 1442.72 feet to the point of beginning, containing 39.8864 acres, more or less, subject to the right of way of Walnut-Dowler Road and all easements of record pertaining to this tract.

The bearings used in this survey are based on monuments found on the south line of the northeast quarter of Section 27 as bearing North 80 degrees 03 minutes 13 seconds West and are for the determination of angles only.

The iron pins set are 5/8"X30" with a 1-1/4" plastic identification cap stamped PS-6044.

This description was prepared from a survey by George F. Seymour, Ohio Professional Surveyor No. 6044, in June of 2011.

69.

6-30-11 Date

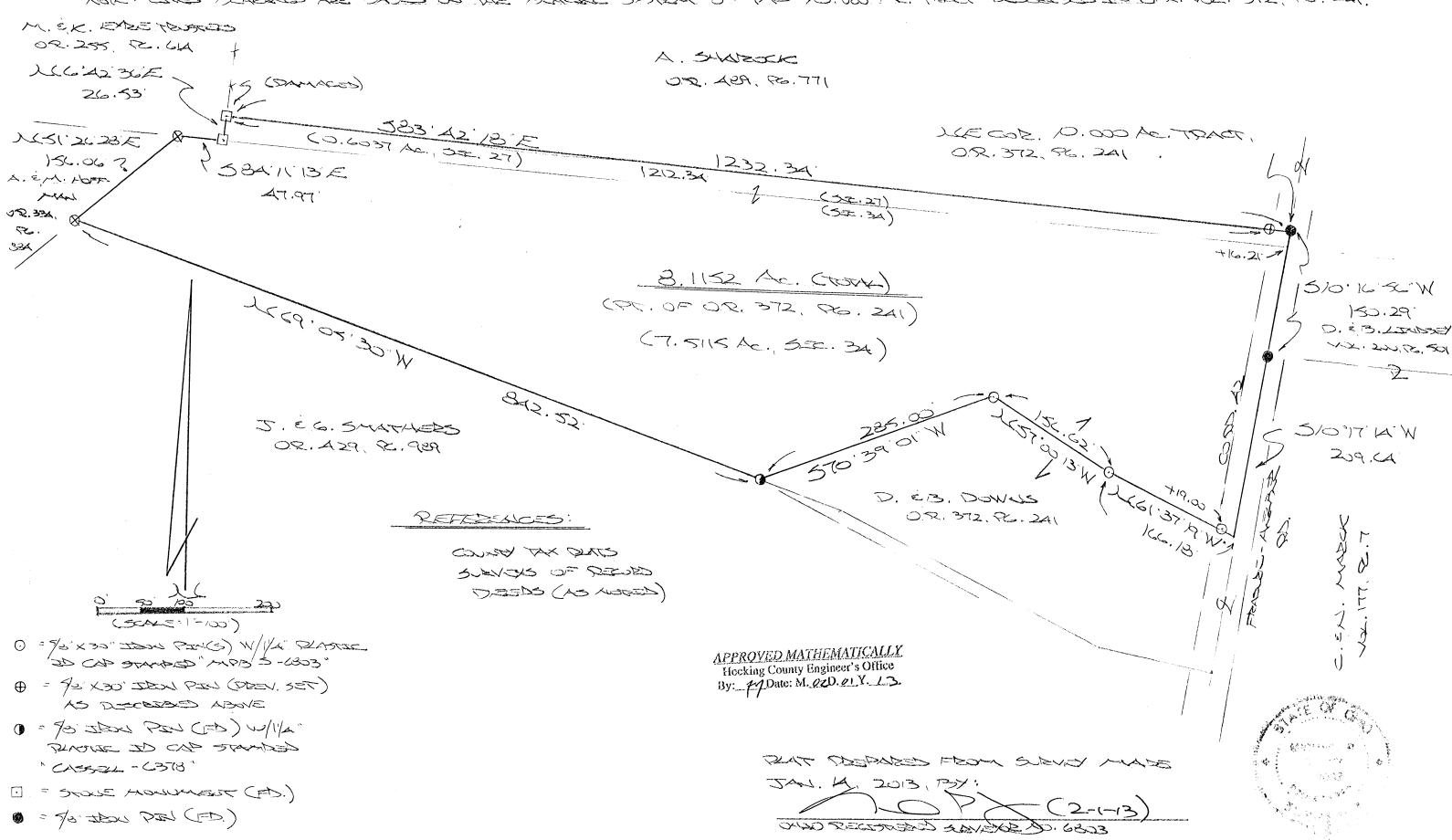
Teorge F. Seymour, P.S. 6044

APPROVED MATHEMATICALLY
Hocking County Engineer's Office
By: CW Date: M. T. D. | Y. 2011

BEEKLA PART OF THE SWILL OF SE. 27, T-184, R-17W, AND PART OF THE KIWIA OF SE.

DA MARION TUD., T-184, R-17W, MOXING CO., ONSO

NOTE: CITES BEARING ALE DADE ON THE BEARING OF THE 10,000 AC. TRACT DEVENTAD IN O.R. VOL. 372, PC. 241.



Being a part of the 10.000 Ac. tract described in Vol. 372, Pg. 241, Hocking Co. Official Records, situated in the SW ¼ of Sec. 27, T-15N, R-17W, and in the NW ¼ of Sec. 34 Marion Twp., T-15N, R-17W, Hocking Co., Ohio, and being more particularly described as follows:

Beginning at a 5/8" iron pin found in the center of Co. Rd. 42 (Frasure-Helber Rd.), said pin being the NE corner of the present 10.000 Ac. parent tract;

Thence with the centerline of Co. Rd. No. 42 the following two (2) courses:

- 1) S 10 degrees 16' 56" W, passing a point on the north line of Sec. 34 at 16.21 ft., going a total distance of 150.29 ft. to a 5/8" iron pin found;
- 2) S 10 degrees 17' 14" W a distance of 209.64 ft. to a point;

Thence leaving Co. Rd. 42 and with new lines the following three (3) courses:

- 1) N 61 degrees 37' 19" W, passing an iron pin set at 19.00 ft., going a total distance of 166.18 ft. to an iron pin set;
- 2) N 57 degrees 00' 13" W a distance of 156.62 ft. to an iron pin set;
- 3) S 70 degrees 39' 01" W a distance of 285.00 ft. to an iron pin found on the south line of the previously cited 10.000 Ac. tract;

Thence with the boundary of said 10.000 Ac. tract the following five (5) courses:

- 1) N 69 degrees 05' 30" W a distance of 845.52 ft. to an iron pin previously set;
- 2) N 51 degrees 26' 28" E a distance of 156.06 ft. to an iron pin previously set on the south line of Sec. 27;
- 3) with said south line, S 84 degrees 11' 13" E a distance of 47.97 ft. to a stone monument found;
- 4) leaving said section line, N 6 degrees 42' 36" E a distance of 26.53 ft. to a damaged stone monument found;
- 5) S 83 degrees 42' 18" E, passing an iron pin previously set at 1212.34 ft., going a total distance of 1232.34 ft. to the place of beginning, containing 0.6037 acre in Sec. 27 and 7.5115 acres in Sec. 34, making a total of 8.1152 acres, more or less, and being subject to the right-of-way of Co. Rd. 42 and all valid easements.

Cited bearings are based on the bearing system of the 10.000 Ac. tract described in O.R. Vol. 372, Pg. 241.

All iron pins described as being set or previously set are 5/8" X 30" with a 1 ¼" plastic I.D. cap stamped "M.P.B. S-6803".

All iron pins described as being found, unless otherwise indicated, are 5/8" with a 1 1/4" plastic I.D. cap stamped "Cassell-6378".

The above description is the result of an actual survey made by Michael P. Berry, Ohio Registered Surveyor No. 6803, on Jan. 14, 2013.

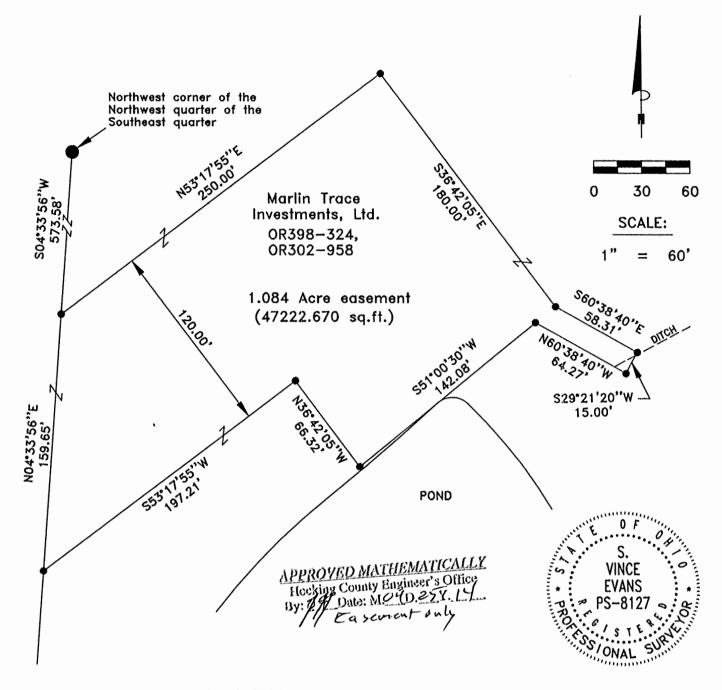
APPROVED MATHEMATICALLY
Hocking County Engineer's Office
By: \_\_\_\_\_\_Date: M.OZD.OLY.13\_\_\_

Michael P. Berry

2-1-13

## PLAT OF A 1.084 ACRE LEACH EASEMENT

Situated in Marion Township, Hocking County, Ohio; being part of the Northwest quarter of the Southeast quarter of Section 27, Township 15, Range 17.



## LEGEND:

- Spike nail set
- 5/8" iron pin with 1-1/4"

  plastic ID cap stamped
  SEYMOUR & ASSOC. found

## REFERENCES:

Tax maps
Deed descriptions
Previous surveys
Existing monumentation
Existing public road

## REFERENCE BEARING:

The west line of the Northwest quarter of the Southeast quarter as North 04 degrees 33 minutes 56 seconds East.

Bearings are based upon an assumed meridian and are to denote angles only.

## **CERTIFICATION:**

I hereby certify that an actual survey was made under my supervision of the premises shown hereon on the 24th day of April, 2014 and that the plat is a correct representation of the premises as described by said survey.

Registered Surveyor No. 8127

Survey by:

S. Vince Evans Surveying — S. Vince Evans P.S. 8127 64103 Woodgeard Road, Creola, Ohio 45622 Phone (740) 380—3884 FAX (740) 596—5831

## SURVEY DESCRIPTION OF A 1.084 ACRE LEACH EASEMENT

Situated in Marion Township, Hocking County, Ohio; being part of the Northwest quarter of the Southeast quarter of Section 27, Township 15, Range 17; and being more particularly described as follows:

Being part of a 49.43 acre tract as described in Volume OR398, Page 324, to Marlin Trace Investments, Ltd.

Commencing at a 5/8" iron pin with 1-1/4" plastic ID cap stamped SEYMOUR & ASSOC. found at the Northwest corner of the Northwest quarter of the Southeast quarter;

Thence with the west line of the Northwest quarter of the Southeast quarter, South 04 degrees 33 minutes 56 seconds West a distance of 573.58 feet to a Spike nail set, and being the point of **Beginning** of the easement to be described;

Thence leaving the west line of the Northwest quarter of the Southeast quarter, North 53 degrees 17 minutes 55 seconds East a distance of 250.00 feet to a Spike nail set;

Thence South 36 degrees 42 minutes 05 seconds East a distance of 180.00 feet to a Spike nail set;

Thence South 60 degrees 38 minutes 40 seconds East a distance of 58.31 feet to a Spike nail set;

Thence South 29 degrees 21 minutes 20 seconds West a distance of 15.00 feet to a Spike nail set;

Thence North 60 degrees 38 minutes 40 seconds West a distance of 64.27 feet to a Spike nail set;

Thence South 51 degrees 00 minutes 30 seconds West a distance of 142.08 feet to a Spike nail set;

Thence North 36 degrees 42 minutes 05 seconds West a distance of 66.32 feet to a Spike nail set;

Thence South 53 degrees 17 minutes 55 seconds West a distance of 197.21 feet to a Spike nail set on the west line of the Northwest quarter of the Southeast quarter;

Thence with the west line of the Northwest quarter of the Southeast quarter, North 04 degrees 33 minutes 56 seconds East a distance of 159.65 feet, to the point of beginning and containing 1.084 acres, more or less, subject to any public or private easements of record.

The above 1.084 acre easement survey was based upon information obtained from tax maps, deed descriptions, previous surveys, existing monumentation, and an existing public road. The reference bearing for this survey is the west line of the Northwest quarter of the Southeast quarter as North 04 degrees 33 minutes 56 seconds East. Bearings are based upon an assumed meridian and are to denote angles only.

All iron pins set by this survey are 5/8" by 30" and are capped by a 1-1/4" plastic identification cap stamped "SVE-8127".

The above described property was surveyed by S. Vince Evans, Ohio Registered Surveyor No. 8127, on April 24, 2014.

S. Vince Evans, P. S. 8127

Survey by: S. Vince Evans Surveying S. Vince Evans, P. S. 8127 64103 Woodgeard Road Creola, Ohio 45622 Phone (740) 380-3884

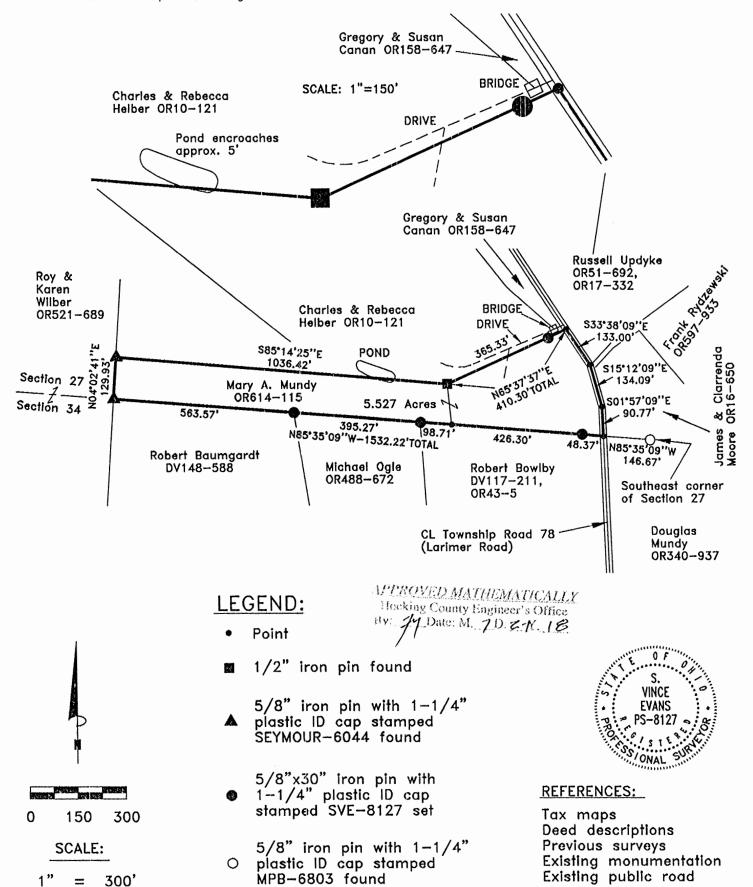
UN

FAX (740) 596-5831

APPROVED MATHEMATICALLY
Hocking County Engineer's Office
By: A Date: M. OD.258.14
Eq. Energy Only

## PLAT OF A 5.527 ACRE TRACT

Situated in Marion Township, Hocking County, Ohio; being part of the Southeast quarter of Section 27, Township 15, Range 17.



## REFERENCE BEARING:

The south line of Section 27 as North 85 degrees 35 minutes 09 seconds West. Bearings are based upon an assumed meridian and are to denote angles only.

## **CERTIFICATION:**

I hereby certify that an actual survey was made under my supervision of the premises shown hereon on the 7th day of May, 2018 and that the plat is a correct representation of the premises as described by said survey.

Registered Surveyor No. 8127

Survey by:

S. Vince Evans Surveying — S. Vince Evans P.S. 8127 64103 Woodgeard Road, Creola, Ohio 45622 Phone (740) 380—3884 FAX (740) 596—5831

## SURVEY DESCRIPTION OF A 5.527 ACRE TRACT

Situated in Marion Township, Hocking County, Ohio; being part of the Southeast quarter of Section 27, Township 15, Range 17; and being more particularly described as follows:

Being all of a 5.66 acre tract as described in Volume OR614, Page 115 to Mary A. Mundy.

Commencing at a 5/8" iron pin with 1-1/4" plastic ID cap stamped MPB-6803 found at the Southeast corner of Section 27;

Thence with the south line of Section 27, North 85 degrees 35 minutes 09 seconds West a distance of 146.67 feet to a Point in the centerline of Township Road 78 (Larimer Road), and being the point of **Beginning** of the tract of land to be described;

Thence leaving the centerline of Township Road 78 (Larimer Road) and with the south line of Section 27, North 85 degrees 35 minutes 09 seconds West a distance of 1532.22 feet to a 5/8" iron pin with 1-1/4" plastic ID cap stamped SEYMOUR-6044 found, passing 5/8" iron pins set at distances of 48.37 feet, 573.38 feet and 968.65 feet;

Thence leaving the south line of Section 27, North 04 degrees 02 minutes 41 seconds East a distance of 129.93 feet to a 5/8" iron pin with 1-1/4" plastic ID cap stamped SEYMOUR-6044 found;

Thence South 85 degrees 14 minutes 25 seconds East a distance of 1036.42 feet to a 1/2" iron pin found;

Thence North 65 degrees 37 minutes 37 seconds East a distance of 410.30 feet to a Point in the centerline of Township Road 78 (Larimer Road), passing a 5/8" iron pin set at a distance of 365.33 feet;

Thence with the centerline of Township Road 78 (Larimer Road), the following 3 bearings and distances:

- 1) South 33 degrees 38 minutes 09 seconds East a distance of 133.00 feet to a Point;
- 2) South 15 degrees 12 minutes 09 seconds East a distance of 134.09 feet to a Point;
- 3) South 01 degrees 57 minutes 09 seconds East a distance of 90.77 feet to the point of beginning and containing 5.527 acres, more or less, subject to any public or private easements of record.

The above 5.527 acre survey was based upon information obtained from tax maps, deed descriptions, previous surveys, existing monumentation, and an existing public road. The reference bearing for this survey is the south line of Section 27 as North 85 degrees 35 minutes 09 seconds West. Bearings are based upon an assumed meridian and are to denote angles only.

All iron pins set by this survey are 5/8" by 30" and are capped by a 1-1/4" plastic identification cap stamped "SVE-8127".

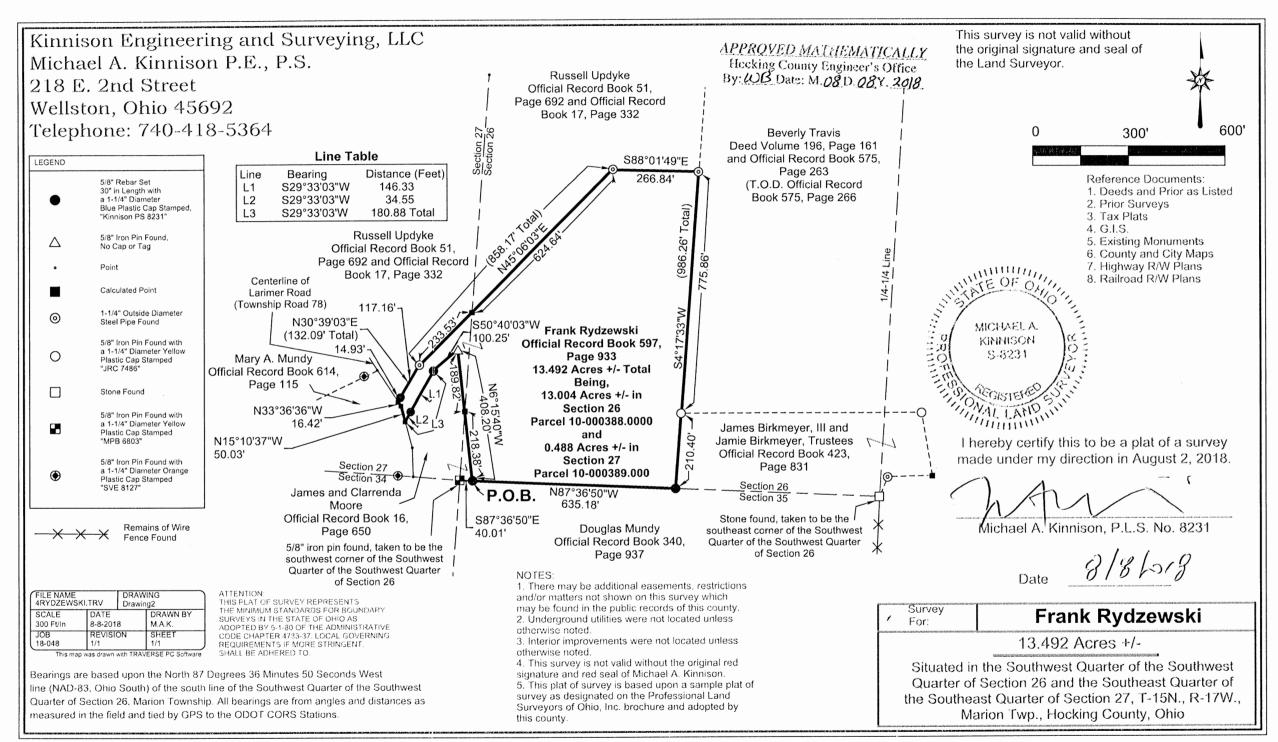
The above described property was surveyed by S. Vince Evans, Ohio Registered Surveyor No. 8127, on May 7, 2018.

S. Vince Evans, P. S. 8127

5, 65 los

Survey by: S. Vince Evans Surveying S. Vince Evans, P. S. 8127 64103 Woodgeard Road Creola, Ohio 45622 Phone (740) 380-3884 FAX (740) 596-5831

Hocking County Engineer's Office
By: M. Date: M. J.D. 278. 18



## Survey for Frank Rydzewski 13.492 Acres more or less

Situated in the State of Ohio, County of Hocking, Township of Marion, being in the Southwest Quarter of the Southwest Quarter of Section 26 and the Southeast Quarter of the Southeast Quarter of Section 27, Township 15N., Range 17W. and being all of the original tract as transferred to Frank Rydzewski and recorded in Official Record Book 597, Page 933 (Parcel 10-000388.0000 and Parcel 10-000389.0000) and being bounded and described as follows:

Beginning at a 5/8" iron pin found with a 1-1/4" diameter yellow plastic cap stamped "MPB 6803", taken to be the southwest corner of said Southwest Quarter of the Southwest Quarter of Section 26, taken to be in the southerly line of a tract as conveyed to James and Clarrenda Moore and recorded in Official Record Book 16, Page 650, taken to be the northwesterly corner of a tract as conveyed to Douglas Mundy and recorded in Official Record Book 340, Page 937;

thence with a line taken to be the south line of said Southwest Quarter of the Southwest Quarter of Section 26, taken to be the southerly line of said tract as conveyed to James and Clarrenda Moore, taken to be the northerly line of said tract as conveyed to Douglas Mundy, South 87 degrees 36 minutes 50 seconds East a distance of 40.01 feet to an iron pin set, taken to be in the south line of said Southwest Quarter of the Southwest Quarter of Section 26, taken to be the southeasterly corner of said tract as conveyed to James and Clarrenda Moore, taken to be in the northerly line of said tract as conveyed to Douglas Mundy and being the principle **Point of Beginning** of this survey;

thence leaving the south line of said Southwest Quarter of the Southwest Quarter of Section 26 and with a line taken to be the easterly line of said tract as conveyed to James and Clarrenda Moore, North 6 degrees 15 minutes 40 seconds West a distance of 408.20 feet to a 5/8" iron pin found (no cap or tag), taken to be the northeasterly corner of said tract as conveyed to James and Clarrenda Moore, passing a point in the west line of said Southwest Quarter of the Southwest Quarter of Section 26 at a distance of 218.38 feet;

thence with a line taken to be the northerly line of said tract as conveyed to James and Clarrenda Moore for the next 2 calls:

- 1. South 50 degrees 40 minutes 3 seconds West a distance of 100.25 feet to an iron pin set; thence
- 2. South 29 degrees 33 minutes 3 seconds West a distance of 180.88 feet to a point in the centerline of Larimer Road (Township Road 78), taken to be the northwesterly corner of said tract as conveyed to James and Clarrenda Moore, taken to be in the easterly line of a tract as conveyed to Mary A. Mundy and recorded in Official Record Book 614, Page 115, passing an iron pin set at a distance of 146.33 feet;

thence with the centerline of said Larimer Road, taken to be the easterly line of said tract as conveyed to Mary A. Mundy for the next 2 calls:

- 1. North 15 degrees 10 minutes 37 seconds West a distance of 50.03 feet to a point; thence
- 2. North 33 degrees 36 minutes 36 seconds West a distance of 16.42 feet to a point, taken to be in the easterly line of said tract as conveyed to Mary A. Mundy, taken to be the southwesterly corner of a tract as conveyed to Russell Updyke and recorded in Official Record Book 51, Page 692 and Official Record Book 17, Page 332;

thence leaving the centerline of said Larimer Road and with a line taken to be the southerly line of said tract as conveyed to Russell Updyke for the next 3 calls:

- 1. North 30 degrees 39 minutes 3 seconds East a distance of 132.09 feet to a 1-1/4" outside diameter steel pipe found, passing an iron pin found at a distance of 14.93 feet; thence
- 2. North 45 degrees 6 minutes 3 seconds East a distance of 858.17 feet to a 1-1/4" outside diameter steel pipe found, passing a point in the west line of said Southwest Quarter of the Southwest Quarter of Section 26 at a distance of 233.53 feet; thence
- 3. South 88 degrees 1 minutes 49 seconds East a distance of 266.84 feet to a 1-1/4" outside diameter steel pipe found, taken to be the southeasterly corner of said tract as conveyed to Russell Updyke, taken to be in the westerly line of a tract as conveyed to Beverly Travis and recorded in Deed Volume 196, Page 161 and Official Record Book 575, Page 263 (T.O.D. recorded in Official Record Book 575, Page 266);

thence with a line taken to be the westerly line of said tract as conveyed to Beverly Travis and continuing with a line taken to be the westerly line of a tract as conveyed to James Birkmeyer, III and Jamie Birkmeyer, Trustees and recorded in Official Record Book 423, Page 831, South 4 degrees 17 minutes 33 seconds West a distance of 986.26 feet to an iron pin set, taken to be in the south line of said Southwest Quarter of the Southwest Quarter of Section 26, taken to be the southwesterly corner of said tract as conveyed to James Birkmeyer, III and Jamie Birkmeyer, Trustees, taken to be in the northerly line of said tract as conveyed to Douglas Mundy, passing a 5/8" iron pin found with a 1-1/4" yellow plastic cap stamped "JRC 7486" at a distance of 775.86 feet:

thence with a line taken to be the south line of said Southwest Quarter of the Southwest Quarter of Section 26, taken to be the northerly line of said tract as conveyed to Douglas Mundy, North 87 degrees 36 minutes 50 seconds West a distance of 635.18 feet to the Point of Beginning and containing 13.492 acres more or less, being 13.004 acres more of less in Section 26 (Parcel 10-000388.000) and being 0.488 acres more of less in Section 27 (Parcel 10-000389.000) and subject to all legal rights-of way, restrictions, reservations, zoning and easements of record.

All iron pins set are 5/8" steel rebar, 30 inches in length with a 1-1/4" diameter blue plastic cap stamped "Kinnison PS 8231". All Deed Volumes and Official Record Books are referenced to the Hocking County Recorder's Office unless otherwise noted.

Bearings are based upon the North 87 degrees 36 minutes 50 seconds West line (NAD-83, Ohio South) of the south line of the Southwest Quarter of the Southwest Quarter of Section 26, Marion Township. All other bearings are from angles and distances as measured in the field and tied by GPS to the ODOT CORS stations.

A survey of this property was completed on August 2, 2018 under the supervision of Michael A. Kinnison, Engineer and Surveyor, 218 E. 2<sup>nd</sup> Street, Wellston, Ohio. Registered Surveyor Number 8231.

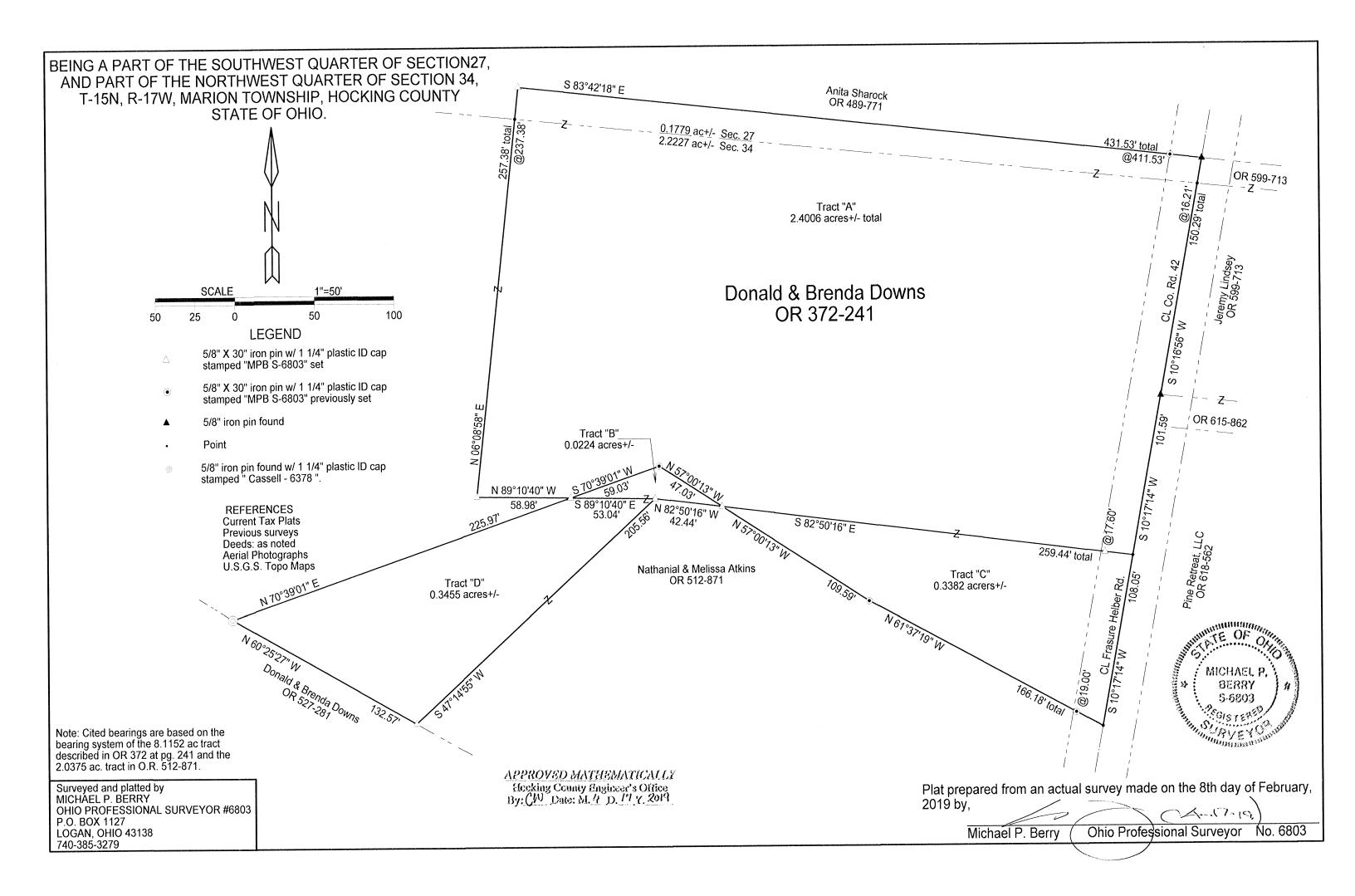
> KIMMISON S-8231

APPROVED MATHEMATICALLY Hocking County Engineer's Office By: WB Date: M.08 D. 08Y. 2018

Michael A. Kinnison, P.L.S. No. 8231 \* End of Description \*\*\*\*\*\*\*\*\*\*\*\*\*\*\*\*\*\*\*

8/8/18

Page 2 of 2



## TRACT "A":

Being a part of the 8.1152 Ac. tract described in Vol. 372, Pg. 241, Hocking County Official Records, situated in the SW ¼ of Sec. 27, T-15N, R-17W, and in the NW ¼ of Sec. 34, Marion Twp., T-15N, R-17W, Hocking County, Ohio, and being more particularly described as follows:

Beginning at a 5/8" iron pin found in the center of Co. Rd. 42 (Frasure-Helber Rd.), said pin being the NE corner of the present 8.1152 Ac. Parent tract;

Thence with the centerline of said Co. Rd. 42 the following two (2) courses:

1) S 10 degrees 16' 56" W, passing a point on the north line of Sec. 34 at 16.21 ft., going a total distance of 150.29 ft. to a 5/8" iron pin found;

2) S 10 degrees 17' 14" W a distance of 101.59 ft. to a point;

Thence leaving Co. Rd. 42 and with new line, N 82 degrees 50' 16" W, passing an iron pin set at 17.60 ft., going a total distance of 259.44 ft. to an iron pin set on the northerly boundary of the 2.0375 Ac. tract described in O.R. Vol. 512, Pg.871;

Thence with said northerly boundary the following two (2) courses:

1) N 57 degrees 00' 13" W a distance of 47.03 ft. to an iron pin previously set;

2) S 70 degrees 39' 01" W a distance of 59.03 ft. to an iron pin set;

Thence with new lines the following two (2) courses:

1) N 89 degrees 10' 40" W a distance of 58.98 ft. to an iron pin set;

2) N 6 degrees 08' 58" E, passing a point on the south line of Sec. 27 at 237.38 ft., going a total distance of 257.38 ft. to an iron pin set on the north line of the 8.1152 Ac. tract of which this survey is a part;

Thence, with said north line, S 83 degrees 42' 18" E, passing iron pin previously set at 411.53 ft,, going a total distance of 431.53 ft. to the place of beginning, containing 0.1779 acre in Sec. 27 and 2.2227 acres in Sec. 34, making a total of 2.4006 acres, more or less, and being subject to the right-of-way of Co. Rd. 42 and all valid easements.

Cited bearings are based on the bearing system of the 8.1152 Ac. tract described in O.R. Vol. 372, Pg. 241.

All iron pins described as being set or previously set are 5/8" X 30" with a 1 1/4" plastic I.D. cap stamped "M.P.B. S-6803".

The above description is the result of an actual survey made by Michael P. Berry, Ohio Registered Surveyor No. 6803, on Feb. 8, 2019.

annunnanan ka

APPROVED MATHEMATICALLY Hocking County Engineer's Office By: CP Date: M. 4 D. 14 Y. 2017

Michael P. Berry

## TRACT "B":

Being a part of the 2.0375 Ac. tract described in Vol. 512, Pg. 871, Hocking County Official Records, situated in the NW ¼ of Sec. 34, Marion Twp., T-15N, R-17W, Hocking County, Ohio, and being more particularly described as follows:

Beginning at an iron pin set on the northwesterly line of said 2.0375 Ac. from which a 5/8" iron pin with a 1 1/4" plastic I.D. cap stamped "Cassell-6378" found on the western-most corner of said tract bears S 70 degrees 39' 01" W a distance of 225.97 ft.;

Thence with the northerly boundary of said 2.0375 Ac. tract the following two (2) courses:

- 1) N 70 degrees 39' 01" E a distance of 59.03 ft. to an iron pin previously set;
- 2) S 57 degrees 00' 13" E a distance of 47.03 ft. to an iron pin set;

Thence with new lines through said 2.0375 Ac. tract the following two (2) courses:

- 1) N 82 degrees 50' 16" W a distance of 42.44 ft. to an iron pin set;
- 2) N 89 degrees 10' 40" W a distance of 53.04 ft. to the place of beginning, containing 0.0224 acre, more or less, and being subject to all valid easements.

Cited bearings are based on the bearing system of the 2.0375 Ac. tract described in O.R. Vol. 512, Pg. 871.

All iron pins described as being set or previously set are 5/8" X 30" with a 1  $\frac{1}{4}$ " plastic I.D. cap stamped "M.P.B. S-6803".

The above description is the result of an actual survey made by Michael P. Berry, Ohio Registered Surveyor No. 6803, on Feb. 8, 2019.

ammin<sub>ii</sub>

APPROVED MATHEMATICALLY
Hocking County Engineer's Office
By: UV Date: M. 4 D.17 7.2019

Michael P. Berry

## TRACT "C":

Being a part of the 8.1152 Ac. tract described in Vol. 372, Pg. 241, Hocking County Official Records, situated in the NW ¼ of Sec. 34, Marion Twp., T-15N, R-17W, Hocking County, Ohio, and being more particularly described as follows:

Beginning at a point in the center of Co. Rd. 42 (Frasure-Helber Rd.), said point being the SE corner of said 8.1152 Ac. tract;

Thence with southerly boundary of said tract the following two (2) courses:

1) N 61 degrees 37' 19" W, passing an iron pin previously set at 19.00 ft., going a total distance of 166.18 ft. to an iron pin previously set;

2) N 57 degrees 00' 13" W a distance of 109.59 ft. to an iron pin set;

Thence, with a new line through said 8.1152 Ac. Parent tract, S 82 degrees 50' 16" E, passing an iron pin set at 241.84 ft., going a total distance of 259.44 ft. to a point in the center of Co. Rd. 42;

Thence, with the centerline of said county road, S 10 degrees 17' 14" W a distance of 108.05 ft. to the place of beginning, containing 0.3382 Ac., more or less, and being subject to the right-of-way of Co. Rd. 42 and all valid easements.

Cited bearings are based on the bearing system of the 8.1152 Ac. tract described in O.R. Vol. 372, Pg. 241.

All iron pins described as being set or previously set are 5/8" X 30" with a 1 1/4" plastic LD. cap stamped "M.P.B. S-6803".

The above description is the result of an actual survey made by Michael P. Berry, Ohio Registered Surveyor No. 6803, on Feb. 8, 2019

\*\*\*\*\*\*\*\*\*\*\*\*\*\*\*

APPROYED MATHEMATICALLX
Hocking County Engineer's Office
By: CW Date: M. 4 D.17 Y. 200

Michael P. Berry

## TRACT "D":

Being a part of the 2.0375 Ac. tract described in Vol. 512, Pg. 871, Hocking County Official Records, situated in the NW ¼ of Sec. 34, Marion Twp., T-15N, R-17W, Hocking County, Ohio, and being more particularly described as follows:

Beginning at a Cassell pin found on the western-most corner of said 2.0375 Ac. tract; Thence, with the northerly boundary of said tract, N 70 degrees 39' 01" E a distance of 225.97 ft. to an iron pin set;

Thence with new lines through said 2.0375 Ac. tract the following two (2) courses:

- 1) S 89 degrees 10' 40" E a distance of 53.04 ft. to an iron pin set;
- 2) S 47 degrees 14' 55" W a distance of 205.56 ft. to an iron pin set on the south boundary of said Parent tract;

Thence, with said southerly boundary, N 60 degrees 25' 27" W a distance of 132.57 ft. to the place of beginning, containing 0.3455 acre, more or less, and being subject to all valid easements.

Cited bearings are based on the bearing system of the 2.0375 Ac. tract described in O.R. Vol. 512, Pg. 871.

All iron pins described as being set are 5/8" X 30" with 1 1/4" plastic I.D. cap stamped "M.P.B. S-6803".

All Cassell pins described as being found are 5/8" with a 1 1/4" plastic I.D. cap stamped "Cassell-6378".

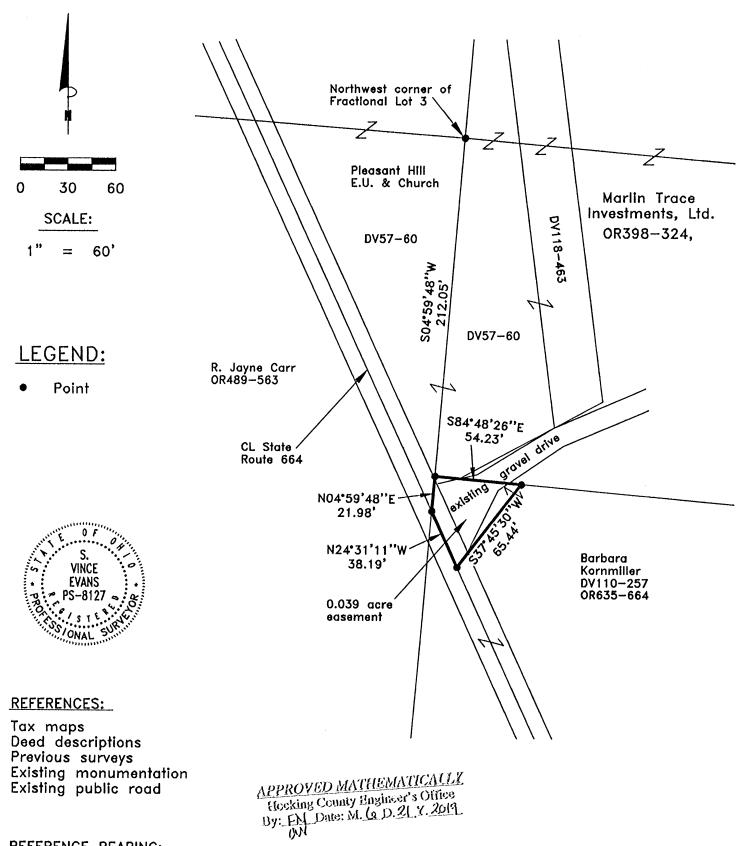
The above description is the result of an actual survey made by Michael P. Berry, Ohio Registered Surveyor No. 6803, on Feb. 8, 2019.

APPROYED MATHEMATICALLY
Hocking County Engineer's Office
By: CW\_Date: M.4\_D.17 Y.2019

Michael P. Berry

## PLAT OF A 0.039 ACRE EASEMENT

Situated in Marion Township, Hocking County, Ohio; being part of Fractional Lot 3 of Section 27, Township 15, Range 17.



## REFERENCE BEARING:

The west line of Fractional Lot 3 as South 04 degrees 59 minutes 48 seconds West. Bearings are based upon an assumed meridian and are to denote angles only.

## **CERTIFICATION:**

I hereby certify that an actual survey was made under my supervision of the premises shown hereon on the 14th day of June, 2019 and that the plat is a correct representation of the premises as described by said survey.

S. L.S. Cws Registered Surveyor No. 8127

Survey by:

S. Vince Evans Surveying — S. Vince Evans P.S. 8127 64103 Woodgeard Road, Creola, Ohio 45622 Phone (740) 380—3884 FAX (740) 596—5831

## SURVEY DESCRIPTION OF A 0.039 ACRE EASEMENT

Situated in Marion Township, Hocking County, Ohio; being part of Fractional Lot 3 of Section 27, Township 15, Range 17; and being more particularly described as follows:

Being part of a 10 acre tract as described in Volume OR635, Page 664, to Barbara Kornmiller.

Commencing at a Point at the Northwest corner of Fractional Lot 3;

Thence with the west line of Fractional Lot 3, South 04 degrees 59 minutes 48 seconds West a distance of 212.05 feet to a Point at the Northwest corner of said 10 acre tract, and being the point of **Beginning** of the easement to be described;

Thence leaving the north line of said 10 acre tract, South 84 degrees 48 minutes 26 seconds East a distance of 54.23 feet to a Point;

Thence leaving the north line of said 10 acre tract, South 37 degrees 45 minutes 30 seconds West a distance of 65.44 feet to a Point in the centerline of State Route 664;

Thence with the centerline of State Route 664, North 24 degrees 31 minutes 11 seconds West a distance of 38.19 feet to a Point on the west line of said 10 acre tract;

Thence leaving the centerline of State Route 664 and with the west line of said 10 acre tract, North 04 degrees 59 minutes 48 seconds East a distance of 21.98 feet to the point of beginning and containing 0.039 acres, more or less, subject to any public or private easements of record.

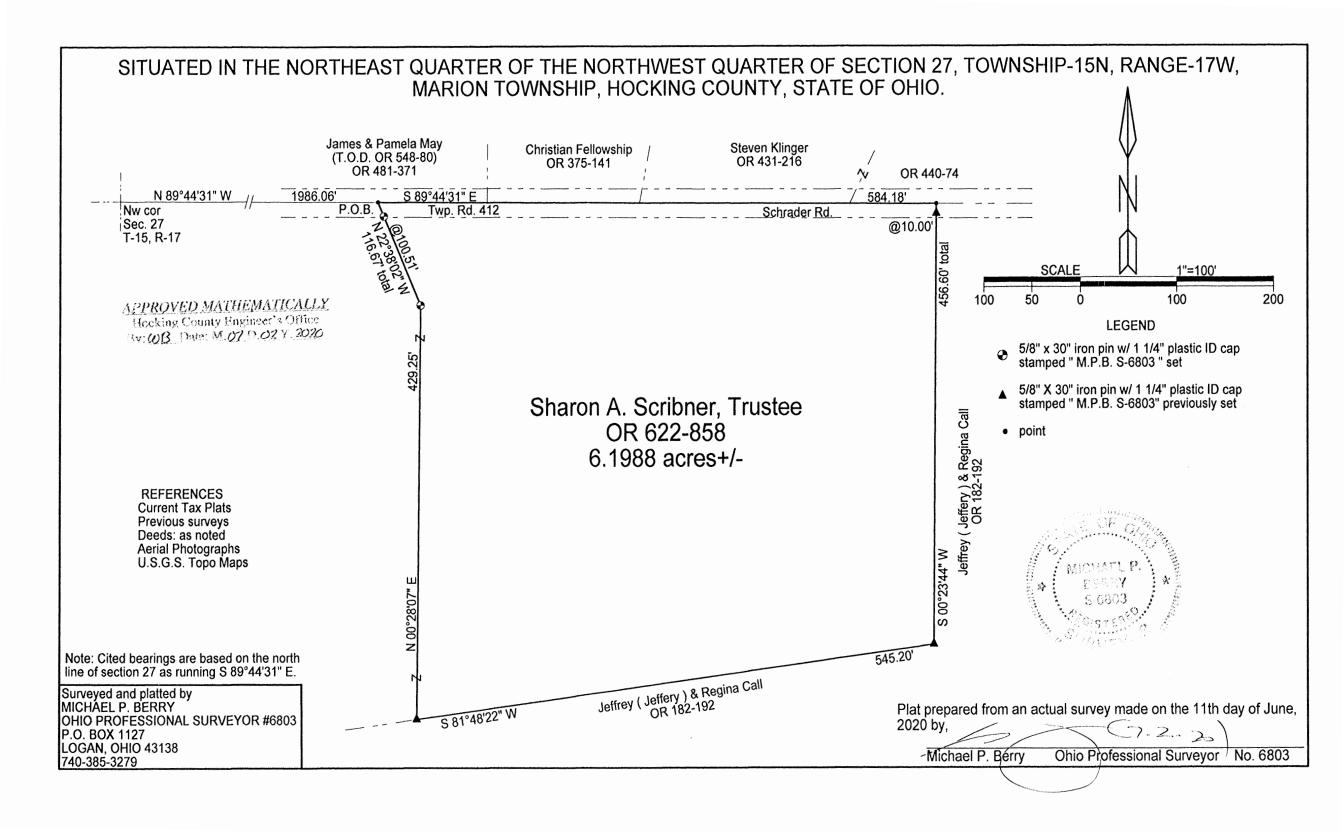
The above 0.039 acre easement survey was based upon information obtained from tax maps, deed descriptions, previous surveys, existing monumentation, and an existing public road. The reference bearing for this survey is the west line of Fractional Lot 3 as South 04 degrees 59 minutes 48 seconds West. Bearings are based upon an assumed meridian and are to denote angles only.

The above described property was surveyed by S. Vince Evans, Ohio Registered Surveyor No. 8127, on June 14, 2019.

S. Vince Evans, P. S. 8127

Survey by: S. Vince Evans Surveying S. Vince Evans, P. S. 8127 64103 Woodgeard Road Creola, Ohio 45622 Phone (740) 380-3884 FAX (740) 596-5831 S. VINCE EVANS
PS-8127 & &

APPROVED MATHEMATICALLY
Hocking County Engineer's Office
By: FN\_Date: M.(4\_D.21, Y.2019)
CW



#### **DESCRIPTION OF 6.1988 ACRE TRACT**

Being a part of the tracts of land described in Vol. 622, Pg. 858, Hocking County Official Records, situated in the NE ¼ of the NW ¼ of Sec. 27, Marion Twp., T-15N, R-17W, and being more particularly described as follows:

Beginning at a point on the north line of Sec. 27 from which the NW corner of said section bears N 89 degrees 44' 31" W a distance of 1986.06 ft., said point being within the right-of-way of Twp. Rd. 412 (Schrader Rd.);

Thence, with said north section line and within said right-of-way, S 89 degrees 44' 31" E a distance of 584.18 ft. to a point;

Thence leaving said section line and with part of the northeasterly boundary of the 12.845 Ac. tract described in O.R. Vol. 182, Pg. 192, the following two (2) courses:

- 1) S 0 degrees 23' 44" W, passing an iron pin previously set at 10.00 ft., going a total distance of 456.60 ft. to an iron pin previously set;
- 2) S 81 degrees 48' 22" W a distance of 545.20 ft. to an iron pin previously set; Thence with new lines the following two (2) courses:
  - 1) N 0 degrees 28' 07" E a distance of 429.25 ft. to an iron pin set;
  - 2) N 22 degrees 38' 02" W, passing an iron pin set at 100.51 ft., going a total distance of 116.67 ft. to the place of beginning, containing 6.1988 acres, more or less, and being subject to the right-of-way of Twp. Rd. 412 and all valid easements.

Cited bearings are based on the north line of section 27 as running S 89 degrees 44' 31" E. All iron pins described as being previously set are 5/8" X 30" with a 1 ¼" plastic I.D. cap stamped "M.P.B. S-6803".

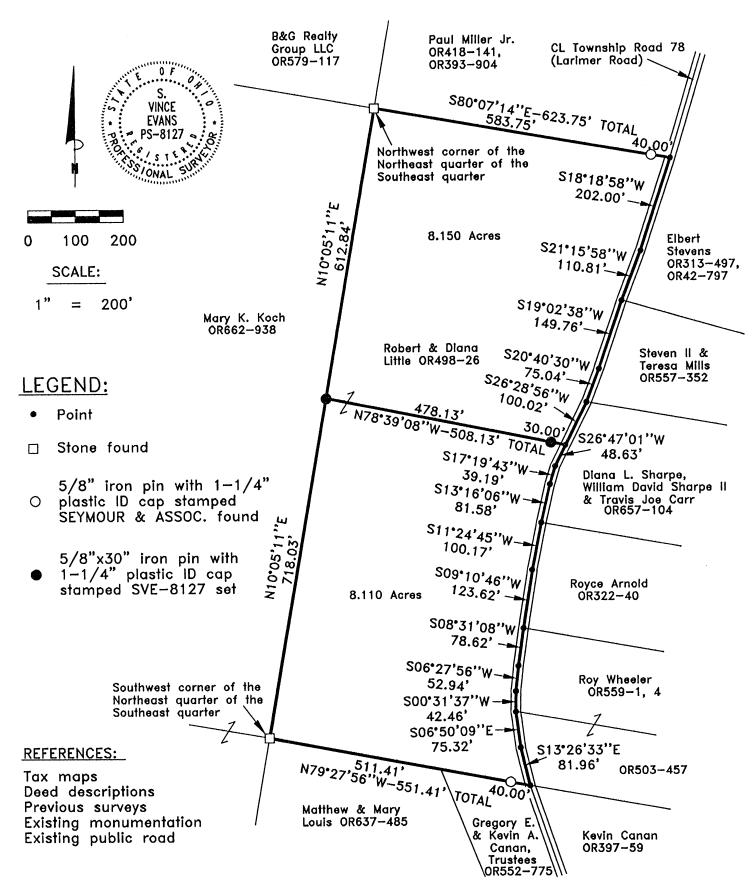
The above description is the result of an actual survey made by Michael P. Berry, Ohio Registered Surveyor No. 6803, on June 11, 2020.

APPROYED MATHEMATICALLY
Hocking County Engineer's Office
By: WB Date: M.QZ 12.02, Y. 2020

Michael P. Berry

## PLAT OF A 8.150 ACRE TRACT AND A 8.110 ACRE TRACT

Situated in Marion Township, Hocking County, Ohio; being part of the Northeast quarter of the Southeast quarter of Section 27, Township 15, Range 17.



## REFERENCE BEARING:

The west line of the Northeast quarter of the Southeast quarter as North 10 degrees 05 minutes 11 seconds East. Bearings are based upon an assumed meridian and are to denote angles only.

## **CERTIFICATION:**

I hereby certify that an actual survey was made under my supervision of the premises shown hereon on the 17th day of September, 2020 and that the plat is a correct representation of the premises as described by said survey.

APPROVED MAINEMATICALL Hocking County Engineer's Office By: CW Date: M. 9 D 24 7 2020

5. Wh Registered Surveyor No. 8127

S. Vince Evans Surveying — S. Vince Evans P.S. 8127 64103 Woodgeard Road, Creola, Ohio 45622 Phone (740) 380—3884 FAX (740) 596—5831 Survey by:

## SURVEY DESCRIPTION OF A 8.150 ACRE TRACT

Situated in Marion Township, Hocking County, Ohio; being part of the Northeast quarter of the Southeast quarter of Section 27, Township 15, Range 17; and being more particularly described as follows:

Being part of a 16.2597 acre tract as described in Volume OR498, Page 26 to Robert and Diana Little;

Beginning at a Stone found at the Northwest corner of the Northeast quarter of the Southeast quarter;

Thence with the north line of the Northeast quarter of the Southeast quarter, South 80 degrees 07 minutes 14 seconds East a distance of 623.75 feet to a Point in the centerline of Township Road 78 (Larimer Road), passing a 5/8" iron pin with 1-1/4" plastic ID cap stamped SEYMOUR & ASSOC. found at a distance of 583.75 feet;

Thence with the centerline of Township Road 78 (Larimer Road), the following 5 bearings and distances:

- 1) South 18 degrees 18 minutes 58 seconds West a distance of 202.00 feet to a Point;
- 2) South 21 degrees 15 minutes 58 seconds West a distance of 110.81 feet to a Point;
- 3) South 19 degrees 02 minutes 38 seconds West a distance of 149.76 feet to a Point;
- 4) South 20 degrees 40 minutes 30 seconds West a distance of 75.04 feet to a Point;
- 5) South 26 degrees 28 minutes 56 seconds West a distance of 100.02 feet to a Point;

Thence leaving the centerline of Township Road 78 (Larimer Road), North 78 degrees 39 minutes 08 seconds West a distance of 508.13 feet to a 5/8" iron pin set on the west line of the Northeast quarter of the Southeast quarter, passing a 5/8" iron pin set at a distance of 30.00 feet;

Thence with the west line of the Northeast quarter of the Southeast quarter, North 10 degrees 05 minutes 11 seconds East a distance of 612.84 feet to the point of beginning and containing 8.150 acres, more or less, subject to any public or private easements of record.

The above 8.150 acre survey was based upon information obtained from tax maps, deed descriptions, previous surveys, existing monumentation, and an existing public road. The reference bearing for this survey is the west line of the Northeast quarter of the Southeast quarter, North 10 degrees 05 minutes 11 seconds East. Bearings are based upon an assumed meridian and are to denote angles only.

All iron pins set by this survey are 5/8" by 30" and are capped by a 1-1/4" plastic identification cap stamped "SVE-8127".

The above described property was surveyed by S. Vince Evans, Ohio Registered Surveyor No. 8127, on September 17, 2020.

5. What have S. Vince Evans, P. S. 8127

Survey by: S. Vince Evans Surveying S. Vince Evans, P. S. 8127 64103 Woodgeard Road Creola, Ohio 45622 Phone (740) 380-3884 FAX (740) 596-5831 S.
VINCE
EVANS
PS-8127
SOONAL
SOONAL

APPROVED MATHEMATICALLY
Hocking County Engineer's Office
By: CVV Date: M. 9. D.24 y 2020

#### **SURVEY DESCRIPTION OF A 8.110 ACRE TRACT**

Situated in Marion Township, Hocking County, Ohio; being part of the Northeast quarter of the Southeast quarter of Section 27, Township 15, Range 17; and being more particularly described as follows:

Being part of a 16.2597 acre tract as described in Volume OR498, Page 26 to Robert and Diana Little;

Beginning at a Stone found at the Southwest corner of the Northeast quarter of the Southeast quarter;

Thence with the west line of the Northeast quarter of the Southeast quarter, North 10 degrees 05 minutes 11 seconds East a distance of 718.03 feet to a 5/8" iron pin set;

Thence South 78 degrees 39 minutes 08 seconds East a distance of 508.13 feet to a Point in the centerline of Township Road 78 (Larimer Road), passing a 5/8" iron pin set at a distance of 478.13 feet;

Thence with the centerline of Township Road 78 (Larimer Road), the following 10 bearings and distances:

- 1) South 26 degrees 47 minutes 01 seconds West a distance of 48.63 feet to a Point;
- 2) South 17 degrees 19 minutes 43 seconds West a distance of 39.19 feet to a Point;
- 3) South 13 degrees 16 minutes 06 seconds West a distance of 81.58 feet to a Point;
- 4) South 11 degrees 24 minutes 45 seconds West a distance of 100.17 feet to a Point;
- 5) South 09 degrees 10 minutes 46 seconds West a distance of 123.62 feet to a Point;
- 6) South 08 degrees 31 minutes 08 seconds West a distance of 78.62 feet to a Point;
- 7) South 06 degrees 27 minutes 56 seconds West a distance of 52.94 feet to a Point;
- 8) South 00 degrees 31 minutes 37 seconds West a distance of 42.46 feet to a Point;
- 9) South 06 degrees 50 minutes 09 seconds East a distance of 75.32 feet to a Point;
- 10) South 13 degrees 26 minutes 33 seconds East a distance of 81.96 feet to a Point on the south line of the Northeast quarter of the Southeast quarter;

Thence leaving the centerline of Township Road 78 (Larimer Road) and with the south line of the Northeast quarter of the Southeast quarter, North 79 degrees 27 minutes 56 seconds West a distance of 551.41 feet, passing a 5/8" iron pin with 1-1/4" plastic ID cap stamped SEYMOUR & ASSOC. found at a distance of 40.00 feet, to the point of beginning and containing 8.110 acres, more or less, subject to any public or private easements of record.

The above 8.110 acre survey was based upon information obtained from tax maps, deed descriptions, previous surveys, existing monumentation, and an existing public road. The reference bearing for this survey is the west line of the Northeast quarter of the Southeast quarter, North 10 degrees 05 minutes 11 seconds East. Bearings are based upon an assumed meridian and are to denote angles only.

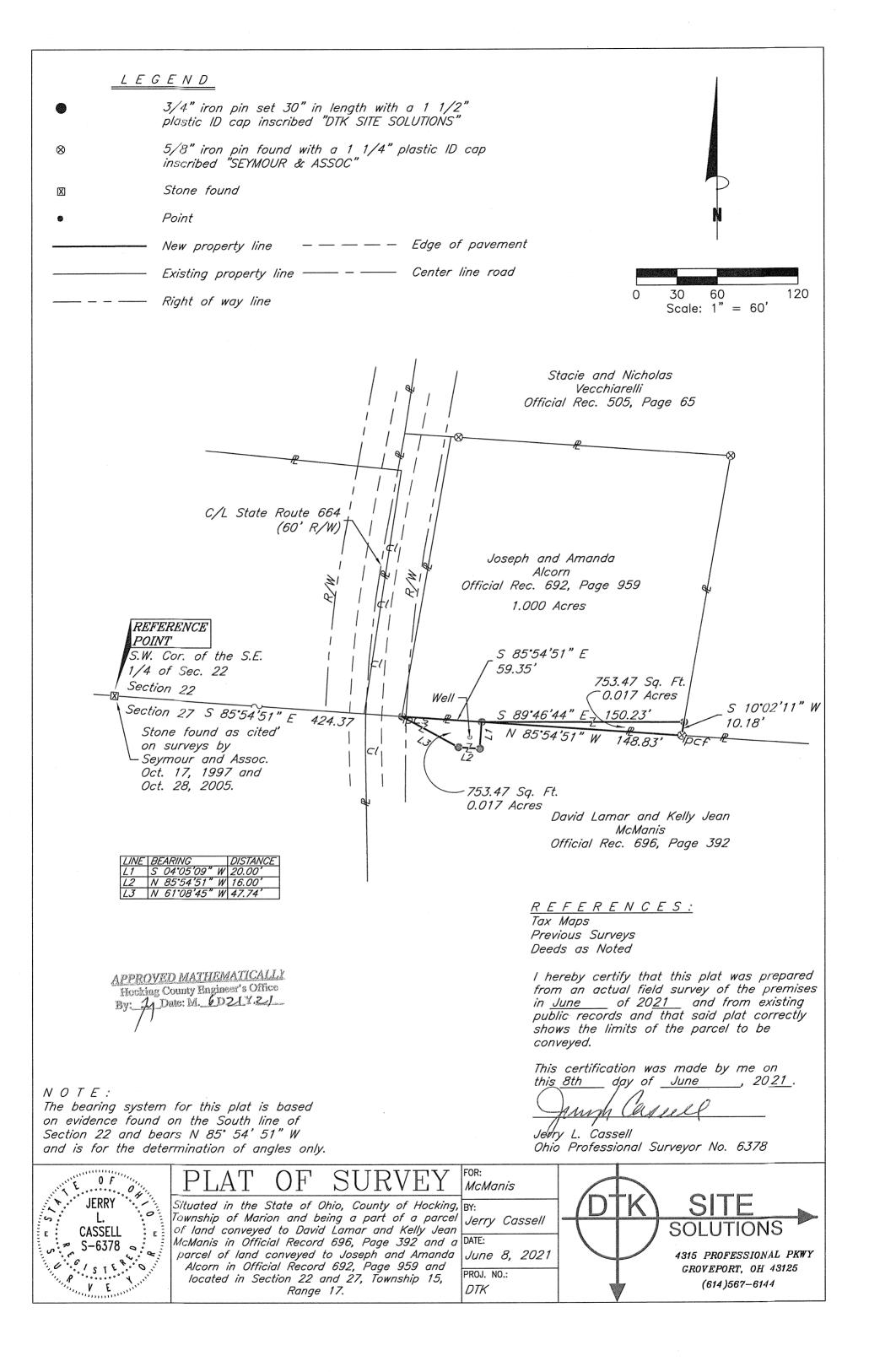
All iron pins set by this survey are 5/8" by 30" and are capped by a 1-1/4" plastic identification cap stamped "SVE-8127".

The above described property was surveyed by S. Vince Evans, Ohio Registered Surveyor No. 8127, on September 17, 2020.

S. Vince Evans, P. S. 8127

Survey by: S. Vince Evans Surveying S. Vince Evans, P. S. 8127 64103 Woodgeard Road Creola, Ohio 45622 Phone (740) 380-3884 FAX (740) 596-5831 S.
VINCE
EVANS
PS-8127
SS/ONAL SURVEY

APPROVED MATHEMATICALLY
Hocking County Engineer's Office
By: CW Date: M. 9. D.24 Y. 2020



# DESCRIPTION OF PARCEL FROM JOSEPH AND AMANDA ALCORN

Situated in the State of Ohio, County of Hocking, Township of Marion and being a part of a parcel of land conveyed to Joseph and Amanda Alcorn (hereinafter referred to as "Grantor") in Official Record 692, Page 959 and located in Section 22, Township 15, Range 17.

**Commencing** for reference at a stone previously cited on surveys by Seymour and Associates on October 17, 7997 and October 28, 2005, said stone being the Southwest corner of the Southeast Quarter of Section 22, Township 15, Range 17.

Thence S 85° 54' 51" E along the South line of Section 22 a distance of 483.72 feet (passing an iron pin set at 427.37 feet) to an iron pin set, said iron pin being on the Grantor's Southerly property line, the Northerly property line of a parcel of land conveyed to David Lamar and Kelly Jean McManis in Official Record 696, Page 392 and the **TRUE POINT OF BEGINNING** for the parcel herein described;

Thence S 89° 46' 44" E through the Grantor's lands a distance of 150.23 feet to an iron pin set, said iron pin being on the Grantor's Easterly property line and a property line of a parcel of land conveyed to Stacie and Nicholas Vecchiarelli in Official Record 505, Page 65;

Thence S 10° 02' 11" W along the Grantor's Easterly property line and a property line of the aforementioned Vecchiarelli parcel a distance of 10.18 feet to an iron pin found with a plastic identification cap inscribed "SEYMOUR AND ASSOC", said iron pin being on the South line of Section 22, the Grantor's Southeasterly property corner, a property corner of the aforementioned Vecchiarelli parcel and on the Northerly property line of the aforementioned McManis parcel;

Thence N 85° 54' 51" W along the South line of Section 22, the Grantor's Southerly property line and the northerly property ine of the aforementioned McManis parcel a distance of 148.83 feet to the point of beginning, containing 0.017 Acres (753.47 Sq. Ft.), more or less, and subject to all legal easements and rights of way of record.

All iron pins set are 3/4-inch iron pins 30" in length with 1 1/2" plastic identification caps inscribed "DTK SITE SOLUTIONS."

The bearing system for this description is based on evidence found on the South line of Section 22, having a bearing of N 85° 54′ 51″ W and is for the determination of angles only.

This description was prepared on June 8, 2021 by Jerry L. Cassell, Ohio Professional Surveyor No. 6378 and is based on an actual field survey of the premises in June of 2021 and existing public records.

APPROVED MATHEMATICALLY
Hocking County Engineer's Office
By: A Date: M.6 DZ[Y.2]

Jerry L. Cassell, P.S.

Ohio Professional Surveyor No. 6378

# DESCRIPTION OF PARCEL FROM DAVID LAMAR AND KELLY JEAN MCMANIS

Situated in the State of Ohio, County of Hocking, Township of Marion and being a part of a parcel of land conveyed to David Lamar and Kelly Jean McManis (hereinafter referred to as "Grantor") in Official Record 696, Page 392 and located in Section 27, Township 15, Range 17.

**Commencing** for reference at a stone previously cited on surveys by Seymour and Associates on October 17, 7997 and October 28, 2005, said stone being the Southwest corner of the Southeast Quarter of Section 22, Township 15, Range 17.

Thence S 85° 54' 51" E along the South line of Section 22 a distance of 424.37 feet to an iron pin set, said iron pin being on the Grantor's Northerly property line, the Southwesterly property corner of a parcel of land conveyed to Joseph and Amanda Alcorn in Official Record 692, Page 959 and the <u>TRUE POINT OF BEGINNING</u> for the parcel herein described;

Thence continuing S 85° 54' 51" E along the South line of Section 22, the Grantor's Northerly property line and the Southerly property line of the aforementioned Alcorn parcel a distance of 59.35 feet to an iron pin set;

Thence through the Grantor's lands the following three (3) courses:

- 1) S 04° 05' 09" W a distance of 20.00 feet to an iron pin set;
- 2) N 85° 54' 51" W a distance of 16.00 feet to an iron pin set;
- 3) N 61° 08' 45" W a distance of 47.74 feet to the point of beginning, containing 0.017 Acres (753.47 Sq. Ft.), more or less, and subject to all legal easements and rights of way of record.

All iron pins set are 3/4-inch iron pins 30" in length with 1 1/2" plastic identification caps inscribed "DTK SITE SOLUTIONS."

The bearing system for this description is based on evidence found on the South line of Section 22, having a bearing of N 85° 54′ 51″ W and is for the determination of angles only.

This description was prepared on June 8, 2021 by Jerry L. Cassell, Ohio Professional Surveyor No. 6378 and is based on an actual field survey of the premises in June of 2021 and existing public records.

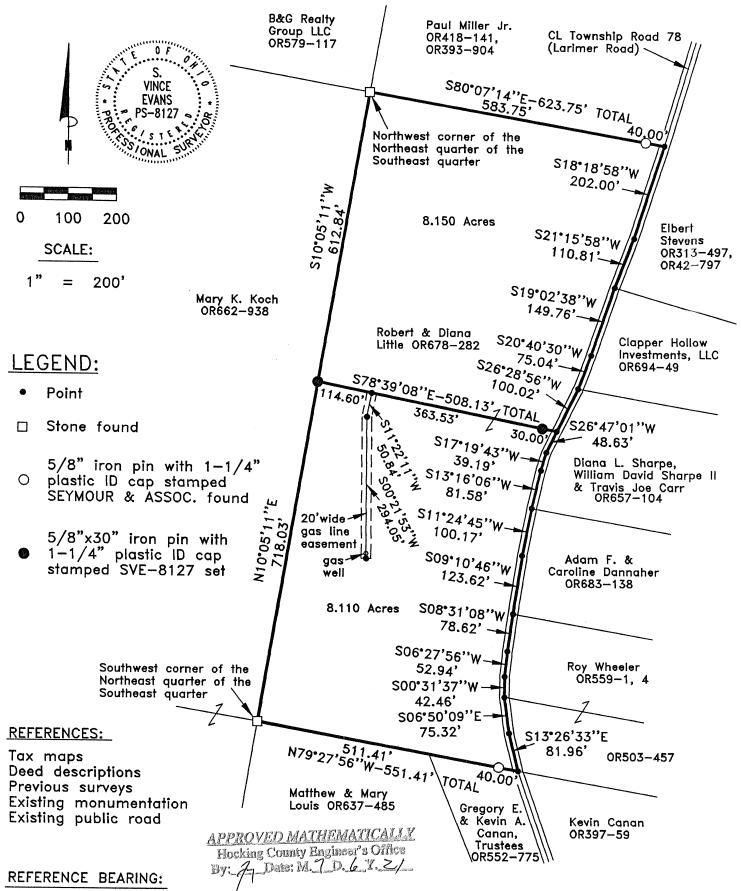
APPROVED MATHEMATICALLY
Hocking County Engineer's Office
By: A. Date: M. 6 DZ (Y. Z.)

Yerry L. Cassell, P.S.

Ohio Professional Surveyor No. 6378

# PLAT OF A 20 FEET WIDE BY 344.89 FEET LONG CENTERLINE EASEMENT

Situated in Marion Township, Hocking County, Ohio; being part of the Northeast quarter of the Southeast quarter of Section 27, Township 15, Range 17.



The west line of the Northeast quarter of the Southeast quarter as North 10 degrees 05 minutes 11 seconds East. Bearings are based upon an assumed meridian and are to denote angles only.

### **CERTIFICATION:**

I hereby certify that an actual survey was made under my supervision of the premises shown hereon on the 22nd day of June, 2021 and that the plat is a correct representation of the premises as described by said survey.

Registered Surveyor No. 8127

Survey by:

S. Vince Evans Surveying — S. Vince Evans P.S. 8127 64103 Woodgeard Road, Creola, Ohio 45622 Phone (740) 380—3884 FAX (740) 596—5831

# SURVEY DESCRIPTION OF A 20 FEET WIDE BY 344.89 FEET LONG CENTERLINE EASEMENT

Situated in Marion Township, Hocking County, Ohio; being part of the Northeast quarter of the Southeast quarter of Section 27, Township 15, Range 17; and being more particularly described as follows:

Being part of a 8.110 acre tract as described in Volume OR678, Page 282 to Robert and Diana Little;

Commencing at a Stone found at the Northwest corner of the Northeast quarter of the Southeast quarter;

Thence with the west line of the Northeast quarter of the Southeast quarter, South 10 degrees 05 minutes 11 seconds West a distance of 612.84 feet to a 5/8" iron pin set;

Thence South 78 degrees 39 minutes 08 seconds East a distance of 114.60 feet to a Point, and being the point of **Beginning** of the 20 feet wide centerline easement to be described; Thence with the centerline of said easement, South 11 degrees 22 minutes 11 seconds West a distance of 50.84 feet to a Point;

Thence with the centerline of said easement, South 00 degrees 21 minutes 53 seconds West a distance of 294.05 feet to a Point and being the end of said 20 feet wide centerline easement, subject to any public or private easements of record.

The above easement survey was based upon information obtained from tax maps, deed descriptions, previous surveys, existing monumentation, and an existing public road. The reference bearing for this survey is the west line of the Northeast quarter of the Southeast quarter, North 10 degrees 05 minutes 11 seconds East. Bearings are based upon an assumed meridian and are to denote angles only.

All iron pins set by this survey are 5/8" by 30" and are capped by a 1-1/4" plastic identification cap stamped "SVE-8127".

The above described property was surveyed by S. Vince Evans, Ohio Registered Surveyor No. 8127, on June 22, 2021.

S. Vince Evans P S 8127

Survey by: S. Vince Evans Surveying S. Vince Evans, P. S. 8127 64103 Woodgeard Road Creola, Ohio 45622 Phone (740) 380-3884 FAX (740) 596-5831

APPROVED MATHEMATICALLY
Hocking County Engineer's Office
By: J. Date: M. 7. D. 6. Y. 2

# PLAT OF A 27.950 ACRE TRACT

Situated in Marion Township, Hocking County, Ohio; being part of the Northeast quarter of Section 27, Township 15, Range 17. Allen McMillin, Jr. Stacie & Nicholas Vecchiarelli 0R505-65 DV186-400 SECTION 22 72 SECTION 27 S89°49'13"E N89°49'13"W 253.39" David Lamar McManis Jr. 1187.46' & Kelly Jean McManis 0R696-392 Northeast corner of Section 27 N00°07'41"E LE-AX Water Jordan P. Sharb District OR624-129 OR388-339 6.10 719.88 S89°53'26"E-725.98'TOTAL Mary Wray 1/4 Int.
Michael Ogle 1/4 Int.
Richard Ogle Jr. 1/4 Int.
David Riggs 1/8 Int.
Heidi Riggs 1/8 Int.
OR462-501 Jeanette & 56, Paul Wheeler (OR742-419, Term. L.E.) OR160-773 27.950 Acres CL County Road 44 (Walnut-Dowler Road) (60'R/W) S90°00'00"W S07°34'59'E 212.97'TOTAL 213.86 Guyla McCune DV187-472, \$90°00'00"W 944.24 OR30-822 LEGEND: Danielle Rae Wolfe B&G Realty Group LLC OR579-117 OR614-502 Point 5/8" iron pin found 0 F 1" iron pin found S. 1/2" iron pin with 3/4" VINCE plastic ID cap stamped MPB-6803 found **EVANS** PS-8127 5/8"x30" iron pin with 1-1/4" plastic ID cap stamped SVE-8127 set ONAL ? 5/8" iron pin with 1-1/4" plastic ID cap stamped SEYMOUR & ASSOC. found REFERENCES: 150 300 Tax maps 5/8" iron pin with 1-1/4" Deed descriptions plastic ID cap stamped SCALE: Previous surveys CASSELL-6378 found Existing monumentation Existing public road 300 Boundary Line REFERENCE BEARING: Adjacent Boundary Line The north line of Section 27 as South 89 degrees 49 minutes 13 seconds East. Bearings are based upon an --- Road Right of Way

#### **CERTIFICATION:**

I hereby certify that an actual survey was made under my supervision of the premises shown hereon on the 12th day of April, 2023 and that the plat is a correct representation of the premises as described by said survey.

Registered Surveyor No. 8127

assumed meridian and are to denote angles only.

Survey by:

S. Vince Evans Surveying — S. Vince Evans P.S. 8127 64103 Woodgeard Road, Creola, Ohio 45622 Phone (740) 380-3884

(740) 596-5831

Filed Hocking County Auditor's Office

Frank Nelson

April 19, 2023

APPROVED MATHEMATICALLY Ching County Engineer's Office
Date: MCLD. 17 Y. 2023

### SURVEY DESCRIPTION OF A 27.950 ACRE TRACT

Situated in Marion Township, Hocking County, Ohio; being part of the Northeast quarter of Section 27, Township 15, Range 17; and being more particularly described as follows:

Being all of a 12.70 acre tract and part of a 43 acre tract as described in Volume OR462, Page 501, to Mary Wray, Michael Ogle, Richard Ogle Jr., David Riggs and Heidi Riggs.

Commencing at a 1" iron pin found at the Northeast corner of Section 27;

Thence with the north line of Section 27, North 89 degrees 49 minutes 13 seconds West a distance of 1187.46 feet to a 5/8" iron pin set and being the point of **Beginning** of the tract of land to be described;

Thence South 32 degrees 13 minutes 00 seconds East a distance of 978.90 feet to a 5/8" iron pin set;

Thence South 34 degrees 47 minutes 49 seconds West a distance of 254.55 feet to a 5/8" iron pin set;

Thence South 72 degrees 13 minutes 58 seconds West a distance of 270.75 feet to a 5/8" iron pin set:

Thence South 07 degrees 34 minutes 59 seconds East a distance of 212.97 feet to a Point in the north lane of County Road 44 (Walnut-Dowler Road)(60'R/W);

Thence along County Road 44 (Walnut-Dowler Road)(60'R/W), South 90 degrees 00 minutes 00 seconds West a distance of 944.24 feet to a 5/8" iron pin found on the northwest edge of County Road 44 (Walnut-Dowler Road)(60'R/W);

Thence South 90 degrees 00 minutes 00 seconds West a distance of 213.86 feet to a 5/8" iron

Thence North 02 degrees 28 minutes 56 seconds East a distance of 703.19 feet to a 5/8" iron pin set;

Thence South 89 degrees 53 minutes 26 seconds East a distance of 725.98 feet to a 1/2" iron pin with 3/4" plastic ID cap stamped MPB-6803 found, passing a 5/8" iron pin with 1-1/4" plastic ID cap stamped CASSELL-6378 found at a distance of 6.10 feet;

Thence North 00 degrees 07 minutes 41 seconds East a distance of 630.60 feet to a 5/8" iron pin with 1-1/4" plastic ID cap stamped SEYMOUR & ASSOC. found at the Northwest corner of the Northeast quarter of the Northeast quarter;

Thence with the north line of Section 27, South 89 degrees 49 minutes 13 seconds East a distance of 253.39 feet to the point of beginning and containing 27.950 acres, more or less, subject to any public or private easements of record.

The above 27.950 acre survey was based upon information obtained from tax maps, deed descriptions, previous surveys, existing monumentation, and an existing public road. The reference bearing for this survey is the north line of Section 27 as South 89 degrees 49 minutes 13 seconds East. Bearings are based upon an assumed meridian and are to denote angles only.

All iron pins set by this survey are 5/8" by 30" and are capped by a 1-1/4" plastic identification cap stamped "SVE-8127".

The above described property was surveyed by S. Vince Evans, Ohio Registered Surveyor No. 8127, on April 12, 2023.

S. Vince Evans, P. S. 8127

Survey by: S. Vince Evans Surveying

5. Lo los

S. Vince Evans, P. S. 8127 64103 Woodgeard Road

Creola, Ohio 45622

Phone (740) 380-3884

FAX (740) 596-5831

VINCE ONAL

APPROVED MATHEMATICALLY Hosking County Engineer's Office
By: 500 Date: MO4 D.17Y. 2023

#### PLAT OF A 27.951 ACRE TRACT

Situated in Marion Township, Hocking County, Ohio; being part of the Northeast quarter of Section 27, Township 15, Range 17. Nicholas Jr. Del Matto Allen McMillin, Jr. P.O.B. (Delmatto) OR420-925, Northeast corner DV186-400 of Section 27 DV166-424 SECTION 22 SECTION 22 SECTION 23 SECTION 27 S89°49'13"E SECTION 27 SECTION 26 1187.46 Mary Wray 1/4 Int.
Michael Ogle 1/4 Int.
Richard Ogle Jr. 1/4 Int.
David Riggs 1/8 Int.
Heidi Riggs 1/8 Int.
OR462-501 Pamela Andrews 0R354-249 S00°08'28"W-1327.23'TOTAL (0R742-419, Term. L.E.) 27.951 Acres Total VINCE **EVANS** PS-8127 Southeast corner of the Northeast quarter of the Northeast quarter SIONAL N07°34'59''W 212.97'TOTAL S90°00'00"W-1037.31'TOTAL 131.67 Road) Danielle Rae Wolfe LEGEND: OR614-502 27 (Wainut-Dowler F (60'R/W) Road Point Timothy Stickdorn 0R557-342 SECTION 1" iron pin found CL Township Road 78 (Larimer Road) (60'R/W) 1/2" iron pin with 3/4" plastic ID cap stamped MPB-6803 found 5/8"x30" iron pin with 1-1/4" plastic ID cap stamped SVE-8127 set 5/8" iron pin with 1-1/4" plastic ID cap stamped SEYMOUR & ASSOC. found REFERENCES: 150 Tax maps 5/8" iron pin with 1-1/4" Deed descriptions plastic ID cap stamped SCALE: Previous surveys CASSELL-6378 found Existing monumentation Existing public road 300° — Boundary Line

#### REFERENCE BEARING:

The north line of Section 27 as South 89 degrees 49 minutes 13 seconds East. Bearings are based upon an assumed meridian and are to denote angles only.

#### **CERTIFICATION:**

I hereby certify that an actual survey was made under my supervision of the premises shown hereon on the 12th day of April, 2023 and that the plat is a correct representation of the premises as described by said survey.

APPROVED MATHEMATICALLY
Vocking County Engineer's Office
By: Date: MC4D, 17 Y 2023

Registered Surveyor No. 8127

Survey by:

S. Vince Evans Surveying — S. Vince Evans P.S. 8127 64103 Woodgeard Road, Creola, Ohio 45622 Phone (740) 380—3884

Phone (740) 380-3884 FAX (740) 596-5831

Filed Hocking County Auditor's Office

Frank Nelson

Adjacent Boundary Line

-- Road Right of Way

April 19, 2023

#### SURVEY DESCRIPTION OF A 27.951 ACRE TRACT

Situated in Marion Township, Hocking County, Ohio; being part of the Northeast quarter of Section 27, Township 15, Range 17; and being more particularly described as follows:

Being part of a 43 acre tract as described in Volume OR462, Page 501, to Mary Wray, Michael Ogle, Richard Ogle Jr., David Riggs and Heidi Riggs.

Beginning at a 1" iron pin found at the Northeast corner of Section 27;

Thence with the east line of Section 27, South 00 degrees 08 minutes 28 seconds West a distance of 1327.23 feet to a 5/8" iron pin set at the Southeast corner of the Northeast quarter of the Northeast quarter, passing a 5/8" iron pin with 1-1/4" plastic ID cap stamped SEYMOUR & ASSOC. found at a distance of 1016.18 feet;

Thence South 90 degrees 00 minutes 00 seconds West a distance of 1037.31 feet to a Point in the north lane of County Road 44 (Walnut-Dowler Road)(60'R/W), passing a 5/8" iron pin with 1-1/4" plastic ID cap stamped SEYMOUR & ASSOC. found at a distance of 511.48 feet, and passing a 5/8" iron pin set on the north right of way line of County Road 44 (Walnut-Dowler Road)(60'R/W) at a distance of 643.15 feet;

Thence North 07 degrees 34 minutes 59 seconds West a distance of 212.97 feet to a 5/8" iron pin set, passing a 5/8" iron pin set at a distance of 31.76 feet;

Thence North 72 degrees 13 minutes 58 seconds East a distance of 270.75 feet to a 5/8" iron pin set;

Thence North 34 degrees 47 minutes 49 seconds East a distance of 254.55 feet to a 5/8" iron pin set;

Thence North 32 degrees 13 minutes 00 seconds West a distance of 978.90 feet to a 5/8" iron pin set on the north line of the Northeast quarter of the Northeast quarter;

Thence with the north line of Section 27, South 89 degrees 49 minutes 13 seconds East a distance of 1187.46 feet to the point of beginning and containing 27.951 acres, more or less, subject to any public or private easements of record.

The above 27.951 acre survey was based upon information obtained from tax maps, deed descriptions, previous surveys, existing monumentation, and an existing public road. The reference bearing for this survey is the north line of Section 27 as South 89 degrees 49 minutes 13 seconds East. Bearings are based upon an assumed meridian and are to denote angles only.

All iron pins set by this survey are 5/8" by 30" and are capped by a 1-1/4" plastic identification cap stamped "SVE-8127".

The above described property was surveyed by S. Vince Evans, Ohio Registered Surveyor No. 8127, on April 12, 2023.

S. Vince Evans, P. S. 8127

Survey by: S. Vince Evans Surveying

la lus

S. Vince Evans, P. S. 8127 64103 Woodgeard Road

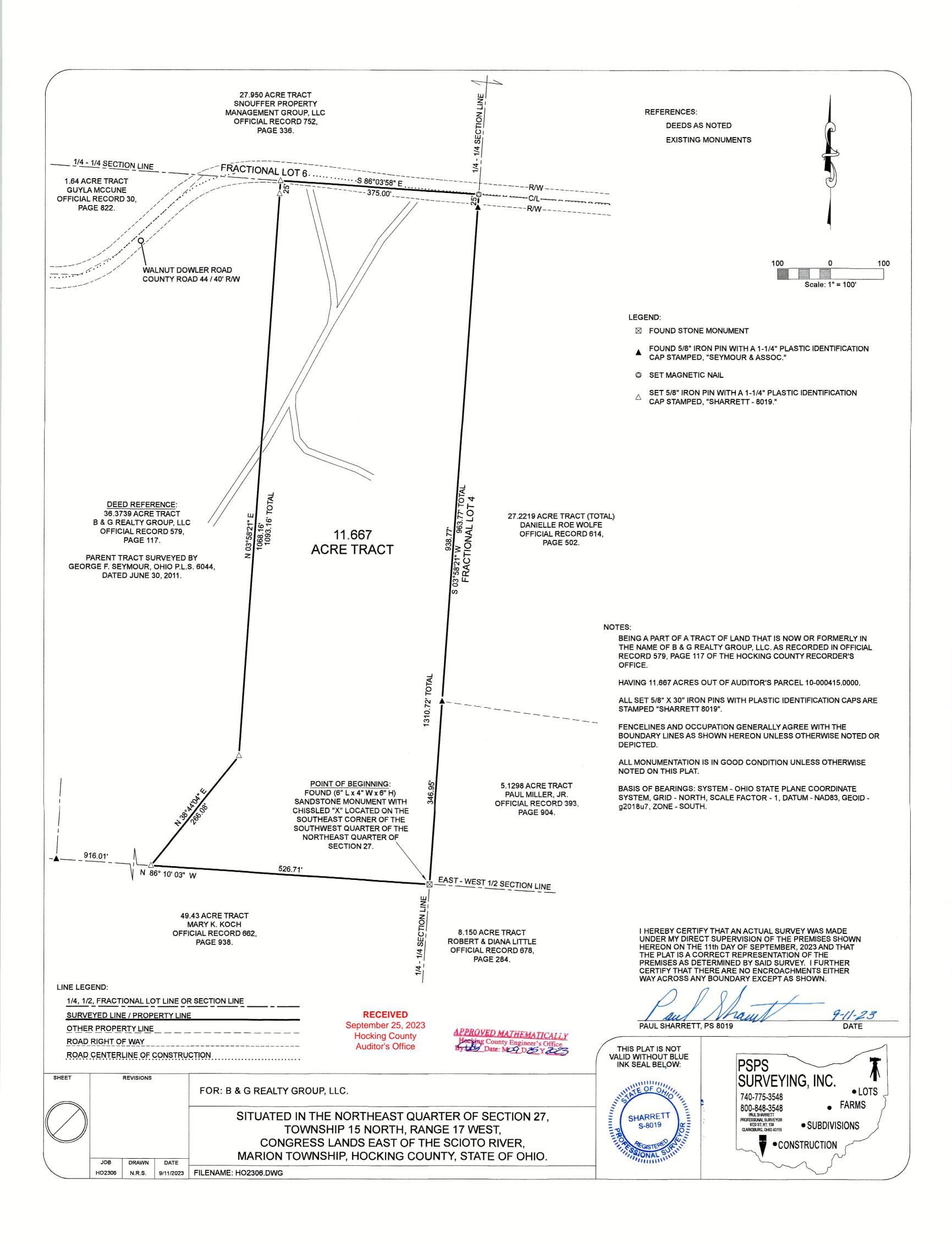
Creola, Ohio 45622 Phone (740) 380-3884

FAX (740) 596-5831

APPROVED MATHEMATICALLY
Hosking County Engineer's Office
By DDD Date: MCL D. (1 Y. 2023)

0 F

VINCE



# EXHIBIT "A" (11.667 ACRE TRACT)

Being a part of a 36.3739 acre tract that is now or formerly in the name of B & G Realty Group, LLC. as recorded in Official Record 579, Page 117 of the Hocking County Recorder's Office, said tract being situated in the northeast quarter of Section 27, Township 15 North, Range 17 West, Congress Lands East of the Scioto River, Marion Township, Hocking County, State of Ohio and being more particularly described as follows:

**Beginning** on a found sandstone monument (6"  $L \times 4$ "  $W \times 6$ " H) located on the southeast corner of the southwest quarter of the northeast quarter of Section 27, said stone monument also being the northeast corner of a 49.43 acre tract (Official Record 662, Page 938);

Thence along the south line of the northeast quarter of Section 27, being the property line of the 49.43 acre tract, North 86° 10' 03" West a distance of 526.71 feet to a 5/8" iron pin with a 1-1/4" plastic identification cap set;

Thence leaving the south line of the northeast quarter of Section 27 and with a line through the grantor's property the following two (2) courses:

- 1. North 38° 44' 04" East a distance of 266.08 feet to a 5/8" iron pin with a 1-1/4" plastic identification cap set, and;
- 2. North 03° 58' 21" East a distance of 1093.16 feet to a 5/8" iron pin with a 1-1/4" plastic identification cap set on the north line of the southwest quarter of the northeast quarter of Section 27, said iron pin being in the right of way of Walnut Dowler Road (County Road 44 / 60' R/W);

Thence along the north line of the southwest quarter of the northeast quarter of Section 27 being in the right of way of Walnut Dowler Road, South 86° 03' 58" East a distance of 375.00 feet to a magnetic nail set on the northeast corner of the southwest quarter of the northeast quarter of Section 27, said magnetic nail being the northwest quarter of a 27.2219 acre tract (Official Record 614, Page 502);

Thence leaving Walnut Dowler Road and along the east line of the southwest quarter of the northeast quarter of Section 27, being the property line of the 27.2219 acre tract, South 03° 58' 21" West, passing 5/8" iron pin with a 1-1/4" plastic identification cap found stamped "SEYMOUR & ASSOC." at 25.00 feet, going a total distance of 963.77 feet to a 5/8" iron pin with a 1-1/4" plastic identification cap found stamped "SEYMOUR & ASSOC." on the northwest corner of a 5.1298 acre tract (Official Record 393, Page 904);

Thence continuing along the east line of the southwest quarter of the northeast quarter of Section 27, being along the property line of the 5.1298 acre tract, South 03° 58' 21" West a distance of 346.95 feet to the **place of beginning**, containing **11.667 acres** more or less and being subject to the right of way of Walnut Dowler Road (County Road 44 / 60' R/W) and all other legal easements of record.

All iron pins set being 5/8" x 30" with a 1-1/4" plastic identification cap stamped "SHARRETT 8019".

All monumentation is in good condition unless otherwise noted.

Basis of Bearings: System – Ohio State Plane Coordinate System, Grid – North, Scale Factor – 1, Datum – NAD83, Geoid - g2018u7, Zone – South.

The above described tract was surveyed by Paul R. Sharrett, Ohio Professional Surveyor No. 8019, September 11, 2023, [HO2307].

Paul Sharrett, P.S. 8019

**RECEIVED** 

S-8019

ONAL

September 25, 2023 Hocking County Auditor's Office

APPROVED MATHEMATICALLY
Horking County Engineer's Office

# PLAT OF A 10.963 ACRE, 11.911 ACRE AND A 5.076 ACRE TRACT

Situated in Marion Township, Hocking County, Ohio; being part of the Northeast quarter of the Northeast quarter and part Fractional Lot 6 of Section 27, Township 15N, Range 17W. Congress Lands East of the Scioto River. Allen McMillin, Jr. (30.0489 acre survey by DV186-400 SEYMOUR-6044 10/28/2005) Stacie & Nicholas Vecchiarelli OR505-65 0 / P.O.B. (11.911 acre) 4 SECTION 22 S. (prev.set) N89\*49'13''W SECTION 27 S89'49'13''E \*\* VINCE David Lamar McManis Jr. & Kelly Jean McManis 253.39' 1187.46 **EVANS** OR696-392 Northeast corner PS-8127 a Alchord Oole Office Off of Section 27 N00"07'41" 630.60' SS ONAL 3 SUR (9.6763 acre survey by MPB-6803 4/17/1990) -AX Water Jordan P. Sharb OR624-129 11.911 Acres OR 35 3 8 1 5 1/1. (10.963 ac OR388-339 N79"51"54"E 6.10 N89\*53'26''W 719.89' P.O.B. acre) 173.17 (5.076 acre Frac.7 719.88' S89'53'26"E-725.98'TOTAL (prev.set) Snouffer Property Management Group, LLC 0R752-336 (4.722 acre survey by SEYMOUR-6044 8/31/1999) (prev.set) 5.076 Acres 56, 10.963 Acres 572'13'58''W N02-28'5 703.1 Jeanette & 270.75 Frac. Paul Wheeler OR160-773 500°00'00"E S07'34'59''E 212.97'TOTAL 181.21' 31.76 221.87'TOTAL 185.01' 36.86' 250.59 \$90'00'00''W 694.00' (to R/W) (prev.set Frac.6 1/4-1/4 N90'00'00' 215.50 \$90°00'00"W Guyla McCune DV187-472, \$90°00'00''Ŵ S90\*00'00''w 428.74 CL County Road 44 (Walnut—Dowler Road) (60'R/W) 300.00 429.36'TOTAL OR30-822 cènter 1/4-1/4 corner LEGEND: B&G Realty Group LLC OR579-117 Danielle Rae Wolfe OR614-502 MAG nail set 36.3739 Ac. 5/8" iron pin found (71.8252 acre survey by SEYMOUR-6044 12/16/2003) 1" iron pin found 1/2" iron pin with 3/4" plastic ID cap stamped MPB—6803 found REFERENCES: 5/8"x30" iron pin with Tax maps 1-1/4" plastic ID cap stamped SVE-8127 set Deed descriptions Previous surveys as shown **Existing monumentation** or previously set Existing public road
Plats of Sections (Levi Davis) 5/8" iron pin with 1-1/4" plastic ID cap stamped SEYMOUR & ASSOC. found Plat Book A-4, Page 234 150 300 5/8" iron pin with 1-1/4" No occupation lines found SCALE: plastic ID cap stamped All monuments found are in good condition unless CASSELL-6378 found otherwise noted 300 Boundary Line REFERENCE BEARING: Adjacent Boundary Line The north line of Section 27 as South 89 degrees 49 minutes 13 seconds East. Bearings are based upon an Road Right of Way assumed meridian and are to denote angles only. **CERTIFICATION:** 

I hereby certify that an actual survey was made under my supervision of the premises shown hereon on the 2nd day of October, 2023 and that the plat is a correct representation of the premises as described by said survey.

la low Registered Surveyor No. 8127

Survey by:

APPROVED MATHEMATICALLY

Date: M. D 23 Y 2023

S. Vince Evans Surveying — S. Vince Evans P.S. 8127 64103 Woodgeard Road, Creola, Ohio 45622 Phone (740) 380—3884 ATICALLY FAX (740) 596—5831

**RECEIVED** October 24, 2023 **Hocking County** Auditor's Office

#### SURVEY DESCRIPTION OF A 10.963 ACRE TRACT

Situated in Marion Township, Hocking County, Ohio; being part of the Northeast quarter of the Northeast quarter and part of Fractional Lot 6 of Section 27, Township 15N, Range 17W; Congress Lands East of the Scioto River; and being more particularly described as follows:

Being part of a 27.950 acre tract as described in Volume OR752, Page 336, to Snouffer Property Management Group, LLC.

Commencing at a 1" iron pin found at the Northeast corner of Section 27;

Thence with the north line of Section 27, North 89 degrees 49 minutes 13 seconds West a distance of 1440.85 feet to a 5/8" iron pin with 1-1/4" plastic ID cap stamped SEYMOUR & ASSOC. found at the northeast corner of Fractional Lot 8, passing a 5/8" iron pin previously set at a distance of 1187.46 feet;

Thence South 00 degrees 07 minutes 41 seconds West a distance of 630.60 feet to a 1/2" iron pin with 3/4" plastic ID cap stamped MPB-6803 found at the southeast corner of Fractional Lot 7, and being the point of **Beginning** of the tract of land to be described;

Thence North 79 degrees 51 minutes 54 seconds East a distance of 173.17 feet to a 5/8" iron pin set;

Thence South 28 degrees 04 minutes 46 seconds East a distance of 213.36 feet to a 5/8" iron pin set;

Thence South 61 degrees 44 minutes 08 seconds West a distance of 678.91 feet to a 5/8" iron pin set;

Thence South 00 degrees 00 minutes 00 seconds East a distance of 221.87 feet to a MAG nail set in the south lane of County Road 44 (Walnut-Dowler Road)(60'R/W), passing a 5/8" iron pin set at a distance of 185.01 feet;

Thence with the south line of Fractional Lot 6, South 90 degrees 00 minutes 00 seconds West a distance of 429.36 feet to a 5/8" iron pin previously set, passing a 5/8" iron pin found on the northwest edge of County Road 44 (Walnut-Dowler Road)(60'R/W) at a distance of 215.50 feet and passing a Point on the Northwest Right of Way at a distance of 250.59 feet;

Thence with the east line of a 4.722 acre tract (Jeanette & Paul Wheeler OR160-773), North 02 degrees 28 minutes 56 seconds East a distance of 703.19 feet to a 5/8" iron pin previously set;

Thence with the north line of Fractional Lot 6, South 89 degrees 53 minutes 26 seconds East a distance of 725.98 feet, passing a 5/8" iron pin with 1-1/4" plastic ID cap stamped CASSELL-6378 found at a distance of 6.10 feet, to the point of beginning and containing 10.963 acres, more or less, subject to any public or private easements of record.

The above 10.963 acre survey was based upon information obtained from tax maps, deed descriptions, previous surveys, existing monumentation, and an existing public road. The reference bearing for this survey is the north line of Section 27 as South 89 degrees 49 minutes 13 seconds East. Bearings are based upon an assumed meridian and are to denote angles only.

All iron pins set or previously set by this survey are 5/8" by 30" and are capped by a 1-1/4" plastic identification cap stamped "SVE-8127".

The above described property was surveyed by S. Vince Evans, Ohio Registered Surveyor No. 8127, on October 2, 2023.

S. Vince Evans, P. S. 8127

Survey by: S. Vince Evans Surveying

S. Vince Evans, P. S. 8127 64103 Woodgeard Road Creola, Ohio 45622

Phone (740) 380-3884 FAX (740) 596-5831 RECEIVED

October 24, 2023 Hocking County Auditor's Office

POVED MATHEMATICA

VINCE

EVANS

APPROVED MATHEMATICALLY

Horing County Engineer's Office

By 1950ate: M. 10 D 23 y 223

#### SURVEY DESCRIPTION OF A 11.911 ACRE TRACT

Situated in Marion Township, Hocking County, Ohio; being part of the Northeast quarter of the Northeast quarter and part of Fractional Lot 6 of Section 27, Township 15N, Range 17W; Congress Lands East of the Scioto River; and being more particularly described as follows:

Being part of a 27.950 acre tract as described in Volume OR752, Page 336, to Snouffer Property Management Group, LLC.

Commencing at a 1" iron pin found at the Northeast corner of Section 27;

Thence with the north line of Section 27, North 89 degrees 49 minutes 13 seconds West a distance of 1187.46 feet to a 5/8" iron pin previously set, and being the point of **Beginning** of the tract of land to be described;

Thence South 32 degrees 13 minutes 00 seconds East a distance of 694.93 feet to a 5/8" iron pin set;

Thence South 46 degrees 17 minutes 46 seconds West a distance of 595.84 feet to a 5/8" iron pin set;

Thence South 15 degrees 39 minutes 28 seconds West a distance of 344.10 feet to a MAG nail set on the north line of a 71.8252 acre tract (Danielle Rae Wolfe OR614-502) in the south lane of County Road 44 (Walnut-Dowler Road)(60'R/W), passing a 5/8" iron pin set at a distance of 310.08 feet;

Thence along the south lane of County Road 44 (Walnut-Dowler Road)(60'R/W), South 90 degrees 00 minutes 00 seconds West a distance of 428.74 feet to a MAG nail set on the north line of a 36.3739 acre tract (B&G Realty Group LLC OR579-117);

Thence North 00 degrees 00 minutes 00 seconds West a distance of 221.87 feet to a 5/8" iron pin set, passing a 5/8" iron pin set at a distance of 36.86 feet;

Thence North 61 degrees 44 minutes 08 seconds East a distance of 678.91 feet to a 5/8" iron pin set;

Thence North 28 degrees 04 minutes 46 seconds West a distance of 213.36 feet to a 5/8" iron pin set;

Thence South 79 degrees 51 minutes 54 seconds West a distance of 173.17 feet to a 1/2" iron pin with 3/4" plastic ID cap stamped MPB-6803 found at the Southeast corner of Fractional Lot 7;

Thence North 00 degrees 07 minutes 41 seconds East a distance of 630.60 feet to a 5/8" iron pin with 1-1/4" plastic ID cap stamped SEYMOUR & ASSOC. found at the Northeast corner of Fractional Lot 8;

Thence with the north line of Section 27, South 89 degrees 49 minutes 13 seconds East a distance of 253.39 feet to the point of beginning and containing 11.911 acres, more or less, subject to any public or private easements of record.

The above 11.911 acre survey was based upon information obtained from tax maps, deed descriptions, previous surveys, existing monumentation, and an existing public road. The reference bearing for this survey is the north line of Section 27 as South 89 degrees 49 minutes 13 seconds East. Bearings are based upon an assumed meridian and are to denote angles only.

All iron pins set or previously set by this survey are 5/8" by 30" and are capped by a 1-1/4" plastic identification cap stamped "SVE-8127".

The above described property was surveyed by S. Vince Evans, Ohio Registered Surveyor No. 8127, on October 2, 2023.

S. Vince Evans, P. S. 8127

Survey by: S. Vince Evans Surveying

S. Vince Evans, P. S. 8127 64103 Woodgeard Road Creola, Ohio 45622 Phone (740) 380-3884

FAX (740) 596-5831

RECEIVED

October 24, 2023 Hocking County

Auditor's Office

VINCE EVANS PS−8127

S,

APPROVED MATHEMATICALLY. ONAL Mocana County Engineer's Office

#### SURVEY DESCRIPTION OF A 5.076 ACRE TRACT

Situated in Marion Township, Hocking County, Ohio; being part of the Northeast quarter of the Northeast quarter of Section 27, Township 15N, Range 17W; Congress Lands East of the Scioto River; and being more particularly described as follows:

Being part of a 27.950 acre tract as described in Volume OR752, Page 336, to Snouffer Property Management Group, LLC.

Commencing at a 1" iron pin found at the Northeast corner of Section 27;

Thence with the north line of Section 27, North 89 degrees 49 minutes 13 seconds West a distance of 1187.46 feet to a 5/8" iron pin previously set;

Thence South 32 degrees 13 minutes 00 seconds East a distance of 694.93 feet to a 5/8" iron pin set, and being the point of **Beginning** of the tract of land to be described;

Thence South 32 degrees 13 minutes 00 seconds East a distance of 283.97 feet to a 5/8" iron pin previously set;

Thence South 34 degrees 47 minutes 49 seconds West a distance of 254.55 feet to a 5/8" iron pin previously set;

Thence South 72 degrees 13 minutes 58 seconds West a distance of 270.75 feet to a 5/8" iron pin previously set;

Thence South 07 degrees 34 minutes 59 seconds East a distance of 212.97 feet to a MAG nail set on the north line of a 71.8252 acre tract (Danielle Rae Wolfe OR614-502) in the north lane of County Road 44 (Walnut-Dowler Road)(60'R/W), passing a 5/8" iron pin previously set at a distance of 181.21 feet;

Thence along County Road 44 (Walnut-Dowler Road)(60'R/W), South 90 degrees 00 minutes 00 seconds West a distance of 300.00 feet to a MAG nail set in the south lane on the north line of a 71.8252 acre tract (Danielle Rae Wolfe OR614-502);

Thence North 15 degrees 39 minutes 28 seconds East a distance of 344.10 feet to a 5/8" iron pin set, passing a 5/8" iron pin set at a distance of 34.02 feet;

Thence North 46 degrees 17 minutes 46 seconds East a distance of 595.84 feet to the point of beginning and containing 5.076 acres, more or less, subject to any public or private easements of record.

The above 5.076 acre survey was based upon information obtained from tax maps, deed descriptions, previous surveys, existing monumentation, and an existing public road. The reference bearing for this survey is the north line of Section 27 as South 89 degrees 49 minutes 13 seconds East. Bearings are based upon an assumed meridian and are to denote angles only.

All iron pins set or previously set by this survey are 5/8" by 30" and are capped by a 1-1/4" plastic identification cap stamped "SVE-8127".

The above described property was surveyed by S. Vince Evans, Ohio Registered Surveyor No. 8127, on October 2, 2023.

S. Vince Evans, P. S. 8127

Survey by: S. Vince Evans Surveying

Els lus

S. Vince Evans, P. S. 8127 64103 Woodgeard Road

Creola, Ohio 45622 Phone (740) 380-3884 FAX (740) 596-5831 **RECEIVED**October 24, 2023
Hocking County
Auditor's Office

S.
VINCE
EVANS
PS-8127

APPROVED MATHEMATICALLY
Horing County Engineer's Office
Hypto Date: M. O D 23 Y. 2023