

Being a 65.00 acre tract of land that is now or formerly in the name of Chris Armentrout, as recorded in Official Record 68 at page 137 and Official Record 165 at page 254, Hocking County Recorder's Office, said tract being part of Fractional Lots 2 and 4 in Section 28, T15N, R17W, Marion Township, Hocking County, State of Ohio, and being more particularly described as follows:

Beginning at a point on the North line of Section 28, and the grantor's Northwest corner, from which an iron pin set on the Northwest corner of Section 28, T15N, R17W, bears South 89 degrees 57 minutes 29 seconds West a distance of 1,528.14 feet;

Thence along the North line of Section 28, and the grantor's North line, North 89 degrees 57 minutes 29 seconds East, passing through 2" X 5" Cut Stone with a chiseled "X" found at 702.14 feet, and passing through a point at 1,161.37 feet from which an iron pin with a plastic identification cap stamped "S.A. England #7452" found bears, North 00 degrees 02 minutes 31 seconds West a distance of 13.69 feet, going a total distance of 1,460.39 feet to a 5/8" X 30" iron pin with a plastic identification cap set on the Northeast corner of Fractional Lot 4 and the grantor's Northeast corner;

Thence leaving the North line of Section 28, and along the East line of Fractional Lot 4, and the grantor's East line, South 00 degrees 02 minutes 26 seconds East a distance of 1,990.79 feet to a stone found on the Southeast corner of Fractional Lot 4 and the grantor's Southeast corner from which a stone found on the Southeast corner of Fractional Lot 5 bears, North 89 degrees 57 minutes 23 seconds East a distance of 1,062.58 feet;

Thence along the South line of Fractional Lot 4, and the grantor's South line, South 89 degrees 57 minutes 23 seconds West a distance of 1,634.81 feet to a 5/8" X 30" iron pin with a plastic identification cap set on the Southwest corner of Fractional Lot 4;

Thence along the East line of Fractional Lot 2, and the grantor's East line, South 00 degrees 02 minutes 37 seconds East a distance of 528.00 feet to a 5/8" X 30" iron pin with a plastic identification cap set on the Southeast corner of Fractional Lot 2;

Thence along the South line of Fractional Lot 2, South 89 degrees 57 minutes 23 seconds West a distance of 142.06 feet to a 5/8" X 30" iron pin with a plastic identification cap set in the right-of-way of Township Road 44;

Thence leaving the South line of Fractional Lot 2, and along the grantor's West line, North 09 degrees 50 minutes 48 seconds East a distance of 535.96 feet to a 5/8" X 30" iron pin with a plastic identification cap set;

Thence continuing along the grantor's West line, North 36 degrees 58 minutes 56 seconds East a distance of 652.12 feet to an iron pin set;

Thence continuing along the grantor's West line, North 06 degrees 34 minutes 08 seconds West, passing through an iron pin set at 1,478.09 feet, going a total distance of 1,479.78 feet to the point of beginning containing 65.404 acres, more or less, (65.00 acres Deed) and subject to the right-of-way of Township Road 44 and Township Road 412 and all easements of record.

The above description was prepared from surveys conducted in March of 1978, June of 1981, April of 1998 and January of 2001, and more accurately describes the original survey, that was conducted in March of 1978, due to additional data that was retrieved in April of 1998 and January of 2001, thus correcting any inadequacies and inaccuracies of said original survey.

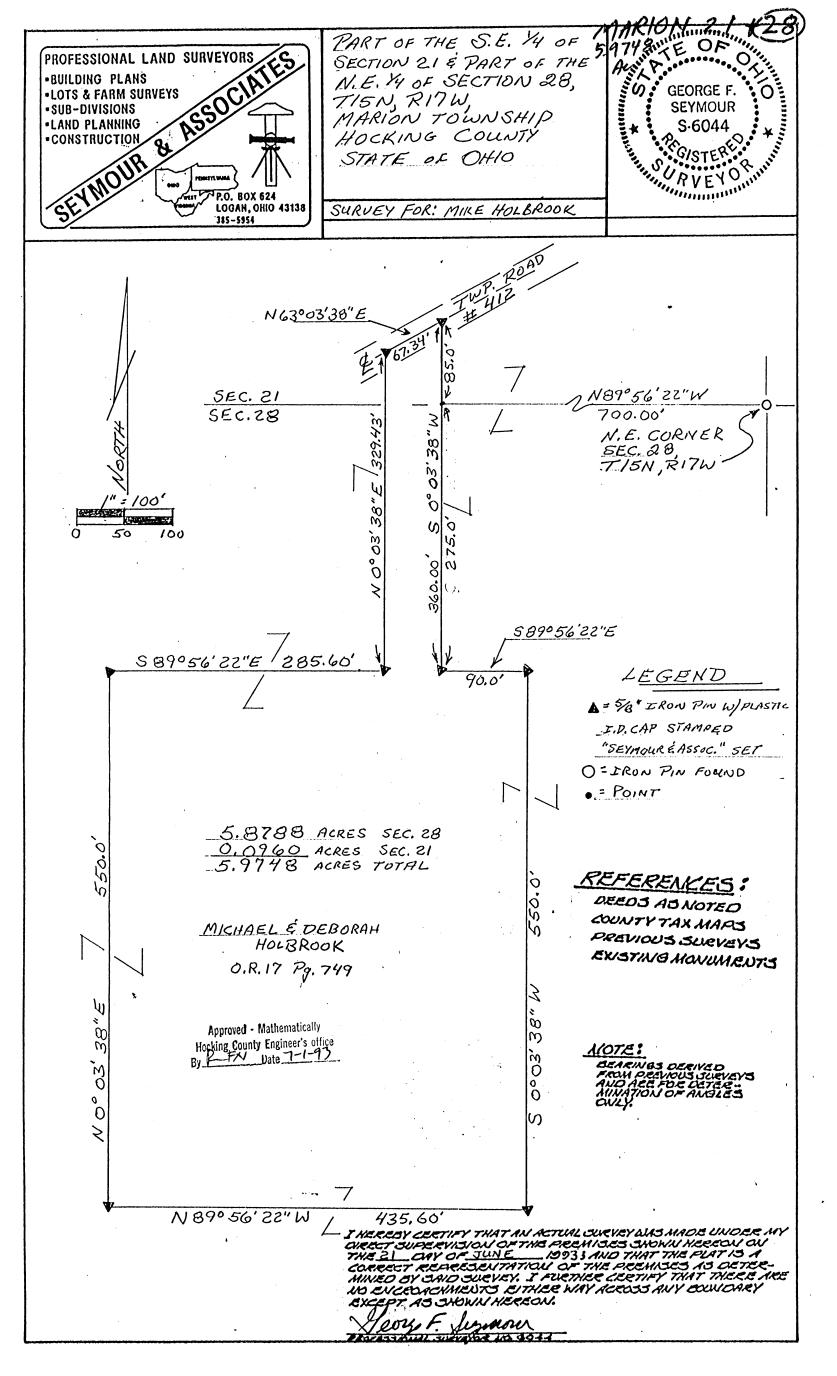
All 5/8" X 30" iron pins with plastic identification caps set in April of 1998 and January of 2001 are stamped "Seymour & Associates", the other monumentations set in March of 1978 are just iron pins.

The bearings used in the above described tract were based on monumentation found on the South line of Fractional Lot 5 and are for the determination of angles only.

The above described tract was surveyed by George F. Seymour, Ohio Professional Surveyor No. 6044, in March of 1978, June of 1981, April of 1998 and January of 2001.

wed - Mathematically Sking County Engineer's Office





Being a part of the tract of land that is now or formerly in the name of Michael and Deborah Holbrook as recorded in Official Record 17 at page 749, Hocking County Recorder's Office, said tract being part of the southeast quarter of Section 21 and part of the northeast quarter of Section 28, T15N, R17W, Marion Township, Hocking County, State of Ohio and being more particularly described as follows:

Beginning at a point on the north line of Section 28 from which an iron pin found on the northeast corner of said section bears, South 89 degrees 56 minutes 22 seconds East a distance of 700.00 feet;

Thence leaving said north line, South 00 degrees 03 minutes 38 seconds West a distance of 275.00 feet to a 5/8" iron pin with a plastic identification cap set;

Thence South 89 degrees 56 minutes 22 seconds East a distance of 90.00 feet to a 5/8" iron pin with a plastic identification cap set;

Thence South 00 degrees 03 minutes 38 seconds West a distance of 550.00 feet to a 5/8" iron pin with a plastic identification cap set;

Thence North 89 degrees 56 minutes 22 seconds West a distance of 435.60 feet to a 5/8" iron pin with a plastic identification cap set;

Thence North 00 degrees 03 minutes 38 seconds East a distance of 550.00 feet to a 5/8" iron pin with a plastic identification cap set;

Thence South 89 degrees 56 minutes 22 seconds East a distance of 285.60 feet to a 5/8" iron pin with a plastic identification cap set;

Thence North 00 degrees 03 minutes 38 seconds East a distance of 329.43 feet to a 5/8" iron pin with a plastic identification cap set in the center of Township Road No. 412;

Thence along the center of said road, North 63 degrees 03 minutes 38 seconds East a distance of 67.34 feet to a 5/8" iron pin with a plastic identification cap set;

Thence leaving the center of Township Road No. 412, South 00 degrees 03 minutes 38 seconds West a distance of 85.00 feet to the place of beginning, containing 5.8788 acres in Section 28 and 0.0960 acre in Section 21, for a total of 5.9748 acres, more or less, and subject to the right of way of Township Road No. 412 and all easements of record.

All 5/8" iron pins with plastic identification caps set are stamped "Seymour & Associates".

The bearings used in the above described tract were derived from a previous survey and are for the determination of angles only.

The above described tract was surveyed by George F. Seymour, Ohio Professional Surveyor No. 6044, June 21, 1993.

Approved • Mathematically
Hocking County Engineer's office
By Date 1



DPH SURVEYING

P.O. Box 429 Thornville, Ohio 4307

FAX NO .: 614-246- 9201

OHIO PHONE: 1-800-648-8151

MARION

23.2634AL.

PROPERTY LOCATION

RAILROAD SPIKE FOUND RAILROAD SPIKE SET COURSE NO. (SEE TABLE)

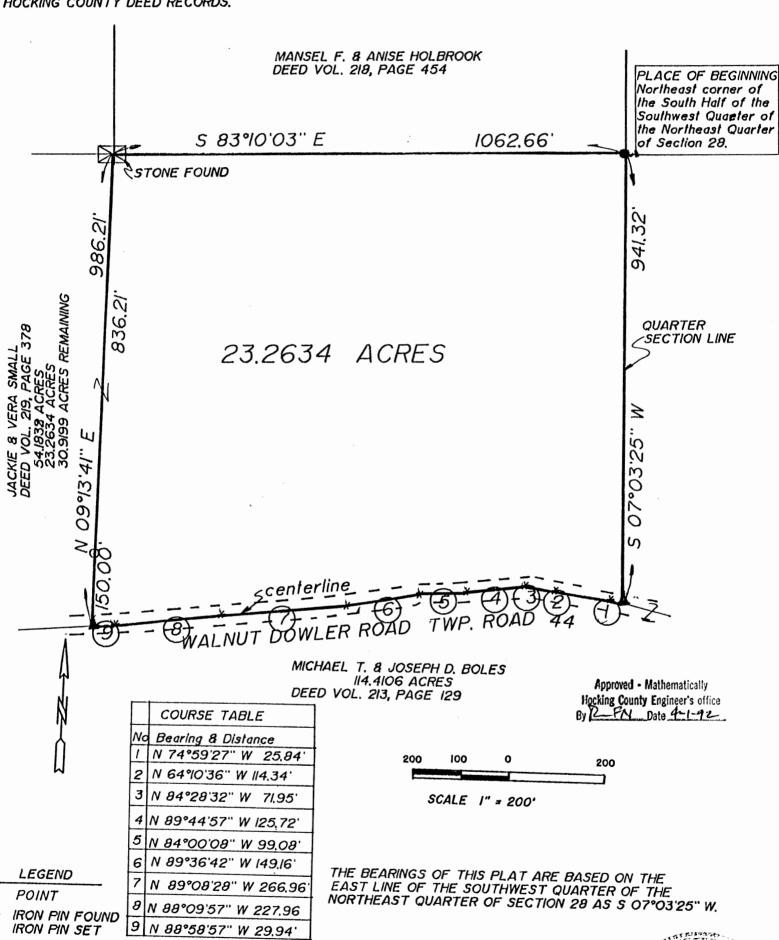
ALL IRON PINS SET ARE 5/8"O.D. REINFORCING BARS WITH YELLOW CAPS LABELED "DENNIS P. HAGAN #6917".

①

SITUATED IN THE STATE OF OHIO, COUNTY OF HOCKING, TOWNSHIP OF MARION, AND BEING A PART OF THE EAST HALF OF SECTION 28, TOWNSHIP ISN, RANGE ITW.

BEING A SURVEY OF A PART OF A 54,1833 ACRE PARCEL CONVEYED TO JACKIE & VERA SMALL, AS RECORDED IN DEED VOLUME 219, PAGE 378, IN THE HOCKING COUNTY DEED RECORDS. PREPARED FOR

HAROLD MOWERY 56 JUNIPER RD. WESTERVILLE, OHIO



OF THE PREMISES AND THAT A SURVEY WAS MADE OF THE PREMISES AND THAT THIS PLAT IS CORRECT TO THE BEST OF MY KNOWLEDGE.

DENNIS P. HAGAN, DE P.S. OHIO REGISTERED SURVEYOR #6917



DPH SURVEYING

P.O. Box 429 Thornville, Ohio 43076

OHIO PHONE: 1-800-648-8151

FAX NO.: 614- 246-9201

LEGAL DESCRIPTION 23.2634 ACRES

SITUATED IN THE STATE OF OHIO, COUNTY OF HOCKING, TOWNSHIP OF MARION, AND BEING A PART OF THE EAST HALF OF SECTION 28, TOWNSHIP 15N, RANGE 17W, AND BEING MORE PARTICULARLY DESCRIBED AS FOLLOWS:

BEING A SURVEY OF A PART OF A 54.1833 ACRE PARCEL CONVEYED TO JACKIE AND VERA SMALL, AS RECORDED IN DEED VOLUME 219, PAGE 378, IN THE HOCKING COUNTY DEED VOLUMES, AND FURTHER DESCRIBED AS FOLLOWS:

COMMENCING AT AN IRON PIN FOUND MARKING THE NORTHEAST CORNER OF THE SOUTH HALF OF THE SOUTHWEST QUARTER OF THE NORTHEAST QUARTER OF SECTION 28, BEING THE NORTHEAST CORNER OF SAID 54.1833 ACRE PARCEL OF WHICH THIS DESCRIPTION IS A PART AND THE SOUTHEAST CORNER OF A PARCEL CONVEYED TO MANSEL F. AND ANISE HOLBROOK, AS RECORDED IN DEED VOLUME 218, PAGE 454, BEING ON THE WEST LINE OF A 114.4106 ACRE PARCEL CONVEYED TO MICHAEL T. AND JOSEPH D. BOLES, AS RECORDED IN DEED VOLUME 213, PAGE 129, AND BEING THE NORTHEAST CORNER AND PRINCIPLE PLACE OF BEGINNING OF THE TRACT HEREIN TO BE DESCRIBED;

THENCE, S 07°03'25" W 941.32 FEET WITH THE EAST LINE OF SAID 54.1833 ACRE PARCEL CONVEYED TO SMALL, THE SAME BEING THE EAST LINE OF THE SOUTHWEST QUARTER OF THE NORTHEAST QUARTER OF SECTION 28 AND THE WESTERLY LINE OF SAID PARCEL CONVEYED TO BOLES, TO A RAILROAD SPIKE SET IN THE CENTERLINE OF WALNUT DOWLER ROAD (TOWN-SHIP ROAD NO. 44) MARKING THE SOUTHEAST CORNER OF SAID 54.1833 ACRE PARCEL, AND BEING THE SOUTHEAST CORNER OF THE TRACT HEREIN DESCRIBED;

THENCE WITH THE CENTERLINE OF TOWNSHIP ROAD NO. 44, THE SAME BEING THE SOUTH LINE OF SAID 54.1833 ACRE PARCEL CONVEYED TO SMALL WHICH THIS DESCRIPTION IS A PART AND THE NORTHERLY LINE OF SAID 114.4106 ACRE PARCEL CONVEYED TO BOLES, THE FOLLOWING NINE (9) COURSES AND DISTANCES:

- 1) N 74°59'27" W 25.84 FEET TO A POINT;
- 2) N 64°10'36" W 114.34 FEET TO A POINT;
- 3) N 84°28'32" W 71.95 FEET TO A POINT;
- 4) N 89°44'57" W 125.72 FEET TO A POINT;
- 5) N 84°00'08" W 99.08 FEET TO A POINT;
- 6) N 89°36'42" W 149.16 FEET TO A POINT;
- 7) N 89°08'28" W 266.96 FEET TO A POINT;
- 8) N 88°09'57" W 227.96 FEET TO A POINT;

9) N 88°58'57" W 29.94 FEET TO A RAILROAD SPIKE SET, AND BEING THE SOUTHWEST CORNER OF THE TRACT HEREIN DESCRIBED;

THENCE, N 09°13'41" E 986.21 FEET LEAVING SAID CENTERLINE WITH A LINE ACROSS SAID 54.1833 ACRE PARCEL CONVEYED TO SMALL, TO A STONE FOUND ON THE NORTH LINE OF THE SOUTH HALF OF THE SOUTHWEST QUARTER OF THE NORTHEAST QUARTER OF SECTION 28, BEING ON THE NORTH LINE OF SAID 54.1833 ACRE PARCEL AND THE SOUTHWEST CORNER OF SAID PARCEL CONVEYED TO HOLBROOK, BEING THE NORTHWEST CORNER OF THE TRACT HEREIN DESCRIBED, AND PASSING OVER AN IRON PIN SET AT 150.00 FEET;

THENCE, S 83°10'03" E 1062.66 FEET WITH SAID QUARTER SECTION LINE, THE SAME BEING THE SOUTH LINE OF SAID PARCEL CONVEYED TO HOLBROOK AND THE NORTH LINE OF SAID 54.1833 ACRE PARCEL OF WHICH THIS DESCRIPTION IS A PART, TO THE PLACE OF BEGINNING, AND CONTAINING 23.2634 ACRES, MORE OR LESS, AND IS SUBJECT TO ALL LEGAL EASEMENTS AND RIGHT OF WAYS OF RECORD.

THE BEARINGS OF THE ABOVE DESCRIPTION ARE BASED ON THE EAST LINE OF THE THE SOUTHWEST QUARTER OF THE NORTHEAST QUARTER OF SECTION $28~As~s~07^{\circ}03'25"~W.$

ALL IRON PINS SET ARE 5/8"O.D. REINFORCING BARS WITH YELLOW CAPS LABELED "DENNIS P. HAGAN #6917".

THE ABOVE DESCRIPTION WAS BASED ON AN ACTUAL FIELD SURVEY BY D.P.H. SURVEYING, INC., UNDER THE SUPERVISION OF DENNIS P. HAGAN, OHIO REGISTERED SURVEYOR #6917, ON FEBRUARY 14, 1992.

מיזייאם

DENNIS P. HAGAN, P.R., P.S. OHIO REGISTERED SURVEYOR #6917

Approved - Mathematically
Hocking County Engineer's office
By REAL Date 41-92

GEORGE F. SEYMOUR & ASSOCIATES Phone: 614/385-4349 Engineering, Surveying & Mapping Service P. O. Box 26 Logan, Ohio 43138 S.W. CORNER OF TOY REAM & CHAIS ARMENTROUT VOL. 162 Fg 32 EAST 412.50' 1634.82 SET PIN STENE FOUND ON THE S.E. CORNER OF FRACTIONAL LOT 4-" ZRON PIN SET 1"=100' 5.000 ACRES SELLING TO JOHN VANDERBILT S.E.CORNER OF FRACTIMAL LOT 2 THE THON PIN BEGIN EAST 142.06" FRACTIONAL LOT ! WEST 412.50 N. W. CORNER. OF 56" SROW FIN SET-FRACTIONAL LOT ! H.E. KITZ. MILLER PART OF FRACTIONAL LOT 2 SITUATE IN SECTION 28, TIEN, RITH, MARION TOWNSHIP, HOCKING COUNTY, STATE OF OHIO

I HEREBY CERTIFY THAT AN ACTUAL SURVEY WAS MADE HADER MY SUPERVISION OF THE PREMISES SHOWN HEREON ON THE 22 " DOAY OF MARCH 1978; AND THAT THE PLATIGAT CORRECT REPRESENTATION OF THE PREMISES AS DETERMINED BY FAID SURVEY

P. O. Box 26

GEORGE F. SEYMOUR & ASSOCIATES Engineering, Surveying & Mapping Service Logan, Ohio 43138

Phone: 614/385-4349

Description of Survey for John Vanderbilt

Being a part of Fractional Lot 2 situate in Section 28, T15N, R17N, Marion Township, Hocking County, State of Ohio, and more particularly described as follows:

Beginning at a 5/8" iron pin set on the south line of Fractional Lot 2 situate in Section 29, T15N, F17W, from which a 5/8" iron pin on the southeast corner of said fractional lot bears East a distance of 142.06 feet;

Thence with the south line of Fractional Lot 2, West a distance of 412.50 feet to a 5/8" iron pin, from which a 5/8" iron pin on the northwest corner of Fractional Lot 1 bears West a distance of 105.44 feet;

Thence leaving the south line of Fractional Lot 2, North 9° 53' 28" East a distance of 535.96 feet to a 5/8" iron pin;

Thence East a distance of 412.50 feet to a 5/8" iron pin from which a 5/8" iron pin on the southwest corner of Fractional Lot 4 bears East a distance of 50.00 feet;

Thence South 9° 53' 28" West a distance of 535.96 feet to the place of beginning, containing 5.000 acres, more or less.

The above described tract was surveyed by George F. Seymour, Ohio Registered Surveyor No. 6044, March 22, 1978.

APPROVED
HOCKING COUNTY ENGINEER'S OFFICE
DATE 2727

Consulting Engineers & Surveyors 615 WALHONDING AVE. PHONE WILLIAM R. SHAW, P.E. 614 - 385-4349 LOGAN, OHIO 43138 GEORGE F. SEYMOUR, P.S. SEC. 29 SECTION LINE PART OF FRACTIONAL LOT 2 TISN, RITH SITUATE IN SECTION 28, TISN, RITW, MARION TOWNSHIP, HOCKING COUNTY, STATE OF OHIO "X" cur IN ROCK NORTH 1"= 100" O = 3" FRON PIN 1 : WOOD HUB H. E. KITZMILLER 406.154 Pg. 210 CHRIS ARMENTROUT VOL 162 Pg. 32 I hereby certify that an actual survey was made under my supervision of the premises shown hereon on the 1974 day of representation of the premises as determined by said survey. I further certify that there are no encroachments either way across any boundary line except as shown hereon, Approved - Mathematically ching Cornty Engineer's Office Date 6-23-80

Consulting Engineers & Surveyors

WILLIAM R. SHAW, P.E. GEORGE F. SEYMOUR, P.S. PHONE 614 - 385-4349 615 WALHONDING AVE. LOGAN, OHIO 43138

Description of Survey for H.E. Kitzmiller

Being a part of Fractional Lot 2 situate in Section 28, T15N, R17W, Marion Township, Hocking County, State of Ohio, and more particularly described as follows:

Beginning at a point in the center of Township Road 44 on the west line of Section 28, T15N, R17W, from which the northwest corner of said section bears North a distance of 2279.63 feet;

Thence leaving said west line and with the center of Township Road 44 the following five courses:

- (1)North 72° 31' 06" East a distance of 233.21 feet to a wood stake,
- (2) South 53° 24' 14" East a distance of 224.39 feet to a wood stake,
- (3) South 65° 19' 54" East a distance of 231.38 feet to a nail,
- (4)North 86° 43' 56" East a distance of 126.62 feet to a wood stake, and
- (5) South 87° 17° 54" East a distance of 75.17 feet to a nail set on the west line of a 5.00 acre tract as recorded in Deed Book 167 at page 64;

Thence leaving the center of said road and with the west line of said 5.00 acre tract, South 9° 53' 28" West a distance of 38.00 feet to a 5/8" iron pin found on the southwest corner of said 5.00 acre tract;

Thence with the north line of Fractional Lot 1, West a distance of 105.44 feet to a 5/8" iron pin found on the north west corner of said Fractional Lot 1;

Thence with the north line of Fractional Lot 3 the following three courses:

(continued)

Consulting Engineers & Surveyors

WILLIAM R. SHAW, P.E. GEORGE F. SEYMOUR, P.S. PHONE 614 - 385-4349 615 WALHONDING AVE. LOGAN, OHIO 43138

Description of Survey for H.E. Kitzmiller (continued)

- (1)North 80° West a distance of 132.00 feet to a 5/8" iron pin,
- (2)North 61° 32° 38" West a distance of 446.86 feet to an "X" cut in the rock, and
- (3)North 87° 30° West a distance of 171.11 feet to the place of beginning, containing 1.322 acres, more or less, subject to the right of way of Township Road 44.

The above described tract was surveyed by George F. Seymour, Ohio Registered Surveyor No. 6044, June 19, 1980.

Approved - Mathematically

Hoching County Engineer's Office

THIS PAGE LEFT BLANK

INTENTIONALLY

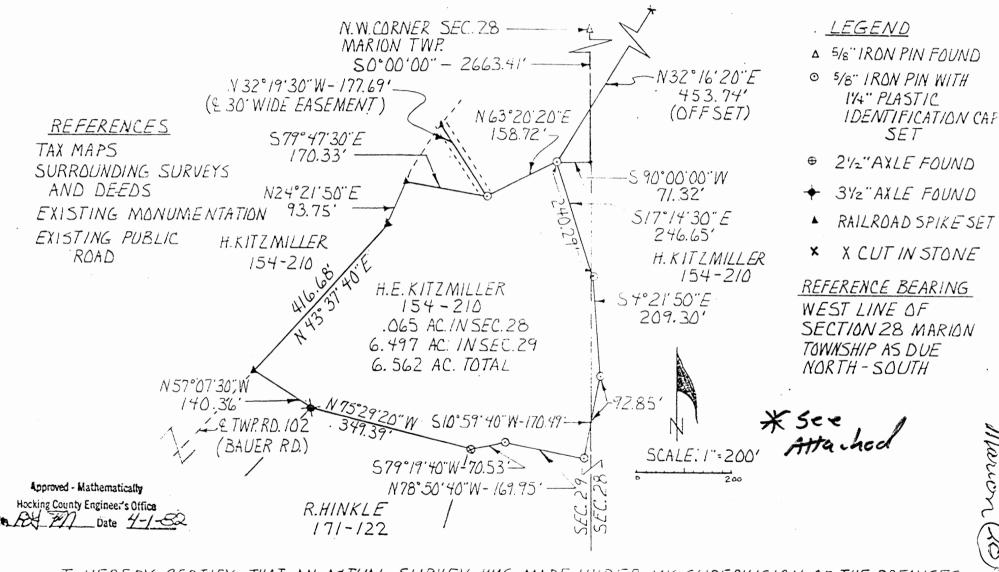
THIS PAGE LEFT BLANK

INTENTIONALLY

SURVEY FOR H.E. KITZMILLER

MARCH 30, 1982

BEING PART OF THE EAST HALF OF THE SOUTHEAST QUARTER OF SECTION 29 AND PART OF THE NORTH HALF OF THE NORTH WEST QUARTER OF THE SOUTHWEST QUARTER OF SECTION 28, TOWNSHIP IS, RANGE IT; TOWNSHIP OF MARION, COUNTY OF HOLKING, STATE OF OHIO.



I HEREBY CERTIFY THAT AN ACTUAL SURVEY WAS MADE UNDER MY SUPERVISION OF THE PREMISES & SHOWN HEREON ON THE 29th DAY OF MARCH 1982 AND THAT THE PLAT IS A CORRECT REPRESENTA- & TION OF THE PREMISES AS DESCRIBED BY SAID SURVEY.

REGISTERED SURVEYOR NO. 6344

EARTH WORKS

119 W. Main St. Logan, Ohio 385-4260 March 30, 1982

SURVEY DESCRIPTION OF A 6.562 ACRE TRACT FOR H. E. KITZMILLER

Situated in the Township of Marion, County of Hocking, and State of Ohio; being part of the East half of the Southeast Quarter of Section 29 and part of the North Half of the Northwest Quarter of the Southwest Quarter of Section 28, all of Township 15. Range 17; and being more particularly described as follows:

Commencing for reference at a 5/8" iron pin found at the Northwest corner of said Section 28; thence along the West line of said Section 28 South 0000'00" 2663.41 feet to a point; thence leaving said West line of said Section 28 and going into said Section 29 South 90°00'00" West 71.32 feet to a 5/8" iron pin set and the point of Beginning for this survey from which an X cut in stone bears North 32016'20" East at 453.74 feet; thence South 17014'30" East 246.65 feet to a 5/8" iron pin set and passing into Said Section 28 at 240.29 feet; thence South 4021'50" East 209.30 feet to a 5/8" iron pin set; thence South 10°59'40" West 170.49 feet to a 5/8" iron pin set and passing back into said Section 29 at 92.85 feet; thence North 78°50'40" West 169.95 feet to a 5/8" iron pin set; thence South 79°19'40" West 70.53 feet to a 22" axle found; thence along the Northeast line of the Roscoe and Gisela Hinkle property, deed reference Volume 171, Page 122, Hocking County Recorder's Office, North 75°29'20" West 349.39 feet to a 32" axle found; thence leaving said Hinkle property North 57007'30" West 140.36 feet to a railroad spike set in the center of Township Road 102, Bauer Road; thence continuing along the center of said Township Road 102 the following two bearings and distances: North 43°37'40" East 416.68 feet to a railroad spike set; thence North 24°21'50" East 93.75 feet to a railroad spike set; thence leaving said Township Road 102 South 79047'30" East 170.33 feet to a 5/8" iron pin set; thence North 63°20'20" East 158.72 feet to the point of beginning, containing .065 acres more or less in Section 28 and 6.497 acres more or less in Section 29, making a total of 6.562 acres more or less subject of the public easement of Township Road 102, Bauer Rd.

The above described 6.562 acre survey description is intended to describe a portion of the acreage remaining from the various parcels and tracts belonging to H. E. Kitzmiller, deed reference Volume 154, Page 210, Hocking County Recorder's Office. This survey was based upon information obtained from tax maps, surrounding

surveys and deeds, existing monumentation, and an existing public road. The reference bearing for this survey is one set by a previous survey making the West line of Section 28, Marion Township as due North-South. All iron pins set by this survey are capped by a 1½" plastic identification cap. The above described property was surveyed by Larry P. Gerstner, Ohio Registered Surveyor No. 6344, on March 29, 1982.

Approved - Mathematically
Hocking County Engineer's Office

PH PM Date 4-1-8-2

Registered Surveyor No. 6344

EARTH WORKS

119 W. Main St. Logan, Ohio 385-4260 March 30, 1982

DESCRIPTION OF 177.69 FOOT LONG 30 FOOT WIDE EASEMENT OF INGRESS AND EGRESS FOR H. E. KITZMILLER

Situtated in the Township of Marion, County of Hocking, and State of Ohio; being part of the East Half of the Southeast Quarter of Section 29 Township 15, Range 17; being a centerline description for a 177.69 foot long, and 30 foot wide easement of ingress and egress; and being more particularly described as follows:

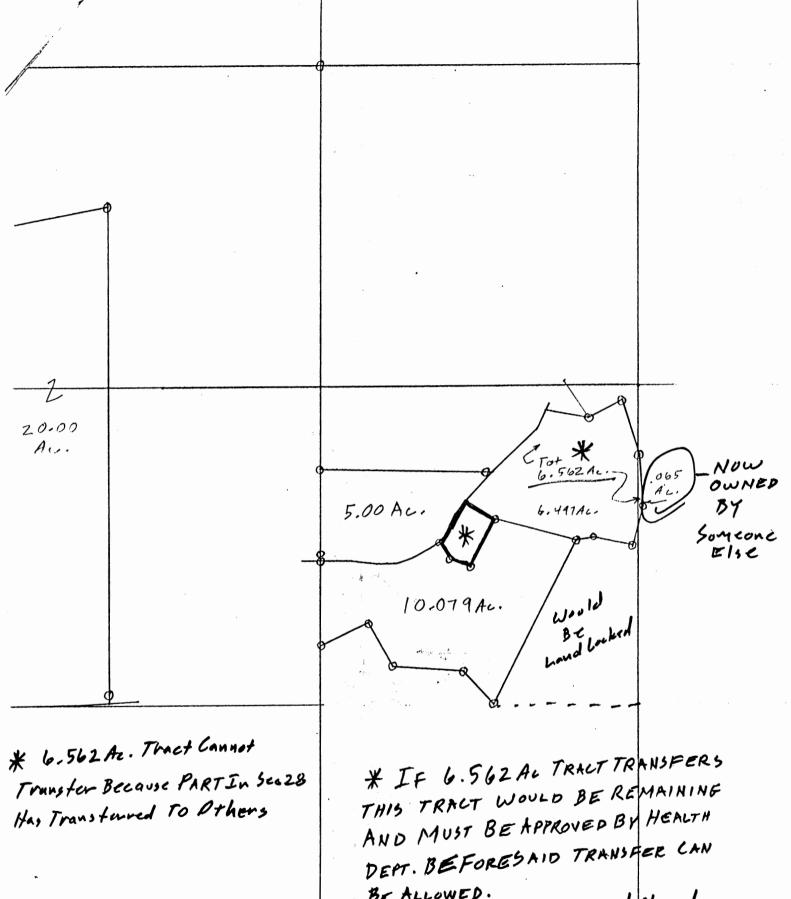
Commencing for reference at a 5/8" iron pin found at the Northwest corner of Section 28 Marion Township; thence along the West line of said Section 28 South 0°00'00" 2663.41 feet to a point; thence leaving said West line of said Section 28 and going into said Section 29 South 90°00'00" West 71.32 feet to a 5/8" iron pin set from which an X cut in stone bears North 32°16'20" East at 453.74 feet; thence South 63°20'20" West 158.72 feet to a 5/8" iron pin set and the point of Beginning for this easement; thence along a private drive and over a private bridge North 32°19'30" West 177.69 feet to a railroad spike set in the center of Township Road 102, Bauer Road and the end of the centerline description of a 177.69 foot long, 30 foot wide easement.

The above described 177.69 foot long, 30 foot wide easement is over a portion of the acreage remaining from the various parcels and tracts belonging to H.E. Kitzmiller, deed reference Volume 15h, Page 210, Hocking County Recorder's Office. This easement description was based upon information obtained from tax maps, surrounding surveys and deeds, existing monumentation, and an existing public road. The reference bearing for this easement is one set by previous surveys making the West line of Section 28, Marion Township as due North-South. All iron pins set by this easement are capped by a $1\frac{1}{4}$ " plastic identification cap. The above described easement was surveyed by Larry P. Gerstner, Ohio Registered Surveyor No. 63hh, on March 29, 1982.

Approved - Mathematically

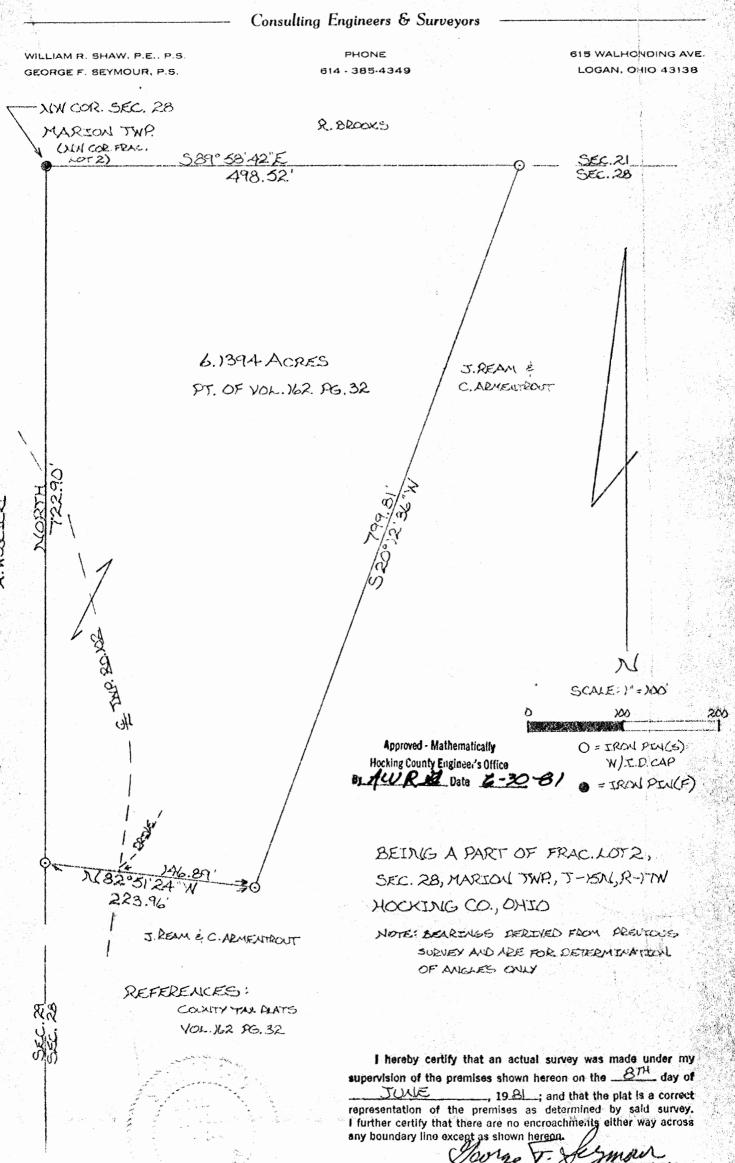
Hocking County Engineer's Office

egistered Surveyor No. 6



BE ALLOWED.

* 6.562 Ac. Tract would Heed Planning Comm. Approval Because 0+ The Number of splits AND IT WOULD Land Lock A Trad.



Consulting Engineers & Surveyors

WILLIAM R. SHAW, P.E., P.S. GEORGE F. SEYMOUR, P.S.

PHONE 614 - 385-4349 615 WALHONDING AVE. LOGAN, OHIO 43138

Description of Survey for Chris Armentrout

Being a part of a 143 acre tract as transferred to Joy Ream and Chris Armentrout as recorded in Deed Book 162 at page 32, Hocking County Recorder's Office, said tract being situate in Fractional Lot 2, Section 28, T15N, R17W, Marion Township, Hocking County, State of Ohio, and more particularly described as follows:

Beginning at an iron pin found on the northwest corner of Section 28, T15N, R17W;

Thence with the north line of Section 28, South 89° 58' 42" East a distance of 498.52 feet to a 5/8" iron pin with a 2" aluminum identification cap set;

Thence leaving the north line of said section, South 20° 12° 36" West a distance of 799.81 feet to a 5/8" iron pin with a 2" aluminum identification cap set;

Thence North 82° 51' 24" West a distance of 223.96 feet to a 5/8" iron pin with a 2" aluminum identification cap set on the west line of Section 28:

Thence with the west line of said section, North a distance of 722.90 feet to the place of beginning, containing 6.1394 acres, more or less, subject to the right of way of Township Road 102.

The bearings used in the above described tract were taken from a previous survey and are for the determination of angles only.

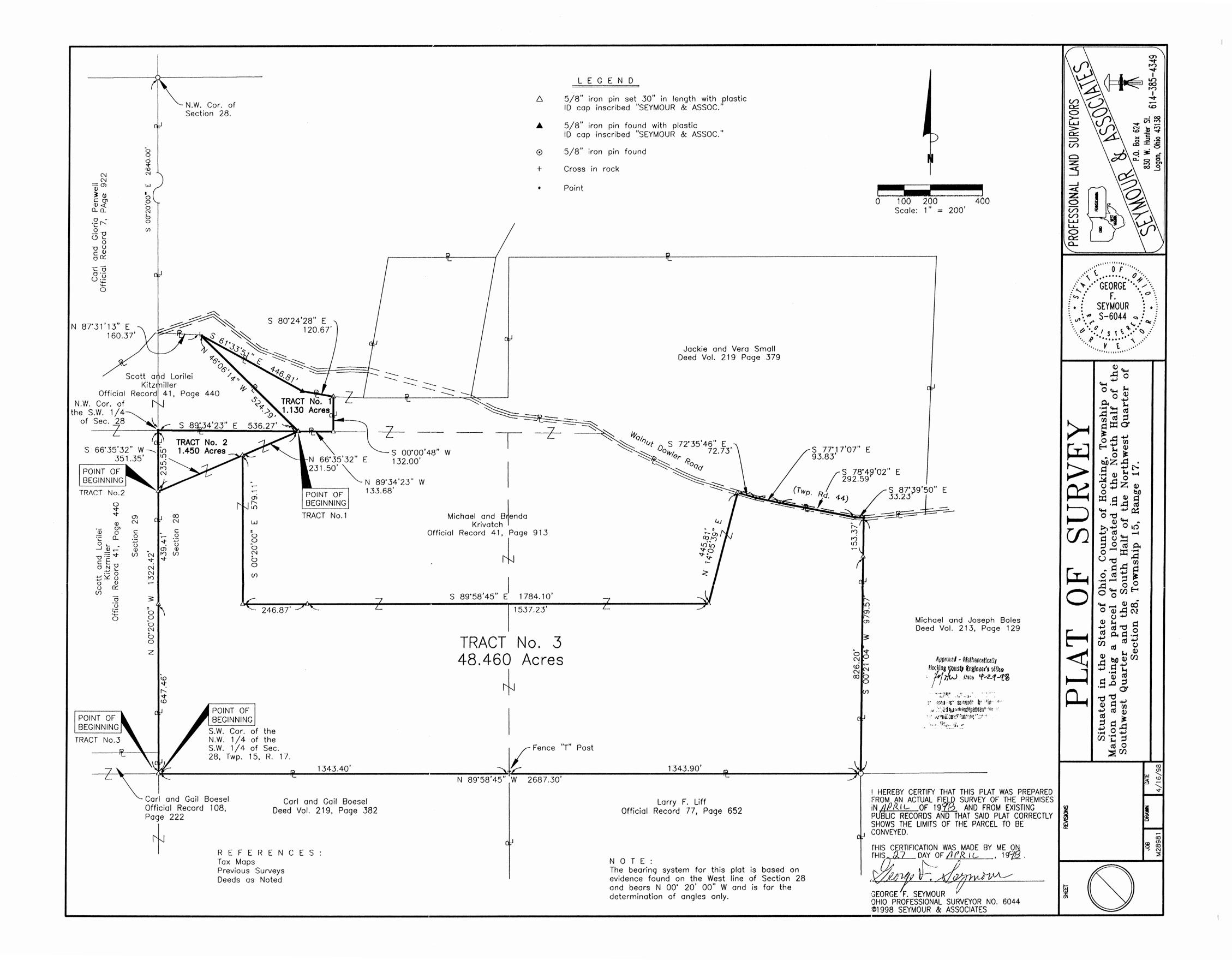
George Segmen

The above described tract was surveyed by George F. Seymour, Ohio Registered Surveyor No. 6044, June 8, 1981.

Approved - Mathematically

Hocking County Engineer's Office

AW RSD Date 6-30-81



Being a part of the tract of land that is now or formerly in the name of Michael and Brenda Krivatch as recorded in Official Record 41 at page 913, Hocking County Recorder's Office, said tract being part of the north half of the southwest quarter of Section 28, T15N, R17W, Marion Township, Hocking County, State of Ohio, and being more particularly described as follows:

Beginning at a 5/8" X 30" iron pin with a plastic identification cap set on the southwest corner of the northwest quarter of the southwest quarter of Section 28 and the grantor's southwest corner;

Thence along the west line of Section 28 and the grantor's west line, North 00 degrees 20 minutes 00 seconds West, passing through a 5/8" X 30" iron pin with a plastic identification cap set at 647.46 feet, going a total distance of 1086.87 feet to a 5/8" X 30" iron pin with a plastic identification cap set, said iron pin being referenced by a 5/8" iron pin found on the northwest corner of Section 28 which bears North 00 degrees 20 minutes 00 seconds West a distance of 2875.55 feet;

Thence leaving the west line of Section 28 and with a new line through the grantor's land the following four courses:

- 1. North 66 degrees 35 minutes 32 seconds East a distance of 351.35 feet to a 5/8" X 30" iron pin with a plastic identification cap set;
- 2. South 00 degrees 20 minutes 00 seconds East a distance of 579.11 feet to a 5/8" X 30" iron pin with a plastic identification cap set;
- 3. South 89 degrees 58 minutes 45 seconds East, passing through a 5/8" X 30" iron pin with a plastic identification cap set at 246.87 feet, going a total distance of 1784.10 feet to a 5/8" X 30" iron pin with a plastic identification cap set, and;
- 4. North 14 degrees 05 minutes 39 seconds East a distance of 445.81 feet to a 5/8" X 30" iron pin with a plastic identification cap set in the center of Township Road 44 and a grantor's line;

Thence along the center of said road and a grantor's line the following four courses:

- 1. South 72 degrees 35 minutes 46 seconds East a distance of 72.73 feet to a point;
- 2. South 77 degrees 17 minutes 07 seconds East a distance of 93.83 feet to a point;
- 3. South 78 degrees 49 minutes 02 seconds East a distance of 292.59 feet to a point, and;
- 4. South 87 degrees 39 minutes 50 seconds East a distance of 33.23 feet to a point being a grantor's corner;

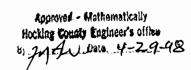
Thence leaving the center of said road and along the grantor's easterly line, South 00 degrees 21 minutes 04 seconds West, passing through a 5/8" X 30" iron pin with a plastic identification cap set at 153.37 feet, going a total distance of 979.57 feet to a 5/8" iron pin found on the grantor's southeasterly corner;


Thence along the grantor's south line, North 89 degrees 58 minutes 45 seconds West, passing through a Fence "T" Post found at 1343.90 feet, going a total distance of 2687.30 feet to the point of beginning, containing 48.460 acres, more or less, and subject to the right-of-way of Township Road 44 and all easements of record.

All 5/8" X 30" iron pins with plastic identification caps set are stamped "Seymour & Associates".

The bearings used in the above described tract were based on the west line of Section 28 as bearing North 00 degrees 20 minutes 00 seconds West and are for the determination of angles only.

The above described tract was surveyed by George F. Seymour, Ohio Professional Surveyor No. 6044, in April of 1998.







Being a part of the tract of land that is now or formerly in the name of Michael and Brenda Krivatch as recorded in Official Record 41 at page 913, Hocking County Recorder's Office, said tract being part of the north half of the southwest quarter of Section 28, T15N, R17W, Marion Township, Hocking County, State of Ohio, and being more particularly described as follows:

Beginning at a 5/8" X 30" iron pin with a plastic identification cap set on the grantor's west line and the west line Section 28 from which a 5/8" X 30" iron pin with a plastic identification cap set on the southwest corner of the northwest quarter of the southwest quarter of said section bears South 00 degrees 20 minutes 00 seconds East a distance of 1086.87 feet;

Thence along the west line of Section 28 and the grantor's west line, North 00 degrees 20 minutes 00 seconds West a distance of 235.55 feet to a point being the northwest corner of the southwest quarter and the grantor's northwesterly corner, said point being referenced by a 5/8" iron pin found on the northwest corner of Section 28 which bears North 00 degrees 20 minutes 00 seconds West a distance of 2640.00 feet;

Thence leaving the west line of Section 28 and along the grantor's line, South 89 degrees 34 minutes 23 seconds East a distance of 536.27 feet to a 5/8" X 30" iron pin with a plastic identification cap set;


Thence leaving the grantor's line and with a new line through the grantor's land, South 66 degrees 35 minutes 32 seconds West, passing through a 5/8" X 30" iron pin with a plastic identification cap set at 231.50 feet, going a total distance of 582.85 feet to the point of beginning, containing 1.450 acres, more or less, and subject to all easements of record.

All 5/8" X 30" iron pins with plastic identification caps set are stamped "Seymour & Associates".

The bearings used in the above described tract were based on the west line of Section 28 as bearing North 00 degrees 20 minutes 00 seconds West and are for the determination of angles only.

The above described tract was surveyed by George F. Seymour, Ohio Professional Surveyor No. 6044, in April of 1998.

Approved - Mathematically flocking County Engineer's office of Jacobs 4-29-98





Being a part of the tract of land that is now or formerly in the name of Scott & Lorilei Kitzmiller as recorded in Official Record 41 at page 440, Hocking County Recorder's Office, said tract being part of the south half of the northwest quarter of Section 28, T15N, R17W, Marion Township, Hocking County, State of Ohio, and being more particularly described as follows:

Beginning, for reference, at a 5/8" X 30" iron pin with a plastic identification cap set on the southwest corner of the northwest quarter of the southwest quarter of Section 28;

Thence along the west line of Section 28, North 00 degrees 20 minutes 00 seconds West, passing through 5/8" X 30" iron pins with plastic identification caps set at 647.46 feet and 1086.87 feet, going a total distance of 1322.42 feet to a point being the northwest corner of the southwest quarter and being referenced by a 5/8" iron pin found on the northwest corner of Section 28 which bears North 00 degrees 20 minutes 00 seconds West a distance of 2640.00 feet;

Thence leaving the west line of Section 28, South 89 degrees 34 minutes 23 seconds East a distance of 536.27 feet to a 5/8" X 30" iron pin with a plastic identification cap set on the grantor's line and the principal place of beginning for the tract herein described;

Thence leaving the grantor's line and with a new line through the grantor's land, North 46 degrees 06 minutes 14 seconds West a distance of 524.79 feet to an X cut in a rock found on a grantor's line;

Thence along the grantor's line the following four courses:


- 1. South 61 degrees 33 minutes 51 seconds East a distance of 446.81 feet to a 5/8" X 30" iron pin with a plastic identification cap found;
- 2. South 80 degrees 24 minutes 28 seconds East a distance of 120.67 feet to a 5/8" X 30" iron pin with a plastic identification cap set;
- 3. South 00 degrees 00 minutes 48 seconds West a distance of 132.00 feet to a 5/8" X 30" iron pin with a plastic identification cap set, and;
- 4. North 89 degrees 34 minutes 23 seconds West a distance of 133.68 feet to the principal point of beginning, containing 1.130 acres, more or less, and subject to all easements of record.

All 5/8" X 30" iron pins with plastic identification caps set and found are stamped "Seymour & Associates".

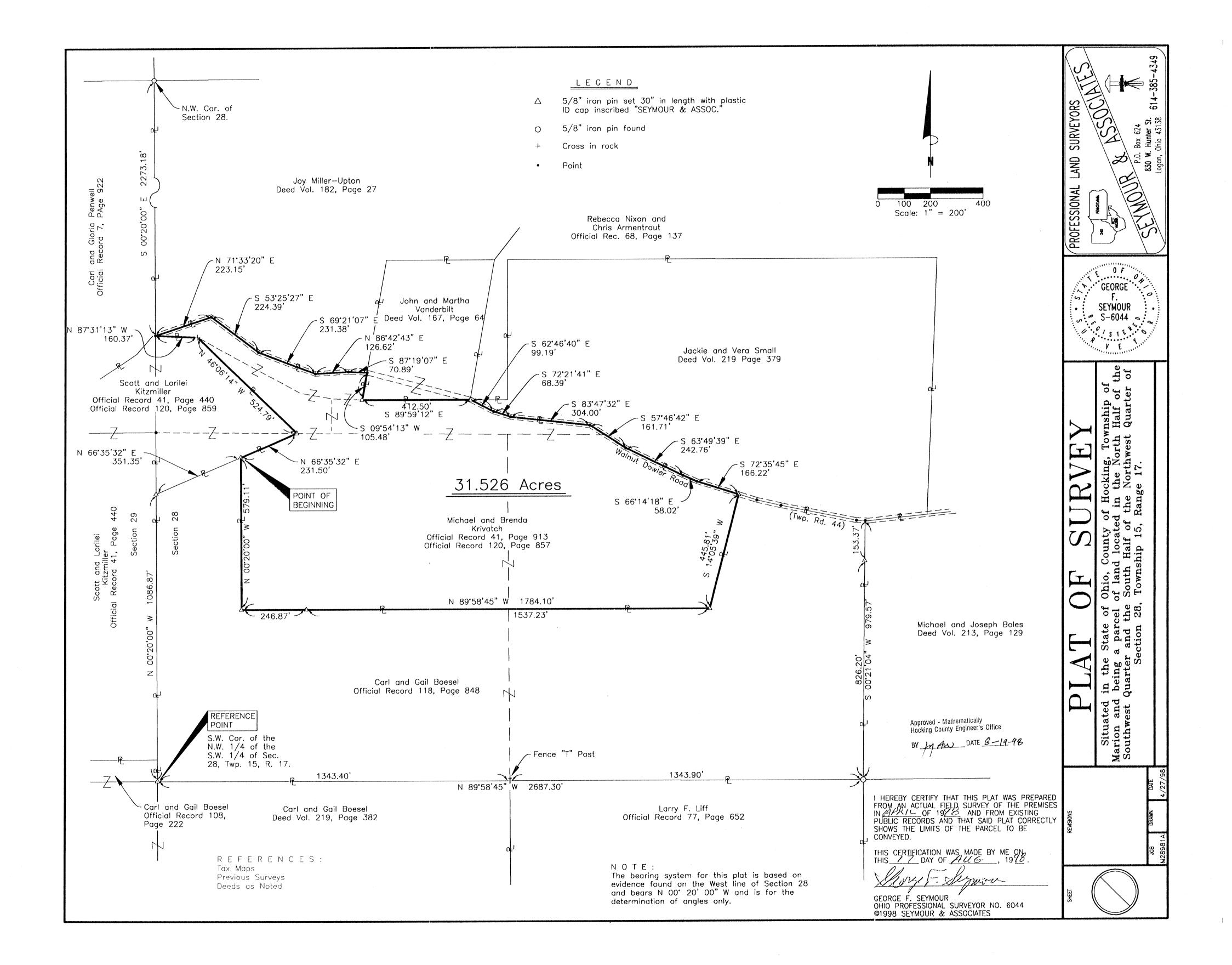
The bearings used in the above described tract were based on the west line of Section 28 as bearing North 00 degrees 20 minutes 00 seconds West and are for the determination of angles only.

The above described tract was surveyed by George F. Seymour, Ohio Professional Surveyor No. 6044, in April of 1998.

Approved - Mathematically Hocking County Engineer's office & A.V. Date 4-29-98







Being a part of the tract of land that is now or formerly in the name of Michael and Brenda Krivatch as recorded in Official Record 41 at page 913 and part of the tract as recorded in Official Record 120 at page 857, Hocking County Recorder's Office, said tract being part of the north half of the southwest quarter and part of the south half of the northwest quarter of Section 28, T15N, R17W, Marion Township, Hocking County, State of Ohio, and being more particularly described as follows:

Beginning, for reference, at a 5/8" X 30" iron pin with a plastic identification cap set on the southwest corner of the northwest quarter of the southwest quarter of Section 28;

Thence along the west line of the northwest quarter of the southwest quarter, North 00 degrees 20 minutes 00 seconds West a distance of 1086.87 feet to a 5/8" X 30" iron pin with a plastic identification cap set;

Thence leaving the west line of the northwest quarter of the southwest quarter, North 66 degrees 35 minutes 32 seconds East a distance of 351.35 feet to a 5/8" X 30" iron pin with a plastic identification cap set and the principal point of beginning for the tract herein described;

Thence along the grantor's westerly line the following three courses:

- 1. North 66 degrees 35 minutes 32 seconds East a distance of 231.50 feet to a 5/8" X 30" iron pin with a plastic identification cap set;
- 2. North 46 degrees 06 minutes 14 seconds West a distance of 524.79 feet to an "X" cut in rock found, and;
- 3. North 87 degrees 31 minutes 13 seconds West a distance of 160.37 feet to a point being the grantor's most westerly corner, in the center of Township Road 44 and on the west line of the southwest quarter of the northwest quarter;

Thence leaving the west line of the southwest quarter of the northwest quarter and along the center of said road and the grantor's northerly line the following five courses:

- 1. North 71 degrees 33 minutes 20 seconds East a distance of 223.15 feet to a point;
- 2. South 53 degrees 25 minutes 27 seconds East a distance of 224.39 feet to a point;
- 3. South 69 degrees 21 minutes 07 seconds East a distance of 231.38 feet to a point;
- 4. North 86 degrees 42 minutes 43 seconds East a distance of 126.62 feet to a point, and;
- 5. South 87 degrees 19 minutes 07 seconds East a distance of 70.89 feet to point;

Thence leaving the center of said road and continuing along the grantor's northerly line the following two courses:

- 1. South 09 degrees 54 minutes 13 seconds West a distance of 105.48 feet to a 5/8" X 30" iron pin with a plastic identification cap set, and;
- 2. South 89 degrees 59 minutes 12 seconds East a distance of 412.50 feet to a 5/8" X 30" iron pin with a plastic identification cap set in the center of Township Road 44;

Thence continuing along the grantor's north line and along the center of said road the following seven courses:

- 1. South 62 degrees 46 minutes 40 seconds East a distance of 99.19 feet to a point;
- 2. South 72 degrees 21 minutes 41 seconds East a distance of 68.39 feet to a point;
- 3. South 83 degrees 47 minutes 32 seconds East a distance of 304.00 feet to a point;
- 4. South 57 degrees 46 minutes 42 seconds East a distance of 161.71 feet to a point;
- 5. South 63 degrees 49 minutes 39 seconds East a distance of 242.76 feet to a point;
- 6. South 66 degrees 14 minutes 18 seconds East a distance of 58.02 feet to a point, and;
- 7. South 72 degrees 35 minutes 45 seconds East a distance of 166.22 feet to a 5/8" X 30" iron pin with a plastic identification cap set on the grantor's northeast corner;



[continued on page 2]

Thence leaving the center of said road and along the grantor's east line, South 14 degrees 05 minutes 39 seconds West a distance of 445.81 feet to a 5/8" X 30" iron pin with a plastic identification cap set on the grantor's southeast corner;

Thence along the grantor's south line, North 89 degrees 58 minutes 45 seconds West, passing through a 5/8" X 30" iron pin with a plastic identification cap set at 1537.23 feet, going a total distance of 1784.10 feet to a 5/8" X 30" iron pin with a plastic identification cap set on the grantor's southwest corner;

Thence along the grantor's west line, North 00 degrees 20 minutes 00 seconds West a distance of 579.11 feet to the principal point of beginning, containing 31.526 acres, more or less, and subject to the right-of-way of Township Road 44 and all easements of record.

All 5/8" X 30" iron pins with plastic identification caps set are stamped "Seymour & Associates".

The bearings used in the above described tract were based on the west line of Section 28 as bearing North 00 degrees 20 minutes 00 seconds West and are for the determination of angles only.

The above described tract was surveyed by George F. Seymour, Ohio Professional Surveyor No. 6044, in April of 1998.

Approved - Mathematically Hocking County Engineer's Office

BY # AW DATE 8-19-98



BETHE THE S/2 OF THE SW/A OF THE NE/A ST. OF THE NW/A OF THE SE/A, ST. OF THE N/2 OF THE NEW OF THE SWIA, AND PART OF THE 51/2 OF THE SEIA OF THE NWIA OF SEC. 28, MARSON TWP. T-15N, R-17W, HOCKING CO., OHIO Approved - Mathematically Hocking County Engineer's office By M 4W Date 6-14-9 NOTE: CETTED BEARING ARE BASED ON THE BENEFIC SHOPEN OF THE IA! OWER ARE DESCRIBED IN YOL. 212, PL. 692. SUBDIVISION REGULATIONS WAIVED LIN COZ. OF THE 5/2 OF THE 6 SE/A OF THE NW/A OF SEC. 28. BY Bill. Show DATE 6-14-91 T-15N, R-17W C. ARMENTROUT VOL. 182 Pc. 30 M. & A. HOLBROOK VOL. 111. 92.320 582°59 06 E VOL. 218, 96, 454 1634.82 583° 09 36 E WE COR OF THE 5/2 OF 4 THE SWILL OF THE NEW 1061.90 OF SEC. 28 54. 1833 ACRES (ST. OF VOL. 154 96.210) SCALE: 1 = 200 0 = 42 SEON PSN(S) W/SD CAP = JEON PSN(FD.) = EXISTIL FELCE TWO. RD. NO. AA 1 " STONE MONUMENT (NOT FOLKS) 0 = SPINE NASULS) MICHAEL P. REFERENCES BERRY 8-8803 COUNTY TAX PLATS SLAT PREPASED MONEY ANDS SURVEYS OF RELIAND 1880 PLAT RECORDS DEEDS (AS NOTES) JUNE 6, 1991, BY: BE. KITZMINE DASO CELESTERED SUBJECT NO. LOS VOL. 154 St. 210 M. EJ. BOLLES VOL. 213 St. 129

DESCRIPTION OF SURVEY FOR H. E. KITZMILLER

Being a part of a tract of land last transferred in Vol. 154, Pg. 210, Hocking Co. Deed Records, situated in the S^1_{2} of the SW^1_{4} of the NE4, the NW4 of the SE4, the N½ of the NE4 of the SW4, and the S^1_{2} of the SE4 of the NW4 of Sec. 28, Marion Twp., T-15N, R-17W, Hocking Co., Ohio, and being more particularly described as follows:

Beginning at an iron pin found on the NW corner of the $S\frac{1}{2}$ of the $SE\frac{1}{4}$ of the $NW\frac{1}{4}$ of Sec. 28;

Thence, with the north line of said S_2^1 and an extension thereof, S 82° 59' 06" E a distance of 1634.82 ft. to a stone found in a previous survey;

Thence S 83° 09° 36" E a distance of 1061.90 ft, to an iron pin set on the NE corner of said S½ of the SW4 of the NE4;

Thence, with the east line of said S^{1}_{2} and an extension thereof, S 7^{0} 00' 38" W, passing an iron pin set at 926.18 ft., going a total distance of 941.18 ft. to a point in the center of Twp. Rd. No. 44;

Thence with the center of said township road the following twenty (20) courses:

- 1) N 74⁰ 59 1 27 W a distance of 25.84 ft, to a point;
- 2) N 44° 13'57" W a distance of 115.07 ft. to a point;
- N 84^o 35' 49" W a distance of 71.23 ft. to a point;
- 4) N 89° 44' 57" W a distance of 125.72 ft. to a point;
- 5) N 84° 00' 08" W a distance of 99.08 ft. to a point;
- 6) N 89° 36' 42" W a distance of 149.16 ft. to a point;
- 7) N 89° 08' 28" W a distance of 266.96 ft. to a point;
- 8) N 88 09 57 W a distance of 227,96 ft. to a spike nail set;
- 9) N 8897587/371 W ardistance, 95 221.73 ft. to a point;
- 10) N 80° 39' 25" W a distance of 46.24 ft, to a point;
- 11) N 71° 48' 37" W a distance of 292.59 ft, to a point;
- 12) N 70° 16' 42" W a distance of 93.83 ft. to a point;
- 13) N 65° 35' 20" W a distance of 235.95 ft. to a point;
- 14) N 59° 13' 53'' W a distance of 58.02 ft. to an iron pin set;
- 15) N 56° 49' 14" W a distance of 242.76 ft. to a point;
- 16) N 50° 46' 17" W a distance of 161.71 ft. to a point;
- 17) N 63° 34' 18" W a distance of 36.79 ft. to a point;
- 18) N 76° 47' 07" W a distance of 304.00 ft. to a point;
- 19) N 65° 21' 16" W a distance of 68.39 ft. to a point;
- 20) N 55° 46° 15" W a distance of 99.19 ft. to an iron pin found on the SE corner of a 5.000 acre tract described in Vol. 167, Pg. 64;

Thence, leaving said Twp. Rd. No. 44, S 82° 59' 06'' a distance of 142.02 ft. to an iron pin found on the west line of said $S\frac{1}{2}$ of the $SE\frac{1}{4}$ of the $NW\frac{1}{4}$;

Thence, with said west line, N 7° 01 13 E a distance of 527.99 ft. to the place of beginning, containing 54.1833 acres, more or less, and being subject to the right-of-way of Twp. Rd. No. 44 and all valid easements.

Cited bearings are based on the bearing system of the 141.0625 acre tract described in Vol. 212, Pg. 692.

All iron pins described as being set are 1/2" X 30" with an attached plastic identification cap.

The above description is the result of an actual survey made by Michael P. Berry, Ohio Registered Surveyor No. 6803, on june 6, 1991.

Approved - Mathematically
Hocking County Engineer's office
By Mary Date 6-14-91

SUBDIVISION REGULATIONS WAIVED

BY Bill Shaw DATE 6-14-91

BEING A PART OF THE SIZ OF THE SEX OF THE NWILL OF SEC 28, T-154, R-ITW, AND PART OF THE 11/2 OF THE NEX OF THE SWIM OF SEC. 28, MARCHINE OD, PACKERS CO., DAGO J.EM. VALDEDAUT NOTE: CENTS BEARDLES AND BOARD ON THE BEARING STREET OF THE 141, 0625 AC. TONCE WOW167, ROLL DESCRIBED DE VOL. 212, 8,692. C. ARMENTO JT VOL. 182,96.40 sitt'ousEI 62.A J.EV. SMALL VOL. 219 56. 379 XLT 01 13 E 0.189L A. Q (5 05 10.15) 43:60 1682 24 42 W 345.77 582°21 12'5 10'6'11' THE COE OF THE 1/2 SW COR OF THE 5/2 OF OF THE NEW OF THE THE DEL OF THE NWK 3W/4 OF SEC. 28, T-154, OF SEC. 28, T-15U, 2-17W 2-MW 5.1537 Acass (95. 0= VOL. 219, 5% 319) J. E. V. SMALL VOL. 29 8.379 H.E. KETZMELLEZ YOL. 154. 86. 210 SCALE: 1'=100' O - 12" san Too (Fasience 155) WILL CAP **メ**Approvid - Mathematics市 · = LAUR PER (FD.) 0 = 12 same sentes) 4/20 cas DETERENCES! COUNTY TAX PLATS * CONDITIONAL APPROVAL TRANSFER-Not to SHEWES OF DELINE 1880 PLAT RECEIVE hitula without Planning Commission and/or (معرب معر) محمدو healin Dept. approval. SEE ATTACHED MICHAEL P PLAT TO THE COM MADE BERRY 5-5603 JULE 6. 1991 139: TO DO DO NO MODE NO MODE

LEGAL DESCRIPTION

PARCEL I

Tract 1: Situated in the State of Ohio, County of Hocking, Twp. of Marion, and being the NW 1/4 of the SW 1/4 of Sec. 28, T-15 N, R-17 W, containing 40.0 Acres, more or less.

Tract 2: Situated in the State of Ohio, County of Hocking, Twp. of Marion, and being the NE 1/4 of the SW 1/4 of Sec. 28, T-15 N, R-17 W, containing 40.0 Acres, more or less. Excepting from the above described tract 2 the following tract.

Being a part of a tract of land last transferred in Vol. 219, Pg. 379, Hocking Co. Deed Records, situated in the N 1/2 of the NE 1/4 of the SW 1/4 of Sec. 28, Marion Twp., T-15 N, R-17 W, Hocking Co., Ohio, and being more particularly described as follows:

Beginning at the NE corner of said N 1/2 of the NE 1/4 of the SW 1/4:

Thence, with the east line of said N 1/2, S 7° 19' 54" W a distance of 355.95 ft. to an iron pin set in the center of Twp. Rd. No. 44, said pin being referenced by an iron pin previously set which bears S 7° 19' 54" W a distance of 145.83 ft.;

Thence, with the center of Twp. RD. No. 44 the following six (6) courses:

- 1) N 71° 48' 37" W a distance of 292.59 ft. to a point;
- 2) N 70° 16' 42" W a distance of 93.83 ft. to a point;
- 3) N 65° 35' 20" W a distance of 235.95 ft. to a point;
- 4) N 59° 13' 53" W a distance of 58.02 ft. to a point;
- 5) N 56° 49' 14" W a distance of 242.76 ft. to a point;
- 6) N 50° 46' 17" W a distance of 164.72 ft. to a point on the north line of said N 1/2 of the NE 1/4 of SW 1/4;

Thence, with said north line S 82° 24' 42" E a distance of 1016.11 ft. to the place of beginning, containing 5.1537 Acres, more or less, and begin subject to the right-of-way of Twp. Rd. No. 44 and all valid easements.

Cited bearings are based of the bearing system of the 141.0625 Acres tract described in Vol. 212, Pg. 692.

All iron pins described as being set or previously set are 1/2" X 30" with an attached plastic identification cap.

The above survey made by Michael P. Berry, Ohio Registered Surveyor No. 6803, on June 6, 1991.

Michael P. Berry

6803

Tract 2 containing, after exception, 34.8463 Acres, more or less. Tract 3:

Being a part of a tract of land last transferred in Vol.154, Pg. 210, Hocking Co. Deed Records, situated in the S 1/2 of the SE 1/4 of the NW 1/4 of Sec. 28, Marion Twp., T-15 N, R-17 W, Hocking Co., Ohio, and being more particularly described as follows:

beginning at an iron pin set on the SW corner of said S 1/2 of the SE 1/4 of the NW 1/4 of Sec. 28;

Thence, with the west line of said S 1/2, N 7° 01' 13" E a distance of 43.61 ft. to a point in the center of Twp. Rd. No. 44, said point being referenced by an iron pin found which bears N 7° 01' 13" E a distance of 62.46 ft.;

Thence, with the center of Twp. Rd. No. 44 the following three (3) courses;

- 1) S 65° 21' 16" E a distance of 11.94 ft. to a point;
- 2) S 76° 47' 07" E a distance of 304.00 ft. to a point;
- 3) S 64° 42' 00" E a distance of 33.87 ft. to a point on the south line of said S 1/2 of the SE 1/4 of the NW 1/4;

Thence, with said south line, N 82° 24' 42" W a distance of 345.77 ft. to the place of beginning, containing 0.1896 Acres more or less, and being subject to the right-of-way of Twp. Rd. No. 44 and all valid easements.

Cited bearings are based on the bearing system of the 141.0625 Ac. tract described in Vol. 212, Pg. 692.

All iron pins described as being set or previously set are $1/2"\ X\ 30"$ with an attached plastic identification cap.

The above description is the result of an actual survey made by Michael P. Berry, Ohio Registered Surveyor No. 6803, on June 6, 1991.

Michael P. Berry #6803

PARCEL II

Tract 1: Situated in the State of Ohio, County of Hocking, Twp. of Marion, and being Frac. Lot No. 1 of Sec. 28, T-15 N, R-17 W, containing 2.0 Acres, more or less.

Tract 2: Being a tract described in Vol. 191, Pg. 882, to wit:

Being a part of Frac. Lot 2 situated in Sec. 28, T-15 N, R-17 W,

Marion Twp. Hocking Co., State of Ohio, and being more particularly

described as follows:

Beginning at a point in the center of Twp. Rd. 44 on the west line of Sec. 28, T-15 N, R-17 W, from which the northwest corner of said section bears North a distance of 2279.63 ft.;

Thence leaving said west line and with the center of Twp. Rd. No.44 the following five (5) courses:

- 1) N 72° 31' 06" E a distance of 233.21 ft. to a wood stake;
- 2) S 53° 24' 14" E a distance of 224.39 ft. to a wood stake;
- 3) S 65° 19' 54" E a distance of 231.38 ft. to a nail;
- 4) N 86° 43' 56" E a distance of 126.62 ft. to a wood stake;
- 5) S 87° 17' 54" E a distance of 75.17 ft. to a nail set on the west line of a 5.00 Acre tract as recorded in Deed Book 167, Pg. 64;

Thence leaving the center of said road and with the west line of said 5.00 Acre tract, S 9° 53' 28" W a distance of 38.00 ft. to a 5/8" iron pin found on the southwest corner of said 5.00 Acre tract;

Thence with the north line of Frac. Lot 1, West a distance of 105.44 ft. to a 5/8" iron pin found on the northwest corner of said Frac. Lot 1;

Thence with the north line Frac. Lot 3 the following three (3) courses:

- 1) N 80° 00'00" W a distance of 132.00 ft. to a 5/8" iron pin;
- 2) N 61° 32' 38" W a distance of 446.86 ft. to an "X" cut in the rock;
- 3) N 87° 30' 00" W a distance of 171.11 ft. to the place of beginning containing 1.322 Acres, more or less, subject to the right-of-way of Twp. Rd. No. 44.

The above described tract was surveyed by George F. Seymour, Ohio Registered Surveyor No. 6044, June 19, 1980.

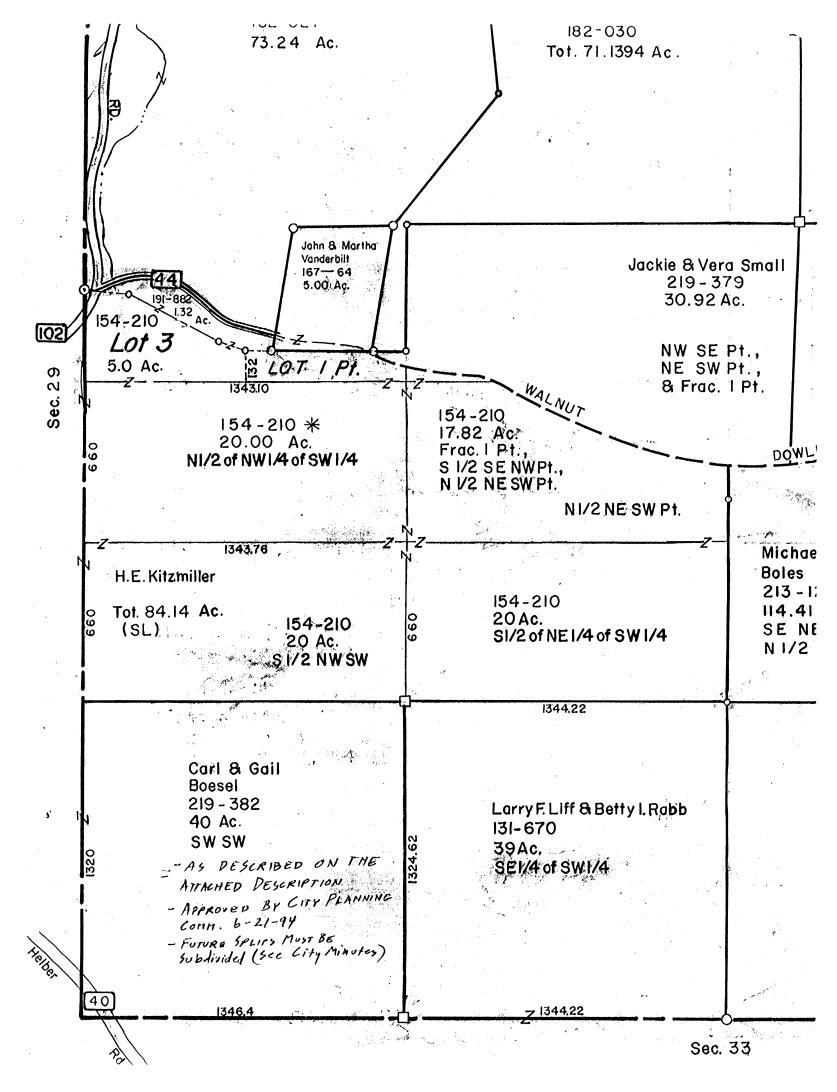
The above parcels I and II containing, altogether, 78.3579 Acres, more or less, and being subject to all public right-of-way and valid easements.

> * Approved - Mathematically Hooking County Engineer's office by MTPhilate 6-1-94

CONDITIONAL APPROVAL/TRANSFER-Not to be used as separate building site or transferred as an independent parcel in the future without Planning Commission and/or health Dept. approval.

CITY OF LOGAN PLANNING COMMISSION Juns 24/994

APPROVAL DATE



650 to. R. BROOKS YOLT9 95.295 - CORNER POST(F) S89°58'42"E)434.90 - NIE COR FRAC LOTA J.REAM & C. ARMENTROLTY VOL. 1/2 PS. 32 65.0 ACRES PT. OF YOL. 162 85.32 (TO BE TRANSFERRED TO C. M. HOLBROOK VOL.III PG. 320 ARMENTROUT) · = IRON PIN(F) 0 - IRON PIN(S) W/ED, CAP D - STONE(F) NOTE: BEARINGS DERIVED FROM PREVIOUS SUBJEY AND ARE FOR DETERMINATION OF ANGLES ONLY REFERENCES: COUNTY TAX PLATS 05.6.5. TOPO MAPS ARRIAL PHOTOGRAPIS DEED REFERENCES (AS NOTED ON PLAT) WEST SE COR. ARAC. LOTA H. KITZMILLER SEC. 28 MARTON THP. YOL. 154 96.210 J. WALDERBETT VOL. KT PC. 64 BEING A PART OF FRAC. LOT 2 AND A PART OF FRAC.LOTA, SEC. 28 MARION TWP, T-15N, R-17W HOCKING CO., OHIO I hereby certify that we actual survey was made under my supervision of the premises stated hereon on the day of WALNUT DOWNER RO THE ROLAN JUNE ... 1981 and that the plat is a corner representation of the premises as determined by said survey. I further certify that there are no encroachments either way occurs MESTER A OLUMBA. Approved - Mathematically Seymour-Shaw & Associates, Inc. Hocking County Enginee's Office Consulting Engineers & Surveyors 615 Walhonding Ave. (614) 385-4349 LOGAN, OHIO 43138

Seymour-Shaw & Associates, Inc.

Consulting Engineers & Surveyors

WILLIAM R. SHAW, P.E., P.S. GEORGE F. SEYMOUR, P.S. PHONE 614 - 385-4349 615 WALHONDING AVE. LOGAN, OHIO 43138

Description of Survey for Chris Armentrout

Being a part of a 143 acre tract as transferred to Joy Ream and Chris Armentrout as recorded in Deed Book 162 at page 32, Hocking County Recorder's Office, said tract being situate in Fractional Lots 2 and 4, Section 28, T15N, R17W, Marion Township, Hocking County, State of Ohio, and more particularly described as follows:

Beginning at a post found on the northeast corner of Fractional Lot 4. situate in Section 28, T15N, R17W;

Thence with the east line of Fractional Lot 4, South 0° 29° East a distance of 1993.87 feet to a stone found on the southeast corner of Fractional Lot 4;

Thence with the south line of Fractional Lot 4, West a distance of 1634.82 feet to an iron pin found;

Thence with the east line of Fractional Lot 2, South a distance of 528.00 feet to an iron pin found on the southeast corner of Fractional Lot 2;

Thence with the south line of Fractional Lot 2, West a distance of 142.06 feet to an iron pin found on the southeast corner of a 5.00 acre tract as recorded in Deed Book 167 at page 64 said iron pin being in Township Road 44;

Thence leaving said township road and with the east line of said 5.00 acre tract, North 9° 53' 28" East a distance of 535.96 feet to an iron pin found on the northeast corner of said 5.00 acre tract;

Thence North 37° East a distance of 650.00 feet to a 5/8" iron pin with a 2" aluminum identification cap set;

Thence North 6° 07' West a distance of 1483.69 feet to a 5/8" iron pin with a 2" aluminum identification cap set on the north line of Section 28;

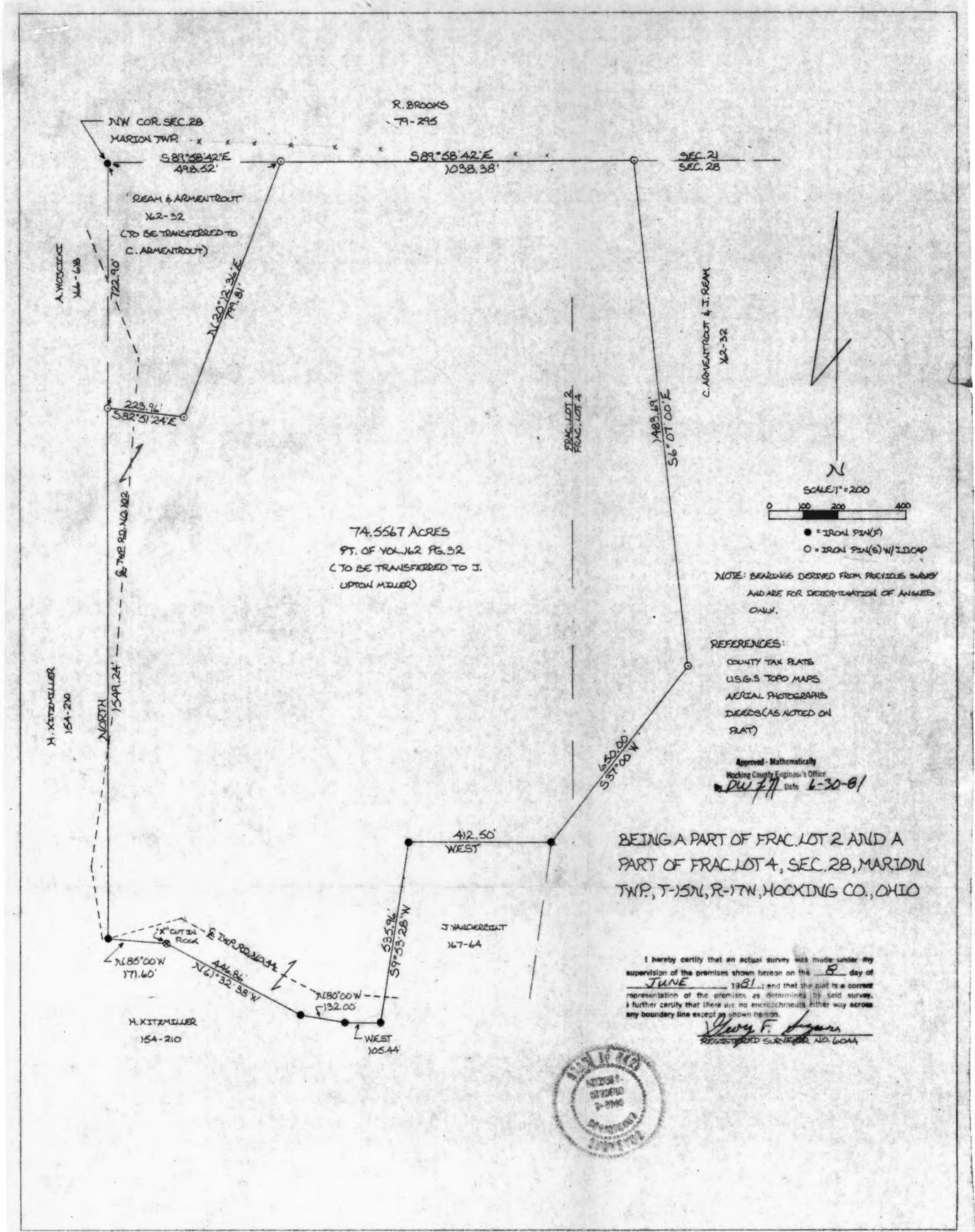
Thence with the north line of Section 28, South 89° 58 42" East a distance of 1434.90 feet to the place of beginning, containing 65.00 acres, more or less, subject to the right of way of Township Road 44.

The bearings used in the above described tract were taken from a previous survey and are for the determination of angles only.

The above described tract was surveyed by George F. Seymour, Ohio Registered Surveyor No. 6044, June 8, 1981.

Approved - Mathematically Hocking County Engineer's Office

1 AW R State 6-30-8/



Sec. 28

Seymour-Shaw & Associates, Inc.

Consulting Engineers & Surveyors

WILLIAM R. SHAW, P.E., P.S. GEORGE F. SEYMOUR, P.S.

PHONE 614 - 385-4349 615 WALHONDING AVE. LOGAN, OHIO 43138

Description of Survey for Joy Upton Miller

Being a part of a 143 acre tract as transferred to Joy Ream and Chris Armentrout as recorded in Deed Book 162 at page 32, Hocking County Pecorder's Office, said tract being situate in Fractional Lots 2 and 4, Section 28, T15N, R17W, Marion Township, Hocking County, State of Ohio, and more particularly described as follows:

Beginning at a 5/8" iron pin with a 2" aluminum identification cap set on the north line of Section 28, T15N, R17W, from which an iron pin found on the northwest corner of said section bears North 89° 58' 42" West a distance of 498.52 feet;

Thence with the north line of said section, South 89° 58' 42" East a distance of 1038.38 feet to a 5/8" iron pin with a 2" aluminum identification cap set;

Thence leaving said north line, South 6° 07' East a distance of 1483.69 feet to a 5/8" iron pin with a 2" aluminum identification cap set;

Thence South 37° West a distance of 650.00 feet to an iron pin found on the northeast corner of a 5.00 acre tract as recorded in Deed Book 167 at page 64;

Thence with the north line of said 5.00 acre tract, West a distance of 412.50 feet to an iron pin found on the northwest corner of said 5.00 acre tract;

Thence with the west line of said 5.00 acre tract, South 9° 53' 28" West a distance of 535.96 feet to an iron pin found on the southwest corner of said 5.00 acre tract:

Thence with the south line of Fractional Lot 2 the following four courses:

- (1) West a distance of 105.44 feet to an iron pin found,
- (2) North 80° West a distance of 132.00 feet to an iron pin found,
- (3)North 61° 32' 38" West a distance of 446.86 feet to an "X" cut in the rock, and
- (4)North 85° West a distance of 171.60 feet to an iron pin found on the west line of Section 28;

Thence with said west line, North a distance of 1549.24 feet to an 5/8" iron pin with a 2" aluminum identification cap set;

Thence leaving said west line, South 82° 51' 24" East a distance of 223.96 feet to a 5/8" iron pin with a 2" aluminum identification cap set;

Thence North 20° 12' 36" East a distance of 799.81 feet to the place of beginning, containing 74.5567 acres, more or less, subject to the right of ways of Township Road 44 and Township Road 102.

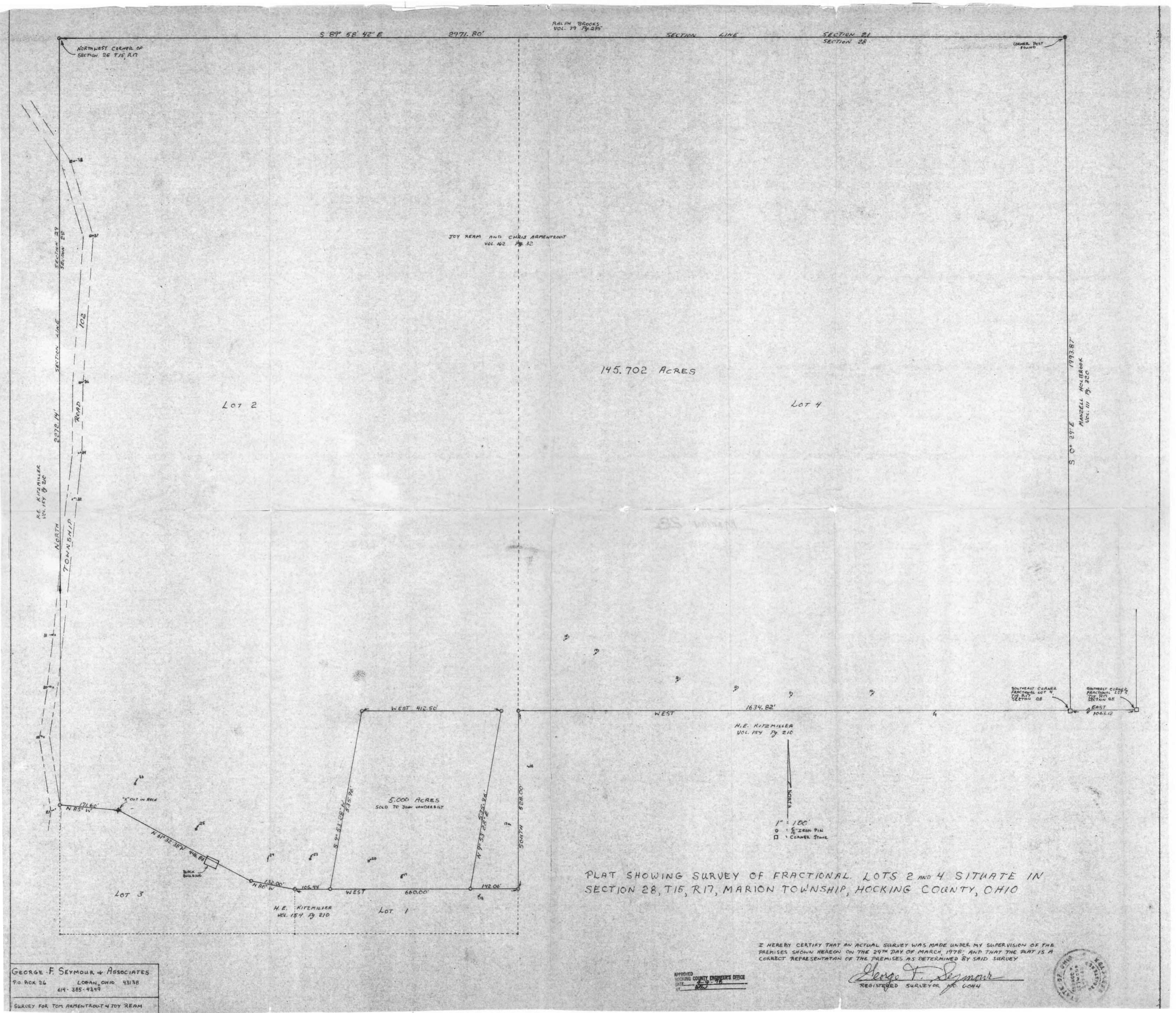
The bearings used in the above described tract were taken from a previous survey and are for the determination of angles only.

The above described tract was surveyed by George F. Seymour, Ohio Registered Surveyor No. 6044, June 8, 1981.

Approved - Mathematically
Hocking County Engineer's Office

B) Dw E.M. Date 6-30-81

Levy . Lynn



BEING A PART OF THE NI/2 OF THE SELA AND THE SELA OF THE NELA OF SEC. 28, MARION TWP, T-154, R-17W, MOCKING CO., OMIO NOTE CETES BENETICES ARE BASED ON THE BEARING SYSTEM OF THE 141.0625 AC. TRACT DESCRIBED IN VOL. 212, PG. 692. M. E.A. MOLBROOK VOL. 111, PG. 320 NEW COR OF THE SELL OF THE NEW, SEC. 28 M. E A. HOLBROOK 5 SILE COR. OF THE SE'/A VOL. 111, 96. 320 OF THE NEW OF SEC. 28, MARION TWP., T-154, R-17W H.E. KITZMILLER YOL. 154, PC. 210 114.4106 ACRES (PT. OF YOL. 118, PG. 201) NP. 20. 44 ± TWP. RO. NO. 44 c 15.00 3CALE :)"=200" 0 = 3200 PIU SET (02 PREVIOUSLY SET W/ID CAP 0 = SPIKE WATL (SET) [= STONE MONUMENT (FD.) Q - 30' PORAL TEEL REFERENCES: COUNTY TAX PLATS SURVISION OF RECORD 1880 PLAT RECOEDS DEEDS (AS NOTED) R. BROWN VOL. 197, PG. 84 N 82° 16' 34"W SW COR. OF THE 11/2 OF THE SE/A. SEC. 28 2687.39 8°54'39"W 120.33 M. E.K. EYRE YOL. 212, 96.692 Approved - Mathematically Hocking County Engineer's office PLAT PREPARED FROM SURVEY MAKE DEC. 20-27. By Pupy Date 12-28-69 MICHAEL 1989 BY: BERRY \$-6803 ON RELIGIEDES SURVICIO NO COOS

DESCRIPTION OF 114.4106 ACRE TRACT

Being a part of a tract of land last transferred in Vol. 118, Pg. 201, Hocking Co. Deed Records, situated in the N½ of the SE¼ and the SE¼ of the NE¼ of Sec. 28, Marion Twp., T-15N, R-17W, Hocking Co., Ohio, and being more particularly described as follows:

Beginning at a 30" poplar tree found on the NE corner of said SE¼ of the NE¼ of Sec. 28;

Thence, with the east line of said section, S 7° 12' 56" W a distance of 2547.99 ft. to a stone monument found;

Thence S 8° 54' 39" W a distance of 120.33 ft. to an iron pin previously set on the north line of a 141.0625 acre tract described in Vol. 212, Pg. 692;

Thence, with said north line, N 82° 16' 34" W a distance of 2687.39 ft. to an iron pin previously set on the SW corner of said N^{1}_{2} of the SE^{1}_{4} ;

Thence, with the west line of said N_2 , N 7° 19' 54" E, passing an iron pin set at 825.99 ft., going a total distance of 971.82 ft. to a point in the center of Twp. Rd. No. 44;

Thence with the center of said Twp. Rd. No. 44 the following ten (10) courses:

- 1) S 80° 39' 25" E a distance of 46.24 ft. to a point;
- 2) S 88° 58' 57" E a distance of 221.73 ft. to a spike nail set;
- 3) S 88° 09' 57" E a distance of 227.96 ft. to a point;
- 4) S 89° O8' 28" E a distance of 266.96 ft. to a point;
- 5) S 89° 36' 42" E a distance of 149.16 ft. to a point;
- 6) S 84° 00' 08" E a distance of 99.08 ft. to a point;
- 7) S 89° 44' 57" E a distance of 125.72 ft. to a point;
- 8) S 84° 35' 44" E a distance of 71.23 ft. to a point;
- 9) S 64° 13' 57" E a distance of 115.07 ft. to a point;
- 10) S 74° 59' 27" E a distance of 25.84 ft. to a point on the west line of the NE% of the SE%;

Thence, leaving said road, N 7° 19' 14" E, passing an iron pin set at 15.00 ft., going a total distance of 1602.01 ft. to an iron pin set on the NW corner of said SE% of the NE%;

Thence, with the north line of said SE¼ of the NE¼, S 82° 47′ 37″ E a distance of 1349.19 ft. to the place of beginning, containing 114.4106 acres, more or less, and being subject to the right-of-way of Twp. Rd. No. 44 and all valid easements.

Cited bearings are based on the bearing system of the 141.0625 acre tract described in Vol. 212, Pg. 692.

All iron pins described as being set or previously set are 1/2" X 30" with an attached plastic identification cap.

The above description is the result of an actual survey made by Michael P. Berry,

Ohio Registered Surveyor No. 6803, December 20-27, 1989.

Approved - Mathematically

Housing County Engineering and

17/1 AW 12-28-89

BEING THE 5/2 OF THE SELA OF SEC. 28, FRAC. LOT NO. VO AND PART OF FRAC. LOT NO. IA OF SEC. 27, AND PART OF FRAC. LOT NO. 7 OF SEC. 33, MARION TWP., T-154, R-17W, MOCKING CO., OHTO NOTE CETED DEARDING ARE BASED ON THE BENEDY SYSTEM OF THE 7.000 AC. TRACT DESCRIBED IN VOL. 189, SK. 500. 36.4789 Ac-ROSS MORKING EXT. CAMP ASSECTATION, INC. VOL. 118,56,201 Sec. 33 23.3971Ac. R. BROWN YOL. 197, 8.84 NW COR. OF THE 51/2 OF 2687.39 THE SELA, SEC. 28 NS 54 39 E 120.33 NW COR. FRAC. LOT NO.10 OF SEC. 27 141.0625 ACRES (TOTAL) (PT. OF YOL.) 18; PG. 201) (36.4789 Ac., SEC.27) C. WENTMORE (81.1865 Ac., SEC. 28) VOL. 161, 96.71 SW COR. OF S/2 OF THE SE/A SEC. 28 X81°53'35'W C. WELTOMORE YOK. 161, 56.71 G. EB. CLIFTON SEC. 34 YOL. 139, R. 149 VOL. 168 96.422 ALE COR. OF SEC. 33, T-154, R-17W (23.3971 Ac., SEC. 33) A. EG. MILLER VOL. 139, PG. 169 J. KORLIMALLER YOL. 139, 95.606 SCALE 1"=200" O = 1/2" SEON PINCE) W/ID CAP 573 9 27 W Approved - Mathematically . - IRON PEN (FD.) 73.81 Hocking County Engineer's office [] = STONE MONUMENT (FD.) By A CK Date 10-27-89 X X * = EXISTING FERRE REFERENCES: VOL. 26, 56, 258 COUNTY TAX PLATS 566°17'17'W JL22 09 32 W SURVEYS OF RECORD 291.46 188.30 1880 PLAT RECOEDS DEEDS (AS MOTED) N. Ec. Rose W. EK. CILIAM VOL. 189, 96.500 VOL. 202, 96.12 SLAT PREPARED FROM SURVEY MADE OCT. 20-24, 1989; BY:

I THE THE THE THE PARTY OF THE PARTY OF

DESCRIPTION OF SURVEY FOR MR. & MRS. MARK EYRE

Being a part of a tract of land last transferred in Vol. 118, Pg. 201, Hocking Co. Deed Records, and being the S½ of the SE¼ of Sec. 28, Frac. Lot No. 10 and part of Frac. Lot No. 14 of Sec. 27, and part of Frac. Lot No. 7 of Sec. 33, Marion Twp., T-15N, R-17W, Hocking Co., Ohio, and more particularly described as follows:

Beginning at an iron pin found on the NE corner of said Sec. 33;

Thence, with the east line of said section, S 8° 02° 21" W, passing an iron pin set at 864.03 ft., going a total distance of 890.14 ft. to a point in the center of Co. Rd. No. 42;

Thence with the center of said Co. Rd. No. 42 the following four(4) courses:

- 1) S 88° 55' 45" W a distance of 67.41 ft. to a point;
- 2) S 73° 19' 27" W a distance of 73.81 ft. to a point;
- 3) S 64° 51' 31" W a distance of 266.16 ft. to a point;
- 4) S 66° 17' 17" W a distance of 291.46 ft. to a point;

Thence leaving said county road and with the easterly and northerly lines of a 1.30 acre tract described in Vol. 26, Pg. 258, the following two (2) courses:

- 1) N 22^o 09' 32" W, passing an iron pin set at 17.25 ft., going a total distance of 188.30 ft. to an iron pin set;
- 2) S 79° 22' 54" W a distance of 287.68 ft. to an iron pin set on the east line of an 86.0 acre tract described in Vol. 168, Pg. 422;

Thence, with said east line, N 9° 23' 17" E a distance of 1142.74 ft. to an iron pin set on the south line of Sec. 28;

Thence, with said south line, N 81° 53' 35" W a distance of 1702.00 ft. to an iron pin set on the SW corner of the $S\frac{1}{2}$ of the SE% of said Sec. 28;

Thence with the west and north lines of said s_2^1 the following two (2) courses:

- 1) N 7° 08' 29" E a distance of 1320.62 ft. to an iron pin set;
- 2) S 82° 16' 34" E a distance of 2687.39 ft. to an iron pin set on the west line of Sec. 27, said pin being the NW corner of Frac. Lot No. 10 of said section;

Thence, with said west section line, N $8^{\rm O}$ 54' 39" E a distance of 120.33 ft. to a stone monument found;

Thence S 81° 45' 50" E a distance of 1444.66 ft. to a stone monument found; Thence, S 8° 55' 27" W a distance of 728.84 ft. to an iron pin set;

Thence with the southerly boundaries of said Frac. Lot No. 10 the following three

- (3) courses:
- 1) N 82° 14' 24" W a distance of 689.26 ft. to a stone monument found;
- 2) S 8° 10' 21" W a distance of 689.34 ft. to a stone monument found;
- 3) N 82° 58' 45" W a distance of 764.56 ft. to the place of beginning, containing 81.1865 acres in Sec. 28, 36.4789 acres in Sec. 27, and 23.3971 acres in Sec. 33, making a

total of 141.0625 acres, more or less, and being subject to the right-of-way of Co. Rd. No. 42 and all valid easements.

Cited bearings are based on the bearing system of the 7.000 acre tract described in Vol. 189, Pg. 500.

All iron pins described as being set are $1/2"\ X\ 30"$ with an attached plastic identification cap.

The above description is the result of an actual survey made by Michael P. Berry, Ohio Registered Surveyor No. 6803, October 20-24, 1989.

Approved - Mathematically
Hecking County Engineer's Community
By Community
Data 10-27-69

Michael P. Berry

Situated in Marion Township, Hocking County, Ohio; being part of the Southwest quarter of the Southwest quarter of Section 28 and part of the Southeast quarter of Section 29, both of Township 15, Range 17. SECTION N90°00'00"E-1494.56'TOTAL 150.00 1344.56 Larry Liff OR77-652 (0.970 acres section 29) Carl & Gail Boesel S00*37'29"W 841.70' 219-382 26.816 Acres N04°46'20"W 84.69 (25.846 acres N11*06'37"W - 99.09' section 28) Southwest corner N19*07'54"W of Section 28 137.96 17.81' 1261.54' SECTION 29 SECTION 28 SECTION 32 SECTION 33 \$90°00'00"W-1279.35"TDTAL N90°00'00"E 67.384 CL end of Township Road 40 (Helber Road) Larry Liff OR77-652 Rose Poling 160-503 S. VINCE
EVANS
8127

OTHER OF OMIO APPROVED MATHEMATICALLY Hocking County Engineer's Office Date: M. (OD (Q Y. 17) LEGEND: Point REFERENCES: 150 300 1-1/4" iron pipe found 0 Tax maps Deed descriptions 5/8"x30" iron pin with 1-1/4" plastic ID cap stamped SVE-8127 set SCALE: Previous surveys Existing monumentation 300' Existing public road

REFERENCE BEARING:

The south line of Section 28 as North 90 degrees 00 minutes 00 seconds East. Bearings are based upon an assumed meridian and are to denote angles only.

CERTIFICATION:

I hereby certify that an actual survey was made under my supervision of the premises shown hereon on the 24th day of September, 2013 and that the plat is a correct representation of the premises as described by said survey.

Surveyor No. 8127

Survey by:

S. Vince Evans Surveying — S. Vince Evans P.S. 8127 64103 Woodgeard Road, Creola, Ohio 45622 Phone (740) 380—3884 FAX (740) 596—5831

SURVEY DESCRIPTION OF A 26.816 ACRE TRACT CARL AND GAIL BOESEL

Situated in Marion Township, Hocking County, Ohio; being part of the Southwest quarter of the Southwest quarter of Section 28, and part of the Southeast quarter of the Southeast quarter of Section 29, both of Township 15, Range 17; and being more particularly described as follows: Being part of a 40 acre tract in Section 28 and part of a 40 acre tract in Section 29 as described in deed book Volume 219, Page 382 to Carl and Gail Boesel.

Commencing at a 1-1/4" iron pipe found at the Southwest corner of Section 28;

Thence with the south line of Section 28, North 90 degrees 00 minutes 00 seconds East a distance of 67.38 feet to a Point in the centerline of the end of Township Road 40 (Helber Road), and being the point of **Beginning** of the tract of land to be described;

Thence leaving the south line of Section 28 and with the centerline of vacated Township Road 40 (Helber Road), North 19 degrees 07 minutes 54 seconds West a distance of 137.96 feet to a Point; Thence with the centerline of vacated Township Road 40 (Helber Road), North 11 degrees 06 minutes 37 seconds West a distance of 99.09 feet to a Point on the west line of Section 28;

Thence leaving the centerline of vacated Township Road 40 (Helber Road), North 04 degrees 46 minutes 20 seconds West a distance of 84.69 feet to a 5/8" iron pin set;

Thence North 14 degrees 15 minutes 56 seconds West a distance of 546.54 feet to a 5/8" iron pin set:

Thence North 90 degrees 00 minutes 00 seconds East a distance of 1494.56 feet to a 5/8" iron pin set on the east line of the Southwest quarter of the Southwest quarter, passing a Point on the west line of Section 28 at a distance of 150.00 feet;

Thence with the east line of the Southwest quarter of the Southwest quarter, South 00 degrees 37 minutes 29 seconds West a distance of 841.70 feet to a 5/8" iron pin set on the south line of Section 28:

Thence with the south line of Section 28, South 90 degrees 00 minutes 00 seconds West a distance of 1279.35 feet, passing a 5/8" iron pin set at a distance of 1261.54 feet, to the point of beginning and containing 26.816 acres (0.970 acres in Section 29 and 25.846 acres in Section 28), more or less, subject to any public or private easements of record.

The above 26.816 acre survey was based upon information obtained from tax maps, deed descriptions, previous surveys, existing monumentation, and an existing public road. The reference bearing for this survey is the south line of Section 28 as North 90 degrees 00 minutes 00 seconds East. Bearings are based upon an assumed meridian and are to denote angles only.

All iron pins set by this survey are 5/8" by 30" and are capped by a 1-1/4" plastic identification cap stamped "SVE-8127".

The above described property was surveyed by S. Vince Evans, Ohio Registered Surveyor No. 8127, on September 24, 2013.

Ś

S. VINCE EVANS

S. Vince Evans, P. S. 8127

Survey by: S. Vince Evans Surveying S. Vince Evans, P. S. 8127

> 64103 Woodgeard Road Creola, Ohio 45622 Phone (740) 380-3884

FAX (740) 596-5831

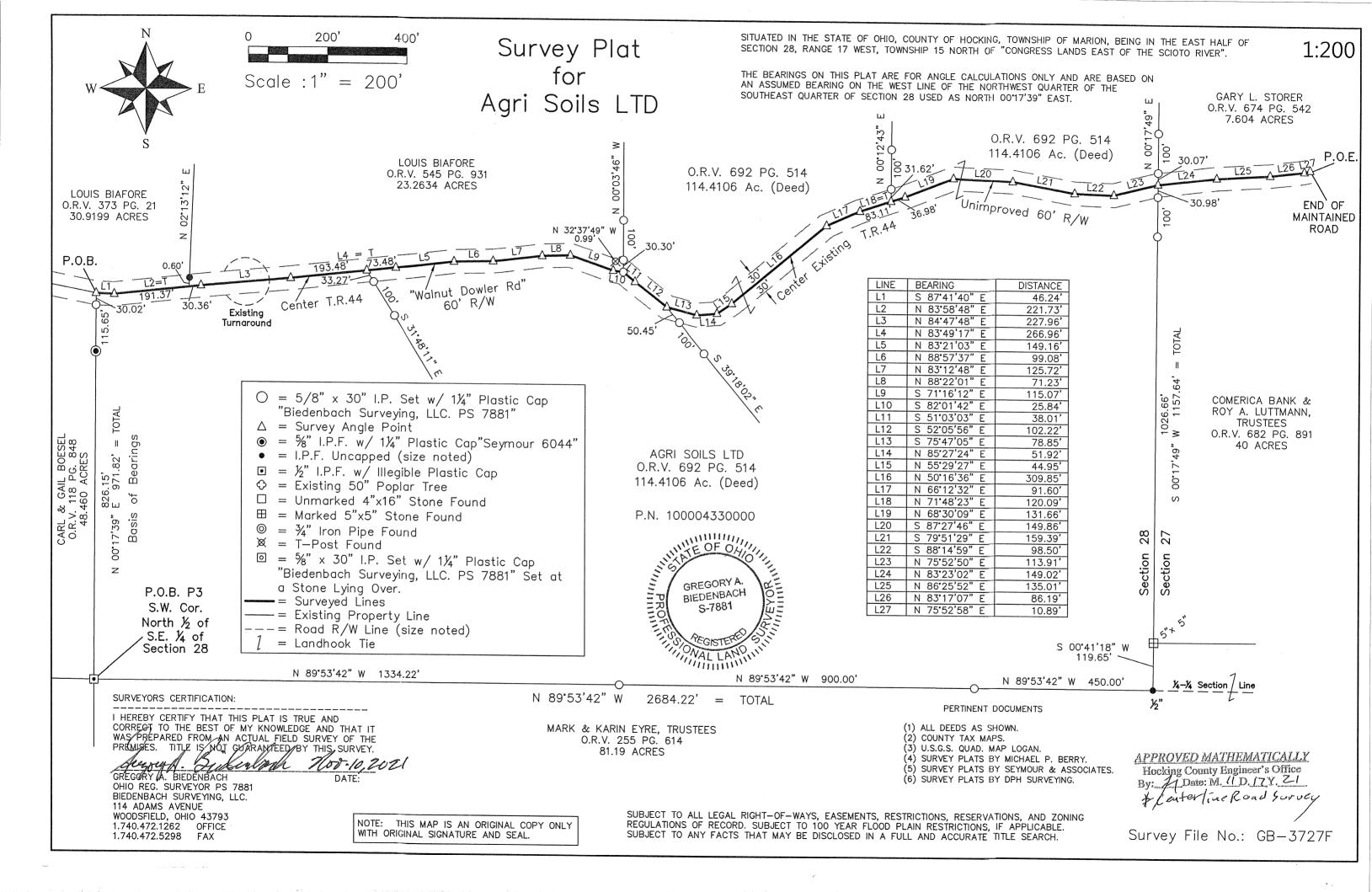
APPROVED MATHEMATICALLY
Hocking County Engineer's Office
By: _____Date: M._____D. (8 Y.12

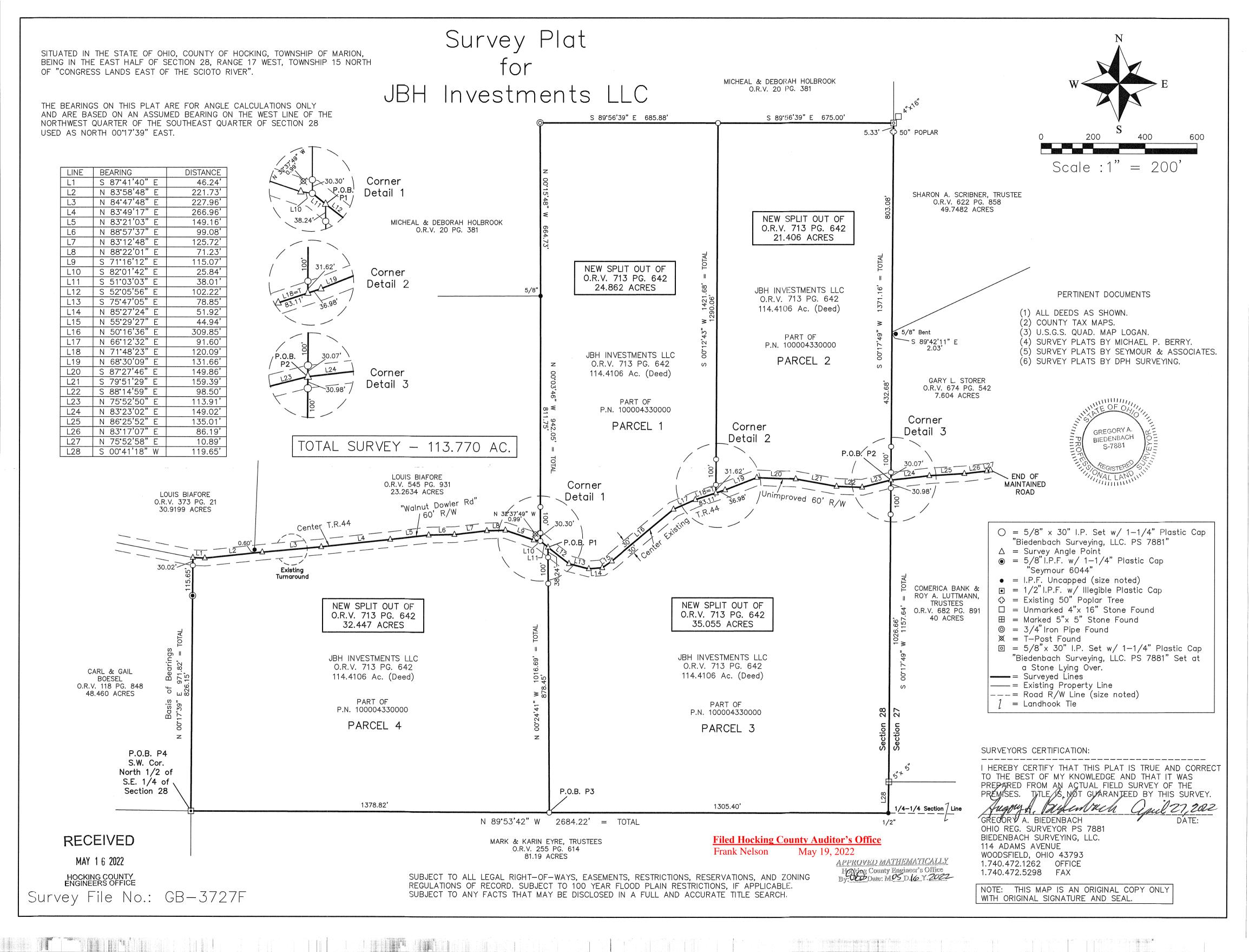
MARION 21428

Section 21 - 28, Marion Township Survey June, 1948

Being the Southeast one quarter of the Southeast one quarter, Section 21, and Lot 5, in Section 28, Marion Township, Township 18 North, Range 17 West, O R 8, Hocking County, State of Ohio, and more particularly described as follows: Beginning at the Southeast corner of said Section 21 at an iron ping thence with the East line of said Section 21, North 5 degrees 26 minutes East 1322.03 feet to a triple Chestnut tree 40 inches diameter for a corner; thence North 84 degrees - 56 minutes West 1335.18 feet to a stone at the Northwest corner of said Southeast quarter of Southeast quarter; thence South 5 degrees - 57 minutes West 1317,09 feet to an iron pin on the section line; thence with the North line of said Section 28, North 84 degrees - 44 minutes West, 1078,63 feet to a post at the Northwest corner of said Lot 5; thence with the West line of said Lot 5, South 5 degrees -02 minutes West 1972,44 feet to a stone at the Southwest corner of said Lot 5; thence South 84 degrees 30 minutes East 1061,81 feet to a stone; thence North 5 degrees - 31 minutes East 664.75 feet to an Iron ping thence South 84 degrees - 18 minutes East 1348,84 fact to a stone on the section line and being the Southeast corner of the Northeast quarter of the Northeast quarter of said Section 28, thence with the East line of said Section 28, North 5 degrees 262 minutes East, 1322,03 feet to the place of beginning, containing 129,8851 Acres,

Donated, June 1982, by ALBERT W. SEABRIGHT, P.E., P.C. COUNTY ENGINEER 1949 - 1964





Description of Parcel # 1 (24.862 Acres)

The following described parcel is a new split out of a 114.4106 acres (deed) 113.770 acres (survey) as conveyed to JBH Investments LLC. by Official Records Volume 713, Page 642 of the Hocking County Recorder's Office.

Situated in the State of Ohio, County of Hocking, Township of Marion, being in the east half of Section 28, Range 17 West, Township 15 North, of "The Congress Lands East of the Scioto River", and bounded and described as follows:

Commencing for reference at a 1/2" iron pin found with an illegible plastic cap at the southwest corner of the north half of the southeast quarter of Section 28 (Note: Reference bearing on the west line of the northwest quarter of the southeast quarter of Section 28 used as North 00°17'39" East.);

thence, with the south line of the north half of the southeast quarter, South 89°53'42" East a distance of 1,378.82 feet to an iron pin set;

thence North 00°24'41" West a distance of 1,016.69 feet to a point in the center of Township Road No. 44 (Walnut Dowler Road), being <u>THE TRUE POINT OF BEGINNING</u> for this description;

thence, from said Point of Beginning with the center of Township Road No. 44, North 51°03'03" West a distance of 38.01 feet to a point;

thence, leaving the road and with the east line of the Louis Biafore property as conveyed by Official Records Volume 545, Page 931 of the Hocking County Recorder's Office, North 00°03'46" West a distance of 942.05 feet to a 5/8" iron pin found uncapped at the northeast corner of said Biafore property and being in the east line of the Michael and Deborah Holbrook property as conveyed by Official Records Volume 20, Page 381 of the Hocking County Recorder's Office, passing through two 5/8" iron pins set at distances of plus 30.30 feet and plus 130.30 feet, respectively;

thence, with said Holbrook property, the following 2 courses:

- 1. North 00°15'48" West a distance of 664.73 feet to a 3/4" iron pipe found;
- 2. thence South 89°56'39" East a distance of 685.88 feet to a 5/8" iron pin set;

thence, leaving said Holbrook property, South 00°12'43" West a distance of 1,421.68 feet to a point in the center of Township Road No. 44, passing through two 5/8" iron pins set at distances of plus 1,290.06 feet and plus 1,390.06 feet, respectively;

thence, with the center of Township Road No. 44, the following 7 courses:

- 1. South 71°48'23" West a distance of 83.11 feet to a point;
- 2. thence South 66°12'32" West a distance of 91.60 feet to a point:
- 3. thence South 50°16'36" West a distance of 309.85 feet to a point;

Page 2 of 2 Description of Parcel # 1 (24.862 Acres)

- 4. thence South 55°29'27" West a distance of 44.94 feet to a point;
- 5. thence South 85°27'24" West a distance of 51.92 feet to a point;
- 6. thence North 75°47'05" West a distance of 78.85 feet to a point;
- 7. thence North 52°05'56" West a distance of 102.22 feet to the **POINT OF BEGINNING**;

containing 24.862 acres, more or less, being part of Parcel No. 100004330000.

Subject to all legal right-of-ways, easements, restrictions, reservations, and zoning regulations of record.

Subject to the right-of-way of Township Road No. 44 (Walnut Dowler Road 60').

Subject to the 100-year Flood Plain restrictions, if applicable.

All iron pins set are 5/8" x 30" rebar with a 1 1/4" plastic cap and labeled "Biedenbach Surveying, LLC. PS 7881".

The bearings in this description are for angle calculations only and are based on the west line of the northwest quarter of the southeast quarter of Section 28 used as an assumed bearing of North 00°17'39" East.

A plat of the above-described survey has been submitted for file at the County Engineer's Office.

The above description prepared by Gregory A. Biedenbach, Ohio Registered Surveyor No. 7881, based on information obtained from an actual field survey of April 27, 2022. Said survey being subject to any facts that may be disclosed in a full and accurate title search.

Prior Deed: Official Records Volume 713, Page 642.

Date

Gregory A. Biedenbach Ohio Registered Surveyor

No. 7881.

Cc: Survey File: GB-3727F

APPROVED MATHEMATICALLY
Hosking County Engineer's Office

By: Date: M.O5D. WY. ZOZ

Filed Hocking County Auditor's Office

Frank Nelson

May 19, 2022

GREGORY A. BIEDENBACH S-7881

RECEIVED

MAY 1 6 2022

Description of Parcel # 2 (21.406 Acres)

The following described parcel is a new split out of a 114.4106 acres (deed) 113.770 acres (survey) as conveyed to JBH Investments LLC. by Official Records Volume 713, Page 642 of the Hocking County Recorder's Office.

Situated in the State of Ohio, County of Hocking, Township of Marion, being in the east half of Section 28, Range 17 West, Township 15 North, of "The Congress Lands East of the Scioto River", and bounded and described as follows:

Commencing for reference at a 1/2" iron pin found with an illegible plastic cap at the southwest corner of the north half of the southeast quarter of Section 28 (Note: Reference bearing on the west line of the northwest quarter of the southeast quarter of Section 28 used as North 00°17'39" East.);

thence, with the south line of the north half of the southeast quarter, South 89°53'42" East a distance of 2,684.22 feet to a 1/2" iron pin found uncapped in the east line of Section 28;

thence, with the east line of Section 28, the following 2 courses:

- 1. North 00°41'18" East a distance of 119.65 feet to a 5" x 5" marked stone found;
- 2. thence North 00°17'49" East a distance of 1,157.64 feet to a point in the center of Township Road No. 44 (Walnut Dowler Road), being <u>THE TRUE POINT OF</u> <u>BEGINNING</u> for this description;

thence, from said Point of Beginning with the center of Township Road No. 44, the following 6 courses:

- 1. South 75°52'50" West a distance of 113.91 feet to a point;
- 2. thence North 88°14'59" West a distance of 98.50 feet to a point;
- 3. thence North 79°51'29" West a distance of 159.39 feet to a point;
- 4. thence North 87°27'46" West a distance of 149.86 feet to a point;
- 5. thence South 68°30'09" West a distance of 131.66 feet to a point;
- 6. thence South 71°48'23" West a distance of 36.98 feet to a point;

thence, leaving the road, North 00°12'43" East a distance of 1,421.68 feet to a 5/8" iron pin set in the common boundary with the Michael and Deborah Holbrook property as conveyed by Official Records Volume 20, Page 381 of the Hocking County Recorder's Office, passing through two 5/8" iron pins set at distances of plus 31.62 feet and plus 131.62 feet, respectively;

thence, with said Holbrook property, South 89°56'39" East a distance of 675.00 feet to a 5/8" iron pin set at a 4" x 16" unmarked stone found lying over in the east line of Section 28;

thence, with the east line of Section 28, South 00°17'49" West a distance of 1,371.16 feet to the **POINT OF BEGINNING**, passing through a 50" poplar tree at a distance of plus 5.33 feet, passing through two 5/8" iron pins set at distances of plus 1,241.09 feet and plus 1,341.09 feet, respectively;

Page 2 of 2 Description of Parcel # 2 (21.406 Acres)

containing 21.406 acres, more or less, being part of Parcel No. 100004330000.

Subject to all legal right-of-ways, easements, restrictions, reservations, and zoning regulations of record.

Subject to the right-of-way of Township Road No. 44 (Walnut Dowler Road 60').

Subject to the 100-year Flood Plain restrictions, if applicable.

All iron pins set are 5/8" x 30" rebar with a 1 1/4" plastic cap and labeled "Biedenbach Surveying, LLC. PS 7881".

The bearings in this description are for angle calculations only and are based on the west line of the northwest quarter of the southeast quarter of Section 28 used as an assumed bearing of North 00°17'39" East.

A plat of the above-described survey has been submitted for file at the County Engineer's Office.

The above description prepared by Gregory A. Biedenbach, Ohio Registered Surveyor No. 7881, based on information obtained from an actual field survey of April 27, 2022. Said survey being subject to any facts that may be disclosed in a full and accurate title search.

Prior Deed: Official Records Volume 713, Page 642.

Date

Gregory A. Biedenbach Ohio Registered Surveyor

No. 7881.

Cc: Survey File: GB-3727F

Hocking County Engineer's Office
By Date: MCS D.16 Y.7077

Filed Hocking County Auditor's Office

Frank Nelson

May 19, 2022

GREGORY A.
BIEDENBACH

S-7881

RECEIVED

MAY 1 6 2022

Description of Parcel # 3 (35.055 Acres)

The following described parcel is a new split out of a 114.4106 acres (deed) 113.770 acres (survey) as conveyed to JBH Investments LLC. by Official Records Volume 713, Page 642 of the Hocking County Recorder's Office.

Situated in the State of Ohio, County of Hocking, Township of Marion, being in the east half of Section 28, Range 17 West, Township 15 North, of "The Congress Lands East of the Scioto River", and bounded and described as follows:

Commencing for reference at a 1/2" iron pin found with an illegible plastic cap at the southwest corner of the north half of the southeast quarter of Section 28 (Note: Reference bearing on the west line of the northwest quarter of the southeast quarter of Section 28 used as North 00°17'39" East.);

thence, with the south line of the north half of the southeast quarter, South 89°53'42" East a distance of 1,378.82 feet to a 5/8"iron pin set, being <u>THE TRUE POINT OF BEGINNING</u> for this description;

thence, from said Point of Beginning, North 00°24'41" East a distance of 1,016.69 feet to a point in the center of Township Road No. 44 (Walnut Dowler Road), passing through two 5/8" iron pins set at distances of plus 878.45 feet and plus 978.45 feet, respectively;

thence, with the center of Township Road No. 44, the following 12 courses:

- 1. South 52°05'56" East a distance of 102.22 feet to a point;
- 2. thence South 75°47'05" East a distance of 78.85 feet to a point;
- 3. thence North 85°27'24" East a distance of 51.92 feet to a point;
- 4. thence North 55°29'27" East a distance of 44.94 feet to a point;
- 5. thence North 50°16'36" East a distance of 309.85 feet to a point;
- 6. thence North 66°12'32" East a distance of 91.60 feet to a point;
- 7. thence North 71°48'23" East a distance of 120.09 feet to a point;
- 8. thence North 68°30'09" East a distance of 131.66 feet to a point;
- 9. thence South 87°27'46" East a distance of 149.86 feet to a point;
- 10. thence South 79°51'29" East a distance of 159.39 feet to a point;
- 11. thence South 88°14'59" East a distance of 98.50 feet to a point;
- 12. thence North 75°52'50" East a distance of 113.91 feet to a point in the east line of Section 28;

Page 2 of 2 Description of Parcel # 3 (35.055 Acres)

thence, leaving the road with the east line of Section 28, the following 2 courses;

- 1. South 00°17'49" West a distance of 1,157.64 feet to a 5" x 5" marked stone found, passing through two 5/8" iron pins set at distances of plus 30.98 feet and plus 130.98 feet, respectively;
- 2. thence South 00°41'18" West a distance of 119.65 feet to a 1/2" iron pin found uncapped in the south line of the north half of the southeast quarter of Section 28;

thence, with said quarter-quarter section line, North 89°53'42" West a distance of 1,305.40 feet to the **POINT OF BEGINNING**;

containing 35.055 acres, more or less, being part of Parcel No. 100004330000.

Subject to all legal right-of-ways, easements, restrictions, reservations, and zoning regulations of record.

Subject to the right-of-way of Township Road No. 44 (Walnut Dowler Road 60').

Subject to the 100-year Flood Plain restrictions, if applicable.

All iron pins set are 5/8" x 30" rebar with a 1 1/4" plastic cap and labeled "Biedenbach Surveying, LLC. PS 7881".

The bearings in this description are for angle calculations only and are based on the west line of the northwest quarter of the southeast quarter of Section 28 used as an assumed bearing of North 00°17'39" East.

A plat of the above-described survey has been submitted for file at the County Engineer's Office.

The above description prepared by Gregory A. Biedenbach, Ohio Registered Surveyor No. 7881, based on information obtained from an actual field survey of April 27, 2022. Said survey being subject to any facts that may be disclosed in a full and accurate title search.

Prior Deed: Official Records Volume 713, Page 642.

Date

Gregory A. Biedenbach Ohio Registered Surveyor

No. 7881.

Cc: Survey File: GB-3727F

APPROVED MATHEMATICALLY
Hocking County Engineer's Office
By: Date: MOSD & Y. 7022

Filed Hocking County Auditor's Office

Frank Nelson

May 19, 2022

GREGORY A. BIEDENBACH

S-7881

RECEIVED

MAY 1 6 2022

Description of Parcel # 4 (32.447 Acres)

The following described parcel is a new split out of a 114.4106 acres (deed) 113.770 acres (survey) as conveyed to JBH Investments LLC. by Official Records Volume 713, Page 642 of the Hocking County Recorder's Office.

Situated in the State of Ohio, County of Hocking, Township of Marion, being in the east half of Section 28, Range 17 West, Township 15 North, of "The Congress Lands East of the Scioto River", and bounded and described as follows:

BEGINNING at a 1/2" iron pin found with an illegible plastic cap at the southwest corner of the north half of the southeast quarter of Section 28 (Note: Reference bearing on the west line of the northwest quarter of the southeast quarter of Section 28 used as North 00°17'39" East.);

thence, from said Point of Beginning with the west line of the southeast quarter, North 00°17'39" East a distance of 971.82 feet to a point in the center of Township Road No. 44 (Walnut Dowler Road), passing through a 5/8" iron pin found with a plastic cap inscribed "Seymour 6044" at a distance of plus 826.15 feet and passing through a 5/8" iron pin set at a distance of plus 941.80 feet, respectively;

thence, with the center of Township Road No. 44, the following 11 courses:

- 1. South 87°41'40" East a distance of 46.24 feet to a point;
- 2. thence North 83°58'48" East a distance of 221.73 feet to a point;
- 3. thence North 84°47'48" East a distance of 227.96 feet to a point;
- 4. thence North 83°49'17" East a distance of 266.96 feet to a point;
- 5. thence North 83°21'03" East a distance of 149.16 feet to a point;
- 6. thence North 88°57'37" East a distance of 99.08 feet to a point;
- 7. thence North 83°12'48" East a distance of 125.72 feet to a point;
- 8. thence North 88°22'01" East a distance of 71.23 feet to a point;
- 9. thence South 71°16'12" East a distance of 115.07 feet to a point;
- 10. thence South 82°01'42" East a distance of 25.84 feet to a point;
- 11. thence South 51°03'03" East a distance of 38.01 feet to a point;

thence, leaving the road, South 00°24'41" East a distance of 1,016.69 feet to a 5/8" iron pin set in the south line of the north half of the southeast quarter, passing through two 5/8" iron pins set at distances of plus 38.24 feet and plus 138.24 feet, respectively;

thence, with said quarter-quarter section line, North 89°53'42" West a distance of 1,378.82 feet to the **POINT OF BEGINNING**;

containing 32.447 acres, more or less, being part of Parcel No. 100004330000.

Subject to all legal right-of-ways, easements, restrictions, reservations, and zoning regulations of record.

Page 2 of 2 Description of Parcel # 4 (32.447 Acres)

Subject to the right-of-way of Township Road No. 44 (Walnut Dowler Road 60').

Subject to the 100-year Flood Plain restrictions, if applicable.

All iron pins set are $5/8" \times 30"$ rebar with 1 1/4" plastic cap and labeled "Biedenbach Surveying, LLC. PS 7881".

The bearings in this description are for angle calculations only and are based on the west line of the northwest quarter of the southeast quarter of Section 28 used as an assumed bearing of North 00°17'39" East.

A plat of the above-described survey has been submitted for file at the County Engineer's Office.

The above description prepared by Gregory A. Biedenbach, Ohio Registered Surveyor No. 7881, based on information obtained from an actual field survey of April 27, 2022. Said survey being subject to any facts that may be disclosed in a full and accurate title search.

Prior Deed: Official Records Volume 713, Page 642.

Date

Gregory A. Biedenbach

Ohio Registered Surveyor

No. 7881.

Cc: Survey File: GB-3727F

APPROVED MATHEMATICALLY
Hocking County Engineer's Office

Date: MOS D.16 Y. 2022

Filed Hocking County Auditor's Office

Frank Nelson

May 19, 2022

GREGORY A.

BIEDENBACH

S-7881

RECEIVED

MAY 1 6 2022