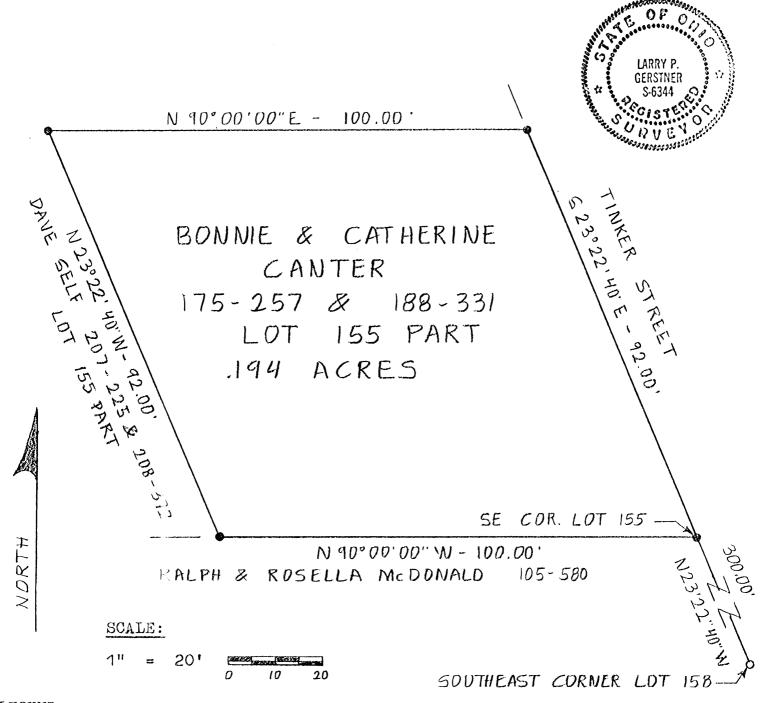
PLAT OF .194 ACRE TRACT FOR CATHERINE CANTER (Ward 4)

MURRAY CITY

Situated in Ward Township, Hocking County, Ohio; being part of Lot 155 of the Adams Addition to the Village of Murray City as recorded in Village Plat Book 2, Page 143, Hocking County Recorder's Office; and being part of Section 4, Township 13, Range 15.



#### LEGEND:

1/2" iron pin in concrete found 5/8" iron pin with 1-1/4" plastic

ID cap set

#### REFERENCES:

Tax maps Deed descriptions Previous surveys Existing monumentation Platted subdivision

#### REFERENCE BEARING:

South line of Lot 155 as North 90 degrees 00 minutes 00 seconds West.

I hereby certify that an actual survey was made under my supervision of the premises shown hereon on the 18th day of May, 1990 and that the plat is a correct representation of the premises as described by said survey.

Approved - Mathematically Hocking County Engineer's office By Affect 5 -23-90

Registered 6344

Survey by:

Larry P. Gerstner - Engineering and Surveying 119 West Main St., Logan, Ohio 43138

Situated in Ward Township, Hocking County, Ohio; being part of Lot 155 of the Adams Addition to the Village of Murray City as recorded in Village Plat Book 2, Page 143, Hocking County Recorder's Office; being part of Section 4, Township 13, Range 15; and being more particularly described as follows:

Commencing for reference at a 1/2" iron pin in concrete found at the Southeast corner of Lot 158 of said Adams Addition to Murray City: thence with the East lines of Lots 158, 157, and 156 North 23 degrees 22 minutes 40 seconds West a distance of 300.00 feet to a 5/8" iron pin set at the Southeast corner of Lot 155 and being the point of Beginning of the tract of land to be described;

thence with the South line of Lot 155 North 90 degrees 00 minutes 00 seconds West a distance of 100.00 feet to a 5/8" iron pin set;

thence leaving the South line of Lot 155 North 23 degrees 22 minutes

40 seconds West a distance of 92.00 feet to a 5/8" iron pin set; thence North 90 degrees 00 minutes 00 seconds East a distance 100.00 feet to a 5/8" iron pin set on the East line of Lot 155;

thence with the East line of Lot 155 South 23 degrees 22 minutes 40 seconds East a distance of 92.00 feet to the point or beginning containing 194 acres more or less, subject to any public and private easements of record.

The above .194 acre survey is intended to describe part of Lot 155 of the Adams Addition to Murray City as deeded to Bonnie and Catherine Canter deed reference Volumes 175 and 188. Pages 257 and 331. Hocking County Recorder's Office. This survey was based upon information obtained from tax maps, deed descriptions. \previous surveys, existing monumentation, and a platted subdivision. The reference bearing for this survey is the South line of Lot 155 as North 90 degrees 00 minutes (0) seconds West. All iron pins set by this survey are capped by a 1-1/4" plastic identification cap. The above described property was surveyed by Larry P. Gerstner, Ohjo Registered Surveyor No. 6344, on May 18, 1990.

Jany P-Vershor

OF ON IARRY P GERSTNER S-6344 O

Approved - Mathematically Hocking County Engineer's office By M Mudate 5-23-90

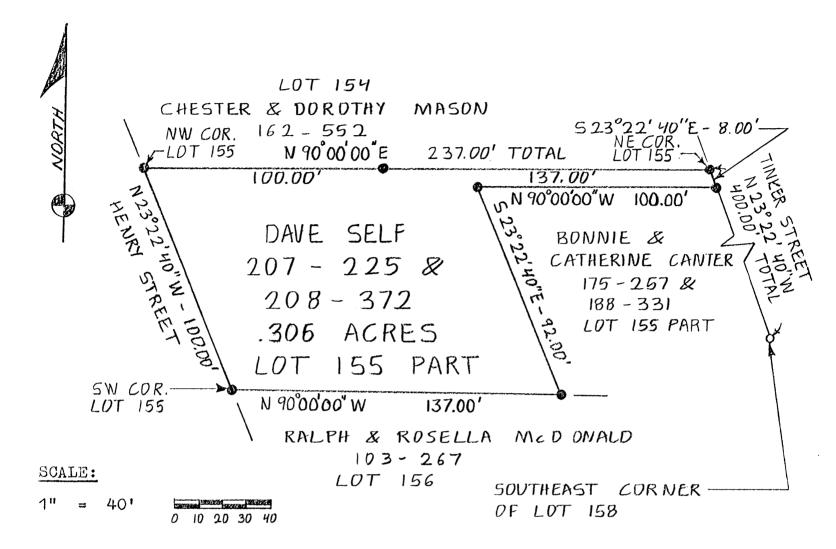
Survey by:

Larry P. Gerstner - Engineering and Surveying 119 West Main Street, Logan, Ohio 43138 385-4260

PLAT OF .306 ACRE TRACT FOR DAVE SELF

MURRAY (Ward4)

Situated in Ward Township, Hocking County, Ohio; being part of Lot 155 of the Adams Addition to the Village of Murray City as recorded in Village Plat Book 2, Page 143, Hocking County Recorder's Office; and being part of Section 4, Township 13, Range 15.



#### LEGEND:

1/2" iron pin in concrete found 5/8" iron pin with 1-1/4" plastic ID cap set

#### REFERENCES:

Tax maps Deed descriptions Previous surveys Existing monumentation Platted subdivision

#### REFERENCE BEARING:

South line of Lot 155 as North 90 degrees 00 minutes 00 seconds West.

I hereby certify that an actual survey was made under my supervision of the premises shown hereon on the 18th day of May, 1990 and that the plat is a correct representation of the premises as described by said survey.

smesosassissis OF

Approved - Mathematically Hocking County Engineer's office 711AW Date 5-23

Survey by:

Larry P. Gerstner - Engineering and Surveying 119 West Main St., Logan, Ohio 43138 385-4260

Situated in Ward Township, Hocking County, Ohio; being part of Lot 155 of the Adams Addition to the Village of Murray City as recorded in Village Plat Book 2, Page 143, Hocking County Recorder's Office; being part of Section 4, Township 13, Range 15; and being more particularly described as follows:

Commencing for reference at a 1/2" iron pin in concrete found at the Southeast corner of Lot 158 of said Adams Addition to Murray City: thence with the East lines of Lots 158, 157, 156 and 155 North 23 degrees 22 minutes 40 seconds West a distance of 400.00 feet to a 5/8" iron pin set at the Northeast corner of Lot 155 and being the point of Beginning of the tract of land to be described;

thence with the East line of Lot 155 South 23 degrees 22 minutes seconds East a distance of 8.00 feet to a 5/8" iron pin set;

thence leaving the East line of Lot 155 North 90 degrees 00 minutes 00 seconds West a distance of 100.00 feet to a 5/8" iron pin set; thence South 23 degrees 22 minutes 40 seconds East a distance or

92.00 feet to a 5/8" iron pin set on the South line of Lot 155;

thence with the South line of Lot 155 North 90 degrees 00 minutes 00 seconds West a distance of 137.00 feet to a 5/8" iron pin set at the Southwest corner of Lot 155:

thence with the West line of Lot 155 North 23 degrees 22 minutes 40 seconds West a distance of 100.00 feet to a 5/8" iron pin set at the Northwest corner of Lot 155;

thence with the North line of Lot 155 North 90 degrees 00 minutes 00 seconds East a distance of 237.00 feet to the point of beginning, passing a 5/8" iron pin set at a distance of 100.00 feet, and containing .300 acres more or less, subject to any public and private easements or record.

The above .306 acre survey is intended to describe part of Lot 155 of the Adams Addition to Murray City as deeded to Dave Self deed reference Volumes 207 and 208, Pages 225 and 372, Hocking County Recorder's Office. This survey was based upon information obtained from tax maps, deed descriptions, previous surveys, existing monumentation, and a platted subdivision. The reference bearing for this survey is the South line of Lot 155 as North 90 degrees 00 minutes 00 seconds West. All iron pins set by this survey are capped by a 1-1/4" plastic identification cap. The above described property was surveyed by Larry tne. Andria Control of the P. Gerstner, Ohio Registered Surveyor No. 6344, on May 18, 1990. INTERIOR OF ONE

Approved - Mathematically Hocking County Engineer's office By 7114W Date 5-23-90

LARRY P. GERSTNER S-6344

Survey by:

Jany P. Versto

UNVEYO ELDOSOSSHAININGERING Larry P. Gerstner - Engineering and Surveying 119 West Main Street, Logan, Ohio 43138 385-4260

MURRAY CITY

Situated in Ward Township, Hocking County, Ohio; being the South half of Lot 154 of the Adams Addition to the Village of Murray City as recorded in Village Plat Book 2, Page 143, Hocking County Recorder's Office; and being part of Section 4, Township 13, Range 15.

LARRY P. GERSTNER The HOLD CONTROL

McCLELLAND 159-623 ROBERT LOT 154 PART

N90°00'00"E - 237.00"

CHESTER & DDROTHY MASON LOT 154 PART 162-552 .250 ACRES

100.00'

LOT 154 137.00'

SE COR.

N 90°00'00"W - 237.00' TOTAL

LOT 155

2*08 -* 372 SELF 207-225 & DAVID

SCALE:

工 12

ON

SW CDR LOT 154

0 10 20 30 40

LEGEND:

1/2" iron pin in concrete found

5/8" iron pin with 1-1/4"

plastic ID cap set X marked in concrete sidewalk

REFERENCES:

Tax maps Deed descriptions Previous surveys

Existing monumentation Platted subdivision

#### REFERENCE BEARING:

South line of Lot 154 as North 90 degrees 00 minutes 00 seconds West.

Approved - Mathematically Hocking County Engineer's office By MAN Date 5-23-90

I hereby certify that an actual survey was made under my supervision of the premises shown hereon on the 18th day of May, 1990 and that the plat is a correct representation of the premises as described by said survey.

Survey by:

Larry P. Gerstner - Engineering and Surveying 119 West Main St., Logan, Ohio 43138

(0) CORNER Situated in Ward Township, Hocking County, Ohio; being the South half of Lot 154 of the Adams Addition to the Village of Murray City as recorded in Village Plat Book 2, Page 143, Hocking County Recorder's Office; being part of Section 4, Township 13, Range 15; and being more particularly described as follows:

Commencing for reference at a 1/2" iron pin in concrete found at the Southeast corner of Lot 158 of said Adams Addition to Murray City; thence with the East lines of Lots 158, 157, 156 and 155 North 23 degrees 22 minutes 40 seconds West a distance of 400.00 feet to a 5/8" iron pin set at the Southeast corner of Lot 154 and being the point of Beginning of the tract of land to be described;

thence with the South line of Lot 154 North 90 degrees 00 minutes 00 seconds West a distance of 237.00 feet to a 5/8" iron pin set and passing a 5/8" iron pin set at a distance of 137.00 feet;

thence with the West line of Lot 154 North 23 degrees 22 minutes 40 seconds West a distance of 50.00 feet to a 5/8" iron pin set;

thence leaving the West line of Lot 154 North 90 degrees 00 minutes 00 seconds East a distance of 237.00 feet to an X marked in a concrete sidewalk on the East line of Lot 154;

thence with the East line of Lot 154 South 23 degrees 22 minutes 40 seconds East a distance of 50.00 feet to the point of beginning containing .250 acres more or less, subject to any public and private easements of record.

The above .250 acre survey is intended to describe the South half of Lot 154 of the Adams Addition to Murray City as deeded to Chester and Dorothy Mason deed reference Volume 162, Page 552, Hocking County Recorder's Office. This survey was based upon information obtained from tax maps, deed descriptions, previous surveys, existing monumentation, and a platted subdivision. The reference bearing for this survey is the South line of Lot 154 as North 90 degrees 00 minutes 00 seconds West. All iron pins set by this survey are capped by a 1-1/4" plastic identification cap. The above described property was surveyed by Larry P. Gerstner, Ohio Registered Surveyor No. 6344, on May 18, 1990.

Approved - Mathematically Hocking County Engineer's office

GERSTNER

Sean and AV

By 74 461 Date 5-23-90

Survey by:

Larry P. Gerstner - Engineering and Surveying 119 West Main Street, Logan, Ohio 43138 385-4260 BEING A PART OF LOT NO. /A & NO. 15 OF THE WATKING ADDITION TO THE VILLAGE OF MURRAY CITY, AND PART OF RESERVE "A" OF SAID VILLAGE, SEC. A, WARD TWP, ACCKING CO., ONTO

J. SIMON VOL. 103, 96.31 CHARLES ROBERTS A2.16 VOL. 110, 86.168 (SEFENE X 5 VOL. 195, 96.118 140.25 582° 25' 00"W C. ROBSON YOL. 158, 96,215 25,85 \*Approved - Mathematically Only **Recking County Engineer's office** Date 2-19 27 Need Desc. Prior to Transfer

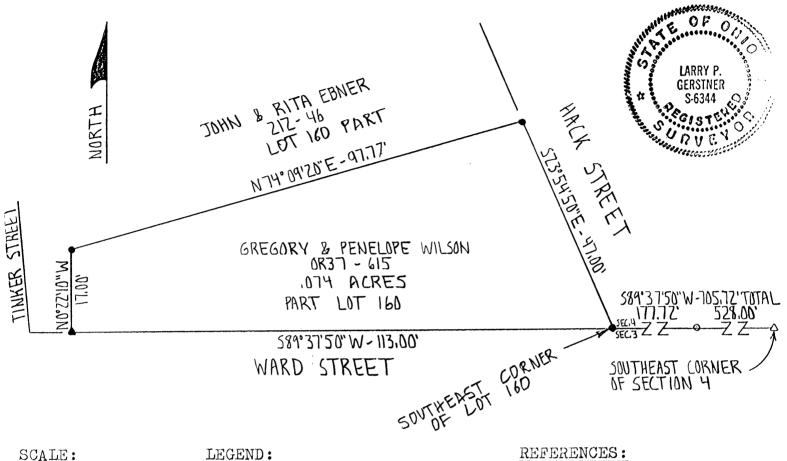
SCALE:)"=30" 0 = 1/2" SROW PIN (SET)

SURVEYED & PLANTED BY:

MIN RECOSTERED SURVEYOR NO. 6803



Situated in Ward Township, Hocking County, Ohio; being part of Lot 160 of the Adams Addition to the Village of Murray City as recorded in Village Plat Book 2, Page 143; and being part of Section 4, Township 13, Range 15.



OKTIE.		דוותחווד	
) "I =	20'	۵ 1-1	

20

- 1/2" iron pipe in concrete found
- ∘ 5/8" iron pin with 1¼" plastic ID cap no. LPG-6344 previously set
- 5/8" iron pin with 1¼" plastic ID cap no. LPG-6344 set
- PK nail set

#### REFERENCES:

Tax maps Deed descriptions Previous surveys Existing monumentation Subdivision plats Existing public roads

#### REFERENCE BEARING:

10

The South line of Section 4 as South 89 degrees 37 minutes 50 seconds West.

I hereby certify that an actual survey was made under my supervision of the premises shown hereon on the 16th day of March, 1995 and that the plat is a correct representation of the premises as described by said survey.

Approved Mathematically \* Hocking County Engineer's office Date 3-22-45 \* ExiGTING TEACT

Registered Surveyor no. 6344

Survey by:

Larry P. Gerstner - Engineering and Surveying 119 West Main St., Logan, Ohio 43138

Situated in Ward Township, Hocking County, Ohio; being part of Lot 160 of the Adams Addition to the Village of Murray City as recorded in Village Plat Book 2, Page 143; being part of Section 4, Township 13, Range 15; and being more particularly described as follows:

Commencing for reference at a 1-1/2" iron pipe in concrete found at the Southeast corner of Section 4; thence with the South line of Section 4 South 89 degrees 37 minutes 50 seconds West a distance of 705.72 feet to a 5/8" iron pin set at the Southeast corner of Lot 160 of Murray City, passing a 5/8" iron pin previously set at a distance of 528.00 feet and being the point of Beginning of the tract of land to be described;

thence continuing with the South line of Section 4 and the South line of Lot 160 of Murray City South 89 degrees 37 minutes 50 seconds West a distance of 113.00 feet to a PK nail set in the pavement of Ward Street;

thence leaving the South line of Section 4 and the South line of Lot 160 of Murray City North 0 degrees 22 minutes 10 seconds West a distance of 17.00 feet to a 5/8" iron pin set;

thence North 74 degrees 09 minutes 20 seconds East a distance of 97.77 feet to a 5/8" iron pin set on the East line of Lot 160 of Murray City:

thence with the East line of Lot 160 of Murray City South 23 degrees 54 minutes 50 seconds East a distance of 47.00 feet to the point of beginning containing .074 acres more or less, subject to any public or private easements of record.

The above .074 acre survey is intended to describe part of Lot 160 of Murray City as deeded to Gregory and Penelope Wilson, deed reference Volume OR 37, Page 615, Hocking County Recorder's Office. This survey was based upon information obtained from tax maps, deed descriptions, previous surveys, existing monumentation, subdivision plats, and existing public roads. The reference bearing for this survey is the South line of Section 4 as South 89 degrees 37 minutes 50 seconds West. All iron pins set by this survey or previously set are capped by a 1-1/4" plastic identification cap labeled LPG-6344. The above described property was surveyed by Larry P. Gerstner, Ohio Registered Surveyor No. 6344, on March 16, 1995.

Approved Mathematically \*
Hocking County Engineer's office
By April Date 3-22 15

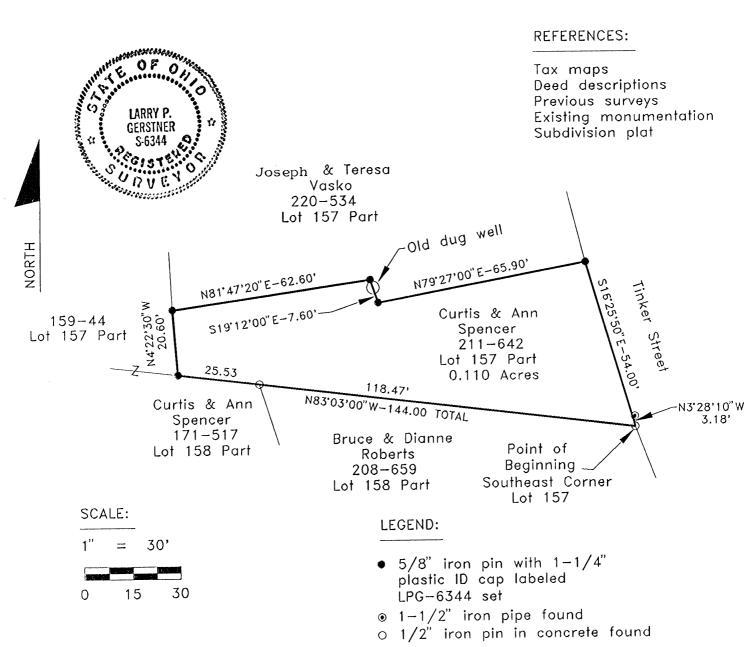
\* Existing Truct

Survey by:

Larry P. Gerstner - Engineering and Surveying 119 West Main Street, Logan, Ohio 43138 385-4260

#### PLAT OF A 0.110 ACRE TRACT FOR CURTIS AND ANN SPENCER

Situated in Ward Township, Hocking County, Ohio; being part of Lot 157 of the Adams Addition to the Village of Murray City as recorded in Village Plat Book 2, Page 143; being part of Section 4, Township 13, Range 15.



#### REFERENCE BEARING:

The South line of Lot 157 of Murray City as South 83 degrees 03 minutes 00 seconds West.

I hereby certify that an actual survey was made under my supervision of the premises shown hereon on the 19th day of April, 1995 and that the plat is a correct representation of the premises as described by said survey.

Approved Mathematically

Hocking County Engineer's office

Registered Surveyor No. 6344

Survey by: By August P. Gerstner - Engineering and Surveying 119 West Main St., Logan, Ohio 43138 385-4260

Situated in Ward Township, Hocking County, Ohio; being part of Lot 157 of the Adams Addition to the Village of Murray City as recorded in Village Plat Book 2, Page 143; being part of Section 4, Township 13,

Range 15; and being more particularly described as follows:

Beginning at a 1/2" iron pin in concrete found at the Southeast corner of Lot 157 of Murray City, from which a 1-1/2" iron pipe found bears North 3 degrees 28 minutes 10 seconds West at a distance of 3.18

feet;

thence with the South line of Lot 157 of Murray City North 83 degrees 03 minutes 00 seconds West a distance of 144.00 feet to a 5/8" iron pin set and passing a 1/2" iron pin in concrete found at a distance of 118.47 feet;

thence leaving the South line of Lot 157 of Murray City North 4 degrees 22 minutes 30 seconds West a distance of 20.60 feet to a 5/8" iron pin set;

thence North 81 degrees 47 minutes 20 seconds East a distance of

62.60 feet to a 5/8" iron pin set;

thence South 19 degrees 12 minutes 00 seconds East a distance of 7.60 feet to a 5/8" iron pin set and passing through the center of an old dug well;

thence North 79 degrees 27 minutes 00 seconds East a distance of 65.90 feet to a 5/8" iron pin set on the East line of Lot 157 of Murray

City;

thence with the East line of Lot 157 of Murray City South 16 degrees 25 minutes 50 seconds East a distance of 54.00 feet to the point of beginning containing .110 acres more or less, subject to any public or

private easements of record.

The above .110 acre survey is intended to describe part of Lot 157 of Murray City as deeded to Curtis and Ann Spencer, deed reference Volume 211, Page 642, Hocking County Recorder's Office. This survey was based upon information obtained from tax maps, deed descriptions, previous surveys, existing monumentation, and a subdivision plat. The reference bearing for this survey is the South line of Lot 157 of Murray City as South 83 degrees 03 minutes 00 seconds West. All iron pins set by this survey are capped by a 1-1/4" plastic identification cap labeled LPG-6344. The above described property was surveyed by Larry P. Gerstner, Ohio Registered Surveyor No. 6344, on April 19, 1995.

LARRY P.
GERSTNER
S-6344
S-634

Approved Mathematically Hocking County Engineer's office MAN Date 4-20-45

Survey by:

Larry P. Gerstner - Engineering and Surveying 119 West Main Street, Logan, Ohio 43138

WARD 4 Murray City


BEING A PART OF LOT NO. 158 OF THE ADAMS ADDITION TO THE VILLAGE OF MURRAY CITY, SEC. A, WARD TWP, HOCKING CO., ONTO

SCALE: 1"=50' 0 = 1/2" JRON PIN(S) W/ID CAP · 入しら。40'43"W 54.00' C. SPENCER 118.50 102.171, Pcs. 517 VOL. 169, PG. 175 582.18 00"E 118.50 CAMPLES ROSERS VOL. 42, 86, 45 0.3646 ACRES N85°18'00"W 237.00 R. MACKEE VOL. 109, PG. 332 SEC. A SEC. 3 \* Approved - Mathematically Only Hocking County Engineer's office By 11 Date 2-19-Need Pesc. Prior Date 2-17-87

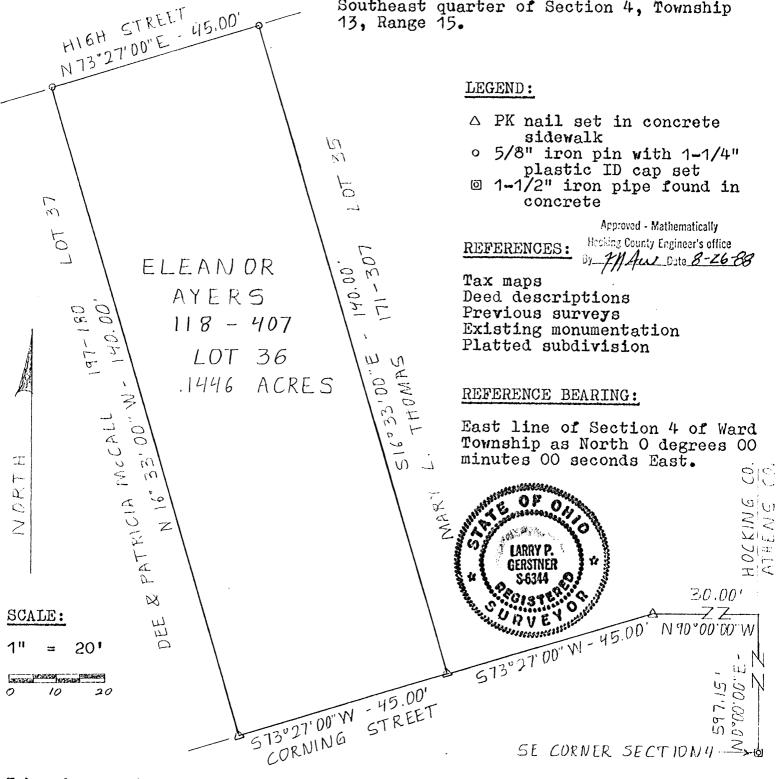
SURVEYED È PLATED BY:

to transfer

ONTO RESTITUED SURVEYOR NO. 6-803



Situated in Ward Township, Hocking County, Ohio; being all of Lot 36 of the Watkins Addition to the Village of Murray City as recorded in Village Plat Book 1, Pages 87 and 88, Hocking County Recorder's Office; being part of the Southeast quarter of Section 4, Township



I hereby certify that an actual survey was made under my supervision of the premises shown hereon on the 24th day of August, 1988 and that the plat is a correct representation of the premises as described by said survey.

Registered Surveyor No. 6344

Survey by:

Larry P. Gerstner - Engineering and Surveying 119 West Main St., Logan, Ohio 43138 385-4260

Situated in Ward Township, Hocking County, Ohio; being all of Lot 36 of the Watkins Addition to the Village of Murray City as recorded in Village Plat Book 1, Pages 87 and 88, Hocking County Recorder's Office; being part of the Southeast quarter of Section 4, Township 13, Range 15; and being more particularly described as follows:

Commencing for reference at a 1-1/2" iron pipe found in concrete at the Southeast corner of Section 4 of Ward Township; thence with the East Section line of said Section 4 North 0 degrees 00 minutes 00 seconds East a distance of 597.15 feet to a point; thence leaving said East Section line North 90 degrees 00 minutes 00 seconds West a distance of 30.00 feet to a PK nail set in a concrete sidewalk at the Southeast corner of Lot 35; thence South 73 degrees 27 minutes 00 seconds West a distance of 45.00 feet to a PK nail set in a concrete sidewalk at the Southeast corner of Lot 36 and being the point of Beginning of the tract of land to be described; thence with the South line of Lot 36 South 73 degrees 27 minutes 00 seconds West a distance of 45.00 feet to a PK nail set in a concrete sidewalk at the Southwest corner of Lot 36; thence with the West line of Lot 36 North 16 degrees 33 minutes 00 seconds West a distance of 140.00 feet to a 5/8" iron pin set at the Northwest corner of Lot 36; thence with the North line of Lot 36 North 73 degrees 27 minutes 00 seconds East a distance of 45.00 feet to a 5/8" iron pin set at the Northeast corner of Lot 36; thence with the East line of Lot 36 South 16 degrees 33 minutes 00 seconds East a distance of 140.00 feet to the point of beginning containing .1448 acres more or less, subject to any public and private essements of record.

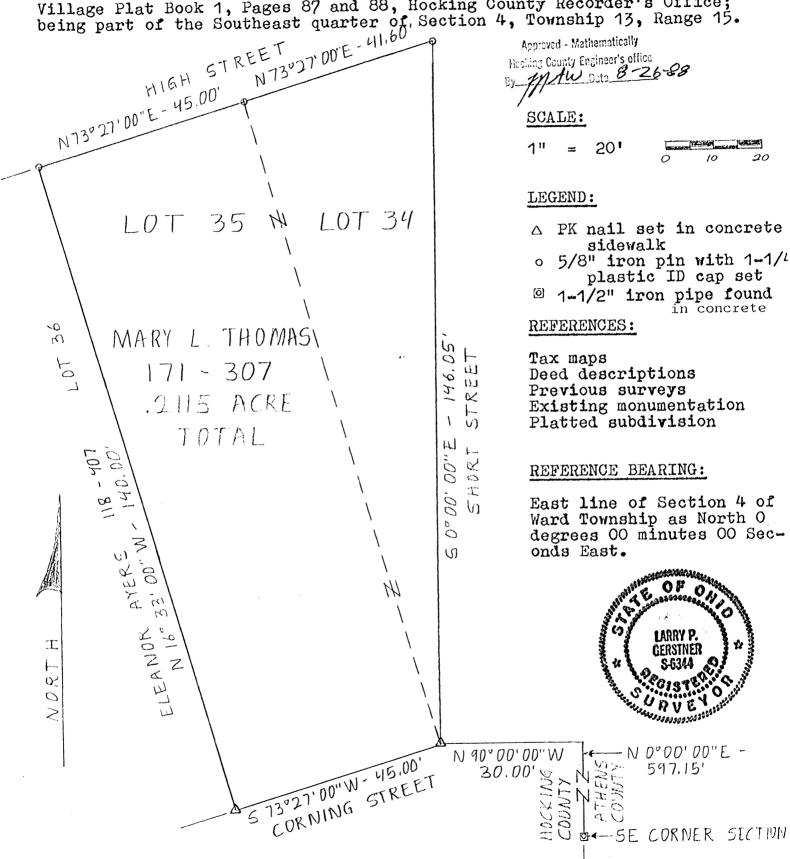
The above .1446 acre survey is intended to describe all of Lot 36 as deeded to Eleanor Ayers, deed reference Volume 118, Page 407, Hocking County Recorder's Office. This survey was based upon information obtained from tax maps, deed descriptions, previous surveys, existing monumentation, and a platted subdivision. The reference bearing for this survey is the East line of Section 4 of Ward Township as North Ø degrees ØØ minutes ØØ seconds East. All iron pins set by this survey are capped by a 1-1/4" plastic identification cap. The above described property was surveyed by Larry P. Gerstner, Ohio Registered Surveyor No. 6344, on August 24, 1988.

LARRY P.
GERSTNER
S-6344

Survey by:

Larry P. Gerstner - Engineering and Surveying 118 West Main Street, Logan, Ohio 43138 385-4260 PLAT OF .2115 ACRE LOTS 34 AND 35 OF MURRAY CITY FOR MARY THOMAS 1076 24+35

Situated in Ward Township, Hocking County, Ohio; being all of Lots 34 and 35 of the Watkins Addition to the Village of Murray City as recorded in Village Plat Book 1, Pages 87 and 88, Hocking County Recorder's Office; being part of the Southeast quarter of Section 4, Township 13, Range 15.



I hereby certify that an actual survey was made under my supervision of the premises shown hereon on the 24th day of August, 1988 and that the plat is a correct representation of the premises as described by said survey.

Registered Surveyor No. 634

Situated in Ward Township, Hocking County, Ohio; being all of Lots 34 and 35 of the Watkins Addition to the Village of Murray City as recorded in Village Plat Book 1, Pages 87 and 88, Hocking County Recorder's Office; being part of the Southeast quarter of Section 4, Township 13, Range 15; and being more particularly described as follows:

Commencing for reference at a 1-1/2' iron pipe found in concrete Southeast corner of Section 4 of Ward Township; thence with the East Section line of said Section 4 North Ø degrees Ø0 minutes Ø0 seconds East a distance of 597.15 feet to a point; thence leaving said East Section line North 30 degrees 00 minutes 00 seconds West a distance of 30.00 feet to a PK nail set in a concrete sidewalk at the Southeast corner of Lot 35 and the South of Lot 34, and being the point of Beginning of the tract of land described; thence with the South line of .ot 35 South 73 degrees 27 minutes 00 seconds West a distance of 45.00 feet to  $\alpha$  PK nail set in a concrete - sidewalk at the Southwest corner of Lot 35; thence with the West line of Lot 35 North 16 degrees 33 minutes 00 seconds West a distance of 140.00 feet to a 5/8" iron pin set at the Northwest corner of Lot 35% thence with the North line of Lot 35 North 73 degrees 27 minutes 00 seconds East a distance of 45.00 feet to a 5/8" iron pin set at the Northeast corner of Lot 35 and the Northwest corner of Lot 34; thence with the North line of Lot 34 North 73 degrees 27 minutes 00 seconds East a distance of 41.60 feet to a 5/8" iron pin set at the Northeast corner of Lot 34; thence with the East line of Lot 34 South 0 degrees 00 minutes 00 seconds East a distance of 146.05 feet to the point of beginning containing .2115 acres more or less, subject to any public and private easements of record.

The above .2115 acre survey is intended to describe all of Lots 34 and 35 as deeded to Mary L. Thomas, deed reference Volume 171, Page 307, Hocking County Recorder's Office. This survey was based upon information obtained from tax maps, deed descriptions, previous surveys, existing monumentation, and a platted subdivision. The reference bearing for this survey is the East line of Section 4 of Ward Township as North 0 degrees 00 minutes 00 seconds East. All iron pins set by this survey are capped by a 1-1/4" plastic identification cap. The above described property was surveyed by Larry P. Gerstner, Ohio Registered Surveyor No. 6344, on August 24, 1988.

Jamy P. Verster

LARRY P.
GERSTNER
S 6344

O 1 S T E

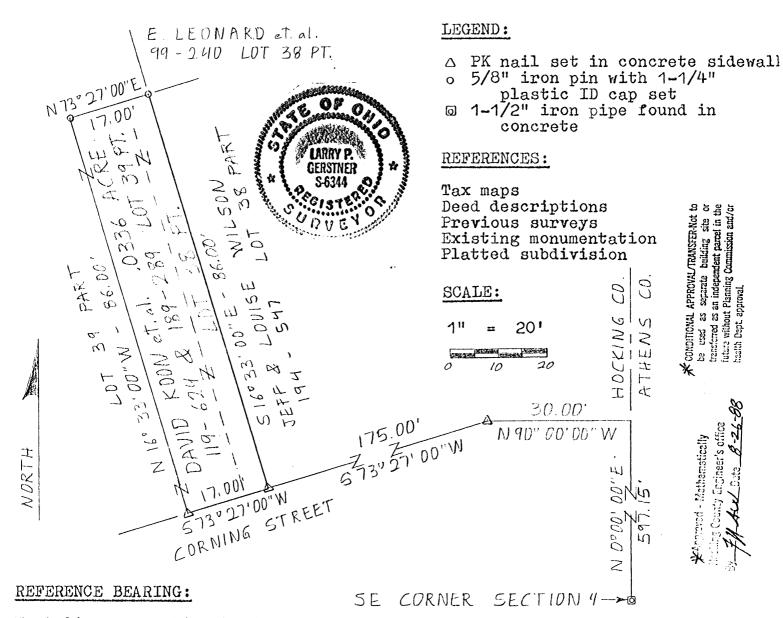
Approved - Mathematically
Hecking County Engineer's office
By FMA-1 Data 8-26-88

Survey by:

Larry P. Gerstner - Engineering and Surveying 118 West Main Street, Logan, Ohio 43138 385-4260 PLAT OF .0336 ACRE PART OF LOTS 38 AND 39 OF MURRAY CITY FOR JEFF AND LOUISE WILSON

MUKRAY CITY LOTS 38+39 Ward4

Situated in Ward Township, Hocking County, Ohio; being part of Lots 38 and 39 of the Watkins Addition to the Village of Murray City as recorded in Village Plat Book 1, Pages 87 and 88, Hocking County Recorder's Office; being part of the Southeast quarter of Section 4, Township 13, Range 15.



East line of Section 4 of Ward Township as North O degrees 00 minutes 00 seconds East.

I hereby certify that an actual survey was made under my supervision of the premises shown on the 24th day of August, 1988 and that the plat is a correct representation of the premises as described by said survey.

Registered Surveyor No. 6344

Survey by: Larry P. Gerstner - Engineering and Surveying 119 West Main St., Logan, Ohio 43138 385-4260

### SURVEY DESCRIPTION OF .0336 ACRE PART OF LOTS 38 AND 39 OF MURRAY CITY FOR JEFF AND LOUISE WILSON

Situated in Ward Township, Hocking County, Ohio; being part of Lots and 39 of the Watkins Addition to the Village of Murray City as recorded Village Plat Book 1, Pages 87 and 88, Hocking County Recorder's Office; part of the Southeast quarter of Section 4, Township 13, Range 15; and being more particularly described as follows:

Commencing for reference at a 1-1/2" iron pipe found in concrete Southeast corner of Section 4 of Ward Township; thence with the East Section line of said Section 4 North Ø degrees ØØ minutes ØØ seconds East a distance of 597.15 feet to a point; thence leaving said East Section line North degrees 00 minutes 00 seconds West a distance of 30.00 feet to a PK in a concrete sidewalk at the Southeast corner of Lot 35; thence degrees 27 minutes 00 seconds West a distance of 175.00 feet to a PK nail set in a concrete sidewalk on the South line of Lot 38 and being the point Beginning of the tract of land to be described; thence with the South line Lots 38 and 39 South 73 degrees 27 minutes 00 seconds West a distance of 17.00 feet to a PK nail set in a concrete sidewalk; thence North 16 degrees minutes 00 seconds West a distance of 86.00 feet to a 5/8" iron pin set; thence North 73 degrees 27 minutes 00 seconds East a distance of 17.00 feet to a 5/8" iron pin set; thence South 16 degrees 33 minutes 00 seconds East a distance of 86.00 feet to the point of beginning containing .0336 acres or less, subject to any public and private easements of record.

The above .0336 acre survey is intended to describe part of Lots 38 33 as deeded to David Koon et. al., deed reference Volumes 113 and 189, Pages 624 and 289, Hocking County Recorder's Office. This survey was based upon information obtained from tax maps, deed descriptions, previous surveys, existing monumentation, and a platted subdivision. The reference bearing for this survey is the East line of Section 4 of Ward Township as North Ø degrees 00 minutes 00 seconds East. All iron pins set by this survey are capped by a 1-1/4" plastic identification cap. The above described property was surveyed by Larry P. Gerstner, Ohio Registered Surveyor No. 6344, on August 24, 1988.

Xany 1

Larry P.

Approved - Mathematically incling County Engineer's office

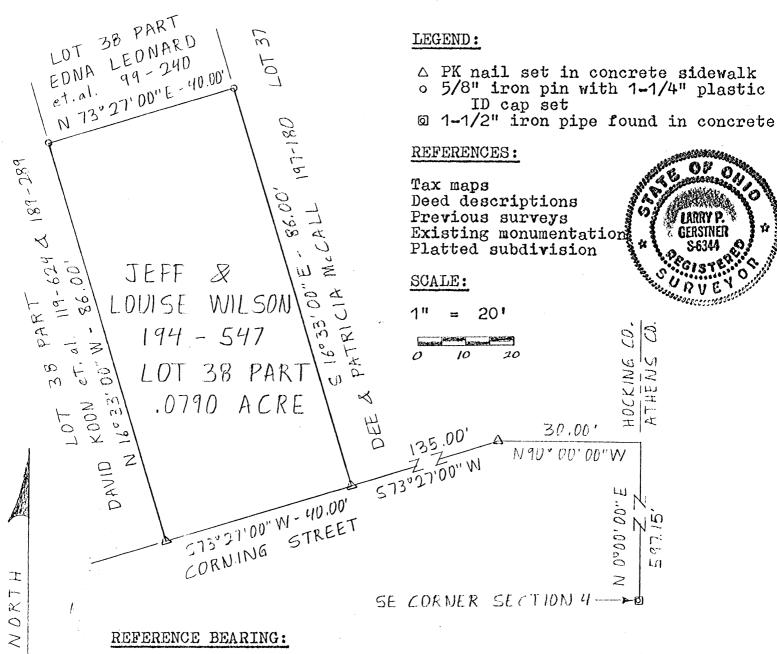
CONDITIONAL APPROVALITRANSFER-Not to be used as secarate building site or transferred as an independent parcel in the future without Planning Commission and/or

health Dept. approval.

Survey by: Larry P. Gerstner - Engineering and Surveying 113 West Main Street, Logan, Ohio 43138

PLAT OF .0790 ACRE PART OF LOT 38 OF MURRAY CITY FOR JEFF AND LOUISE WILSON LOT 38/4

Situated in Ward Township, Hocking County, Ohio; being part of Lot 38 of the Watkins Addition to the Village of Murray City as recorded in Village Plat Book 1, Pages 87 and 88, Hocking County Recorder's Office; being part of the Southeast quarter of Section 4, Township 13, Range 15.



East line of Section 4 of Ward Township as North O degrees 00 minutes 00 seconds East.

I hereby certify that an actual survey was made under my supervision of the premises shown hereon on the 24th day of August, 1988 and that the plat is a correct representation of the premises as described by said survey.

1976 - Mathematically
1987 - Au Caunty Engineer's office
1987 - Au Date 8 - 26 - 88

Registered Surveyor No. 6344

Survey by:

Larry P. Gerstner - Engineering and Surveying 119 West Main St., Logan, Ohio 43138 385-4260

## SURVEY DESCRIPTION OF .0790 ACRE PART OF LOT 38 OF MURRAY CITY FOR JEFF AND LOUISE WILSON

Situated in Ward Township, Hocking County, Ohio; being part of Lot 38 of the Watkins Addition to the Village of Murray City as recorded in Village Plat Book 1, Pages 87 and 88, Hocking County Recorder's Office; being part of the Southeast quarter of Section 4, Township 13, Range 15; and being more particularly described as follows:

Commencing for reference at a 1-1/2" iron pipe found in concrete at the Southeast corner of Section 4 of Ward Township; thence with the East Section line of said Section 4 North 0 degrees 00 minutes 00 seconds East a distance of 537.15 feet to a point; thence leaving said East Section line North 30 degrees 00 minutes 00 seconds West a distance of 30.00 feet to a PK nail in a concrete sidewalk at the Southeast corner of Lot 35; thence South 73 degrees 27 minutes 00 seconds West a distance of 135.00 feet to a PK nail set in a concrete sidewalk at the Southeast corner of Lot 38 and being the point of Beginning of the tract of land to be described; thence with the South line of Lot 38 South 73 degrees 27 minutes 00 seconds West a distance of 40.00 feet to a PK nail set in a concrete sidewalk; thence North 16 degrees 33 minutes 00 seconds West a distance of 86.00 feet to a 5/8" iron pin set; thence North 73 degrees 27 minutes 00 seconds East a distance of 40.00 feet to a 5/8" iron pin set on the East line of Lot 38; thence with the East line of Lot 38 South degrees 33 minutes 00 seconds East a distance of 86.00 feet to the point beginning containing .0790 acres more or less, subject to any public and private easements of record.

The above .0790 acre survey is intended to describe part of Lot 38 as deeded to Jeff and Louise Wilson, deed reference Volume 194, Page 547, Hocking County Recorder's Office. This survey was based upon information obtained from tax maps, deed descriptions, previous surveys, existing monumentation, and a platted subdivision. The reference bearing for this survey is the East line of Section 4 of Ward Township as North 0 degrees 00 minutes 00 seconds East. All iron pins set by this survey are capped by a 1-1/4" plastic identification cap. The above described property was surveyed by Larry P. Gerstner, Ohio Registered Surveyor No. 6344, on August 24, 1988.



Approved - Mathematically
Hecking County Engineer's office

By Aw Date 8-26-88

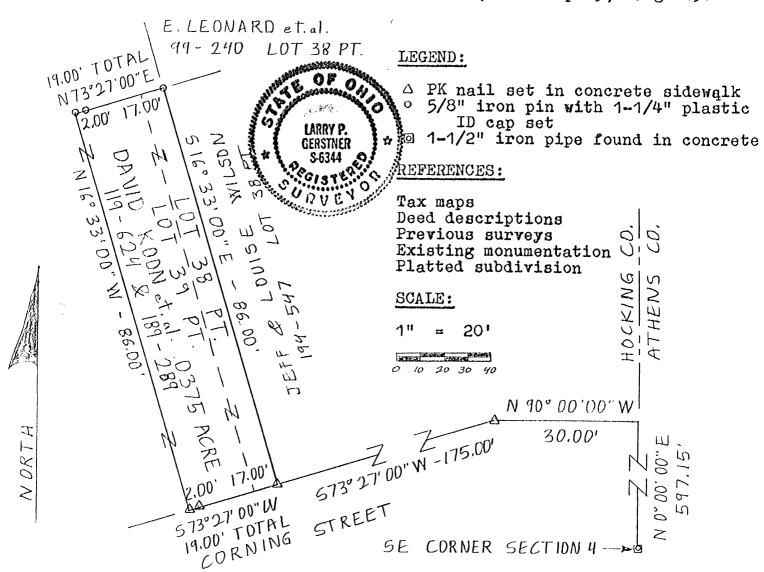
Survey by:

Larry P. Gerstner - Engineering and Surveying 119 West Main Street, Logan, Ohio 43138 385-4260

PLAT OF .0375 ACRE PART OF LOTS 38 AND 39 Ward 4 Lot 38 OF MURRAY CITY FOR JEFF AND LOUISE WILSON

MURRAY CITY

Situated in Ward Township, Hocking County, Ohio; being part of Lots 38 and 39 of the Watkins Addition to the Village of Murray City as recorded in Village Plat Book 1, Pages 87 and 88, Hocking County Recorder's Office; being part of the Southeast quarter of Section 4, Township 13, Range 15.



#### REFERENCE BEARING:

East line of Section 4 of Ward Township as North O degrees 00 minutes 00 seconds East.

I hereby certify that an actual survey was made under my supervision of the premises shown on the 24th day of August, 1988 and the 20th day of September, 1988 and that the plat is a correct representation of the premises as describe by said survey.

Survey by:

Larry P. Gerstner - Engineering and Surveying 119 West Main St., Logan, Ohio 43138 385-4260

Approved - Mathematically \* Hocking County Engineer's office By P. FN 010 9-22-88

\* CONDITIONAL APPROVAL/TRANSFER-Not to - For this trust \* be used as separate building site or Cuested transferred as an independent parcel in the future without Planning Commission and/cr health Dept. approval.

#### SURVEY DESCRIPTION OF .0375 ACRE PART OF LOTS 38 AND 39 OF MURRAY CITY FOR JEFF AND LOUISE WILSON

Situated in Ward Township, Hocking County, Ohio; being part of and 39 of the Watkins Addition to the Village of Murray City as recorded in Village Plat Book 1, Pages 87 and 88, Hocking County Recorder's Office; part of the Southeast quarter of Section 4, Township 13, Range 15; and more particularly described as follows:

Commencing for reference at a 1-1/2" iron pipe found in concrete Southeast corner of Section 4 of Ward Township; thence with the East Section line of said Section 4 North 0 degrees 00 minutes 00 seconds East a distance of 597.15 feat to a point; thence leaving said East Section line North degrees 00 minutes 00 seconds West a distance of 30.00 feet to a PK nail in a concrete sidewalk at the Southeast corner of Lot 35; thence degrees 27 minutes 00 seconds West a distance of 175.00 feet to a PK nail in a concrete sidewalk on the South line of Lot 38 and being the point Beginning of the tract of land to be described; thence with the South line Lots 38 and 39 South 73 degrees 27 minutes 00 seconds West a distance of 19.00 feet to a PK nail set in a concrete sidewalk and passing a PK nail set in a concrete sidewalk at a distance of 17.00 feet; thence North 16 degrees minutes 00 seconds West a distance of 86.00 feet to a 5/8" iron pin set; thence North 73 degrees 27 minutes 00 seconds East a distance of 19.00 feet to a 5/8" iron pin set and passing a 5/8" iron pin set at a distance of 2.00 feet; thence South 16 degrees 33 minutes 00 seconds East a distance of 86.00 feet to the point of beginning containing .0375 acres more or less, subject to any public and private easements of record.

The above .0375 acre survey is intended to describe part of Lots 38 and 39 as deeded to David Koon et. al., deed reference Volumes 119 and 189, 624 and 289, Hocking County Recorder's Office. This survey was based upon information obtained from tax maps, deed descriptions, previous surveys, existing monumentation, and a platted subdivision. The reference bearing for this survey is the East line of Section 4 of Ward Township as North Ø degrees 00 minutes 00 seconds East. All iron pins set by this survey are capped by a 1-1/4" plastic identification cap. The above described property was surveyed by Larry P. Gerstner, Ohio Registered Surveyor No. 6344, on August 24, 1988 and September 20, 1988.



Approved - Mathematically \* Hocking County Engineer's office By Pr FX Date 9-22-88

\* CONDITIONAL APPROVALITRANSFER-Not to - For This tener & be used as separate building site or transferred as an independent parcel in the future without Planning Commission and/or health Dept. approval.

THACT created (semainder)

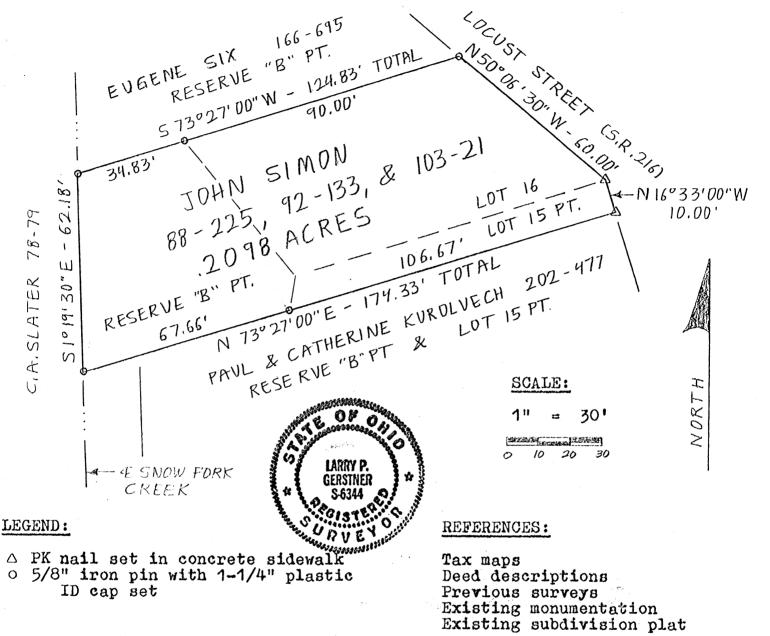
Jany P. Wester

Survey by:

Larry P. Gerstner - Engineering and Surveying 119 West Main Street, Logan, Ohio 43138

PLAT OF .2098 ACRE LOTS 16, 15 PT. & RESERVE "B" PT. FOR JOHN SIMON

Situated in Ward Township, Hocking County, Ohio; being all of Lot 16, part of Lot 15, and part of Reserve "B", all of the Watkins Addition to Murray City as recorded in Village Plat Book 1, Pages 87 and 88, Hocking County Recorder's Office; and being part of Section 4, Township 13, Range 15.



#### REFERENCE BEARING:

The plat of Watkins Addition to Murray City.

I hereby certify that an actual survey was made under my supervision of the premises shown hereon on the 26th day of September, 1988 and that the plat is a correct representation of the premises as described by said survey.

Approved - Mathematically \* Existing Tracer
Hocking County Engineer's office
By Priv Date 9-28-78

Regustered Surveyor No. 6344

Survey by:

Larry P. Gerstner - Engineering and Surveying 119 West Main St., Logan, Ohio 43138 385-4260

## SURVEY DESCRIPTION OF .2098 ACRE LOT 16, LOT 15 PART, AND RESERVE "B" PART OF MURRAY CITY FOR JOHN SIMON

Situated in Ward Township, Hocking County, Ohio; being all of Lot 16, the North 10 foot of Lot 15, and part of Reserve "B" of the Watkins Addition to the Village of Murray City as recorded in Village Plat Book 1, Pages 87 and 88, Hocking County Recorder's Office; being part of Section 4, Township 13, Range 15; and being more particularly described as follows:

Beginning at a 5/8" iron pin set at the Northeast corner of said Lot thence with the North line of said Lot 16 South 73 degrees 27 minutes seconds West a distance of 90.00 feet to a 5/8" iron pin set at the Northwest corner of said Lot 16; thence continuing South 73 degrees 27 minutes seconds West a distance of 34.83 feet to a 5/8" iron pin set in the center Snow Fork Creek; thence with the center of Snow Fork Creek South 1 degrees minutes 30 seconds East a distance of 62.18 feet to a 5/8" iron pin set; thence leaving Snow Fork Creek North 73 degrees 27 minutes 00 seconds East a distance of 67.66 feet to a 5/8" iron pin set on the West line of said Lot 15; thence continuing North 73 degrees 27 minutes 00 seconds East a distance of 106.87 feet to a PK nail set in a concrete sidewalk on the East line of said Lot 15; thence with the East line of said Lot 15 North 16 degrees 33 minutes 00 seconds West a distance of 10.00 feet to a PK nail set in a concrete sidewalk at the Southeast corner of said Lot 16; thence with the East line of said Lot 16 North 50 degrees 06 minutes 30 seconds West a distance of 60.00 feet to the point of beginning containing .2098 acres more or less, subject to any public and private easements of record.

The above .2038 acre survey is intended to describe all of the various tracts as deeded to John Simon, deed references Volumes 88, 92, and 103, Pages 225, 133, and 21, Hocking County Recorder's Office. This survey was based upon information obtained from tax maps, deed descriptions, previous surveys, existing monumentation, and a platted subdivision. The reference bearing for this survey is the plat of Watkins Addition to Murray City. All iron pins set by this survey are capped by a 1-1/4" plastic identification cap. The above described property was surveyed by Larry P. Gerstner, Ohio Registered Surveyor No. 8344, on September 26, 1988.



Approved - Mathematically # Existing Tracer
Hocking County Engineer's office

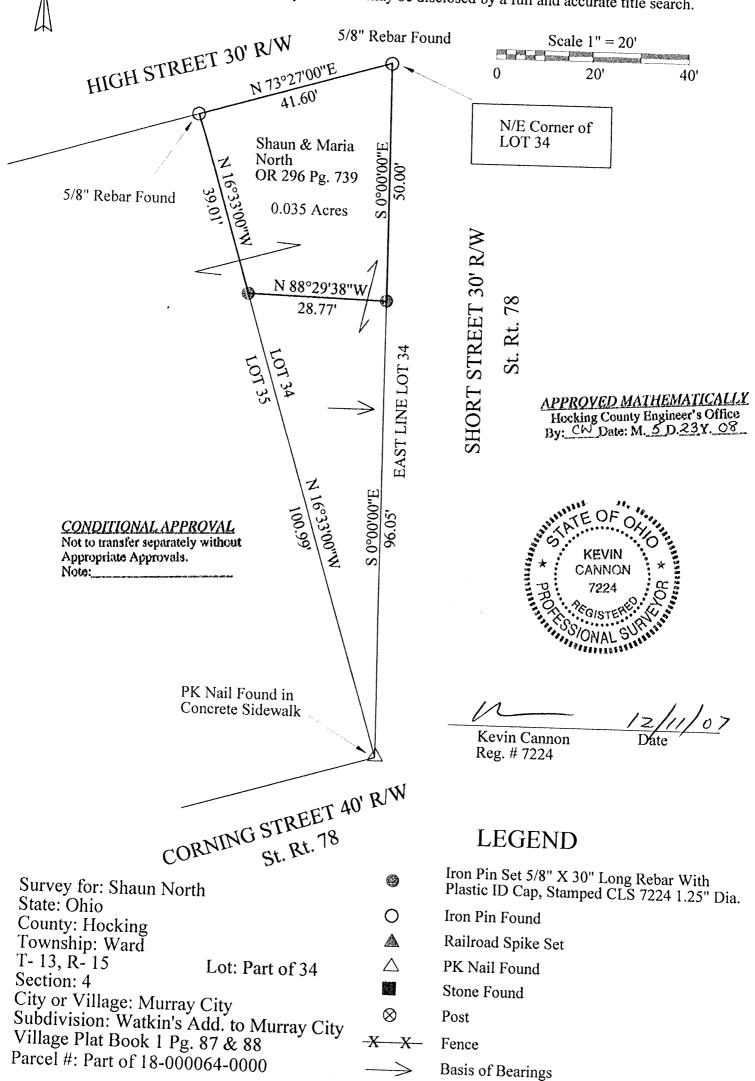
By P-FN Date 9-28-08

Survey by: Larry P. Gerstner - Engineering and Surveying 113 West Main Street, Logan, Ohio 43138 385-4260

## CANNON LAND SURVEYING

7945 Twp. Rd. 114 NE New Lexington, Ohio 43764 (740) 342-2835 Pt Lot 34 Murray City MapO2 Ward Twp Sec. 04 0.035 Ac.

Bearing shown are to an assumed meridian and are used to denote angles only. Data references: USGS maps, tax maps, deed descriptions and existing monumentation. This survey is subject to any facts that may be disclosed by a full and accurate title search.



#### CANNON LAND SURVEYING 7945 TWP. RD. 114 NE NEW LEXINGTON, OHIO 43764

Situated in the State of Ohio, County of Hocking, Township of Ward, T- 13, R- 15, being a part of Shaun & Maria North OR 296 Pg. 739, being a part of Section 4 in the Village of Murray City, being part of Lot 34 of Watkin's Addition Village Plat Book 1 Pg. 87 & 88, and more particularly described as follows:

Beginning at a 5/8 " rebar found at the Northeast Corner of Lot 34; thence along the East Line of Lot 34 South 00 Degrees 00 Minutes 00 Seconds East 50.00 feet to an iron pin set; thence North 88 Degrees 29 Minutes 38 Seconds West 28.77 feet to an iron pin set; thence along the West Line of Lot 34 North 16 Degrees 33 Minutes 00 Seconds West 39.01 feet to a5/8" rebar found; thence along the North Line of Lot 34 North 73 Degrees 27 Minutes 00 Seconds East 41.60 feet to the place of beginning, containing 0.035 acres, more or less, subject to all legal highways and easements.

Iron pins set are 5/8 inch rebar 30 inches long, with plastic ID caps 1.25 "Dia. Stamped CLS 7224..

Bearings are based on the East Line of Lot 34 as being South 00 Degrees 00 Minutes 00 Seconds East.

This description was written from a survey made by Kevin Cannon PS 7224, December 11, 2007.

Parcel # Part of 18-000064-0000

KEVIN CANNON REG. NO. 7224 12/11/07 DATE

APPROVED MATHEMATICALLY
Hocking County Engineer's Office
By: CW Date: M. 5 D. 23Y. 08

CONDITIONAL APPROVAL
Not to transfer separately without
Appropriate Approvals.
Note:

KEVIN CANNON \*\*

\*\*CO/STER!

\*\*CO/ONAL SURFINE

\*\*C

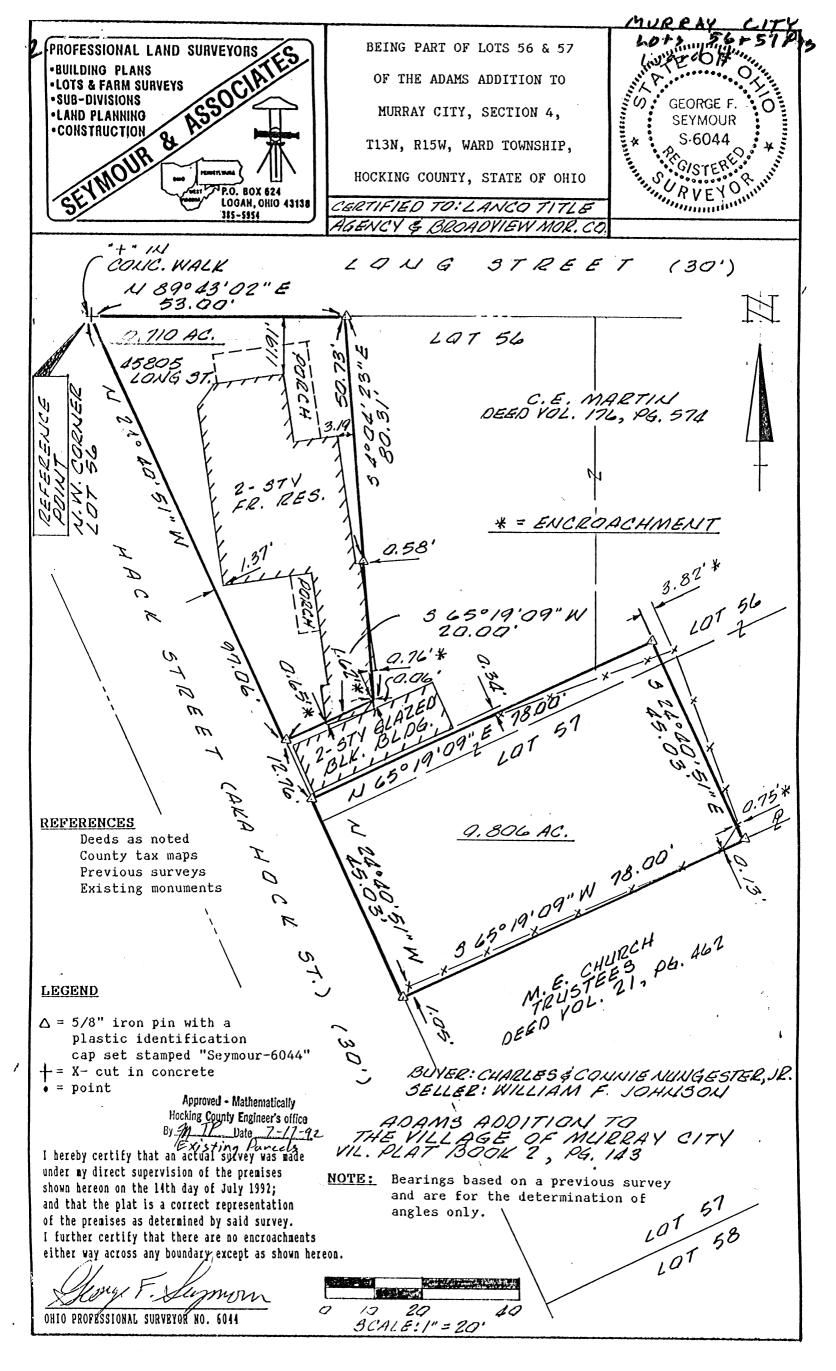
Her. Co.

How Planing DATE Sopt. 24, Coop

(Corportion 1 Tract 
not to Be used a sop.

Buildy site as remained

independently.



#### EXHIBIT "A"

#### TRACT 1:

Being a part of the tract of land that is now or formerly in the name of William Johnson as recorded in Deed Book 150 at page 550 and Deed Book 198 at page 690, Hocking County Recorder's Office, said tract being part of Lot 56 of the Adams Addition to Murray City, Section 4, T13N, R15W, Ward Township, Hocking County, State of Ohio and more particularly described as follows:

Beginning at an "X" cut in concrete sidewalk on the northwest corner of Lot 56 of the Adams Addition to Murray City said "X" also being on the south right of way line of Long Street;

Thence along the north line of said lot and the south right of way line of Long Street, North 89 degrees 43 minutes 02 seconds East a distance of 53.00 feet to a 5/8" iron pin with a plastic identification cap set;

Thence leaving the north line of Lot 56 and the said south right of way line, South 04 degrees 04 minutes 23 seconds East, passing through a 5/8" iron pin with a plastic identification cap set at 50.73 feet, going a total distance of 80.31 feet to a point;

Thence South 65 degrees 19 minutes 09 seconds West a distance of 20.00 feet to a 5/8" iron pin with a plastic identification cap set on the west line of Lot 56 and the east right of way line of Hack Street;

Thence along the west line of Lot 56 and the east right of way line of Hack Street, North 24 degrees 40 minutes 51 seconds West a distance of 97.06 feet to the place of beginning, containing 0.710 acre, more or less, and subject to all easements of record.

The bearings used in the above described tract were derived from a previous survey and are for the determination of angles only.

The above described tract was surveyed by George F. Seymour, Ohio Professional Surveyor No. 6044, July 14, 1992.

#### TRACT 2:

Being a part of the tract of land that is now or formerly in the name of William Johnson as recorded in Deed Book 150 at page 550 and Deed Book 198 at page 690, Hocking County Recorder's Office, said tract being part of Lot 56 and part of Lot 57 of the Adams Addition to Murray City, Section 4, T13N, R15W, Ward Township, Hocking County, State of Ohio and more particularly described as follows:

Beginning at a 5/8" iron pin with a plastic identification cap set on the west line of Lot 56 from which the northwest corner of said lot bears, North 24 degrees 40 minutes 51 seconds West a distance of 109.82 feet, said pin also being on the east right of way line of Hack Street;

(cont. on page 2)

#### EXHIBIT "A"

Thence leaving the west line of Lot 56 and said east right of way line, North 65 degrees 19 minutes 09 seconds East a distance of 78.00 feet to a 5/8" iron pin with a plastic identification cap set;

Thence South 24 degrees 40 minutes 51 seconds East a distance of 45.03 feet to a 5/8" iron pin with a plastic identification cap set;

Thence South 65 degrees 19 minutes 09 seconds West a distance of 78.00 feet to a 5/8" iron pin with a plastic identification cap set on the west line of Lot 57 and the east right of way line of Hack Street;

Thence along the west line of Lot 57 and said right of way line, North 24 degrees 40 minutes 51 seconds West a distance of 45.03 feet to the place of beginning, containing 0.806 acre, more or less, and subject to all easements of record.

The bearings used in the above described tract were derived from a previous survey and are for the determination of angles only.

The above described tract was surveyed by George F. Seymour, Ohio Professional Surveyor No. 6044, July 14, 1992.

Approved - Mathematically
Hocking County Engineer's office
By MTD Date 7-17-92
Elxisting Parcels

Page 2 of 2

2	<i>y</i> .	<b>D</b>	·
•	VEFP TH	PROPERTY	SURVEYS
	MURRAY CITY	and w	ARD TWP.
5URV	EY FOLDER &	4 (#2)#3 #4#	ARD TWP.
BOOK	GECTION	PAGE	LOCATION - COMMEN
A-2	14	27	COFT 24 - SUBDIV. LOT S Z MAIN ST. (LOCUST ST) MAPS 2+4
A-2 \$	murky	33-40	Z MAIN ST, (LOCUST ST) MAPS 2+4
A-2	14	4/	Lot 2 pt, 38, 60, 4781
A-2 \$	avery city.	43	Cot 94, 55 MAPZ
A-/	14	56	Lot 2
A-1	23	78.79	9/2 \$ 5w pr /Ac. ?.
A-2	34	3-5	Lot 4 - 96,49 Ac.
A-2	14	7	Lot 7 - 77.17 Ac.
A-2	26	8	Lot 6 - 72.54 Ac.
A-1	27	28	Lot 2 - 2,0 Ac.
A-1	23	39	LOOK BROS.
A-/	27,21	45-46	Lot 9
A-1	26	1-2	1.15 Ac.
A-/	23	3-4	40 Ac,
A-/	23	3-4	1.003 Ac,
A-1	14	17-18	Lot 2 pr 48 Ac.
A-/	143	17-18	1.0 Ac.
48	32	54-59	20.87 AC J. PARKER
48	14115	71	John Lyons
48	CAKbonh:11	74	Lots 54-55 - line
48	14	75	Sohy Lyon
48	25	79	B.F. Shringer
48 *	MURKAY (ity	86 MAP6	Lot ( - BRAd bury ADD.
48 *	murray city	102 MAP4	C. A. Chatfield MICHARL SHIELDS
48	14	102	Lots - F. MURPhy
40	23	56	3.54, S, 84, Ac Cook
40	27	61	Lot 3 pr Sim HORN
48 A	murray city	1-2 MAP2+	Eagle's TRACT & mayor's offic
48 A	murray city	3-12 MAPZ+	Lots & Streets
48 A	MURRAY city	19 MARZ	
48	21	32	Cotz pt, - E. WOOD
48	14 (Longstury) 26	33	1.0, 1/8 Ac Shingles-BAK. 40 Ac F. Pickett
48	26	35	40 Ac F. Pickett

# PROPERTY SURVEYS WARD TWP.

Book	4EC.	PAGE	LOCATION - COMMENT
A-4	16	9-10	Lot 6 - 83 Ac,
A-4	260	13	
4-4	25	37	Gukvey E. (ine - R. Russell 7,25 \$ 3.38 AC.
A-3	19	45	School Lot
A-3 A	MURKAY	48	1 c 11. mapy
A-34	1 ' /	50	
A-3	14	95	Cots in MURRAY City 3+Eo+Bridge W. PT.
4-3	1	64	4 w con. Lot 2 13 Ac.
A-34	MURKY	66	10+5 92-95 + 0/ MAPLE MISTER
A-2	city carbonhill	45	Lots 92-95, et a/ Snowden+Main 575 T. Phylic Lot
A-2	22	51-53	8.96, 83 Aci - Cot 6 pt,  GTREET - R Various Streets
A-2 A		54-57	GTREET - R
A-2	26	58	PT. Lot 9 - 15,39 Ac.
A-2	33	59	
A-2	33	63	E. line Cot   School Cot33 Ac.
4-2	CARBON 1-1:11	68	Lots FOR BlosseR
4-2	14	69	1 Ac Sam Breek
4-2	27-28	70	80 Ac A. Blake
4-2	30	7/	60.69 Ac L. Jones
A-2	23	73	2.02 ACI - N. SpriceR
A-2	(Azbonhill	74	Cots- J. Blosser
A-3	14	1	
A-3	26	4	101.46 Ac Cot 7 pT, 3,23 Ac Cot 1 pT,
4-3	26	4	Cot 11 - Prinis Coe
A-3	c A Bbonhill	17	Cot 22 - Subdiv. Cot 4 - CHurch Cot
4-3	27	3/	1.0 Ac A. Byntholomen
, ,	28 m	36	1.04 Ac E 1/2 PT.
1-2	33	36	98.76 AC,
1-2	76	(1	3.23 Ac,
1-2	16	13	9.89 \$ 3.23 Ac.
9-2	25	14	Cykur Cook
1-2	27	16-17	40 AC.
A-2	26	24	9.08 AC, -Blosser
•	1	. I	

# WARD TWP

			<del>landa managan ang pamanahan</del> ang managan ang mga mga mga mga mga mga mga mga mga mg
BOOK	GECTION #	PAGE 1	LOCATION - COMMENT
44	.1.4	75	UNE OUS TRACTS - 1 SEE DWG.
44	20	76	GUNNEY MUNKAY City Water Works
46 A	4 ( movemy city)	6.4	GUNLEY MUNERY City Water Works
46 *	murray city	65	BEADBURN ADD Lot Line: Lot 2
44	14	9	Lot 2 pt.
44	3.2	27	Gurury of Abutting Sections
44	25	43	N/2 \$ 51/2 PTS,
44	19	44	survey of sec.
44	13	45	w 1/2 4cc. 2.
44	26	62	23.76 Ac., P. Smith
44	m 19 1	54	9.69 Ac.
39	CARbonh:11	9	Alley between Lots 156 9 157
31		15	Survey Co. Line
31	36	22	Tup. 4 Co. Lines
10 A	unverse city	19	R between 20ts 10, 11, 8 12
A-5	35	72	2.0 Ac Adam Keefer
A-5	34	75	199.68 Ac O. Dawley
A-S	CARbonh: 11	79	Foundation - Carbon Lill Gchool Hous
A-5	26	79	5. Ac InLot 3
A-5	23	89	3.18 Ac.
A-5	23	1907	Lot 3 - 10 AC.
A-5	25	27	Lot 3 -9 chool - 1.0 Ac.
A-5	25	-30 m	Lot 3 - DORNe Run school Lot
A-5	25	.35	cot 3 - 2.84, 10.0, 200 Ac's.
A-5	7.	36	out-Lot 16 - Sand Run
A-5	20	38-39	Lot 10 - 7.39 Ac.
A-5	26	93	INLOT 9 - 2.0 AC.
A-5	26	60	84 Ac Cot 3 pt.
A-9	36	100	4ubdiv. Lot 5 - (2) 17.9 \$ 31.69 Ac
A-5	36 444	13	LOT 10.07 AC
A-4	20	50	Lot line - Lots 6\$7
A-4	34	3	99.68 Ac NW PT.
A-4	26	5	20. Ac TRACT - Wm. Joice
		•	

## PROPERTY SURVEY.

# WARD TWP.

<b>4</b> 7 26 27	104	LOGATION - COMMENT Lot 6, CREEK
_	106	_
1	105	Lot 3 - 2.43 Ac 6. W. 6 Ki ffin
47   20	105	(Andy town67 \$ 1.06 AC.
40 32	1-2	N.F.P. Co. GURVEY
40 26	3/	Lot 9 pT, 16 Ac Mike Banta
40 A Simumamy	36-38	Hogan Mulephy -cta/
40 WARDST	46	" - Z4.3 Ac.
40 14	52	Gabricl, BARber
40 35	93	Lot Gpt , 17 Ac.
47 26	99	Cot 9 pr 15.4 Ac Joe Linger
47 20	101	Lot 3 pr Z.3 Ac Jack Coe
47 27 - CARBONHILL	45	J. Green Lots
1912 36	31-32	GURVEY of See, 363,
1938-12 MURRAY city	19	MURKAY city FOOTBACE Field
1945-1 A muerry city	134-144	MURKAY City MASCHOO/
1W5 11 23	67-71	Lovett
1W3 1475 3	/	E+ N Sec LINEWARD 3 MAP Z+4
3+4	29-46	NECOR. Sec. 3
AW\$ 45 26	1	
2.	2	Schodhouse (Carbonhill)
26	4	1.52AL.
16	8	Oil Wells
34	11	5 P+.
26	13	60+5P+
27	18	LotbPt.
14	19	
20	20	Lot 5
27	22	
25	28	Lot 5
2.5	54	Land + Mine
20	108	Cemetery Whine
25	127-132	Management of the second secon
26	134	Rutherford 8+AL.
•	·	

\$\$ \$\$ \$\$ FROM RECORD

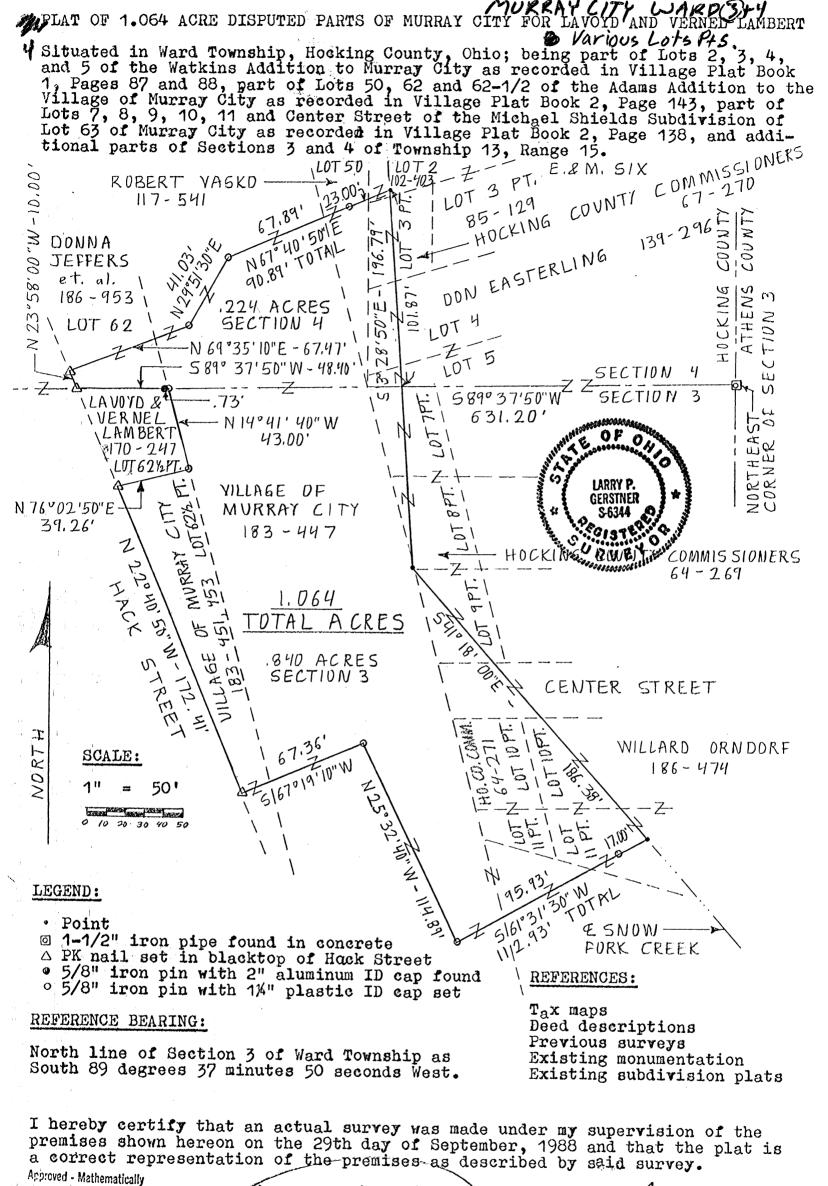
OF SURVEYS BOOK

# 1 PAGE 292+293

HOCKING COUNTY

ENGINEERS APPle Alley Tochst orchard many in Alles Street 0 B 0 . 8 60' . Oy. MURRAY CITY

-1



Health Dept. Approvals

Not To BE USED

Surveyor No. 6344

Health Dept. Approvals

Survey by:

Larry P. Gerstner - Engineering and Surveying 119 West Main St., Logan, Ohio 43138 385-4260

#### SURVEY DESCRIPTION OF 1.064 ACRE DISPUTED PARTS OF MURRAY CITY FOR LAVOYD AND VERNEL LAMBERT

Situated in Ward Tourship, Hocking County, Ohio; being part of Lots 2, 3, 4 and 5 of the Watkins Addition to Murray City as recorded in Village Plat Book 1, Pages 87 and 88, part of Lots 50, 62 and 62-1/2 of the Adams Addition to the Village of Murray City as recorded in Village Plat Book 2, Page 143, part of Lots 7, 8, 9, 10, 11, and Center Street of the Michael Shields Subdivision of Lot No. 63 of Murray City as recorded in Village Plat Book 2, Page 138, and additional parts of Section 3 and 4 of Township 13, Range

and being more particularly described as follows: Commencing for reference at a 1-1/2" iron pipe found in concrete at the Northeast corner of Section 3 of Ward Township; thence with the North line of Section 3 South 89 degrees 37 minutes 50 seconds West a distance of 631.20 feet to a 5/8" iron pin set at the Northeast corner of Lot 62-1/2 and the Southeast corner of Lot 62, and being the point of Beginning of the tract of land to be described; thence with the North line of Lot 62-1/2 and the South line of Lot 62 continuing South 89 degrees 37 minutes 50 seconds West a distance of 48.40 feet to a PK nail set in the blacktop of Hack Street at the Northwest corner of Lot 62-1/2 and the Southwest corner of Lot 62 and passing a 5/8" iron pin with a 2" aluminum ID cap found at a distance of .73 feet; thence entering Section 4 with the West line of Lot 62 and with Hack Street North 23 degrees 58 minutes 00 seconds West a distance of 10.00 feet to a PK nail set; thence leaving the West line of Lot 62 and Hock street North 69 degrees 35 minutes 10 seconds East a distance of 67.47 feet to a 5/8" iron pin set; thence North 29 degrees 51 minutes 30 seconds East a distance of 41.03 feet to a 5/8" iron pin set; thence North 67 degrees 40 minutes 50 seconds East a distance of 90.89 feet to a point in the center of Snow Fork Creek and passing a 5/8" iron pin set at a distance of 67.89 feet; thence with the center of Snow Fork Creek the following two bearings and distances South 3 degrees 28 minutes 50 seconds East a distance of 196.79 feet to a point and passing into Section 3 at a distance of 101.87 feet; thence South 41 degrees 18 minutes 00 seconds East a distance of 186.38 feet to a point; thence South 61 degrees 31 minutes 30 seconds West a distance of 112.93 feet to a 5/8" iron pin set and pássing a 5/8" iron pin set at a distance of 17.00 feet; thence North 25 degrees 32 minutes 40 seconds West a distance of 114.89 feet to a 5/8" iron pin set; thence South 67 degrees 19 minutes 10 seconds West a distance of 67.36 feet to a PK nail set in the blacktop of Hack Street on the West line of Lot 62-1/2; thence with the West line of Lot 62-1/2 and with Hack Street North 22 degrees 40 minutes 50 seconds West a distance of 172.41 feet to a PK nail set; thence leaving the West line of Lot 62-1/2 and Hack Street North 76 degrees 02 minutes 50 seconds East a distance of 39.26 feet to a 5/8" iron pin set on the East line of Lot 62-1/2; thence with the East line of Lot 62-1/2 North 14 degrees 41 minutes 40 seconds West a distance of 43.00 feet to the point of beginning containing 1.064 acres more or less, with .840 acres being in Section 3 and .224 acres being in Sec. 4, subject to any public and private easements of record.

The above 1.064 acre survey is intended to describe disputed properties being claimed by Lavoyd and Vernel Lambert. This survey was based upon information obtained from tax maps, deed descriptions, previous surveys, existing monumentation, and platted subdivisions. The reference bearing for this survey is the North line of Section 3 of Ward Township as South 89 degrees 37 minutes 50 seconds West. All iron pins set by this survey are capped by a 1-1/4" plastic identification cap. The above described property The above described property Solver 29, 1988.

Approved - Mathematically Hocking County Engineer's office

3

119 West Main Street, Logan, Ohio 43138

Jany P. Versta

PLAT OF .7090 ACRE DISPUTED PARTS OF MURRAY CITY FOR LAVOYD AND VERNAL LAMBERT

Situated in Ward Township, Hocking County, Ohio; being part of Lots 62 and MRR 62% of the Adams Addition to the Village of Murray City as recorded in Village Plat Book 2, Page 143 and additional parts of Sections 3 and 4 of Township 13,

Range 15.



I hereby certify that an actual survey was made under my supervision of the premises shown hereon on the6th day of October, 1988 and that the plat is a correct representation of the premises as described by said survey.

Registered Surveyor No. 6344

West.

Survey by:

Larry P. Gerstner - Engineering and Surveying 119 West Main St., Logan, Ohio 43138 385-4260

#### SURVEY DESCRIPTION OF .7000 ACRE DISPUTED PARTS OF MURRAY CITY FOR LAVOYD AND VERNEL LAMBERT

Situated in Ward Township, Hocking County, Ohio; being part of Lots and 62-1/2 of the Adams Addition to the Village of Murray City as recorded Village Plat Book 2, Page 143 and additional parts of Sections 3 and 4 Township 13, Range 15; and being more particularly described as follows:

Commencing for reference at a 1-1/2" iron pipe found in concrete at Northeast corner of Section 3 of Ward Township; thence with the North line of Section 3 South 89 degrees 37 minutes 50 seconds West a distance of 831.20 feet to a 5/8" iron pin set at the Northeast corner of Lot 62-1/2 and the Southeast corner of Lot 62, and being the point of Beginning of the tract of land to be described; thence with the North line of Lot 62-1/2 and the South line of Lot 62 continuing South 89 degrees 37 minutes 50 seconds West a distance of 48.40 feet to a PK nail set in the blacktop of Hack Street at the Northwest corner of Lot 62-1/2 and the Southwest corner of Lot 62 and passing a 5/8" iron pin with a 2" aluminum ID cap found at a distance of .73 feet; thence entering Section 4 with the West line of Lot 62 and with Hack Street North 23 degrees 58 minutes 00 seconds West a distance of 10.00 feet to  $_{
m a}$   $_{
m PK}$ nail set; thence leaving the West line of Lot 62 and Hack Street North degrees 35 minutes 10 seconds East a distance of 67.47 feet to a 5/8" iron pin set; thence North 29 degrees 51 minutes 30 seconds East a distance of 41.03 feet to a 5/8" iron pin set; thence North 67 degrees 40 minutes 50 seconds East a distance of 53.04 feet to a 5/8" iron pin set and from which a 5/8" iron pin set bears North 67 degrees 40 minutes 50 seconds East at a distance of 14.85 feet; thence South 14 degrees 41 minutes 40 seconds East a distance of 261.90 feet to a 5/8" iron pin set and passing into Section 3 at a distance of 90.38 feet; thence South 67 degrees 19 minutes 10 seconds West a distance of 116.43 feet to a PK nail set in the blacktop of Hack Street on the West line of Lot 62-1/2 and passing a 5/8" iron pin set at a distance of 43.07 feet; thence with the West line of Lot 62-1/2 and with Hack Street North E2 degrees 40 minutes 50 seconds West a distance of 172.41 feet to a FK nail set; thence leaving the West line of Lot 62-1/2 and Hack Street North 76 degrees 02 minutes 50 seconds East a distance of 33.26 feet to a 5/8" iron pin set on the East line of Lot 62-1/2; thence with the East line of Lot 62-1/2 North degrees 41 minutes 40 seconds West a distance of 43.00 feet to the point beginning containing .7090 acres more or less, with .5454 acres Section 3 and .1636 acres being in Section 4, subject to any public and private easements of record.

The above .7090 acre survey is intended to describe disputed properties being claimed by Lavoyd and Vernel Lambert. This survey was based upon information obtained from tax maps, deed descriptions, previous surveys, existing monumentation, and platted subdivisions. The reference bearing for this survey is the North line of Section 3 of Ward Township as South 65 degrees 37 minutes 50 seconds West. All iron pins set by this survey are capped by a 1-1/4" plastic identification cap. The above described property was surveyed by Larry P. Gerstner, Ohio Registered Surveyor No. 6344, on October 6, 1988.

Approved - Mathematically

Hocking County Engineer's office

By 17 CK Bate 10-11-88

Pending Planning Comm. +

Survey by:

LARRY P.

LARRY P.

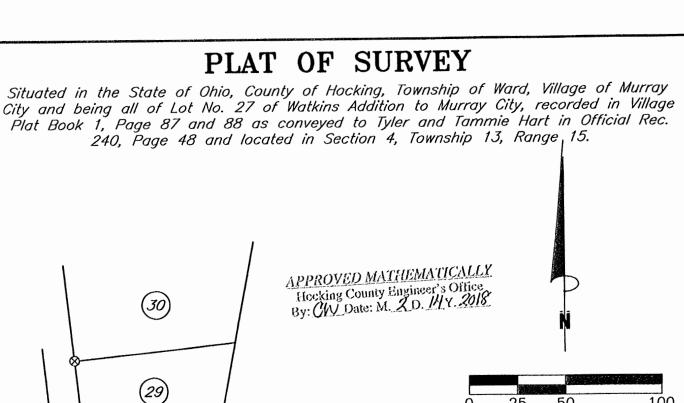
GERSTNER

113 West Main Street, Logan, Ohio 43138

385-46

113 West Main Street, Logan, Ohio 43138 385-4260

Hany P. Verte



N 83°40'00" E 56.97

⊗

0

- 0.122 Acres 5305.84 Sq. Ft.

100 25 Scale: 1" = 50'

<u>REFERENCES:</u> Tax Maps Previous Surveys Deeds as Noted

#### LEGEND

5/8" iron pin set 30" in length with a 1 1/4" plastic ID cap inscribed "CASSELL S-6378"

5/8" iron pin found with plastic ID cap inscribed "SEYMOUR - 6044"

3/4" Iron pipe found

#### NOTE:

The bearing system for this plat is based on evidence found on the East right of way line of Cherry Alley and bears N 06° 20' 00" W and is for the determination of angles only.


I hereby certify that this plat was prepared from an actual field survey of the premises in \( \sum\_{\text{ACU}} \) of 20 \( \frac{18}{20} \) and from existing public records and that said plat correctly shows the limits of the parcel to be conveyed.

This certification was made by me on this 127th day of FEB , 2018.

Carrell Lugh Ohio Professional Surveyor No. 6378

Jerry L. Cassell

SE Cor, of Sec. 4, Twp.13, Range 15



١

28

27

06.20

₹

186

١

(25)

26

FOR: Caudy BY: Jerry L. Cassell, P,S. DATE: Feb. 8, 2018

HICKORY

ALLEY (16') (Vacated)



CASSELL & ASSOCIATES, LLC

> PROFESSIONAL LAND SURVEYING

20525 Buena Vista Road Rockbridge, Ohio 43149 (740) 969-0024

## DESCRIPTION OF A 0.122 ACRE PARCEL LOT NO. 27

Situated in the State of Ohio, County of Hocking, Township of Ward, Village of Murray City and being all of Lot No. 27 of the Watkins Addition to Murray City recorded in Village Plat Book 1, Page 86 and 87 as conveyed to Tyler and Tammie Hart in Official Record 240, Page 48 and located in Section 4, Township 13, Range 15 and being more particularly described as follows:

**BEGINNING** at an iron pin set on the Southern most corner of Lot No. 27, on the common line of Athens and Hocking County and on the Easterly right of way line of Cherry Alley (16 feet in width), said iron pin bears N 10° 40′ 29″ E a distance of 105.41 feet from a ¾ inch iron pipe found, said iron pipe being the Southeast corner of said Section 4;

Thence N 06° 20' 00" W along the Easterly right of way line of Cherry Alley and the Westerly line of Lot No. 27 a distance of 186.26 feet to an iron pin set, said iron pin being the Northwesterly corner of Lot No. 27 and the Southwesterly corner of Lot No. 28;

Thence N 83° 40' 00" E along the Northerly line of Lot No. 27 and the Southerly line of Lot No. 28, a distance of 56.97 feet to an iron pin set, said iron pin being the Northeasterly corner of Lot No. 27, the Southeasterly corner of Lot No. 28 and on the common line of Athens and Hocking County;

Thence S 10° 40′ 29″ W along the Easterly line of Lot No. 27 and the common line of Athens and Hocking County a distance of 194.78 feet to the point of beginning, containing 0.122 Acres (5305.84 Square Feet), more or less, and subject to all legal easements and rights of way of record.

All iron pins set are 5/8-inch iron pins 30" in length with 11/4" plastic identification caps inscribed "CASSELL S-6378."

The bearing system for this description is based on evidence found on the East right of way line of Cherry Alley and bears N 06° 20' 00" W and is for the determination of angles only.

This description was prepared on February 8, 2018 by Jerry L. Cassell, Ohio Professional Surveyor No. 6378 and is based on an actual field survey of the premises in January of 2018 and existing public records.

APPROVED MATHEMATICALLY
Hocking County Engineer's Office
By: CM Date: M. 3 D. M.Y. 2018

Jerry W. Cassell, P.S.

