

EXHIBIT "A"

Being a part of the tract of land that is now or formerly in the name of Norma Hopkins as recorded in Deed Book 138 at page 394 and Official Record 20 at page 519, Hocking County Recorder's Office, said tract being part of the northeast quarter of Section 9, T12N, R19W, Perry Township, Hocking County, State of Ohio, and being more particularly described as follows:

Beginning at a 5/8" X 30" iron pin with a plastic identification cap set on the northeast corner of Section 9 and the grantor's northeast corner;

Thence along the east line of Section 9 and the grantor's east line, South 07 degrees 57 minutes 03 seconds West, passing through a 5/8" X 30" iron pin with a plastic identification cap set at 25.38 feet, going a total distance of 82.14 feet to a point in the center of County Road 7;

Thence leaving the east line of Section 9 and continuing along the grantor's east line and along the center of said road the following five courses:

- 1. South 21 degrees 37 minutes 58 seconds West a distance of 28.78 feet to a point;
- 2. South 16 degrees 47 minutes 45 seconds West a distance of 125.45 feet to a point;
- 3. South 21 degrees 39 minutes 15 seconds West a distance of 96.14 feet to a point;
- 4. South 28 degrees 19 minutes 17 seconds West a distance of 105.21 feet to a point, and;
- 5. South 33 degrees 26 minutes 41 seconds West a distance of 85.80 feet to a point;

Thence leaving the center of said road and with a new line through the grantor's land, North 50 degrees 30 minutes 11 seconds West, passing through a 5/8" X 30" iron pin with a plastic identification cap set at 25.14 feet, going a total distance of 968.70 feet to a fence corner post found on the grantor's northwest corner and the north line of Section 9;

Thence along the grantor's north line and the north line of Section 9, South 81 degrees 51 minutes 07 seconds East a distance of 947.98 feet to the place of beginning, containing 5.725 acres, more or less, and subject to the right of way of County Road 7 and all easements of record.


All 5/8" X 30" iron pins with plastic identification caps set are stamped "Seymour & Associates".

The bearings used in the above described tract were based on the north line of Section 9 as bearing South 81 degrees 51 minutes 07 seconds East and are for the determination of angles only.

The above described tract was surveyed by George F. Seymour, Ohio Professional Surveyor No. 6044, in June of 1997.

Na George F. Seymour P.S. #6044

Approved Mathematically Hocking County Engineer's office B: K-FN Date 6-13-97



The West line of Section 9 as South 0 degrees 00 minutes 00 seconds East.

I hereby certify that an actual survey was made under my supervision of the premises shown hereon on the 7th day of July, 1994 and that the plat is a correct representation of the premises as described by said survey.

★SUBDIVISION REGULATIONS WAIVED PENDING HEALTH DEPT, APPBO yee Deed BY Survey by:

Registered Surveyor No. 6344

Larry P. Gerstner - Engineering and Surveying 119 West Main St., Logan, Ohio 43138 385-4260

*Approved - Mathematically Hocking County Engineer's office 1) Jy An Wate 7-13-14

Bacacaes Constitution

SURVEY DESCRIPTION OF A 1.90 ACRE TRACT FOR RON COOK

Situated in Perry Township, Hocking County, Ohio; being part of the Northwest quarter of Section 9, Township 12, Range 19; and being more particularly described as follows:

Commencing for reference at a 5/8" iron pin set at the Southwest corner of the Northwest quarter of Section 9; thence North 89 degrees 05 minutes 20 seconds East a distance of 1070.46 feet to a PK nail set in the center of County Road 7, Middlefork Road, and passing 5/8" iron pins set at distances of 217.52 feet, 499.66 feet, 863.10 feet, and 1009.74 feet; thence with the center of said County Road 7 North 28 degrees 18 minutes 10 seconds East a distance of 46.27 feet to a PK nail set and being the point of Beginning of the tract of land to be described;

thence leaving the center of said County Road 7 North 33 degrees 52 minutes 00 seconds West a distance of 90.75 feet to a 5/8" iron pin set;

thence North 77 degrees 00 minutes 20 seconds West a distance of 136.28 feet to a 5/8" iron pin set;

thence North 20 degrees 06 minutes 50 seconds West a distance of 87.81 feet to a 5/8" iron pin set;

thence North 10 degrees 19 minutes 50 seconds West a distance of 91.17 feet to a 5/8" iron pin set;

thence continuing North 10 degrees 19 minutes 50 seconds West a distance of 70.00 feet to a 5/8" iron pin set;

thence South 77 degrees 36 minutes 00 seconds East a distance of 476.37 feet to a PK nail set in the center of said County Road 7 and passing 5/8" iron pins set at distances of 115.00 feet and 451.37 feet;

thence with the center of said County Road 7 the following four bearings and distances:

1) South 42 degrees 44 minutes 20 seconds West a distance of 85.51 feet to a PK nail set;

2) South 47 degrees 38 minutes 00 seconds West a distance of 97.37 feet to a PK nail set;

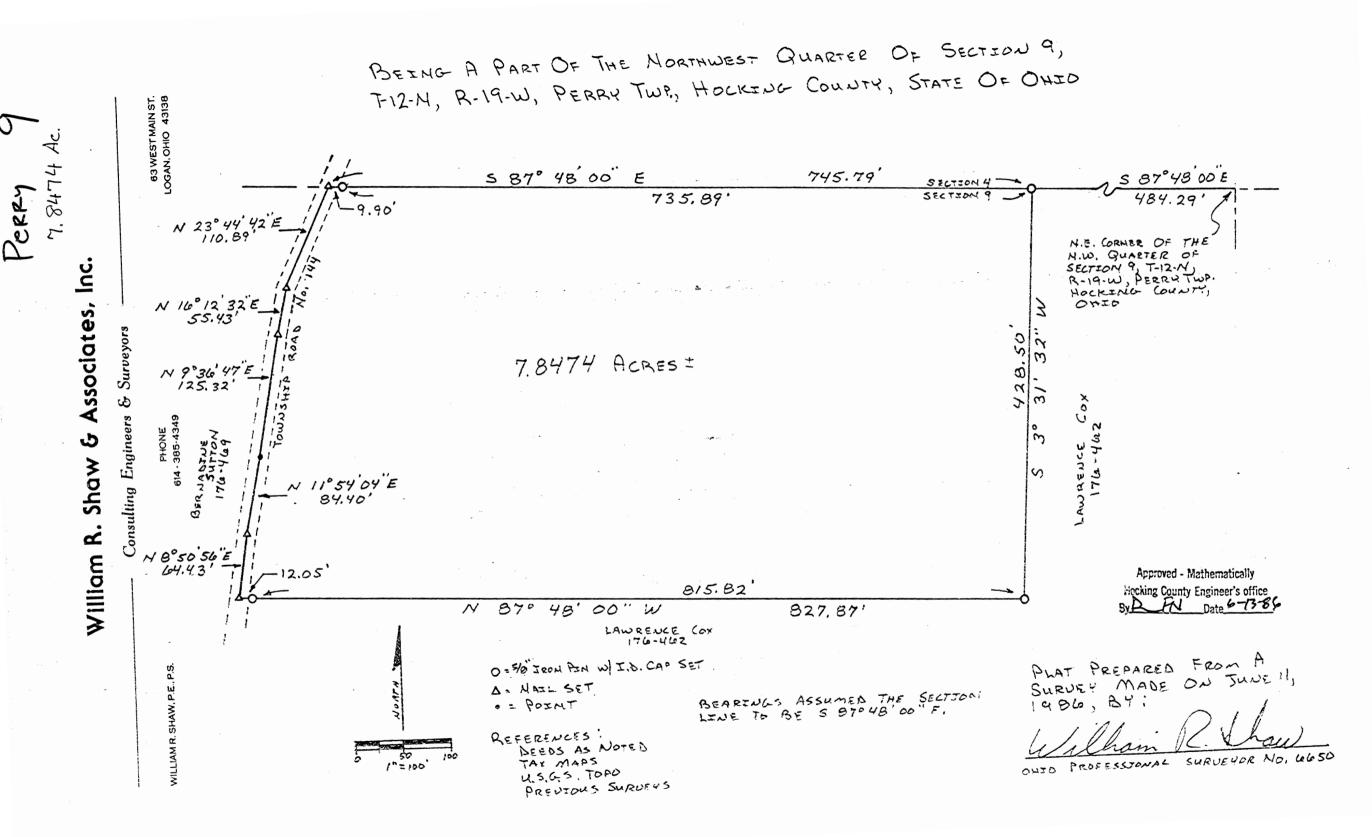
3) South 42 degrees 43 minutes 50 seconds West a distance of 64.89 feet to a PK nail set;

4) South 35 degrees 24 minutes 50 seconds West a distance of 84.20 feet to the point of beginning containing 1.90 acres more or less, subject to the public easement of said County Road 7 and any private easements of record.

The above 1.90 acre survey is intended to describe part of the 54 acre tract as deeded to Nicky R. and Barbara C. Cook, deed reference Volume 153, Page 401, Hocking County Recorder's Office. This survey was based upon information obtained from tax maps, deed descriptions, previous surveys, existing monumentation, and an existing public road. The reference bearing for this survey is the West line of Section 9 as South 0 degrees 00 minutes 00 seconds East. All iron pins set by this survey are capped by a 1-1/4" plastic identification cap. The above described property was surveyed by Larry P. Gerstner, Ohio Registered Surveyor No. 6344, on July 7, 1994.

Urve With T.E. O LARRY P. GERSTNER LARRY P. CARACHARY P. *SUBDIVISION REGULATIONS WAIVED Internet CF OF OF BY TH See Deed DATE 7-13-94 aun Survey by:

Larry P. Gerstner - Engineering and Surveying 119 West Main Street, Logan, Ohio 43138 385-4260



William R. Shaw & Associates, Inc.

CONSULTING ENGINEERS & SURVEYORS 63 WEST MAIN STREET LOGAN OHIO 43138 WILLIAM R. SHAW, P.E., P.S. (614) 385-4349

Description of Survey for Nick Cook

Being a part of the tract of land last transferred to Lawrence Cox as recorded in Deed Book 176 at page 462, Hocking County Recorder's Office, said tract being a part of the north-west quarter of Section 9, T12N, R19W, Perry Township, Hocking County, State of Ohio, and being more particularly described as follows:

Beginning at a 5/8" iron pin with I.D. cap set on the north line of the northwest quarter of Section 9, T12N, R19W, from which the northeast corner of said quarter section bears South 87° 48' 00" East a distance of 484.29 feet;

Thence leaving the section line, South 3° 31' 32" West a distance of 428.50 feet to a 5/8" iron pin with I.D. cap set;

Thence North 87° 48' 00" West, passing a 5/8" iron pin with I.D. cap set at 815.82 feet, going a total distance of 827.87 feet to a nail set in the centerline of Township Road No. 144;

Thence with the centerline of said road, the following five courses

1) North 8° 50' 56" East a distance of 64.43 feet to a nail set,

- North 3° 50° 56° East a distance of 04.45 feet to a nail set,
 North 11° 54' 04" East a distance of 84.40 feet to a point,
 North 9° 36' 47" East a distance of 125.32 feet to a nail set,
 North 16° 12' 32" East a distance of 55.43 feet to a nail set, and
 North 23° 44' 42" East a distance of 110.89 feet to a nail set
 - on the north line of Section 9;

Thence leaving the centerline of said road and with the section line, South 87° 48' 00" East, passing a 5/8" iron pin with I.D. cap set at 9.90 feet, going a total distance of 745.79 feet to the place of beginning, containing 7.8474 acres, more or less, subject to the right of way of Township Road No. 144 and all easements of record.

The bearings used assumed the section line to be South 87° 48° 00" East and are to be used for the determination of angles only,

The above description was prepared from a survey made on June 11, 1986, by William R. Shaw, Ohio Professional Surveyor No. 6650.

Approved - Mathematically Hocking County Engineer's office By D. FN Data 6-13-86

William Rhan

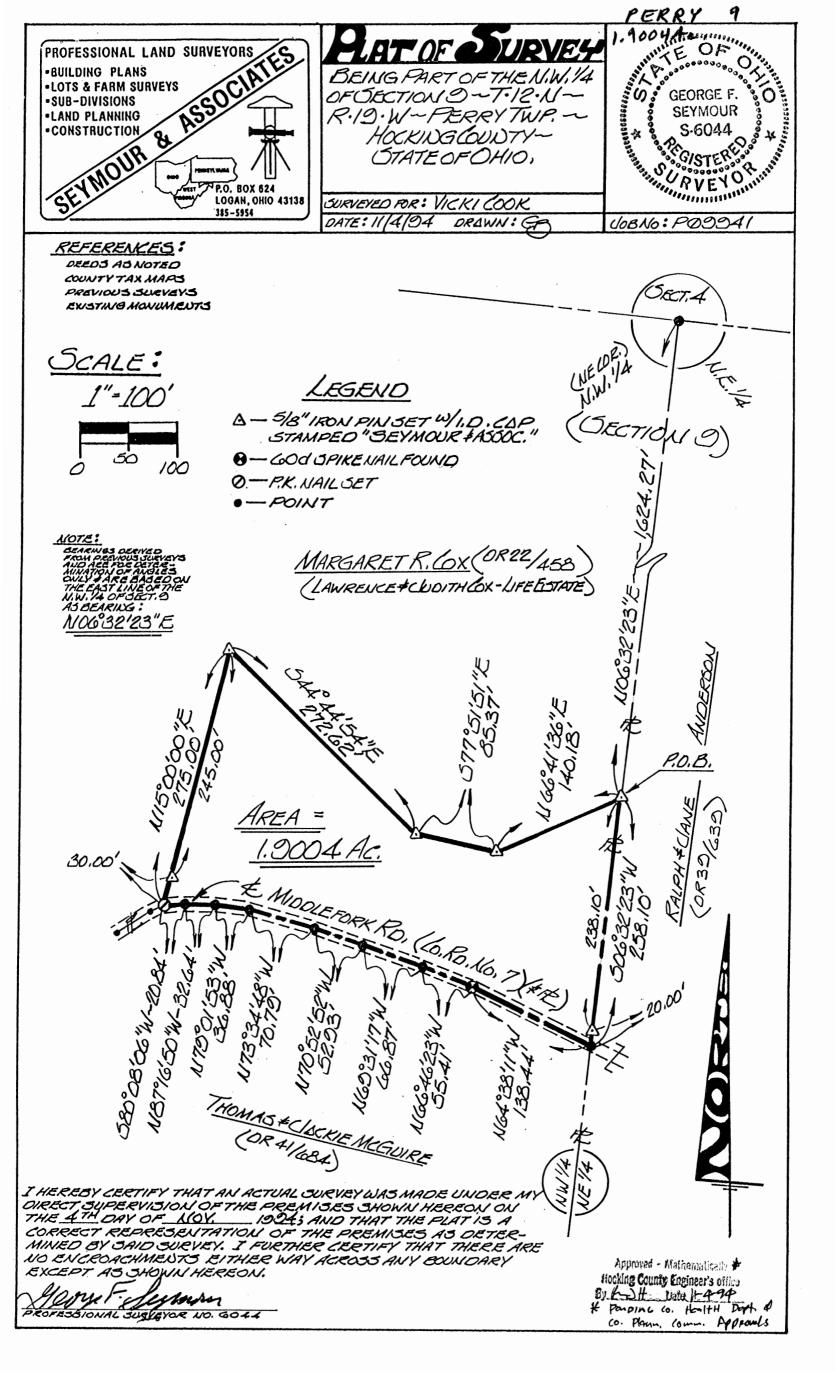


EXHIBIT "A"

Being a part of the tract of land that is now or formerly in the name of Margaret R. Cox as recorded in Official Record 22 at page 458, Hocking County Recorder's Office, (Lawrence and Judith Cox, Life Estate) said tract being part of the northwest quarter of Section 9, T12N, R19W, Perry Township, Hocking County, State of Ohio and being more particularly described as follows:

Beginning at a 5/8" X 30" iron pin with a plastic identification cap set on the grantor's east line and the east line of the northwest quarter of Section 9 from which the northeast corner of the northwest quarter of said section bears North 06 degrees 32 minutes 23 seconds East a distance of 1624.27 feet;

Thence along the grantor's east line and the east line of the northwest quarter, South 06 degrees 32 minutes 23 seconds West, passing through a 5/8" X 30" iron pin with a plastic identification cap set at 238.10 feet, going a total distance of 258.10 feet to a point being the grantor's southeast corner and in the center of County Road No. 7;

Thence leaving the east line of the northwest quarter and along the center of said road and the grantor's south line the following eight courses:

- [1] North 64 degrees 38 minutes 11 seconds West a distance of 138.44 feet to a 60d spike nail found;
- [2] North 66 degrees 46 minutes 23 seconds West a distance of 55.41 feet to a point;
- [3] North 69 degrees 31 minutes 17 seconds West a distance of 66.87 feet to a point;
- [4] North 70 degrees 52 minutes 52 seconds West a distance of 52.93 feet to a point;
- [5] North 73 degrees 34 minutes 48 seconds West a distance of 70.79 feet to a point;
- [6] North 79 degrees 01 minute 53 seconds West a distance of 36.88 feet to a point;
- [7] North 87 degrees 16 minutes 50 seconds West a distance of 32.64 feet to a point, and;
- [8] South 80 degrees 08 minutes 06 seconds West a distance of 20.84 feet to a P.K. nail set;

Thence leaving the grantor's south line and the center of said road and with a new line through the grantor's land the following four courses:

- [1] North 15 degrees 00 minutes 00 seconds East, passing through a 5/8" X 30" iron pin with a plastic identification cap set at 30.00 feet, going a total distance of 275.00 feet to a 5/8" X 30" iron pin with a plastic identification cap set;
- [2] South 44 degrees 44 minutes 54 seconds East a distance of 272.62 feet to a 5/8" X 30" iron pin with a plastic identification cap set;
- [3] South 77 degrees 51 minutes 51 seconds East a distance of 85.37 feet to a 5/8" X 30" iron pin with a plastic identification cap set, and;

[continued on page 2]

Page 1 of 2

EXHIBIT "A"

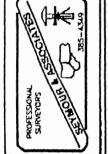
[4] North 66 degrees 41 minutes 36 seconds East a distance of 140.18 feet to the place of beginning, containing 1.9004 acres, more or less, and subject to the right of way of County Road No. 7 and all easements of record.

All 5/8" X 30" iron pins with plastic identification caps set are stamped "Seymour & Associates".

The bearings used in the above described tract were based on the east line of the northwest quarter of Section 9 as bearing North 06 degrees 32 minutes 23 seconds East and are for the determination of angles only.

The above described tract was surveyed by George F. Seymour, Ohio Professional Surveyor No. 6044, November 4, 1994.

Approved - Mathaniulisally # Hocking County Engineer's office By KL H Liste 11-4-14 # Penpine Co. Plan. Com. 1 Health Paper. Approals



B. g Port of the SOUTH HALF of the MORTHMILST HE of SECTION S, TOWNSHIP 12, RANGE 19 Situated in PERCY TOWNSHIP, HOCKING COUNTY, STATE OF ONIO SENNETH & AND JUDITH A. 20STON I hereby certify this Plat to be a true delimition of a Survay mada undar my Suparvision. ΛI Thanks Coullin Charles Coutalliar Rag. Survayor # 5721 1.493 Ac. North Hair (1/2) of SECTICN 9 Bridge Sirecom NOZOW South Half (1/2) of SECTION 9 APPROVED

Nerry # 9 1.993 Ac.

Being situated in the State of Ohio, County of Cocking, Township of Ferry, being a part of the South Half of the northwest quarter $(\frac{1}{4})$ of Section 9, Township 12, Range 19 and bounded as follows:

Beginning at a point in the south line of the northwest quarter of Section 9 said point being North 820 lest 1101.0 feet from the southeast corner of the northwest guarter of Section 9. thence with said south line North 970 West 431.01 feet, to the center of Biddle Fork Road (County Road 37) thence with the center of said road the following seven (7) bearings and distances:

lorth	31 ⁰	45.	29"	East	44 27	feet	to	a	point
orth	330	52'	09"	East	14.20	feet	to	а	point
lorth	4:0	11.	09"	East	4.39	feet	to	a	point
orth	510	05.	24"	East	97.37	feet	to	а	point
orth	460	11'	39"	East	35.51	feet	to	а	point
lorth	33°	10'	39"	East	72.56	feet	to	а	point
worth	220	091	04"	East	°9.79	feet	to	а	point

thence South 12° 19' 14" East 444.92 feet to the point of beginning Containing 1.993 acres, more or less.

Frior Reference Deed Vol

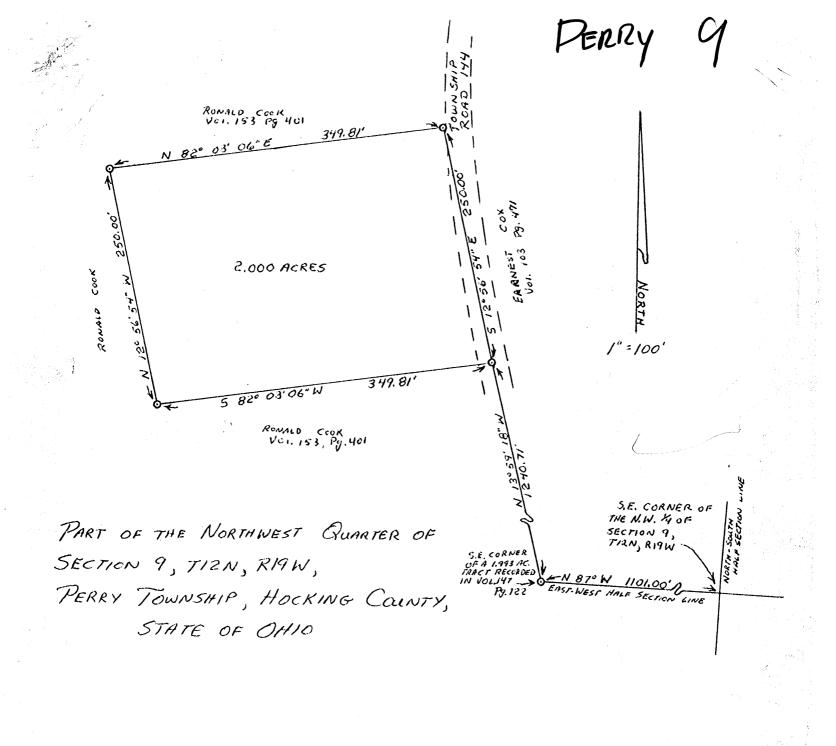
Fage

This property surveyed by Charles Coutellier Rev. Surveyor #5721

HPP ACLED HOCKING COUNTY ENG-MEERS OFFICE

151 0H10 43:38

5 9 14 R.C.



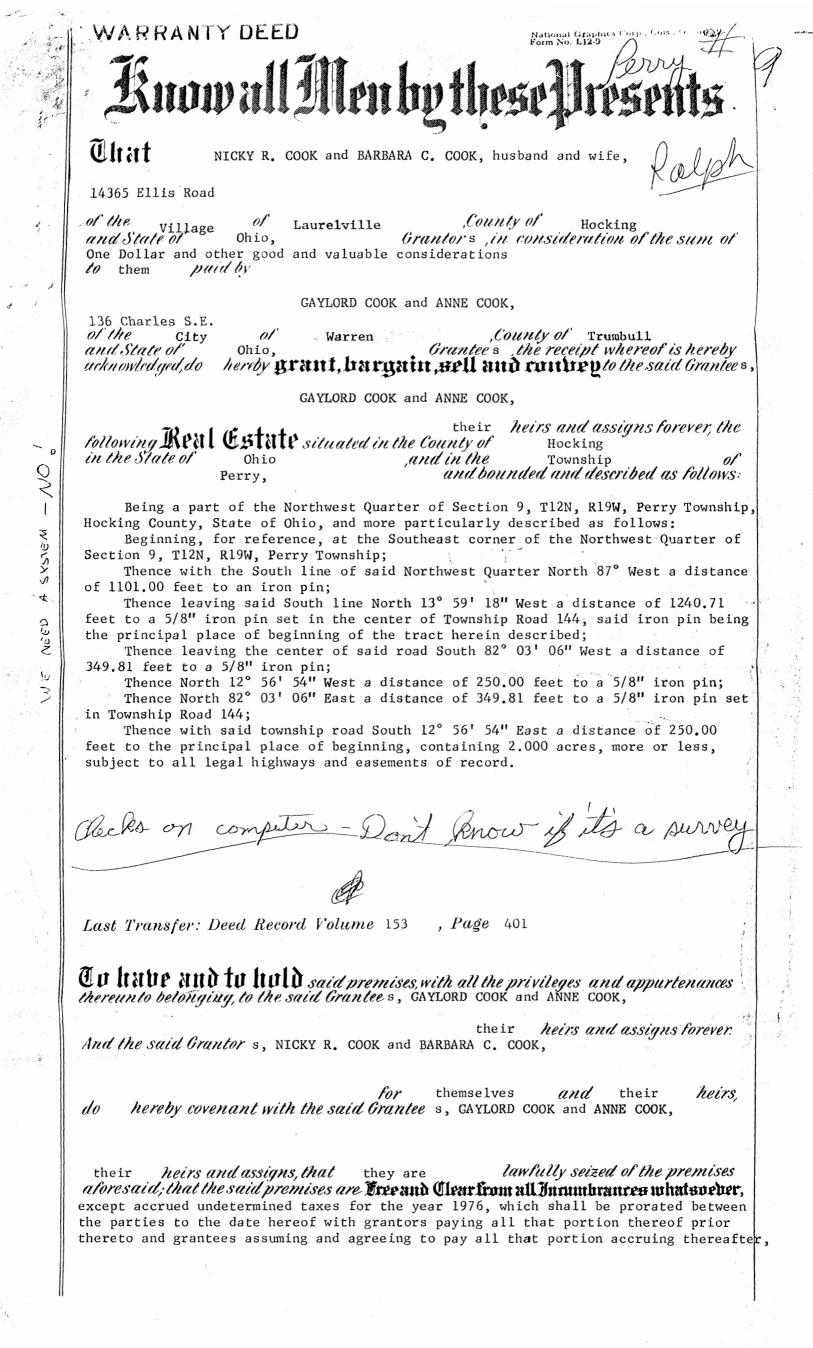
I HEARBY CERTIFY THAT AN ACTUAL SURVEY WAS MADE UNDER MY SUPERVISION OF THE PREMISES SHOWN HEREON ON THE IST DAY OF DECEMBER 1976; THAT THE FLAT IS A CORRECT REPRESENTATION OF THE PREMISES AS DETERMINED BY SAID SURVEY

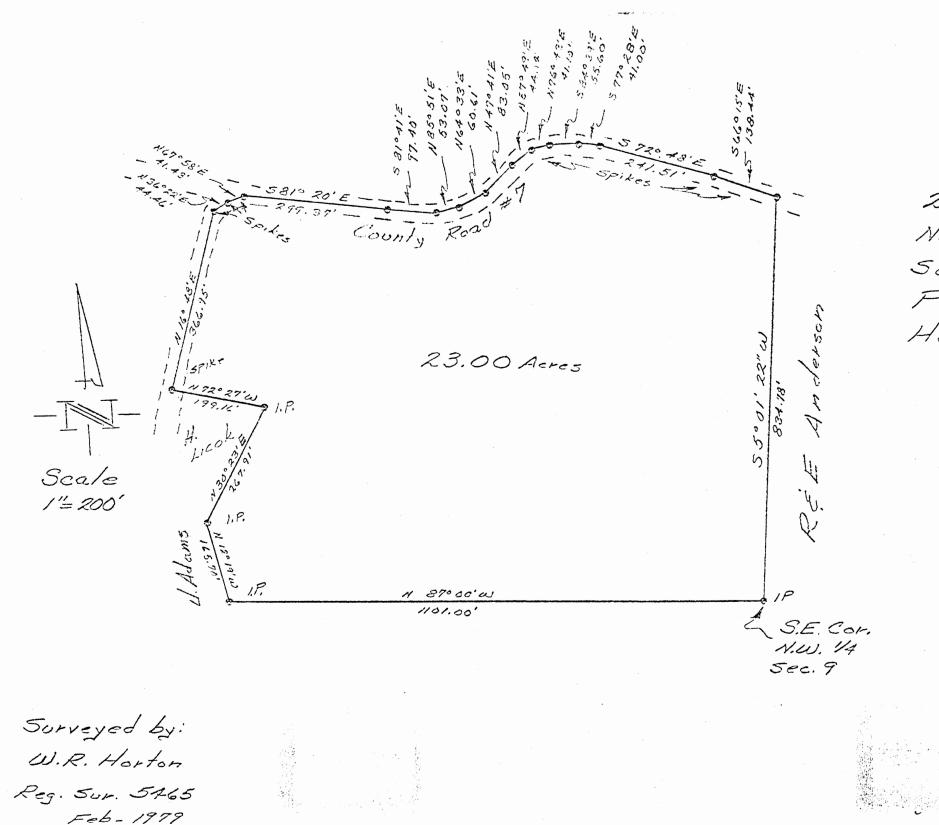
SURVEYOR NO. 6044 REGISTERED

GEORGE F. SEYMOUR & Assc. P.O.BOX 26 LOGAN, OHIO , 385- 4349

SURVEY FOR ROWIND COOK

AT ONE COUNTY ENGINEER'S OFFICE





PLAT OF 23.00 Acres in the Northwest 1/4 of Section 9, T. 12, R.19, Perry Township, Hocking County - Ohio

Approved - Mathematically Hocking County Engineer's Office By 127 _ TI Date 5-8-29

DESCRIPTION OF A 23.00 ACRE PARCEL OF LAND SITUATED IN THE NORTHWEST QUAPTER OF SECTION 9, TOWNSHIP 12, RANGE 19, PERRY TOWNSHIP, HOCKING COUNTY, CHIO AND BEING MORE ACCURATELY DESCRIBED AS FOLLOWS:

BEGINNING AT A IRON PIN IN THE SOUTHEAST CORNER OF THE NORTHWEST QUARTER OF SECTION 9; THENCE NORTH 87-00 WEST A DISTANCE OF 1101.00 FEET TO AN IRON PIN; THENCE NORTH 12-19 WEST A DISTANCE OF 165.70 FEMT TO AN IRON PIN: THENCE NORTH 30-23' EAST A DISTANCE OF 267.91 FEET TO AN IRON PIN: THENCE NORTH 72-27 WEST A DISTANCE OF 199.16 FEET TO A SPIKE IN THE CENTERLINE OF COUNTY ROAD 7; THENCE WITH SAID CENTERLINE THE FOLLOWING (14) COURSES AND DISTANCES:

(1) NORTH 16-48' EAST A DISTANCE OF 366.95 FEET TO A SPIKE. (2) NORTH 36-22' EAST A DISTANCE OF 44.46 FEET TO A SPIKE, (3) NORTH 67-58 EAST A DISTANCE OF 41.43 FELT TO A SPIKE. (4) SOUTH 81-20' EAST A DISTANCE OF 299.37 FEET TO A SPIKE. (5) SOUTH 81-41 EAST A DISTANCE OF 97.40 FEET TO A SPIKE. (6) NORTH 85-51 EAST A DISTANCE OF 53.07 FRET TO A SPIKE. (7) NORTH 64-33' EAST A DISTANCE OF 60.61 FEET TO A SPIKE. (8) NORTH 47°-41' EAST A DISTANCE OF 83.05 FEET TO A SPIKE. (9) NORTH 57°-49' EAST A DISTANCE OF 44.12 FEET TO A SPIKE. (10) NORTH 76-43 EAST A DISTANCE OF 41.10 FEET TO A SPIKE. (11) SOUTH 84-39 EAST A DISTANCE OF 55.60 FEET TO A SPIKE, (12) SOUTH 77-28' EAST A DISTANCE OF 41.00 FEET TO A SPIKE. (13) SOUTH 72-48' EAST A DISTANCE OF 241.51 FERT TO A SPIKE.

(14) SOUTH 66-15' EAST A DISTANCE OF 138.44 FEET TO A SPIKE; PHENCE SOUTH 5-01-22" WEST A DISTANCE OF 834.78 FEET TO AN IRON PIN THE TRUE PLACE OF BEGINNING AND CONTAINING 23.00 ACRES OF LAND SUBJECT TO ALL EASEMENTS AND RIGHT-OF-WAY OF RECORD.

A SURVEY OF THE ABOVE WAS MADE IN FEBRUARY 1979 BY W.R. HORTON REGISTERED SURVEYOR 5465.

> Approved - Mathematically Hocking County Engineer's Office P 11 Date 5-8-29

PERRY #9

N 500122E 5 87° 48' 30" E 1484.50' 128.50' IP. N.E. Cor. N.W. 1/4 SPIKE Sec. 9 -11-PLAT OF Scale 1"= 200' 52.68 Acres in the Northwest 1/4 of N 29° 29'E - 38.30' Section 9, T. 12, 1051 52.68 Acres N5º47'E R. 19, Perry 39.00' 44º14'W 18.81 N26°48'W Township, Hocking 70.06' 9 N 14º10'20 County - Otrio 75.32. N 4º 20'W NO" 53'E 1 13,39' 31.00' N 11º AT'E 45.68 11 Approved - Mathematically Sec. N2602815 101 12.90 N 30006'E Hocking County Engineer's Office 50:501 W. By F.N. R.G. Date 5-8-79 N 8° 30'E 32.00' 111 N 5002'W (j) 30.00' ET-NGOASW 89.00' J 8297.00 N73°20'W Surveyed by: 105.00 W.R. Horton N 2:014 52.00 Reg. 504. 5465 N 58° Feb- 1979 Road #7 ountu

DESCRIPTION OF A 52.68 ACRE PARCEL OF LAND SITUATED IN THE NORTHWEST QUARTER OF SECTION .9, TOWNSHIP 12, RANGE 19, PERRY TOWNSHIP, MCCKING COUNTY, OHIO AND BEING MORE ACCURATELY DESCRIPTED AS FOLLOWS:

REE PERRY-Hg

BEGINNING AT A FOINT IN THE MORTHEAST CORNER OF THE NORTHWEST WARTER OF SECTION 9; THENCE SOUTH 5-01-22" WEST A DISTANCE OF 428.50 TO AN IRON PIN THE TRUE PLACE OF BEGINNING; THENCE CONTUINING SOUTH 5-01-22" WEST A DISTANCE OF 1499.50 FEET TO A SPIKE IN THE CENTERLINE OF COUNTY 7; THENCE WITH THE SAID ROAD THE FOLLOWING (11) COURSES AND DISTANCES:

(1) NORTH 66-15' WEST A DISTANCE OF 138.44 FEET TO A SPIKE,

(2) NORTH 72-48' WEST A DISTANCE OF 241.51 FEET TO A SPIKE.

(3) NONTH 77-28' WEST A DISTANCE OF 41.00 FEET TO A SPIKE,

(4) NORTH 84°-39' WEST A DISTANCE OF 55.60 FEET TO A SPIKE,

(5) SOUTH 76-43' MEST A DISTANCE OF 41.10 FRET TO A SPIKE,

(6) SOUTH 57-49' WEST A DISTANCE OF 44.12 FEFT TO A SPIKE,

(7) SOUTH 47-41 WEST A DISTANCE OF 83.05 FRET TO A SPIKE,

(8) SOUTH 64°-33' MEST A DISTANCE OF 60.61 FEET TO A SPIKE,

(9) SOUTH 85-51 WEST A DISTANCE OF 53.07 FEFT TO A SPIKE,

(10) NORTH 81-41 WEST A DISTANCE OF 97.40 FEET TO A SPIKE,

(11) NORTH 81°-20' WEST A DISTANCE OF 299.37 FEET TO A SPIKE, IN THE INTERSECTION OF COUNTY ROAD 7 AND FLLIS ROAD; THENCE WITH SAID ROAD THE FOLLOWING (20) COURSES AND DISTANCES:

(1) NORTH 73°-41' WEST A DISTANCE OF 194.92 FEET TO A SPIKE,

(2) NORTH 73°-20' WEST A DISTANCE OF 105.00 FEET TO A SPIKE,

(3) NORTH 82-32' MEST A DISTANCE OF 97.00FEET TO A SPIKE,

(4) NORTH 58-45' WEST A DISTANCE OF 42.98 FEET TO A SPIKE,

(5) NORTH 21-14 WEST A DISTANCE OF 52.00 FEET TO A SPIKE,

(6) NORTH 6-45 WEST A DISTANCE OF 89.00 FEET TO A SPIKE,

(7) NORTH 12-29 WEST A DISTANCE OF 291.35 FEET TO A SPIKE,

(8) WORTH 5-02 WEST A DISTANCE CF 30.00 FEET TO A SPIKE,

(9) NORTH 8-30 EAST A DISTANCE OF 32-CO FEET TO A SPIKE,

(10) NORTH 26-28 EAST A DISTANCE OF 42.90 FEET TO A SPIKE.

(11) NORTH 30°-06' EAST A DISTANCE OF 50.58 FEET TO A SPIKE, (12) NORTH 11°-47' EAST A DISTANCE OF 45.68 FEET TO A SPIKE, (13) NORTH 20°-58' EAST A DISTANCE OF 10.39 FEET TO A SPIKE, (14) NORTH 4°-20' WEST A DISTANCE OF 31.00 FEET TO A SPIKE, (15) NORTH 14°-10' WEST A DISTANCE OF 75.32 FEET TO A SPIKE.

(16) NORTH 26-48 WEST A DISTANCE OF 40.06 FEET TO A SPIKE,

(17) NORTH 44-14 WEST A DISTANCE OF 18.81 FEET TO A SPIKE,

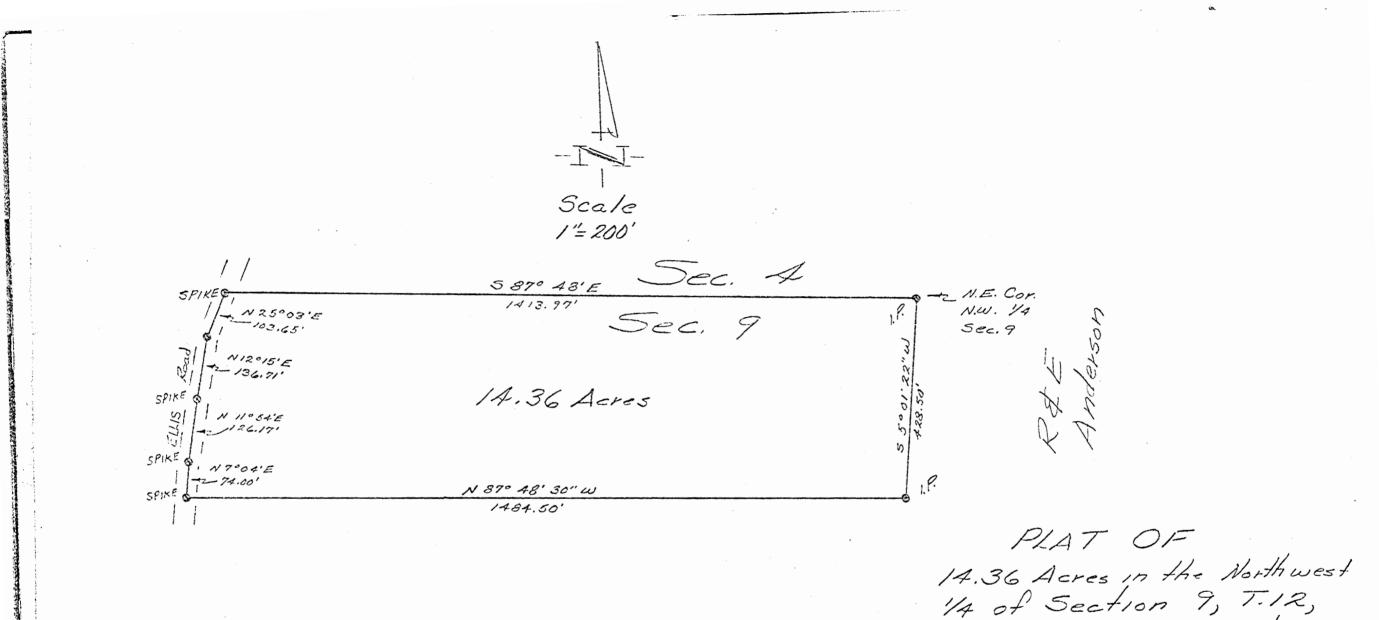
(18) NOFTH 5-47' EAST A DISTANCE OF 39.00 FEEN TO A SPIKE,

(19) NORTH 29-29 EAST A DISTANCE OF 88.30 FEMP TO A SPIKE,

(20) NORTH 23-34 EAST A DISTANCE OF 501.98 FEET TO A SPIKE; THENCE SOUTH 87-48-30 EAST A DISTANCE OF 1484.50 FEET TO AN IRON PIN THE TRUE PLACE OF BEGINNING AND CONTAINING 52.68 ACRES OF LAND SUBJECT TO ALL EASEMENTS AND RIGHT-OF-WAYS OF RECORD.

A SURVEY OF THE ABOVE WAS MADE IN FEBRUARY 1979 BY W.R. HORTON REGISTERED SURVEYOR 5465.

Approved - Mathematically Hocking County Engineer's Office By K. G. F.N. Date 5-8-79 Ì



Surveyed by: W.R. Horton Reg. Sur. 5465 Feb-1979

Approved - Mathematically Hoching County Engineer's Office R. Date 5-8-78

R.19, Perry Township,

Hocking County - Ohio

DESCRIPTION OF A 14.36 ACRE PARCEL OF LAND SITUATED IN THE NORTHWEST QUARTER OF SECTION 9, TOWNSHIP 12, RANGE 19, PERRY TOWNSHIP, HOCKING COUNTY, OHIO AND BEING MORE ACCURATELY DESCRIBED AS FOLLOWS:

ik

PERRY # 9 14.36 Ac.

BECINNING AT AN IRON PIN IN THE NORTHEAST CORNER OF THE NORTHWEST QUARTER OF SECTION 9; THENCE SOUTH 5-01-22" WEST A DISTANCE OF 428.50 FRET TO AN IRON PIN; THENCE NORTH 87-48-30" WEST A DISTANCE OF 1484.50 FEET TO A SPIKE IN THE CENTERLINE OF ELLIS ROAD; THENCE WITH SAID ROAD THE FOLLOWING (4) COURSES AND DISTANCES:

(1) NORTH 7-04 EAST A DISTANCE OF 74.00 FEET TO A SPIKE,

(2) NORTH 11-54 EAST A DISTANCE OF 126.17 FEET TO A SPIKE.

(3) NORTH 12-15' EAST A DISTANCE OF 136.71 FEET TO A SPIKE.

(4) NORTH 25-03 EAST A DISTANCE OF 103.65 FEET TO A SPIKE; THENCE SOUTH 87-48 EAST A DISTANCE OF 1413.97 FEET TO AN IRON PIN THE TRUE PLACE OF BEGINNING AND CONTAINING 14.36 ACRES OF LAND SUBJECT TO ALL EASEMENT AND RIGHT-OF-WAY OF RECORD.

A SURVEY OF THE ABOVE WAS MADE IN FEBRUARY 1979 BY W.R. HORMON REGISTERED SURVEYOR 5465.

Approved - Mathematically Hocking County Engineer's Office By ± 21 R ± 2 Date $\pm 5 - 8 - 79$

Perry Twp, Sec. 9 2.423 Ac. E 0 F 0 PLAT OF SURVEY PROFESSIONAL LAND SURVEYORS GEORGE SITUATE IN THE nrià F SOUTHWEST QUARTER OF SEYMOUR S-6044 -SECTION 9, TIQN, RIGW, X. PERRY TOWNSHIP HOCKING COUNTY 0410 P.O. Box 624 DATE: FEB 20 830 W. Hunter St. (740) 385-4349 Logan, Ohio 43138 2008 GFS FOR: POPOBI MORGAN É JENNIFER FAIRCHILD = 100' NOTE: BEARINGS DERIVED FROM MONUMENTS FOUND ON SOUTH LINE OF SECTION 9 AS BEARING N 87° 53'58"E AND ARE FOR 50 100 THE DETERMINATION OF ANGLES ONLY. NOTE: 30' WIDE EASEMENT BEING RETAINED BY THE GRANTOR HEREIN TO REVERT TO THE GRANTER HEREIN UPON TRANSFER OF ADJACENT LAND. LEGEND △= 5/8"×30" IRON PIN N/14" PLASTIC I.D. CAP STAMPED "SEYMOUR &ASSOC." SET A=5/8" IRON PIN W/21/2" ALUMINAM I, D. CAP STAMPED 402'T FOUND 0 = POINT HENRYE DOROTHY WILMOTH 210-476 APPROVED MATHEMATICALLY ä Hocking County Engineer's Office By: <u>CW</u> Date: M. <u>2</u> D.21 Y. <u>08</u> ω 11 N52°46'57"E WY DE 519°37'25'E N67047'40'E g N 89.04' 71.54 30 4 7 REFERENCES 210. TRAILER TO BE REPLACED BY HOUSE DEEDS AS NOTED °, PREVIOUS SURVEYS TAX MAPS 50 Ľ 201 2.423 ACRES ħ 00 L 5. W. CORNER OF SECTION 9 TI2NI, RIGW 83.82' N 87° 53'58* E SEC.9 587° 53' 58" W DK 323.79 SEC. 16 NDDIE FORK 625.06 LINDA MOSMEIER 0. R. 170 - 166 0. R. 146 - 452,545 0. R. 47 - 274 I HEREBY CERTIFY THAT THIS PLAT WAS PREPARED FROM AN ACTUAL FIELD SURVEY OF THE PREMISES IN FEBRUARY OF 200 B AND FROM EXISTING PUBLIC RECORDS AND THAT SAID PLAT CORRECTLY SHOWS THE LIMITS OF THE PARCEL TO BE CONVEYED. THIS CERTIFICATION WAS MADE BY ME ON THIS <u>20</u> DAY OF FEBRUARY, 2008 p mon ngo GEORGE F. SEYMOUR OHIO PROFESSIONAL SURVEYOR NO. 6044 ©200 SEYMOUR & ASSOCIATES

EXHIBIT "A" 2.423 ACRE TRACT

Being a part of the tract of land in the name of Henry and Dorothy Wilmoth as recorded in Deed Book 210 at page 476, Hocking County Recorder's Office, said tract being situated in the southwest quarter of Section 9, T12N, R19W, Perry Township, Hocking County, State of Ohio, and being more particularly described as follows:

Beginning at a 5/8" iron pin set on the south line of the grantor on the south line of Section 9 from which a 5/8" iron pin with a 2-1/2" aluminum identification cap stamped "4027" found on the southwest corner of Section 9 bears South 87 degrees 53 minutes 58 seconds West a distance of 625.06 feet;

Thence leaving said south line, North 21 degrees 04 minutes 56 seconds West a distance of 281.84 feet to a 5/8" iron pin set;

Thence North 67 degrees 47 minutes 40 seconds East a distance of 71.54 feet to a 5/8" iron pin set;

Thence North 52 degrees 46 minutes 57 seconds East a distance of 87.67 feet to a 5/8" iron pin set;

Thence North 46 degrees 36 minutes 57 seconds East, passing through a 5/8" iron pin set at 125.99 feet, going a total distance of 148.14 feet to a point in the center County Road #7 (Middlefork Road);

Thence along the center of said road the following four courses:

- 1. South 18 degrees 38 minutes 11 seconds East a distance of 128.75 feet to a point,
- 2. South 19 degrees 37 minutes 25 seconds East a distance of 89.04 feet to a point,
- 3. South 25 degrees 48 minutes 28 seconds East a distance of 206.89 feet to a point, and
- 4. South 26 degrees 15 minutes 21 seconds East a distance of 45.50 feet to a point on the south line of Section 9 and the grantor's south line;

Thence along the south line of the grantor and the south line of Section 9, South 87 degrees 53 minutes 58 seconds West, passing through a 5/8" iron pin set at 83.82 feet, going a total distance of 323.79 feet to the point of beginning, containing 2.423 acres, more or less, subject to the right of way of County Road #7 and all easements of record.

This tract is subject to a 30 foot wide ingress egress easement along the north line being retained by the grantor herein and will revert to the grantee herein upon the transfer of the adjacent tract.

The bearings used in this survey are based in monuments found on the south line of Section 9 as bearing North 87 degrees 53 minutes 58 seconds East and are for the determination of angles only.

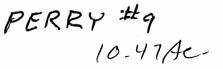
The iron pins set in this survey are 5/8" X 30" iron pins with a 1-1/4" plastic identification cap stamped "Seymour & Assoc.".

This description was prepared from a survey made by George F. Seymour, Ohio Professional Surveyor No. 6044 in February 2008.

ription was p. No. 6044 in Februa. Here F. Seymour, P.S. #6044 S-ECHA Seymour, P.S. #6044 2-20-08 George F. Seymour, P.S. #6044 APPROVED MATHEMATICALLY Hocking County Engineer's Office By: <u>CW</u> Date: M. <u>2</u> D. <u>21</u> Y. 08

Seymour & Associat 830 W. Hunter St. Logan, Ohio 43138 tes

E.EC. Cox Sec. A 5 87° 48' E 5ec. 9 IP 41 SPIKE Scale 5PIKE 1"= 100' 00 74. کی کی ISPIKE 10.47 Acres FILIS Ŋ SPIKE 1. NY 184 A 2'0 00 PLAT OF 10,47 Acres in the Approved - Mathematically Hocking County Engineer's Office By <u>R.G. F.M.</u> Date <u>5-8-79</u> N.W. 1/4 of Section 9, T.12, R.19, Perty Township, Hocking Surveyed by: W.R. Horton County - Ohio Reg. Sur. 5465 Feb 1979



(\mathcal{I})

DESCRIPTION OF A 10.47 ACRE PARCEL OF LAND SITUATED IN THE NORTHWEST QUARTER OF SECTION 9, TOWNSHIP 12, RANGE 19, PERRY TOWNSHIP, HOCKING COUNTY, CHIC AND BEING MORE ACCURATELY DESCRIBED AS FOLLOWS:

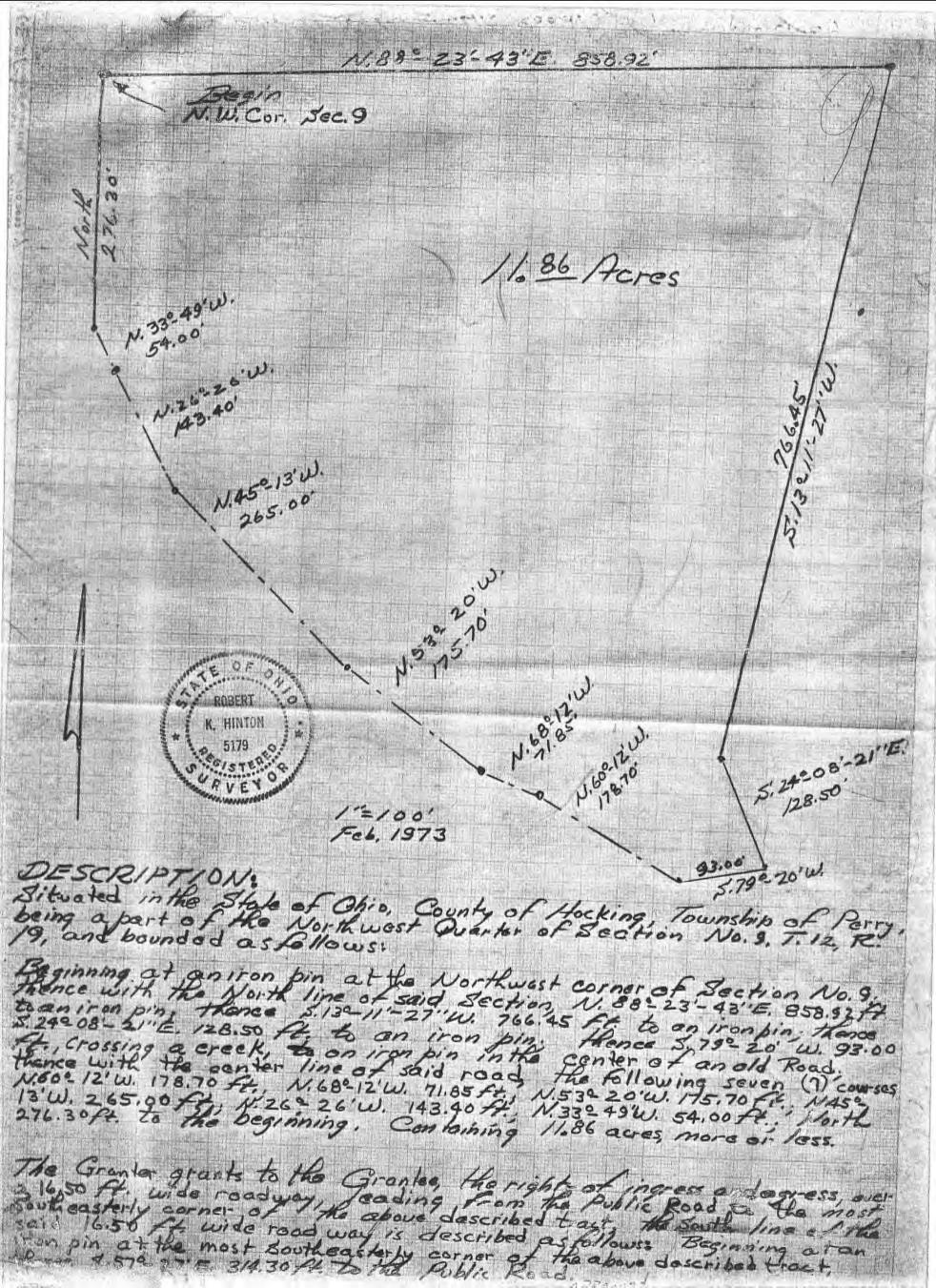
BEGINNING AT A POINT IN THE NORTHEAST CORNER OF THE NORTHWEST QUARTER OF SAID SECTION 9; THENCE NORTH 87-48' WEST A DISTANCE OF 1413.97 FEET TO A SPIKE IN THE CENTERLINE OF ELLIS ROAD THE TRUE PLACE OF BEGINNING; THENCE WITH THE CENTERLINE OF SAID ROAD THE FOLLOWING (7) COURSES AND DISTANCES:

- (1) SOUTH 25-03' WEST A DISTANCE OF 103.65 FEET TO A SPIKE,
- (2) SOUTH 12-15 WEST A DISTANCE OF 136.71 FEET TO A SPIKE,
- (3) SOUTH 11°-54' WEST A DISTANCE OF 126.17 FEET TO A SPIKE,
- (4) SOUTH 7-04 WEST A DISTANCE OF 74.00 FEET TO A SPIKE,
- (5) SOUTH 23-34 WEST A DISTANCE OF 501.98 FEET TO A SPIKE,
- (6) SOUTH 29-29 WEST A DISTANCE OF 88.30 FEET TO A SPIKE,

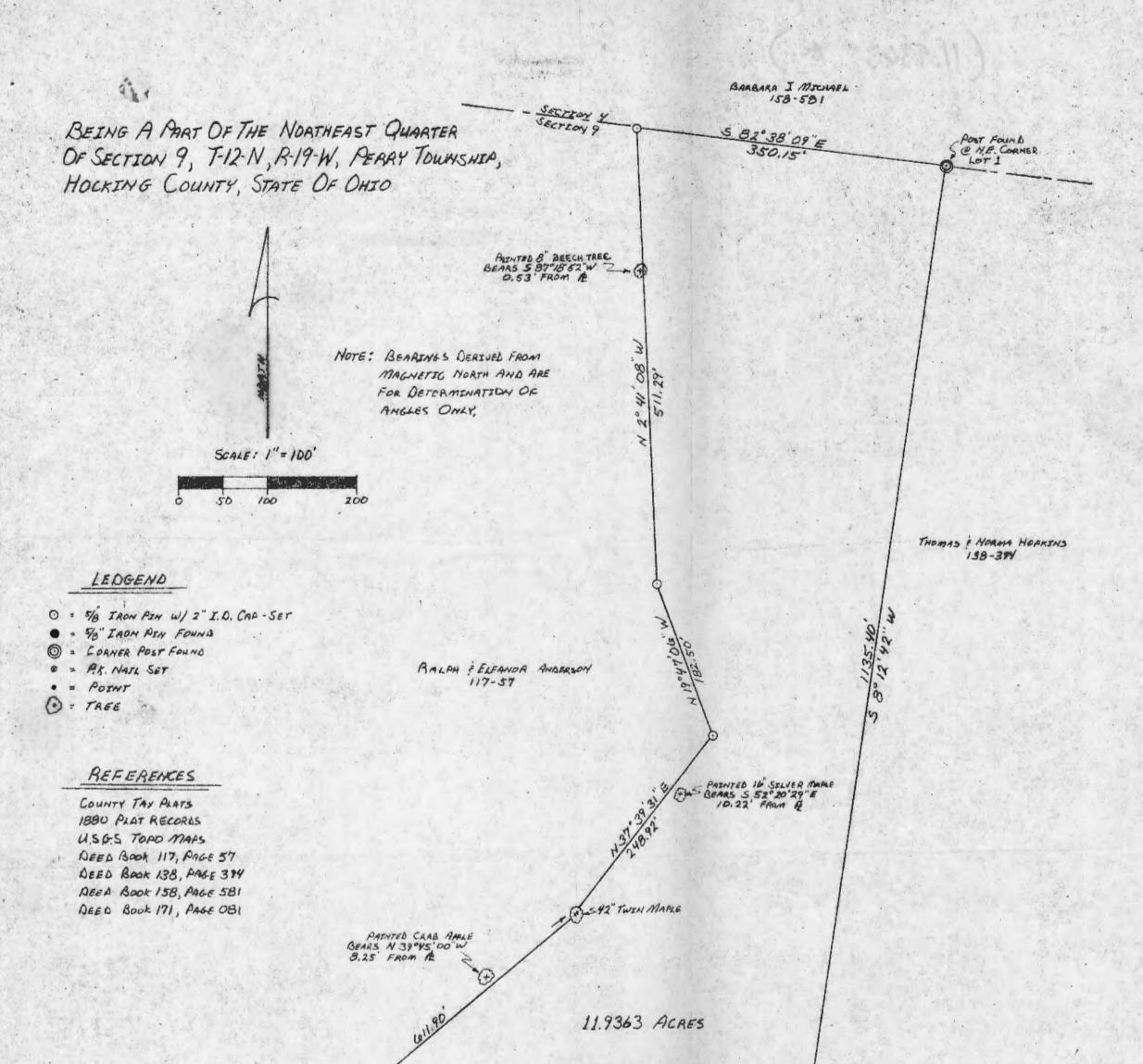
(7) SOUTH 5-47 WEST A DISTANCE OF 39.00 FEET TO A SPIKE; THENCE NORTH 68-59 WEST A DISTANCE OF 452.28 FEET TO AN IRON PIN; THENCE NORTH 84-53-21 EAST A DISTANCE OF 93.00 FEET TO AN IORN PIN; *(course missing) FINT thence N 18°44 50 W, 128.50 to an iron pin; THENCE NORTH 18-35/A DISTANCE OF 766.45 FEET TO AN IRON PIN; THENCE SOUTH 87-48 EAST A DISTANCE OF 483.14FEET TO A SPIKE THE TRUE PLACE OF BEGINNING AND CONTAINING 10.47 ACRES OF LAND SUBJECT TO ALL EASEMENTS AND RIGHT-OF-WAYS OF RECORD.

A SURVEY OF THE ABOVE WAS MADE IN FEB. 1979 BY W.R. HORTON REGISTERED SURVEYOR 5465.

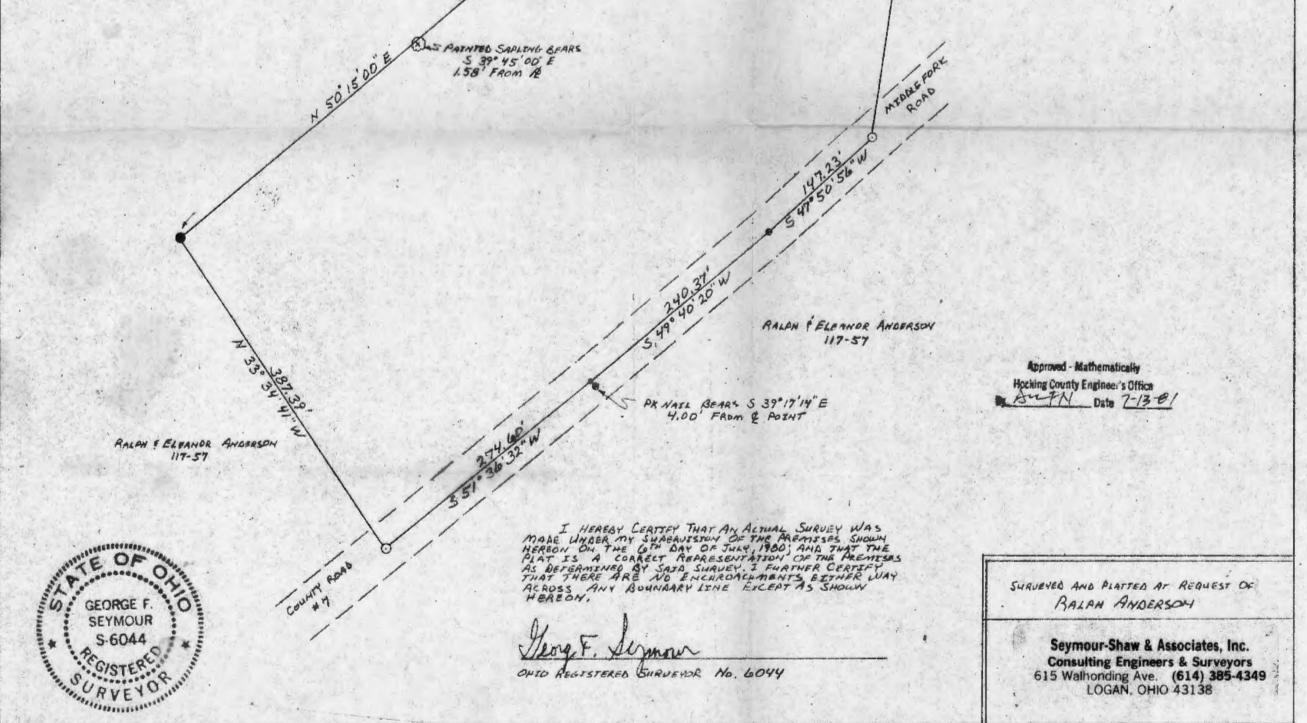
Approved - Mathematically Hoching County Engineer's Office By_ENKC Date S-OP-79

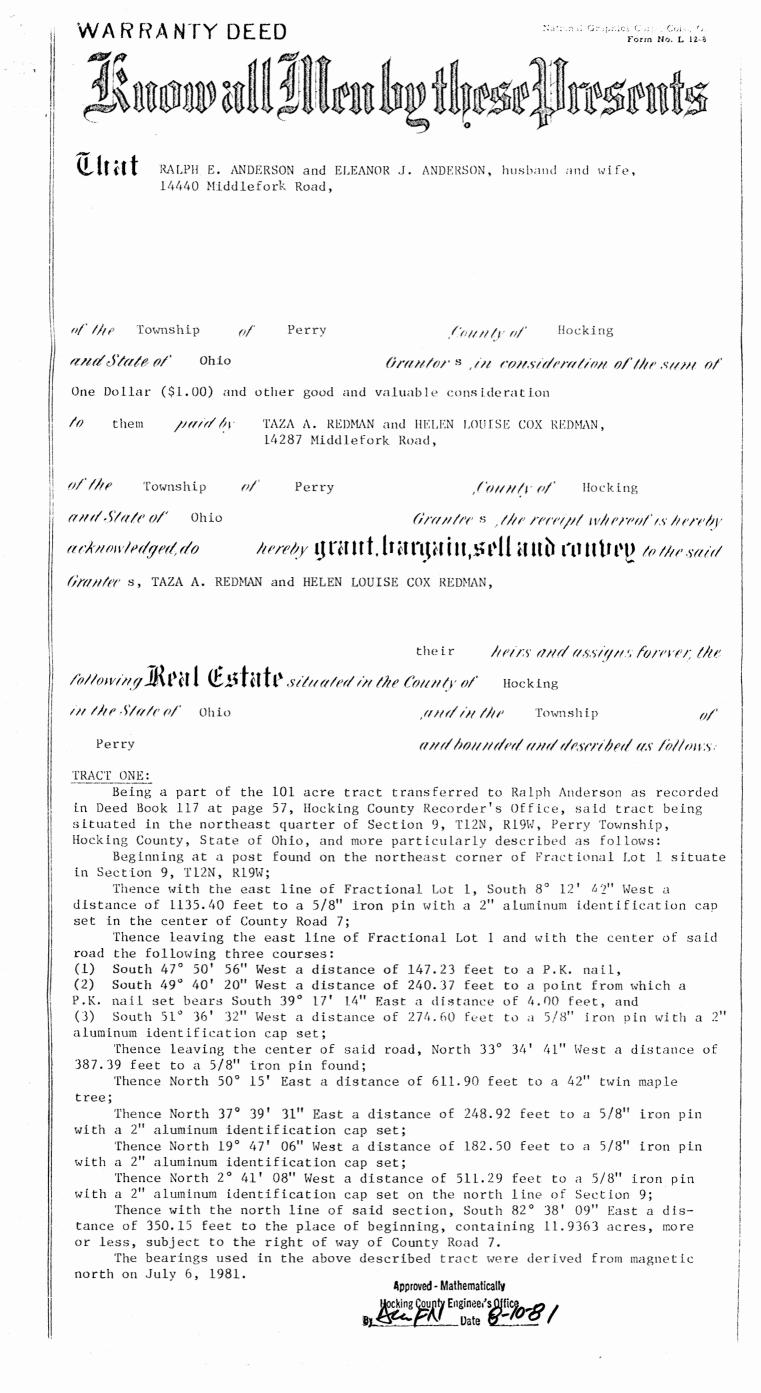


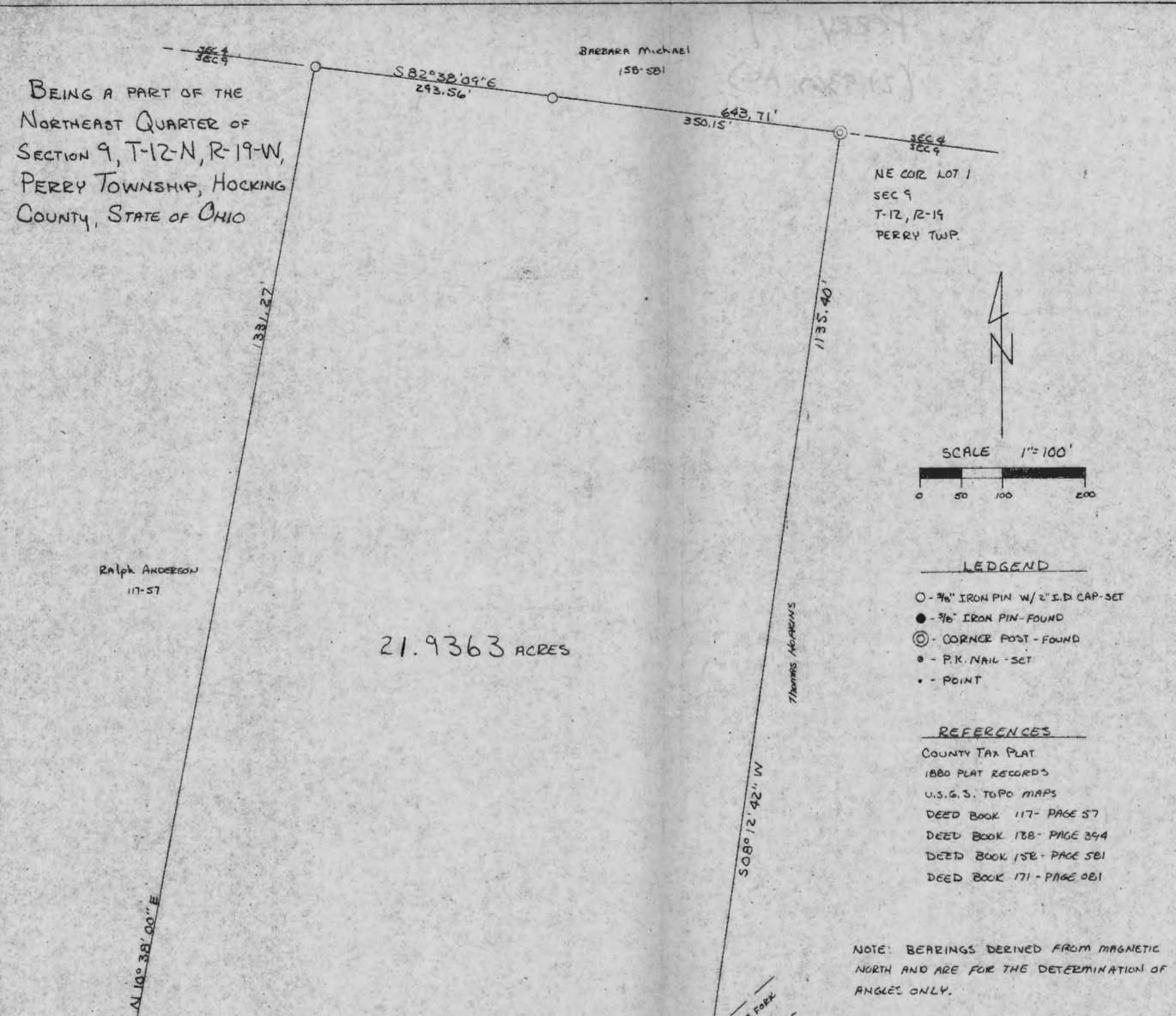
RECEIVED JUL 1 4 1981



110







LIPROND Approved - Mathematically Hocking County Enginees's Office I hereby certify that an actual survey was made under my subervision of the premises shewn herein on the GTH day of JULY , 1981 ; and that the plat is a corract representation of the premises as perarbillosd by said survey. t for the pendly that there are me engreathments either way ecrose any tauge thing line sucond as shown fierena. Togy F. Seman 11/100 OHIO REGISTERED SORVEYOR P.K. NAIN BEARS 53907719"E 4.0' FROM & POINT NO. 6044 RAIPH ANDERSON 117-57 RALPH ANDERSON 117-57 EOF 0 GEORGE F. 10: Seymour-Shaw & Associates, Iric, SEVINOUR Consulting Engineers & Surveyors 615 Walhonding Ave. (614) 385-4349 LOGAN: OHIO 43138 S-6044 152 PVEYO State Property and the state of SURVEYED & PLATED AT REQUESTIF RALPH ANDERSON

Seymour-Shaw & Associates, Inc.

Consulting Engineers & Surveyors

WILLIAM R. SHAW, P.E., P.S. GEORGE F. SEYMOUR, P.S. PHONE 614 - 385-4349 615 WALHONDING AVE. LOGAN, OHIO 43138

Description of Survey for Ralph Anderson

Being a part of the 101 acre tract transferred to Ralph Anderson as recorded in Feed Book 117 at page 57, Hocking County Recorder's Office, said tract being situated in the northeast guarter of Section 9, T12N, R19W, Perry Township, Hocking County, State of Ohio, and more particularly described as follows:

Beginning at a post found on the northeast corner of Fractional Lot 1 situate in Section 9, T12N, R19W;

Thence with the east line of Fractional Lot 1, South 8° 12' 42" West a distance of 1135.40 feet to a 5/8" iron pin with a 2" aluminum identification cap set in the center of County Foad 7;

Thence leaving the east line of Fractional Lot 1 and with the center of said road the following three courses:

(1)South 47° 50' 56" West a distance of 147.23 feet to a P.K. nail, (2)South 49° 40' 20" West a distance of 240.37 feet to a point from which a P.K. nail set bears South 39° 17' 14" East a distance of 4.00 feet,

(3)South 51° 36' 32" West a distance of 274.60 feet to a 5/8" iron pin with a 2" aluminum identification cap set;

Thence leaving the center of said road, North 33° 34' 41" West a distance of 387.39 feet to a 5/8" iron pin found;

Thence North 10° 38' East a distance of 1331.27 feet to a 5/8" iron pin with a 2" aluminum identification cap set on the north line of Section 9;

Thence with the north line of said section, South 82° 38' 09" East, passing through a 5/8" iron pin with a 2" aluminum identification cap set at 293.56 feet, going a total of 643.71 feet to the place of beginning, containing 21.9363 acres, more or less, subject to the right of way of County Road 7.

The bearings used in the above described tract were derived from magnetic north on July 6, 1981.

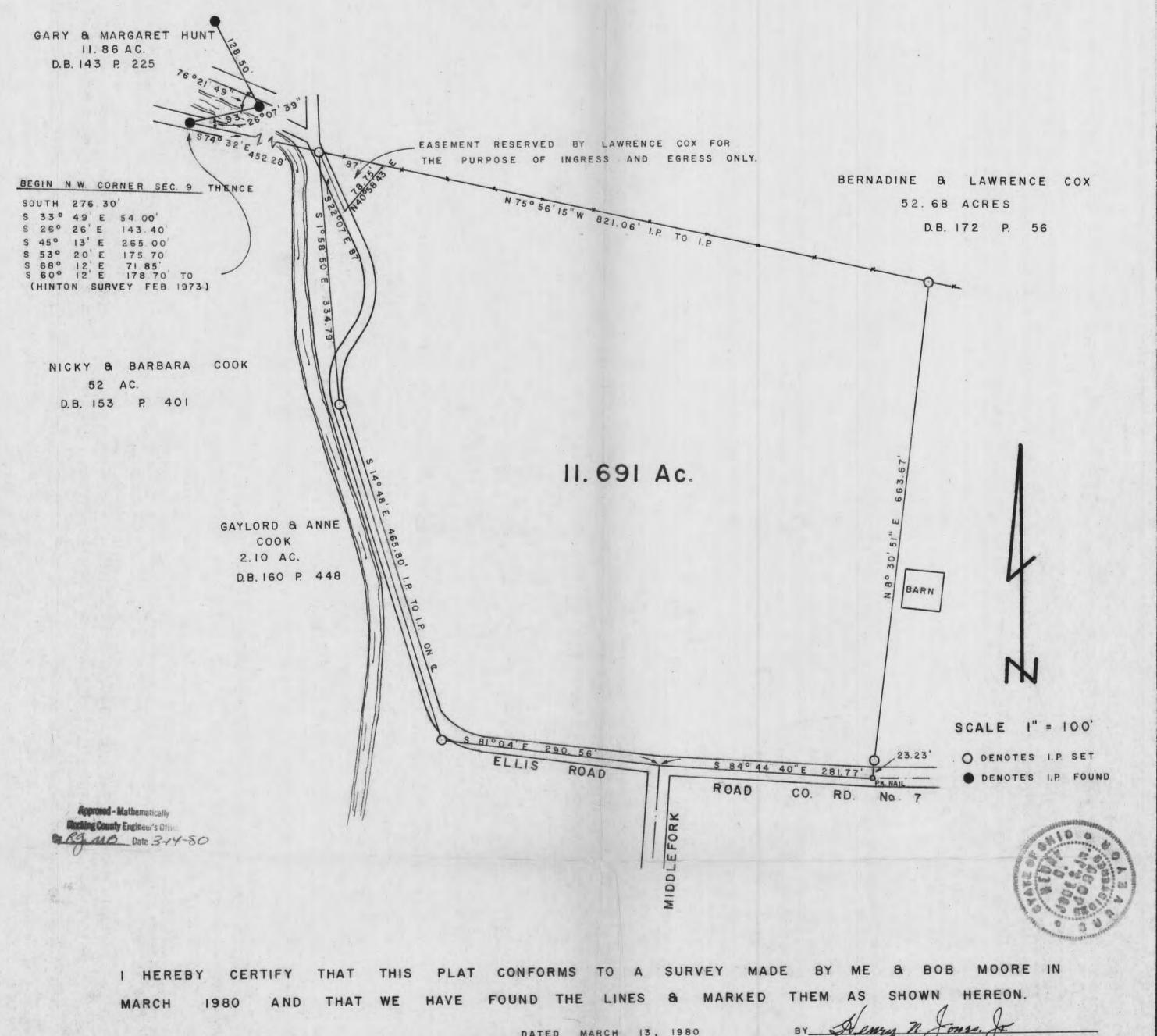
The above described tract was surveyed by George F. Seymour, Ohio Registered Surveyor No. 6044, July 6, 1981.

Approved - Mathematically Hocking County Engineer's Office

Leorgit. Jermin

PLAT OF SURVEY FOR

LAWRENCE COX TO DELINEATE A 11.691 ACRE TRACT OF LAND OUT, OF A 52.68 ACRE TRACT SITUATED IN THE N.W. QTR. OF SECTION 9, TP. 12, R. 19, PERRY TOWNSHIP, HOCKING COUNTY, OHIO, SAID 52.68 ACRE TRACT TRANSFERRED TO HIM AS SHOWN OF RECORD IN DEED BOOK 172 PAGE 56.



DATED MARCH 13, 1980

REGISTERED SURVEYOR No. 4027 HENRY N. JONES JR.

Perry Twp. Sec. 9 Approved - Mathematically Hocking County Engineer's Officer By AQ MB Date Week Meneription for Survence Leox 11.691 Ac. 3-14-50 Being a part of the Northwest Quarter of

Section 9, Township 12, Range 19, Perry Township, Hocking County, Ohio and more particularly described as follows: Beginning for a point of reference at the Northwestcorner of Section 9 thence with and along the following Beven Courses; South 276.30 feet; 533° 49' E 54.00 feet; 526° 26' E 143.40 feet; 545° 13' E 245.00 feet; 553° 20' E 175.70 feet; 568' 12' E 71.85 feet & 560° 12' E 178.70 feet to an Iron pin et in the South line of the Gary & Margaret Hunt 11.86 acre tract (DB 143 p 225)

Thence 5 74° 32' E for a distance of 452.28 feet to an iron pin in ELLIS Road, this last said iron pin being the true place of beginning of this description.

Thence S 1° 58' 50" E for a distance of 334.79 feet to an Iron pin in the center of Ellis Road;

Thence 5 14° 48' E with and along the center of Ellis Road for a distance of 465.80 feet to an iron pin; Thence 5 81° 04' E with and along the center of Ellis Road for a distance of 290.56 feet to a point where the center of Middlefork Road intersects the center of Ellis Road;

Thence 584° 44' 40" E with and along the center of Middlefork Road for a distance of 281.77 feet to a P.K. Nail

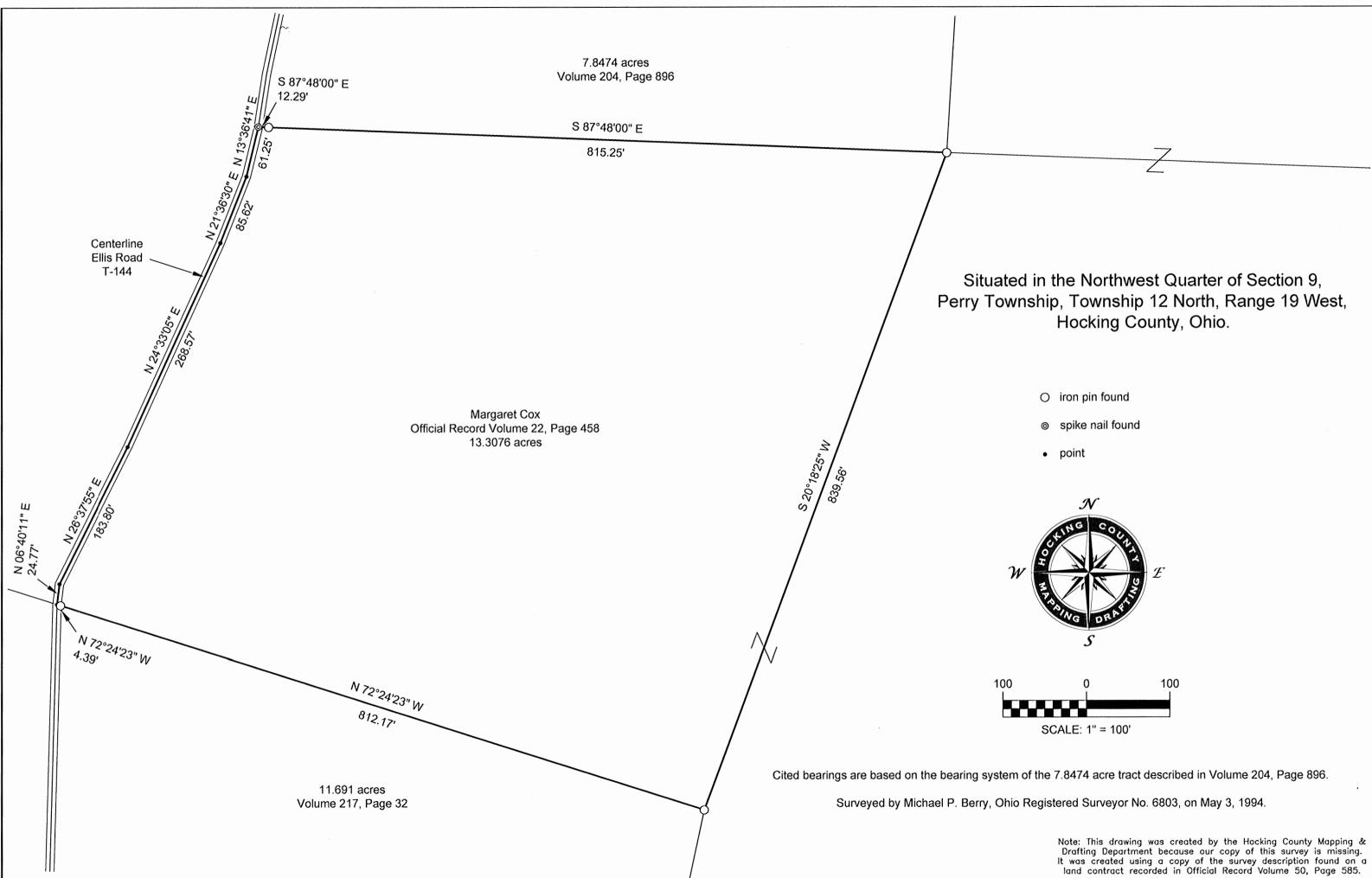
Thence N 8' 30' 51"E for a distance of 663.67 feet to an iron pin, passing an iron pin on line at 23.23 feet;

Thence N 75° 56 15" W for a distance of 821.06 feet to the iron pin at the true place of beginning of this description, containing 11.691 Acres, more or less, of land, subject to Highway and any other easements of record,

And subject to an easement reserved by the

Grantor herein, for the purpose of ingress and

find subject to an easement reserved by the Grantor herein for the purpose of Ingress and Egross only, on the following described triangle of land; Beginning of the iron pin of the true place of beginning of description of the above described 11,691 Acre track; Thence S 22° 07'E along the center of Ellis Read, (as it exists today) for a distance of 87.00 feet to a point; Thence N 40° 58' 43" E for a distance of 78.75 test to a point in the north line of the above described 11.691 Here tract; Thence N 75° 56' 15" W for a distance of 87.00 test to the won pin at the place of beginning of this casement description. It being agreed and understood that this easement is reserved by the Grantor heroin for ingress and egross to his lands lying north of the said 11, 691 Acre tract and for no other purpose. This description prepared by Henry N. Jones, Jn Registered Surveyor No 4027 From an actual survey of the 11, 691 Acre tract made in March 1980.



"Exhibit A"

Being a part of a tract of land last transferred in Vol. 22, Pg. 458, Hocking Co. Official Records, situated in the NW 1/4 of Sec. 9, Perry Twp., T-12 N, R-19 W, Hocking Co., Ohio, and being more particularly described as follows;

Beginning at an iron pin found on the SE corner of a 7.8474 Ac. tract described in Vol. 204, Pg. 896;

Thence, with a new line, S 20° 18' 25" W a distance of 839.56 ft. to an iron pin found on the northeasterly corner of an 11.691 Ac. tract described in Vol. 217, Pg. 32;

Thence, with the north line of said 11.691 Ac. tract, N 72° 24' 23" W, passing an iron pin found at 812.17 ft., going a total distance of 816.56 ft. to a point in the center of Twp. Rd. No. 144;

Thence with the center of Twp. Rd. No. 144 the following five (5) courses:

1) N 6° 40' 11" E a distance of 24.77 ft. to a point;

2) N 26° 37' 55" E a distance of 183.80 ft. to a point;

3) N 24° 33' 05" E a distance of 268.57 ft. to a point;

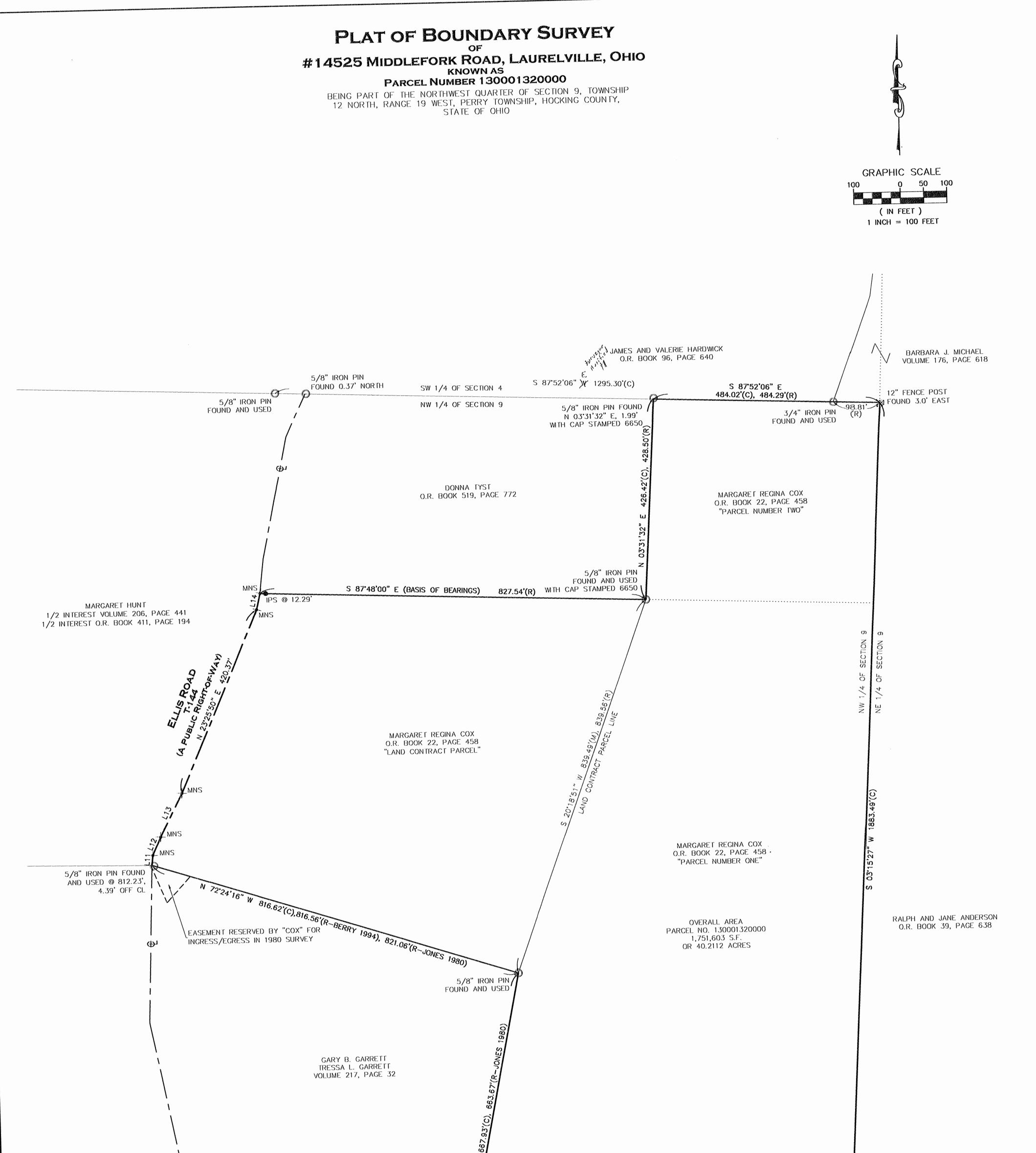
4) N 21° 36' 30" E a distance of 85.62 ft. to a point;

5) N 13° 36' 41" E a distance of 61.25 ft. to a spike nail found: Thence, leaving Twp. Rd. 144 and with the south line of the 7.8474 Ac. tract described in Vol. 204, Pg. 896, S 87° 48' 00" E, passing an iron pipe found at 12.29 ft., going a total distance of 827.54 ft. to the place beginning, containing 13.3076 Acres, more or less, and being subject to the right-of-way of Twp. Rd. No. 144 and all valid easements.

Cited bearings are based on the bearing system of the 7.8474 Ac. tract described in Vol. 204, Pg. 896.

The above description is the result of an actual survey made by Michael P. Berry, Ohio Registered Surveyor No. 6803, on May 3, 1994.

	APPROVED	FOR TRANSFER BY TY ENGINEER'S OFFICE			
the line County Engineer's United	BY M	DATE 1-12-95	593		
is fif Auluste 6-2-94	<u> </u>	AOOA	2		
		Michael P. Berry	#6803		



ELLIS (A PUBLIC RIG	Image: Start of the start	
= IPS = 5/8" BY 30" IRON PIN A. ACRES SET AND 1" DIA. ORANGE ADJ ACENT	ERROR IN MEASUREMENT OCCURED ON THESE SURVEYS. BASIS OF BEARINGS: THE BEARINGS FOR THIS SURVEY ARE BASED THE A SOUTH LINE OF PARCEL (SOUTH THE BEARINGS FOR THIS SURVEY ARE BASED THE A SOUTH LINE OF PARCEL (SOUTH THE BEARINGS FOR THIS SURVEY PREPARED BY W.R. SHAW AND ASSOCIATES, DATED JUNE 11, 1986 AND ON FILE WITH THE HOCKING COUNTY ENGINEERS OFFICE. NOTE - SPLITS OFF NORTHWESTERLY THE INTENT OF THIS SURVEY IS TO UPDATE CURRENT DEED DESCRIPTION. H.C.R. HOCKING COUNTY RECORDS N MORTH NORTH N MORTH N	
SET AND 1" DIA. ORANGE CAPPED "CASEY PS8219"ADJ. ADJACENT CL $M =$ MONUMENT BOX FOUND $O =$ IRON PIN/PIPE FOUND $@ =$ DHS = DRILL HOLE SET $X =$ MNS = MAG NAIL SETADJ. ADJACENT CL CENTERLINE CLF CHAIN LINK FENCE DIST. DISTURBED $E =$ EAST $E =$ EAST $E =$ ENCRS. ENCROACHES F.C. FAIR CONDITION $G.C. GOOD CONDITION$	OROFFICIAL RECORDP.O.R.POINT OF COUVATUREP.O.T.POINT OF TANGENCYR/WRIGHT-OF-WAYS.SOUTHS.F.SQUARE FEETS.R.STATE ROUTEVOL.VOLUMEWWESTWWESTWSETFENCE POST FOUND	

Legal Description for Parcel Number 130001320000

Being a part of the tract of land that is now or formerly in the name of Margaret Regina Cox by deed recorded in Official Records Book 22, Page 458 of Hocking County Deed Records, said tract being situated in the Northwest Quarter of Section 9, Township 12 North, Range 19 West, Perry Township, Hocking County, State of Ohio and being further bounded and described as follows:

Commencing at the Northeast corner of the Northwest ¼ of Section 9, being referenced by a 12" fence post found 3.00 feet Easterly and being the Place of Beginning of the land herein described;

Course Number 1: Thence South 3° 15'27" West along the Easterly line of said Northwest ¼ of Section 9, passing through an iron pin set and capped at a distance of 1858.49 feet, passing through a 12" fence post at a distance of 1863.01 feet, a total distance of 1883.49 feet to a mag nail set on the centerline of Middlefork Road (County Road No. 7);

Course Number 2: Thence North 66° 49'57" West along said centerline of Middlefork Road, a distance of 125.38 feet to a mag nail set at an angle point therein;

Course Number 3: Thence North 70° 48'50" West along said centerline of Middlefork Road, a distance of 116.91 feet to a mag nail set at an angle point therein;

Course Number 4: Thence North 75° 06'59" West along said centerline of Middlefork Road, a distance of 134.91 feet to a mag nail set at an angle point therein;

Course Number 5: Thence North 87° 20'15" West along said centerline of Middlefork Road, a distance of 85.57 feet to a mag nail set at an angle point therein;

Course Number 6: Thence South 60° 31'10" West along said centerline of Middlefork Road, a distance of 64.92 feet to a mag nail set at an angle point therein;

Course Number 7: Thence South 46° 26'51" West along said centerline of Middlefork Road, a distance of 78.70 feet to a mag nail set at an angle point therein;

Course Number 8: Thence South 56° 09'02" West along said centerline of Middlefork Road, a distance of 39.40 feet to a mag nail set at an angle point therein;

Course Number 9: Thence South 77° 55'19" West along said centerline of Middlefork Road, a distance of 50.19 feet to a mag nail set at an angle point therein;

Course Number 10: Thence North 84° 11'35" West along said centerline of Middlefork Road, a distance of 86.17 feet to a mag nail set at an angle point therein;

Course Number 11: Thence North 82° 03'01" West along said centerline of Middlefork Road, a distance of 107.09 feet to a mag nail set at an angle point thereon at a Southeasterly corner of land conveyed to Gary B. Garrett and Tressa L. Garrett by deed recorded in Volume 217, Page 32 of Hocking County Deed Records;

Course Number 12: Thence North 11° 36'19" East along an Easterly line of said land conveyed to Gary B. Garrett and Tressa L. Garrett, passing through a 3/4" iron pin found at a distance of 23.23 feet, a total distance of 667.93 feet to a 5/8" iron pin found at the Northeasterly corner thereof,

Course Number 13: Thence North 72° 24'16" West along a Northerly line of said land conveyed to Gary B. Garrett and Tressa L. Garrett, passing through a 5/8" iron pin found at a distance of 812.23 feet, a total distance of 816.62 feet to a mag nail set on the centerline of Ellis Road (T-144);

Course Number 14: Thence North 5° 59'19" East along said centerline of Ellis Road. 2 distance of 21.75 feet to a mag nail set at an angle point therein;

Course Number 15: Thence North 23° 56'43" East along said centerline of Ellis Road, a distance of 42.86 feet to a mag nail set at an angle point therein;

Course Number 16: Thence North 27° 37'47" East along said centerline of Ellis Road, a distance of 102.77 feet to a mag nail set at an angle point therein;

Course Number 17: Thence North 23° 25'50" East along said centerline of Ellis Road, a distance of 420.37 feet to a mag nail set at an angle point therein;

Course Number 18: Thence North 13° 42'54" East along said centerline of Ellis Road, a distance of 35.62 feet to a mag nail set at a Southwesterly corner of land conveyed to Donna Tyst by deed recorded in Official Records Book 519, Page 772 of Hocking County Deed Records;

Course Number 19: thence South 87° 48'00" East along a Southerly line of said land conveyed to Donna Tyst, passing through a 5/8" iron pin set and capped at a distance of 12.29 feet, a total distance of 827.54 feet to a 5/8" iron pin found with cap stamped 6650;

Course Number 20: thence North 03° 31'32" East along an Easterly line of said land conveyed to Donna Tyst, a distance of 426.42 feet to the Northerly line of said Northwest ¼ of Section 9 and being referenced by a 5/8" iron pin found with cap stamped 6650 (North 03° 31'32" East, 1.99 feet);

Course Number 21: thence South 87° 52'06" East along said Northerly line of Northwest ¼ of Section 9, a distance of 484.02 feet to the Place of Beginning and containing 1,751,603 Square Feet or 40.2112 Acres of land more or less and being subject to all easements, restrictions and right-of-way of record.

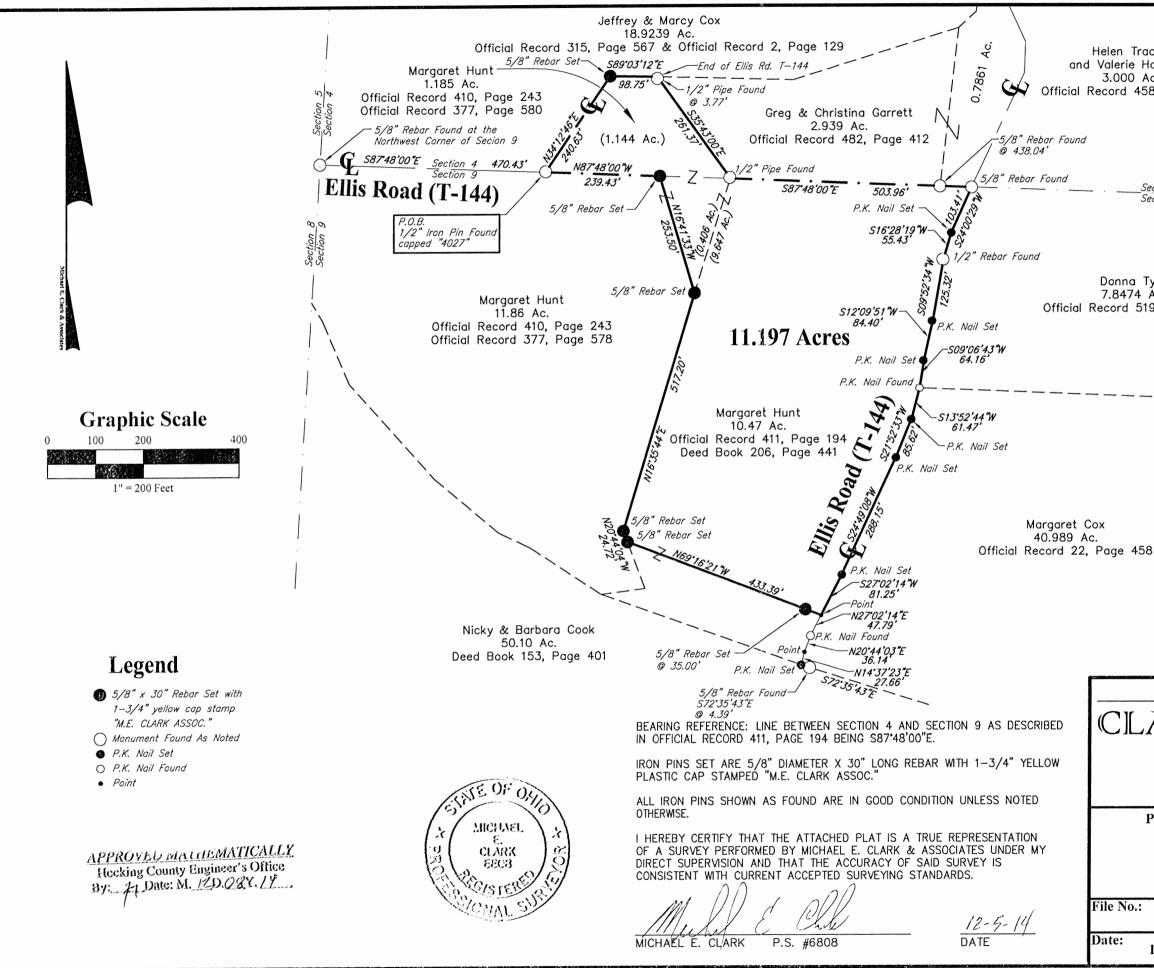
This description is based upon a survey performed by Scott J. Casey, Professional Surveyor Number 8219 on July 14, 15, & 16 of 2014, for Exacta Ohio 2132 East 9th Street, Cleveland Ohio 44115.

The bearings for this survey are based on a South line of parcel (South 87°48'00" East) as shown on the plat of survey prepared by W.R. Shaw and Associates, dated June 11, 1986 and on file with Hocking County Engineer's Office.

All iron pins set are 5/8" diameter by 30" long rebar with 1" diameter orange plastic identification caps reading "Casey P.S. 8219".

APPROVED MACULMATICALLY Hocking County Engineer's Office By: _____ Date: M.@D.2.8X.LY____

28/5/2014 SCOTT J. CASEY S-8219 S-821



acey Hardwick Ac. 58, Page 781		
Section 4 Section 9		
Tyst Ac. 19, Page 772		
58 / /		
MIC	HAEL E.	
ARK & ASSOCIATES SURVEYORS 15 WEST MAIN STREET CIRCLEVILLE, OHIO 43113 PHONE (740) 474-6333 FAX (740) 474-9553		
PERRY TOWNSHIP, HOCKING COUNTY, OHIO		
SW 1/4 of Section 4 and NW 1/4 of Section 9 Township 12N, Range 19W		
PLAT OF SURVEY For: Garrett		
S14-1309	Drawn By: JAF	
December 2014	Scale: 1'' = 200'	

Legal Description Perry Township, Hocking County, Ohio SW ¼ Section 4 and NW ¼ Section 9, Township 12N, Range 19W 11.197 Acre For: Garrett

Situated in the Township of Perry, County of Hocking, the State of Ohio being a part of the Northwest 1/4 of Section 9 and SW ¼ of Section 4, Township 12, Range 19 more particularly bounded and described as follows:

Being part of an 11.86 acre tract and all of a 1.185 acre tract as described in Official Record 410, Page 243 and in Official Record 377, Page 578 and part of a 10.47 acre tract as described in Official Record 411, Page 194 and in Deed Volume 206, Page 441 in the Hocking County Recorder's Office;

Beginning at a $\frac{1}{2}$ " iron pin found capped "4027" in the North line of Section 9 and of the above referenced 11.86 acre tract and the South line of Section 4 and an 18.9239 acre tract (reference Official Record 315, Page 567) being at the Southwest corner of the above referenced 1.185 acre tract being and in the centerline of Ellis Road being S87°48'00"E 470.43 feet distant from a 5/8" rebar found at the Northwest corner of Section 9;

Thence leaving said section line and going with the West line of said 1.185 acre tract and said centerline N34°12'46"E 240.63 feet to a 5/8" rebar set with a 1³/₄" yellow cap stamped "M.E. CLARK ASSOC." at the Northwest corner of said tract and a common corner to said 18.9239 acre tract;

Thence with the North line of said 1.185 acre tract and a Southern line of said 18.9239 acre tract S89°03'12"E 98.75 feet to a ¹/₂" pipe found at the end of Ellis Road being the Northwest corner of a 2.939 acre tract (reference Official Record 482, Page 412);

Thence with the West line of said 2.939 acre tract $S35^{\circ}43'00"E 261.37$ feet to a $\frac{1}{2}"$ pipe found at the Southwest corner of said tract being in the line between Section 9 and Section 4 also in the North line of the above referenced 10.47 acre tract;

Thence with said section line and said North line also the South line of said 2.939 acre tract and South line of a 0.7861 acre tract S87°48'00"E 503.96 feet (passing a 5/8" rebar found at 438.04 feet) to a 5/8" rebar found in the centerline of Ellis Road (T-144) at the Northwest corner of a 7.8474 acre tract (reference Official Record 519, Page 772);

Thence with said centerline and the West line of said 7.8474 acre tract also the East line of the above referenced 10.47 acre tract the following five (5) calls;

S24°00'29"W 103.41 feet to a p.k. nail set;

Thence S16°28'19"W 55.43 feet to a 1/2" rebar found;

Thence S09°52'34"W 125.32 feet to a p.k. nail set;

Thence S12°09'51"W 84.40 feet to a p.k. nail set;

Thence S09°06'43"W 64.16 feet to a p.k. nail found at the Southwest corner of a said 7.8474 acre tract and the Northwest corner of a 40.989 acre tract (reference Official Record 22, Page 458);

Thence continuing with said centerline and the East line of the above referenced 10.47 acre tract being the West line of said 40.989 acre tract the following four (4) calls;

S13°52'44"W 61.47 feet to a p.k. nail set;

Thence S21°52'33"W 85.62 feet to a p.k. nail set;

Thence S24°49'08"W 288.15 feet to a p.k. nail set;

Thence S27°02'14"W 81.25 feet to a point;

Thence leaving said centerline and going with a new line through said 10.47 acre tract N69°16'21"W 433.39 feet (passing a 5/8" rebar set with a 1 $\frac{3}{4}$ " yellow cap stamped "M.E. CLARK ASSOC." at 35.00 feet) to a 5/8" rebar set with a 1 $\frac{3}{4}$ " yellow cap stamped "M.E. CLARK ASSOC." in the East line of the above referenced 11.86 acre tract;

Thence with said East line N20°44'04"W 24.72 feet to a 5/8" rebar set with a 13/4" yellow cap stamped "M.E. CLARK ASSOC.";

Thence again with said East line N16°35'44"E 517.20 feet to a 5/8" rebar set with a 1³/4" yellow cap stamped "M.E. CLARK ASSOC.";

Thence leaving said East line and going with a new line through said 11.86 acre tract N16°41'33"W 253.50 feet to a 5/8" rebar set with a 1³/4" yellow cap stamped "M.E. CLARK ASSOC." in the line between Section 9 and Section 4 also the South line of said 1.185 acre tract;

Thence with said section line and South line N87 °48'00"W 239.43 feet to the POINT OF BEGINNING;

Containing 11.197 Acres more or less. Being 1.144 acres in Section 4 and 0.406 acres and 9.647 acres in Section 9.

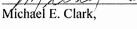
Subject to all existing valid rights-of-way and easements on record.

Bearing reference for this survey is the line between Section 9 and Section 4 as described in Official Record 411, Page 194 being S87°48'00"E

Legal Description Perry Township, Hocking County, Ohio SW ¼ Section 4 and NW ¼ Section 9, Township 12N, Range 19W 11.197 Acre For: Garrett

I hereby certify that the above description is a true representation of a survey performed by Michael E Clark (P.S. 6808) & Associates under my direct supervision and that the accuracy of said survey in November 2014 and is consistent with current accepted surveying

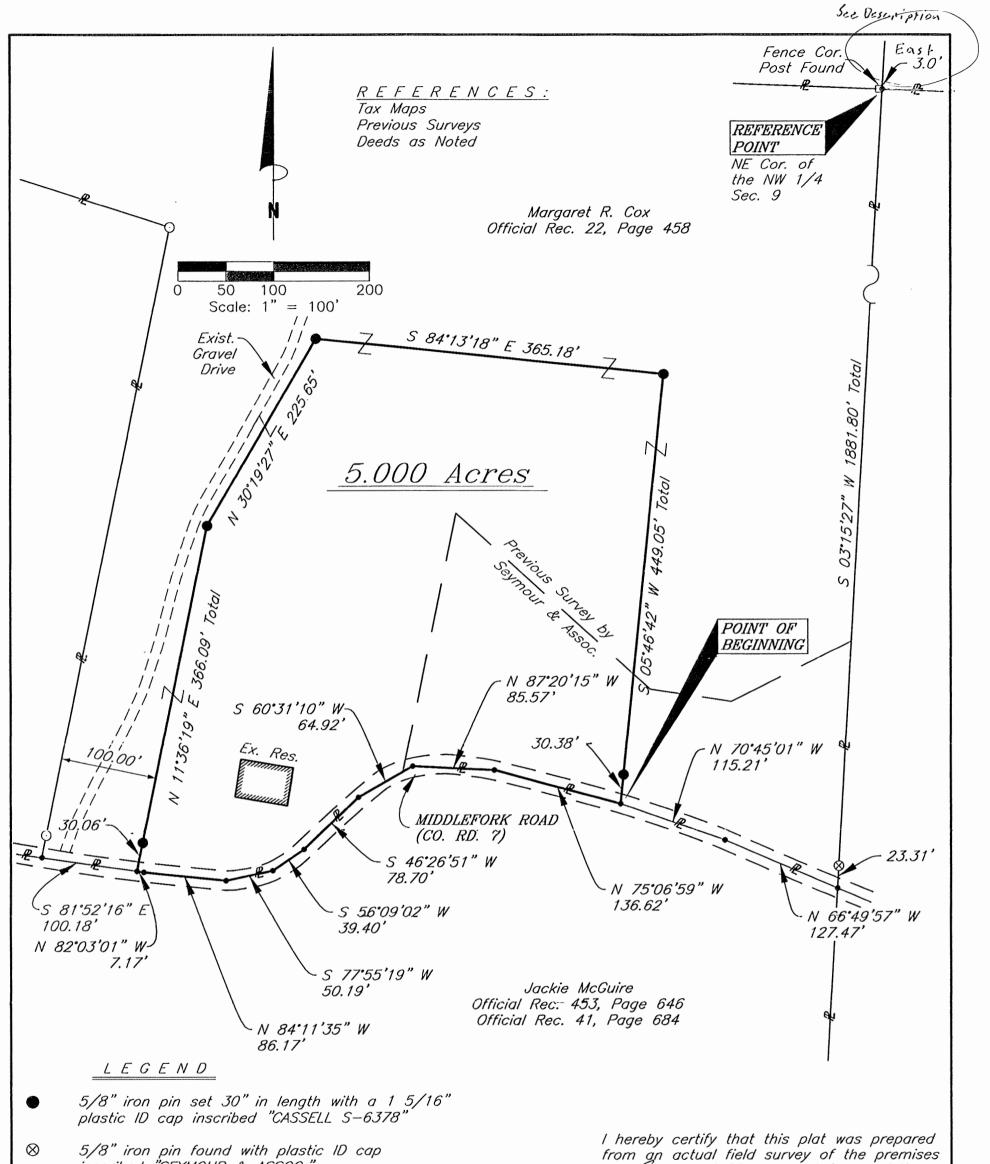
standards.. P.S. 6808





12 - 5 - 14 Date File No. <u>S14-1309</u>

APPROVED MALTEMATICALLY Hocking County Engineer's Office By: 4 Date: M. 12DOB.Y. 14



5/8" iron pin found with plastic ID cap \otimes inscribed "SEYMOUR & ASSOC."

5/8" Iron pin found \odot

Point 0

APPROVED MATHEMATICALLY Hocking County Engineer's Office By: (W) Date: M. 2 D. 25 Y. 2016

NOTE:

The bearing system for this plat is based on evidence found on the East line of the Northwest Quarter of Section 9 and bears S 03° 15' 27" W and is for the determination of angles only.

in <u>Feels</u> of 20<u>16</u> and from existing public records and that said plat correctly shows the limits of the parcel to be conveyed.

This certification was made by me on this <u>174</u> day of <u>FEB</u>, 20<u>16</u>. und

L. Cassell Jenny Ohlo Professional Surveyor No. 6378

E. OF	PLAT OF SURVEY	^{FOR:} <i>Margaret Cox</i>	CASSELL &
JERRY L.	Situated in the State of Ohio, County of Hocking, Township of Perry and being a	^{BY:} Jerry Cassell	ASSOCIATES, LLC
CASSELL S-6378	part of a parcel of land conveyed to Margaret R. Cox in Official Rec. 22, Page	DATE: <i>Feb. 17, 2016</i>	PROFESSIONAL LAND SURVEYING
P. J. STERES	458 and further located in the Northwest Quarter of Section 9. Township 12, Range 19.	PROJ NO	20525 Buena Vista Road Rockbridge, Ohio 43149 (740) 969-0024

DESCRIPTION OF A 5.000 ACRE PARCEL

Situated in the State of Ohio, County of Hocking, Township of Perry and being a part of a 47.5016 Acre parcel of land conveyed to Margaret R. Cox in Official Record 22, Page 458 (hereinafter referred to as "Grantor") and being further located in the Northwest Quarter of Section 9, Township 12, Range 19.

Commencing for reference at a point at the Northeast corner of the Northwest Quarter of Section 9, Township 12, Range 19, (being 3.0' East from a fence post found), said point being the Grantor's Northeasterly property corner;

Thence S 03° 15' 27" W along the Grantor's Easterly property line and the East line of the Northwest Quarter of Section 9 a distance of 1881.80 feet to point (passing a 5/8 inch iron pin found with a plastic identification cap inscribed "SEYMOUR & ASSOC." at 1858.49 feet), said point being the Grantor's Southeasterly property corner, the Northeasterly property corner of a parcel of land conveyed to Jackie McGuire in Official Record 453, Page 646 and Official Record 41, Page 684 and in Middlefork Road (County Road 7);

Thence with the Grantor's Southerly property line, the Northerly property line of the aforementioned McGuire parcel and with Middlefork Road the following two (2) courses:

- 1) N 66° 49' 57" W a distance of 127.47 feet to a point;
- 2) N 70° 45' 01" W a distance of 115.21 feet to a point, said point being the <u>**TRUE POINT OF BEGINNING**</u> for the parcel herein described;

Thence continuing with the Grantor's Southerly property line, the Northerly property line of the aforementioned McGuire parcel and with Middlefork Road the following eight (8) courses:

- 1) N 75° 06' 59" W a distance of 136.62 feet to a point;
- 2) N 87° 20' 15" W a distance of 85.57 feet to a point;
- 3) S 60° 31' 10" W a distance of 64.92 feet to a point;
- 4) S 46° 26' 51" W a distance of 78.70 feet to a point;
- 5) S 56° 09' 02" W a distance of 39.40 feet to a point;
- 6) S 77° 55' 19" W a distance of 50.19 feet to a point;
- 7) N 84° 11' 35" W a distance of 86.17 feet to a point;

8) N 82° 03' 01" W a distance of 7.17 feet to a point, said point being the Southwesterly corner of the parcel herein described;

Thence through the Grantor's lands the following four (4) courses:

- 1) N 11° 36' 19" E a distance of 366.09 feet to an iron pin set (passing an iron pin set at 30.06 feet);
- 2) N 30° 19' 27" E a distance of 225.65 feet to an iron pin set;
- 3) S 84° 13' 18" E a distance of 365.18 feet to an iron pin set;

4) S 05° 46' 42" W a distance of 449.05 feet (passing an iron pin set at 418.67 feet) to the point of beginning, containing 5.000 acres, more or less, and subject to all legal easements and rights of way of record.

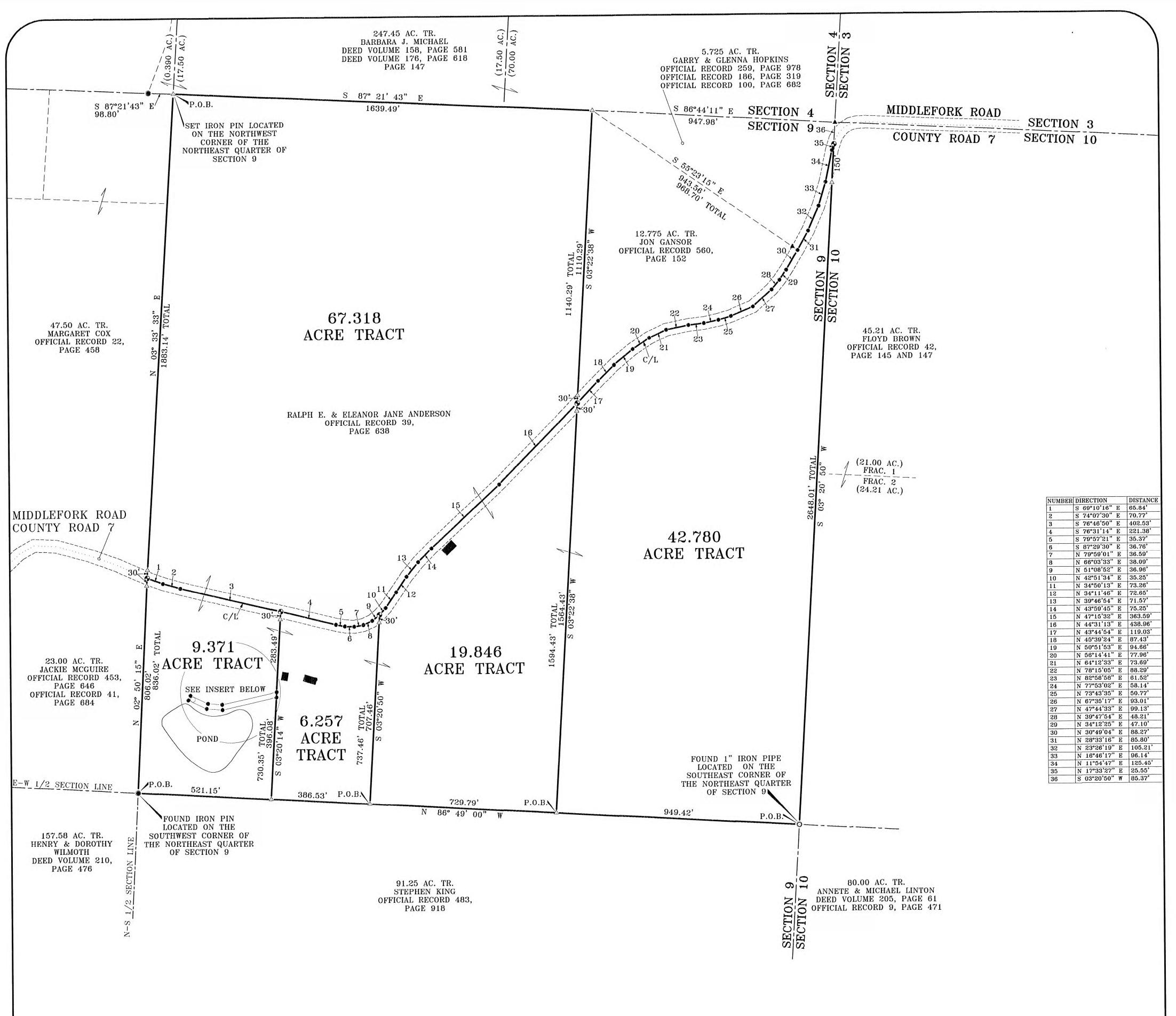
All iron pins set are 5/8-inch iron pins 30 inches in length with 1 ¼ inch plastic identification caps inscribed "CASSELL S-6378."

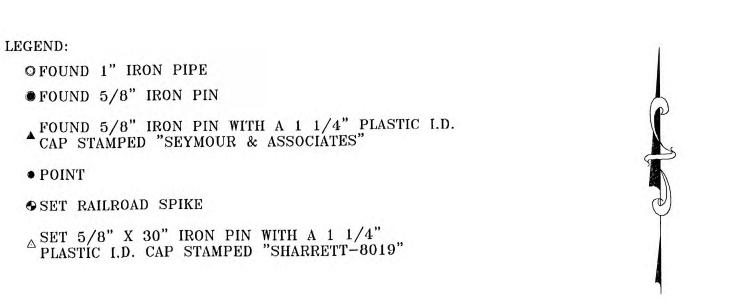
The bearing system for this description is based on the East line of the Northwest Quarter Section 9, Township 12, Range 19 and bears S 03° 15' 27" W and is for the determination of angles only.

This description was prepared on February 17, 2016 by Jerry L. Cassell, Ohio Professional Surveyor No. 6378 and is based on an actual field survey of the premises in February of 2016 and existing public records.



APPROVED MATHEMATICALLY Hocking County Engineer's Office By: CW Date: M. 2 D.25 Y 2016



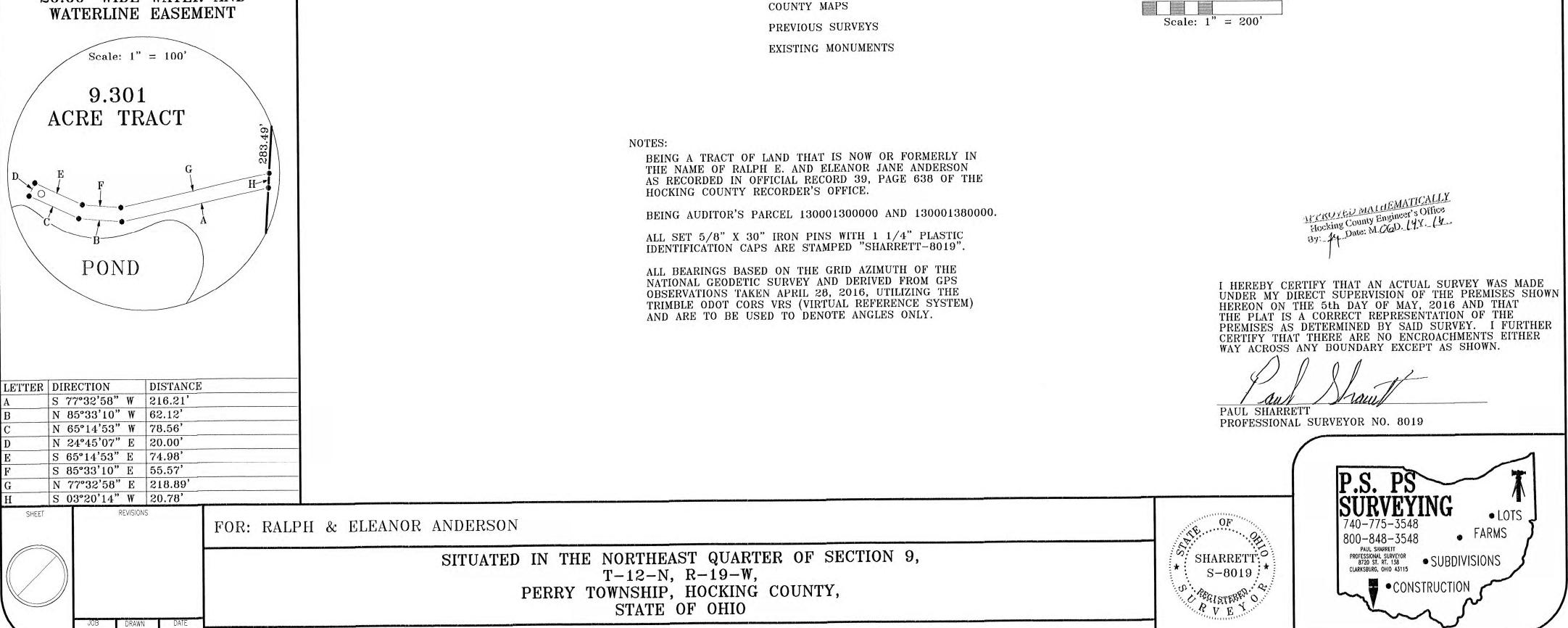


20.00' WIDE WATER AND WATERLINE EASEMENT

REFERENCES:

DEEDS AS NOTED

200 200 0



P.R.S. 7-05-01 FILENAME: EGPT / HO1602.DWG

EXHIBIT "A" (6.257 ACRE TRACT)

Being a part of a tract of land that is now or formerly in the name of Ralph E. and Eleanor Jane Anderson as recorded in Official Record 39, Page 638 of the Hocking County Recorder's Office, said tract being situated in the northeast quarter of Section 9, T-12-N, R-19-W, Perry Township, Hocking County, State of Ohio and being more particularly described as follows:

Beginning for reference on a found 1" iron pipe located on the southeast corner of the northeast quarter of Section 9;

Thence along the south line of the northeast quarter of Section 9, North 86° 49' 00" West, passing a 5/8" x 30" iron pin with a 1 1/4" plastic identification cap set at 949.42 feet, going a total distance of 1679.21 feet to a 5/8" x 30" iron pin with a 1 1/4" plastic identification cap set being the **principal place of beginning** of the tract herein described;

Thence continuing along the south line of the northeast quarter of Section 9, North 86° 49' 00" West a distance of 386.53 feet to a 5/8" x 30" iron pin with a 1 1/4" plastic identification cap set;

Thence leaving the south line of the northeast quarter of Section 9 and with a line through the grantor's property, North 03° 20' 14" East, passing a 5/8" x 30" iron pin with a 1 1/4" plastic identification cap set at 700.35 feet, going a total distance of 730.35 feet to a railroad spike set in the center of Middlefork Road (County Road 7);

Thence along the center of Middlefork Road the following six (6) courses:

- 1. South 76° 31' 14" East a distance of 221.38 feet to a point,
- 2. South 79° 57' 21" East a distance of 35.37 feet to a point,
- 3. South 87° 29' 30" East a distance of 36.76 feet to a point,
- 4. North 79° 59' 01" East a distance of 36.59 feet to a point,
- 5. North 66° 03' 33" East a distance of 38.09 feet to a point, and;
- 6. North 51° 08' 52" East a distance of 36.96 feet to a railroad spike set;

Thence leaving the center of Middlefork Road and with a line through the grantor's property, South 03° 20' 50" West, passing a 5/8" x 30" iron pin with a 1 1/4" plastic identification cap set at 30.00 feet, going a total distance of 737.46 feet to the **principal place of beginning**, containing 6.257 acres more or less and being subject to the right of way of Middlefork Road (County Road 7) and all other legal easements of record.

Also included with the above described tract is a 20.00 foot wide "Water and Waterline Easement" being more particularly described as follows:

Beginning for reference on a found 1" iron pipe located on the southeast corner of the northeast quarter of Section 9;

Thence along the south line of the northeast quarter of Section 9, North 86° 49' 00" West a distance of 2065.74 feet to a 5/8" x 30" iron pin with a 1 1/4" plastic identification cap set on the southwest corner of the above described tract;

Thence leaving the south line of the northeast quarter of Section 9 and along the property line of the above described tract, North 03° 20' 14" East a distance of 396.08 feet to the **principal place of beginning** of the 20.00 foot wide Water and Waterline Easement;

Thence with a line through the grantor's property the following seven (7) courses:

- 1. South 77° 32' 58" West a distance of 216.21 feet to a point,
- 2. North 85° 33' 10" West a distance of 62.12 feet to a point,

[continued on page 2]

EXHIBIT "A"

- North 65° 14' 53" West a distance of 78.56 feet to a point, 3.
- North 24° 45' 07" East a distance of 20.00 feet to a point, 4.
- South 65° 14' 53" East a distance of 74.98 feet to a point, 5.
- South 85° 33' 10" East a distance of 55.57 feet to a point, and; 6.
- 7. North 77° 32' 58" East a distance of 218.89 feet to a point on the property line of the above described tract;

Thence along the property line of the above described tract, South 03° 20' 14" West a distance of 20.78 feet to the principal place of beginning of the 20.00 foot wide Water and Waterline Easement.

All iron pins set being 5/8" x 30" with a 1 1/4" plastic identification cap stamped "SHARRETT-8019".

All bearings based on the Grid Azimuth of the National Geodetic Survey and derived from GPS observations taken April 28, 2016, utilizing the Trimble ODOT Cors VRS (Virtual Reference System) and are to be used to denote angles only.

The above described tract was surveyed by Paul R. Sharrett, Ohio Professional Surveyor No. 8019, May 5, 2016 [HO1602].

ANTIMUM OF OTHER SONAL SUM

APPROVED MATHEMATICALLY Hocking County Engineer's Office By: A Date: MO.6D. LAY.1.6

EXHIBIT "A" (9.371 ACRE TRACT)

Being a part of a tract of land that is now or formerly in the name of Ralph E. and Eleanor Jane Anderson as recorded in Official Record 39, Page 638 of the Hocking County Recorder's Office, said tract being situated in the northeast quarter of Section 9, T-12-N, R-19-W, Perry Township, Hocking County, State of Ohio and being more particularly described as follows:

Beginning on a found 5/8" iron pin located on the southwest corner of the northeast quarter of Section 9;

Thence along the west line of the northeast quarter of Section 9, North 02° 50' 15" East, passing a 5/8" x 30" iron pin with a 1 1/4" plastic identification cap set at 806.02 feet, going a total distance of 836.02 feet to a railroad spike set in the center of Middlefork Road (County Road 7);

Thence leaving the west line of the northeast quarter of Section 9 and along the center of Middlefork Road the following three (3) courses:

- 1. South 69° 10' 16" East a distance of 65.84 feet to a point,
- 2. South 74° 07' 30" East a distance of 70.77 feet to a point, and;
- 3. South 76° 46' 50" East a distance of 402.53 feet to a railroad spike set;

Thence leaving the center of Middlefork Road and with a line through the grantor's property, South 03° 20' 14" West, passing a 5/8" x 30" iron pin with a 1 1/4" plastic identification cap set at 30.00 feet, going a total distance of 730.35 feet to a 5/8" x 30" iron pin with a 1 1/4" plastic identification cap set on the south line of the northeast quarter of Section 9;

Thence along the south line of the northeast quarter of Section 9, North 86° 49' 00" West a distance of 521.15 feet to **place of beginning**, containing 9.371 acres more or less and being subject to the right of way of Middlefork Road (County Road 7) and all other legal easements of record.

The above described tract being subject to a 20.00 foot wide "Water and Waterline easement being more particularly described as follows:

Beginning for reference on a found 5/8" iron pin located on the southwest corner of the northeast quarter of Section 9, said iron pin being the southwest corner of the above described tract;

Thence along the south line of the northeast quarter of Section 9 and the property line of the above described tract, South 86° 49' 00" East a distance of 521.15 feet to a 5/8" x 30" iron pin with a 1 1/4" plastic identification cap set on the southeast corner of the above described tract;

Thence leaving the south line of the northeast quarter of Section 9 and continuing along the property line of the above described tract, North 03° 20' 14" East a distance of 396.08 feet to the **principal place of beginning** of the 20.00 foot wide Water and Waterline Easement;

Thence with a line through the above described tract the following seven (7) courses:

- 1. South 77° 32' 58" West a distance of 216.21 feet to a point,
- 2. North 85° 33' 10" West a distance of 62.12 feet to a point,
- 3. North 65° 14' 53" West a distance of 78.56 feet to a point,
- 4. North 24° 45' 07" East a distance of 20.00 feet to a point,
- 5. South 65° 14' 53" East a distance of 74.98 feet to a point,

[continued on page 2]

Page 1 of 2

EXHIBIT "A"

- 6. South 85° 33' 10" East a distance of 55.57 feet to a point, and;
- 7. North 77° 32' 58" East a distance of 218.89 feet to a point on the property line of the above described tract;

Thence along the property line of the above described tract, South 03° 20' 14" West a distance of 20.78 feet to the **principal place of beginning** of the 20.00 foot wide Water and Waterline Easement.

All iron pins set being 5/8" x 30" with a 1 1/4" plastic identification cap stamped "SHARRETT-8019".

All bearings based on the Grid Azimuth of the National Geodetic Survey and derived from GPS observations taken April 28, 2016, utilizing the Trimble ODOT Cors VRS (Virtual Reference System) and are to be used to denote angles only.

The above described tract was surveyed by Paul R. Sharrett, Ohio Professional Surveyor No. 8019, May 5, 2016 [HO1602].

m



EXHIBIT "A" (19.846 ACRE TRACT)

Being a part of a tract of land that is now or formerly in the name of Ralph E. and Eleanor Jane Anderson as recorded in Official Record 39, Page 638 of the Hocking County Recorder's Office, said tract being situated in the northeast quarter of Section 9, T-12-N, R-19-W, Perry Township, Hocking County, State of Ohio and being more particularly described as follows:

Beginning for reference on a found 1" iron pipe located on the southeast corner of the northeast quarter of Section 9;

Thence along the south line of the northeast quarter of Section 9, North 86° 49' 00" West a distance of 949.42 feet to a 5/8" x 30" iron pin with a 1 1/4" plastic identification cap set being the principal place of beginning of the tract herein described;

Thence continuing along the south line of the northeast quarter of Section 9, North 86° 49' 00" West a distance of 729.79 feet to a 5/8" x 30" iron pin with a 1 1/4" plastic identification cap set;

Thence leaving the south line of the northeast quarter of Section 9 and with a line through the grantor's property, North 03° 20' 50" East, passing a 5/8" x 30" iron pin with a 1 1/4" plastic identification cap set at 707.46 feet, going a total distance of 737.46 feet to a railroad spike set in the center of Middlefork Road (County Road 7);

Thence along the center of Middlefork Road the following seven (7) courses:

- North 42° 51' 34" East a distance of 35.25 feet to a point, 1.
- North 34° 50' 13" East a distance of 73.26 feet to a point, 2.
- North 34° 11' 46" East a distance of 72.65 feet to a point, North 39° 46' 54" East a distance of 71.57 feet to a point, 3.
- 4.
- North 43° 59' 45" East a distance of 75.25 feet to a point, 5.
- North 47° 15' 32" East a distance of 363.59 feet to a point, and; 6.
- North 44° 31' 13" East a distance of 438.96 railroad spike set; 7

Thence leaving the center of Middlefork Road and with a line through the grantor's property, South 03° 22' 38" West, passing a 5/8" x 30" iron pin with a 1 1/4" plastic identification cap set at 30.00 feet, going a total distance of 1594.43 feet to the principal place of beginning, containing 19.846 acres more or less and being subject to the right of way of Middlefork Road (County Road 7) and all other legal easements of record.

All iron pins set being 5/8" x 30" with a 1 1/4" plastic identification cap stamped "SHARRETT-8019".

All bearings based on the Grid Azimuth of the National Geodetic Survey and derived from GPS observations taken April 28, 2016, utilizing the Trimble ODOT Cors VRS (Virtual Reference System) and are to be used to denote angles only.

The above described tract was surveyed by Paul R. Sharrett, Ohio Professional Surveyor No. 8019, May 5, 2016 [HO1602].

TATE

APPROVED MATHEMATICALLY Hocking County Engineer's Office By: 74 Date: M. & 6D. 149. 16



EXHIBIT "A" (67.318 ACRE TRACT)

Being a part of a tract of land that is now or formerly in the name of Ralph E. and Eleanor Jane Anderson as recorded in Official Record 39, Page 638 of the Hocking County Recorder's Office, said tract being situated in the northeast quarter of Section 9, T-12-N, R-19-W, Perry Township, Hocking County, State of Ohio and being more particularly described as follows:

Beginning on a set 5/8" x 30" iron pin with a 1 1/4" plastic identification cap located on the northwest corner of the northeast quarter of Section 9;

Thence along the north line of Section 9, South 87° 21' 43" East a distance of 1639.49 to a 5/8" x 30" iron pin with a 1 1/4" plastic identification cap set on the northwest corner of a 12.775 acre tract (Official Record 560, Page 162);

Thence leaving the north line of Section 9 and along the property line of the 12.775 acre tract, South 03° 22' 38" West, passing a 5/8" x 30" iron pin with a 1 1/4" plastic identification cap set at 1110.29 feet, going a total distance of 1140.29 feet to a railroad spike set in the center of Middlefork Road (County Road 7);

Thence along the center of Middlefork Road the following sixteen (16) courses:

- 1. South 44° 31' 13" West a distance of 438.96 feet to a point,
- 2. South 47° 15' 32" West a distance of 363.59 feet to a point,
- 3. South 43° 59' 45" West a distance of 75.25 feet to a point,
- 4. South 39° 46' 54" West a distance of 71.57 feet to a point,
- 5. South 34° 11' 46" West a distance of 72.65 feet to a point,
- 6. South 34° 50' 13" West a distance of 73.26 feet to a point,
- 7. South 42° 51' 34" West a distance of 35.25 feet to a railroad spike set,
- 8. South 51° 08' 52" West a distance of 36.96 feet to a point,
- 9. South 66° 03' 33" West a distance of 38.09 feet to a point,
- 10. South 79° 59' 01" West a distance of 36.59 feet to a point,
- 11. North 87° 29' 30" West a distance of 36.76 feet to a point,
- 12. North 79° 57' 21" West a distance of 35.37 feet to a point,
- 13. North 76° 31' 14" West a distance of 221.38 feet to a railroad spike set,
- 14. North 76° 46' 50" West a distance of 402.53 feet to a point,
- 15. North 74° 07' 30" West a distance of 70.77 feet to a point, and;
- 16. North 69° 10' 16" West a distance of 65.84 feet to a railroad spike set on the west line of the northeast quarter of Section 9;

Thence leaving the center of Middlefork Road and along the west line of the northeast quarter of Section 9, North 03° 33' 33" East, passing a 5/8" x 30" iron pin with a 1 1/4" plastic identification cap set at 30.00 feet, going a total distance of 1883.14 feet to the **place of beginning**, containing 67.318 acres more or less and being subject to the right of way of Middlefork Road (County Road 7) and all other legal easements of record.

All iron pins set being 5/8" x 30" with a 1 1/4" plastic identification cap stamped "SHARRETT-8019".

All bearings based on the Grid Azimuth of the National Geodetic Survey and derived from GPS observations taken April 28, 2016, utilizing the Trimble ODOT Cors VRS (Virtual Reference System) and are to be used to denote angles only.

The above described tract was surveyed by Paul R. Sharrett, Ohio Professional Surveyor No. 8019, May 5, 2016 [HO1602].

Shawk

APPROVED MATHEMATICALLY Hocking County Engineer's Office By: Applete: M. O(D. 14.Y. 16)



EXHIBIT "A" (42.780 ACRE TRACT)

Being a part of a tract of land that is now or formerly in the name of Ralph E. and Eleanor Jane Anderson as recorded in Official Record 39, Page 638 of the Hocking County Recorder's Office, said tract being situated in the northeast quarter of Section 9, T-12-N, R-19-W, Perry Township, Hocking County, State of Ohio and being more particularly described as follows:

Beginning on a found 1" iron pipe located on the southeast corner of the northeast quarter of Section 9;

Thence along the south line of the northeast quarter of Section 9, North 86° 49' 00" West a distance of 949.42 feet to a 5/8" x 30" iron pin with a 1 1/4" plastic identification cap set;

Thence leaving the south line of the northeast quarter of Section 9 and with a line through the grantor's property, North 03° 22' 38" East, passing a 5/8" x 30" iron pin with a 1 1/4" plastic identification cap set at 1564.43 feet, going a total distance of 1594.43 feet to a railroad spike set in the center of Middlefork Road (County Road 7);

Thence along the center of Middlefork Road the following nineteen (19) courses:

- North 43° 44' 54" East a distance of 119.03 feet to a point, 1.
- North 45° 39' 24" East a distance of 87.43 feet to a point, 2.
- North 50° 51' 53" East a distance of 94.66 feet to a point, 3.
- 4. North 56° 14' 41" East a distance of 77.96 feet to a point,
- North 64° 12' 33" East a distance of 73.69 feet to a point, 5.
- North 78° 15' 05" East a distance of 88.29 feet to a point, 6.
- 7. North 82° 58' 58" East a distance of 61.52 feet to a point, 8.
- North 77° 53' 02" East a distance of 58.14 feet to a point, North 73° 43' 35" East a distance of 50.77 feet to a point, 9.
- North 67° 35' 17" East a distance of 93.01 feet to a point, 10.
- 11. North 47° 44' 33" East a distance of 99.13 feet to a point,
- North 39° 47' 54" East a distance of 48.21 feet to a point, 12.
- North 34° 12' 25" East a distance of 47.10 feet to a point, 13.
- 14. North 30° 49' 04" East a distance of 88.27 feet to a point,
- 15
- North 28° 33' 16" East a distance of 85.80 feet to a point, North 23° 26' 19" East a distance of 105.21 feet to a point, 16.
- North 16° 46' 17" East a distance of 96.14 feet to a point, 17.
- North 11° 54' 47" East a distance of 125.45 feet to a point, and; 18.
- North 17° 33' 27" East a distance of 25.55 feet to a railroad spike set on the 19. east line of Section 9;

Thence leaving the center of Middlefork Road and along the east line of Section 9, South 03° 20' 50" West, passing a 5/8" x 30" iron pin with a 1 1/4" plastic identification cap set at 150.00 feet, going a total distance of 2648.01 feet to the place of beginning, containing 42.780 acres more or less and being subject to the right of way of Middlefork Road (County Road 7) and all other legal easements of record.

All iron pins set being 5/8" x 30" with a 1 1/4" plastic identification cap stamped "SHARRETT-8019".

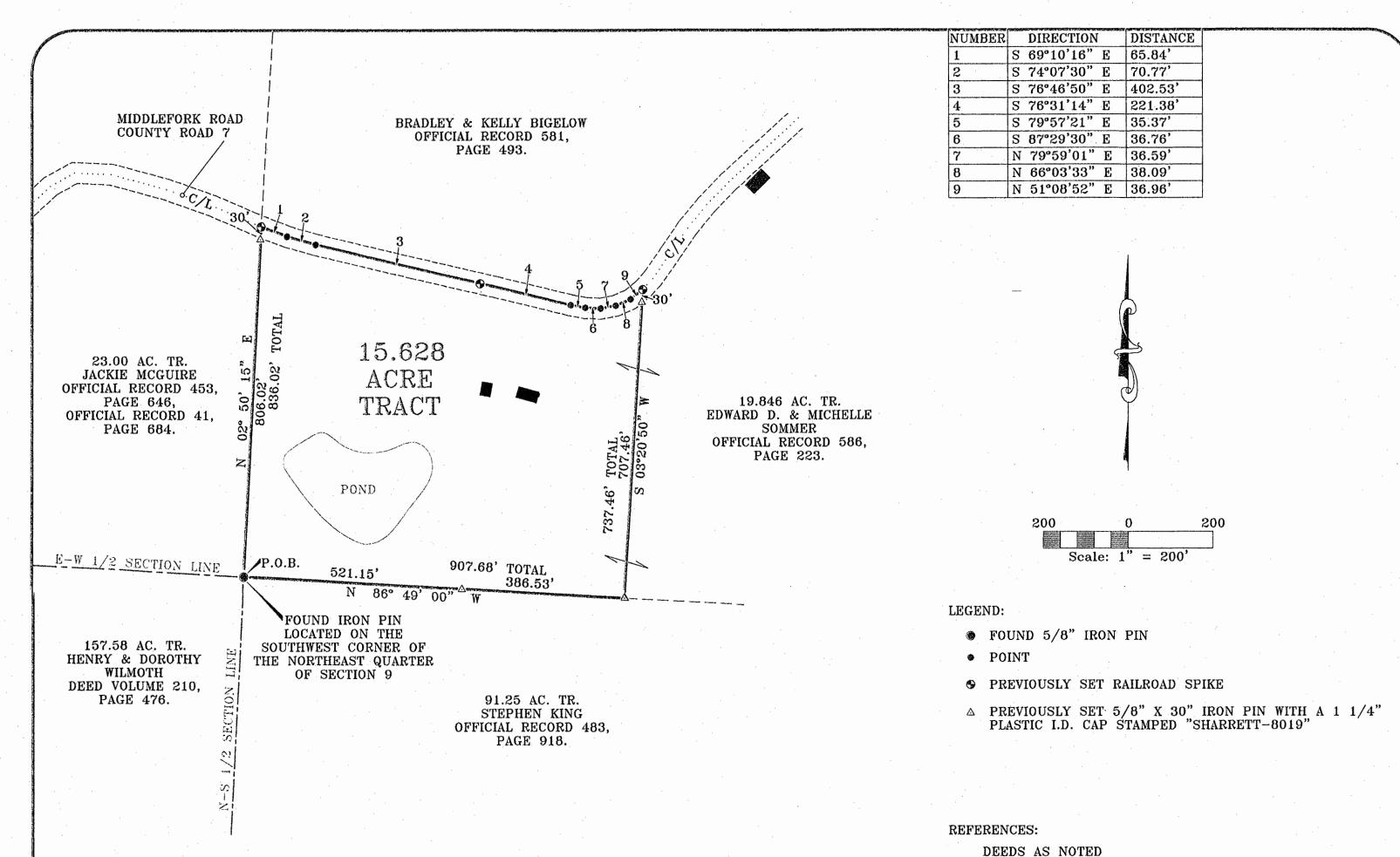
All bearings based on the Grid Azimuth of the National Geodetic Survey and derived from GPS observations taken April 28, 2016, utilizing the Trimble ODOT Cors VRS (Virtual Reference System) and are to be used to denote angles only.

The above described tract was surveyed by Paul R. Sharrett, Ohio Professional Surveyor No. 8019, May 5, 2016 [HO1602].

Traw

J PROVED MATHEMATICALLY Hocking County Engineer's Office 1 Date: MQ.6D.14.Y. 16





COUNTY MAPS

PREVIOUS SURVEYS

EXISTING MONUMENTS

(15.628 ACRE TRACT)

Beginning on a found 5/8" iron pin located on the southwest corner of the northeast quarter of Section 9;

Thence along the west line of the northeast quarter of Section 9, North 02° 50' 15" East, passing a 5/8" x 30" iron pin with a 1 1/4" plastic identification cap previously set at 806.02 feet, going a total distance of 836.02 feet to a railroad spike previously set in the center of Middlefork Road (County Road 7);

Thence leaving the west line of the northeast quarter of Section 9 and along the center of Middlefork Road the following nine (9) courses:
1. South 69° 10' 16" East a distance of 65.84 feet to a point,
2. South 74° 07' 30" East a distance of 70.77 feet to a point,
3. South 76° 46' 50" East a distance of 402.53 feet to a railroad spike previously set,
4. South 76° 31' 14" East a distance of 221.38 feet to a point,
5. South 79° 57' 21" East a distance of 35.37 feet to a point,
6. South 87° 29' 30" East a distance of 36.76 feet to a point,
7. North 79° 59' 01" East a distance of 36.59 feet to a point,
8. North 66° 03' 33" East a distance of 38.09 feet to a point, and;
9. North 51° 08' 52" East a distance of 36.96 feet to a railroad spike previously set;

Thence leaving the center of Middlefork Road and with a line through the grantor's property, South 03° 20' 50" West, passing a 5/8" x 30" iron pin with a 1 1/4" plastic identification cap previously set at 30.00 feet, going a total distance of 737.46 feet to a 5/8" x 30" iron pin with a 1 1/4" plastic identification cap previously set on the south line of the northeast quarter of Section 9;

Thence along the south line of the northeast quarter of Section 9, North 86° 49' 00" West, passing a 5/8" x 30" iron pin with a 1 1/4" plastic identification cap previously set at 386.53 feet, going a total distance of 907.68 feet to place of beginning, containing 15.628 acres more or less and being subject to the right of way of Middlefork Road (County Road 7) and all other legal easements of record.

NOTES:

BEING A TRACT OF LAND THAT IS NOW OR FORMERLY IN THE NAME OF EDWARD D. & MICHELLE SOMMER AS RECORDED IN OFFICIAL RECORD 586, PAGE 223 OF THE HOCKING COUNTY RECORDER'S OFFICE.

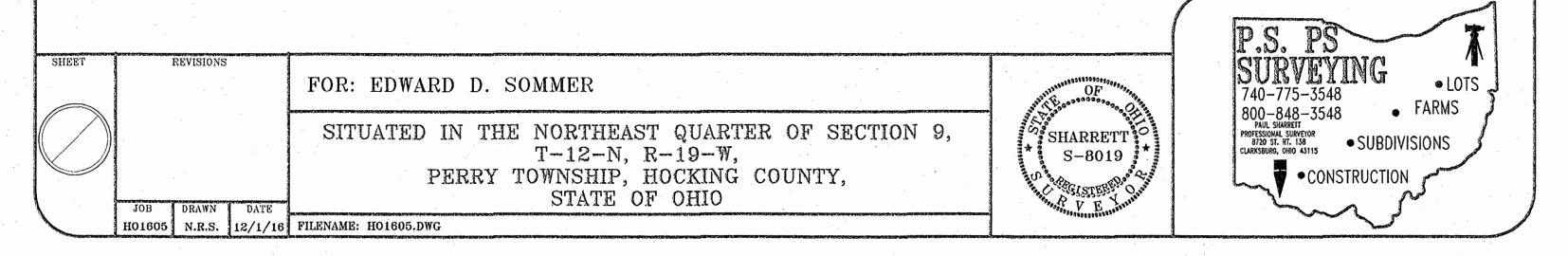
BEING-ALL OF AUDITOR'S PARCEL NUMBERS 130001380100 AND 130001380200.

ALL PREVIOUSLY SET 5/8" X 30" IRON PINS WITH 1 1/4" PLASTIC IDENTIFICATION CAPS ARE STAMPED "SHARRETT-8019".

ALL BEARINGS BASED ON THE GRID AZIMUTH OF THE NATIONAL GEODETIC SURVEY AND DERIVED FROM GPS OBSERVATIONS TAKEN APRIL 28, 2016, UTILIZING THE TRIMBLE ODOT CORS VRS (VIRTUAL REFERENCE SYSTEM) AND ARE TO BE USED TO DENOTE ANGLES ONLY.

> I HEREBY CERTIFY THAT AN ACTUAL SURVEY WAS MADE UNDER MY DIRECT SUPERVISIOON OF THE PREMISES SHOWN HEREON ON THE 5th DAY OF MAY, 2016 AND THE 1st DAY OF DECEMBER, 2016 AND THAT THE PLAT IS A CORRECT REPRESENTATION OF THE PREMISES AS DETERMINED BY SAID SURVEY. I FURTHER CERTIFY THAT THERE ARE NO ENCROACHMENTS EITHER WAY ACROSS ANY BOUNDARY EXCEPT AS SHOWN.

PAUL SHARRETT PROFESSIONAL SURVEYOR NO. 8019



APPROVED MATHEMATICALLY

Hocking County Engineer's Office

By: EN Der: M 12 D. 25 V 2016

CW

EXHIBIT "A" (15.628 ACRE TRACT)

Being a tract of land that is now or formerly in the name of Edward D. and Michelle Sommer as recorded in Official Record 586, Page 223 of the Hocking County Recorder's Office, said tract being situated in the northeast quarter of Section 9, T-12-N, R-19-W, Perry Township, Hocking County, State of Ohio and being more particularly described as follows:

Beginning on a found 5/8" iron pin located on the southwest corner of the northeast quarter of Section 9;

Thence along the west line of the northeast quarter of Section 9, North 02° 50' 15" East, passing a 5/8" x 30" iron pin with a 1 1/4" plastic identification cap previously set at 806.02 feet, going a total distance of 836.02 feet to a railroad spike previously set in the center of Middlefork Road (County Road 7);

Thence leaving the west line of the northeast quarter of Section 9 and along the center of Middlefork Road the following nine (9) courses:

- 1. South 69° 10' 16" East a distance of 65.84 feet to a point,
- 2. South 74° 07' 30" East a distance of 70.77 feet to a point,
- 3. South 76° 46' 50" East a distance of 402.53 feet to a railroad spike previously set,
- 4. South 76° 31' 14" East a distance of 221.38 feet to a point,
- 5. South 79° 57' 21" East a distance of 35.37 feet to a point,
- 6. South 87° 29' 30" East a distance of 36.76 feet to a point,
- 7. North 79° 59' 01" East a distance of 36.59 feet to a point,
- 8. North 66° 03' 33" East a distance of 38.09 feet to a point, and;
- 9. North 51° 08' 52" East a distance of 36.96 feet to a railroad spike previously set;

Thence leaving the center of Middlefork Road and with a line through the grantor's property, South 03° 20' 50" West, passing a 5/8" x 30" iron pin with a 1 1/4" plastic identification cap previously set at 30.00 feet, going a total distance of 737.46 feet to a 5/8" x 30" iron pin with a 1 1/4" plastic identification cap previously set on the south line of the northeast quarter of Section 9;

Thence along the south line of the northeast quarter of Section 9, North 86° 49' 00" West, passing a 5/8" x 30" iron pin with a 1 1/4" plastic identification cap previously set at 386.53 feet, going a total distance of 907.68 feet to **place of beginning**, containing 15.628 acres more or less and being subject to the right of way of Middlefork Road (County Road 7) and all other legal easements of record.

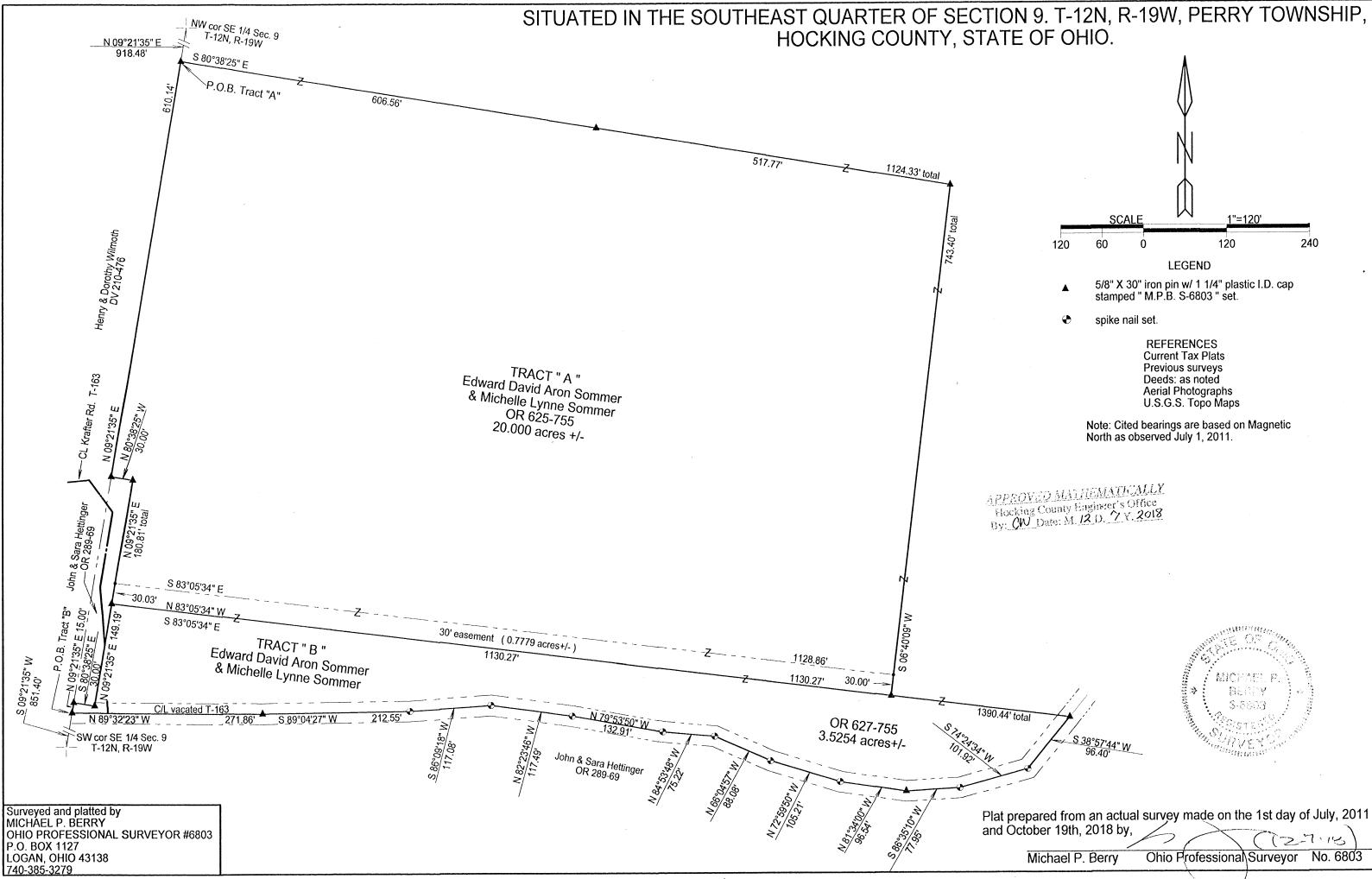
All iron pins previously set being 5/8" x 30" with a 1 1/4" plastic identification cap stamped "SHARRETT-8019".

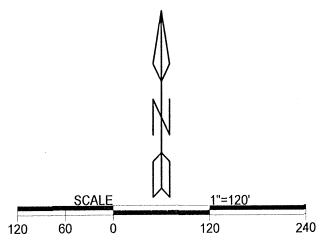
All bearings based on the Grid Azimuth of the National Geodetic Survey and derived from GPS observations taken April 28, 2016, utilizing the Trimble ODOT Cors VRS (Virtual Reference System) and are to be used to denote angles only.

The above described tract was surveyed by Paul R. Sharrett, Ohio Professional Surveyor No. 8019, December 1, 2016[HO1605].

APPROVED MATHEMATICALLY Hocking County Engineer's Office By: FN Date: M.12 D. 20 Y. 2010 CW







LEGEND

5/8" X 30" iron pin w/ 1 1/4" plastic I.D. cap stamped " M.P.B. S-6803 " set.

spike nail set. 0

REFERENCES Current Tax Plats Previous surveys Deeds: as noted Aerial Photographs U.S.G.S. Topo Maps

Note: Cited bearings are based on Magnetic North as observed July 1, 2011.

APPROVED MATHEMATICALLY Hocking County Engineer's Office By: CW Date: M. 12 D. 7 Y. 2018

otal S 38°57′44″ W 96.40
repared from an actual survey made on the 1st day of July, 2011 ctober 19th, 2018 by,
Michael P. Berry Ohio Professional Surveyor No. 6803

DESCRIPTION OF SURVEY FOR MR. & MRS. ARON SOMMERS

TRACT "A":

Being a part of the tract of land described in Vol. 625, Pg. 755, Hocking County Official Records, situated in the SE-¼ of Sec. 9, Perry Twp., T-12N, R-19W, Hocking County, Ohio, and being more particularly described as follows;

Beginning at an iron pin set on the west line of the SE ¼ of Sec. 9 from which the NW corner of said quarter section bears N 9 degrees 21' 35" E a distance of 918.48 ft.;

Thence with new lines the following three (3) courses:

- 1) S 80 degrees 38' 25" E, passing an iron pin set at 606.56 ft., going a total distance of 1124.33 ft. to an iron pin set;
- 2) S 6 degrees 40' 09" W a distance of 743.40 ft. to an iron pin set;
- 3) N 83 degrees 05' 34" W a distance of 1130.27 ft. to an iron pin set on the east line of the "Roadway Tract" described in O.R. Vol. 289, Pg. 69;

Thence with the east and north lines of said "Roadway Tract" and partly within the right-ofway of Twp. Rd. 163 (Krafter Rd.) as previously located, the following two (2) courses:

- 1) N 9 degrees 21' 35" E a distance of 180.81 ft. to an iron pin set;
- 2) N 80 degrees 38' 25" W a distance of 30.00 ft. to an iron pin set on the west line of said SE ¹/₄;

Thence, with said west line, N 9 degrees 21' 35" E a distance of 610.14 ft. to the place of beginning, containing 20.000 acres, more or less, and being subject to the right-of-way of Krafter Rd. and all valid easements.

Cited bearings are based on Magnetic North as observed July 1, 2011,

All iron pins described as being set are 5/8" X 30" with 1 ¹/₄" plastic I.D. cap stamped "M.P.B. S-6803".

The above description is the result of an actual survey made by Michael P. Berry, Ohio Registered Surveyor No. 6803, on July 1, 2011 and October 19, 2018.

APPROVID MATERIATUMAA Heeking County Exinder's Office By: CW 1963 - M.12 D. 7 V 2018



Michael P. Berry #6803

DESCRIPTION OF SURVEY FOR MR. & MRS. ARON SOMMER

TRACT "B":

Being a part of the tract of land described in Vol. 625, Pg. 755, Hocking County Official Records, situated in the SE ¼ of Sec. 9, Perry Twp., T-12N, R-19W, Hocking County, Ohio, and being more particularly described as follows:

Beginning at an iron pin set on the NW corner of the 68.50 Ac. tract described in O.R. Vol. 289, Pg. 69, said pin being referenced by the SW corner of the SE $\frac{1}{4}$ of Sec. 9 which bears S 9 degrees 21' 35" W a distance of 851.40 ft.;

Thence, with the west line of said SE ¹/₄, N 9 degrees 21' 35" E a distance of 15.00 ft. to an iron pin set on the SW corner of the "Roadway Tract" described in said O.R. Vol. 289, Pg. 69;

Thence leaving said west line and with the south and east lines of said "Roadway Tract" the following two (2) courses:

1) S 80 degrees 38' 25" E a distance of 30.00 ft. to an iron pin set within the right-of-way line of Twp. Rd. 163 (Krafter Rd.);

2) N 9 degrees 21' 35" E, a distance of 149.19 ft. to an iron pin set;

Thence, with a new line, S 83 degrees 05' 34" E, passing an iron pin set at 1130.27 ft., going a total distance of 1390.44 ft. to an iron pin set in the center of vacated Twp. Rd. 163 (Krafter Rd.);

Thence with the physical centerline of said vacated roadway the following twelve (12) courses:

1) S 38 degrees 57' 44" W a distance of 96.40 ft. to a spike nail set;

2) S 74 degrees 24' 34" W a distance of 101.92 ft. to a spike nail set;

3) S 86 degrees 35' 10" W a distance of 77.95 ft. to an iron pin set;

4) N 81 degrees 34' 00" W a distance of 96.54 ft. to a spike nail set;

5) N 72 degrees 59' 50" W a distance of 105.21 ft. to a spike nail set;

6) N 66 degrees 04' 57" W a distance of 88.08 ft. to a spike nail set;

7) N 84 degrees 53' 48" W a distance of 75.22 ft. to a spike nail set;

8) N 79 degrees 53' 50" W a distance of 132.91 ft. to a spike nail set;

9) N 82 degrees 23' 46" W a distance of 117.49 ft.to a spike nail set;

10) S 86 degrees 09' 18" W a distance of 117.08 ft. to a spike nail set;

11) S 89 degrees 04' 27" W a distance of 212.55 ft. to an iron pin set;

12) N 89 degrees 32' 23" W a distance of 271.86 ft. to the place of beginning, containing 3.5254 acres, more or less, and being subject to the right-of-way of Twp. Rd. 163 and all valid easements.

Cited bearings are based on Magnetic North as observed July 1, 2011.

All iron pins described as being set are 5/8" X 30" with a 1 ¹/₄" plastic I.D. cap stamped "M.P.B. S-6803".

The above description is the result of an actual survey made by Michael P. Berry, Ohio Registered Surveyor No. 6803, on July 1, 2011 and October 19, 2018.

APPROVED MATTEMATICALLY Hocking County Engineer's Office By: CW Date: M. 12, D. 7, Y. 2018



	- (12-7-14)
Michael P. Berry	#6803

DESCRIPTION OF 30.0 FT. WIDE EASEMENT

Being a 30.0 ft. wide easement for the purpose of ingress and egress across part of the tract described in O.R. Vol. 625, Pg. 755, situated in the SE ¼ of Sec. 9, Perry Twp., T-12N, R-19W, Hocking County Ohio. The boundaries of said easement are described as follows:

Beginning at a point on the east line of the roadway tract described in O.R. Vol. 289, Pg. 69, said point being referenced by the NW corner of said SE ¹/₄ which bears N 9 degrees 21' 35' E a distance of 150.78 ft., N 80 degrees 38' 25" W a distance of 30.0 ft., and N 9 degrees 21' 35" E a distance of 1528.62 ft.;

Thence with said easement boundary the following four (4) courses:

- 1) S 83 degrees 05' 34" E a distance of 1128.86 ft. to a point;
- 2) S 6 degrees 40' 09" W a distance of 30.00 ft. to an iron pin set;
- 3) N 83 degrees 05' 34" W a distance of 1130.27 ft. to an iron pin set on the east line of said "Roadway Tract";
- 4) With said east line, N 9 degrees 21' 35" E a distance of 30.03 ft. to the place of beginning, containing 0.7779 acre, more or less.

Cited bearings are based on Magnetic North as observed July 1, 2011.

All iron pins described as being set are 5/8" X 30" with a 1 ¹/₄" plastic I.D. cap stamped "M.P.B. S-6803".

The above description is the result of an actual survey made by Michael P. Berry, Ohio Registered Surveyor No. 6803, on October 19, 2018.

ROMAN MALER SALES 12 CW 12 County 12 CM 12 CM 2018

	(12)	- 25)
Michael P. Berry	#6803)

