PERRY 25 PROFESSIONAL LAND SURVEYORS PLAT OF S 14.493Az SSOCIA GEORGE SITUATE IN THE NORTHEAST F SEYMOUR QUARTER OF SECTION 25 S-6044 -1 6 9 4 TIZN, RIGW, PERRY TOWNSHIP, P.O. Box 624 830 W. Hunter St. 614-385-4349 Logon, Ohio 43138 S ۲ E HOCKING COUNTY. OHI FOR: RICHARD CREMEANS ESTATE PROJ. No.: BY: GFS DATE: 8-26-98 1" = 200' 1 580°55'41"E 38.22' 7 THOMPSON CONSULTING O.R. 95 -628 0 200 100 Ø) 29° 41'04"E 495.00' S N.W. COR. SEC. 24 N.E. YYOF N.E. YY SEC. 25 57904104 E1 SEC. 25 TAKEN TO BE N.E. CUR. SEC. 25 9' = -> LEGEND 14.493 ACRES 92-546 △= Z* ×30' I.PIN W/PLASTIC I.D.CAP STAMPED * SEYMOUR & ASSUC "SET RICHARD CREMEANS 5 212-337, , TRUSTEE 107-201 O = PIPE FOUND 80 156-654 · = POINT m FRED QUICK, TH Sigre = CONC. MONUMENT W/BRASS PLATE 116-STAMPED"STATE OF OHIO BOUNDARY" O = I. PIN W/PLASTIC CAP NO STAMP 1123.74 19°25'13"h Y å / REFERENCES 251 DEEPS AS NOTED TAX MAPS PREVIOUS SURVEYS 5 20 N 90 DRIVE L'AL 74 'ų' GAS WELL CORNER. Approved - Mathematically Xor N.1 Hocking County Engineer's Office 28. THOMPSON BY JAW 60. Rd. # 36 DATE 8 23-98 N.E. SEC. 572°38'16"W 91.40° 94.61° 104.68. 5 91.40° 94.61° 104.68. 5 5 76° 03'35"W 5,74030'34'W 30 30 200:24 571021'17"W JEC. S.E. COROF N.E. YY UPN.E. YY SEC. 25 3 É 581°06.04 E 1324.83 N 81°06'04"W 51.23' ROBELTA & DANIEL LAUELY 30 NOTE: BEARINGS BASED ON MONUMENTATION FOUND ON THE NORTH LINE OF SECTION 25 AS BEARING 5790 41'04"E AND ARE FOR THE DETERMINATION OF ANGLES ONLY PLAT PREPARED FROM SURVEY MADE AUG. 25 1998 SULVEYOR # 6044 orge X PROFESSIONAL C SEYMOUR EASSOC, 1998

EXHIBIT "A"

Being all of the tract of land that is now or formerly in the name of Richard Cremeans as recorded in Deed Book 156 at page 654 and Deed Book 212 at page 337, Hocking County Recorder's Office, said tract being part of the northeast quarter of Section 25, T12N, R19W, Perry Township, Hocking County, State of Ohio, and being more particularly described as follows:

Beginning at a 5/8" X 30" iron pin with a plastic identification cap set on the grantor's southerly line and in the center of County Road 36 which bears North 81 degrees 06 minutes 04 seconds West a distance of 1324.83 feet from a pipe found on the southeast corner of the northeast quarter of the northeast quarter of Section 25;

Thence leaving the center of said road and continuing along the grantor's southerly line, North 81 degrees 06 minutes 04 seconds West a distance of 51.23 feet to a concrete monument with a brass plate stamped "State of Ohio Boundary" found on the grantor's most westerly corner and the southwest corner of the northeast quarter of the northeast quarter;

Thence along the grantor's west line and the west line of the northeast quarter of the northeast quarter, North 09 degrees 25 minutes 19 seconds East a distance of 1380.57 feet to a concrete monument with a brass plate stamped "State of Ohio Boundary" found on the grantor's northwest corner and the northwest corner of the northeast quarter of the northeast quarter of Section 25;

Thence along the grantor's north line and the north line of Section 25, South 79 degrees 41 minutes 04 seconds East a distance of 495.00 feet to a $5/8" \times 30"$ iron pin with a plastic identification cap set on the grantor's northeast corner;

Thence leaving the north line of Section 25 and along the grantor's east line, South 09 degrees 25 minutes 13 seconds West, passing through a 5/8" X 30" iron pin with a plastic identification cap set at 1123.74 feet, going a total distance of 1163.74 feet to a point in the center of County Road 36 and the grantor's southeast corner;

Thence along the grantor's south line and the center of said road the following four courses:

- 1. South 79 degrees 30 minutes 34 seconds West a distance of 104.68 feet to a point;
- 2. South 76 degrees 03 minutes 35 seconds West a distance of 94.81 feet to a point;
- 3. South 72 degrees 38 minutes 16 seconds West a distance of 91.40 feet to a point, and;
- 4. South 71 degrees 21 minutes 17 seconds West a distance of 200.24 feet to the point of beginning, containing 14.493 acres, more or less, and subject to the right-of-way of County Road 36 and all easements of record.

All 5/8" X 30" iron pins with plastic identification caps set are stamped "Seymour & Associates".

The bearings used in the above described tract were based on the north line of Section 25 as bearing South 79 degrees 41 minutes 04 seconds East and are for the determination of angles only.

The above described tract was surveyed by George F. Seymour, Ohio Professional Surveyor No. 6044, August 25, 1998.

Approved - Mathematically Hocking County Engineer's Office

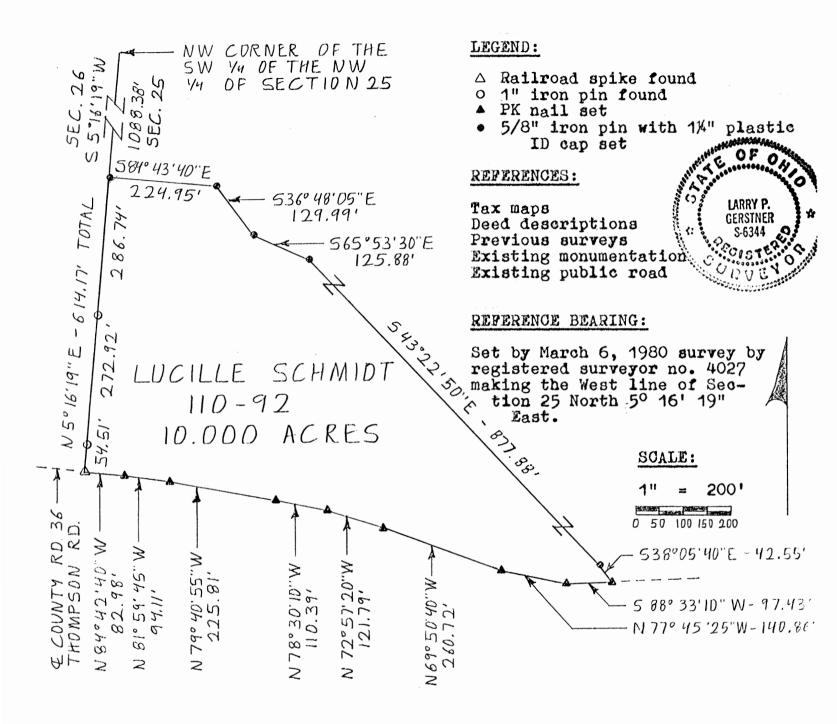
4 AU DATE 8-28-98



PLAT OF 10.000 ACRE TRACT FOR LUCILLE SCHMIDT 10.00 AL.

PERRY 25

Situated in Perry Township, Hocking County, Ohio; and being part of the Southwest quarter of the Northwest quarter and part of the Northwest quarter of the Southwest quarter, both of Section 25, Township 12, Range 19.



I hereby certify that an actual survey was made under my supervision of the premises shown hereon on the 28th day of September, 1990 and that the plat is a correct representation of the premises as described by said survey.

Approved - Mathematically Hocking County Engineer's office By MAW Date 10-2-90

an

Registered Surveyor No. 6344

Survey by:

Larry p. Gerstner - Engineering and Surveying 119 West Main Sy., Logan, Ohio 43138 385-4260

SURVEY DESCRIPTION OF 10.000 ACRE TRACT FOR LUCILLE SCHMIDT

Situated in Perry Township, Hocking County, Ohio; being part of the Southwest guarter of the Northwest guarter and part of the Northwest quarter of the Southwest quarter, both of Section 25, Township 12, Range 19; and being more particularly described as follows:

Commencing for reference at the Northwest corner of the Southwest quarter of the Northwest quarter of Section 25; thence with the West line of Section 25 South 5 degrees 16 minutes 19 seconds West a distance of 1088.38 feet to a 5/8" iron pin set and being the point of Beginning Οŕ the tract of land to be described;

thence leaving the West line of Section 25 43 South 84 degrees minutes 40 seconds East a distance of 224.95 feet to a 5/8" iron pin set;

thence South 36 degrees 48 minutes 05 seconds East a distance of 129.99 feet to a 5/8" iron pin set;

thence South 65 degrees 53 minutes 30 seconds East distance of а 125.88 feet to a 5/8" iron pin set;

thence South 43 degrees 22 minutes 50 seconds East a distance of 877.88 feet to a 5/8" iron pin set;

thence South 38 degrees 05 minutes 40 seconds East a distance of 42.55 feet to a PK nail set in the center of County Road 36, Thompson Road:

thence with the center of said Thompson Road the following eight bearings and distances:

1) South 88 degrees 33 minutes 10 seconds West a distance of 97.43feet to a PK nail set;

2) North 77 degrees 45 minutes 25 seconds West a distance of 140.86 feet to a PK nail set;

3) North 69 degrees 50 minutes 40 seconds West a distance of 260.72 feet to a PK nail set;

4) North 72 degrees 57 minutes 20 seconds West a distance of 121.79 feet to a PK nail set;

5) North 78 degrees 30 minutes 10 seconds West a distance of 110.39 feet to a PK nail set;

6) North 79 degrees 40 minutes 55 seconds West a distance of 225.81 feet to a PK nail set;

7) North 81 degrees 59 minutes 45 seconds West a distance of 94.11feet to a PK nail set;

8) North 84 degrees 42 minutes 40 seconds West a distance of 82.98 feet to a railroad spike found on the West line of Section 25;

thence leaving the center of said County Road 25 and with the West line of Section 36 North 5 degrees 16 minutes 19 seconds East a distance of 614.17 feet to the point of beginning, passing 1" iron pins found at distances of 54.51 feet and 327.43 feet, and containing 10.000 acres more or less, subject to the public easement of said County Road 36 and any private easements of record.

The above 10.000 acre survey is intended to describe part of tracts 1 and 2 as deeded to Lucille Schmidt, deed reference Volume 110, Page 92, Hocking County Recorder's Office. This survey was based upon information obtained from tax maps, deed descriptions, previous surveys, existing monumentation, and an existing public road. The reference bearing for seconds East. All iron pins set by this survey are capped by a 1-1/4" Charty P. Gerstner, Ohio Registered Surveyor No. 6344, on September 28 Approved • Mathematically LARRY P

Hocking County Engineer's office

Mar A Dasses

섟

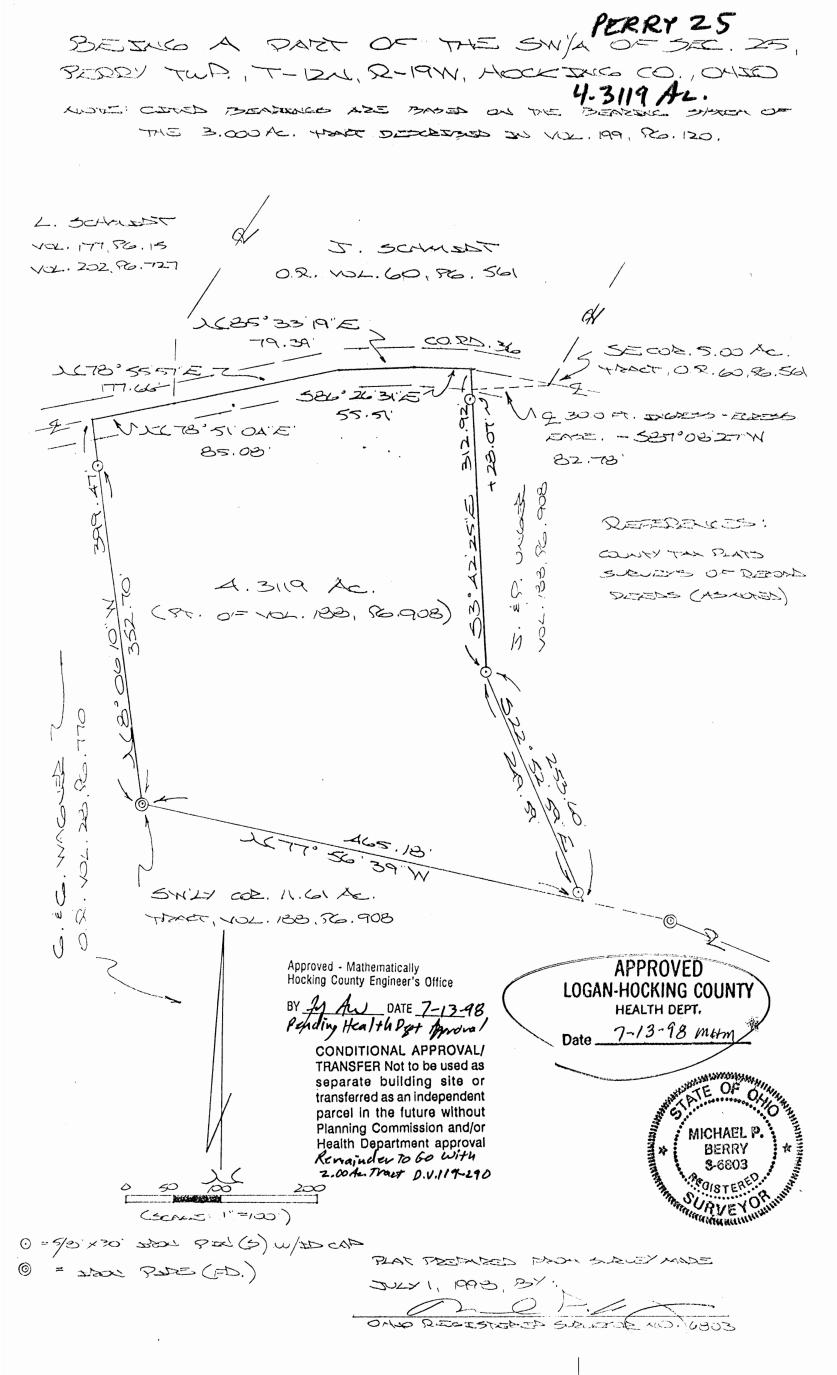
LARRY P.

GERSTNER

Û

By ThAw Date 10-2-90 Survey by: Larry P. Gerstner - Engineering and Surveying 119 West Main Street, Logan, Ohio 43138 385-4260

any



Being a part of a tract of land last transferred in Vol. 188, Pg. 908, Hocking Co. Deed Records, situated in the SW 1/4 of Sec. 25, Perry Twp., T-12N, R-19W, Hocking Co., Ohio, and being more particularly described as follows:

Beginning at an iron pipe found on the southwesterly corner of the 11.61 Ac. tract described in Vol. 188, Pg. 908;

Thence, with the west line of said tract, N 8 degrees 06' 10" W, passing an iron pin set at 352.70 ft., going a total distance of 399.47 ft. to a point in the center of Co. Rd. No. 36;

Thence with the center of said county road the following four (4) courses:

1) N 78 degrees 51' 04" E a distance of 85.08 ft. to a point;

2) N 78 degrees 55' 57" E a distance of 177.66 ft. to a point;

3) N 85 degrees 33' 19" E a distance of 79.39 ft. to a point;

4) S 86 degrees 26' 31" E a distance of 55.51 ft. to a point;

Thence leaving Co. Rd. 36 and with new lines the following two (2) courses:

1) S 3 degrees 42' 25" E, passing an iron pin set at 28.07 ft., going a total distance of 312.92 ft. to an iron pin set;

2) S 22 degrees 52' 59" E, passing an iron pin set at 249.59 ft., going a total distance of 253.60 ft. to a point on the south line of the previously cited 11.61 Ac. tract described in Vol. 188,.Pg. 908;

Thence, with said south line, N 77 degrees 56' 39"W a distance of 465.18 ft. to the place of beginning, containing 4.3119 acres, more or less, and being subject to the right-of-way of Co. Rd. No. 36 and all valid easements.

Cited bearings are based on the bearing system of the 3.000 Ac. tract described in Vol. 199, Pg. 120.

All iron pins described as being set are 5/8" X 30" with an attached plastic identification cap.

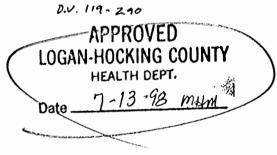
The above description is the result of an actual survey made by Michael P. Berry, Ohio Registered Surveyor No. 6803, on July 1, 1998.

Approved - Mathematically Hocking County Engineer's Office

BY Jof fee DATE 7-13-18 Prending Health Dest Approved

Michael P. #680

CONDITIONAL APPROVAL/ TRANSFER Not to be used as separate building site or transferred as an independent parcel in the future without Planning Commission and/or Health Department approval Remainder To Gowith 2.00 Act. TRACT



DESCRIPTION OF EASEMENT CENTERLINE

Being a 30.0 ft. wide non-exclusive easement for the purpose of ingress & egress across part of a tract described in Vol. 188, Pg. 908, situated in the SW 1/4 of Sec. 25, Perry Twp., T-12N, R-19W, Hocking Co., Ohio. The centerline of said easement is described as follows:

Beginning at a point in the center of Co. Rd. No. 36, said point being the SE corner of the 5.000 Ac. tract described in O.R. Vol. 60, Pg. 56;

Thence S 87 degrees 08' 27" W a distance of 82.78 ft. to a point of termination on the east line of the previously described 4.3119 Ac. tract.

The above description is the result of an actual survey made by Michael P. Berry, Ohio Registered Surveyor No. 6803, on July 1, 1998.

#6803 Michael P. Berry

"酒店",把"小厅",就打动了 BEARING ARE TAKEN FROMA 14853 AC SURVEY FOR V. WAGNER Approved - Mathematically Hocking County Engineer's office By Angle Control Date 6-23-83 11-82 SEE ATTACHED PLAT N Peer V. WAGNER V 153 P 524 Scale 1-N 84° 48'E 174.32' 11: 100 SPIKET 5.00 Acres 382° 40 E W 82° 40'W 129.00' 357.00' Stone SPILE S. M Cor ART Sec. 25 PLAT OF Hom 740 5.00 Acres in the 181 1 F OF 1/A of Section 25, N ROYCE YA P. J. I. W. , Karner Hom Perry Townships 165 5465 Hocking Country

DESCRIPTION OF A 5.00 PARCEL OF LAND SITUATED IN THE SOUTWEST QUARTER OF SECTION 25; TOWNSHIP 12; RANGE 19; PERRY TOWNSHIP; HOCKING COUNTY OHIO AND BEING MORE ACCURATLY DESCRIBED AS FOLLOWS:

BEGINNING AT A STONE IN THE SOUTHWEST CORNER OF SECTION25; THENCE S 82° 40' EAST A DISTANCE OF 357.00 TO A SPIKE IN THE CENTERLINE OF TOWNSHIP ROAD 158; AND THE TRUE PLACE OF BEGINNING THENCE NORTH 2-39 EAST A DISTANCE OF 200.00 FEET TO A SPIKE SET; THENCE NORTH 84°-48 EAST A DISTANCE OF 774.32 FEET TO A IRON PIN SET WITH I.D. CAP; THENCE S 2° 45' W A DISTANCE OF 368.50 FEET TO A IRON PIN SET WITH I.D. CAP; THENCE NORTH 82°-40 WEST A DISTANCE OF 769.00 FEET TO SPIKE SET IN ". THE CENTERLINE OF TOWNSHIP ROAD 158 THE TRUE PLACE OF BEGINNING AND CONTAINING 5.00 ACERS OF LAND SUBJECT TO ALL EASEMENTS AND RIGHT-OF-WAYS OF RECORDE. A SURVEY OF THE ABOVE WAS MADE IN NOVEMBER 1982 BY W.R, HORTON REGISTERED SURVEYOR 5465.

THE LAST PRIOR CONVAYANCE RECORED IN DEED BOOK VOLM. 153 PAGE 524 HOCKING COUNTY DEED RECORDS. BEARINGS WERE TAKEN FROM A 148.53 AC. SURVEY FOR V. WAGNER, 11-82.

Approved - Mathematically Hocking County Engineer's office By A K Date C-27 83

Eugene G. Vinings Perry

REGISTERED SURVEYOR

SURVEYING • MAPPING • SUBDIVIDING OFFICE: 275 SOUTH HICKORY STREET

CHILLICOTHE, OHIO

Phone 773-4514

September 11, 1969

Description of a 6.05 Acre Tract for: Lulu M. White , GRANTOR

S. H. Rodgers &

Rodgers,

GRANITES

Situate in the State of Ohio, County of Hocking, Twp. of Perry, and being a part of the Northeast Quarter of the Northeast Quarter, Section 25, T 12 N, R 19 W, bounded and described as follows:

Beginning at an iron pin in the East line of the Northeast Quarter of the Northeast Quarter of said section and being in the centerline of the Dumm Ridge Road; thence with the East line of said section 8 6 deg. 59' W 391.80 feet to an iron pin, the Southeast corner of the Northeast Quarter of the Northeast Quarter, passing an iron pin at 25.0 feet and being in the line of the Hocking State Forest; thence with said Forest and the South line of said Quarter Section N 83 deg. 01' W 877.15 feet to an iron pin, the Southeast corner of Hobert E. Lutz; thence with the East line of said Lutz N 6 deg. 59' E 203.97 feet to an iron pin in the centerline of said road, passing an iron pin at 178.95 feet; thence with three (3) dourses of said road and being the centerline thereof N 81 deg. 19' E 146.81 feet to a railroad spike; thence N 86 deg. 07' E 528.70 feet to a railroad spike; thence N 84 deg. 21' E 329.95 feet to the place of beginning, containing SIX and FIVE HUNDREDTHS (6.05) ACRES, subject to all legal Hight of Ways.

The above description is based on a survey numbered 1524-W by Eugene G. Vinings, Professional Surveyor, Reg. No. 4161, State of Ohio on September 5, 1969 and being all of the land

APPROVED HOCKING COUNTY ENGINEER'S OFFICE DATE.

Eugene & Vinings, Prof. Surveyor

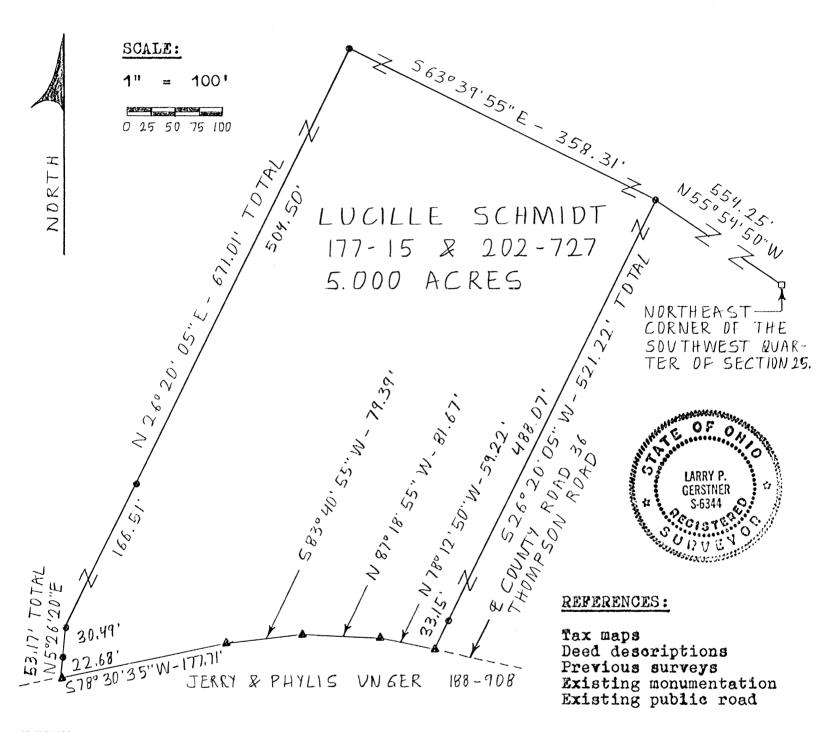
Reg. No. 4161, State of Ohio



EGV/bv Surv file no 1524-W

PERRY 25 PLAT OF 5.000 ACRE TRACT FOR LUCILLE SCHMIDT 5,00 AL.

Situated in Perry Township, Hocking County, Ohio; and being part of the South-east quarter of the Northwest quarter and part of the Northeast quarter of the Southwest quarter, both of Section 25, Township 12, Range 19.



LEGEND:

- Stone found PK nail set Π
- ۵ s,
 - 5/8" iron pin with 1-4" plastic ID cap set

Set by March 6, 1980 survey by registered surveyor no. 4027 making the West line of Section 25 North 5 degrees 16 minutes 19 seconds East.

I hereby certify that an actual survey was made under my supervision of the premises shown hereon on the 28th day of September, 1990 and that the plat is a correct representation of the premises as described by said survey.

REFERENCE BEARING:

Approved - Mathematically Hocking County Engineer's office 11AW Date 10-2-90 By_

au Registered Surveyor No. 6344

Survey by:

Larry P. Gerstner - Engineering and Surveying 119 West Main St., Logan, Ohio 43138 385-4260

SURVEY DESCRIPTION OF 5.000 ACRE TRACT FOR LUCILLE SCHMIDT

Situated in Perry Township, Hocking County, Ohio; being part of the Southeast quarter of the Northwest quarter and part of the Northeast quarter of the Southwest quarter, both of Section 25, Township 12, Range 19; and being more particularly described as follows:

Commencing for reference at a stone found at the Northeast corner of the Southwest quarter of Section 25; thence North 55 degrees 54 minutes 50 seconds West a distance of 554.25 feet to a 5/8" iron pin set and being the point of Beginning of the tract of land to be described; thence South 26 degrees 20 minutes 05 seconds West a distance of

thence South 26 degrees 20 minutes 05 seconds West a distance of 521.22 feet to a PK nail set in the center of County Road 36, Thompson Road, and passing a 5/8" iron pin set at a distance of 488.07 feet;

thence with the center of said Thompson Road the following four bearings and distances:

1) North 78 degrees 12 minutes 50 seconds West a distance of 59.22 feet to a PK nail set;

 North 87 degrees 18 minutes 55 seconds West a distance of 81.67 feet to a PK nail set;

3) South 83 degrees 40 minutes 55 seconds West a distance of 79.39 feet to a PK nail set;

4) South 78 degrees 30 minutes 35 seconds West a distance of 177.71 feet to a PK nail set;

thence leaving the center of said County Road 36 North 5 degrees 26 minutes 20 seconds East a distance of 53.17 feet to a 5/8" iron pin set and passing a 5/8" iron pin set at a distance of 22.68 feet;

thence North 26 degrees 20 minutes 05 seconds East a distance of 671.01 feet to a 5/8" iron pin set and passing a 5/8" iron pin set at a distance of 166.51 feet;

thence South 63 degrees 39 minutes 55 seconds East a distance of 358.31 feet to the point of beginning containing 5.000 acres more or less, subject to the public easement of said County Road 36 and any private easements of record.

The above 5.000 acre survey is intended to describe part of parcels 1 and 2 as deeded to Lucille Schmidt, deed references Volumes 177 and 202, Pages 15 and 727 Hocking County Recorder's Office. This survey was based upon information obtained from tax maps, deed descriptions, previous surveys, existing monumentation, and an existing public road. The reference bearing for this survey is one set by a March 6, 1980 survey by registered surveyor no. 4027 making the West line of Section 25 North 5 degrees 16 minutes 19 seconds East. All iron pins set by this survey are capped by a 1-1/4" plastic identification cap. The above described property was surveyed by Larry P. Gerstner, Ohio Registered Surveyor No. 6344, on September 28, 1990.

LARRY P 섮 S-6344 .0 UNVE 0

Approved - Mathematically Hocking County Engineer's office By <u>-FM-AW</u> Date <u>10-2-9</u>0

Jamy PiVente

Survey by: Larry P. Gerstner - Engineering and Surveying 119 West Main Street, Logan, Ohio 43138 385-4260

BEARINGS WAS TAKEN FROM A PREVIOUS SURVEY OF 143.53 ACRES FOR VIOLA WAGNER DANA & LUCITE SCHMIDT P. 15 V. WASNER V153 P. 524 8"583°40'W stone 1657.65 N.E.Cor. S.W. 1/4 Sec. 25 2.67 Acres Scale SET WITH ID. 1"=100 PLAT OF 100 2.67 Acres in the S.W. 200 in the second V. WAGNER 1/4 of Section 25, V.153 P.524 DOCUMENTS USED T. 12 N., R. 19. W. L. WRGYER SURROUNDING DEEDS 4.153 Perry Township, TAX MAPS MONUMMENTATION FOUND EEISTING FENCE LINE Hocking County TOPOGRAPHICAL MAPS 20' R/W N STATE OF OHIO SURVEY Ohio PSET WITH TD SUBDIVISION REGULATIONS WAIVED CAP PENDING HEALTH DEPT. APPROVAL Approved - Mathematically DATE 7-12-83 10 Hocking County Engineer's offices Br A-LC Date 7-12-6

DESCRIPTION OF A 2.67 ACRE PARCEL OF LAND SITUATED IN THE SOUTHWEST QUARTER OF SECTION 25; TOWNSHIP 12; RANGE 19; PERRY TOWNSHIP, HOCKING COUNTY, OHIO AND BEING MORE ACCURATELY DESCRIBED AS FOLLOWS:

BEGINNING AT A STONE IN THE NORTHEAST CORNER OF THE SOUTHWEST QUARTER OF SECTION 25; THENCE SOUTH 83-40' WEST A DISTANCE OF 1657.65 FEET TO A SPIKE SET IN THE CENTERLIE. OF COUNTY ROAD 36 THE TRUE PLACE OF BEGINNING; THENCE SOUTH 9-16' WEST A DISTANCE OF 438.63 FEET TO AM IRON PIN SET WITH A ID CAP; THENCE NORTH 49-53' WEST A DISTANCE OF 444.50 FEET TO AM IRON PIN SET WITH A ID CAP; THENCE NORTH 24-01' EAST A DISTANCE OF 231.99 FEET TO A SPIKE SET IN THE CENTERLINE OF COUNTY ROAD 36; THENCE WITH THE CENTERLINE OF SAID ROAD THE FOLLOWING 6 COURSES AND DISTANCES:

- (1) SOUTH 69-21 EAST A DISTANCE OF 84.21 FEET TO A SPIKE SMT;
- (2) SOUTH 71-39 EAST A DISTANCE OF 30.51 FEET TO A SPIKE; SET;
- (3) SOUTH 75-43 EAST A DISTANCE OF 50.52 FEET TO A SPIKE; SET;

(4) SOUTH 80-27 EAST A DISTANCE OF 50.24 FEET TO A SPIKE: SET;

(5) SOUTH 84-25 EAST A DISTANCE OF 48.10 FEET TO A SPIKE SMT;

(6) SOUTH 89-27 EAST A DISTANCE OF 62.00 FRET TO A SPIKE THE TRUE PLACE OF BEGINNING AND CONTAINING 2.67 ACRES OF LAND SUBJECT TO ALL EASEMENTS AND RIGHT-OF-WAY OF RECORD.

A SURVEY OF THE ABOVE WAS MADE IN NOVEMBER 1982 BY W.R.HORTON REGISTERED SURVEYOR 5465.

OF THE ABOVE DESCRIBED 2.67 ACRE TRACT OF LAND, SAID LINE BEARS SOUTH 9-16 WEST

A DISTANCE OF 438.63 FEET.

BRARING WAS TAKEN FROM A PREVIOUS SURVEY OF 143.53 ACRE FOR VIOLA WAGNER LAST PRIOR COMVANCE RECORDED IN DEED BOOK 153 PAGE 524 OF THE HOCKING COUNTY DEED RECORDS

Approved - Mathematically Hocking County Engineer's office By Date 7-12-83

SUBDIVISION REGULATIONS WAIVE PENDING HEALTH DEPT. APPROVAL DATE 7-12-83 BY

Approved - N	lathematically
	Engineer's office
By Dryghn	_Date 4-1-85

	- Na	5.845311-1172.62
a - V	ROAD NO.	OLDINE From Old
COUNTY	36	Store - NECorner
D. Ko		TO of SWA
OL BPIKE SPIKE	20°20'E	Section25
LI 18218140 -	387.57	T-12, R.19
£ 1 98.35		
		Jerry
//	N ⁶	o Phylis
, 67 Acre Truct		Unger
, 67 More in		0 V 188
V.WAGNER		¥ 11.62
10L 153 3	* *	12 Aeres
PG 524	+ 0 -	N. P. 37
19 5,14	1-Acres	
T. studed		en an
1 148,53Ac.		
survey) a		
NI V		200
Y	- iV~ 617.82	out the of
e 79°/.	5.05 1. 617.82'	oust and the
1 Pricel		
2 Jun 235	Wagner	
CLIENT:	V188 P859	E I
PRESENT OWNER: L. WAGNER	This 5 Acre Cu	1-up is
STREET ADDRESS: COUNTY ROAD 10,36	bused on orig.	isal Suraty
CITY OR VILLAGE: TOWNSHIP: PERRIE	06 148.53 T	Acresby TAT
COUNTY: HOCKING	W. Roycostorton.	
DIAT NAMES FULL, SOUL OF FIRE	TOF	100' 150
Y. WAGNER TRACT- VOL 153-PS.	GRAPHI	C SCALE
SITUATED IN THE SOUTH HALF OF SEC	TTON 25	SMITH SURVEYORS
TOWNSHIP 12, RANGE 19 - PERRY TOWN	ISAVP,	TEOFO
This survey made for & at the instance of:		GILBERT H.
· · · ·		GILBERT H.
I hereby certify that this survey shows the improvement or improvements a	located	458 458
 on the preinises described, that the improvement or improvements are entirel for lines and that there are no encroechments upon the premises described by 		ARE
provement or improvements of any adjoining premises.		
	C DE CMITH C	
Revisions & Notes:	G. H. SMITH SURVEYORS	P.O. BOX 40302 85
FIELD BY R.G. DATE: JAN, 85 OFFICE: GHS DRAWN BY GHSDATE: MAR, 85 SCALE: 1"= 1001	11250 LOCKPORT CT. • CINCINA 851-9079	1411, UNIO 45240 105
	CLIENT'S JOB NO. R.G.	SHEE NO.1 OF
		Y.

BESCRIPTION OF A 5.14 ACRE PARCEL OF LAND SITUATED IN THE SOUTHWEST QUARTER OF SECTION 25; TOWNSHIP 12; RANGE 19; PERRY TOWNSHIP; MOCKING COUNTY OHIO AND BEING MORE ACCURATELY DESCRIBED AS FOLLOWS:

BEGINNING AT A STONE IN THE NONTHEAST CORNER OF THE SOUTHWEST QUARTER OF SECTION 25; THENCE SOUTH 84-53 WEST A DISTANCE OF 1172.68 FEET TO A SPIKE FOUND IN THE CENTERLINE OF COUNTY ROAD 36 THE TRUE PLACE OF BEGINNING; THENCE SOUTH 8-10 EAST A DISTANCE OF 400.00 FEET TO AN 1 INCH IRON PIN WITH I.D. CAP FOUND; THENCE SOUTH 79-15-05 WEST A BISTANCE OF 617.82 FEET TO AN 1INCH IRON PIN WITH I.D. CAP FOUND; THENCE NORTH 9-16 EAST A DISTANCE OF 438.63 FEET TO A SPIKE FOUND IN THE CENTERLINE OF COUNTY ROAD 36; THENCE WITH THE CENTERLINE OF SAID ROAD NORTH 82-18 EAST A DISTANCE OF 98.35 FEET TO A SPIKE FOUND; THENCE NORTH 80-20 EAST A DISTANCE OF 307.57 FEET TOA SPIKE THE TRUE PLACE OF BEGINNING AND CONTAINING 5.14 ACRES OF LAND, SUBJECT TO ALL EASEMENTS AND 4.7 RIGHT-OF-WAYS OF RECORD.

A SURVEY OF THE ADOVE WAS MADE IN NOVEMBER 1984 UNDER THE DIRECTION

OF G.H. SMITH LAND SURVEYORS OF CHILLIOTHE AND CINCINNATI BASIS OF BEARINGS BASED ON A SURVEY OF A 148.53 ACRE PARCEL SURVEYED BY W.RHORTON REGISTERED SURVEYOR 5465.

PRIOR REFERENCE BEING & PART OF & 148.53 ACRE TRACT RECORDED IN DNED BOOK 188 PAGE OF MOCKING COUNTY DEED RECORDS S-*5838*

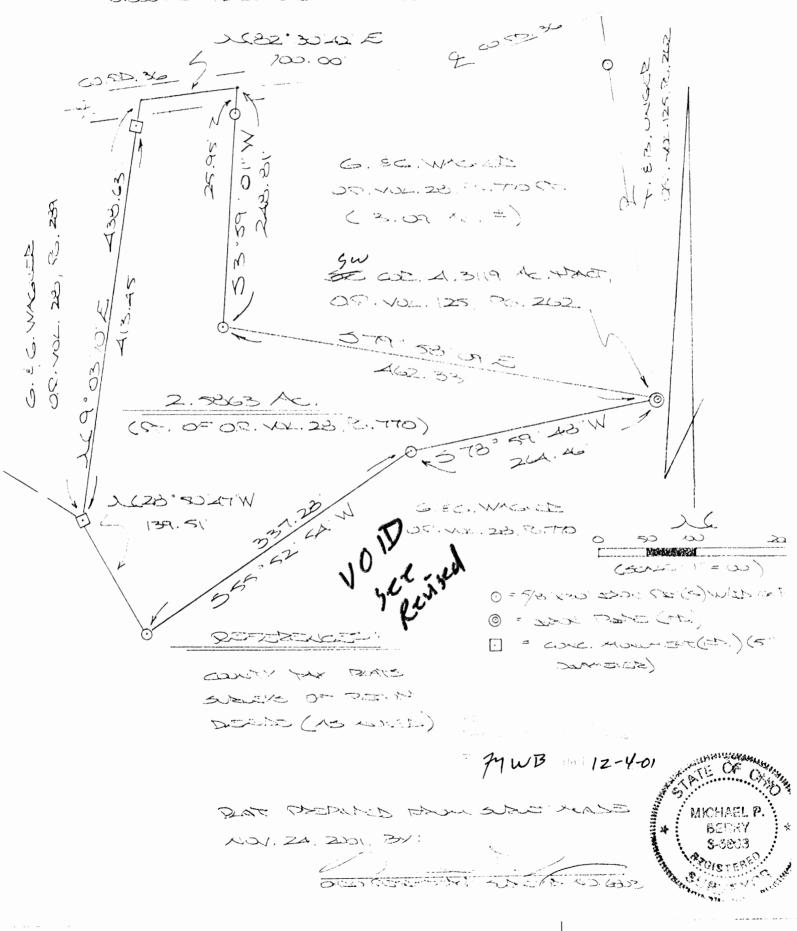
R

Approved - Mathematically Hocking County Engineer's office By ______ Date 4--9-85

602

Perry Sec. 25 DETAILS A DART OF THE SW/2 OF SEC. 25, 2,58/3 Ac. PETRY TUD, T-LOU R-PW, ACCETE CO., OHTO HOLE GIVE BERRED ALL TE PERMIC OTHER

3.000 Me. HEART DESCREPED OF VOL. 199, R.S. 120.



DESCRIPTION OF SURVEY FOR DUANE WAGNER

Being a part of the tract of land described in Vol. 28, Pg. 770, Hocking Co. Official Records, situated in the SW 1/4 of Sec. 25, Perry Twp., T-12N, R-19W, Hocking Co., Ohio, and being more particularly described as follows:

Beginning at an iron pipe found on the SE corner of the 4.3119 Ac. tract described in O.R. Vol. 125, Pg. 626;

Thence with new lines the following three (3) courses:

1) S 78 degrees 59' 48" W a distance of 264.46 ft. to an iron pin set;

2) S 55 degrees 52' 54" W a distance of 337.28 ft. to an iron pin set;

3) N 28 degrees 50' 47" W a distance of 139.51 ft. to a 5" diameter concrete monument found on the SE corner of the 2.67 Ac. tract described in O.R. Vol. 28, Pg. 289;

Thence, with the east line of said 2.67 Ac. tract, N 9 degrees 03' 10" E, passing a 5" diameter concrete monument at 413.45 ft., going a total distance of 438.63 ft. to a point in the center of Co. Rd. No. 36;

Thence, with the center of said county road, N 82 degrees 30' 42" E a distance of 100.00 ft. to a point;

Thence leaving Co. Rd. 36 and with new lines the following two (2) courses:

1) S 3 degrees 59' 01" W, passing an iron pin set at 25.95 ft., going a total distance of 248.81 ft. to an iron pin set;

2) S 79 degrees 58' 09" E a distance of 462.33 ft. to the place of beginning, containing 2.5863 acres, more or less, and being subject to the right-of-way of Co. Rd. No. 36 and all valid easements.

Cited bearings are based on the bearing system of the 3.000 Ac. tract described in Vol. 199, Pg. 120.

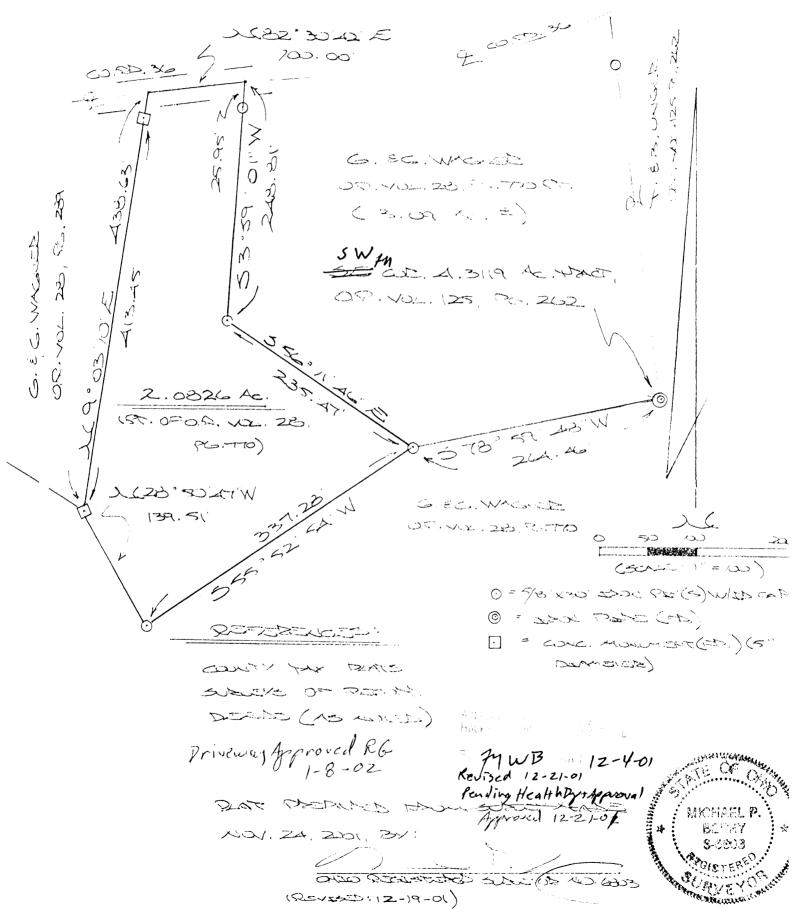
All iron pins described as being set are 5/8" X 30" with an attached plastic identification cap.

The above description is the result of an actual survey made by Michael P. Berry, Ohio Registered Surveyor No. 6803, on November 24, 2001.

VOIVE sed Michael P. Berry #6803

POPPY Sec 25 POTRY TWP, T-1221 R-19W, ACCENTE CO., OHIO

and the sector set to this set the diverse divers is the set



DESCRIPTION OF SURVEY FOR DUANE WAGNER

Being a part of the tract of land described in Vol. 28, Pg. 770, Hocking Co. Official Records, situated in the SW 1/4 of Sec. 25, Perry Twp., T-12N, R-19W, Hocking Co., Ohio, and being more particularly described as follows:

Co., Ohio, and being more particularly described as follows: Swappenet Beginning, for reference, at an iron pipe found on the SE corner of the 4.3119 Ac. tract described in O.R. Vol. 125, Pg. 626;

Thence S 78 degrees 59' 48" W a distance of 264.46 ft. to an iron pin set, said pin being the principal place of beginning for the tract herein described;

Thence with new lines the following two (2) courses:

1) S 55 degrees 52' 54" W a distance of 337.28 ft. to an iron pin set;

2) N 28 degrees 50' 47" W a distance of 139.51 ft. to a 5" diameter concrete monument found on the SE corner of the 2.67 Ac. tract described in O.R. Vol. 28, Pg. 289;

Thence, with the east line of said 2.67 Ac. tract, N 9 degrees 03' 10" E, passing a 5" diameter concrete monument at 413.45 ft., going a total distance of 438.63 ft. to a point in the center of Co. Rd. No. 36;

Thence, with the center of said county road, N 82 degrees 30' 42" E a distance of 100.00 ft. to a point;

Thence leaving Co. Rd. 36 and with new lines the following two (2) courses: 1) S 3 degrees 39' 01" W, passing an iron pin set at 25.95 ft., going a total

distance of 248.81 ft. to an iron pin set;

2) S 56 degrees 11' 46" E a distance of 235.47 ft. to the place of beginning, containing 2.0826 acres, more or less, and being subject to the right-of-way of Co. Rd. No. 36 and all valid easements.

Cited bearings are based on the bearing system of the 3.000 Ac. tract described in Vol. 199, Pg. 120.

All iron pins described as being set are 5/8" X 30" with an attached plastic identification cap.

The above description is the result of an actual survey made by Michael P. Berry, Ohio Registered Surveyor No. 6803, on November 24, 2001.

Approved - Mathematically Hocking County Engineer's Office

BY 24 WSB DATE 12-21-01 Revised ponding Health Dys Aparoval

Michael P. Berry

DOCUMENTS USED BEARINGS WAS TAKEN FROM A PREVIOUS SURVEY OF 143.53 ACRE PARCEL FOR VIOLA WAGNER SURROUNDING DEEDS Ac. truct checks TAX MAPS will need Desc. Approved FOR TEANsfocked. MONTIMENTATION FOUND EXISTING FENCE LINES TOPOGRAPHICAL MAPS Stone Null Cor. SE 1/4 Sec. 25 STATE OF OHIO SURVEY Scale 1=200 Approved - Mathematically Th SET Hocking County Engineer's office Phylis Linger Date 7-12-83 WITH ID CAP R Ac. ONLY 11.61 PLAT OF P.P. 11.61 Acres 11.61 Acres in the S.W.#S.E. Hoof Section 25, SET WITH ID CA? IP. SET T.12 N., R. 19 W., WITH 'e RE Viola Wagner Perry Township, LEGENDS 0 = IP'S SET WITH ID CAPE Hocking County ·= IP'S FOUND = SPIKES FOUND A = SPIKES SET Ohio

DESCRIPTION OF A 11.61 ACRE TRACT OF OF LAND SITUATED IN THE SOUTHWEST QUARTER AND THE SOUTHEAST QUARTER OF SECTION 25, TOWNSHIP 12, RANGE 19, PERRY TOWNSHIP, HOCKING COUNTY, OHIO AND BEING MORE ACCURATELY DESCRIBED AS FOLLOWS:

PAGE

BEGINNING AT A STONE IN THE MORTHWEST CORNER OF THE SOUTHEAST QUARTER OF SECTION 25, THENCE NORTH 82°55'39' EAST A DISTANCE OF 308.39 FEWT TO A SPIKE IN THE CENTERLINE OF COUNTY ROAD 36; THENCE WITH THE CENTERLINE OF SAID ROAD SOUTH 59°46'WEST A DISTANCE OF 100.00 FEET TO A SPIKE SET THE TRUEPLACE OF BEGINNING; THENCE SOUTH 46°44' HAST A DISTANCE OF 250.00 FEET TO AN IRON PIN SET WITH AN ID CAP; THENCE SOUTH 56°02'WEST A DISTANCE OF 916.95 FEETTO AN IRON PIN: SET WITH AN ID CAP; THENCE MORTH 69°39'WEST A DISTANCE OF 213.78 FEETTO AN IRON PIN: SET WITH AN ID CAP; THENCE MORTH 77°38' WEST A DISTANCE OF 565.05 FEET TO AN IRON PIN SET WITH AN ID CAP; THENCE MORTH 8°10'WEST A DISTANCE OF 400.00 TENT TO A. SPIKE SET IN THE CENTERLINE OF COUNTY: ROAD 36; THENCE WITH T

(1) MORTH 79-02' MAST A DISTANCE OF 199.67 FEBT TO A SPIKE SET: (2) NORTH 80-34! MAST A DISTANCE OF 76.86 FEBT TO A SPIKE SET, (3) NORTH 85-43' MAST A DISTANCE OF 65.44 FEBT TO A SPIKE SET, (4) SOUTH 89-44' HAST A DISTANCE OF 47.62 FEET TO A SPIKE SET,

(5) SOUTH 82-20' EAST A DISTANCE OF 55.60 FRET TO A SPIKE SET, (6) SOUTH 75-05' EAST A DISTANCE OF 60.00 FRET TO A SPIKE FOUND THENCE.

SOUTH 22-04' WEST A DISTANCE OF 232.65 FEBT TO AN IRON PIN FOUND; 11 1

THENCE SOUTH 42-14 BAST A DISTANCE OF 270.00 FEBT TO AN IRON PIN FOUND 30 CAPA; THENCE NORTH 44-46 EAST A DISTANCE OF 370.00 FEBT TO A SPIKE FOUND IN THE CENTERLINE OF COUNTY ROAD 36; THENCE WITH THE CENTERLINE OF SAID ROAD THE FOLLOWING (9) COURSES AND DISTANCES:

(1) SOUTH 77-33' HAST A DISTANCE OF 48.27 FEET TO A SPIKE SET,

(2) SOUTH 78-13 MAST A DISTANCE OF 35.84 FERT TO A SPIKE SET,

(3) SOUTH 89-14 HAST A DISTANCE OF 40.45 FEET TO A SPIKE SET,

(4) NORTH 82-02 EAST A DISTANCE OF 33.20 FEET TO A SPIKE SET,

(5) NORTH 73-46 EAST A DISTANCE OF 42.47 FEET TO A SPIKE SET,

(6) NORTH 64-02 HAST A DISTANCE OF 46.41 FRET TO A SPIKE SET,

(7) NORTH 57-00'EAST A DISTANCE OF 49.08 FEET TO A SPIKE SET, (8) NORTH 55-05'EAST A DISTANCE OF 176.56 FEET TO A SPIKESET;

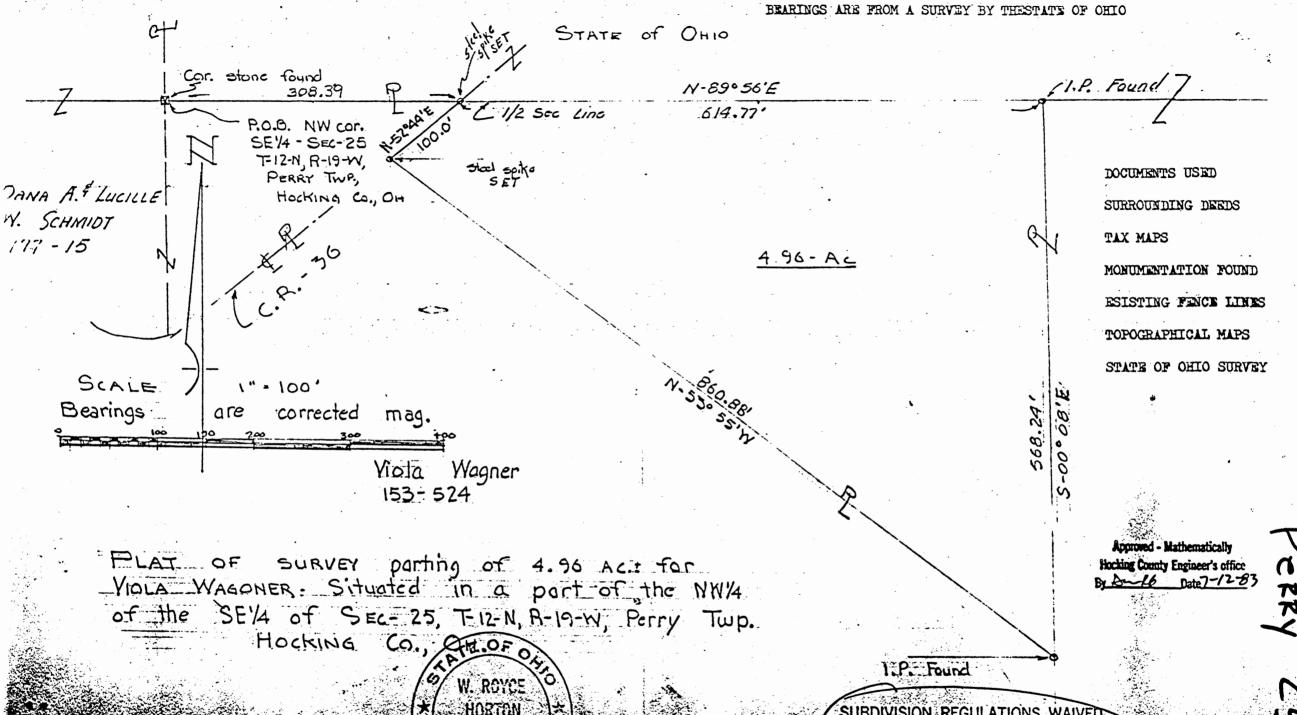
(MANORTH 58-41' HAST A DISTANCE OF 129.92 FEET TO A SPIKESSET THE TRUE PLACE OF BEGINNING AND CONTAINING 11.61 ACRES OF LAND SUBJECT TO ALL EASEMENTS AND RIGHT-OF-WAYS OF RECORD.

A SURVEY OF THE ABOVE WAS MADE IN NOVEMBER 1982 BY W.R.HORTON REGISTERED SURVEYOR 5465.

SAVE AND EXCEPT A 20.00 FOOT RIGHT-OF-WAY LOCATED ALONG THE MOST EASTERLY LINE OF THE ABOVE DESCRIBED 11.61 ACRE TRACT, SAID LINE BEARS SOUTH 46-44 KAST A DISTANCE OF 250.00 FEET.

BEARING WAS TAKEN FROM A PREVIOUS SURVEY OF 143.53 ACRES FOR VIOLA WAGNER. LAST PRIOR CONVEYANCE RECORDED IN DEND BOOK 153 PAGE 524 OF THE HOCKING COUNTY DEED RECORDS.

> Approved - Mathematically Hocking County Engineer's office By Refer Date 7-12-83



purveyed January 50:1982 76 Roy Roy 6/5/55 SII

SUBDIVISION REGULATIONS WAIVED PENDING HEALTH DEPT, APPROVAL DATE 7-12-83 DESCRIPTION OF A 4.96 ACRE PARCEL OF LAND SIQUATED IN THE HORDE-WEST QUARTER OF THE SOUTHEAST QUARTER OF SECTION 25, TOWNSHIP 12, RANGE 19, PERRY TOWNSHIP, HOCKING COUNTY, OHIO AND REING MORE ACCURATELY DESCRIBED AS FOLLOWS:

BEGINNING AT A STONE IN THE NORTHWEST CORNER OF THE SOUTHEAST QUARTER OF SECTION 25; THENCE WITH THE NORTH LINE OF SAID QUARTER SECTION LINE NORTH 59-56 EAST A DISTANCE OF 308.39 FRET TO A SPIKE SET IN THE CENTERLINE OF COUNTY ROAD 36, THE TRUE PLACE OF BEGINNING THENCE CONTINUING ALONG THE NORTH LINE OF THE SOUTHEAST QUARTER NORTH 89-56 EAST A DISTANCE OF 614.77 FEET TO A ONE INCH IRON PIN FOUND; THENCE SOUTH 0-06 EAST A DISTANCE OF 568.24 FEET TO ACNCH INCH IRON PIN FOUND; THENCE NORTH 53-55 WEST A DISTANCE OF 660.88 FEET TO A SPIKE SET IN THE CENTERLINE OF COUNTY ROAD 36; THENCE WITH THE CENTERLINE OF COUNTY ROAD 36; THENCE WITH THE CENTERLINE OF SAID ROAD NORTH 52-244 EAST A DISTANCE OF 100.00 FEET TO A SPIKE THE TRUE PLACE OF DEGINNING AND CONTAINING 4.96 ACRES OF LAND SUBJECT TO ALL EASEMENTS AND RIGHT-OF- WAYS OF RECORD.

A SURVEY OF THE ABOVE WAS MADE IN JAN. 1982 BY R.L. GRAVES S.I.T. UNDER THE SUPERVISION OF W.R. MORTON REGISTERED SURVEYOR 5465. LAST PRIOR CONVEYANCE RECORDED IN DEED BOOK 153 PAGE 524 OF THE HOCKING COUNTY DEED RECORDS. BEARINGS ARE TAKEN FROM A SURVEY BY THE STATE OF OHIO.

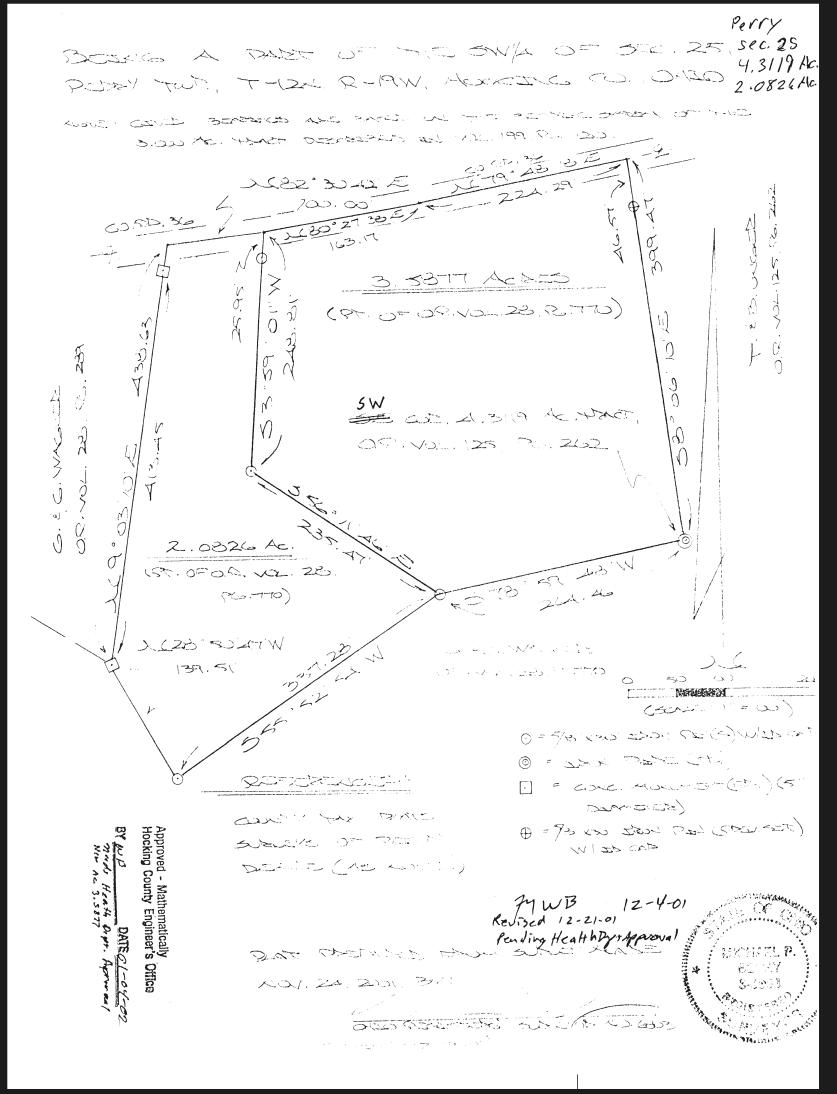
192.

SUBDIVISION REGULATIONS WAIVED PENDING HEALTH DEPT. APPROVAL BY DATE 7-12-83

13

APPROVED LOGAN-HOCKING COUNTY HEALTH DEPT.

Date 7-26-83



DESCRIPTION OF SURVEY FOR DUANE WAGNER

Being a part of the tract of land described in Vol. 28, Pg. 770, Hocking Co. Official Records, situated in the SW 1/4 of Sec. 25, Perry Twp., T-12N, R-19W, Hocking Co., Ohio, and being more particularly described as follows:

Beginning at an iron pipe found on the SE corner of the 4.3119 Ac. tract described in O.R. Vol. 125, Pg. 262;

Thence with new lines the following three (3) courses:

1) S 78 degrees 59' 48" W a distance of 264.46 ft. to an iron pin set;

2) N 56 degrees 11' 46" W a distance of 235.47 ft. to an iron pin set;

3) N 3 degrees 59' 01" E, passing an iron pin set at 222.86 ft., going a total distance of 248.81 ft. to a point in the center of Co. Rd. No. 36;

Thence with the center of said county road the following two (2) courses:

1) N 80 degrees 27' 38" E a distance of 163.17 ft. to a point;

2) N 79 degrees 48' 18" E a distance of 224.29 ft. to a point;

Thence leaving Co. Rd. No. 36 and with the west line of the previously cited 4.3119 Ac. tract, S 8 degrees 06' 10" E, passing an iron pin previously set at 46.57 ft., going a total distance of 399.47 ft. to the place of beginning, containing 3.5877 acres, more or less, and being subject to the right-of-way of Co. Rd. No. 36 and all valid easements.

Cited bearings are based on the bearing system of the 3.000 Ac. tract described in Vol. 199, Pg. 120.

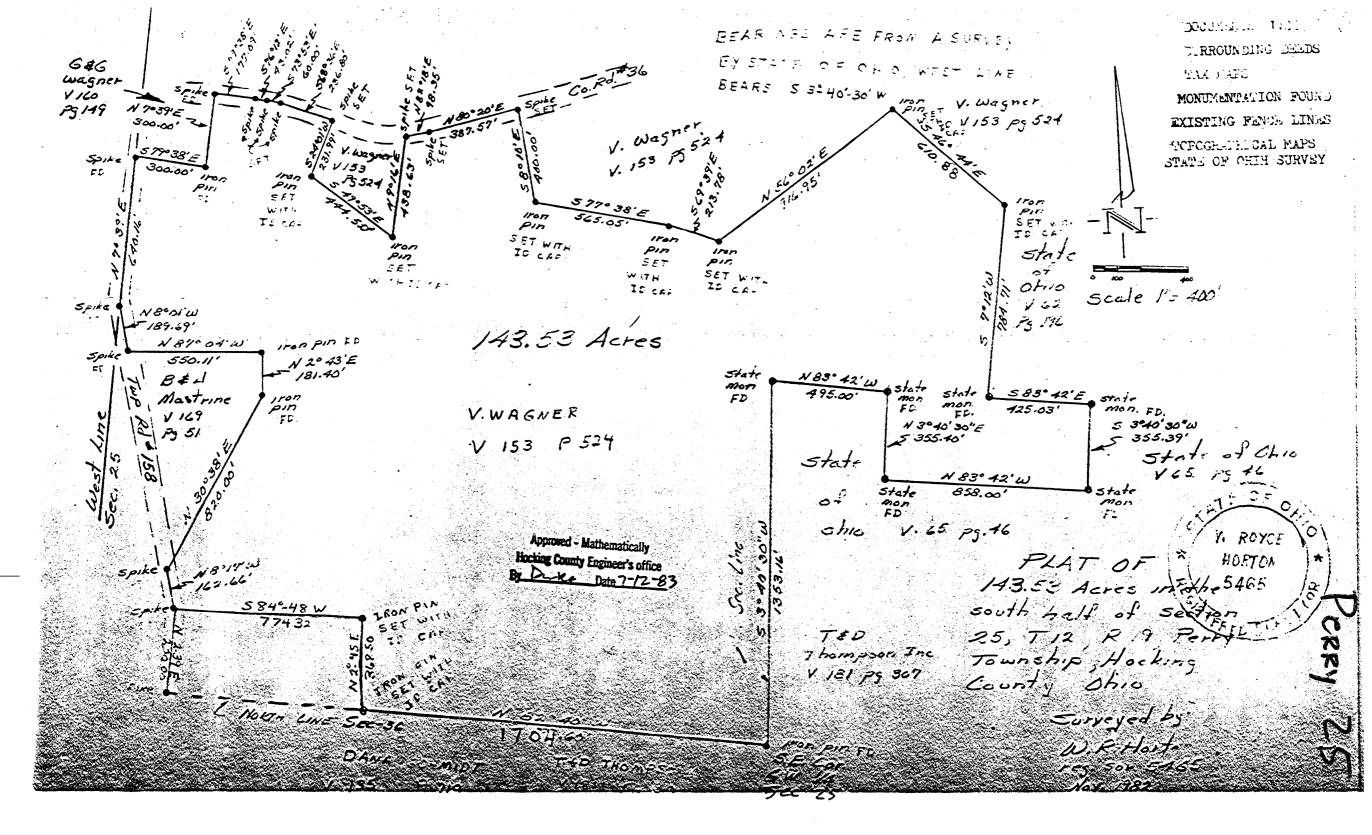
All iron pins described as being set or previously set are 5/8" X 30" with an attached plastic identification cap.

The above description is the result of an actual survey made by Michael P. Berry, Ohio Registered Surveyor No. 6803, on November 24, 2001.

Approved - Mathematically Hocking County Engineer's Office

D DATE 01-04-02 As 4.0 He dus Aparature (- A. 3.5817

Michael P. Berry



DESCRIPTION OF A 143.53 ACRE PARCEL OF LAND SITUATED IN THE SOUTH HALF OF SECTION 25, TOWNSHIP 12, RANGE 19, PERRY TOWNSHIP, HOCKING COUNTY, OHIO AND BEING MORE ACCURATELY DESCRIBED AS FOLLOWS:

BEGINNING AT AN IRON PIN FOUND IN THE SOUTHEAST CORNER OF THE SOUTHWEST QUARTER OF SECTION 25; THENCE NORTH 82-40' WEST A DISTANCE OF 1704.60 FEET TO AN IRON PIN SET WITH AN ID CAP: THENCE NORTH 2-45 MAST A DISTANCE OF 368.50 FRET TO AN IRON PIN SET WITH AN ID CAP; THENCE SOUTH 84-48 WEST A DISTANCE OF 774.32 FEET TO A SPIKE SET IN THE CENTER-LINE OF TOWNSHIP ROAD 158; THENCE WITH THE CENTERLINE OF SAID ROADNORTH 8-17 WEST & DISTANCE OF 162.66 FEET TO A SPIKE FOUND ; THENCE NORTH 30-38 HAST A DISTANCE OF 820,00 FRET TO AN IRON PIN FOUND; THENCE NORTH 2-43 EAST A DISTANCE OF 181.40 FLET TO AN IRON PIN FOUND; THENCE NORTH 87-04 WEST A DISTANCE OF 550.11 FEET TO A SPIKE FOUND IN THE CENTERLINE OF TOWNSHIP ROAD 158; THENCE WITH THE CENTERLINE OF SAID ROAD NORTH 8-01 WEST A DISTANCE OF 189.69 FEET TO A SPIKE SET OIN THE CENTERLINE OF TOWNSHIP ROAD 158, SAID POINT BEING ON THE WEST LINE OF SECTION 25; THENCE WITH THE WEST LINE OF SAID SECTION NORTH 7-39' RAST A DISTANCE OF 640.16 FEET TO A SPIKE FOUND IN THE CENTERLINE OF TOWNSHIP ROAD 158: THENCE SOUTH 79-38 EAST A DISTANCE OF 300.00FEET TO AN IRON PIN FOUND: THENCE NORTH 7-39 EAST A DISTANCE OF 300.00 FEET TO A SPIKE FOUND IN THE CENTERLINE OF COUNTY ROAD 36; THENCE WITH THE CENTERLINE OF SAID ROAD THE FOLLOWING (4) COURSES AND DISTANCES:

(1) SOUTH $79^{2}-38^{3}$ EAST A DISTANCE OF 177.09 FEET TO A SPIKE SET, (2) SOUTH $76^{2}12'$ EAST A DISTANCE OF 43.02 FRET TO A SPIKE SET, (3) SOUTH $73^{2}-53'$ EAST A DISTANCE OF 60.00 FRAT TO A SPIKE SET, (4) SOUTH $68^{2}-36'$ EAST A DISTANCE OF 236.80 FEET TO A SPIKE SET, THENCE

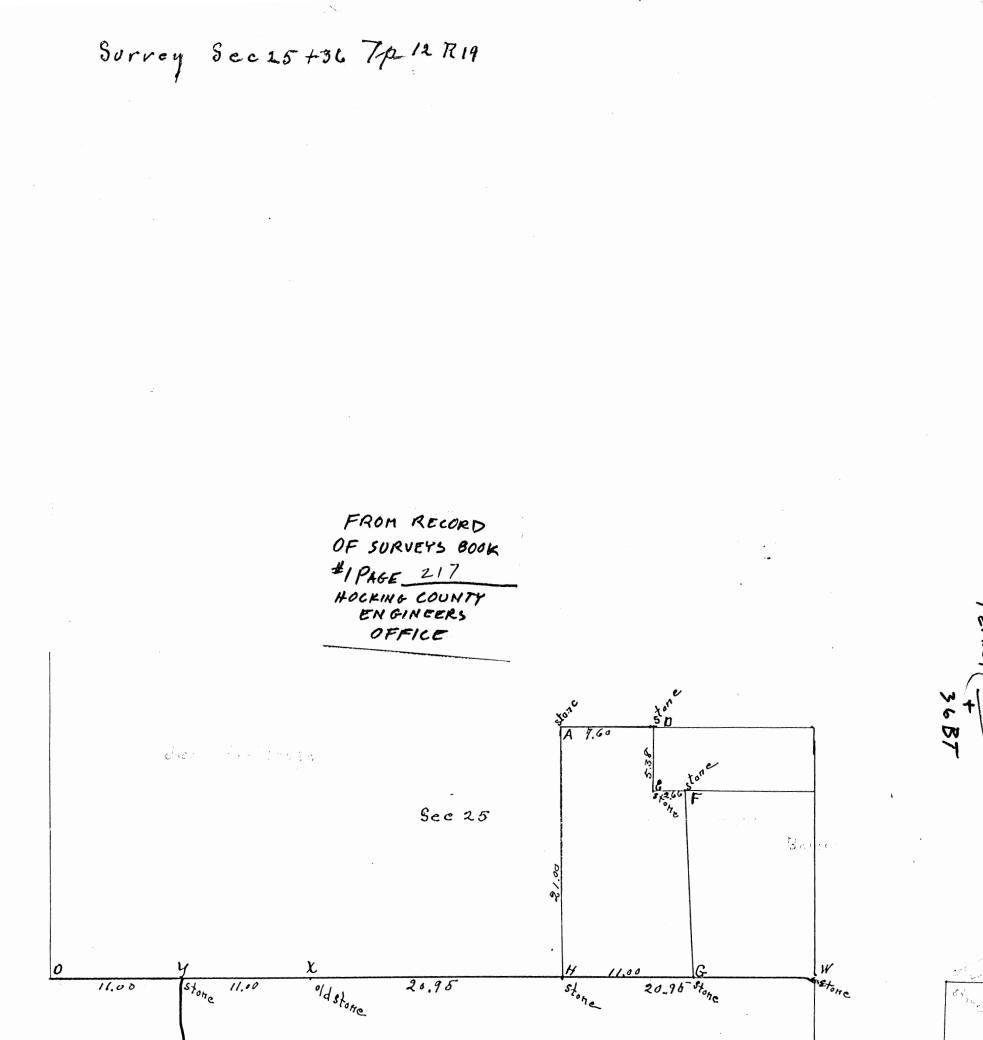
SOUTH 24-01 WEST A DISTANCE OF 231.99 FRET TO AN IRON PIN SET WITH AN ID CAP; THENCE SOUTH 49-53 EAST A DISTANCE OF 444.50 FEET TOAN IRON PIN SET WITH AN ID CAP; THENCE NORTH 9-16 BAST A DISTANCE OF 438.63 FEET TO A SPIKE SET IN THE CENTERLINE OF COUNTY ROAD 36; THENCE WITH THE CENTERLINE OF SAID ROADNORTH 82-18 BAST & DISTANCE OF 98.35 FEET TO A SPIKE SET IN THE CENTER-LINE OF COUNTY ROAD 36; THENCE NORTH 80-20 EAST A DISTANCE OF 387.57 FLET TO A SPIKE SMT IN THE CENTERLINE OF COUNTY ROAD 36; THENCE SOUTH 8-10 EAST A DISTANCE OF 400.00FENT TO AN IRON PIN SET WITH AN ID CAP; THENCE SOUTH 77-38 EAST A DISTANCE OF 565.06 FEET TO AN IRON PIN SMT WITH AN ID CAP: THENCE SOUTH 69-39 EAST ADISTANCE OF 213.78 FEBT TO AN IRON PIN SET WITH AN ID CAP: THENCE NORTH 56-02 EAST & DISTANCE OF 916.95 FEET TO AN IRON PIN SET WITH AN ID CAP; THENCE SOUTH 46-44 EAST A DISTANCE OF 610.88 FEET TO AN IRON PIN SET WITH AN ID CAP: THENCE SOUTH 7-12 WEST A DISTANCE OF 784.71 FEET TO A STATE MONUMENT FOUND ; THENCE SOUTH 83-42 EAST A DEITANCE OF 425.03 FEET TO A STATE MONUMENT FOUND; THENCE SOUTH 3-40-30"WEST A DISTANCE OF 355.39 FEFT TO A STATEMONUMENT FOUND; THENCE NORTH 83-42' WEST A DISTANCE OF 858.00 FENT TO A STATE MONUMENT FOUND; THENCE NORTH 3-40-30" BAST A DISTANCE OF 355.40 FEET TO A STATE MONUMENT FOUND; THENCE NORTH 83-42 WEST A DISTANCE OF 495.00 FERT TO A STATE MONUMENT FOUND; THENCE SOUTH 3-40-30 WEST A DISTANCE OF 1353.16 FEET TO AN IRON PIN FOUND THE TRUE PLACE OF BEGINNING AND CONTAINING 143.53 ACRES OF LAND SUBJECT TO ALL EASEMENTS AND RIGHT-OF-WAYS OF RECORD.

A SURVEY OF THE ABOVE WAS MADE IN NOVEMBER 1982 BY W.R. HORTON REGISTERED SURVEYOR 5465.

LAST PRIOR CONVEYANCE RECORDED IN DEED BOOK 153 PAGE 524 OF THE HOCKING COUNTY DEED RECORDS..

BEARINGS ARE TAKEN FROM A SURVEY BY THE STATE OF OHIO, WEST LINE BEARS SOUTH 3-40-30"WEST. Approved - Mathematically

Hocking County Engineer's office



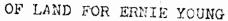
Survey made Sept 4 4 21 st 1908 ut request of Geo Anderson & Perry Tr Trustees. Found stake at W placed by das Davis when Co Surveyor. Ran west to X. Placed H at halt way between X and W Ran wost to O. Placed y at halt way between X. 40 Ran HA Ran AD Ran TE Found stump of old witness at & Run & F. Placed stones at A.D. E.F. G.H.Y & W. & old witness W.O. Stump 30" N.656. 54 Red elm 10" N.144" & 51 A wa 20" \$81M. 342 kks. """ 8" \$.80 & 37 D Pin oak 12'S 45" 6.32" Pin ouk & 2.8ks. W. M.O. \$89° W. 25 Crab apple 5.40° M 28 Y. Beech A 70° E. 16 ft. """ Stor W 25 ft.

Sec 36

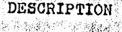
Geo. Anderson

James Bebout Suya rocking 6.

DESCRIPTION OF A TRACT OF LAND FOR ERNIE YOUNG PERRY 25 DESCRIPTION OF A TRACT OF LAND FOR ERNIE YOUNG 3-80 AL. 1.P. EAST 546.7' This may be HOCKING CO. SEC.25 fille in your TWP.12 PERRY anks hicorde. Th RANGE 19 for all the file HOCKING CO your gove me in finding the place. C. Hitchinam SEC. 25 TWP.12 - PERRY RANGE 19 ACRES 3ª ACRES ER HUTCHINSON P. F. 262 CRVEYS DESCRIPTION Situated in the County of Hocking, State 5CALE - 1'= 100' of Ohio and Township of Perry and further described as follows: Beginning at an iron pipe in the ctr. of Twp Rd.#158,357.0 ft.North of and 304.4 ft. East of the S.W. Corner of Sec. 25, Twp.12, Range 19; thence N2-44 M along ctr of road, 394.5 ft. to an iron pipe; 304.4 S.W.COR. SEC.25 thence continuing along ctr. of road, N16-0 W, 298.0 ft. to an iron piperthence SECT. LINE S78-0'E, 157.7' to an iron pipe; thence FROM RECORD N55-11'E, 254.2ft. to an iron pipe; thence OF SURVEYS BOOK S60-30'E,140.8 ft. to an iron pipe; thence S27-45'W, 820.0 ft. to the point #1PAGE____ZIG 304.4 of beginning, containing 3.8 Acres more HOCKING COUNTY or less, subject to all legal highways. ENGINEERS Surveyed & Platted by E.R.Hutchingon SW.COR. OFFICE SECT. 25 P.E.#262 SECTION LINE June 27,1964







Situate in the County of Hocking Twp. of Perry, State of Ohio and being Supartrof the S.W. . of Section: 25, Twp. 12, Range 19 & being further deserf follows:

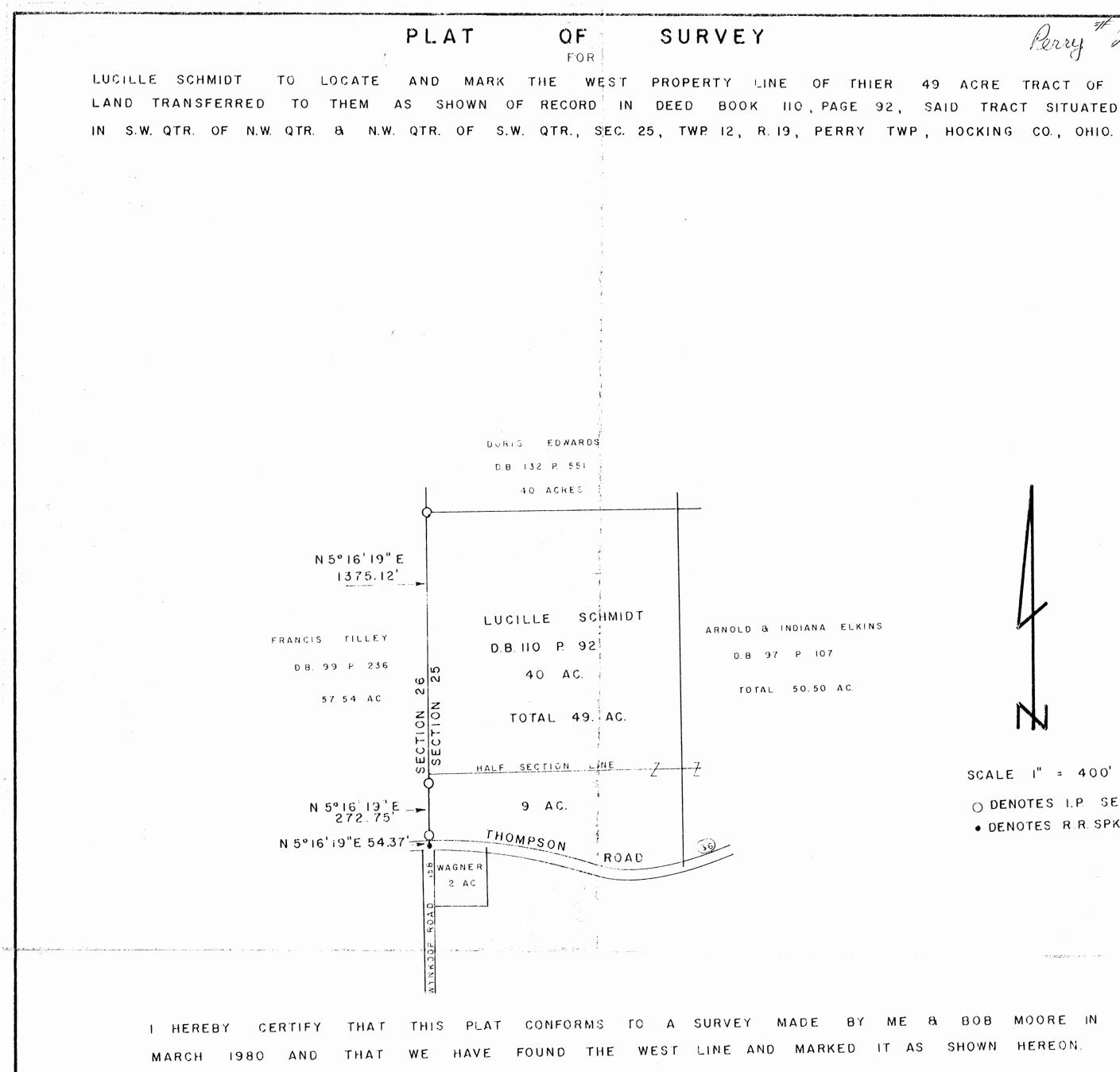
HE ICANS?

Beginning at en iron pipe in the otr. of Twp. Rd.#158,357.0 ft.North of & 304.4 ft. East of the S.W.Corner of Sec.25 : thence N 2244'W, along ctr. of road, 394.5 ft. to an iron pipe ; thence continuing along ctr. of road N 16-0'W, 534.7 ft. to an iron pipe, passing an iron pipe at 298.0 ft. : thence East 546.7 ft. to a point; thence South, 181.4 ft. to an iron pipe; thence S 27-45 W, 820.0 ft. to the point of beginning, containing 6.0 Acres more of less, subject to all legal highways.

Surveyed & platted by E.R.Hutchinson P.E.#262

June 27,1964

Received July 141564 aut kaling tot



DATED MARCH 6, 1980.

Perry 25



SCALE I'' = 400'

O DENOTES I.P. SET • DENOTES R.R. SPK. FOUND

್ಷಾಜ್ಯೇಶಾರ್ಯ ಗರ್ಶ

ΒΥ____ HENRY N. JONES, JR REG SURVEYOR NO. 4027

BEING A PART OF THE NWY OF THE SEY AND A PART OF THE NEW OF THE SWILL OF SEC. 25, PERRY TWP, T-12N, R-19W, HOCKING CO., OHIO NOTE: CITED BEARINGS WERE ARBITRARILY ASSESSMED AND ARE FOR THE DETERMISUATED OF ANGLES ONLY. REFERENCES: 1 2 2 1 COUNTY TAX PLATS SURVEYS OF RECORD DEEDS (AS NOTED) N BZ ALA W 308.39 - NON COR. OF THE 5-2159'54'53'E SE'L OF SEC. 25. J-121, R-AW 100.00 10 D. WACLER . D. SCHMIDT 15.32 VOL. ITT. AL.15 VOL. 188, PG. 865 N61'46'00'E (JEON POPE(F) CEARS 94.71 7 NID 00'38'E 3.17' 3.000 ACRES N182'05'20'E FROM COR.) (PT. OF VOL. 188, PG.908) 92.63 E 00 AD 0 N 33 SCALE:) "=100" 0 = 1/2 " IRON PIN(S) W/ID CAP G. WAGNER C. L. Charles (= JEON PIPE (=) VOL. 188, 96.859 - STONE MONUMENT (F) J. UNGER YOL. 188, RS. 908 -5 He 10 33 W I WEREAN DECLARE THAT THIS PLAT IS A TRUE AND ACCURATE REPRESENTATION OF THE ASENISSIS SAOWN ALGREDN AS DETREMIENED BY AN ACTUAL SURVEY MADE UNDER MY DEDECT SUPERVESSED ON THE 22" DAY OF APRIL, 1986. Approved - Mathematically mik Hocking County Engineer's office ONTO REGISTERED SURVEYOR AUG 6803 By An Date 4-15-86 SUBDIVISION REGULATIONS WAIVED PENDING HEALTH DEPT. APPROVAL BY D DATE 4-2586

DESCRIPTION OF SURVEY FOR MARK UNGER

Being a part of an 11.61 acre tract last transferred in Vol. 188, Pg. 908, Hocking Co. Deed Records, situated in part of the NW_{4}^{L} of the SE_{4}^{L} and part of the NE_{4}^{L} of the SW_{4}^{L} of Sec. 25, Perry Twp., T-12N, R-19W, Hocking Co., Ohio, and being more particularly described as follows:

Beginning at a point in the center of Co. Rd. No. 36, said point being the NW corner of a 4.96 acre tract described in Vol. 188, Pg. 865, and being referenced by a stone monument found on the NW corner of the SE¹/₄ of said Sec. 25 which bears N 59^o 54' 53" E a distance of 100.00 ft. and N 82^o 46' 46" W a distance of 308.39 ft.;

Thence, leaving said Co. Rd. No. 36 and with the westerly boundary of said 4.96 acre tract, S 46° 35' $07'' \mathcal{E}$, passing an iron pin set at 15.32 ft, going a total distance of 250.00 ft. to a point from which an iron pipe found bears N 10° 00'' 38'' E a distance of 3.17 ft.;

Thence, with the southerly boundary of said 11.61 acre parent tract, S 56° 10' 33" W a distance of 546.04 ft. to an iron pin set;

Thence, leaving said southerly boundary, N 34^o 32' 17" W, passing an iron pin set at 276.73ft., going a total distance of 296.62 ft. to a point in the center of Co. Rd. No.36;

Thence, with said Co. Rd. the following three (3) courses:

1) N 82⁰ 05' 20" E a distance of 92.63 ft. to a point;

2) N 61⁰ 46' 00" E a distance of 94.71 ft. to a point;

3) N 56^o 43' 49" E a distance of 316.96 ft. to the place of beginning, containing 3.000 acres, more or less, and being subject to the right-of-way of Co. Rd. No. 36 and all valid easements.

Cited bearings were arbitrarily assigned and are for the determination of angles only.

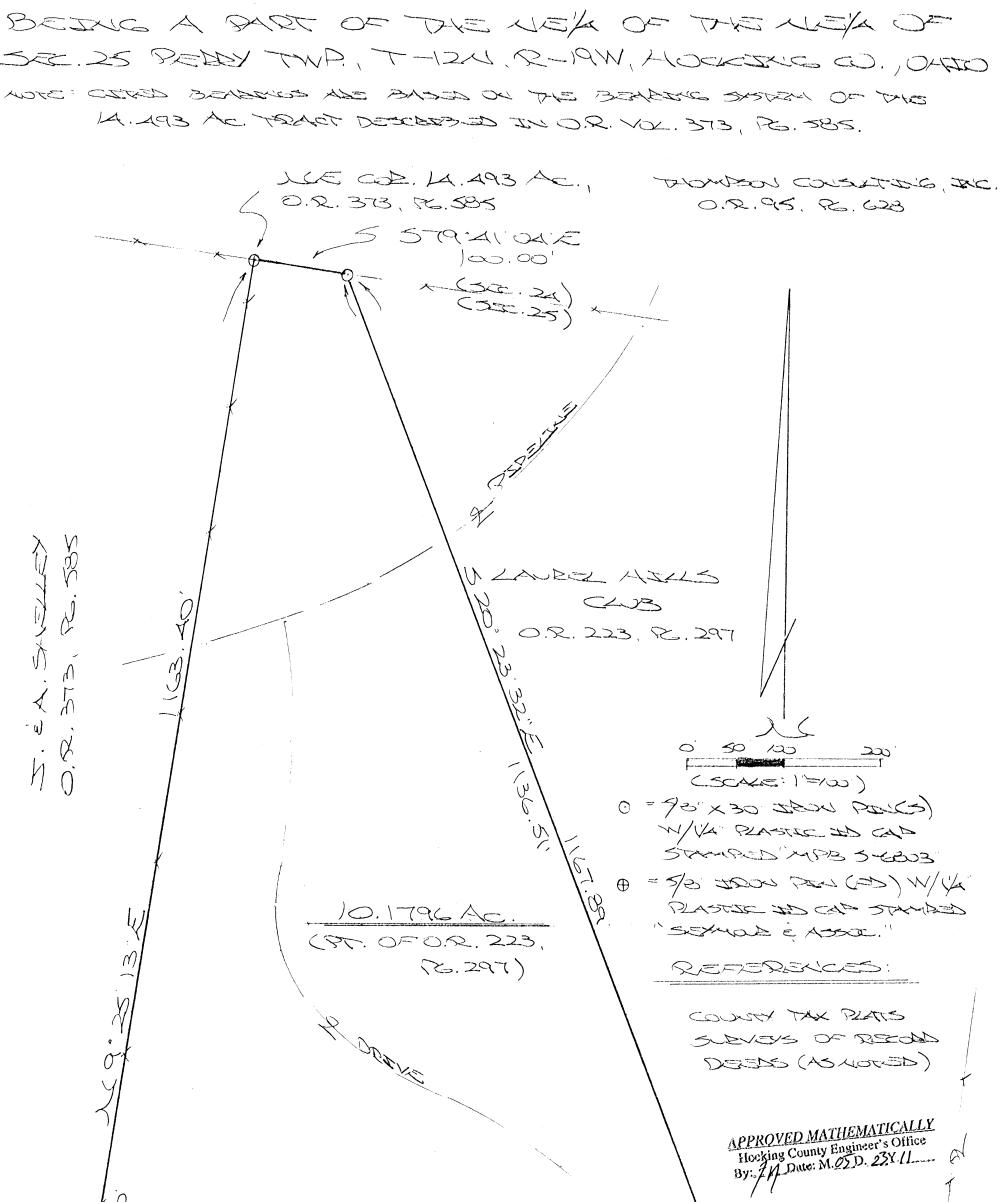
All iron pins described as being set are $1/2" \times 30"$ with an attached plastic identification cap.

The above description is the result of an actual survey made by Michael P. Berry, Ohio Registered Surveyor No. 6803, on April 22, 1986.

Michael P. Berry

Approved - Mathematically Hocking County Engineer's offic By D_____ Date 4-2566

SUBDIVISION RECULATIONS WAIVED PENDING HEALTH DEPT. APPROVAL BY DATE 9-1586



586°15'54 W 19.06 J. 52D. CI LONDON DD 528.70 88001 54 W D. C.B. WAGUER 583°57'26'W O.R. AAI, R. 34 A9.18' P. RODGERS PLAT PREPARED FROM SURVEY Var. 159, 52.319 = KAX/1, 2011, BY: (-5-23-11 EVEXE X10,6802 CELESTEDED OTIN

DESCRIPTION OF SURVEY FOR MR. MAX YOUNG

Being a part of a tract of land described in Vol. 223, Pg. 297, Hocking Co. Official Records, situated in the NE ¼ of the NE ¼ of Sec. 25 Perry Twp., T-12N, R-19W, Hocking Co., Ohio, and being more particularly described as follows:

Beginning at an iron pin found on the NE corner of the 14.493 Ac. tract described in O.R. Vol. 373, Pg. 585;

Thence, with the north line of Sec. 25, S 79 degrees 41' 04" E a distance of 100.00 ft. to an iron pin set;

Thence, with a new line, S 20 degrees 23' 32" E, passing an iron pin set at 1136.51 ft., going a total distance of 1167.89 ft. to a point in the center of Co. Rd. 36 (Thompson Rd.);

Thence with the centerline of said county road the following three (3) courses:

1) S 86 degrees 15' 54" W a distance of 19.06 ft. to a point;

2) S 88 degrees 01' 54" W a distance of 528.70 ft. to a point;

3) S 83 degrees 57' 26" W a distance of 149.18 ft. to a point;

Thence, leaving Co. Rd. 36 and with the east line of the previously cited 14.493 Ac. tract, N 9 degrees 25' 13" E, passing an iron pin set at 40.00 ft., going a total distance of 1163.40 ft. to the place of beginning, containing 10.1796 acres, more or less, and being subject to the right-of-way of Co. Rd. 36 and all valid easements.

Cited bearings are based on the bearing system of the 14.493 Ac. tract described in O.R. Vol. 373, Pg. 585.

All iron pins described as being set are 5/8" X 30" with a 1 ¹/₄" plastic I.D. cap stamped "M.P.B. S-6803".

All iron pins described as being found are 5/8" with a 1 ¹/₄" plastic I.D. cap stamped "Seymour & Assoc."

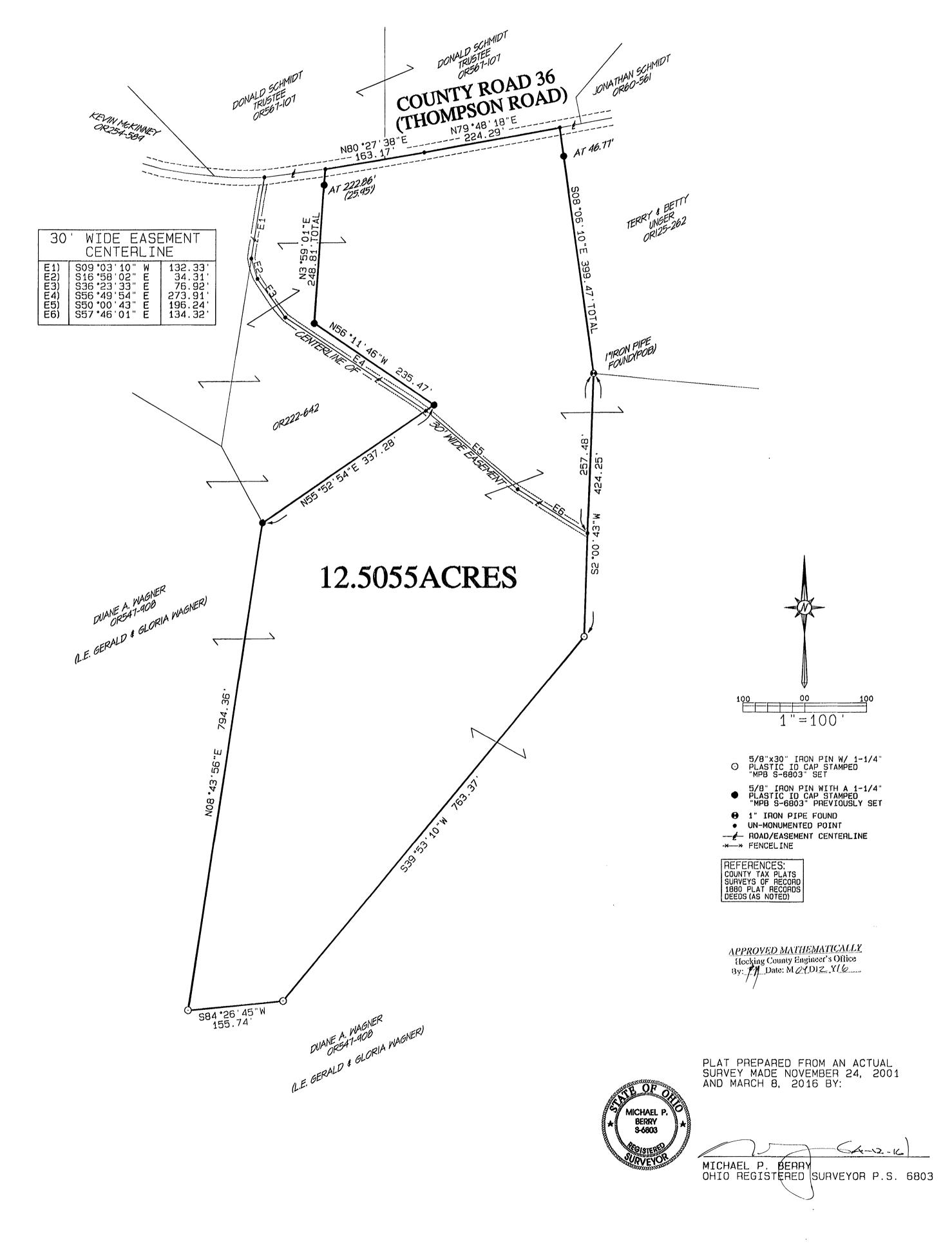
The above description is the result of an actual survey made by Michael P. Berry, Ohio Registered Surveyor No. 6803, on May 11, 2011.

APPROVED MATHEMATICALLY Hocking County Engineer's Office By: // Date: M. USD. 23Y. //

Michael P. Berry #6803 5-23-11

BEING A PART OF A TRACT OF LAND DESCRIBED IN OR547–908, HOCKING COUNTY OFFICIAL RECORDS SITUATED IN THE SOUTHWEST QUARTER OF SECTION 25, PERRY TOWNSHIP, T–12N, R–19W, HOCKING COUNTY, OHIO

CITED BEARINGS ARE BASED ON THE BEARING SYSTEM OF THE 2.0826 ACRES TRACT DESCRIBED IN OR222-642



DESCRIPTION OF SURVEY FOR MR. & MRS DUANE WAGNER

Being a part of a tract of land described in OR547-908, Hocking County Official Records, situated in the southwest quarter of Section 25, Perry Township, T-12N, R-19W, Hocking County, Ohio, and being more particularly described as follows:

Beginning at a 1 inch iron pipe found on the southwest corner of the 4.3119 acres tract described in OR125-262;

Thence with new lines, the following four(4) courses:

- 1) South 02°00'43" West, a distance of 424.25 feet to an iron pin set;
- 2) South 39°53'10" West, a distance of 763.37 feet to an iron pin set;
- 3) South 84°26'45" West, a distance of 155.74 feet to an iron pin set;
- 4) North 08°43'56" East, a distance of 794.36 feet to an iron pin previously set on the southernmost corner of the 2.0826 acres tract described in OR222-642;

Thence with the easterly boundary of said 2.0826 acres tract, the following three(3) courses:

- 1) North 55°52'54" East, a distance of 337.28 feet to an iron pin previously set;
- 2) North 56°11'46" West, a distance of 235.47 feet to an iron pin previously set;
- 3) North 03°59'01" East, passing an iron pin previously set at 222.86 feet, going a total distance of 248.81 feet to a point in the center of County Road 36(Thompson Road);

Thence with the centerline of County Road 36, the following two(2) courses:

- 1) North 80°27'38" East, a distance of 163.17 feet to a point;
- 2) North 79°48'18" East, a distance of 224.29 feet to a point on the northwest corner of the previously cited 4.3119 acres tract;

Thence with the west line of said tract, South 08°06'10" East, passing an iron pin previously set at 46.77 feet, going a total distance of 399.47 feet to the point of beginning, containing 12.5055 acres, more or less, and being subject to the right-of-way of County Road 36 and all valid easements.

Cited bearings are based on the bearing system of the 2.0826 acres tract described in OR222-642.

All iron pins described as being set or previously set are 5/8 inch by 30 inches with a 1-1/4 inch plastic ID cap stamped "MPB S-6803".

The above description is the result of an actual survey made by Michael P. Berry, Ohio Registered Surveyor P.S. 6803, on November 24, 2001 and March 8, 2016.

OF CHAEL P BERRY -6803 GISTERED SUBAEAOB 2. 1/2 Michael P. Berry Ohio Registered Surveyor P.S. 6803

APPROVED MATHEMATICALLY Hocking County Engineer's Office By: A Date: M. Q. 4D. 12-, Y. 16

DESCRIPTION THIRTY(30) FEET WIDE EASEMENT

Being a thirty(30) feet wide easement for the purpose of ingress and egress across part of tracts described in OR547-908 and OR222-642, situated in the southwest quarter of Section 25, Perry Township, T-12N, R-19W, Hocking County, Ohio. The centerline of said easement is described as follows:

Beginning at a point in the center of County Road 36(Thompson Road), said point being the northwest corner of the 2.0826 acres tract described in OR222-642;

Thence with said easement centerline and along the west line of said 2.0826 acres tract, South 09°03'10" West, a distance of 132.33 feet to point in an existing roadway;

Thence continuing with said easement centerline and along the approximate centerline of said roadway the following five(5) courses:

- 1) South 16°58'02" East, a distance of 34.31 feet to point;
- South 36°23'33" East, a distance of 76.92 feet to point;
 South 56°49'54" East, a distance of 273.91 feet to point
- on the southeasterly boundary of said 2.0826 acres tract;
- 4) South 50°00'43" East, a distance of 196.24 feet to point;
- 5) South 57°46'01" East, a distance of 134.32 feet the point of termination, on the east line of the previously described 12.5055 acres tract and bearing South 02°00'43" West, a distance of 257.48 feet from a 1 inch iron pipe found at the southwest corner of the 4.3119 acres tract described in OR125-262.

Cited bearings are based on the bearing system of the 2.0826 acres tract described in OR222-642.

The above description is the result of an actual survey made by Michael P. Berry, Ohio Registered Surveyor P.S. 6803, on March 8, 2016.

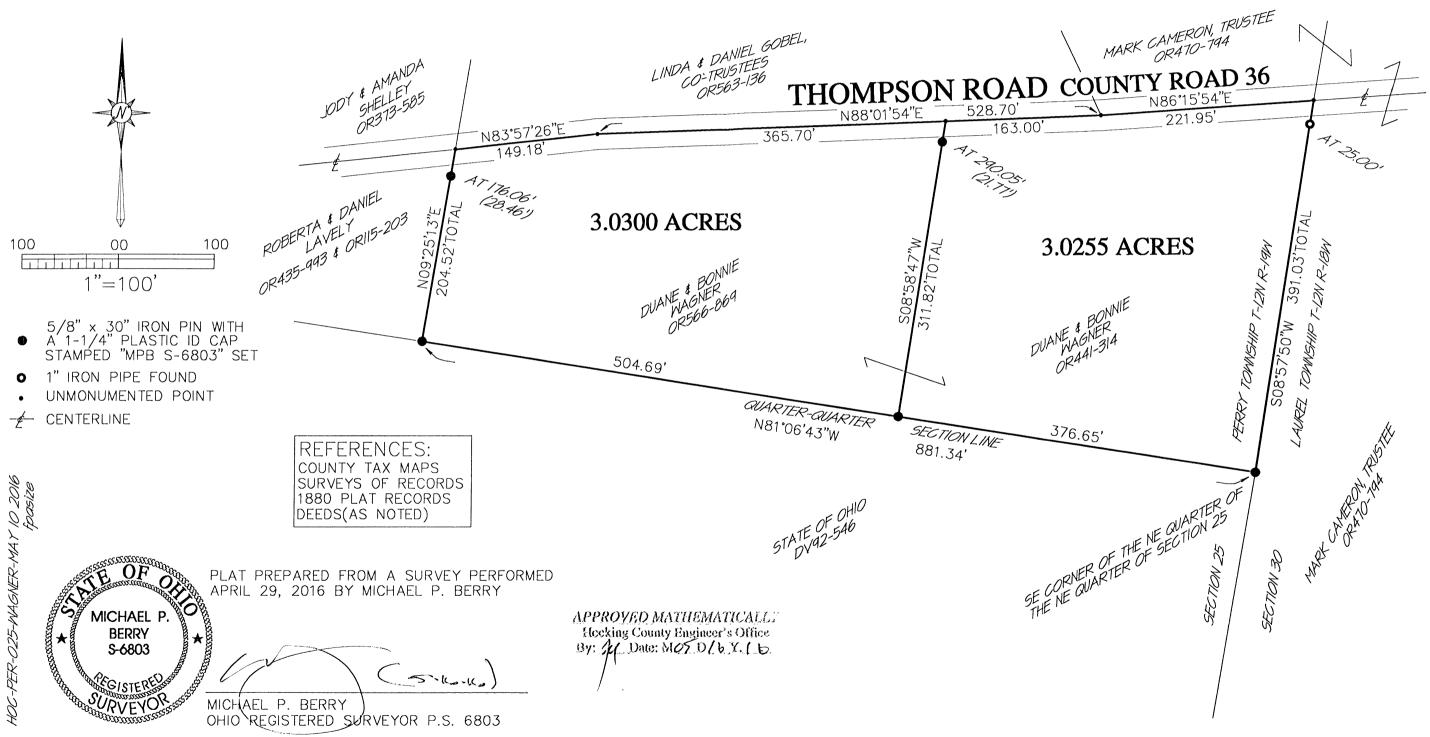


4-12.16 Michael P Berry

Ohio Registered Surveyor P.S. 6803

APPROVED MATHEMATICALLY Hocking County Engineer's Office By:_____ Date: M.O4D. [CX./L

BEING THE TRACTS OF LAND DESCRIBED IN OR566-869 & OR441-314 OF HOCKING COUNTY OFFICIAL RECORDS SITUATED IN THE NORTHEAST QUARTER OF THE NORTHEAST QUARTER OF SECTION 25, PERRY TOWNSHIP, T–12N, R–19W, HOCKING COUNTY, OHIO CITED BEARINGS ARE BASED ON THE BEARING SYSTEM OF THE 14.493 ACRES TRACT DESCRIBED IN OR373-585



DESCRIPTION OF 3.0300 ACRES TRACT

Being a tract of land described in OR566-869, Hocking County Official Records, situated in the northeast quarter of the northeast quarter of Section 25, Perry Township, T-12N, R-19W, Hocking County, Ohio and being more particularly described as follows:

Beginning at an iron pin set on the south line of said northeast quarter of the northeast quarter, from which an iron pin set on the southeast corner of said quarter-quarter section bears South 81° 06' 43" East, a distance of 376.65 feet;

Thence with the south line of said quarter-quarter section, North 81°06'43" West, a distance of 504.69 feet to an iron pin set;

Thence with the east line of the 1.00 acre tract described in OR435-993, North 09° 25' 13" East, passing an iron pin set at 176.06 feet, going a total distance of 204.52 feet to a point in the center of County Road 36(Thompson Road);

Thence with the centerline of said county road, the following two(2) courses:

- 1) North 83° 57' 26" East, a distance of 149.18 feet to a point;
- 2) North 88° 01' 54" East, a distance of 365.70 feet to a point;

Thence leaving County Road 36, and with the west line of the tract described in OR441-314, South 08° 58' 47" West, passing an iron pin set at 21.77 feet, going a total distance of 311.82 feet to the place of beginning, containing 3.0300 acres, more or less and being subject to the right-of-way of County Road 36 and all valid easements.

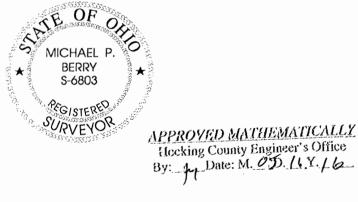
Cited bearings are based on the bearing system of the 14.493 acres tract described in OR373-585.

All iron pins described as being set are 5/8 inch by 30 inches with a 1-1/4 inch plastic ID cap stamped "MPB S-6803".

The above description is the result of an actual survey made by Michael P. Berry, Ohio Registered Surveyor P.S. 6803, on April 29, 2016.



Ohio Registered Surveyor P.S. 6803 file:HOC-PER-025-WAGNER 051016



DESCRIPTION OF 3.0255 ACRES TRACT

Being a tract of land described in OR441-314, Hocking County Official Records, situated in the northeast quarter of the northeast quarter of Section 25, Perry Township, T-12N, R-19W, Hocking County, Ohio and being more particularly described as follows:

Beginning at an iron pin set on the southeast corner of the northeast quarter of the northeast quarter of Section 25;

Thence with the south line of said quarter-quarter section, North 81°06'43" West, a distance of 376.65 feet to an iron pin set;

Thence with the east line of the tract described in OR566-869, North 08° 58' 47" East, passing an iron pin set at 290.05 feet, going a total distance of 311.82 feet to a point in the center of County Road 36(Thompson Road);

Thence with the centerline of said county road, the following two(2) courses:

- 1) North 88° 01' 54" East, a distance of 163.00 feet to a point;
- 2) North 86° 15' 54" East, a distance of 221.95 feet to a point on the east line of Perry Township and of said northeast guarter of the northeast guarter of Section 25;

Thence leaving County Road 36, with the east line of Section 25 and the east line of Perry Township, South 08° 57' 50" West, passing a 1 inch iron pipe found at 25.00 feet, going a total distance of 391.03 feet to the place of beginning, containing 3.0255 acres, more or less and being subject to the right-of-way of County Road 36 and all valid easements.

Cited bearings are based on the bearing system of the 14.493 acres tract described in OR373-585.

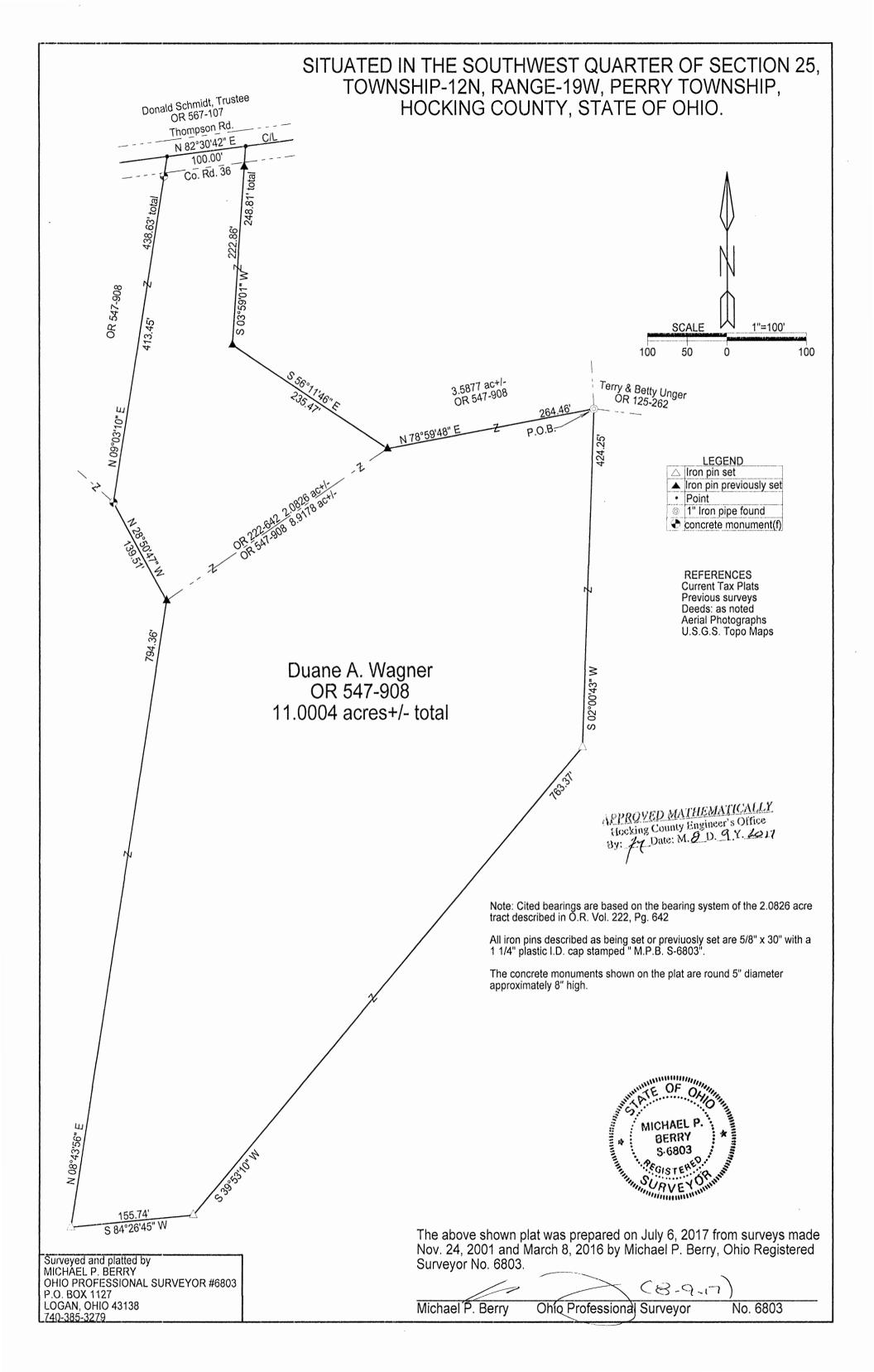
All iron pins described as being set are 5/8 inch by 30 inches with a 1-1/4 inch plastic ID cap stamped "MPB S-6803".

The above description is the result of an actual survey made by Michael P. Berry, Ohio Registered Surveyor P.S. 6803, on April 29, 2016.

5-16-16 Michael P/ Berry

Ohio Registered Surveyor P.S. 6803 file:HOC-PER-025-WAGNER 051016





DESCRIPTION OF SURVEY FOR MR. DUANE WAGNER

Being all of the 2.0826 Ac. tract described in O.R. Vol. 222, Pg. 642, and part of a tract of land described in O.R. Vol. 547, Pg. 908, situated in the SW ¼ of Sec. 25, Perry Twp., T-12N, R-19W, Hocking County,Ohio, and being more particularly described as follows:

Beginning at a 1" iron pipe found on the SW corner of the 4.3119 Ac. tract described in O.R. Vol. 125, pg. 262;

Thence with new lines the following four (4) courses:

- 1) S 2 degrees 00' 43" W a distance of 424.25 ft. to an iron pin set;
- 2) S 39 degrees 53' 10" W a distance of 763.37 ft. to an iron pin set;
- 3) S 84 degrees 26' 45" W a distance of 155.74 ft. to an iron pin set;
- 4) N 8 degrees 43' 56" E a distance of 794.36 ft. to an iron pin previously set on the southern-most corner of said 2.0826 Ac. tract;

Thence with the westerly boundary of said tract the following two (2) courses:

- 1) N 28 degrees 50' 47" W a distance of 139.51 ft. to a concrete monument found;
- N 9 degrees 03' 10" E, passing a concrete monument found at 413.45 ft., going a total distance of 438.63 ft. to a point in the center of Co. Rd. No. 36 (Thompson Rd.);

Thence with the centerline of said Co. road, N 82 degrees 30' 42" E a distance of 100.00 ft. to a point;

Thence leaving said Co. Rd. No. 36 and with the easterly boundary of the previously cited 2.0826 Ac. tract the following two (2) courses:

- 1) S 3 degrees 59' 01" W, passing an iron pin previously set at 25.95 ft., going a total distance of 248.81 ft. to an iron pin previously set;
- 2) S 56 degrees 11' 46" E a distance of 235.47 ft. to an iron pin previously set;

Thence, with the south line of a previously surveyed 3.5877 Ac. tract, N 78 degrees 59' 48" E a distance of 264.46 ft. to the place of beginning, containing 11.0004 acres, more or less, and being subject to the right-of-way of Co. Rd. No. 36 and all valid easements.

Cited bearings are based on the bearing system of the 2.0826 Ac. tract described in O.R. Vol. 222, Pg. 642.

All iron pins described as being set or previously set are 5/8" X 30" with a 1 ¹/₄" plastic I.D. cap stamped "M.P.B. S-6803".

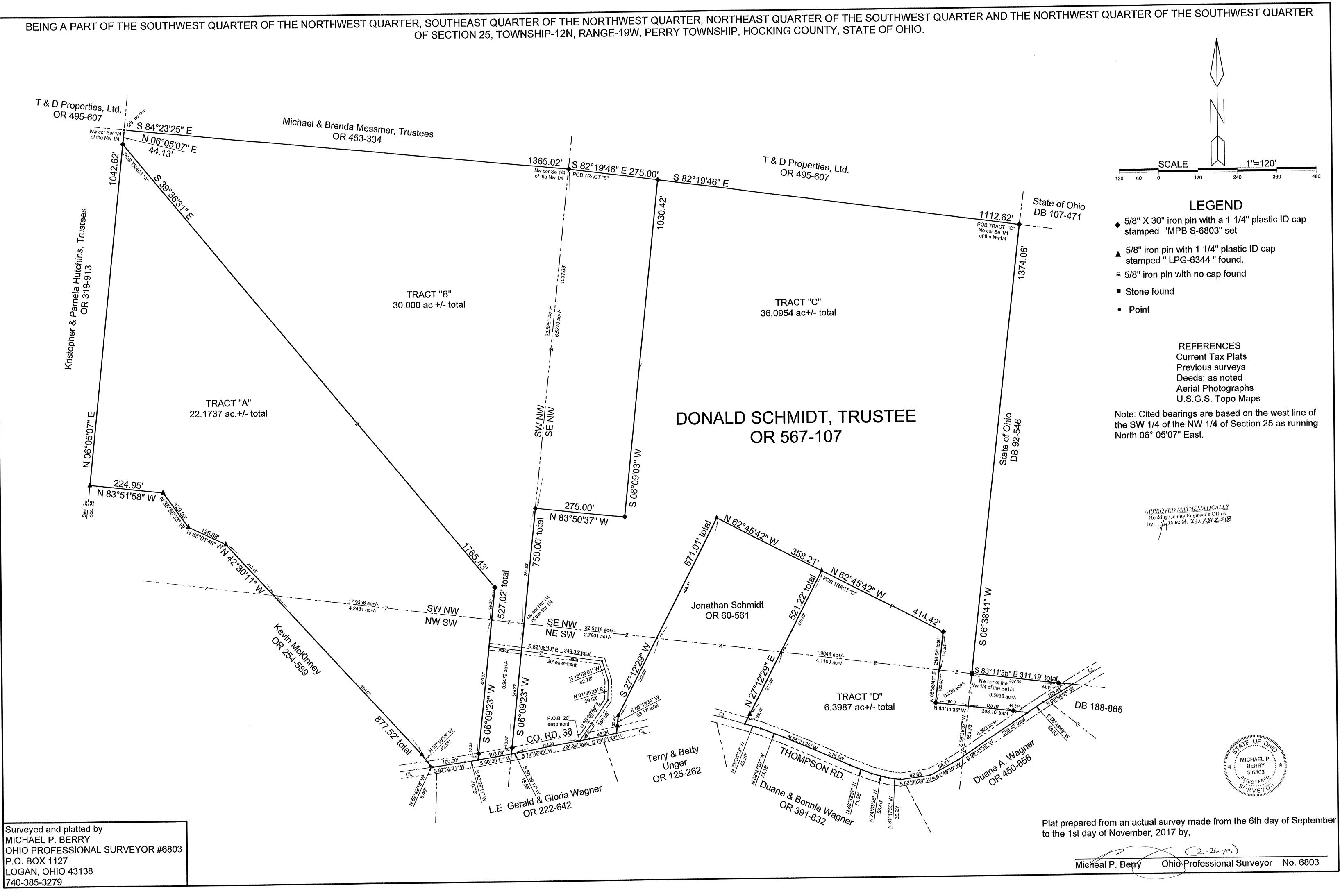
The concrete monuments described herein are round 5" diameter approximately 8" high.

The above description was prepared on July 6, 2017 from surveys made Nov. 24, 2001 and March 8, 2016, by Michael P. Berry, Ohio Registered Surveyor No. 6803.

Hecking County Engineer's Office By: FM Date: M. 8 D.2 Y. 2017 CW OF MICHAEL BERRY \$-6803 URVE "minimum

APPROVED MATHEMATICALLY

(3-21-12 #6803 Michael P. Berry



TRACT "A":

Being a part of Tracts 1 & 2 of Vol. 567, Pg. 107, Hocking County Official Records, situated in the SW ¼ of the NW ¼ and the NW ¼ of the SW ¼ of Sec. 25, Perry Twp., T-12N, R-19W, Hocking County, Ohio, and being more particularly described as follows:

Beginning at an iron pin set on the west line of the SW $\frac{1}{4}$ of the NW $\frac{1}{4}$ and being west line of Sec. 25 from which a $\frac{5}{8}$ iron pin found with no cap on the NW corner of said quarterquarter section bears N 6 degrees 05' 07" E a distance of 44.13 ft.;

Thence with new lines the following two (2) courses:

- 1) S 39 degrees 36' 31" E a distance of 1765.43 ft. to an iron pin set;
- S 6 degrees 09' 23" W, passing a point on the north line of the NW ¼ of the SW ¼ at 99.32 ft. and passing an iron pin set at 508.69 ft., going a total distance of 527.02 ft. to a point in the center of Co. Rd. No. 36 (Thompson Rd.);

Thence with the centerline of said county road the following two (2) courses:

- 1) S 80 degrees 29' 17" W a distance of 40.78 ft. to a point;
- 2) S 82 degrees 32' 21" W a distance of 100.00 ft. to a point;

Thence, continuing within the right-of-way of Co. Rd. No. 36, N 62 degrees 49' 18" W a distance of 8.40 ft. to a point on the eastern-most corner of the 10.000 Ac. tract described in O.R. Vol. 254, Pg. 589;

Thence leaving Co. Rd. 36 and with the northerly boundary of said 10.000 Ac. tract the following five (5) courses:

- 1) N 37 degrees 18' 58" W a distance of 42.55 ft. to a Gerstner pin found;
- N 42 degrees 30' 11" W, passing a point on the south line of said SW ¼ of the NW ¼ at 664.07 ft., going a total distance of 877.52 ft. to a Gerstner pin found;
- 3) N 65 degrees 01' 48" W a distance of 125.88 ft. to a Gerstner pin found;
- 4) N 35 degrees 56' 23" W a distance of 129.99 ft. to a Gerstner pin found;
- 5) N 83 degrees 51' 58" W a distance of 224.95 ft. to a Gerstner pin found on the west line of Sec. 25;

Thence, with said west section line, N 6 degrees 05' 07" E a distance of 1042.62 ft. to the place of beginning, containing 17.9256 acres in the SW ¼ of the NW ¼ and 4.2481 acres in the NW ¼ of the SW ¼, making a total of 22.1737 acres, more or less, and being subject to the right-of-way of Co. Rd. No. 36 and all valid easements.

Cited bearings are based on the west line of the SW ¼ of the NW ¼ of Sec. 25 as running N 6 degrees 05' 07" E.

All iron pins described as being set are 5/8" X 30" with a 1 ¹/₄" plastic I.D. cap stamped "M.P.B. S-6803".

All Gerstner pins described as being found are 5/8" with a 1 ¼" plastic I.D. cap stamped "LPG.6344".

The above description is the result of an actual survey made by Michael P. Berry, Ohio Registered Surveyor No. 6803, from Sept. 6, to Nov. 1, 2017.

APPROVED MATHEMATICALLY Hocking County Engineer's Office By: _____ Date: M. Z. D. 29. 2018



2.-26-18 #6803 Michael P. Berry

TRACT "B":

Being a part of Tracts 1 & 2 and Parcel 1 of Vol. 567, Pg. 107, Hocking County Official Records, situated in the NW ¼ of the SW ¼, the SW ¼ of the NW ¼, and the SE ¼ of the NW ¼ of Sec. 25, Perry Twp., T-12N, R-19W, Hocking County, Ohio, and being more particularly described as follows:

Beginning at an iron pin set on the NW corner of said SE ¼ of the NW ¼ of Sec. 25;

Thence, with the north line of said SE $\frac{1}{4}$ of the NW $\frac{1}{4}$, S 82 degrees 19' 46" E a distance of 275.00 ft. to an iron pin set;

Thence with new lines the following two (2) courses:

- 1) S 6 degrees 09' 03" W a distance of 1030.42 ft. to an iron pin set;
- 2) N 83 degrees 50' 37" W a distance of 275.00 ft. to an iron pin set on the east line of the SW ¼ of the NW ¼;

Thence, with said east line and an extension thereof, S 6 degrees 09' 23" W, passing a point on the NE corner of the NW ¼ of the SW ¼ at 351.88 ft. and passing an iron pin set at 731.25 ft., going a total distance of 750.00 ft. to a point in the center of Co. Rd. No. 36 (Thompson Rd.);

Thence, with the centerline of said county road, S 80 degrees 29' 17" W a distance of 103.86 ft. to a point;

Thence leaving Co. Rd. 36 and with new lines the following two (2) courses:

- N 6 degrees 09' 23" E, passing an iron pin set at 18.33 ft. and passing a point on the south line of the SW ¼ of the NW ¼ at 427.70 ft., going a total distance of 527.02 ft. to an iron pin set;
- 2) N 39 degrees 36' 31" W a distance of 1765.43 ft. to an iron pin set on the west line of Sec. 25;

Thence, with said west line, N 6 degrees 05' 07" E a distance of 44.13 ft. to a 5/8" iron pin found with no cap on the NW corner of the SW $\frac{1}{4}$ of the NW $\frac{1}{4}$;


Thence, with the north line of said SW $\frac{1}{4}$ of the NW $\frac{1}{4}$ S 84 degrees 23' 25" E a distance of 1365.02 ft. to the place of beginning, containing 22.5251 acres in the SW $\frac{1}{4}$ of the NW $\frac{1}{4}$, 6.5270 acres in the SE $\frac{1}{4}$ of the NW $\frac{1}{4}$, and 0.9479 acre in the NW $\frac{1}{4}$ of the SW $\frac{1}{4}$, making a total of 30.000 acres, more or less, and being subject to the right-of-way of Co. Rd. No. 36 and all valid easements.

Cited bearings are based on the west line of the SW ¼ of the NW ¼ as running N 6 degrees 05' 07" E.

All iron pins described as being set are 5/8" X 30" with a 1 ¹/₄" plastic I.D. cap stamped "M.P.B. S-6803".

The above description is the result of an actual survey made by Michael P. Berry, Ohio Registered Surveyor No. 6803, from Sept. 6 to Nov. 1, 2017.

APPROVED MATHEMATICALLY Itocking County Engineer's Office By:______Date: M. L.D. 23(.2018



<u>(2.-2</u>らーは) #6803 Michael(P. Berry

TRACT "C":

Being a part of Parcel 1 and the 10.50 Ac. Parcel 2 of Vol. 567, Pg. 107, Hocking County Official Records, situated in the SE ¹/₄ of the NW ¹/₄, the NE ¹/₄ of the SW ¹/₄, and the NW ¹/₄, of the NW ¼ of the SE ¼ of Sec. 25, Perry Twp., T-12N, R-19W, Hocking County, Ohio, and being more particularly described as follows:

Beginning at an iron pin set on the NE corner of said SE ¼ of the NW ¼;

Thence, with the east line of said quarter-quarter section, S 6 degrees 38' 41" W a distance of 1374.06 ft. to a stone monument found on the NW corner of said NW 1/4 of the SE 1/4;

Thence, with the north line of said quarter-quarter section, S 83 degrees 11' 35" E, passing an iron pin set at 267.09 ft., going a total distance of 311.19 ft. to a point in the center of Co. Rd. No. 36 (Thompson Rd.);

Thence with the centerline of said county road the following two (2) courses:

- 1) S 59 degrees 54' 53" W a distance of 103.81 ft. to a point;
- 2) S 56 degrees 43' 49" W a distance of 58.53 ft. to a point;

Thence leaving Co. Rd. No. 36 and with new lines the following three (3) courses:

- 1) N 83 degrees 11' 35" W, passing an iron pin set at 44.34 ft. and passing a point on the east line of the NE ¼ of the SW ¼ at 183.10 ft., going a total distance of 283.10 ft. to an iron pin set;
- 2) N 6 degrees 38' 41" E, passing a point on the south line of the SE ¼ of the NW 1/4 at 100.40 ft., going a total distance of 216.94 ft. to an iron pin set;
- 3) N 62 degrees 45' 42" W a distance of 414.42 ft. to an iron pin found on the NE corner of the 5.000 Ac. tract described in O.R. Vol. 60, Pg. 561;

Thence with the northerly and westerly lines of said 5.000 Ac. tract the following three (3) courses:

- 1) N 62 degrees 45' 42" W a distance of 358.21 ft. to an iron pin found;
- 2) S 27 degrees 12' 29" W, passing a point on the north line of the NE ¼ of the SW 1/4 at 408.41 ft., going a total distance of 671.01 ft. to an iron pin found;
- 3) S 6 degrees 19' 34" W, passing an iron pin found at 30.49 ft., going a total distance of 53.17 ft. to a point in the center of Co. Rd. No. 36;

Thence with the centerline of said county road the following three (3) courses:

- 1) S 78 degrees 51' 24" W a distance of 85.04 ft. to a point;
- 2) S 79 degrees 46' 09" W a distance of 224.39 ft. to a point;
- 3) S 80 degrees 29' 17" W a distance of 18.53 ft. to a point;

Thence leaving Co. Rd. No. 36 and with the west line of the NE 1/4 of the SW 1/4 and an extension thereof, N 6 degrees 09' 23" E, passing an iron pin set at 18.75 ft. and passing a point on the SW corner of the SE ¼ of the NW ¼ at 398.12 ft., going a total distance of 750.00 ft. to an iron pin set;

Thence with new lines the following two (2) courses:

- 1) S 83 degrees 50' 37" E a distance of 275.00 ft. to an iron pin set;
- 2) N 6 degrees 09' 03" E a distance of 1030.42 ft. to an iron pin set on the north line of the SE ¼ of the NW ¼;

Thence, with said north line, S 82 degrees 19' 46" E a distance of 1112.62 ft. to the place of beginning, containing 3.5836 acres out of the 10.50 acre Parcel 2, of which 3.0201 acres are in the NE ¼ of the SW ¼ and 0.5635 acre is the NW ¼ of the SE ¼, and 32.5118 acres out of the SE ¼ of the NW ¼ (Parcel 1), making a total of 36.0954 acres, more or less, and being subject to the right-of-way of Co. Rd. 36 and all valid easements.


Cited bearings are based on the west line of the SW ¼ of the NW ¼ of Sec. 25 as running N 6 degrees 05' 07" E.

All iron pins described as being found are 5/8" with a 1 1/4" plastic I.D. cap stamped "LPG-6344".

All iron pins described as being set are 5/8" X 30" with a 1 1/4" plastic I.D. cap stamped "M.P.B. S-6803".

The above description is the result of an actual survey made by Michael P. Berry, Ohio Registered Surveyor No. 6803, from Sept. 6 to Nov. 1, 2017.

APPROVED MATHEMATICALLY Hocking County Engineer's Office By: 71. Date: M. 2. D. 268. 18



TRACT "D";

Being a part of the 10.50 acre Parcel 2 and part of Parcel 1 of Vol. 567, Pg. 107, Hocking County Official Records, situated in the NE ¼ of the SW ¼, the NW ¼ of the SE ¼, and the SE ¼ of the NW ¼ of Sec. 25, Perry Twp., T-12N, R-19W, Hocking County, Ohio, and being more particularly described as follows:

Beginning at an iron pin found on the northeast corner of the 5.000 acre tract described in O.R. Vol. 60, Pg. 561;

Thence with new lines the following three (3) courses:

- 1) S 62 degrees 45' 42" E a distance of 414.42 ft. to an iron pin set;
- 2) S 6 degrees 38' 41" W, passing a point on the north line of the NE ¼ of the SW ¼ at 116.54 ft., going a total distance of 216.94 ft. to an iron pin set;
- S 83 degrees 11' 35" E, passing a point on the west line of the NW ¼ of the SE ¼ at 100.00 ft., and passing an iron pin set at 238.76 ft., going a total distance of 283.10 ft. to a point in the center of Co. Rd. No. 36 (Thompson Rd.);

Thence with the centerline of said Co. Rd. No. 36 the following nine (9) courses:

- 1) S 56 degrees 43' 39" W, passing a point on the east line of the NE ¼ of the SW ¼ at 238.72 ft., going a total distance of 258.43 ft. to a point;
 - 2) S 61 degrees 46' 00" W a distance of 94.71 ft. to a point;
 - 3) S 82 degrees 05' 20" W a distance of 92.63 ft. to a point;
 - 4) N 81 degrees 17' 55" W a distance of 35.93 ft. to a point;
 - 5) N 74 degrees 33' 38" W a distance of 53.40 ft. to a point;
 - 6) N 68 degrees 32' 37" W a distance of 71.55 ft. to a point;
 - 7) N 66 degrees 21' 20" W a distance of 218.96 ft. to a point;
 - 8) N 68 degrees 47' 07" W a distance of 75.18 ft. to a point;
 - 9) N 73 degrees 54' 13" W a distance of 49.20 ft. to a point, said point being the southeasterly corner of the 5.000 Ac. tract described in O.R. Vol. 60, Pg. 561;

Thence, with the easterly line of said tract, N 27 degrees 12' 29" E, passing an iron pin found at 33.15 ft., and passing a point on the south line of the NE $\frac{1}{4}$ of the SW $\frac{1}{4}$ at 244.60 ft., going a total distance of 521.22 ft. to the place of beginning, containing 1.9648 acres out of Parcel 1 and 4.4339 acres out of Parcel 2, of which 4.1109 acres are in the NW $\frac{1}{4}$ of the SW $\frac{1}{4}$ and 0.323 acre is in the NW $\frac{1}{4}$ of the SE $\frac{1}{4}$, making a total of 6.3987 acres, more or less, and being subject to the right-of-way of Co. Rd. No. 36 and all valid easements.

All iron pins described as being set are 5/8" X 30" with a 1 ¼" plastic I.D. cap stamped "M.P.B. S-6803".

All iron pins described as being found are 5/8" with a 1 ¹/₄" plastic I.D. cap stamped "LPG-6344".

The above description is the result of an actual survey made by Michael P. Berry, Ohio Registered Surveyor No. 6803, from Sept. 6 to Nov. 1, 2017.

APPROVED MATH flocking County En 8y: <u>14</u> Date: M. 2	aneer s Univo	
8y:	MICHAEL P. MICHAEL P. BERRY S-6803 SGISTERED. MICHAEL P. MICHAEL P. MIC	(22613) Michael P Berry #6803
	in the second second	

DESCRIPTION OF 20.0 FT. WIDE EASEMENT

Being a 20.0 ft. wide easement for the purpose of ingress and egress across part of a tract of land described in O.R Vol. 567, Pg. 107, situated in the SE ¼ of the NW ¼, the NE ¼ of the SW ¼ and the NW ¼ of the SW ¼ of Sec. 25, Perry Twp., T-12n, R-19W, Hocking County, Ohio. The centerline of said easement is described as follows:

Beginning at a point in the centerline of Co. Rd. 36 (Thompson Rd.) from which the SW corner of the 5.000 Ac. tract described in O.R. Vol. 60, Pg. 561, bears N 79 degrees 46' 09" E a distance of 29.40 ft. and N 78 degrees 51' 24" E a distance of 85.04 ft.;

Thence with said easement centerline the following four (4) courses:

- 1) N 35 degrees 30' 59" E a distance of 149.56 ft. to a point;
- 2) N 1 degrees 55' 23" E a distance of 59.52 ft. to a point;
- 3) N 16 degrees 58' 01" W a distance of 62.78 ft. to a point;
- 4) N 82 degrees 06' 48" W, passing a point on the east line of said NW ¼ of the SW ¼ at 249.31 ft., going a total distance of 349.35 ft. to a point of termination.

Cited bearings are based on the west line of the SE $\frac{1}{4}$ of the NW $\frac{1}{4}$ as running N 6 degrees 09' 23" E.

The above description is the result of an actual survey made by Michael P. Berry, Ohio Registered Surveyor No. 6803, on Nov. 1, 2017.

APPROVED MATHEMATICALLY Hocking County Engineer's Office By: 14 Date: M. 2D. 23Y. 2018 E. ase ment



(2-26-18) #6803 Michael P. Berry