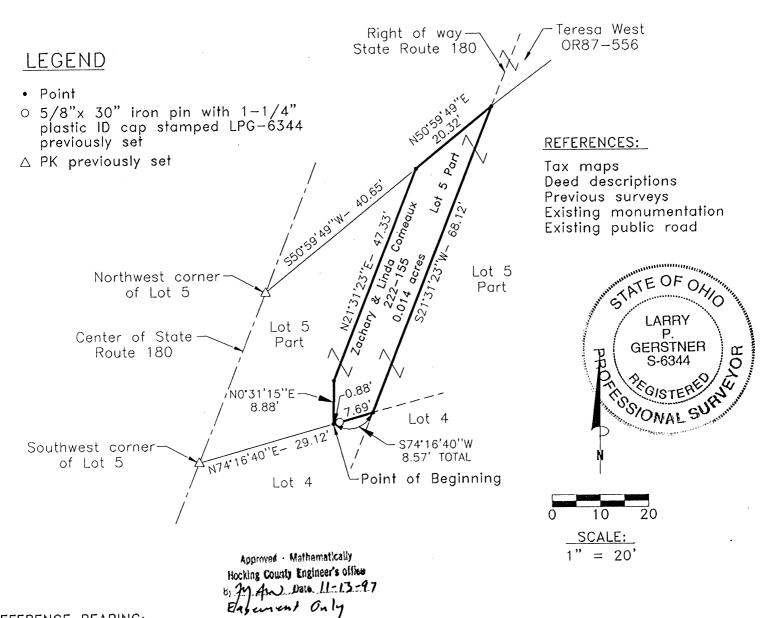
PLAT OF A 0.014 ACRE UTILITY EASEMENT FOR THE VILLAGE OF LAURELVILLE

DEPERRY 3 1 B.T.
Lotopt. Comeaux Sub.

Situated in Perry Township, Hocking County, Ohio; being part of Lot 5 of the Comeaux Subdivision as recorded in Plat Cabinet 2, Pages 9 and 10; being part of Section 31, Township 12, Range 19; being a 10 feet wide easement for utility purposes.



#### REFERENCE BEARING:

The plat of the Comeaux Subdivision. Bearings are based upon an assumed meridian and are to denote angles only.

#### CERTIFICATION:

I hereby certify that an office survey was made under my supervision of the premises shown hereon on the 11th day of November, 1997 from an actual survey done on June 28, 1996 and that the plat is a correct representation of the premises as described by said survey.

Registered Surveyor No. 6344

Survey by:

Larry P. Gerstner — Engineering and Surveying 9 East Second Street, Suite A, Logan, Ohio 43138 (614) 385—4260

#### SURVEY DESCRIPTION OF A .014 ACRE UTILITY EASEMENT

#### FOR THE VILLAGE OF LAURELVILLE

Situated in Perry Township, Hocking County, Ohio; being part of Lot 5 of the Comeaux Subdivision as recorded in Plat Cabinet 2, Pages 9 and 10; being part of Section 31, Township 12, Range 19; being a 10 feet wide easement for utility purposes; and being more particularly described as follows:

Commencing for reference at a PK nail previously set in the center of State Route 180 at the Southwest corner of said Lot 5; thence with the South line of said Lot 5 North 74 degrees 16 minutes 40 seconds East a distance of 29.12 feet to a point and being the point of **Beginning** of the 10 feet wide utility easement to be described:

thence leaving the South line of said Lot 5 North 0 degrees 31 minutes 15 seconds East a distance of 8.88 feet to a point;

thence North 21 degrees 31 minutes 23 seconds East a distance of 47.33 feet to a point on the Northwest line of said Lot 5, from which a PK nail previously set in the center of State Route 180 at the Northwest corner of said Lot 5 bears South 50 degrees 59 minutes 49 seconds West at a distance of 40.65 feet:

thence with the Northwest line of said Lot 5 North 50 degrees 59 minutes 49 seconds East a distance of 20.32 feet to a point on the right of way of State Route 180;

thence leaving the Northwest line of said Lot 5 and with the right of way of State Route 180 South 21 degrees 31 minutes 23 seconds West a distance of 68.12 feet to a point on the South line of said Lot 5;

thence leaving the right of way of State Route 180 and with the South line of said Lot 5 South 74 degrees 16 minutes 40 seconds West a distance of 8.57 feet to the point of beginning, passing a 5/8" iron pin previously set at a distance of 7.69 feet, containing .014 acres more or less, and subject to the public easement of State Route 180 and any other public or private easements of record.

The above .014 acre surveyed utility easement is intended to describe part of Lot 5 of the Comeaux Subdivision as deeded to Zachary and Linda Comeaux, deed reference Volume 222, Page 155, Hocking County Recorder's Office. This survey was based upon information obtained from tax maps, deed descriptions, previous surveys, existing monumentation, an existing public road. The reference bearing for this survey is the plat of the Comeaux Subdivision. Bearings are based upon an assumed meridian and are to denote angles only. All iron pins set by this survey are 5/8" by 30" and are capped by a 1-1/4" plastic identification cap stamped LPG-6344. The above described property was office surveyed on November 11, 1997 by Larry P. Gerstner, Ohio Registered Surveyor No. 6344, from an actual survey done

on June 28, 1996.

STATE OF ON

Approved - Mathematically Hocking County Engineer's office

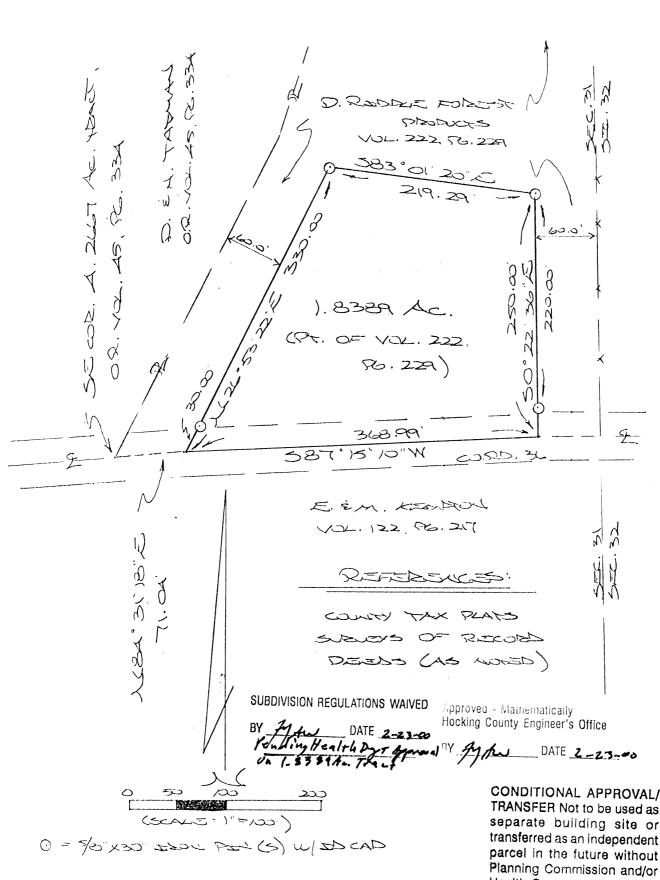
6, 7) An Down 11-13-87 Eagen ent Only

Survey by:

Larry Promeerstner - Engineering and Surveying

9 East Second Street, Suite A, Logan, Ohio 43138 385-4260

PEKRY 31 B.T.  $\bigcirc$ DESSY CD., 0450 BEARINGS . On 19/9/2/ OF 己から DEDCENSON TO OR, YOL. 45, PG. 334.



TRANSFER Not to be used as separate building site or transferred as an independent parcel in the future without Planning Commission and/or Health Department approval on Remainda To The No

APPROVED LOGAN-HOCKING COUNTY
HEALTH DEPT

Date 2-24-00 KRM PREPARED

运3.16,2000、





#### **DESCRIPTION OF 1.8389 AC. TRACT**

Being a part of the tract of land described in Vol. 222, Pg. 229, Hocking Co. Deed Records, situated in the E 1/2 of the NE 1/4 of Sec. 31, Perry Twp., T-12N, R-19W, Hocking Co., Ohio, and being more particularly described as follows:

Beginning at a point in the center of Co. Rd. No. 36, said point being referenced by the SE corner of the 4.2667 Ac. tract described in O.R. Vol. 45, Pg. 334, which bears S 84 degrees 31' 18" W a distance of 71.04 ft.;

Thence, with a new line parallel to and 60.0 ft. easterly of the east line of said 4.2667 Ac. tract, N 26 degrees 53' 22" E, passing an iron pin set at 30.00 ft., going a total distance of 330.00 ft. to an iron pin set;

Thence, with a new line, S 83 degrees 01' 20" E a distance of 219.29 ft. to an iron pin set

Thence, with a line parallel to and 60.0 ft. westerly of the east line of Sec. 31, S 0 degrees 22' 36" E, passing an iron pin set at 220.00 ft., going a total distance of 250.00 ft. to a point in the center of Co. Rd. No. 36;

Thence, with the center of said county road, S 87 degrees 15' 10" W a distance of 368.99 ft. to the place of beginning, containing 1.8389 acres, more or less, and being subject to the right-of-way of Co. Rd. No. 36 and all valid easements.

Cited bearings are based on the bearing system of the 4.2667 Ac. tract described in O.R. Vol. 45, Pg. 334.

All iron pins described as being set are 5/8" X 30" with an attached plastic identification cap.

The above description is the result of an actual survey made by Michael P. Berry, Ohio Registered Surveyor No. 6803, on February 16, 2000.

Approved - Mathematically Hocking County Engineer's Office

Michael P. Berry

#6803

SUBDIVISION REGULATIONS WAIVED

\_ DATE \_

tyta DATE 2-23-00 rending Health Dar Approval 1.838140. Tract

CONDITIONAL APPROVAL/ TRANSFER Not to be used as separate building site or transferred as an independent parcel in the future without Planning Commission and/or Health Department approval

On Remainder To The North

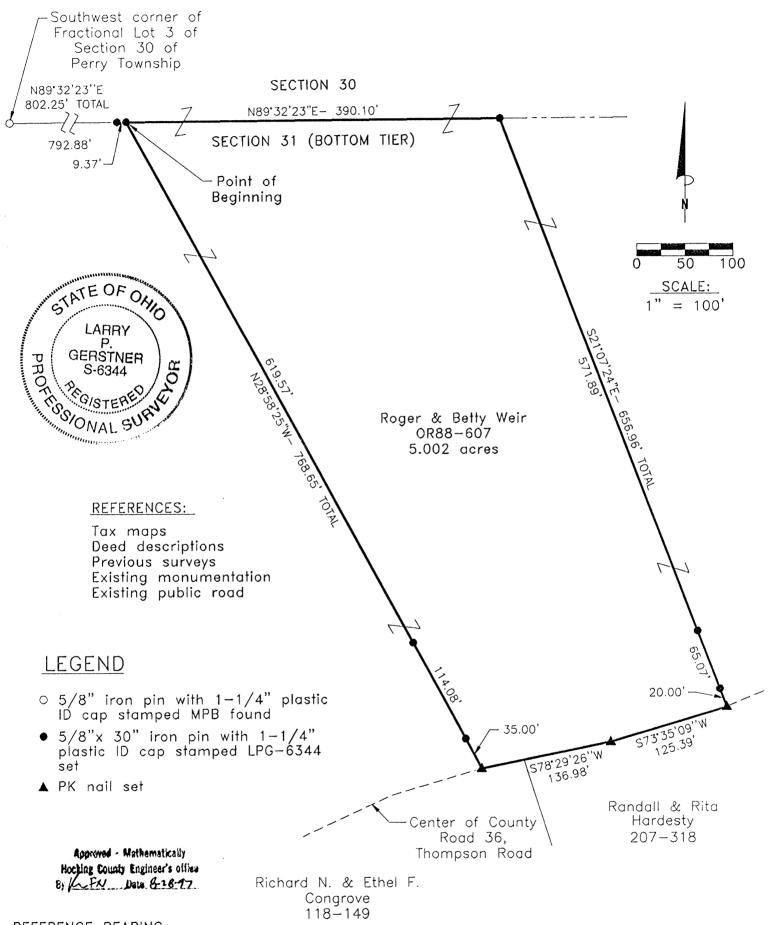
APPROVED LOGAN-HOCKING COUNTY HEALTH DEPT

Date 2.24-00 KRM

PERRY 31 BT 5.002 Az.

PLAT OF A 5.002 ACRE TRACT FOR ROGER AND BETTY WEIR

Situated in Perry Township, Hocking County, Ohio; being part of the Northeast quarter of Section 31 Bottom Tier, Township 12, Range 19.



#### REFERENCE BEARING:

The North line of Section 31 Bottom Tier as North 89 degrees 32 minutes 23 seconds East. Bearings are based upon an assumed meridian and are to denote angles only.

#### CERTIFICATION:

I hereby certify that an actual survey was made under my supervision of the premises shown hereon on the 25th day of August, 1997 and that the plat is a correct representation of the premises as described by said survey.

Registered Surveyor No. 6344

Survey by:

## SURVEY DESCRIPTION OF A 5.002 ACRE TRACT FOR ROGER AND BETTY WEIR

Situated in Perry Township, Hocking County, Ohio; being part of the Northeast quarter of Section 31 Bottom Tier, Township 12, Range 19; and being more particularly described as follows:

Commencing for reference at a 5/8" iron pin with 1-1/4" plastic ID cap stamped MPB found at the Southwest corner of Fractional Lot 3 of Section 30 of Perry Township; thence with the South line of Section 30 North 89 degrees 32 minutes 23 seconds East a distance of 802.25 feet to a 5/8" iron pin set on the North line of Section 31 Bottom Tier, passing a 5/8" iron pin set at a distance of 792.88 feet, and being the point of **Beginning** of the tract of land to be described;

thence with the North line of Section 31 Bottom Tier North 89 degrees 32 minutes 23 seconds East a distance of 390.10 feet to a 5/8" iron pin set;

thence leaving the North line of Section 31 Bottom Tier South 21 degrees 07 minutes 24 seconds East a distance of 656.96 feet to a PK nail set in the center of County Road 36, Thompson Road, and passing 5/8" iron pins set at distances of 571.89 feet and 636.96 feet;

thence with the center of said County Road 36 the following two bearings and distances:

- 1) South 73 degrees 35 minutes 09 seconds West a distance of 125.39 feet to a PK nail set;
- 2) South 78 degrees 29 minutes 26 seconds West a distance of 136.98 feet to a PK nail set;

thence leaving the center of said County Road 36 North 28 degrees 58 minutes 25 seconds West a distance of 768.65 feet to the point of beginning, passing 5/8" iron pins set at distances of 35.00 feet and 149.08 feet, containing 5.002 acres more or less, subject to the public easement of said County Road 36 and any other public or private easements of record.

The above 5.002 acre survey is intended to describe part of the 200.9298 acre surveyed tract as deeded to Roger and Betty Weir, deed reference Volume OR88, Page 607, Hocking County Recorder's Office. This survey was based upon information obtained from tax maps, deed descriptions, previous surveys, existing monumentation, and an existing public road. The reference bearing for this survey is the North line of Section 31 Bottom Tier as North 89 degrees 32 minutes 23 seconds East. Bearings are based upon an assumed meridian and are to denote angles only. All iron pins set by this survey are 5/8" by 30" and are capped by a 1-1/4" plastic identification cap stamped LPG-6344. The above described property was surveyed by Larry P. Gerstner, Ohio Registered Surveyor No. 6344, on August 25, 1997.

LARRY P.
GERSTNER S-6344

ONAL SUR

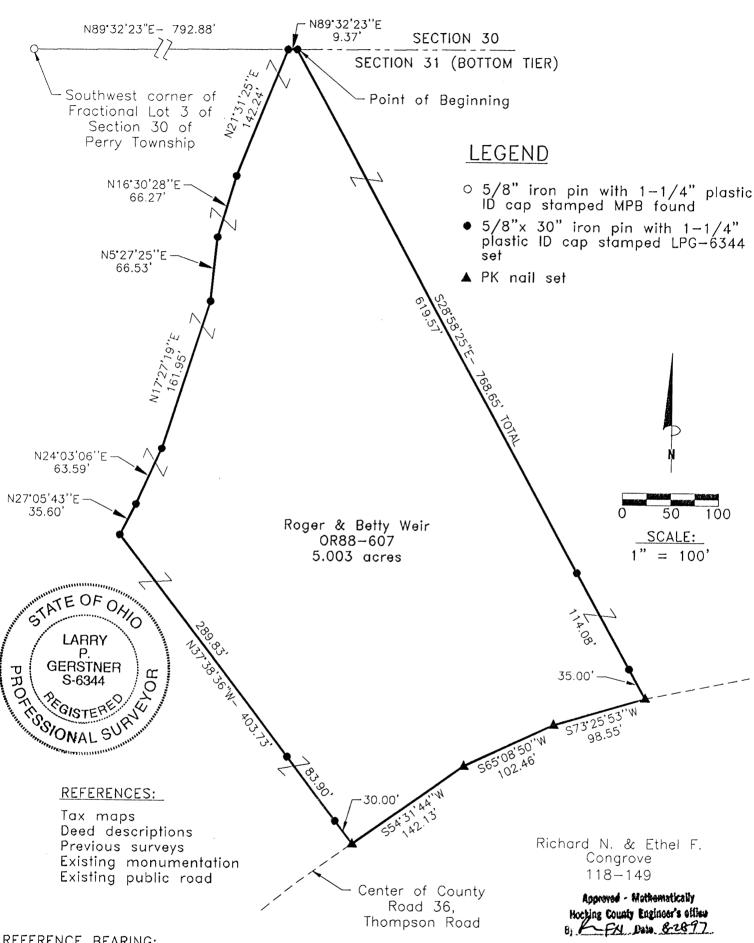
Approved - Mathematically
Hocking County Engineer's office
By FV Date 8-2497

Yang P. Dentes

Survey by:
Larry P. Gerstner - Engineering and Surveying
9 East Second Street, Suite A, Logan, Ohio 43138 385-4260

PLAT OF A 5.003 ACRE TRACT FOR ROGER AND BETTY WEIR

Situated in Perry Township, Hocking County, Ohio; being part of the Northeast quarter of Section 31 Bottom Tier, Township 12, Range 19.



#### REFERENCE BEARING:

The North line of Section 31 Bottom Tier as North 89 degrees 32 minutes 23 seconds East. Bearings are based upon an assumed meridian and are to denote angles only.

#### **CERTIFICATION:**

I hereby certify that an actual survey was made under my supervision of the premises shown hereon on the 25th day of August, 1997 and that the plat is a correct representation of the premises as described by said survey.

Registered

Survey by:

Larry P. Gerstner — Engineering and Surveying 9 East Second Street, Suite A, Logan, Ohio 43138 (614) 385-4260

#### SURVEY DESCRIPTION OF A 5.003 ACRE TRACT FOR ROGER AND BETTY WEIR

Situated in Perry Township, Hocking County, Ohio; being part of the Northeast quarter of Section 31 Bottom Tier, Township 12, Range 19; and being more particularly described as follows:

Commencing for reference at a 5/8" iron pin with 1-1/4" plastic ID cap stamped MPB found at the Southwest corner of Fractional Lot 3 of Section 30 of Perry Township; thence with the South line of Section 30 North 89 degrees 32 minutes 23 seconds East a distance of 792.88 feet to a 5/8" iron pin set on the North line of Section 31 Bottom Tier and being the point of **Beginning** of the tract of land to be described;

thence with the North line of Section 31 Bottom Tier North 89 degrees 32 minutes 23 seconds East a distance of 9.37 feet to a 5/8" iron pin set;

thence leaving the North line of Section 31 Bottom Tier South 28 degrees 58 minutes 25 seconds East a distance of 768.65 feet to a PK nail set in the center of County Road 36, Thompson Road, and passing 5/8" iron pins set at distances of 619.57 feet and 733.65 feet;

thence with the center of said County Road 36 the following three bearings and distances:

- 1) South 73 degrees 25 minutes 53 seconds West a distance of 98.55 feet to a PK nail set;
- 2) South 65 degrees 08 minutes 50 seconds West a distance of 102.46 feet to a PK nail set;
- 3) South 54 degrees 31 minutes 44 seconds West a distance of 142.13 feet to a PK nail set;

thence leaving the center of said County Road 36 North 37 degrees 38 minutes 36 seconds West a distance of 403.73 feet to a 5/8" iron pin set and passing 5/8" iron pins set at distances of 30.00 feet and 113.90 feet;

thence North 27 degrees 05 minutes 43 seconds East a distance of 35.60 feet to a 5/8" iron pin set; thence North 24 degrees 03 minutes 06 seconds East a distance of 63.59 feet to a 5/8" iron pin set; thence North 17 degrees 27 minutes 19 seconds East a distance of 161.95 feet to a 5/8" iron pin set; thence North 5 degrees 27 minutes 25 seconds East a distance of 66.53 feet to a 5/8" iron pin set; thence North 16 degrees 30 minutes 28 seconds East a distance of 66.27 feet to a 5/8" iron pin set; thence North 21 degrees 31 minutes 25 seconds East a distance of 142.24 feet to the point of beginning, containing 5.003 acres more or less, subject to the public easement of said County Road 36 and any other public or private easements of record.

The above 5.003 acre survey is intended to describe part of the 200.9298 acre surveyed tract as deeded to Roger and Betty Weir, deed reference Volume OR88, Page 607, Hocking County Recorder's Office. This survey was based upon information obtained from tax maps, deed descriptions, previous surveys, existing monumentation, and an existing public road. The reference bearing for this survey is the North line of Section 31 Bottom Tier as North 89 degrees 32 minutes 23 seconds East. Bearings are based upon an assumed meridian and are to denote angles only. All iron pins set by this survey are 5/8" by 30" and are capped by a 1-1/4" plastic identification cap stamped LPG-6344. The above described property was surveyed by Larry P. Gerstner, Ohio Registered Surveyor No. 6344, on August 25, 1997.

Approved - Mathematically
Hocking County Engineer's office
By FN Date 8-1897

STATE OF

LARRY

GERSTNER S-6344

0410

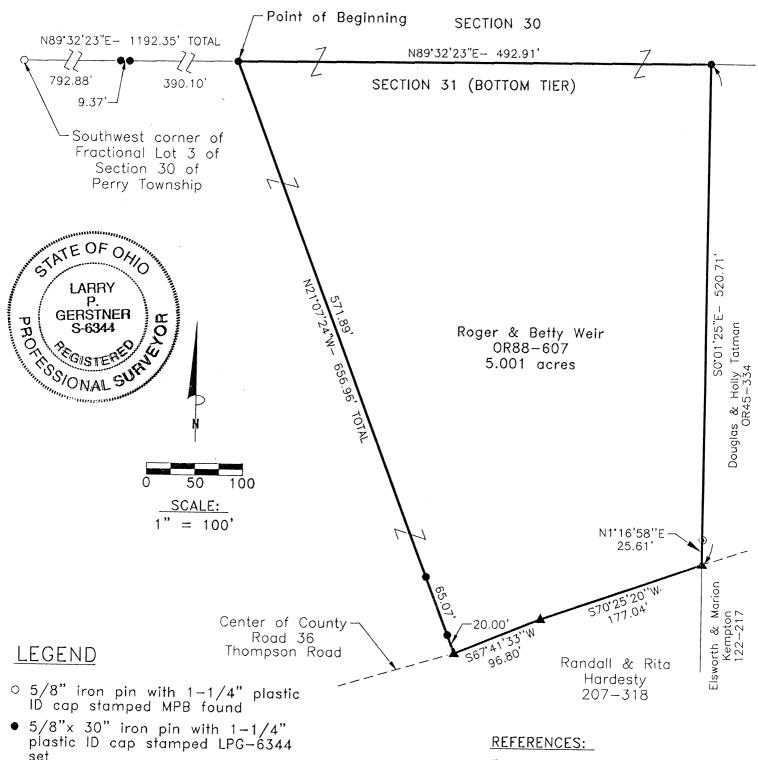
Survey by:

Larry P. Gerstner - Engineering and Surveying
East Second Street, Suite A, Logan, Ohio 43138 385-4260

PERRY 31 BT 5-001AL.

PLAT OF A 5.001 ACRE TRACT FOR ROGER AND BETTY WEIR

Situated in Perry Township, Hocking County, Ohio; being part of the Northeast quarter of Section 31 Bottom Tier, Township 12, Range 19.



 ● 1/2" iron pin with 1-1/4" plastic ID cap stamped MPB6803 found

▲ PK nail set

Tax maps
Deed descriptions
Previous surveys
Existing monumentation
Existing public road

Approved - Mathematically
Hocking County Engineer's office
By / Date 8-18-77

#### REFERENCE BEARING:

The North line of Section 31 Bottom Tier as North 89 degrees 32 minutes 23 seconds East. Bearings are based upon an assumed meridian and are to denote angles only.

#### **CERTIFICATION:**

hereby certify that an actual survey was made under my supervision of the premises shown hereon on the 25th day of August, 1997 and that the plat is a correct representation of the premises as described by said survey.

edistered Surveyor No. 634

Survey by:

Larry P. Gerstner — Engineering and Surveying 9 East Second Street, Suite A, Logan, Ohio 43138 (614) 385—4260

## SURVEY DESCRIPTION OF A 5.001 ACRE TRACT FOR ROGER AND BETTY WEIR

Situated in Perry Township, Hocking County, Ohio; being part of the Northeast quarter of Section 31 Bottom Tier, Township 12, Range 19; and being more particularly described as follows:

Commencing for reference at a 5/8" iron pin with 1-1/4" plastic ID cap stamped MPB found at the Southwest corner of Fractional Lot 3 of Section 30 of Perry Township; thence with the South line of Section 30 North 89 degrees 32 minutes 23 seconds East a distance of 1192.35 feet to a 5/8" iron pin set on the North line of Section 31 Bottom Tier, passing 5/8" iron pins set at distances of 792.88 feet and 802.25 feet, and being the point of **Beginning** of the tract of land to be described;

thence with the North line of Section 31 Bottom Tier North 89 degrees 32 minutes 23 seconds East a distance of 492.91 feet to a 5/8" iron pin set;

thence leaving the North line of Section 31 Bottom Tier South 0 degrees 01 minute 25 seconds East a distance of 520.71 feet to a PK nail set in the center of County Road 36, Thompson Road, from which a 1/2" iron pin with 1-1/4" plastic ID cap stamped MPB6803 found bears North 1 degree 16 minutes 58 seconds East at a distance of 25.61 feet;

thence with the center of said County Road 36 the following two bearings and distances:

- 1) South 70 degrees 25 minutes 20 seconds West a distance of 177.04 feet to a PK nail set;
- 2) South 67 degrees 41 minutes 33 seconds West a distance of 96.80 feet to a PK nail set;

thence leaving the center of said County Road 36 North 21 degrees 07 minutes 24 seconds West a distance of 656.96 feet to the point of beginning, passing 5/8" iron pins set at distances of 20.00 feet and 85.07 feet, containing 5.001 acres more or less, subject to the public easement of said County Road 36 and any other public or private easements of record.

The above 5.001 acre survey is intended to describe part of the 200.9298 acre surveyed tract as deeded to Roger and Betty Weir, deed reference Volume OR88, Page 607, Hocking County Recorder's Office. This survey was based upon information obtained from tax maps, deed descriptions, previous surveys, existing monumentation, and an existing public road. The reference bearing for this survey is the North line of Section 31 Bottom Tier as North 89 degrees 32 minutes 23 seconds East. Bearings are based upon an assumed meridian and are to denote angles only. All iron pins set by this survey are 5/8" by 30" and are capped by a 1-1/4" plastic identification cap stamped LPG-6344. The above described property was surveyed by Larry P. Gerstner, Ohio Registered Surveyor No. 6344, on August 25, 1997.

Approved - Mathematically
Hocking County Engineer's office
By FR Date 8-28-97

Yang P. Verker

Survey by:
Larry P. Gerstner - Engineering and Surveying
9 East Second Street, Suite A, Logan, Ohio 43138 385-4260

Ferry 31 Begin Donated, June 1982, by ALBERT W. SEABFIGHT, P.E. P. COUNTY ENGINEER 1949 - 196 DESCRIPTION: Situated in the State of Chio, Country of Hocking, Township, of Perry, being a part of the Bouth Italf of Section 31, T. 12, R. 19, and bounded as follows: Beginning at an iron pin in the center-lipe of Thompson Ted, said pin bears North 000-00 1715.00 ff., from the South west corner of the South east Duarter of Sec. 31, thence with the center line of said Thompson Rd, N.390-00'E, 68.80 ft., thence \$.59-06'E.
192.04 ft. To an iron pin, thence \$.38-23'W.86.6077. To an Iron pin; thence N. 530-47'W. 191.30 ft. To The beginning.
Containing 0.34 of an acre, more or loss

Granfor: Edit Eubanks

Donated, June 1982, by ALBERT W. SEABRIC HT. P.E., P.C COUNTY ENGINEER 1949 - 1964

A PART OF THE SELA PEDSY rul, T-124, R-PW, HOCKER CO., ONTO METAL SUMSHIP OF TO STANKE EXA CONTRACTOR DAY, sh coro. A DESCRIPTION IN OR. VEY. 148, PG. 667. Approved - Mathematically Hocking County Engineer's Office BY FN WIS DATE 05-20-03 W. EG. MOLLAY YOL. 211, 565.163,166 (Pt. 05 VOL. 211, 1765. 163,166) 584°33'25"W LCW COD. A. 0700 Ac. OR. VOL. 188, RS. 667 l laured B. SO. CAIN OR. IAB, RG. UST (5-ALS: 1"=ND) 0 = 5/8 × 20 200 (3) AND CAP OBER LOCK COEKER = 0 AS CELL DEEDS (AS MOLES) CONDITIONAL APPROVAL/ TRANSFER Not to be used as PLAT SEALE FROM SIEVE MARE separate building site or 407AEL transferred as an independent APASL 9 2003 Pay: 14.5 pt 1.50 parcel in the future without Planning Commission and/or Health Department approval 11446

Perry Sec. 31

## DESCRIPTION OF SURVEY FOR MR. & MRS WINFRED HOLIDAY

Being a part of tracts of land described in Vol. 211, Pgs. 166 & 167, Hocking Co. Deed Records, situated in the SE 1/4 of Sec. 31, Perry Twp., T-12N, R-19W, Hocking Co. Ohio and being more particularly described as follows:

Beginning at an iron pin previously set on the NW corner of the 4.0700 Ac. tract described in O. R. Vol. 148, Pg. 667:

Thence with new lines the following three (3) courses:

- 1) N 40 degrees 27' 48" E a distance of 376.98 ft. to an iron pin set;
- 2) S 76 degrees 44' 10" E a distance of 266.65 ft. to an iron pin set;
- 3) S 23 degrees 43' 26" W a distance of 202.47 ft. to an iron pin previously set on the NE corner of the previously cited 4.0700 Ac. tract;

Thence, with the north line of said tract, S 84 degrees 33' 25" W a distance of 424.64 ft. to the place of beginning, containing 1.888 acres, more or less, and being subject to all valid easements.

Cited bearings are based on the bearing system of the 4.0700 Ac. tract described in O. R. Vol. 148, Pg. 667.

All iron pins described as being set or previously set are 5/8" X 30" with an attached plastic identification cap.

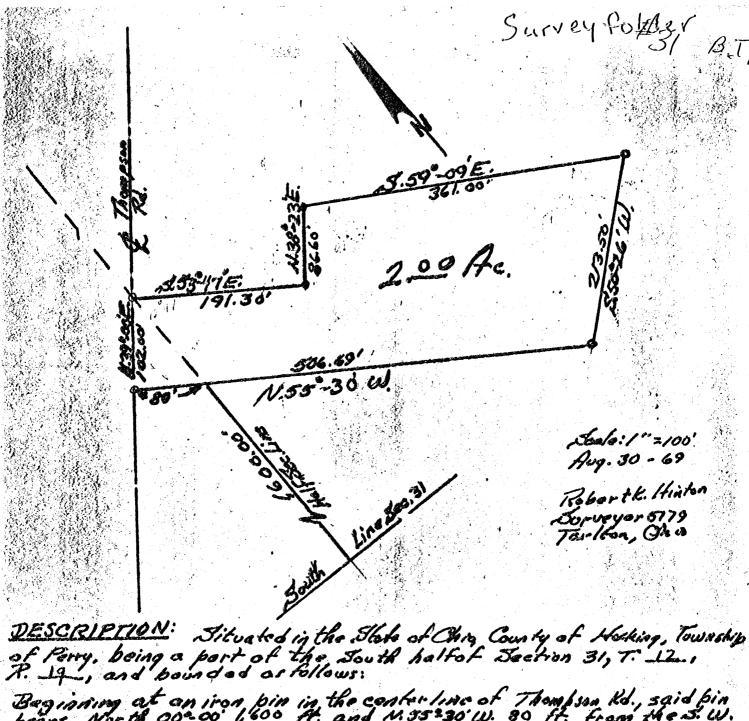
The above description is the result of an actual survey made by Michael P. Berry, Ohio Registered Surveyor No. 6803, on April 9, 2003.

CONDITIONAL APPROVAL/ TRANSFER Not to be used as separate building site or transferred as an independent parcel in the future without Planning Commission and/or Health Department approval

Michael P. Berry

Approved - Mathematically Hocking County Engineer's Office

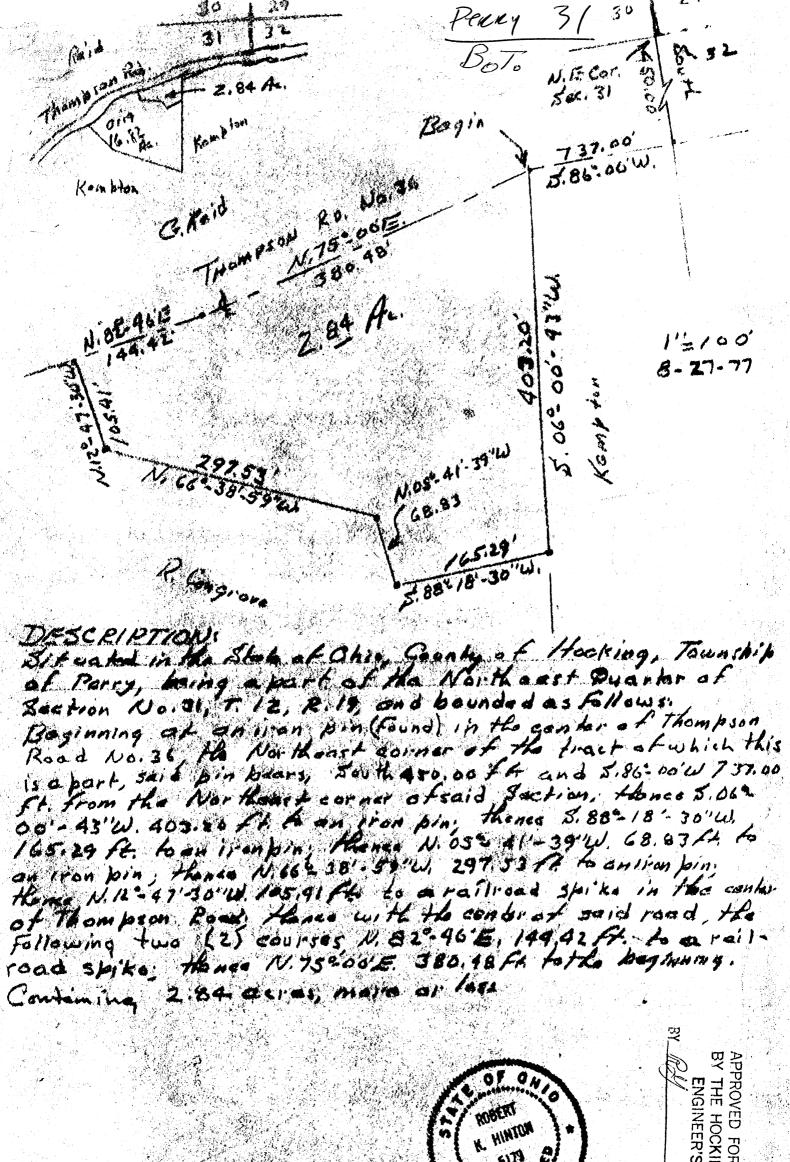
BY FIV WB DATE 05-20-03



Beginning at an iron bin in the center/ine of Thompson Kd., said bin bears North 00-00' 1,600 At. and M.35230'W. 80 ff. from the st. W. comer of the S.E. Quarter of See. 31; theneo Unith the center line of said Thempson Rd., N.39°-00'E. 102.00 ft. to an iron pin, thence N.38°-23'E. 86.60 ft. to an iron pin, thence N.38°-23'E. 86.60 ft. to an iron pin, thence S.59°-09'E. 361.00 ft. to an iron pin, thence S.59°-09'E. 361.00 ft. to an iron pin, thence N.55°30'W. 506.69 ft. to the baginning. Containing 2.00 acres more orless.

Granton: Ed Eubanks Granter: Boyd Danner

> PPROVED PAKING COUNTY ENGINEER'S OFFICE

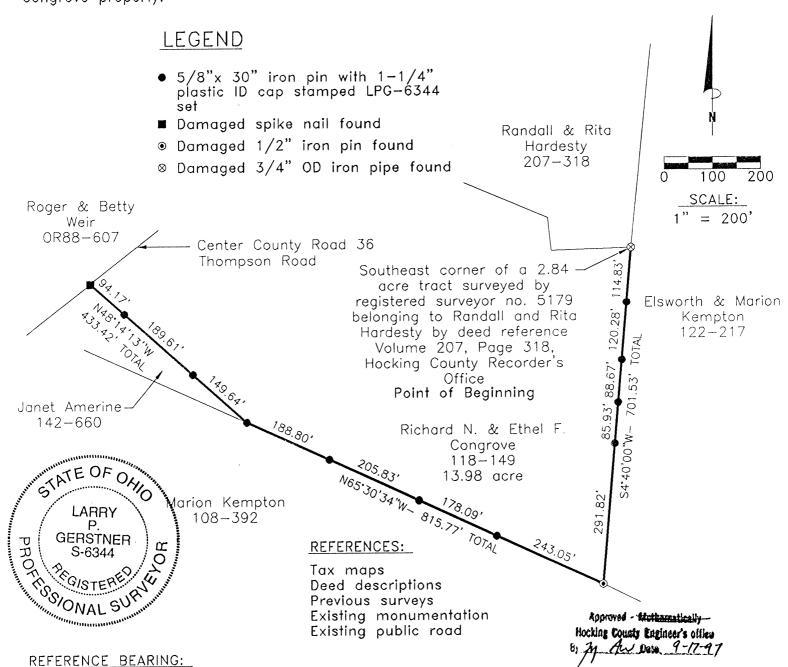


# PERRY 31 B.T.

MEDICE BOOK P

# PLAT OF 1950.72 FEET OF PROPERTY LINES FOR RICHARD AND ETHEL CONGROVE

Situated in Perry Township, Hocking County, Ohio; being part of the Northeast quarter of Section 31 Bottom Tier, Township 12, Range 19; being three lines of the 13.98 acre Richard and Ethel Congrove property.



The May 5, 1986 survey by registered surveyor no. 6803 making the South line of this tract North 65 degrees 30 minutes 34 seconds West. Bearings are based upon an assumed meridian and are to denote angles only.

#### CERTIFICATION:

I hereby certify that an actual survey was made under my supervision of the premises shown hereon on the 13th day of September, 1997 and that the plat is a correct representation of the premises as described by said survey.

Registered Surveyor No. 6344

Survey by:

Larry P. Gerstner — Engineering and Surveying 9 East Second Street, Suite A, Logan, Ohio 43138 (614) 385—4260

#### SURVEY DESCRIPTION OF 1950.72 FEET OF PROPERTY LINES FOR

#### RICHARD AND ETHEL CONGROVE

Situated in Perry Township, Hocking County, Ohio; being part of the Northeast quarter of Section 31 Bottom Tier, Township 12, Range 19; being three lines of the 13.98 acre Richard and Ethel Congrove property; and being more particularly described as follows:

Beginning at a damaged 3/4" OD iron pipe found at the Southeast corner of a 2.84 acre tract surveyed by registered surveyor no. 5179 and belonging to Randall and Rita Hardesty by deed reference Volume 207, Page 318, Hocking County Recorder's Office; thence with the East line of said Congrove property South 4 degrees 40 minutes 00 seconds West a distance of 701.53 feet to a damaged 1/2" iron pin found and passing 5/8" iron pins set at distances of 114.83 feet, 235.11 feet, 323.78 feet, and 409.71 feet;

thence with the South line of said Congrove property North 65 degrees 30 minutes 34 seconds West a distance of 815.77 feet to a 5/8" iron pin set and passing 5/8" iron pins set at distances of 243.05 feet, 421.14 feet, and 626.97 feet;

thence with the Southwest line of said Congrove property North 48 degrees 14 minutes 13 seconds West a distance of 433.42 feet to a damaged spike nail found in the center of County Road 36, Thompson Road, passing 5/8" iron pins set at distances of 149.64 feet and 339.25 feet, and being the end of 1950.72 feet long of property lines, subject to the easement of said County Road 36 and any other public or private easements of record.

The above 1950.72 feet long property lines survey is intended to describe part of the boundary of a 13.98 acre surveyed tract less exception as deeded to Richard N. and Ethel F. Congrove, deed reference Volume 118, Page 149, Hocking County Recorder's Office. This survey was based upon information obtained from tax maps, deed descriptions, previous surveys, existing monumentation, and an existing public road. The reference bearing for this survey is the May 5, 1986 survey by registered surveyor no. 6803 making the South line of this tract North 65 degrees 30 minutes 34 seconds West. Bearings are based upon an assumed meridian and are to denote angles only. All iron pins set by this survey are 5/8" by 30" and are capped by a 1-1/4" plastic identification cap stamped LPG-6344. The above described property was surveyed by Larry P. Gerstner, Ohio Registered Surveyor No. 6344, on September 13, 1997.

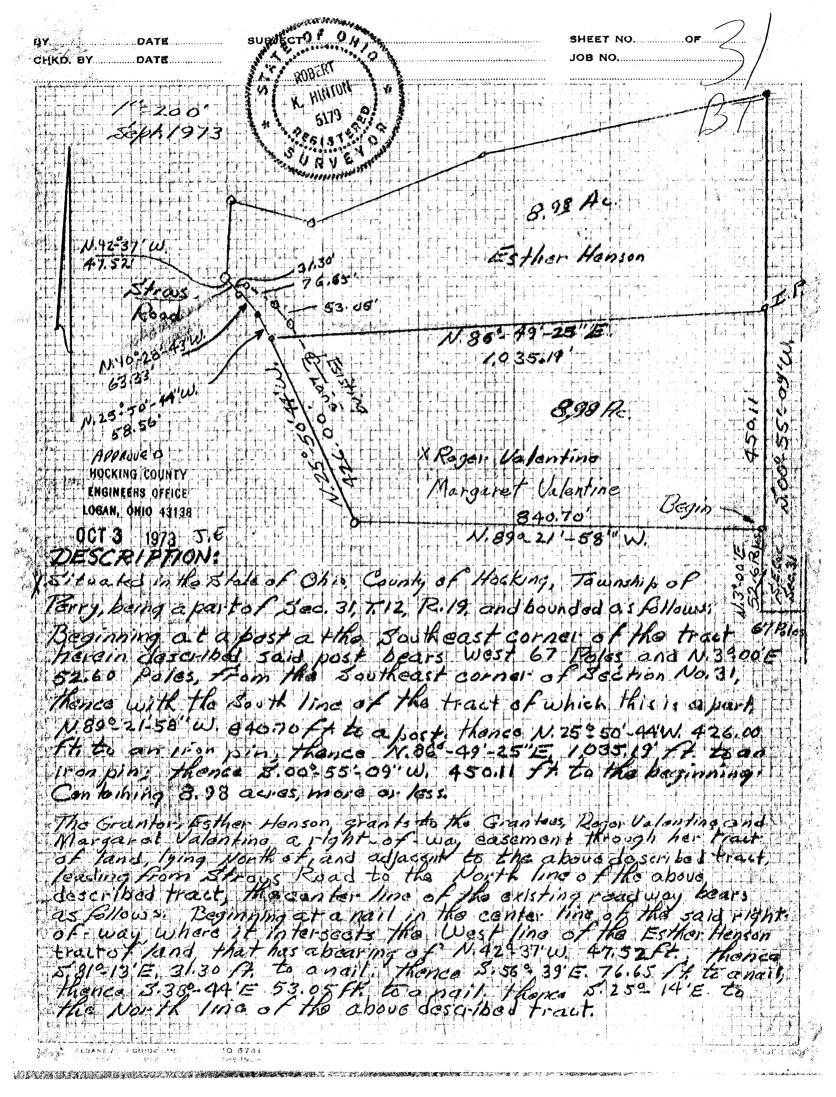
CONAL SURVINIONAL SURVINIONAL

Approved - Methomatically
Hocking County Engineer's office

8) 14 16 Date 9-17-97

Tany P. Deste

Survey by:
Larry P. Gerstner - Engineering and Surveying
9 East Second Street, Suite A, Logan, Ohio 43138 385-4260



BEING A PART OF THE NW/A OF SEC. 31, PERRYTWO. PERRY R-19W, HOCKTHE CO., OHTO MOTE: CITED BEAZINGS ARE BASED ON A PREYTON SURVEY AND ARE A OUY. Total 7.4288 Ac. LAUREVILLE B. 25FE VOL. 204, PG. 362 FOREST SECOUCIES X(36°00'07'E 1 ... 126.28 Selvi Ø 入()7'27'03"元 99.72 RYDOLE B. STEUUSE H 104.10A, PC. 205 VOI. 195, 56:513 557°50'ZA"E Ä 80.30 592.21 29:53 80% 306.64 22.27 7.4288 ACRES (TOTAL) O II (PT. OF VOL. 190, PG. 389, E VOL. 195, PG. A83) g 3.10 873 355 (5.072 AC., VILLAGE OF 8 LAUSELYTLLE) () りり 2635 18,33.M \$95.43 Y. XERR YOL.MI, SC. 258 D. RIDDLE FOREST SPRODUCTS VOL. 190, 56, 389 YOL. 195, 96.483 REFERENCES: COUNTY TAX SLATS SURVEYS OF RECORD 1880 PLAT RECORDS sexus 1000 Reduced Copy DEEDS (AS MOTED) = /2 - IDON PEN (S) W/ID CAK ZEON PIN (FD.) = IRON PIPE (FD.) Approved - Mathematically IRON STAKE (FD.) Hocking County Engineer's office

By 11 Lt Date 4-26-89 STOLE MOUNIENT (FD.) LE OF O PLAT PREPARED MICHAEL P APETL 19, 1989, BY: BERRY 10.7.803

#### DESCRIPTION OF SURVEY FOR DR. ZACHARY COMEAUX

Being a part of a tract of land last transferred in Vol. 190, Pg. 389, and Vol. 195, Pg. 483, Hocking Co. Deed Records, situated in the NW% of Sec. 31, Perry Twp., T-12N, R-19W, Hocking Co., Ohio, and being more particularly described as follows:

Beginning at an iron pin found on the north corporation line of the Village of Laurelville, said pin being referenced by a stone monument found on the NW corner of a 7.553 acre tract described in Vol. 197, Pg. 873, which bears N 86° 29' 53" W a distance of 592.21 ft.;

Thence with the southeasterly boundary of a 10.0 acre tract described in Vol. 204, Pg. 362 the following four (4) courses:

- 1) N  $50^{\circ}$  58' 44" E a distance of 318.05 ft. to an iron pin found;
- 2) S  $57^{\circ}$  50' 24" E a distance of 80.30 ft. to an iron pin found;
- 3) N  $17^{\circ}$  27' 03" E a distance of 99.72 ft. to an iron pin found;
- 4) N  $36^{\circ}$  00' 07" E a distance of 126.28 ft. to a point;

Thence, with a new line, S  $44^{\circ}$  19' 03" E, passing an iron pin set at 8.85 ft., going a total distance of 237.63 ft. to a point;

Thence S 38° 04' 04" W, passing an iron pin set at 19.13 ft., going a total distance of 267.38 ft. to an iron pin set on the north corporation line of the Village of Laurel-ville;

Thence, with said north line, S  $86^{\circ}$  29' 53" E a distance of 306.64 ft. to an iron pin found;

Thence, with the east corporation line of said Village of Laurelville, S  $3^{\circ}$  30' 07" W a distance of 355.07 ft. to an iron pin set;

Thence, with a new line, N 85° 18' 33" W, passing an iron pin found at 446.11 ft., going a total distance of 595.43 ft. to an iron stake found on the east right-of-way line of Laurel St.

Thence, with said east right-of-way line, N  $4^{\circ}$  38' 23" E a distance of 170.84 ft. to an iron pipe found;

Thence, continuing with said right-of-way line and an extension thereof, N  $40^{\circ}$  38' 58" W, passing an iron pin found at 176.00 ft., going a total distance of 218.63 ft. to an iron pin found;

Thence, N 50° 58' 50" E a distance of 22.27 ft. to the place of beginning, containing 7.4288 acres, more or less, of which 5.072 acres are within the corporation limits of the Village of Laurelville, and being subject to the right-of-way of St. Rt. No. 180 and all valid easements.

Cited bearings are based on a previous survey and are for the determination of angles only.

All iron pins described as being set are 1/2" X 30" with an attached plastic identification cap.

The above description is the result of an actual survey made by Michael P. Berry, Ohio Registered Surveyor No. 6803, on April 19, 1989.

Approved - Mathematically
Hocking County Engineer's office
By 111 Att. Date 4-26-89

Michael P. Berry #8803

BETHE A PART OF THE E/2 OF SEC. 31, PEDRY TWA. T-124, R-19W, MOCKENG CO., ONED

NOTE COMED BENEFIC WIRE ARBITRATUS ASSESSED AND ARE FOR THE DETICATIONAL

OF ANGLES ONLY. W. ÈG. NOLDAY VOK. 211, 86. 166 587° 52 27 E REFERENCES: 423.2 COUNTY TAX PLATS 2.2503 ACRES SUBLEYS OF RECORD 562°34121E DEEDS (AS NOVED) (ST. OF VOL. 211, PG. 166) W. ÉG. HOLDAY VOL. 211, 96.166 SUBDIVISION REGULATIONS WAIVED 218.39. PENDING HEALTH DEPT. APPROVAL LE COR. 1. PA AC. SC 84°07: 25 W \_ DATE 5-24-99 TRACT, VOL. 202, (SCALE: 1">100) 1.0273 Ac. 115.60 Approved - Mathematically Hocking County Engineer's Office PG. 305 O = 96"XXX" IXXX PIX(S) WIDCAD (St. OF VOL. G. EL. BRESS (.C) 3428 LOSZ = 0 211.80.166) BY A DATE 5-24-99 CONDITIONAL APPROVAL! VUL. 202, 96.305 -DEAN-HOCKING COUNTY TRAMSFER Not to be used as HEALTH DEPT. separate building site or Date 5-27-99 WAM transferred as an independent parcel in the future without Planning Commission and/or Health Department approval For 1-0273 Ac Tract PLAT PRESENTALEY MADE MAY 14 1999 BY:

#### **DESCRIPTION OF 1.0273 AC. TRACT**

Being a part of the tract of land last transferred in Vol. 211, Pg. 166, Hocking Co. Deed Records, situated in the E 1/2 of Sec. 31, Perry Twp., T-12N, R-19W, Hocking Co., Ohio, and being more particularly described as follows:

Beginning at an iron pipe found on the NE corner of the 1.104 Ac. tract described in Vol. 202, Pg. 305;

Thence, with a series of new lines the following three (3) courses:

- 1) S 85 degrees 00' 27" E a distance of 217.00 ft. to an iron pin set;
- 2) S 4 degrees 09' 59" W a distance of 204.03 ft. to an iron pin set;
- 3) N 85 degrees 30' 46" W a distance of 219.64 ft. to an iron pipe found on the SE corner of the previously cited 1.104 Ac. tract;

Thence, with the east line of said tract, N 4 degrees 54' 23" E a distance of 205.94 ft. to the place of beginning, containing 1.0273 acres, more or less, and being subject to all valid easements.

Cited bearings were arbitrarily assigned and are for the determination of angles only.

All iron pins described as being set are 5/8" X 30" with an attached plastic identification cap.

The above description is the result of an actual survey made by Michael P. Berry, Ohio Registered Surveyor No. 6803, on May 14, 1999.

Approved - Mathematically Hocking County Engineer's Office

DATE 5-24-99
CONDITIONAL APPROVAL/
TRANSFER Not to be used as separate building site or transferred as an independent parcel in the future without Planning Commission and/or Health Department approval

Michael P. Berry

APPROVED COUNTY
HEALTH DEPT.

#6803

Date 5-11-99 KRM

#### **DESCRIPTION OF 2.2503 AC. TRACT**

Being a part of the tract of land last transferred in Vol. 211, Pg. 166, Hocking Co. Deed Records, situated in the E 1/2 of Sec. 31, Perry Twp., T-12N, R-19W, Hocking Co., Ohio, and being more particularly described as follows:

Beginning at an iron pipe found on the NE corner of the 1.104 Ac. tract described in Vol. 202, Pg. 305;

Thence, with the north line of said 1.104 Ac. tract, N 85 degrees 01' 32" W, passing an iron pipe found at 203.98 ft., going a total distance of 218.39 ft. to a point in the center of Co. Rd. No. 36;

Thence, with the center of said county road, N 10 degrees 41' 46" E a distance of 75.52 ft. to a point;

Thence leaving Co. Rd. 36 and with new lines the following six (6) courses:

- 1) S 82 degrees 34' 12" E, passing an iron pin set at 14.00 ft., going a total distance of 106.25 ft. to an iron pin set;
  - 2) N 9 degrees 28' 58" E a distance of 126.30 ft. to an iron pin set;
  - 3) S 87 degrees 52' 27" E a distance of 428.26 ft. to an iron pin set;
  - 4) S 5 degrees 04' 04" W a distance of 219.67 ft. to an iron pin set;
  - 5) N 84 degrees 07' 25" W a distance of 115.60 ft. to an iron pin set;
- 6) N 85 degrees 00' 27" W a distance of 217.00 ft. to the principal place of beginning, containing 2.2503 acres, more or less, and being subject to the right-of-way of Co. Rd. 36 and all valid easements.

Cited bearings were arbitrarily assigned and are for the determination of angles only.

All iron pins described as being set are 5/8" X 30" with an attached plastic identification cap.

The above description is the result of an actual survey made by Michael P. Berry, Ohio Registered Surveyor No. 6803, on May 14, 1999.

Approved - Mathematically Hocking County Engineer's Office

BY 31/2 DATE 5-24-99

SUBDIVISION REGULATIONS WAIVED PENDING HEALTH DEPT. APPROVAL

BY 11 DATE 5-24-91

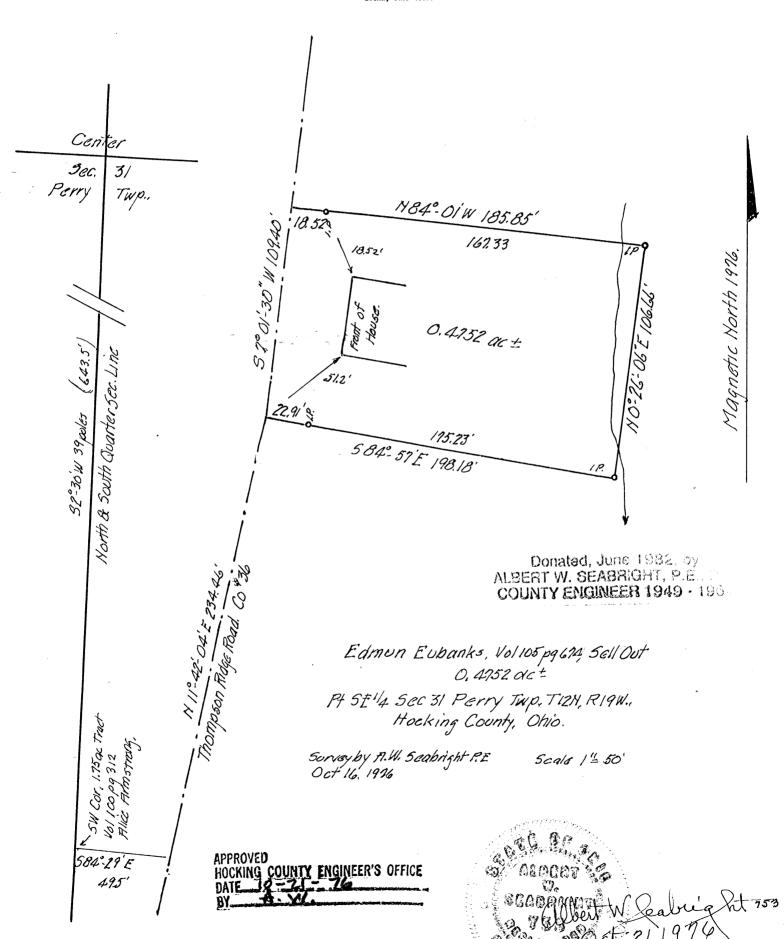
Michael P. Berry

#6803

APPROVED LOGAN-HOCKING COUNTY

5-27-99 KEA

ALBERT W. SEABRIGHT, P.E.
104 NORTH STREET
LOGAN, ONIO 45135



Perry 31 B.T.

EDMUN EUBANKS Sell-Out 0.4752 Acres
Pt. SEL Sec. 31, Perry Twp., Tl2N, R19W
Hocking County, Ohio

Being a part of the Southeast Quarter of Section 31, Perry Township, T12N, R19W, Hocking County and State of Ohio, and further described as commencing at a point on the North and South Quarter Section line of said Section 31, and being the Southwest corner of the 1-3/4 acre tract of Alice Armstrong, reference Volume 100, Page 312, Hocking County Deed Record; thence South 84 degrees - 29 minutes East 49.5 feet to a point in the center line of Thompson Ridge Road, County Number 36; thence on said center line, North 11 degrees - 42 minutes - 04 seconds East 234.46 feet to the place of beginning for the tract herein conveyed; thence leaving said road South 84 degrees - 57 minutes East 198.18 feet to an iron pin set on the west bank of the creek and passing an iron pin at 22.91 feet, the southeast corner of the house bears northeasterly 51.2 feet; thence North 0 degrees -26 minutes - 06 seconds East 106.66 feet to an iron pin set on the east bank of said creek; thence North 84 degrees - 01 minutes West 185.85 feet to the said center line of the road and passing an iron pin at 167.33 feet, the northwest corner of the house is southeasterly 18.52 feet; thence on said center line South 7 degrees - 01 minutes - 30 seconds West 109.40 feet to the place of beginning, and containing 0.4752 acres, more or less, but subject to the rights of said county road.

This description was prepared by Albert Seabright from survey made by him October 16, 1976.

#### VISTA SURVEYING SERVICES, INC. 20525 Buena Vista Road Rockbridge, Ohio 43149

PERRY 31 B.T.
1.104AL.

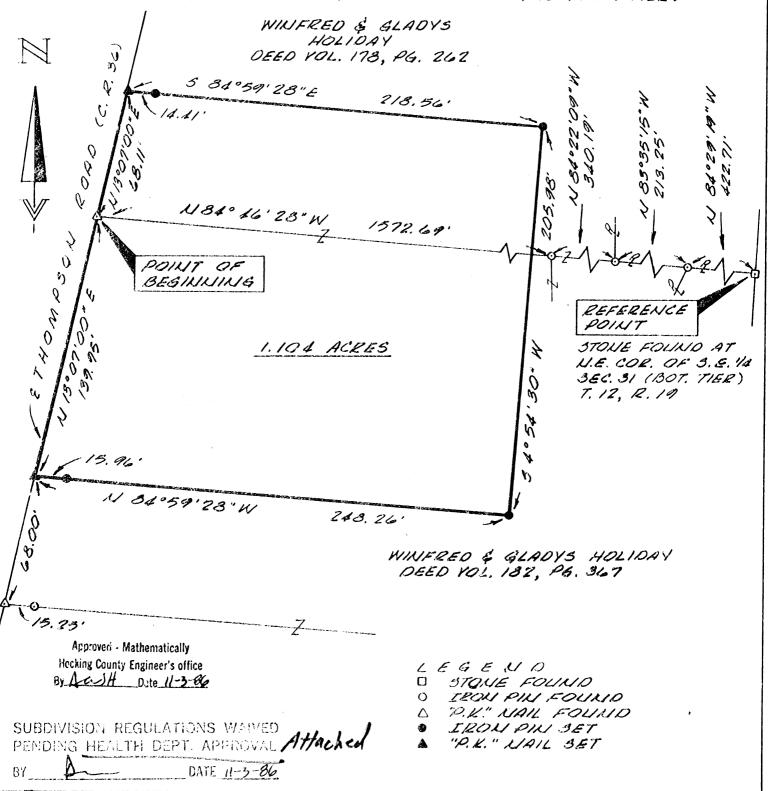
Southeastern Ohio (614) 969-4101

Central Ohio (614) 442-0202

#### PLAT OF SURVEY

SITUATED IN THE STATE OF OHIO, COUNTY OF HOCKING, TOWNSHIP OF PERRY, AND BEING A PART OF A 17.00 ACRE PARCEL OF LAND AND A 13.971 ACRE PARCEL OF LAND LOCATED IN SECTION 31, TOWNSHIP 12, RANGE 19, AS CONVEYED TO WINFRED AND GLADYS HOLIDAY IN DEED VOLUME 178, PAGE 262 AND DEED VOLUME 182, PAGE 367, ALL RECORDS OF THE RECORDER'S OFFICE, HOCKING COUNTY, OHIO.

\* (BOTTOM TIER)



The bearing system for this plat is based on a 13.971 acre parcel of land as conveyed to Winfred and Gladys Holiday in Deed Volume 182, Page 367.

I hereby certify that this plat was prepared from an actual field survey of the premises in Oct. of 1986 and from existing public records and that said plat correctly shows the limits of the parcel to be conveyed.

All iron pins (I.P.) set are 3/4 inch diameter iron pipe with plastic identification caps unless otherwise stated.

This certification was prepared by me on this day of Nov., 1986.

0 25 50 100 SCALE: 1"=50"

Jerry L. Cassell, Reg. Surveyor No. 6378

#### LEGAL DESCRIPTION

Situated in the State of Ohio, County of Hocking, Township of Perry, and being a part of a 17.00 acre parcel of land and a 13.971 acre parcel of land located in Section 31 (bottom tier), Township 12, Range 19, as conveyed to Winfred and Gladys Holiday (hereinafter referred to as "Grantor") in Deed Volume 178, Page 262 and Deed Volume 182, Page 367, all records of the Recorder's Office, Hocking County, Ohio and being more particularly described as follows:

Commencing for reference at a stone found, said stone being the northeast corner of the southeast quarter of Section 31, Township 12, Range 19;

Thence along the northerly line of the southeast quarter of Section 31 the following four (4) courses:

- 1) N 84° 29' 19" W a distance of 422.71 feet to an iron pin found;
- 2) N 83° 35' 15" W a distance of 213.25 feet to an iron pin found;
- 3) N 84° 22' 09" W a distance of 340.19 feet to an iron pin found;
- 4) N 84° 46' 28" W a distance of 1572.69 feet to a "P.K." nail found, said "P.K." nail being in the center of Thompson Road (County Road 36), on the Grantor's westerly property line and the true <u>POINT OF BEGINNING</u> for the parcel herein described;

Thence N 13° 07' 00" E along the center of Thompson Road and the Grantor's westerly property line a distance of 68.11 feet to a "P.K." nail set, said nail being the northwesterly corner of the parcel herein described;

Thence through the Grantor's lands the following three courses:

- 1) S 84° 59' 28" E a distance of 218.56 feet to an iron pin set (passing an iron pin set at 14.41 feet);
- 2) S 4° 54' 30" W a distance of 205.98 feet to an iron pin set;

3) N 84° 59' 28" W a distance of 248.26 feet to a "P.K." nail set (passing an iron pin set at 232.30 feet) in the center of Thompson Road and the Grantor's westerly property line, said "P.K." nail being the southwesterly corner of the parcel herein described;

Thence N 13° 07' 00" E along the Grantor's westerly property line and the center of Thompson Road a distance of 139.95 feet to the point of beginning, containing 1.104 acres, more or less, and subject to all legal easements and rights of way of record.

The bearing system for this description is based on a 13.971 acre parcel of land as conveyed to Winfred and Gladys Holiday in Deed Volume 182, Page 367.

All iron pins set are 3/4 inch diameter iron pipe with plastic identification caps unless stated otherwise.

This description was prepared on Nov. 3, 1986 by Jerry L. Cassell, Registered Surveyor No. 6378 for Vista Surveying Services, Inc. and is based on an actual field survey of the premises and existing public records.

Approved - Mathematically
Hocking County Engineer's office
By H Date H-3-86

SUBDIVISION REGULATIONS WAIVED
PENDING HEALTH DEPT. APPROVAL Affached

BY DATE 11-3-86

# LOGAN-HOCKING COUNTY GENERAL HEALTH DISTRICT

# Building – Mobile Home Location Permit No. 131-86

IDENTIFICATION Name Address City State Zip Phone
OWNER O. Bruce Burson POBOX 456 Laurelville C
CONTRACTOR W. W. Holiday Box 257 Laurelville O
SEWAGE INSTALLER W. W. Holiday Box 257 Loure Ville
WELL DRILLER Smith 1) rilling
LOCATION: Township Perry Section 31 Co. Rd 36 Twp. Rd.
State Rd Lot No Sub
TYPE OF IMPROVEMENT: Family Dwelling, Mobile Home House
No. BedroomsType Of Water Supply
Type Of Sewage Disposal System 1000 gal. Septic tank & 300 lin ft. lenck
Sewage Permit No. 140 - 86 Well Permit No
THIS PERMIT MUST BE DISPLAYED IN A CONSPICUOUS PLACE ON THE ABOVE MEN-
TIONED PROPERTY UNTIL THE COMPLETION OF THIS PROJECT. THE OWNER OF SAID
PROPERTY HAS AGREED TO ABIDE BY THE SANITARY REGULATIONS OF THE BOARD
OF HEALTH.

Issued By Raymond Sill, Sanitarian Property Owner

Logan-Hocking County DISTRICT HEALTH DEPARTMENT, Logan , Ohio
PERMIT - SEMAGE DISPOSAL
This is to certify that 0. Bruce Burson
is hereby granted a permit for the <u>installation</u> (installation, cleaning, changing)  of <u>sewage disposal system</u> on the (sewage tank, privy or sewage disposal system)
property located at Perry Township - Section #31 County Rd. #36
AND OWNED BY O. Bruce Burson
This permit is issued upon the condition that all work will be carried out according to the legal provisions regulating the installation and operation of privies, privy vaults, severage, and sewage disposal equipment It may be revoked at any time for failure to comply with the orders and regulations of the Board of Health. The permit expires in 90 days or automatically upon the completion of the work for which it is issued.
PERMIT NO. 140-86
ISSUED 11/04/86 Raymond Sill, Sanitarian  XXXXXXXXXXXXXXXXXXXXXXXXXXXXXXXXXXX
DOOR BUTG DEPART CONSDICTIONS VON SUR DREWISES THERE THE WORK IS TO BE DONE

POST THIS PERMIT CONSPICUOUSLY ON THE PREMISES THERE THE WORK IS TO BE DONE

This permit requires final inspection and approval before the sewage disposal system is covered with earth.

# LOGAN-HOCKING COUNTY GENERAL HEALTH DISTRICT BUILDING PERMIT NO.131-86

IDENTIFICATION	NAME	ADDRESS	CITY	STATE ZIP	PHONE		
SEWAGE INSTALLER	O. Bruce Burson P.O. W.W. Holiday Box 257 W.W. Holiday box 257 Smith Drilling	Lau Lau	relville, relville,	0			
LOCATION: TOWNSHIP Perry SECTION 31 CO.RD. #36							
TWP.RD.	STATE RD.	LOT	10. x	SUB. X			
DIRECTIONS: 15 MILE (S) FROM THE INTERSECTION OF #36 - CO.Rd RD., NO. SR 56 AND							
	., NO ON THE $\underline{\mathtt{E}}$						
TYPE OF IMPROVEMENT: FAMILY DUELLING, MOBILE HOME X HOUSE							
NO. OF BEDROOMS 2 TYPE OF WATER SUPPLY							
TYPE OF SEWAGE DISPOSAL SYSTEM 1000 gal. septic tank & 300 lin. ft. leach field							
LEACHING ABILITY OF THE SOIL SEWAGE PERMIT NO. 140-86 WELL PERMIT NO.							
EASEMENT FOR OFF LOT DISCHARGE							
THIS PERMIT WILL BE DISPLAYED IN A CONSPICUOUS PLACE ON THE ABOVE MENTIONED PROPERTY UNTIL THE COMPLETION OF THIS PROJECT. THE OWNER OF SAID PROPERTY HAS AGREED TO ABIDE BY THE SANITARY REGULATIONS OF THE BOARD OF HEALTH.							
ISSUED BY Raymond	Sill, Sanitarian	0. Bruce	Burson PROPERTY	OUNER			
DATE Nov. 4, 19	86	Raymond Sill, Sanitarian					
		HEX	LXXXXXXXXXXXXXXXXXXXXXXXXXXXXXXXXXXXXX	SSIONER			

SERVE A PART OF THE SE'N OF SEE. 31, PERRY TUD, T-12M, R-PW, MOCKETICO CO., OHEO WHO EXAMPLE TO HOTHER WASHED BY SON ON BHORES VAISABLES ASSESTED BY SHE SON Approved - Mathematically Hocking County Engineer's Office 584° 34 25 E BY 10+0 DATE 5-24-99 1990.29 SUBDIVISION REGULATIONS WAIVED 2272220000 PENDING HEALTH DEPT. APPROVAL NE COE. OF THE SEL DATE 5-24-99 OF SEC. 31, T-12x1, Q'-PW COUNTY THE PLATS SUBJECTS OF RECORD LESTON CAS ROTERA W. EC. HOLLDAY APPROVED VOL. 21, PG. 164 LOGAN-HOCKING COUNTY HEALTH DEPT. Date 5-27-99 tech (8A. 33 25 E X 24' 32 31E AZA.6A 77.73 432.41 X(29° 22'07'E 1373· WATE 118.16 A.0700 Acx 入(23°40'02元-CST. OF VOL. 211, 69.9c 2.481 Acz (Pt. 0= VOL. 211, PE. 166) Ro. 166) N(24°05'09'Z) GR.B (SCACE 1=100) 2672°31'45'W 0 = 80, ×30, 7500 BM(P) A-19.31 CAS CZ/W (ED.) 4. ED. 12501 56° Aa OT W 20x. 32. 35. 1 BAM SERVE MORE CHARGED THAT MAY 14, 1999, BY MICHAEL P BERRY S-6803

#### **DESCRIPTION OF 4.0700 AC. TRACT**

Being a part of a tract of land last transferred in Vol. 211, Pg. 166, Hocking Co. Deed Records, situated in the SE 1/4 of Sec. 31, Perry Twp., T-12N, R-19W, Hocking Co., Ohio, and being more particularly described as follows:

Beginning, for reference, at a point on the north line of said SE 1/4, said point being referenced by the NE corner of the SE 1/4 which bears S 84 degrees 34' 25" E a distance of 1990.29 ft.;

Thence S 5 degrees 24' 35" W a distance of 513.14 ft. to an iron pin set, said pin being the principal place of beginning for the tract herein described;

Thence with a series of new lines the following three (3) courses:

- 1) N 84 degrees 33' 25" E a distance of 424.64 ft. to an iron pin set;
- 2) S 25 degrees 52' 13" W a distance of 305.92 ft. to an iron pin set;
- 3) S 68 degrees 49' 07" W a distance of 479.31 ft. to an iron pin set;

Thence, with the north line of the tract described in Vol. 136, Pg. 405 and an extension thereof, N 72 degrees 31' 45" W, passing an iron pipe found at 565.01 ft., going a total distance of 582.21 ft. to a point in the center of Co. Rd. No. 36;

Thence, with the center of said Co. road, N 24 degrees 05' 09" E a distance of 69.18 ft. to a point;

Thence leaving Co. Rd. 36 and with new lines the following three (3) courses:

- 1) S 73 degrees 43' 51" E, passing an iron pin set at 18.95 ft., going a total distance of 579.43 ft. to a point, said point being referenced by an iron pin set which bears S 20 degrees 11' 37" W a distance of 8.35 ft.;
  - 2) N 20 degrees 11' 37" E a distance of 278.99 ft. to an iron pin set;
- 3) N 24 degrees 32' 31" E a distance of 77.73 ft. to the principal place of beginning, containing 4.0700 acres, more or less, and being subject to the right-of-way of Co. Rd. 36 and all valid easements.

Cited bearings were arbitrarily assigned and are for the determination of angles only.

All iron pins described as being set are 5/8" X 30" with an attached plastic identification cap.

The above description is the result of an actual survey made by Michael P. Berry, Ohio Registered Surveyor No. 6803, on May 14, 1999.

Approved - Mathematically Hocking County Engineer's Office

SUBDIVISION REGULATIONS WAIVED

AW DATE 5-24-99

PENDING HEALTH DEPT. APPROVAL

BY Au DATE 5-24-99

Michael P. Berry

#6803

LOGAN-HOCKING COUNTY
HEALTH DEPT.

Date 5-27-99 1000

#### **DESCRIPTION OF 2.481 AC. TRACT**

Being a part of a tract of land last transferred in Vol. 211, Pg. 166, Hocking Co. Deed Records, situated in the SE 1/4 of Sec. 31, Perry Twp., T-12N, R-19W, Hocking Co., Ohio, and being more particularly described as follows:

Beginning, for reference, at a point on the north line of said SE 1/4, said point being referenced by the NE corner of the SE 1/4 which bears S 84 degrees 34' 25" E a distance of 1990.29 ft.;

Thence S 5 degrees 24' 35" W a distance of 513.14 ft. to an iron pin set;

Thence, S 24 degrees 32' 31" W a distance of 77.73 ft. to an iron pin set, said pin being the principal place of beginning for the tract herein described;

Thence with new lines the following two (2) courses:

- 1) S 20 degrees 11' 37" W a distance of 278.99 ft. to a point, said point being referenced by an iron pin set which bears S 20 degrees 11' 37" W a distance of 8.35 ft.;
- 2) N 73 degrees 43' 51" W, passing an iron pin set at 560.48 ft., going a total distance of 579.43 ft. to a point in the center of Co. Rd. No. 36;

Thence, with the center of said Co. road, N 23 degrees 40' 02" E a distance of 69.96 ft. to a point;

Thence leaving Co. Rd. 36 and with new lines the following three (3) courses:

- 1) S 73 degrees 14' 47" E, passing an iron pin set at 20.75 ft., going a total distance of 140.92 ft. to an iron pin set;
  - 2) N 29 degrees 22' 07" E a distance of 118.16 ft. to an iron pin set;
- 3) S 86 degrees 25' 55" E a distance of 432.41 ft. to the principal place of beginning, containing 2.481 acres, more or less, and being subject to the right-of-way of Co. Rd. 36 and all valid easements.

Cited bearings were arbitrarily assigned and are for the determination of angles only.

All iron pins described as being set are 5/8" X 30" with an attached plastic identification cap.

The above description is the result of an actual survey made by Michael P. Berry, Ohio Registered Surveyor No. 6803, on May 14, 1999.

Approved - Mathematically Hocking County Engineer's Office

SUBDIVISION REGULATIONS WAIVED PENDING HEALTH DEPT. APPROVAL

BY Jy Aw DATE 5-24-99

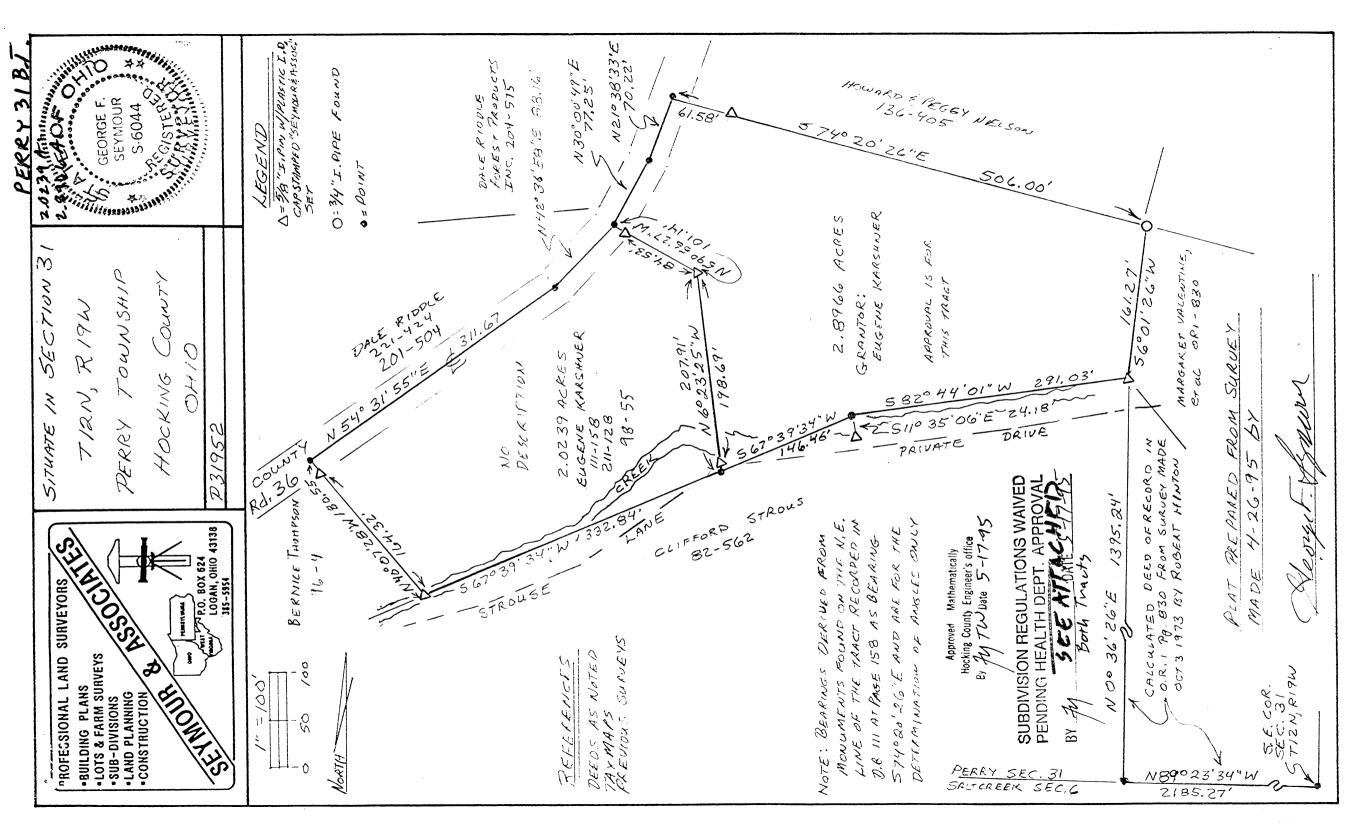
DATE 5-24-99

Michael P. Berry

APPROVED
LOGAN-HOCKING COUNTY
HEALTH DEPT

#6803

Date 5-17-99 Ken



#### EXHIBIT "A"

Being a part of the tract of land that is now or formerly in the name of Eugene Karshner as recorded in Deed Book 111 at page 158 and Deed Book 211 at page 128, Hocking County Recorder's Office, said tract being situated in Section 31, T12N, R19W, Perry Township, Hocking County, State of Ohio and being more particularly described as follows:

Beginning, for reference, at what is taken to be the southeast corner of Section 31;

Thence along a line as per Deed of record in Official Record 1 at page 830 calculated from a survey made October 3, 1973 by Robert Henton the following two courses:

[1] North 89 degrees 23 minutes 34 seconds West a distance of 2185.27 feet to a point, and;

[2] North 00 degrees 36 minutes 26 seconds East a distance of 1395.24 feet to a 5/8" X 30" iron pin with a plastic identification cap set on the grantor's southeast corner and the principal place of beginning for the tract herein described;

Thence along the grantor's south line the following two courses:

[1] South 82 degrees 44 minutes 01 second West a distance of 291.03 feet to a point being referenced by a 5/8" X 30" iron pin with a plastic identification cap set which bears South 11 degrees 35 minutes 06 seconds East a distance of 24.18 feet, and;

[2] South 67 degrees 39 minutes 34 seconds West a distance of 146.46 feet to a point

Thence leaving the grantor's south line and with a new line through the grantor's land the following two courses:

[1] North 06 degrees 23 minutes 25 seconds West, passing through a 5/8" X 30" iron pin with a plastic identification cap set at 9.22 feet, going a total distance of 207.91 feet to a 5/8" X 30" iron pin with a plastic identification cap set, and;

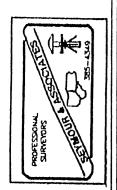
plastic identification cap set, and;
[2] North 59 degrees 56 minutes 27 seconds West, passing through a 5/8" X 30" iron pin with a plastic identification cap set at 84.53 feet, going a total distance of 101.14 feet to a point in the center of County Road No. 36 and on a northwesterly line to the grantor;

Thence along the center of said road and the grantor's line the following two courses:

[1] North 30 degrees 00 minutes 49 seconds East a distance of 77.25 feet to a point, and;

[2] North 21 degrees 38 minutes 33 seconds East a distance of 70.22 feet to a point being the grantor's most northerly corner;

Thence leaving the center of said road and along a northerly line to the grantor, South 74 degrees 20 minutes 26 seconds East, passing through a 5/8" X 30" iron pin with a plastic identification cap set at 61.58 feet, going a total distance of 506.00 feet to a 3/4" iron pipe found on the grantor's northeast corner;



#### EXHIBIT "A"

Thence along the grantor's east line, South 06 degrees 01 minute 26 seconds West a distance of 161.27 feet to the principal place of beginning, containing 2.8966 acres, more or less, and subject to the right of way of County Road No. 36 and all easements of record.

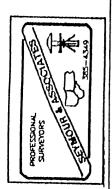
All 5/8" X 30" iron pins with plastic identification caps set are stamped "Seymour & Associates".

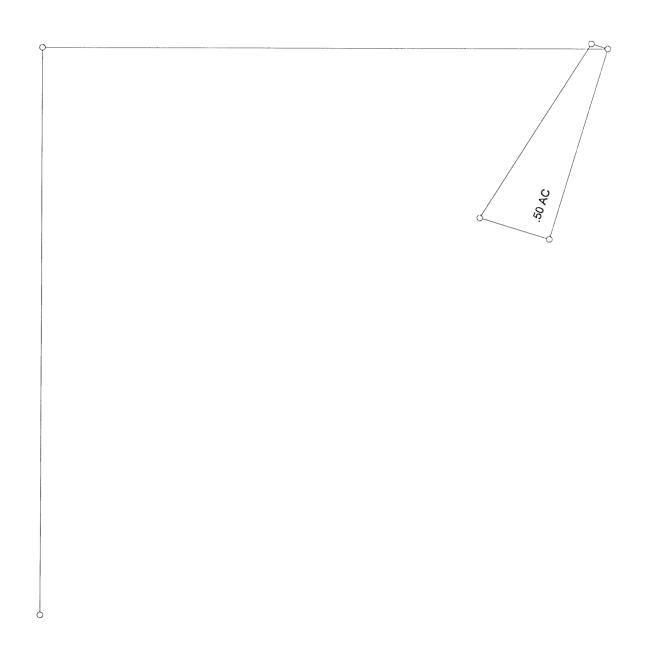
The bearings used in the above described tract were based on monuments found on the northeast line of the tract recorded in Deed Book 111 at page 158 as bearing South 74 degrees 20 minutes 26 seconds East and are for the determination of angles only.

The above described tract was surveyed by George F. Seymour, Ohio Professional Surveyor No. 6044, April 26, 1995.

Approved Mathematically Hocking County Engineer's office My TW Date 5-17-95

SUBDIVISION REGULATIONS WAIVED PENDING HEALTH DEPT. APPROVAL SEE ATTACHED





118 + (D+ 699) 128429.94 4 679 055 X 15.565 AN x p + 280,381 7 20,391 -0= 15.562921 - 20,291 + 2x 310'A3 16'029 0 = 084/c -051: Ct + 2×5881. 60761 = 1014+x + X51.94 68511 C-15// 5100 10442 x Lund 0646 C 986# 80'811 7630 € \$511.0 m58864.= 6.60€ 0655 0752 16100= 11988 × 36100 0655 = 8 PX 148 96. 66-501 01-51 50311 261901= 0.85 80.811 9.811 a 01566

830.81 .93852. .34857 to Dotornino 886,53 こり ナニカ 190-13 13 11 19-13 12 a - 1B. 62-24

N23-58 E 607.89 40621 91318 E246.93 555.48 N N62-24W 278.64 46330 88620 N129.09 246.93 W. N62-24W 278.64 N6330 88620 N684.57 EQW O.

 $\frac{c}{a} = \frac{\lim_{s \to 0} 93.38}{\lim_{s \to 0} 62.24}$   $\frac{1 \lim_{s \to 0} 93.38}{13.28}$   $\frac{913.28}{88620}$  684.51

Perry 3/87.

McClelland & Sharpe (Ray Karshner Land) Pt. Lot 1, Section 31, Ferry Twp., Hocking County, Ohio

-45 -----

Being a part of Lot 1, Section 31, Ferry Township, T.12N. R19W, Hocking County, and State of Ohio, and being more particularly described as follows: Commencing at the Southwest corner of said Lot 1 as now marked by an iron pin; thence North with the West line of said Section 31, a distance of 883.59 feet; thence East 880.81 feet to assecond iron pin set in the west right of way line of the State Highway from South Perry to Laurelville, said second iron pin being the beginning mark for the tract herein conveyed; thence North 78 degrees - 03 minutes West 27.15 feet to an iron pin, an 18" Sycamore bears South 35 degrees - OOmminutes West 7.9 feet; thence South 32 degrees - 26 minutes West 321.78 feet to an iron pin; thence South 73 degrees - 04 minutes East 113.08 feet to an iron pin set in the said west right of way line of the State Highway; thence with said West right of way line North 16 degrees - 52 minutes East 310.01 feet to the beginning mark, containing 0.50 Acres, more or less.

COUNTY ENGINEER 1949 - 1964

PERRYJIBT Frac 1 Pt. 40 Ac.

.40 AC \Q'

Pirkaway Co Hocking co.

& Frac 1

Eugene Kantonew Som. Ray Kanahres 431 Pt lot I setting 31 Comptup. B. T Being a part of Lot 1, Section 31, Pury Township Tiz N; R.19W, Hocking Vouly and State of Why, and more particularly described as follows: Commercing at the Southburst corner of Sand lot 1, There World wil the West line of Said Scatter, 31, a dislance of 1318.49 It; there (East 1033.61 It to a second pins) said saind inn pin being the place of beginning for the state from Conthers of the State Highway the center of the State Highway have Smith Printed Pr from South Perry to Laurebolk; there will the Centerlain of said Mingliney, North 16° 04' East 112.60' to a seemed applies; there North 15°- 37' West 157.21 / To One tean pen and also passing on him pen at 23.93 lt them South 140-23 West 112/55 yt & on him pin; Ember Home South 15-37' East 133.28 / 4 the place of beginning, intaining . 40 acres, of which Gos dais the withing the right of way of the said Highway.

Donated, June 1982, by LEERT W. SEABRIGHT, P.E., P.C COUNTY ENGINEER 1949 - 1964

PERRY 31

#### DESCRIPTION OF SURVEY FOR LES RIFE

#### TRACT "1"

Being a part of a tract of land last transferred in Vol. 214, Pg. 176, situated in the W 1/2 of the NW 1/4 of Sec. 31, Perry Twp., T-12N, R-19W, Village of Laurelville, Hocking Co., Ohio, and being more particularly described as follows:

Beginning at an iron pin previously set on the SE corner of the 2.7269 Ac. tract described in Vol. 214, Pg. 176;

Thence, with the south line of said tract, N 86 degrees 31' 17" W a distance of 192.33 ft. to an iron pin set;

Thence, with a new line, N 4 degrees 04' 30" E a distance of 132.98 FT. to an iron pin set;

Thence N 73 degrees 04' 20" E a distance of 203.73 ft. to a point on the east corporation line of the Village of Laurelville;

Thence, with said corporation line, S 3 degrees 28' 43" W a distance of 204.01 ft. to the place of beginning, containing 0.7407 acre, more or less, and being subject to all valid easements.

All iron pins described as being set are 5/8" X 30" with an attached plastic identification cap.

All iron pins described as being previously set are 1/2" X 30" with an attached plastic identification cap.

Cited bearings are based on the bearing system of the 2.7269 Ac. tract described in Vol. 214, Pg. 176.

The above description is the result of an actual survey made by Michael P. Berry, Ohio Registered Surveyor No. 6803, on July 31, 1995.

> Approved Mathematically Hocking County Engineer's office

Jy Aw Date 1-18-95 pending Laurelville Village Approval

Michael P. Berry

#### DESCRIPTION OF SURVEY FOR LES RIFE

#### TRACT "2"

Being a part of a tract of land last transferred in Vol. 190, Pg. 389, and Vol. 195, Pg. 483, Hocking Co. Deed Records, situated in the E 1/2 of the NW 1/4 of Sec. 31, Perry Twp., T-12N, R-19W, Hocking Co., Ohio, and being more particularly described as follows:

Beginning at an\_iron pin previously set on the SE corner of the 2.7269

Ac. tract described in Vol. 214, Pg. 176; Thence, with the east corporation line of the Village of Laurelville, N 3 degrees 28' 43" E a distance of 204.01 ft. to a point;

Thence, with a new line, N 73 degrees 04' 20" E a distance of 108.94

ft. to an iron pin set;

Thence S 3 degrees 28' 43" W a distance of 242.00 ft. to an iron pin set; Thence, N 86 degrees 31' 17" W a distance of 102.11 ft. to the place of beginning, containing 0.5227 acre, more or less, and being subject to all valid easements.

All iron pins described as being set are 5/8" X 30" with an attached plastic identification cap.

All iron pins described as being previously set are 1/2" X 30" with an attached plastic identification cap.

Cited bearings are based on the bearing system of the 2.7269 Ac. tract

described in Vol. 214, Pg. 176,.

The above description is the result of an actual survey made by Michael P. Berry, Ohio Registered Surveyor No. 6803, on July 31, 1995.

> Approved Mathematically Hacking County Engineer's office

yAW .... 9-18-95 ending Village O+ Laurelville Michael P. Berry

#### DESCRIPTION OF 30.0 FT. WIDE EASEMENT

Being a non-exclusive 30.00 ft. wide easement for the purpose of ingress & egress across the 2.7269 Ac. tract described in Vol. 214, Pg. 176, and across part of a tract described in Vol. 195, Pg. 483, situated in Sec. 31 of Perry Twp., T-12N, R-19W, Hocking Co., Ohio. The centerline of said easement is described as follows:

Beginning atoa point on the east right-of-way of Laurel St. of the village of Laurelville, said point being referenced by an iron pin found on the SW corner of the 0.46 Ac. tract described in Vol. 204, Pg. 472, which bears N 4 degrees 36' 01" E a distance of 15.00 ft.;

Thence with said easement centerline the following seven: (7) courses:

- 1) S 85 degrees 27' 02" E a distance of 199.45 ft. to a point; 2) S 86 degrees 15' 15" E a distance of 204.92 ft. to a point;
- 3) N 81 degrees 06' 33" E a distance of 44.39 ft. to a point;
- 4) N 69 degrees 23' 15" E a distance of 70.99 ft. to a point;
- 5) N 74 degrees 42' 09" E a distance of 75.53 ft. to a point; 6) N 81 degrees 00' 55" E a distance of 73.58 ft. to a point;
- 7) N 85 degrees 24' 23" E a distance of 52.10 ft. to a point of termination.

The above description is the result of an actual survey made by Michael P. Berry, Ohio Registered Surveyor No. 6803, on July 31, 1995.

# Seymour-Shaw & Associates, Inc.

	Consulting Engineers & Surveyors	
WILLIAM R. SHAW, P.E. GEORGE F. SEYMOUR, P.S.	PHONE 614 - 385-4349	615 WALHONDING AVE. LOGAN, OHIO 43138
\displaystyle \( \sigma_{\cutoff} \)		
	Nuson R. 92-189	그 그 그 그는 그는 생님이 있는데 현존 하장되셔졌다.
MM. CURNER 58037 05820 29.	0 5 Mous 5 06	151, 351 - 183.55
1. 1. 1. 1. 1. 1. 1. 1. 1. 1. 1. 1. 1. 1	\$40 30 \$60 30	32 20 mg
	, S.	
	3125 ACRE	Sec. 31
	RAYMOND HUGGINS	
/" = 50	Name of Street	
O = ZÁÓN PINS POUND	104 22 14 15 7 30	Joern.
	100.75.1140	And the second s
PART OF THE SOUTHWE. SECTION 30 AND PART		(B 6 6 9 )
QUARTER OF SECTION		
PERRY TOWNSHIP, HOC	KING COUNTY,	
STATE OF O	JH10	
SUPERVISION OF THE P	THAT AN ACTUAL SURVEY WAS MADE MEMISES SHOWN NEREON ON THE 17th PA	var apeib
1979 AND THAT THE	PLAT IS A CORRECT REPRESENTATION	OF THE

SUBDIVISION REGULATIONS WAIVED

BY A GENETAL'S DATE ( 20 ) ?

## Seymour-Shaw & Associates, Inc.

Consulting Engineers & Surveyors

WILLIAM R. SHAW, P.E. GEORGE F. SEYMOUR, P.S.

PHONE 614 - 385-4349 815 WALHONDING AVE. LOGAN, OHIO 43138

#### Description of Survey for Raymond Huggins

Being a part of the southwest quarter of Section 30 and a part of the northwest quarter of Section 31, T12N, R19W, Perry Township, Hocking County, State of Ohio, and more particularly described as follows:

Beginning at a point on the north line of Section 31, T12N. R19W. from which an iron pin found on the northwest corner of Section 31 bears North 829 29' 03" West a distance of 971.12 feet;

Thence leaving the north line of Section 31, North 23° 29' East a distance of 38,72 feet to an existing iron ping

Thence South 82° 06' 35" East, passing through an existing iron pin found at 151.35 feet, going a total distance Of 183:55 feet to a point in the center of State Route 180;

Thence with the center of said road, South 30° 17' West a distance of 147.79 feet to a point said point being referenced by an iron pin found on the north line of a .40 acre tract as recorded in Deed Book 100 at page 70, Hocking County Recorder's Office, which bears South 56 52 56" West a distance of 47.67 feet,

Thence leaving the center of said road, North 66° 19° 54" West: passing through an iron pin found at 25.50 feet. going a total distance of 159.80 feet to an existing iron

Thence, North 23° 29° 29° East a distance of 58.17 feet to the place of beginning, containing .1526 acre in Section 30 and .3125 acre in Section 31 making a total of .4651 acre more or less, subject to the right of way of State Route 180 and all easements of record.

The above described tract was surveyed by George F Seymour, Ohio Registered Surveyor No. 6044 April 17, 1979,

SUBDIVISION REGULATIONS WAIVED

Hothise County Engineer's Office BY PILL (CAY Date)

Approved - Mathematically

CONTRIBUTED

6-25-01 Planning Com Agenn, COPY REDUCED ring County Engineer's Office NGRESS -E AREA WB DATE 7-20-09 STROUS PRIVATE MARGARET VALENTINE, ETAL O.R. 108-945 0 @ @ SURV  $\mathcal{L}$ 812.23 **(** 951.40' (DTAL) N. 86° 47'12" E. (e) EXHIBI. COPY REDUCED TRACT 2  $\overline{A}$ 7.0132 TRACT 1 SITUATE Z.000 = ROGER A + MARGRET 1. SCOTT + KATHY 199-141 5.50°50'49'E. VALENTINE 145-524 5.81°20'24"E. 46.97' 5.0°14'16"W. 131.05 P.O.B. TRACT 2 RAT (740) 385-4349 N. 89° 45' 44"W. SEYMOUR & ASSOCIATES N. 89° 45'44"W. 587.86 25Z.99 PROFESSIONAL LAND SURVEYORS (CALC, FROM DEED) 1001826"W 890.90' 224.62 CLIFFORD STROUS 51.95 89°23'34"W REFERENCES DEEDS AS N TAX PLATS 1025.74 SEC.31 0 SALTCREEK SEC. 6

#### EXHIBIT "A" 2.00 ACRE TRACT

Being a part of the tract of land that is now or formerly in the name of Roger A. and Margaret J. Valentine, as recorded in Deed Book 145 at page 524, Hocking County Recorder's Office, said tract being situated in the Southeast quarter of Section 31, T12N, R19W, Perry Township, Hocking County, State of Ohio, and being more particularly described as follows:

Beginning for reference at a point taken to be the Southeast corner of Section 31;

Thence along the South line of Section 31, Perry Township (as calculated from previous deeds), North 89 degrees 23 minutes 34 seconds West a distance of 1,025.74 feet to a point;

Thence leaving the South line of Section 31, and along a line (calculated from previous deeds), North 00 degrees 18 minutes 26 seconds West a distance of 890.90 feet to a 5/8" X 30" iron pin with a plastic identification cap set on the Southeast corner of the tract as recorded in Deed Book 145 at page 524;

Thence along the South line of said tract, North 89 degrees 45 minutes 44 seconds West a distance of 587.86 feet to a 5/8" X 30" iron pin with a plastic identification cap set for the principle place of beginning of the tract herein described;

Thence continuing along the South line of said tract, North 89 degrees 45 minutes 44 seconds West a distance of 252.99 feet to a 5/8" X 30" iron pin with a plastic identification cap set on the Southwest corner of said tract;

Thence along the West line of said tract, North 24 degrees 31 minutes 16 seconds West a distance of 428.58 feet to an iron pin found on the Northwest corner of said tract;

Thence along the North line of said tract, North 86 degrees 47 minutes 12 seconds East a distance of 66.51 feet to a 5/8" X 30" iron pin with a plastic identification cap set;

Thence leaving the North line of said tract, South 67 degrees 40 minutes 27 seconds East a distance of 133.12 feet to a 5/8" X 30" iron pin with a plastic identification cap set;

Thence South 38 degrees 25 minutes 19 seconds East a distance of 193.60 feet to a 5/8" X 30" iron pin with a plastic identification cap set;

Thence South 50 degrees 50 minutes 49 seconds East a distance of 93.67 feet to a 5/8" X 30" iron pin with a plastic identification cap set;

Thence South 87 degrees 20 minutes 24 seconds East a distance of 48.97 feet to a 5/8" X 30" iron pin with a plastic identification cap set;

Thence South 00 degrees 14 minutes 16 seconds West a distance of 131.05 feet to the principle place of beginning containing 2.00 acres, more or less, and subject to all easements of record.

Included with the above described tract is a 60.00 foot wide easement over and across the existing driveway that leads from the end of Strouse Lane to the North line of the above described tract as shown on the attached plat marked "Exhibit B" and made a part hereof.

All 5/8" X 30" iron pins with plastic identification caps set are stamped "Seymour & Associates".

The bearings used in the above described tract were derived from monumentation found on the North line of the tract as recorded in Deed Book 145 at page 524 as bearing, North 86 degrees 47 minutes 12 seconds East and are for the determination of angles only.

The above described tract was surveyed by George F. Seymour, Ohio Professional Surveyor No. 6044, in June of 2001.

6-25-01 Planning Lune Approval
ung County Engineer's Office

M WB DATE 1-30-01 Panding Heath Dys Approved

Seymour & Associates 830 W. Hunter St. Logan, Ohio 43138 (740) 385-4349 Being a part of the tract of land that is now or formerly in the name of Roger A. and Margaret J. Valentine, as recorded in Deed Book 145 at page 524, Hocking County Recorder's Office, said tract being situated in the Southeast quarter of Section 31, T12N, R19W, Perry Township, Hocking County, State of Ohio, and being more particularly described as follows:

Beginning for reference at a point taken to be the Southeast corner of Section 31;

Thence along the South line of Section 31, Perry Township (as calculated from previous deeds), North 89 degrees 23 minutes 34 seconds West a distance of 1,025.74 feet to a point;

Thence leaving the South line of Section 31, and along a line (calculated from previous deeds), North 00 degrees 18 minutes 26 seconds West a distance of 890.90 feet to a 5/8" X 30" iron pin with a plastic identification cap set on the Southeast corner of the tract as recorded in Deed Book 145 at page 524 for the principle place of beginning of the tract herein described;

Thence along the South line of said tract, North 89 degrees 45 minutes 44 seconds West a distance of 587.86 feet to a 5/8" X 30" iron pin with a plastic identification cap;

Thence leaving the South line of said tract, North 00 degrees 14 minutes 16 seconds East a distance of 131.05 feet to a 5/8" X 30" iron pin with a plastic identification cap set;

Thence North 87 degrees 20 minutes 24 seconds West a distance of 48.97 feet to a 5/8" X 30" iron pin with a plastic identification cap set;

Thence North 50 degrees 50 minutes 49 seconds West a distance of 93.67 feet to a 5/8" X 30" iron pin with a plastic identification cap set;

Thence North 38 degrees 25 minutes 19 seconds West a distance of 193.60 feet to a 5/8" X 30" iron pin with a plastic identification cap set;

Thence North 67 degrees 40 minutes 27 seconds West a distance of 133.12 feet to a 5/8" X 30" iron pin with a plastic identification cap set on the North line of the tract as recorded in Deed Book 145 at page 524 from which an iron pin found on the Northwest corner of said tract bears, South 86 degrees 47 minutes 12 seconds West a distance of 66.51 feet;

Thence along the North line of said tract, North 86 degrees 47 minutes 12 seconds East a distance of 951.40 feet to an iron pin found on the Northeast corner of said tract;

Thence along the East line of said tract, South 00 degrees 18 minutes 26 seconds East a distance of 450.48 feet to the principle place of beginning containing 7.013 acres, more or less, and subject to all easements of record.

Included with the above described tract is a 60.00 foot wide easement over and across the existing driveway that leads from the end of Strouse Lane to the North line of the above described tract as shown on the attached plat marked "Exhibit B" and made a part hereof.

All 5/8" X 30" iron pins with plastic identification caps set are stamped "Seymour & Associates".

The bearings used in the above described tract were derived from monumentation found on the North line of the tract as recorded in Deed Book 145 at page 524 as bearing, North 86 degrees 47 minutes 12 seconds East and are for the determination of angles only.

The above described tract was surveyed by George F. Seymour, Ohio Professional Surveyor No. 6044, in June of 2001.

6-25-01 Planin Conn. April 1990 (2001)

ang County Engineer's Office

JWB DATE -7-20-01

Seymour & Associate 830 W. Hunter St. Logan, Ohio 43138 (740) 385—4349

PART OF THE E/2 OF THE NEW 30, PEZZZ PART OF THE E/2 OF THE SE/A OF SIG. TOP 4.26674c 1P., T-12U, R-19W, HOCKING CO., OHTO BEARDANCE WERE ARBITRALINY ASSIGNED AND ARE FOR THE AFTER-NONE! CEMED OUY. OF ANCLES D. REDNE FOREST PROMOTE VOL. 222, 56, 229 EAST A3.29'\_ 1 52.30 KJAR T V (SKS) BEARS SOUTH O. BIFT. FROM COE.) 9.50 A. 229 A. 2667 Ac. DELANGE PORTEST STANKER 33 VOL. 194, R. 133 0= VOL. 222, PG. 229) とうしていいいに 8.229 (3.8927 Ac., Sec. 31 222, (2P(S) BEARS ر ا CO. RD. NO. 36 583° 12 54"W A8.07 E. EM. KEMMON 580° 32′ 53″W VOL. 122, 96.217 883° 12' NA" W N.E1. 85. 92.5 ( SCALE!) "-100") 0 = 1/2" IRON PIN (S) W ID CAP EXISTALL FEACE SUBDIVISION REGULATIONS WAIVED PENDING HEALTH DEPT. APPROVAL Approved - Mathematically REFERENCES: Hocking County Engineer's office By Liate 9-14-94 DATE 9-14-94 COURTY YAK PLATES SUBLEUS OF RECOND di meso. TE OF O 1880 PLAT RECORDS DUTEDS (AS NONTO) DAT POPARO FROM SURIE! MICHAEL P APPROVED LOGAN-HOCKING COUNTY -APPROVED JET. 12, 1994, BY: BERRY HEALTH DEPT. TO RECIETED SUBJECTED AU. 4803 SEP 1 9 1994 Date.

#### DESCRIPTION OF 4.2667 AC. TRACT

Being a part of a tract land last transferred in Vol. 222, Pg. 229, Hocking Co. Deed Records, situated in the E 1/2 of the NE 1/4 of Sec. 31 and in the E 1/2 of the SE 1/4 of Sec. 30, Perry Twp., T-12 N, R-19 W, Hocking Co., Ohio, and being more particularly described as follows:

Beginning at an iron pin set on the NW corner of the 9.50 Ac. tract described in tract 3 of said Vol. 222, Pg. 229;

Thence, with the north line of Sec. 31, East a distance of 32.31 ft. to a point, said point being referenced by an iron pin set which bears South a distance of 0.81 ft.;

Thence, with a new line, N 81° 19' 55" E a distance of 456.07 ft. to an iron pin set;

Thence S 21°48' 05" W a distance of 231.69 ft. to an iron pin set;

Thence S 26° 53' 22" W, passing an iron pin set at 350.08 ft., going a total distance of 373.91 ft. to a point in the center of Co. Rd. No. 36;

Thence, with the center of said Co. Rd. No. 36 the following three (3) courses:

- 1) S 83 12' 54" W a distance of 77.48 ft. to a point;
- 2) S 80 32' 53" W a distance of 65.89 ft. to a point;
- 3) S 76°53' 13" W a distance of 91.44 ft. to a point on the west line of the previously cited 9.50 Ac. tract, said point being referenced by an iron pin set which bears N 1 37' 57" E a distance of 25.61 ft.;

Thence, with said west line, N 0 19' 34" E a distance of 520.59 ft. to the place of beginning, containing 0.334 acres in Sec. 30 and 3.8927 acres in Sec. 31, making a total of 4.2667 acres, more or less, and being subject to the right-of-way of Co. Rd. No. 36 and all valid easements.

Cited bearings were arbitrarily assigned and are for the determination of angles only.

All iron pins described as being set are 1/2" X 30" with an attached plastic identification cap.

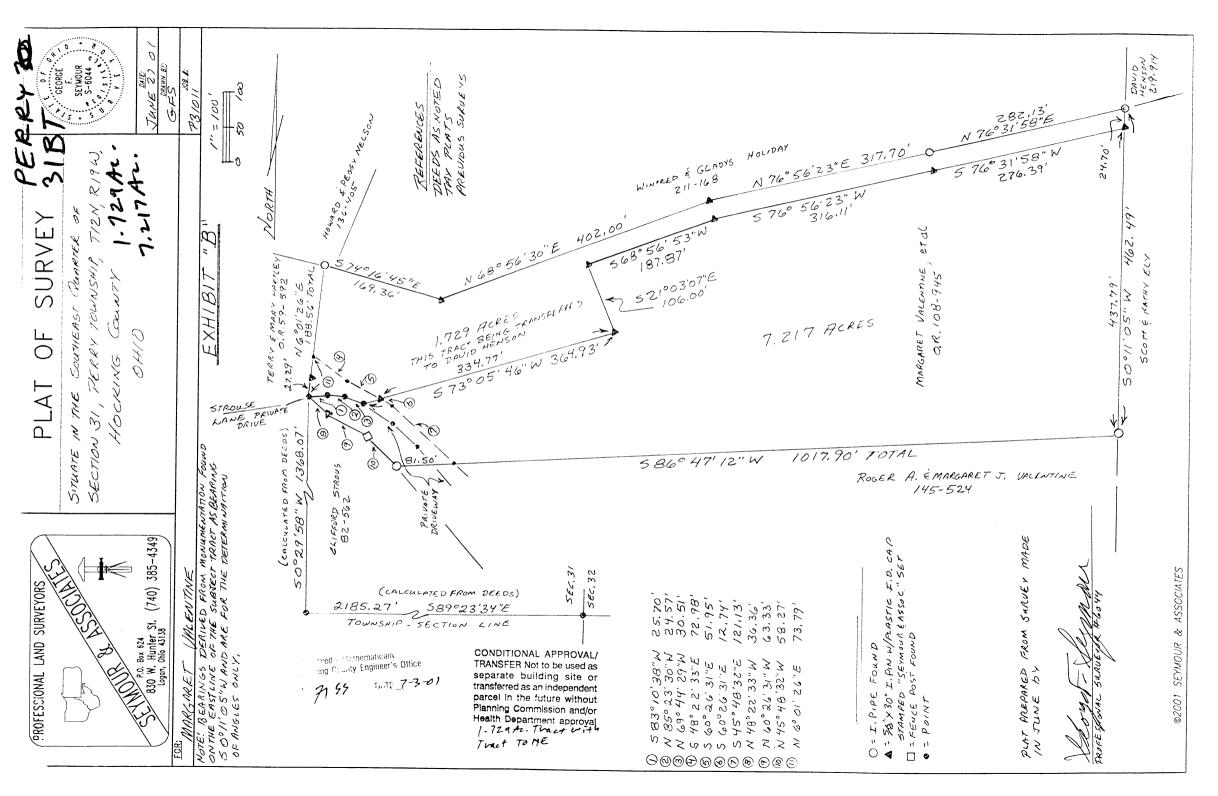
The above description is the result of an actual survey made by Michael P. Berry, Ohio Registered Surveyor No. 6803, on Sept. 12, 1994.

Approved - Mathematically
Hooking County Engineer's office
Ly Hybrid 9-14-94

SUBDIVISION REGULATIONS WAIVED PENDING HEALTH DEPT. APPROVAL

Michael P. Berry

#6803



#### EXHIBIT "A" 7.217 ACRE TRACT

Being a part of the tract of land that is now or formerly in the name of Margaret Valentine, et al, as recorded in Official Record 108 at page 945, Hocking County Recorder's Office, said tract being situated in the Southeast quarter of Section 31, T12N, R19W, Perry Township, Hocking County, State of Ohio, and being more particularly described as follows:

Beginning for reference at a point being the Southeast corner of Section 31;

Thence along the South line of Section 31, Perry Township (as calculated from previous deeds), North 89 degrees 23 minutes 34 seconds West a distance of 2,185.27 feet to a point;

Thence leaving the South line of Section 31, and along a line (calculated from previous deeds), North 00 degrees 29 minutes 58 seconds East a distance of 1,368.07 feet to a point in the center of an existing private driveway, the end of what is known as Strous Lane, and a corner to the grantor herein for the principle place of beginning of the tract herein described;

Thence along the center of the private driveway, the following three courses:

- 1. North 83 degrees 10 minutes 38 seconds East a distance of 25.70 feet to a point;
- 2. South 85 degrees 23 minutes 30 seconds East a distance of 24.57 feet to a point, and;
- 3. South 69 degrees 44 minutes 29 seconds East a distance of 30.51 feet to a point;

Thence leaving the center of said private driveway, North 73 degrees 05 minutes 46 seconds East, passing through a 5/8" X 30" iron pin with a plastic identification cap set at 30.16 feet, going a total distance of 364.93 feet to a 5/8" X 30" iron pin with a plastic identification cap set;

Thence North 21 degrees 03 minutes 07 seconds West a distance of 106.00 feet to a 5/8" X 30" iron pin with a plastic identification cap set;

Thence North 68 degrees 56 minutes 53 seconds East a distance of 187.87 feet to a 5/8" X 30" iron pin with a plastic identification cap set;

Thence North 76 degrees 56 minutes 23 seconds East a distance of 316.11 feet to a 5/8" X 30" iron pin with a plastic identification cap set;

Thence North 76 degrees 31 minutes 58 seconds East a distance of 276.39 feet to a 5/8" X 30" iron pin with a plastic identification cap set on the grantor's East line from which the Northeast corner of the tract, as recorded in Official Record 108 at page 945, an iron pipe found bears, North 00 degrees 11 minutes 05 seconds East a distance of 24.70 feet;

Thence along the grantor's East line, South 00 degrees 11 minutes 05 seconds West a distance of 437.79 feet to an iron pipe found on the grantor's Southeast corner;

Thence South 86 degrees 47 minutes 12 seconds West a distance of 1,017.90 feet to an iron pipe found on a corner to the grantor;

Thence North 45 degrees 48 minutes 32 seconds West a distance of 58.27 feet to a fence post found;

Thence North 60 degrees 26 minutes 31 seconds West a distance of 63.33 feet to a 5/8" X 30" iron pin with a plastic identification cap set;

#### EXHIBIT A 7.217 ACRE TRACT (con't)

Thence North 48 degrees 22 minutes 33 seconds West a distance of 36.36 feet to the principle place of beginning containing 7.217 acres, more or less, and subject to all easements of record.

Included with the above described tract is an easement for ingress and egress over the centerline of the existing private driveway, the easement area being 60.00 feet wide, as shown on the attached plat marked "Exhibit B" and made a part hereof.

The above described tract is subject to the 60.00 foot wide easement for ingress and egress to the tract, as recorded in Deed Book 145 at page 524.

All 5/8" X 30" iron pins with plastic identification caps set are stamped "Seymour & Associates".

The bearings used in the above described tract were derived from monumentation found on the East line of the above described tract as bearing, South 00 degrees 11 minutes 05 seconds West and are for the determination of angles only.

The above described tract was surveyed by George F. Seymour, Ohio Professional Surveyor No. 6044, in June of 2001.

Purroved - Mathematically Pulking County Engineer's Office

or fry 57 \_ DATE\_7-3-01

#### EXHIBIT "A" 1.729 ACRE TRACT

Being a part of the tract of land that is now or formerly in the name of Margaret Valentine, et al, as recorded in Official Record 108 at page 945, Hocking County Recorder's Office, said tract being situated in the Southeast quarter of Section 31, T12N, R19W, Perry Township, Hocking County, State of Ohio, and being more particularly described as follows:

Beginning for reference at a point being the Southeast corner of Section 31;

Thence along the South line of Section 31, Perry Township (as calculated from previous deeds), North 89 degrees 23 minutes 34 seconds West a distance of 2,185.27 feet to a point;

Thence leaving the South line of Section 31, and along a line (calculated from previous deeds), North 00 degrees 29 minutes 58 seconds East a distance of 1,368.07 feet to a point in the center of an existing private driveway, and at the end of what is known as Strous Lane, and a corner to the grantor herein and the principle place of beginning of the tract herein described;

Thence along the grantor's West line, North 06 degrees 01 minute 26 seconds East, passing through a 5/8" X 30" iron pin with a plastic identification cap set at 27.29 feet, going a total distance of 188.56 feet to an iron pipe found on a corner to the grantor;

Thence along the grantor's North line, the following four courses:

- 1. South 74 degrees 16 minutes 45 seconds East a distance of 169.36 feet to a 5/8" X 30" iron pin with a plastic identification cap set;
- 2. North 68 degrees 56 minutes 30 seconds East a distance of 402.00 feet to a 5/8" X 30" iron pin with a plastic identification cap set;
- 3. North 76 degrees 56 minutes 23 seconds East a distance of 317.70 feet to an iron pipe found, and;
- 4. North 76 degrees 31 minutes 58 seconds East a distance of 282.13 feet to an iron pipe found and taken to be on the grantor's Northeast corner;

Thence along the grantor's East line, South 00 degrees 11 minutes 05 seconds West a distance of 24.70 feet to a 5/8" X 30" iron pin with a plastic identification cap set;

Thence leaving the grantor's East line, South 76 degrees 31 minutes 58 seconds West a distance of 276.39 feet to a 5/8" X 30" iron pin with a plastic identification cap set;

Thence South 76 degrees 56 minutes 23 seconds West a distance of 316.11 feet to a 5/8" X 30" iron pin with a plastic identification cap set;

Thence South 68 degrees 56 minutes 53 seconds West a distance of 187.87 feet to a 5/8" X 30" iron pin with a plastic identification cap set;

Thence South 21 degrees 03 minutes 07 seconds East a distance of 106.00 feet to a 5/8" X 30" iron pin with a plastic identification cap set;

Thence South 73 degrees 05 minutes 46 seconds West, passing through a 5/8" X 30" iron pin with a plastic identification cap set at 334.77 feet, going a total distance of 364.93 feet to a point in the centerline of an existing driveway;

#### EXHIBIT A 1.729 ACRE TRACT (con't)

Thence along the centerline of the existing driveway, the following three courses:

- 1. North 69 degrees 44 minutes 29 seconds West a distance of 30.51 feet to a point;
- 2. North 85 degrees 23 minutes 30 seconds West a distance of 24.57 feet to a point, and;
- 3. South 83 degrees 10 minutes 38 seconds West a distance of 25.70 feet to the principle place of beginning containing 1.729 acres, more or less, and subject to all easements of record.

The above described tract is subject to a 60.00 foot wide easement, as shown on the attached plat marked "Exhibit B" and made a part hereof.

Also included with the above described tract is a 60.00 foot wide easement, as shown on the attached plat marked "Exhibit B" and made a part hereof, to be used by the grantee herein to ingress and egress for the 1.729 acre tract.

The above described tract is to be held in continuous and contiguous ownership with the tract that is recorded in Deed Book 219 at page 914, Hocking County Recorder's Office.

All 5/8" X 30" iron pins with plastic identification caps set are stamped "Seymour & Associates".

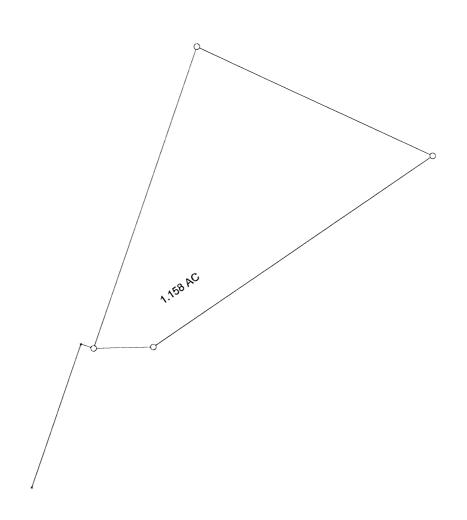
The bearings used in the above described tract were derived from monumentation found on the East line of the above described tract as bearing, South 00 degrees 11 minutes 05 seconds West and are for the determination of angles only.

The above described tract was surveyed by George F. Seymour, Ohio Professional Surveyor No. 6044, in June of 2001.

Incroved - Mathematically Flooking County Engineer's Office

P 39 DATE 1-3-01

CONDITIONAL APPROVAL/ TRANSFER Not to be used as separate building site or transferred as an independent parcel in the future without Planning Commission and/or Health Department approval With Tract To The HE



### TUTBLANX Acousteded us and Tutle Law Print Publishers Rulland

# Know all Men by these Hresents

That ROBERT D. BOWERS and ELEANOR D. BOWERS, husband and wife, the grantors, of the Village of Laurelville

in consideration of One Dollar and other valuable consideration County, Ohio,

to them in hand paid by THOMAS D. ROSE and MARY L. ROSE, the grantees, whose address is Laurelville, Ohio,

to the said Thomas D. Rose and Mary

hereby Grant, Bargain, Sell and Convey

assigns forever, the following described Real Extate, situate in the Township in the County of Hocking

do

and State of Ohio.

Being a part of Section 31, Township 12, Range 19 and bounded and described as follows: Beginning at an iron pin at the Southwest corner of the tract herein described, said pin bears North 18° 42' East 157.25 feet, South 71° 18' East 14 feet from the Southeast corner of a 0.204 acre tract as recorded in the deed to Robert D. Bowers and Eleanor D. Bowers in Vol. 103, Page 82, Hocking County Deed Records; thence with the following four new lines through the tract of which this is a part, North 18° 42' East 331.03 feet to an iron pin; thence South 65° 17' East 270.00 feet to an iron pin; thence South 55° 28' West 351.27 feet to an iron pin; thence South 88° 37' West 62.12 feet to the beginning, containing 1.158 acres.

Being a part of the premises conveyed to Robert D. Bowers, et al. by Charles Paxton by deed recorded in Vol. 99, Page 349, Hocking County Deed Records, and to Robert D. and Eleanor D. Bowers by Edgar D. Kelley, et al., by deed recorded in Vol. 103, Page 415, Hocking County Deed Records.

The foregoing description is based upon a new survey made by Robert K. Hinton, registered surveyor number 5179, State f Objo. or Merch 1, 1000

ALSO conveyed by this instrument is an easement for a roadway twenty feet in width across the 0.204 acre tract hereinbefore referred to, thence across the main tract of which this is a part and along the South line of the tract herein conveyed for a distance of 76.12 feet to the East line of the tract herein conveyed; thence along and adjacent to said East line for a distance of 200 feet. Said roadway to follow the course of and be on and over the private driveway of the grantors as said driveway now exists. This right and easement to be for the benefit of the grantees, their heirs and assigns, and all other persons for the advantage of the grantees, their heirs and assigns, at all times to freely pass and repass, on foot, or with vehicles of every description, to and from the public thoroughfare known as Hancock Street, of the Village of Laurel-ville. And it is mutually agreed that neither the grantors nor the grantees, nor any person claiming under them or either of them, shall in any manner obstruct the free and uninterrupted use of said roadway by any and all persons entitled to use the same.

And grantors further grant unto the grantees, their heirs and assigns, the right and easement to lay, maintain, operate, repair and remove pipe lines and conduits across the main tract of which the described premises are a part and across the 0.204 acre tract hereinbefore referred to for the purpose of transmission of natural gas and water from the mains and lines at or near Hancock Street of the Village of Laurelville, Ohio, to the described premises,

and all the Estate. Right. Title and Interest of the said grantors in and to said premises; To have and to hold the same, with all the privileges and appurtenances thereunto belonging, to said grantees, their heirs and assigns forever.

And the said Robert D. Bowers and Eleanor D. Bowers

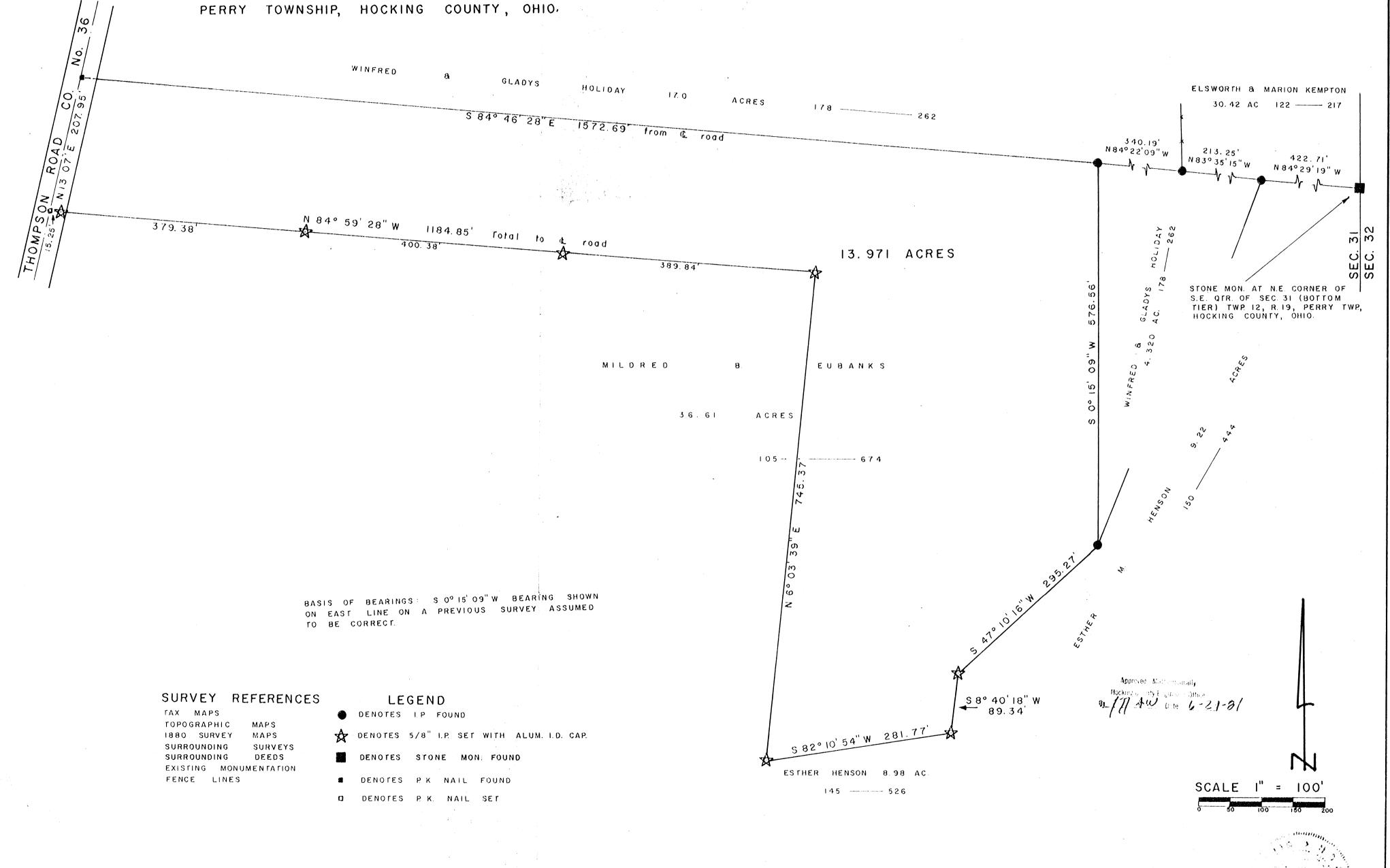
do hereby Covenant and Marrant that the title so conveyed is Clear, Bree and Unincumbered, and that they will Defend the same against all lawful claims of all persons whomsoever. Except as hereinbefore provided.

APPROVED
HOCKING COUNTY ENGINEER'S OFFICE
DATE
BY

# PLAT OF SURVEY

FOR

MILDRED B. EUBANKS & WINFRED HOLIDAY TO DELINEATE A 13.971 ACRE PARCEL OF LAND OUT OF MILDRED EUBANK'S 36.61 ACRES (D.B. 105 P. 674) SITUATED IN THE SOUTHEAST QUARTER OF SECTION 31 (Bottom Tier) TWP 12, RANGE 19, PERRY TOWNSHIP, HOCKING COUNTY, OHIO



I HEREBY CERTIFY THAT THIS PLAT CONFORMS TO A SURVEY MADE BY ME AND BOB MOORE IN JUNE 1981, AND THAT WE HAVE FOUND THE LINES AND MARKED THEM AS SHOWN HEREON.

DATED: JUNE 27, 1981.

HENRY N JONES, JR RI

REGISTERED SURVEYOR No. 4027

red Teleson. for Mildred Eusbanks & Winfeel Holliday 13.971 Ac Sec. 31, Perry Fup

Being a part of 36.61 acres of land transferred to Mildred B. Eubanks as shown of record in Deed Book 105 page 674 situated in the southeast Quarter of Section 31, (Bottom Tier), Township 12, Kange 19, Kerry Township, Hoeking County, Ohio and more particularly described as follows;

Beginning for a point of reference at a stone monument-found at the Northeast corner of the Southeast Quarter of Section 31, (Bottom Tier), Tup 12, R. 19, Perry Tup, Hocking County, Ohioj

Thence W 84° 29' 19" W for a distance of 422.71 fact

to an icon pin tound;

Thence N83° 35' 15" W for a distance of 213.25 feet

to an iron pin tound;

to an inon pin jound.

Thence N 84° 22' 09" W for a distance of 340.19 feet to an iron pin found, this last said iron pin being the true. place of beginning of this description.

Thence 50° 15' 09" W for a distance of 576.56 feet to an iron pin found; Thence 5 47° 10' 16" W for a distance of 29.5. 27 feet to a 5/g inch iron pin with an alumnum identification cap set; Thence 5 8° 40' 18" W for a distance of 89.34 feet to 4 5/8 unch won pin with on aluminum identification cap sets Thence S 82° 10' 54" W for a distance of 281,77 feetto a To with with an aluminum identification cap sety Thence N 6° 03' 39" E for a distance of 745.37 feet to a 3/8 inch iron pin with an aluminum identification lap set;

Thence N84° 59 28" W for a distance of 1184.85 feet to a P.K. Spike set in the center of Thompson Road (co Road No 36).

passing passing three of inch iron pins with aluminam identification caps set on line at 389.84 feet; and at 790.22 feet; and at 149.60 feet;

Thence N 13° 07' E with and along the center of Thompson Road for a distance of 207.95 feet to a P.K. nail found;

Thence 5 84° 46' 28" E for a distance of
1572. 69 feet to the iron pin at the true place of
beginning at this description,

the standard of the second of the premises

Registered Surveyor No 4027 from a survey of the premises

made in June 1981.

The bearings used in this description are based on the bearing shown on the west boundary course of this 13.971 track (50° 15' 09' W) said bearing being shown on a previous survey dated Aug. 26, 1980 as 50° 15' 09" W.

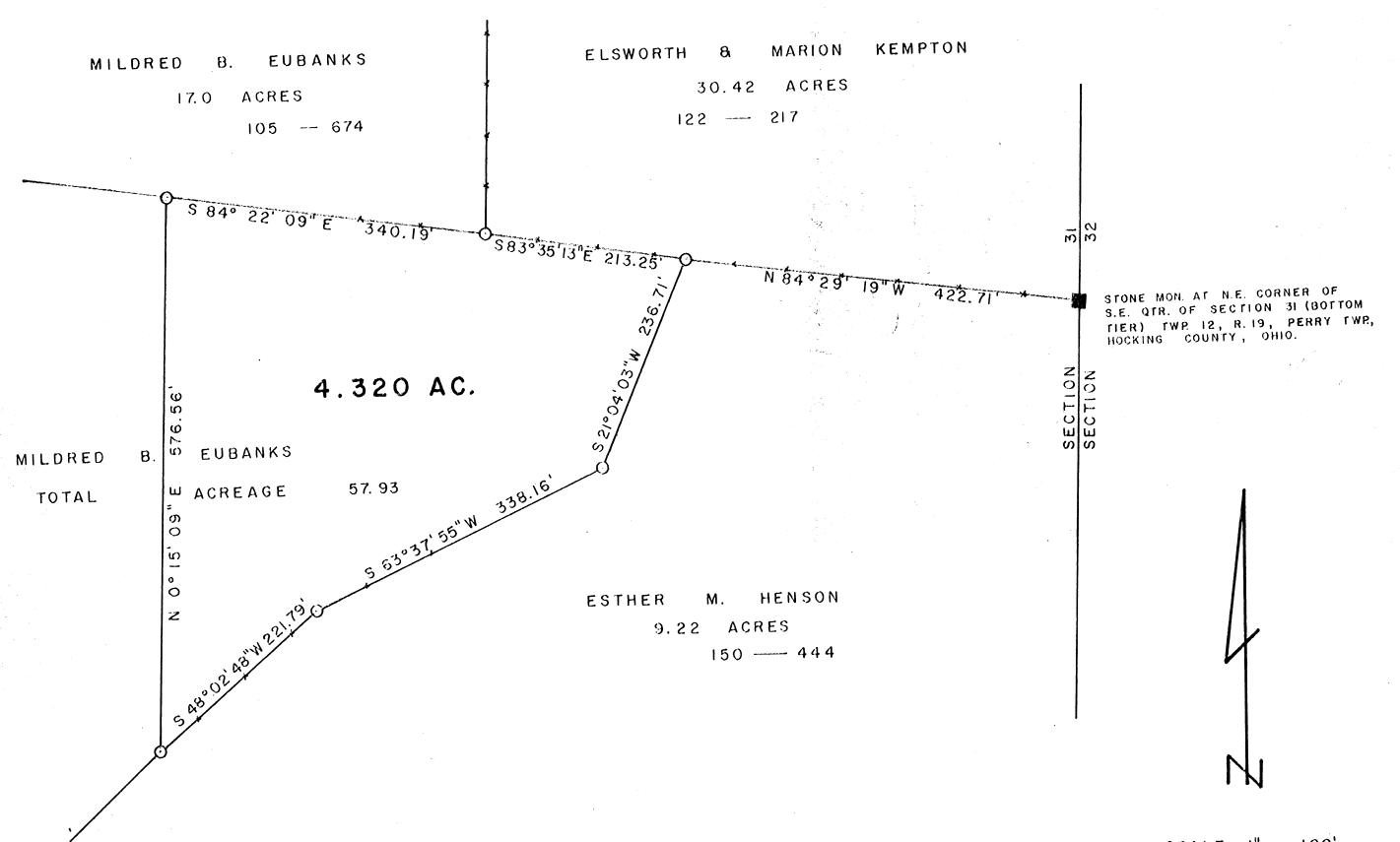
Approved Mathematically
Hocking County Engineer's Office

81 411 401 Date 6-24-8/

SURVEY OF PLAT

FOR

MILDRED B. EUBANKS & WINFRED HOLIDAY TO DELINEATE A 4.320 ACRE PARCEL OF LAND OUT OF MILDRED 57.93 ACRES (D.B. 105 P 674) SITUATED IN SECTION 31 (Bottom Tier) TWP 12, RANGE 19, PERRY TOWNSHIP, HOCKING COUNTY, OHIO.



SCALE I" = 100'

O DENOTES I.P. SET

DENOTES I.P. FOUND

DENOTES STONE MON. FOUND

SUBDIVISION REGULATIONS WAIVED \*

DATE 8-26-80 BY Den \* Not to be used as a separate puilding site on transferred as an M. D. D. Date S. Da. 30 independent price in the fiture.

Approved - Mathematically

Rocking County Engineer's Office

SURVEY MADE BY ME & BOB MOORE IN CONFORMS TO A PLAT THIS I HEREBY CERTIFY THAT FOUND THE LINES & MARKED THEM AS SHOWN HEREON. WE HAVE AUGUST 1980 AND THAT

DATED : AUGUST 26, 1980.

HENRY N. JONES, JR. REd. SURVEYOR NO. 4027.

Being part of the South east Quarter of Section 31 (Bottom Tier), Township 12, Range 19, Perry Township Algering County, Ohio and more particularly described as follows:

Beginning for a point of reference at a stone Monument with chiseled cross on top at the north east corner of the

South east Quarter of Section 31;

Thence N 84" 29' 19" W with and along the property.
Inc between Elsworth & Marion Kempton and Esther M.
Henson for a distance of 422.71 feet to an iron pin at
a north east corner of the Granter herein The true place of
this description

Thence 5 21° 04' 03" W for a distance of 236.71 feet

te du iron pin;

Thence 5 63° 37' 55" W for a distance of 338.16 feet to an iron pin;

Thence 5 48° 02' 48" W for a distance of 221.79

feet to an iron pin;

Thence NO 15'09" E for a distance of 576.50 feet to an iron pin in the south line of the Grantor's 17 acre track;

Thence 584° 22' 09" E for a distance of 340.19

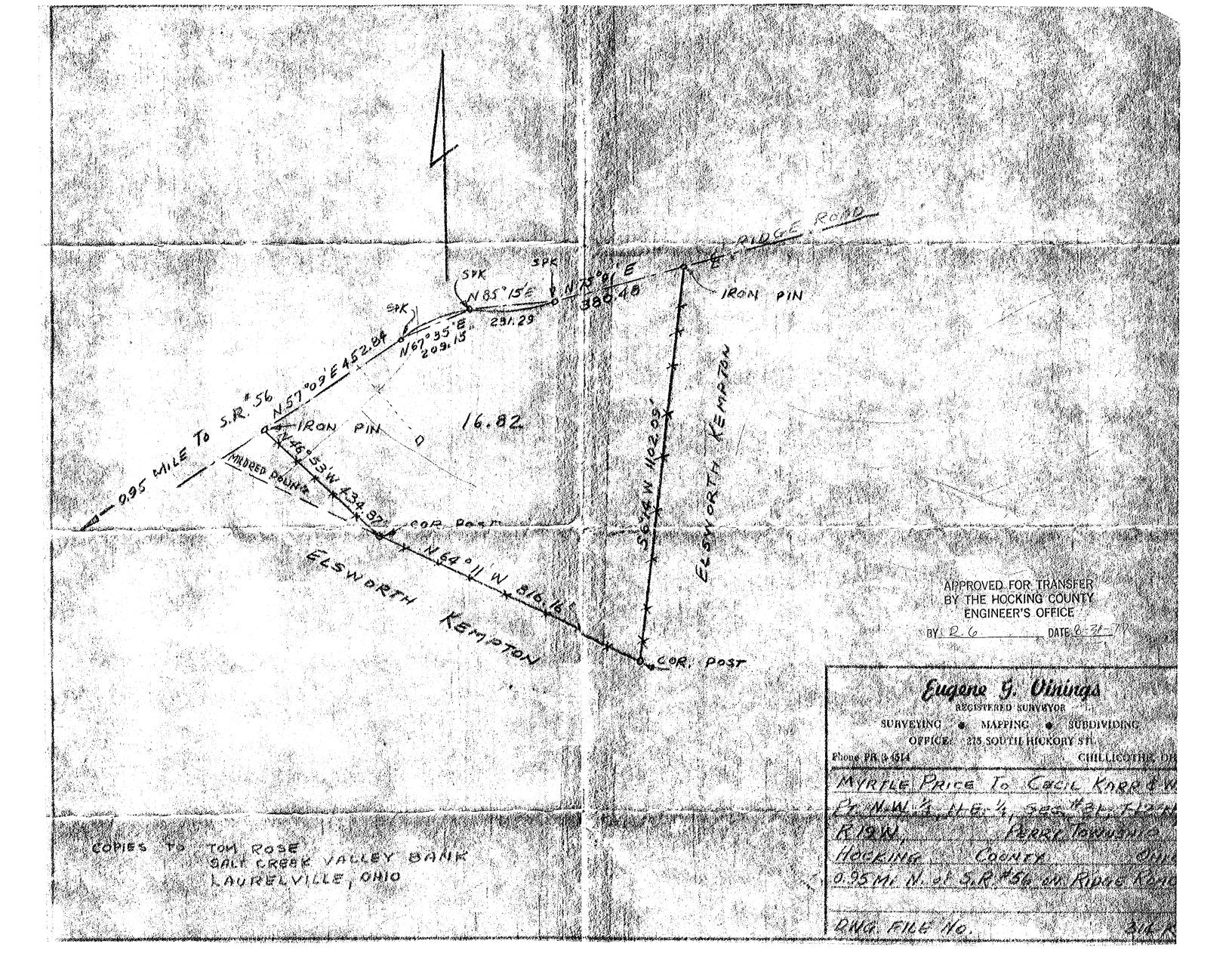
teck to an iron pin;

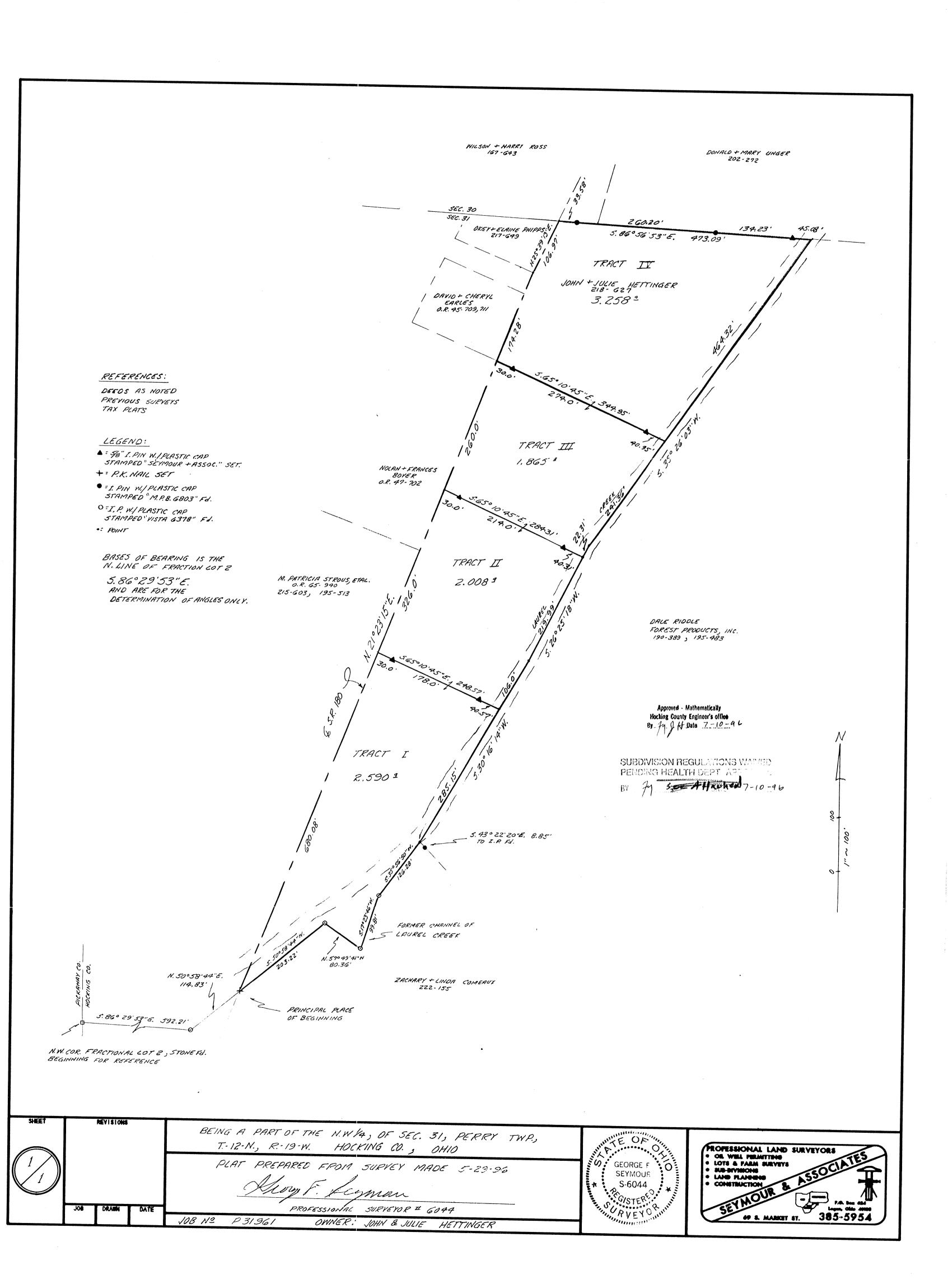
Thereo 5 83° 35' 13" E for a distance of 213.25 feet to the Iron pin at the true place of beginning of this description, containing 4.320 Acres, more or less, of land. This description prepared by Henry N. Jones, Jr., Reg. Surveyor N. 4027 from a survey of the premises made in August 1980.

Approved - Mathematically

Hocking County Engineer's Office

By Dus. Aw. Date: 8-24-80





Being a part of the tract of land that is now or formerly in the name of John and Julie Hettinger as recorded in Deed Book 218 at page 627, Hocking County Recorder's Office, said tract being part of the northwest quarter of Section 31, T12N, R19W, Perry Township, Hocking County, State of Ohio and being more particularly described as follows:

Beginning, for reference, at a stone found on the northwest corner of Fractional Lot 2 in Section 31;

Thence along the north line of Fractional Lot 2, South 86 degrees 29 minutes 53 seconds East a distance of 592.21 feet to an iron pin with a plastic identification cap stamped "Vista-6378" found;

Thence leaving the north line of Fractional Lot 2, North 50 degrees 58 minutes 44 seconds East a distance of 114.83 feet to a P.K. Nail set in the center of State Route 180 and the grantor's most southerly corner;

Thence along the center of State Route 180 and the grantor's west line, North 21 degrees 23 minutes 15 seconds East a distance of 1266.08 feet to a point being the principal place of beginning for the tract herein described;

Thence continuing along the center of said road and the

- grantor's west line the following two courses:
  1. North 21 degrees 23 minutes 15 seconds East a distance of 174.28 feet to a point, and;
- North 25 degrees 39 minutes 13 seconds East a distance of 106.97 feet to a point being the grantor's northwest corner and the north line of Section 31;

Thence leaving the center of said road and along the grantor's north line and the north line of Section 31, South 86 degrees 56 minutes 53 seconds East, passing through 1/2" iron pins with plastic identification caps stamped "MPB - 6803" found at 33.58 feet and 293.78 feet and passing through a 5/8" X 30" iron pin with a plastic identification cap set at 428.01 feet, going a total distance of 473.09 feet to a point in Laurel Creek and on the grantor's northeast corner;

Thence leaving the north line of Section 31 and along the grantor's east line and within Laurel Creek South 35 degrees 26 minutes 03 seconds West a distance of 464.32 feet to a point;

Thence leaving said creek and the grantor's east line and with a new line through the grantor's land, North 65 degrees 10 minutes 45 seconds West, passing through 5/8" X 30" iron pins with plastic identification caps set at 40.95 feet and 314.95 feet, going a total distance of 344.95 feet to the principal place of beginning, containing 3.258 acres, more or less, and subject to the right of way of State Route 180 and all easements of record.

All 5/8" X 30" iron pins with plastic identification caps set are stamped "Seymour & Associates".

The bearings used in the above described tract were based on the north line of Fractional Lot 2 in Section 31 as bearing South 86 degrees 29 minutes 53 seconds East and are for the determination of angles only.

The above described tract was surveyed by George F. Seymour, Ohio Professional Surveyor No. 6044, May 29, 1996.

SUBDIVISION REGULATIONS WAIVED PENDING HEALTH DEPT. APPROVAL sco Allarket Approved Mathematically DATE 7-10-96

Hocking County Engineer's office By In 1 H Date 7-10-40

#### EXHIBIT "A"

Being a part of the tract of land that is now or formerly in the name of John and Julie Hettinger as recorded in Deed Book 218 at page 627, Hocking County Recorder's Office, said tract being part of the northwest quarter of Section 31, T12N, R19W, Perry Township, Hocking County, State of Ohio and being more particularly described as follows:

Beginning, for reference, at a stone found on the northwest corner of Fractional Lot 2 in Section 31;

Thence along the north line of Fractional Lot 2, South 86 degrees 29 minutes 53 seconds East a distance of 592.21 feet to an iron pin with a plastic identification cap stamped "Vista-6378" found;

Thence leaving the north line of Fractional Lot 2, North 50 degrees 58 minutes 44 seconds East a distance of 114.83 feet to a P.K. Nail set in the center of State Route 180 and the grantor's most southerly corner;

Thence along the center of State Route 180 and the grantor's west line, North 21 degrees 23 minutes 15 seconds East a distance of 680.08 feet to a point being the principal place of beginning for the tract herein described;

Thence continuing along the center of said road and the grantor's west line, North 21 degrees 23 minutes 15 seconds East a distance of 326.00 feet to a point;

Thence leaving the center of said road and the grantor's west line and with a new line through the grantor's land, South 65 degrees 10 minutes 45 seconds East, passing through 5/8" X 30" iron pins with plastic identification caps set at 30.00 feet and 244.00 feet, going a total distance of 284.31 feet to a point in Laurel Creek and on the grantor's east line;

Thence along the grantor's east line and within Laurel Creek the following two courses

- 1. South 26 degrees 25 minutes 18 seconds West a distance of 219.99 feet to a point, and;
- 2. South 30 degrees 16 minutes 14 seconds West a distance of 106.00 feet to a point

Thence leaving said creek and the grantor's east line and with a new line through the grantor's land, North 65 degrees 10 minutes 45 seconds West, passing through 5/8" X 30" iron pins with plastic identification caps set at 40.57 feet and 218.57 feet, going a total distance of 248.57 feet to the principal place of beginning, containing 2.008 acres, more or less, and subject to the right of way of State Route 180 and all easements of record.

All 5/8" X 30" iron pins with plastic identification caps set are stamped "Seymour & Associates".

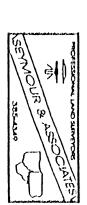
The bearings used in the above described tract were based on the north line of Fractional Lot 2 in Section 31 as bearing South 86 degrees 29 minutes 53 seconds East and are for the determination of angles only.

The above described tract was surveyed by George F. Seymour, Ohio Professional Surveyor No. 6044, May 29, 1996.

Approved - Mathematically
Hocking County Engineer's office
By Mart Date 7-10-46

SUBDIVISION REGULATIONS WAINED PENDING HEALTH DEPT. APPROVAL

BY Ja See DATE 7-10-96



Being a part of the tract of land that is now or formerly in the name of John and Julie Hettinger as recorded in Deed Book 218 at page 627, Hocking County Recorder's Office, said tract being part of the northwest quarter of Section 31, T12N, R19W, Perry Township, Hocking County, State of Ohio and being more particularly described as follows:

Beginning, for reference, at a stone found on the northwest corner of Fractional Lot 2 in Section 31;

Thence along the north line of Fractional Lot 2, South 86 degrees 29 minutes 53 seconds East a distance of 592.21 feet to an iron pin with a plastic identification cap stamped "Vista-6378" found;

Thence leaving the north line of Fractional Lot 2, North 50 degrees 58 minutes 44 seconds East a distance of 114.83 feet to a P.K. Nail set in the center of State Route 180 and the grantor's most southerly corner, said Railroad Spike being the principal place of beginning for the tract herein described;

Thence along the center of State Route 180 and the grantor's west line, North 21 degrees 23 minutes 15 seconds East a distance of 680.08 feet to a point;

Thence leaving the center of said road and the grantor's west line and with a new line through the grantor's land, South 65 degrees 10 minutes 45 seconds East, passing through 5/8" X 30" iron pins with plastic identification caps set at 30.00 feet and 208.00 feet, going a total distance of 248.57 feet to a point in Laurel Creek and on the grantor's east line;

Thence along the grantor's east line and within Laurel Creek, South 30 degrees 16 minutes 14 seconds West a distance of 285.15 feet to a point, said point being referenced by a 1/2" iron pin with a plastic identification cap stamped "MPB - 6803" found which bears, South 43 degrees 22 minutes 20 seconds East a distance of 8.85 feet;

Thence leaving said creek and continuing along the grantor's east line the following four courses:

- 1. South 35 degrees 56 minutes 50 seconds West a distance of 126.28 feet to an iron pin with a plastic identification cap stamped "Vista -6378" found;
- 2. South 17 degrees 23 minutes 46 seconds West a distance of 99.81 fee to an iron pin with a plastic identification cap stamped "Vista -6378" found;
- 3. North 57 degrees 49 minutes 41 seconds West a distance of 80.36 feet to an iron pin with a plastic identification cap stamped "Vista -6378" found, and;
- 4. South 50 degrees 58 minutes 44 seconds West a distance of 203.22 feet to the principal place of beginning, containing 2.590 acres, more or less, and subject to the right of way of State Route 180 and all easements of record.

All 5/8" X 30" iron pins with plastic identification caps set are stamped "Seymour & Associates".

The bearings used in the above described tract were based on the north line of Fractional Lot 2 in Section 31 as bearing South 86 degrees 29 minutes 53 seconds East and are for the determination of angles only.

The above described tract was surveyed by George F. Seymour, Ohio Professional Surveyor No. 6044, May 29, 1996.

SEVINO PLESSON MO STUDENCE (ES)

Approved - Mathematically
Rocking County Engineer's office
By 71 A H Dato 7-10-90

SUBDIVISION REQUILATIONS WARVED PENDING HEALTH DEPT. APT TO LOL

BY Jy

7-10-96

Being a part of the tract of land that is now or formerly in the name of John and Julie Hettinger as recorded in Deed Book 218 at page 627, Hocking County Recorder's Office, said tract being part of the northwest quarter of Section 31, T12N, R19W, Perry Township, Hocking County, State of Ohio and being more particularly described as follows:

Beginning, for reference, at a stone found on the on the northwest corner of Fractional Lot 2 in Section 31;

Thence along the north line of Fractional Lot 2, South 86 degrees 29 minutes 53 seconds East a distance of 592.21 feet to an iron pin with a plastic identification cap stamped "Vista-6378" found;

Thence leaving the north line of Fractional Lot 2, North 50 degrees 58 minutes 44 seconds East a distance of 114.83 feet to a P.K. Nail set in the center of State Route 180 and the grantor's most southerly corner;

Thence along the center of State Route 180 and the grantor's west line, North 21 degrees 23 minutes 15 seconds East a distance of 1006.08 feet to a point being the principal place of beginning for the tract herein described;

Thence continuing along the center of said road and the grantor's west line, North 21 degrees 23 minutes 15 seconds East a distance of 260.00 feet to a point;

Thence leaving the center of said road and the grantor's west line and with a new line through the grantor's land, South 65 degrees 10 minutes 45 seconds East, passing through 5/8" X 30" iron pins with plastic identification caps set at 30.00 feet and 304.00 feet, going a total distance of 344.95 feet to a point in Laurel Creek and on the grantor's east line;

Thence along the grantor's east line and within Laurel Creek the following two courses

- 1. South 35 degrees 26 minutes 03 seconds West a distance of 241.36 feet to a point, and;
- 2. South 26 degrees 25 minutes 18 seconds West a distance of 22.31 feet to a point;

Thence leaving said creek and the grantor's east line and with a new line through the grantor's land, North 65 degrees 10 minutes 45 seconds West, passing through 5/8" X 30" iron pins with plastic identification caps set at 40.31 feet and 254.31 feet, going a total distance of 284.31 feet to the principal place of beginning, containing 1.865 acres, more or less, and subject to the right of way of State Route 180 and all easements of record.

All 5/8" X 30" iron pins with plastic identification caps set are stamped "Seymour & Associates".

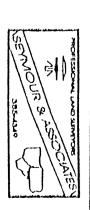
The bearings used in the above described tract were based on the north line of Fractional Lot 2 in Section 31 as bearing South 86 degrees 29 minutes 53 seconds East and are for the determination of angles only.

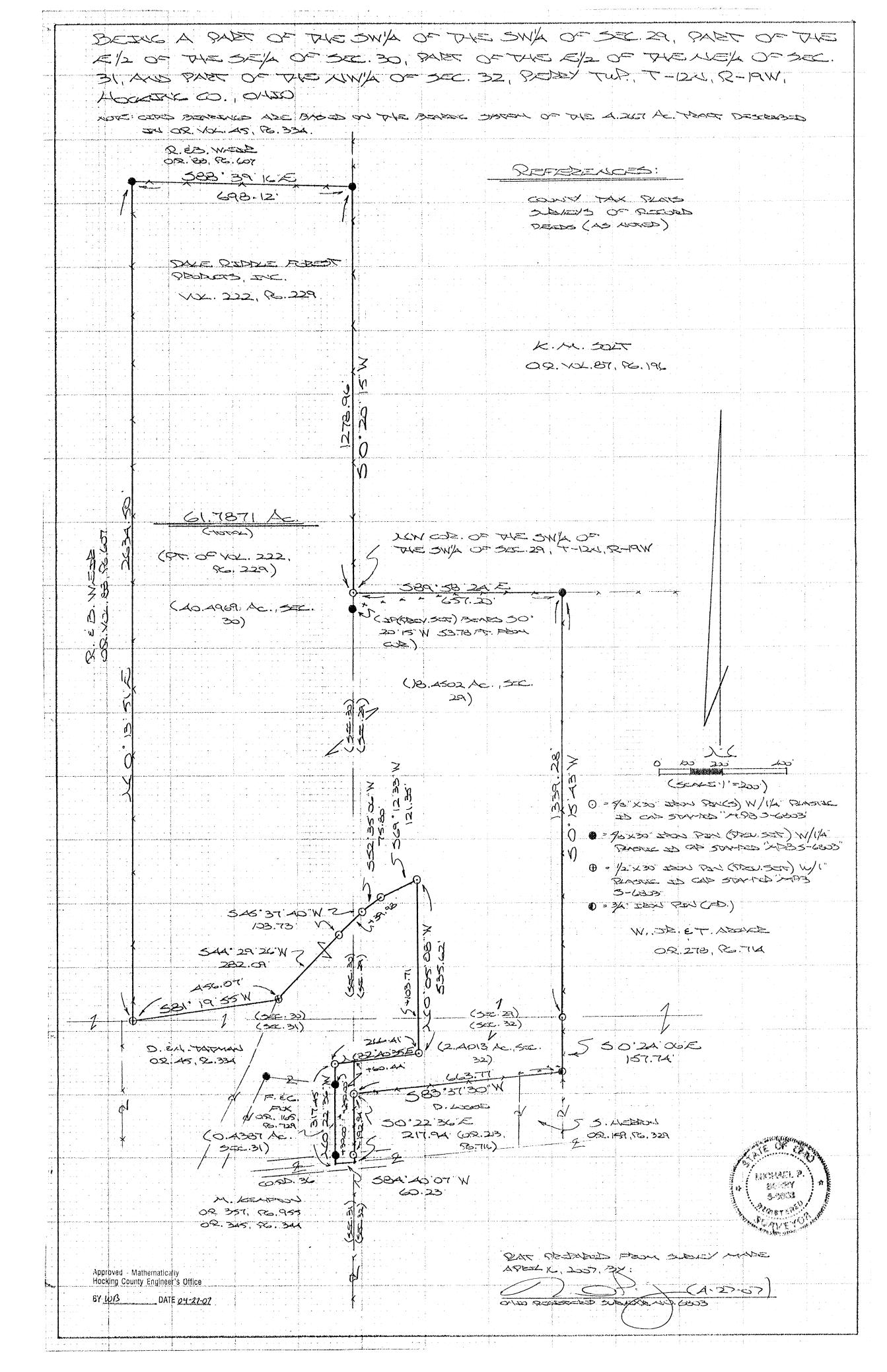
The above described tract was surveyed by George F. Seymour, Ohio Professional Surveyor No. 6044, May 29, 1996.

Approved - Mathematically
Hocking County Engineer's office
By M J H Data 7-10-46

SUBDIVISION REGULATIONS WAIVED PENDING HEALTH DEPT. APPROVAL

BY ty seet The 7-10-91





#### DESCRIPTION OF SURVEY FOR DALE RIDDLE FOREST PRODUCTS

Being a part of tracts of land described in Vol. 222, Pg. 229, Hocking Co. Deed Records, situated in the SW ¼ of the SW ¼ of Sec. 29, the E ½ of the SE ¼ of Sec. 30, the E ½ of the NE ¼ of Sec. 31, and the NW ¼ of Sec. 32, Perry Twp., T-12N, R-19W, Hocking Co., Ohio, and being more particularly described as follows:

Beginning at an iron pin set on the NW corner of the SW ¼ of the SW ¼ of Sec. 29, said pin being referenced by a 5/8" iron pin previously set which bears S 0 degrees 20" 15" W a distance of 53.78 ft.;

Thence, with the north line of said SW ¼ of the SW ¼, S 89 degrees 58' 24" E a distance of 657.20 ft. to a 5/8" iron pin previously set;

Thence, with the west line of a tract described in O.R. 278, Pg. 714, the following two (2) courses:

- 1) S 0 degrees 15' 43" W a distance of 1339.28 ft. to an iron pin set on the north line of Sec. 32;
- 2) S 0 degrees 24' 06" E a distance of 157.74 ft. to a 3/4" iron pin found on the NE corner of the tract described in O.R. Vol. 159, Pg. 329;

Thence, with the north line of said tract and an extension thereof, S 83 degrees 37' 30" W a distance of 663.77 ft. to an iron pin set on the east line of Sec. 31;

Thence, with said east line, S 0 degrees 22' 36" E, passing an iron pin set at 192.94 ft., going a total distance of 217.94 ft. to a point in the center of Co. Rd. No. 36;

Thence, with the centerline of Co. Rd. 36, S 84 degrees 40' 07" W a distance of 60.23 ft. to a point;

Thence, with the east line of the 1.8389 Ac. tract described in O.R. Vol. 165, pg. 729 and an extension thereof, N 0 degrees 22' 36" W, passing 5/8" iron pins previously set at 30.00 ft. and 250.00 ft., going a total distance of 371.45 ft. to an iron pin set;

Thence with new lines the following six (6) courses:

- 1) N 82 degrees 40' 35" E, passing a point on the west line of Sec. 32 at 60.44 ft., going a total distance of 266.41 ft. to an iron pin set;
- 2) N 0 degrees 05' 08" W, passing a point on the south line of Sec. 29 at 103.71 ft., going a total distance of 535.62 ft. to an iron pin set;
- 3) S 69 degrees 12' 33" W a distance of 121.35 ft. to an iron pin set;
- 4) S 52 degrees 35' 06" W a distance of 75.80 ft. to an iron pin set;
- 5) S 45 degrees 37' 40" W, passing a point on the east line of Sec. 30 at 39.98 ft., going a total distance of 103.73 ft. to an iron pin set;
- 6) S 44 degrees 29' 26" W a distance of 282.09 ft. to a ½" iron pin previously set on the northern-most corner of the 4.2667 Ac. tract described in O.R. Vol. 45, Pg. 334;

Thence, with the north line of said tract, S 81 degrees 19' 55" W a distance of 456.07 ft. to a ½" iron pin previously set;

Thence, with part of the east boundary of the tract described in O.R. Vol. 88, Pg. 607, N 0 degrees 13' 51" E a distance of 2634.50 ft. to a 5/8" iron pin previously set;

Thence S 88 degrees 39' 16" E a distance of 698.12 ft. to a 5/8" iron pin previously set on the east line of Sec. 29;

Thence, with said section line, S 0 degrees 20' 15" W a distance of 1278.96 ft. to the place of beginning, containing 18.4502 acres in Sec. 29, 40.4969 acres in Sec. 30, 0.4387 acre in Sec. 31, and 2.4013 acres in Sec. 32, making a total of 61.7871 acres, more or less, and being subject to the right-of-way of Co. Rd. 36 and all valid easements.

Cited bearings are based on the bearing system of the 4.2667 Ac. tract described in O.R. Vol. 45, Pg. 334.

All iron pins described as being set are 5/8" X 30" with a 1 1/4" plastic I.D. cap stamped "M.P.B. S-6803".

All 5/8" iron pins described as being previously set are 30" long with 1 1/4" plastic I.D. cap stamped "M.P.B. S-6803".

All ½" iron pins described as being previously set are 30" long with 1" plastic I.D. cap stamped "M.P.B. S-6803".

The above description is the result of an actual survey made by Michael P. Berry, Ohio Registered Surveyor No. 6803, on March 6, 2007.

Approved Mathematically Hocking County Engineer's Office

EY WB DATE 04-27-07

Michael P. Berry #6803

PAR OF THE SWIP OF SEE 29, OF THE E/2 OF THE SEL OF SEC. 30, PART OF ELE/2 OF THE KEK OF SEE 31 AND BAR OF THE LIWK SEC. 32, PEDRY TWP, T-12N, R-19W, NOCKING CO., OAD CEDED MEREURS ARE PART ON THE PRESENT OF THE A MET ARE. HART D-02000 20 02, VX. A5, Ro. 334. DALE RUDGE TODETT CHARGE VOL. 222, PG. 229 N(45. 37 40 E 103.73 Manual Comment (SCA) So JES LING SET OF JULY CLASSIC ID "といろして" くらしょくといい (200 (200 (200) (200) PLASTIC SO CO STAND 1ECB-C C EXISTAN WATER WELL 1,00055 Ac., 50c.30) (SCC DA) (0.570) Ac. 55c. 32) D. E.M. TATURAL (1,7360 Ac., OR. VOL. 25, Ro. 334 266 Al ( ELD ENGE ( E) & 300 WARENIA EME oproved - Mathematically ockling County Engineer's Office DATE 03-20-07 (5000 500) D. LOCKE O.R. 213, PG. 716 052,165, 72,729 g co. 50. 36 55 COZ. 1.8329 he 84, 30 25 M TXCT, O.R. 165 (2). 製作。コ ( . OC ) 729 REFERENCES: M. KEMBOU O.R. 3245, PC. 344 COUNTY TAX PLATS 08.357, R. 955 SOEVEYS OF RECORD THE OF DEEDS (AS LONED) リスト かりとう くろんり アント § **6** € : 6-6-65 MARCH C, ROOT, BY: (3-20-07 ころんからんかんの、6803

#### DESCRIPTION OF SURVEY FOR DALE RIDDLE FOREST PRODUCTS

Being a part of tracts of land described in Vol. 222, Pg. 229, Hocking Co. Deed Records, situated in the SW ¼ of the SW ¼ of Sec. 29, the E ½ of the SE ¼ of Sec. 30, the E ½ of the NE ¼ of Sec. 31, and the NW ¼ of Sec. 32, Perry Twp., T-12N, R-19W, Hocking Co., Ohio, and being more particularly described as follows:

Beginning at a ½" iron pin previously set on the northern-most corner of the 4.2667 Ac. tract described in O.R. Vol. 45, Pg. 334;

Thence with a series of new lines the following seven (7) courses:

- 1) N 44 degrees 29' 26" E a distance of 282.09 ft. to an iron pin set;
- 2) N 45 degrees 37' 40" E, passing a point on the west line of Sec. 29 at 61.24 ft., going a total distance of 103.73 ft. to an iron pin set;
- 3) N 52 degrees 35' 06" E a distance of 75.80 ft. to an iron pin set;
- 4) N 69 degrees 12' 33" E a distance of 121.35 ft. to an iron pin set;
- 5) S 0 degrees 05' 08" E, passing a point on the north line of Sec. 32 at 426.86 ft., going a total distance of 535.62 ft. to an iron pin set;
- 6) S 82 degrees 40' 35" W, passing a point on the east line of Sec. 31 at 205.96 ft., going a total distance of 266.41 ft. to an iron pin set;
- 7) S 0 degrees 22' 36" E a distance of 67.45 ft. to an iron pin previously set on the NE corner of the 1.8389 Ac. tract described in O.R. Vol. 165, Pg. 729:

Thence with the north and west lines of said 1.8389 Ac. tract the following two (2) courses:

- 1) N 83 degrees 01' 20" W a distance of 219.29 ft. to a 5/8" iron pin previously set;
- 2) S 26 degrees 53' 22" W, passing a 5/8" iron pin previously set at 300.00 ft., going a total distance of 330.00 ft. to a point in the center of Co. Rd. 36;

Thence, with the centerline of said county road, S 84 degrees 30' 52" W a distance of 71.06 ft. to a point;

Thence leaving Co. Rd. 36 and with the east boundary of the previously cited 4.2667 Ac. tract the following two (2) courses:

- 1) N 26 degrees 53' 22" E, passing a ½" iron pin previously set at 23.83 ft., going a total distance of 373.91 ft. to a ½" iron pin previously set;
- 2) N 21 degrees 48' 05" E, passing a point on the south line of Sec. 30 at 160.09 ft., going a total distance of 231.69 ft. to the place of beginning, containing 1.7863 acres, in Sec. 29, 1.0635 acres in Sec. 30, 1.7360 acres in Sec. 31, and 0.5702 acres in Sec. 32, making a total of 5.156 acres, more or less, and being subject to the right-of-way of Co. Rd. 36 and all valid easements.

Cited bearings are based on the bearing system of the 4.2667 Ac. tract described in O.R. Vol. 45, Pg. 224.

All iron pins described as being set are 5/8" X 30" with a 1 ¼" plastic I.D. cap stamped "M.P.B. S-6803".

All 5/8" iron pins described as being previously set are 30" long with a 1 1/4" plastic I.D. cap stamped M.P.B. S-6803".

All ½" iron pins described as being previously set are 30" long with a 1" plastic I.D. cap stamped "M.P.B. S-6803".

The above description is the result of an actual survey made by Michael P. Berry, Ohio Registered Surveyor No. 6803, on March 6, 2007.

Approved - Mathematically Hocking County Engineer's Office

EY 63 WB DATE 03-20-07

Michael P. Berry

#690

indigates de la companya de la compa

arane A Court of

#### DESCRIPTION OF WATER LINE EASEMENT

Being a 30.0 ft. wide water line easement across part of a tract of land described in Vol. 222, Pg. 229, Hocking Co. Deed Records, situated in the E ½ of the NE ¼ of Sec. 31, Perry Twp., T-12N, R-19W, Hocking Co., Ohio. The centerline of said easement is described as follows:

Beginning at a point on the east line of the 1.8389 Ac. tract described in O.R. Vol. 165, Pg. 729, from which the SE corner of said tract bears S 0 degrees 22' 36" E a distance of 42.83 ft.;

Thence S 78 degrees 00' 00" E a distance of 39.80 ft. to an existing water well; Thence, N 1 degrees 08" 03" W, passing an existing water well at 216.45 ft., going a total distance of 231.45 ft. to a point of termination.

The above description is the result of an actual survey made by Michael P. Berry, Ohio Registered Surveyor No. 6803, on March 6, 2007.

Approved - Mathematically Hocking County Engineer's Office

EY WB DATE 03-20-01

Michael P. Berry

#6803

BETWO A DART OF THE SWILL OF SEC. 29, THE EL OF THE SEL OF SEC. 30, PART OF THE E/2 OF THE NEW OF SEE. 31, AND BAR OF THE NWY 32, 95MM TUN, T-12N, R-19W, HOCKING CO., OHD とりなり、これでは MINERAL OF THE PERSON OF THE A. WIT AC. YOUT DESCENSE 2008, W. AS. RS. 334. DAVE PERONE MOVED PRANCES VOL. 222, PG. 229 N(45.37 40 E 103.73 (SCAL = 1=100) 0 = 5/38 X 30 = 2001 PIN ( SET OR Stan ser ) W/1/2" DRASTIC JID "ECON SOUNDE" LOSS COS" ⊕ = 1/2 × 30" 2200 (200) (200) W/1" PLASTIC ID CO STUDIO MD 3-6803" EXECUTATION WATER WELL 1,0895 Ac., SCC. 30) (SEC. 29) ( 55C . 32) 1 (0,5492 Ac. 5EC. 32) D. EM. TATAL (1.7166 Ac., OR VOL 25 12 334 260 1 (ELD ENS. E) & 300, MULESTANE TELES Approved - Mathematically Hocking County Engineer's Office BY WB DATE 03-20-07 (520 sec) Rev. 04-14-2001 WB D. LOCKE O.R. 213, 96,716 052.165, 76.729 Q CO. 5D. 36 5= COD. 1.8329 Ac 284, 30 25 HACT, O.R. 165, Rs. 71.06 729 REFERENCES; M. KEMDOON O.R. 3245, PC. 344 COUNT TAX PLAS O.R. 357, R. 955 とうけんり しり できらか DEEDS (AS NOTHER) MICHAEL P. のころいなりとののないないので BERRY 9-0003 0/0/016/ UL C, 2007, 194: MONEROSE DOW 500 14-16-07

### DESCRIPTION OF SURVEY FOR DALE RIDDLE FOREST PRODUCTS

Being a part of tracts of land described in Vol. 222, Pg. 229, Hocking Co. Deed Records, situated in the SW ¼ of the SW ¼ of Sec. 29, the E ½ of the SE ¼ of Sec. 30, the E ½ of the NE ¼ of Sec. 31, and the NW ¼ of Sec. 32, Perry Twp., T-12N, R-19W, Hocking Co., Ohio, and being more particularly described as follows:

Beginning at a ½" iron pin previously set on the northern-most corner of the 4.2667 Ac. tract described in O.R. Vol. 45, Pg. 334;

Thence with a series of new lines the following seven (7) courses:

- 1) N 44 degrees 29' 26" E a distance of 282.09 ft. to an iron pin set;
- 2) N 45 degrees 37' 40" E, passing a point on the west line of Sec. 29 at 63.76 ft., going a total distance of 103.73 ft. to an iron pin set;
- 3) N 52 degrees 35' 06" E a distance of 75.80 ft. to an iron pin set;
- 4) N 69 degrees 12' 33" E a distance of 121.35 ft. to an iron pin set;
- 5) S 0 degrees 05' 08" E, passing a point on the north line of Sec. 32 at 431.92 ft., going a total distance of 535.62 ft. to an iron pin set;
- 6) S 82 degrees 40' 35" W, passing a point on the east line of Sec. 31 at 205.96 ft., going a total distance of 266.41 ft. to an iron pin set;
- 7) S 0 degrees 22' 36" E a distance of 67.45 ft. to an iron pin previously set on the NE corner of the 1.8389 Ac. tract described in O.R. Vol. 165, Pg. 729:

Thence with the north and west lines of said 1.8389 Ac. tract the following two (2) courses:

- 1) N 83 degrees 01' 20" W a distance of 219.29 ft. to a 5/8" iron pin previously set;
- 2) S 26 degrees 53' 22" W, passing a 5/8" iron pin previously set at 300.00 ft., going a total distance of 330.00 ft. to a point in the center of Co. Rd. 36;

Thence, with the centerline of said county road, S 84 degrees 30' 52" W a distance of 71.06 ft. to a point;

Thence leaving Co. Rd. 36 and with the east boundary of the previously cited 4.2667 Ac. tract the following two (2) courses:

- 1) N 26 degrees 53' 22" E, passing a ½" iron pin previously set at 23.83 ft., going a total distance of 373.91 ft. to a ½" iron pin previously set;
- 2) N 21 degrees 48' 05" E, passing a point on the south line of Sec. 30 at 157.52 ft., going a total distance of 231.69 ft. to the place of beginning, containing 1.8007 acres, in Sec. 29, 1.0895 acres in Sec. 30, 1.7166 acres in Sec. 31, and 0.5492 acres in Sec. 32, making a total of 5.156 acres, more or less, and being subject to the right-of-way of Co. Rd. 36 and all valid easements.

Cited bearings are based on the bearing system of the 4.2667 Ac. tract described in O.R. Vol. 45, Pg. 224.

All iron pins described as being set are 5/8" X 30" with a 1 ¼" plastic I.D. cap stamped "M.P.B. S-6803".

All 5/8" iron pins described as being previously set are 30" long with a 1 1/4" plastic I.D. cap stamped M.P.B. S-6803".

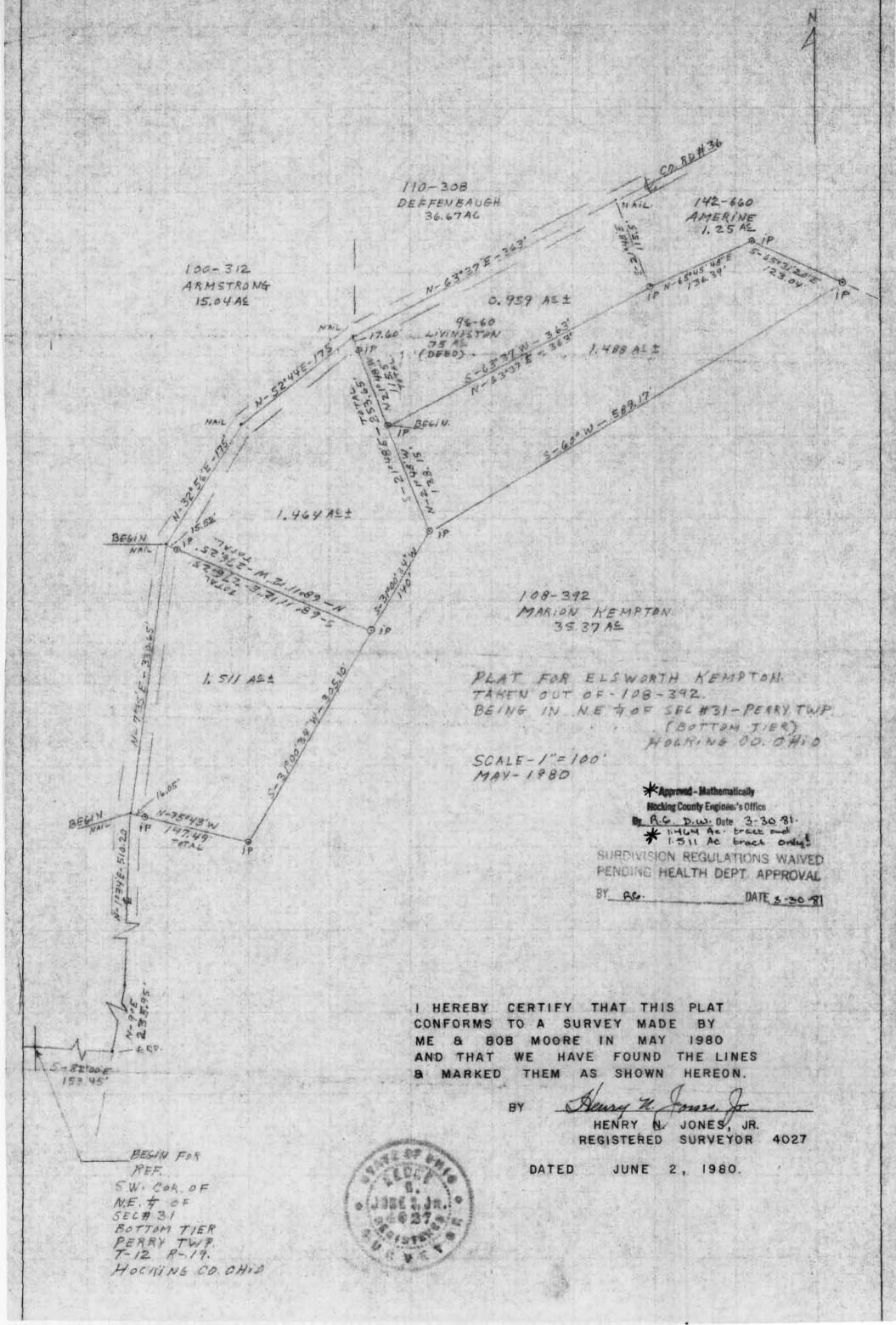
All ½" iron pins described as being previously set are 30" long with a 1" plastic I.D. cap stamped "M.P.B. S-6803".

The above description is the result of an actual survey made by Michael P. Berry, Ohio Registered Surveyor No. 6803, on March 6, 2007.

APPROVED MATHEMATICALLY
Hocking County Engineer's Office
By: WB Date: M. 04 D. 14 Y. 2007

Michael P. Bern

#6803



Being part of the Northeast Quarter of Section 31, Perry Township, TR 12, R. 19, Hocking County, Chio and more particularly described as follows:

Beginning for a point of reference at the Southwest Corner of the Northeast Quarter of Section 31, (Bottom Tier),

Perry Township, T. 12, R. 19, Hocking County, Ohio

Thence 5 88° 00' E for a distance of 153.45 feet to a point in the centerline of Thompson Ridge Road (Co Rd. No 36).

Thence N 9° 00' E with and along the centerline of

Thompson Ridge Road for a distance of 235.95 feet to a point;

Thence continuing with the center of Thompson Ridge Road

N 1°34' E for a distance of 510. 20 feet to a nail at the

true place of beginning of this description:

Thence N 7° 35' E with and along the center of Thompson

Ridge Road for a distance of 330.65 feet to a nail;

Thence 5 68° 11' 12" E for a distance of 276.25 feet to an iron pin, passing on iron pin on line of 15.52 feet;

Thence 5 31° 00' 34" W for a distance of 305.10 feet

to an iron pin

To the second of the second of

Thence N 75° 43' W for a distance of 147.49 feet to the nail at the place of beginning of this description, passing an Iron pm on line at 131.44 feet, containing 1.511 acres, more or less, of land subject to Highway and any other easements of record.

This description prepared by Henry N. Jones, Jr. Registered Surveyor No 4027 from a survey of the premises made in May 1980.

Approved - Mathematically
Hocking County Engineer's Office
By Dw R.G. Date 3-30-51

SUBDIVISION REGULATIONS WAIVED PENDING HEALTH DEPT. APPROVAL

BY RG: DATE 3-30-81

# KEMPTON 1.464 Ac desce.

LAKEY A KENIFTERS 16553 Physper Redy Pol

Being part of the Northeast Quarter of Section 31, Perry Township, Tp. 12, R. 19, Hocking County, Ohio and more particularly described as follows,

Beginning for a point of reference at the southwest Corner of the Northeast Quarter of Section 31, (Bottom Tier) Perry Township, T. 12, R. 19, Hocking County, Chic

Thence 588° 00 E for a distance of 153.45 feet to a point in the centerline of Thompson Ridge Road (Co. Rd. No 36)

Thence northwardly with and along the center line of Thompson Ridge Road the following bearings and distances VIZ. N 9°00'E 235,95 feet; N 1°34'E 510. 20 feet and N 7° 35 E 330.65 feet to a nail of the true place of beginning of this description;

Thence continuing with the center of Thompson Ridge Road

N 32° 56 E 175.00 feet to a nail;

Thence N 52° 44'E with and along the center of Thompson Ridge Road for a distance of 175.00 feet to a nail; Thence 5 21° 48' E for a distance of 253.65 feet to an won pin, passing an iron pin on line at 17.60 teet, and passing another iron pin on line at 115.50 feet;

Thence 5 31° 00' 34" W for a distance of 140.00 test

to on iron pin;

Thence N 68° 11' 12' W for a distance of 276.25 test to the true place of beginning of this description, passing on iron pin on line at 260.73 feet, containing 1.464 acres, more or less of land, subject to Highway and any other easements of record.

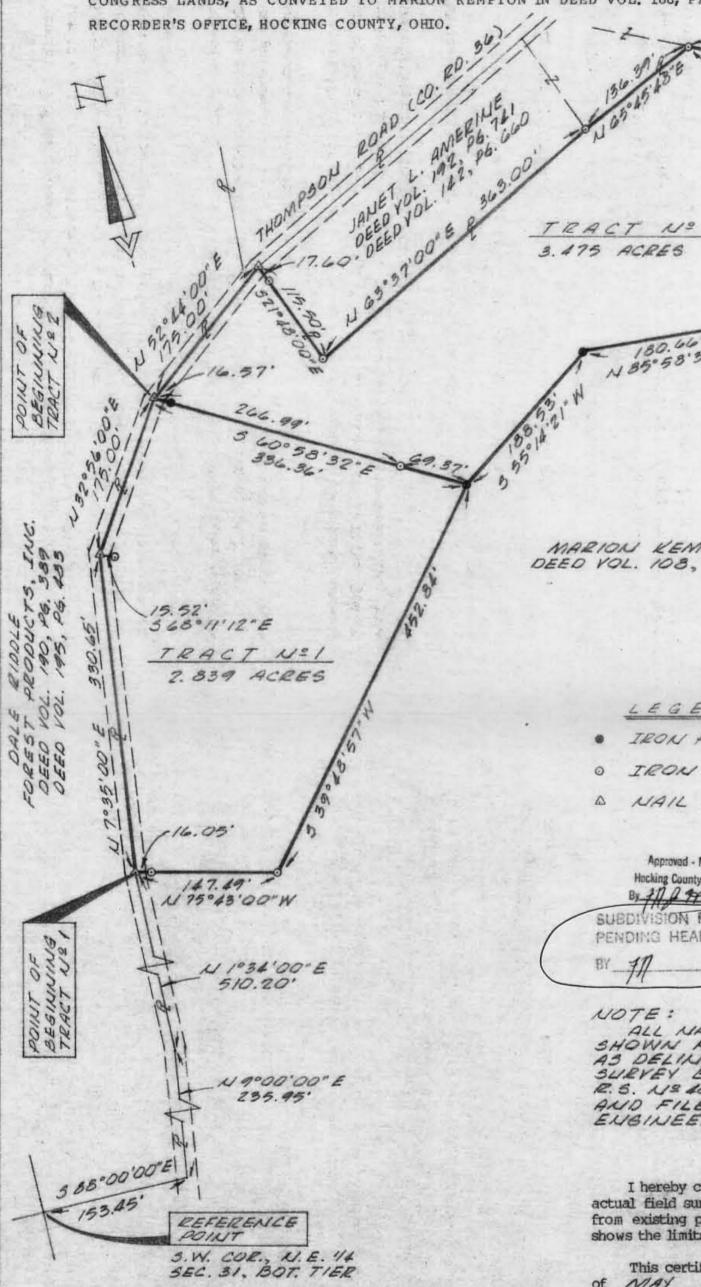
This description prepured by Henry H Jones, Jr Req. Surveyor No 4027, from a survey of the property made in May 1980

Approved - Mathematically Hocking County Engineer's Office 61 RC . Dw Date 3:30-81 SUBDIVISION REGULATIONS WAIVED PENDING HEALTH DEPT. APPROVAL

BY AG. DATE 3-30-81

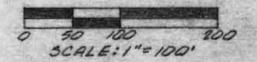
# PLAT OF SURVEY

SITUATED IN THE STATE OF OHIO, COUNTY OF HOCKING, TOWNSHIP OF PERRY AND BEING A PART OF A 35.37 ACRE PARCEL OF LAND LOCATED IN THE NORTHEAST QUARTER OF SECTION 31, TOWNSHIP 12, RANGE 19, CONGRESS LANDS, AS CONVEYED TO MARION KEMPTON IN DEED VOL. 108, PAGE 392, ALL RECORDS OF THE



The bearing system for this plat is based on transit compass needle bearings, adjusted for local declination, observed on survey traverse courses.

All I.P.'s set are 1/2 inch (inside diameter) iron pipe with plastic identification caps.



MARION KEMPTON DEED VOL. 108, PG. 392

180.66 N 85°58'32"W

LEGEND

TRON PIN SET

IRON PIN FOUND

NAIL FOUND

Approved - Mathematically Hocking County Engineer's office By 37 9 Date 5-9-86

SUBDIVISION REGULATIONS WAIVED PENDING HEALTH DEPT. APPROVAL BOTH Tracts

PVEY

DATE 5-9-86

15" SASSAFRAS TREE ON CORNER

Deses. Sec

NOTE: ALL NAILS AND IRON PINS FOUND ARE THE SAME AS DELINEATED ON A PLAT OF SURVEY BY HENRY W. JONES, JR. AND FILED IN THE HOCKING CO. ENGINEER'S OFFICE.

I hereby certify that this plat was prepared from an actual field survey of the premises in May of 1986 and from existing public records and that said plat correctly shows the limits of the parcel to be conveyed.

This certification was made by me on this 82 day of MAY , 1986.

OF JERRY Jerry L. Cassell, Registered Surveyor No. 6378

> for VISTA SURVEYING SERVICES, INC.

20525 Buena Vista Rd. Rockbridge, Ohio 43149

3150

# DESCRIPTION OF TRACT NO. 1

Situated in the State of Ohio, County of Hocking, Township of Perry, and being a part of a 35.37 acre parcel of land located in the northeast quarter of Section 31 (bottom tier), Township 12, Range 19, Congress Lands as conveyed to Marion Kempton (hereinafter refered to as "Grantor") in Deed Volume 108, Page 392, all records of the Recorder's Office, Hocking County, Ohio and being more particularly described as follows:

Commencing for reference at the southwest corner of the northeast quarter of Section 31;

Thence with the half section line of Section 31, S 88° 00' 00" E a distance of 153.45 feet to a point in the center of Thompson Road (County Road 36);

Thence N 9° 00° 00° E with the center of Thompson Road a distance of 235.95 feet to a point;

Thence continuing with the center of Thompson Road, N 1° 34' 00" E a distance of 510.20 feet to a nail found, said nail being the true POINT OF BEGINNING for Tract No. 1 as herein described;

Thence continuing with the center of Thompson Road, N 7° 35' 00" E a distance of 330.65 feet to a nail found, to which an iron pin found bears S 68° 11' 12" E a distance of 15.52 feet;

Thence continuing with Thompson Road, N 32° 56' 00" E a distance of 175.00 feet to a nail found, said nail being the northwesterly property corner of the parcel herein described;

Thence S 60° 58' 32" E through the Grantor's lands a distance of 336.36 feet (passing an iron pin set at 16.57 feet and an iron pin found at 266.99 feet) to an iron pin set, said iron pin being the northeasterly property corner of the parcel herein described;

Thence continuing through the Grantor's lands S 39° 48' 57" W a distance of 452.84 feet to an iron pin found, said iron pin being the southeasterly property corner of the parcel herein described;

Thence continuing through the Grantor's lands N 75° 43' 00" W a distance of 147.49 feet (passing an iron pin found at 131.44 feet) to the point of beginning, containing 2.839 acres, more or less, and subject to all legal easements and rights of way of record.

The bearing system for this description is based on transit compass needle bearings, adjusted for local declination, observed on survey traverse courses.

All iron pins set are 1/2 inch diameter iron pipe with plastic identification caps.

This description was prepared on May 8, 1986 by Jerry L. Cassell, Registered Surveyor No. 6378 and is based on an actual field survey of the premises and existing public records.

Approved - Mathematically
Hocking County Engineer's office
By 11 1 3 Date 5-9-86

SUBDIVISION REGULATIONS WAIVED PENDING HEALTH DEPT. APPROVAL

BY 411

DATE 5-9-86

APPROVED LOGAN-HOCKING COUNTY

HEALTH DEPT.

Note 5-23-86 Rd

# DESCRIPTION OF TRACT NO. 2

Situated in the State of Ohio, County of Hocking, Township of Perry, and being a part of a 35.37 acre parcel of land located in the northeast quarter of Section 31 (bottom tier), Township 12, Range 19, Congress Lands as conveyed to Marion Kempton (hereinafter referred to as "Grantor") in Deed Volume 108, Page 392, all records of the Recorder's Office, Hocking County, Ohio and being more particularly described as follows:

Commencing for reference at the southwest corner of the northeast quarter of Section 31;

Thence with the half section line of Section 31, S 88° 00° 00° E a distance of 153.45 feet to a point in the center of Thompson Road (County Road 36);

Thence N 9° 00' 00" E with the center of Thompson Road a distance of 235.95 feet to a point;

Thence continuing with the center of Thompson Road, N 1° 34' 00" E a distance of 510.20 feet to a nail found;

Thence continuing with the center of Thompson Road, N 7° 35' 00" E a distance of 330.65 feet to a nail found, to which an iron pin found bears S 68° 11' 12" E a distance of 15.52 feet;

Thence continuing with Thompson Road, N 32° 56' 00" E a distance of 175.00 feet to a nail found, said nail being the true POINT OF BEGINNING for Tract No. 2 as herein described;

Thence continuing with Thompson Road N 52° 44° 00° E a distance of 175.00 feet to a nail found, said nail being a property corner of the Grantor and the northwesterly property corner of a 0.75 acre parcel of land as conveyed to Janet L. Amerine in Deed Volume 192, Page 741;

Thence S 21° 48' 00" E along a property line of the Grantor and the westerly property line of the aforementioned Amerine 0.75 acre parcel a distance of 115.50 feet (passing an iron pin found at 17.60 feet) to an iron pin found, said iron pin being a property corner of the Grantor and the southwesterly property corner of the afforementioned Amerine 0.75 acre parcel;

Thence N 63° 37' 00" E along a property line of the Grantor and the southerly property line of the aforementioned Amerine 0.75 acre parcel a distance of 363.00 feet to an iron pin found, said iron pin being a property corner of the Grantor, the southeasterly property corner of the afforementioned Amerine 0.75 acre parcel, and a property corner of a 1.25 acre parcel of land as conveyed to Janet L. Amerine in Deed Volume 142, Page 660;

Thence N 65° 45' 48" E along a property line of the Grantor and the southerly property line of the aforementioned Amerine 1.25 acre parcel a distance of 136.39 feet to an iron pin found, said iron pin being a corner of the Grantor and a corner of the aforementioned Amerine 1.25 acre parcel;

Thence S 65° 31' 20" E along a property line of the Grantor and the southerly property line of the aforementioned Amerine 1.25 acre parcel a distance of 312.52 feet (passing an iron pin found at 123.04 feet) to a 15" Sassafras tree, said tree marks the north-easterly property corner of the parcel herein described;

Thence through the Grantor's lands the following four (4) courses:

- 1) S 61° 38' 07" W a distance of 326.09 feet to an iron pin set;
- 2) N 85° 58' 32" W a distance of 180.66 feet to an iron pin set;
- 3) S 55° 14' 21" W a distance of 188.53 feet to an iron pin set;
- 4) N 60° 58' 32" W a distance of 336.36 feet (passing an iron pin found at 69.37 feet and an iron pin set at 319.79 feet) to the point of beginning, containing 3.475 acres, more or less, and subject to all legal easements and rights of way of record.

The bearing system for this description is based on transit compass needle bearings, adjusted for local declination, observed on survey traverse courses.

All iron pins set are 1/2 inch diameter iron pipe with plastic identification caps.

This description was prepared on May 8, 1986 by Jerry L. Cassell, Registered Surveyor No. 6378 and is based on an actual field survey of the premises and existing public records.

Approved - Mathematically
APPROVED Hocking County Engineer's office
LOGAN-HOCKING COUNTY A Date 5 1-86

SUBDIVISION REGULATIONS WAIVED PENDING HEALTH DEPT. APPROVAL

BY 711 DATE 5-9-86

Date 5-23-86 Rel

BEING A PART OF THE NEW OF SEC. 31, PERRY TWP, T-12N, R-19W, HOCKING CO., OAJO MOTE: CITED BEARINGS ARE ROTATED TO A PREVIOUS SURVEY AND ARE FOR THE DETERMENTATION OF ANGLES ONLY. REFERENCES: COUNTY TAX PLATS SUBJEYS OF RECORD DEEDS (AS MOTES) 200 SCALE: ) = 100 C. DEFFENBAUGH Q= /2 TRON DIN(S) W/ID CAP YOL. 110, PG.308 @ STEEL ANE (F) 40.20 YOL, MA. 96, 133 · - SPIKE MAIL (F) A = WOODEN CORNER POST(F) JAMET L. AMERINE \* EXISTING FENCE VOL.)42 PG.660 VOL. 192 85.741 R. CONCROYE 25 65 34 18 W 368.72 19065 Ac. VOL. 118, 96.149 562.15 M. KEMPTON VOL. 108, PG. 392 \*Approved - Mathematically Hocking County Engineer's office I WEREBY DECLARE THAT THIS PLAT IS A TRUE AND By 111 Date 6-6-86 ACCURATE REPRESENTATION OF THE PREMISES SHOWN \* Must Have Description HEREON AS DETERMENED BY AN ACTUAL SURVEY Prior To Transfer MADE UNDER MY DIRECT SUPERVISION ON THE 5TH DAY OF MAY 1986 SSTERED SURVEYOR NO LEOS

BETUC A PART OF THE NEW OF THE SWILL OF SEC. 31 PERRY TWP, T-12N, R-19W. MOCKING CO., OMIO NOTE COND DEPENDS ARE BASED ON THE EAST LINE OF THE DWIN AS RUNNING N 2 30 00 E. REFERENCES: COUNTY TAX FLATS SURVIOUS OF RECORD DEEDS (AS NOTED) ME COR. OF THE SWA OF SEC. 31, PERRY TWP. T-124, R-19W D. & J. RIDDLE YUL 201 PG 504 CELEBOOKS PLMP 379.80 94.54 MOUSE) 537"28 49 W 180 19 17 E 39.20 SCALE: )"=50 1.013 ACRES " IRON PERE (F) = R/R SPOKE (F) (PT. 0= YOL. 201 96.504) = SPICE NATIL (F) E. BURNELL & EXISTING FENCE M. KARSHWER VOL. 99, PG. 55 YOL. 111 PG. 158 I ARREST DECLARE THAT THIS PLAT IS A YOUR AND ACCURAGE REPRESENTATION OF THE PREMISES SHOWN MERROL AS DETERMENTS BY AN ACTUAL SURVEY MADE UNDER MY DIRECT SURCEVISION ON THE IAT DAY OF MAY PABT. Approved - Mathematically Hocking County Engineer's office By FN Date 6-387 5URVEYOR NO. 6803 MICHAEL P CONDITIONAL APPROVAL/TRANSFER-Not to BERRY be used as separate building site or 5-6803 transferred as an independent parcel in the See Deed Transferred 10-14-87

# DESCRIPTION OF SURVEY FOR DALE & JACQULINE RIDDLE

Being a part of a 6.50 acre tract last transferred to D. & J. Riddle in Vol.201, Pg.504, Hocking Co. Deed Records, situated in the NE% of the SW% of Sec. 31, Perry Twp., T-12N, R-19W, Hocking Co., Ohio, and being more particularly described as follows:

Beginning at a point in the center of Co. Rd. No. 36 (Thompson Rd.), said point being referenced by the NE corner of the SW4 of said Sec. 31 which bears, by previous survey, S 87° 30' 00" E a distance of 94.54 ft. and N 2° 30' 00" E a distance of 1030.17 ft.;

Thence, with the center of said Co. Rd. No. 36 the following three (3) courses:

- 1) S  $37^{\circ}$  28' 49" W a distance of 39.20 ft. to a spike nail found;
- 2) S  $47^{\circ}$  14' 12" W a distance of 174.98 ft. to a spike nail found;
- 3) S 59° 44' 19" W a distance of 218.47 ft. to a R/R spike found on the SE corner of a tract last transferred to Eleanor Bowers in Vol. 172, Pg. 281;

Thence, leaving Co. Rd. No. 36 and with the east line of said Bower's tract, N  $9^{\circ}$  39' 17" W a distance of 198.98 ft. to a point in an existing fence, said point being referenced by an iron pipe found which bears N  $9^{\circ}$  39' 17" W a distance of 36.74 ft.;

Thence, with a new line, N 80° 19' 17" E a distance of 379.80 ft. to the place of beginning, containing 1.013 acres, more or less, and being subject to the right-of-way of Co. Rd. No. 36 and all valid easements.

Cited bearings are based on the east line of the SW4 of Sec. 31 as running N  $2^{\rm O}$  30' 00" E.

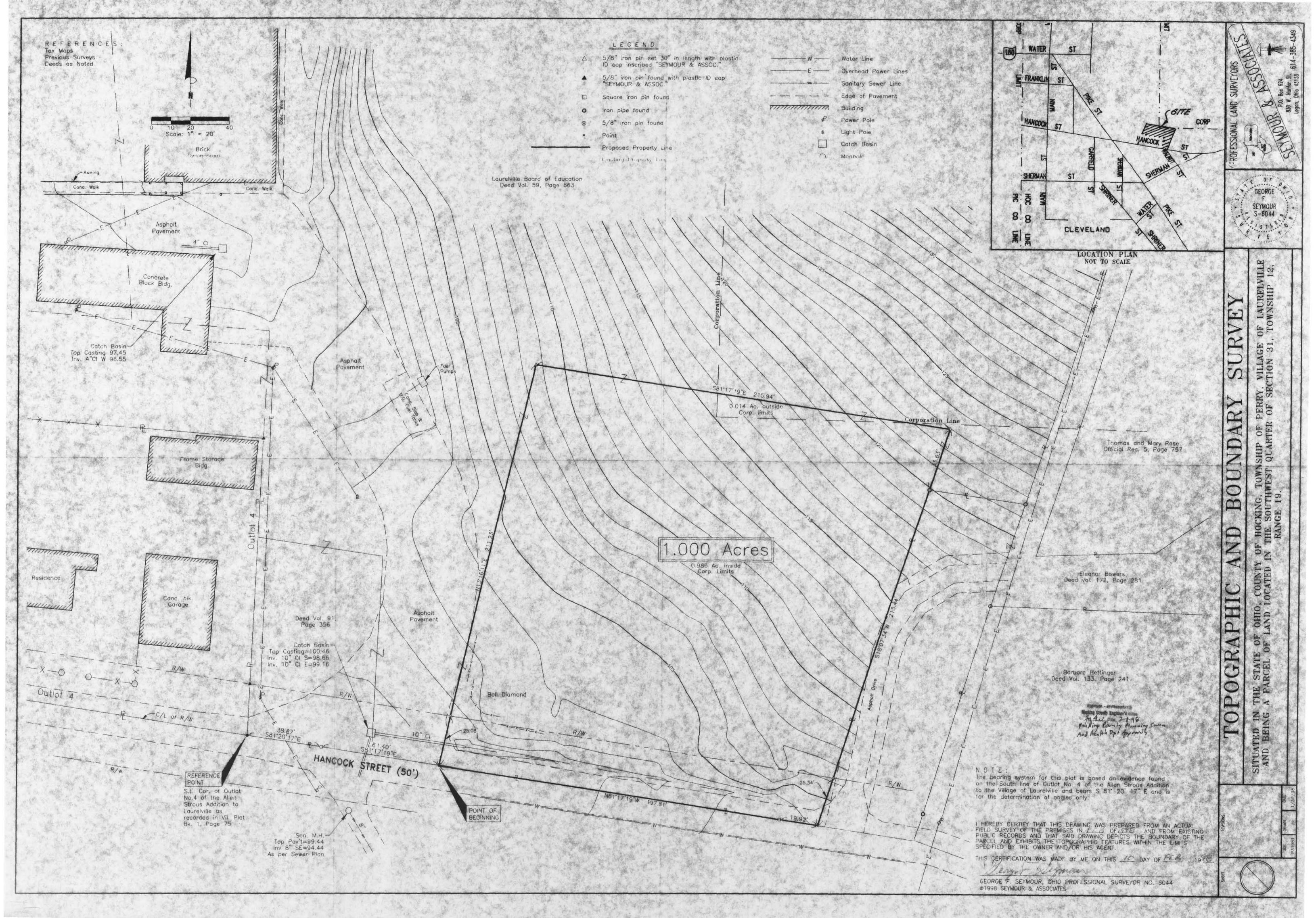
The above description is the result of an actual survey made by Michael P. Berry, Ohio Registered Surveyor No. 6803, on May 14, 1987.

Approved - Mathematically \*
Hocking County Engineer's office
By H2 FN Date 6-3-87

Michael P. Berry

CONDITIONAL APPROVAL/TRANSFER-Not to be used as separate building site or transferred as an independent parcel in the future without Planning Commission and/or health Dept. approval.

See Deed Transferred
10-14-87



# EXHIBIT "A"

Being a part of the tract of land that is now or formerly in the name of Laurelville Board of Education as recorded in Deed Book 59 at page 663, Hocking County Recorder's Office, said tract being part of the southwest quarter of Section 31, T12N, R19W, Perry Township, Hocking County, State of Ohio, and being more particularly described as follows:

Beginning, for reference, at the southeast corner of Outlot No. 4 of the Allen Strous Addition to Laurelville as recorded in Village Plat Book 1 at page 75 and in the centerline of the right-of-way of Hancock Street;

Thence along the centerline of the right-of-way of Hancock Street the following two courses;

- 1. South 81 degrees 20 minutes 17 seconds East a distance of 38.67 feet to a 1" square bar found, and:
- 2. South 81 degrees 17 minutes 19 seconds East a distance of 61.40 feet to a point on the grantor's south line and the principal place of beginning for the tract herein described;

Thence leaving the centerline of the right-of-way of Hancock Street and the grantor's south line, North 13 degrees 16 minutes 11 seconds East, passing through a 5/8" X 30" iron pin with a plastic identification cap set at 25.08 feet, going a total distance of 211.23 feet to a 5/8" X 30" iron pin with a plastic identification cap set;

Thence South 81 degrees 17 minutes 19 seconds East a distance of 215.94 feet to a 5/8" X 30" iron pin with a plastic identification cap set;

Thence South 18 degrees 07 minutes 34 seconds West, passing through an iron pipe found at 33.63 feet and passing through a 5/8" X 30" iron pin with a plastic identification cap set at 188.10 feet, going a total distance of 213.44 feet to a point in the centerline of the right-of-way of Hancock Street and a grantor's corner;

Thence along the centerline of the right-of-way of Hancock Street and the grantor's south line, North 81 degrees 17 minutes 19 seconds West, passing through a square iron pin found at 19.92 feet, going a total distance of 197.81 feet to the principal point of beginning, containing 0.014 acre outside the corporation limit and 0.986 acre inside the corporation limit, for a total of 1.000 acre, more or less, and subject to all easements of record.

All 5/8" X 30" iron pins with plastic identification caps set are stamped "Seymour & Associates".

The bearings used in the above described tract were based on the south line of Outlot No. 4 of the Allen Strous Addition to Laurelville as bearing South 81 degrees 20 minutes 17 seconds East and are for the determination of angles only.

The above described tract was surveyed by George F. Seymour, Ohio Professional Surveyor No. 6044, in February of 1998.

Approved - Mathematically
Hocking County Engineer's office
El Jy Au Date 2-11-98
Pending County Planning Command Health Dyot Approvals

APPROVED LOGAN-HOCKING COUNTY HEALTH DEPT.

Date 2-12-98 KRM



BESUG A PART OF FRAC. 2005 NO.1, NO.3, E, NO.7 OF SEE 30, T-12N, R-PW, AND PART OF THE NEX OF SEC. 31, PERRY TUP, T-124, R-AW, HOLKENG CO., 0430 NOTE COMES BEARING WISE ABBITEARLY ASSESSED AND ARE FOR DETERMINATION OF ANCHES ONLY. W. EH. 2055 VOL. 175, 86.345, 350, C. DEFFEUBAUCH YOL. 110, 96,308 VOL. 194, 96, 133 CNOL. 182,96.825, VOL. 194, 96, 133) 698.12 X 88 58 38 W FARM NO. 9 200.9298 Ac. (451AL) (Pt. OF VOL. 110, PG. 308 EVOL. 194, PG. 133): ( 166.0917 Ac., SEC. 30) COSLEGAS WELL) N.O. (SCALE: )"=300") 5 9000 (2) W (2) WE "05 X 8/2 = 0 0 = 1/2" x 30" 3204 Pau (9854. 557) AND ATIM 584.39 VOL. 202 [ = STONE MONUMENT (FD) ( CT) TOOR STUDEN WELCOW = A REFERENCES: COUNTY TAX PLATS SURVEYS OF DEED SEC. 31 1880 PLAT DISTURBLE D. EN. TRAMAN DEEDS (AS NOWD) 0 2. VOL. 45, (34.8381 Ac., 96.334 SEE. 31) (10/00001.500) 30005 NI 16' 36'1E 25.61 FROM COR) & R.ER. ANDDESOY VOL 207, 96,318 190 R. E.E. CONGROUS Approved - Mathematically YOL. 118, 85, 149 Mocking County Engineer's office By 24 Au Date 8-9-96
Revised 6-27-96 PLAT PREPARED FROM SLEVEY MADE APRIL 24 TO JULY 27, AGG, BY: MHOMAEL P 52 RRY NO. 4803 SONCIALE 5-4803 25VIGED: 8-26-96

# DESCRIPTION OF 200.9298 AC. TRACT

Being a part of a tract of land last transferred in Vol. 194, Pg. 133, Hocking Co. Deed Records, situated in Fractional Lots No. 1, No. 3, and No. 7 of Sec. 30, T-12N, R-19W, and in the NE 1/4 of Sec. 31, Perry Twp., T-12N, R-19W, Hocking Co., Ohio, and being more particularly described as follows:

Beginning at an iron pin set on the SW corner of Frac. Lot No. 3 of Sec. 30; Thence, with the west line of said Fractional Lot, N 0 degrees 00' 24" E a distance of 2635.83 ft. to a stone monument found;

Thence, continuing with said west line N 0 degrees 02' 23" W a distance of 439.49 ft. to a stone monument found;

Thence S 54 degrees 59' 29" W a distance of 267.64 ft. to an iron pin set; Thence N 15 degrees 30' 00" W, passing an iron pin set at 75.00 ft., going a total distance of 157.05 ft. to a point in the center of Laurel Creek;

Thence, with the center of said Laurel Creek the following four (4) courses:

- 1) N 60 degrees 29' 03" E a distance of 206.01 ft. to a point;
- 2) N 63 degrees 27' 14" E a distance of 711.92 ft. to a point;
- 3) N 70 degrees 59' 44" E a distance of 462.08 ft. to a point;
- 4) N 55 degrees 27' 28" E a distance of 71.08 ft. to a point, said point being referenced by an iron pin set which bears N 48 degrees 03' 54" W a distance of 57.97

Thence leaving the center of said Laurel Creek and with the north line of the 42.5629 Ac. tract described in Vol. 182, Pg. 825, the following four (4) courses:

- 1) N 60 degrees 56' 21" E a distance of 552.31 ft. to an iron pin set;
- 2) N 68 degrees 00' 10" E a distance of 435.06 ft. to an iron pin set;
- 3) S 83 degrees 05' 03" E a distance of 321.90 ft. to an iron pin set;
- 4) N 79 degrees 20' 22" E a distance of 156.90 ft. to a wooden corner post found;

Thence, with the east line of Sec. 30, S 0 degrees 03' 16" E a distance of 1469.73 ft. to an iron pin set on the NE corner of the 41.0 Ac. tract described in Vol. 222, Pg. 229;

Thence with the north and west lines of said 41.0 Ac. tract the following two (2) courses:

- 1) N 88 degrees 58' 38" W a distance of 698.12 ft. to an iron pin set;
- 2) S 0 degrees 05' 31" E a distance of 2634.50 ft. to an iron pin previously set on the north line of Sec. 31;

Thence, with said north line, S 89 degrees 39' 01" W a distance of 32.31 ft. to an iron pin previously set;

Thence, with the west line of the 4.2667 Ac. tract described in O.R. Vol. 45, Pg. 334, S 0 degrees 01' 25" E a distance of 520.59 ft. to a point in the center of Co. Rd. No. 36, said point being referenced by an iron pin previously set which bears N 1 degree 16' 58" E a distance of 25.61 ft.;

Thence with the center of Co. Rd. No. 36 the following thirteen (13) courses:

- 1) S 70 degrees 25' 20" W a distance of 177.04 ft. to a point;
- 2) S 67 degrees 41' 33" W a distance of 96.80 ft. to a point;
- 3) S 73 degrees 35' 09" W a distance of 125.39 ft. to a point;
- 4) S 78 degrees 29' 26" W a distance of 136.98 ft. to a point;
- 5) S 73 degrees 25' 53" W a distance of 98.55 ft. to a point;
- 6) S 65 degrees 08' 50" W a distance of 102.46 ft. to a point;
- 7) S 54 degrees 31' 44" W a distance of 215.36 ft. to a point;
- 8) S 51 degrees 31' 46" W a distance of 200.55 ft. to a point;
- 9) S 51 degrees 26' 56" W a distance of 174.81 ft. to a point; 10) S 56 degrees 38' 53" W a distance of 101.29 ft. to a point;
- 11) S 60 degrees 37' 19" W a distance of 238.39 ft. to a point;
- 12) S 57 degrees 22' 39" W a distance of 176.68 ft. to a point;
- 13) S 48 degrees 38' 35" W a distance of 92.17 ft. to a point;

Thence, leaving Co. Rd. No. 36 and with the east line of the 15.04 Ac. tract described in Vol. 195, Pg. 483, N O degrees 18' 14" W, passing an iron pin set at 46.11 ft., going a total distance of 1424.02 ft. to the place of beginning, containing 166.0917 acres in Sec. 30 and 34.8381 acres in Sec. 31, making a total of 200.9298 acres, more or less, and being subject to the right-of-way of Co. Rd. No. 36 and all valid easements.

Cited bearings were arbitrarily assigned and are for the determination of angles only.

All iron pins described as being set are 5/8" X 30" with an attached plastic identification cap.

All iron pins described as being previously set are 1/2" X 30" with an attached plastic identification cap.

The above description is the result of an actual survey made by Michael P. Berry, Ohio Registered Surveyor No. 6803, from April 24, to July 27, 1996.

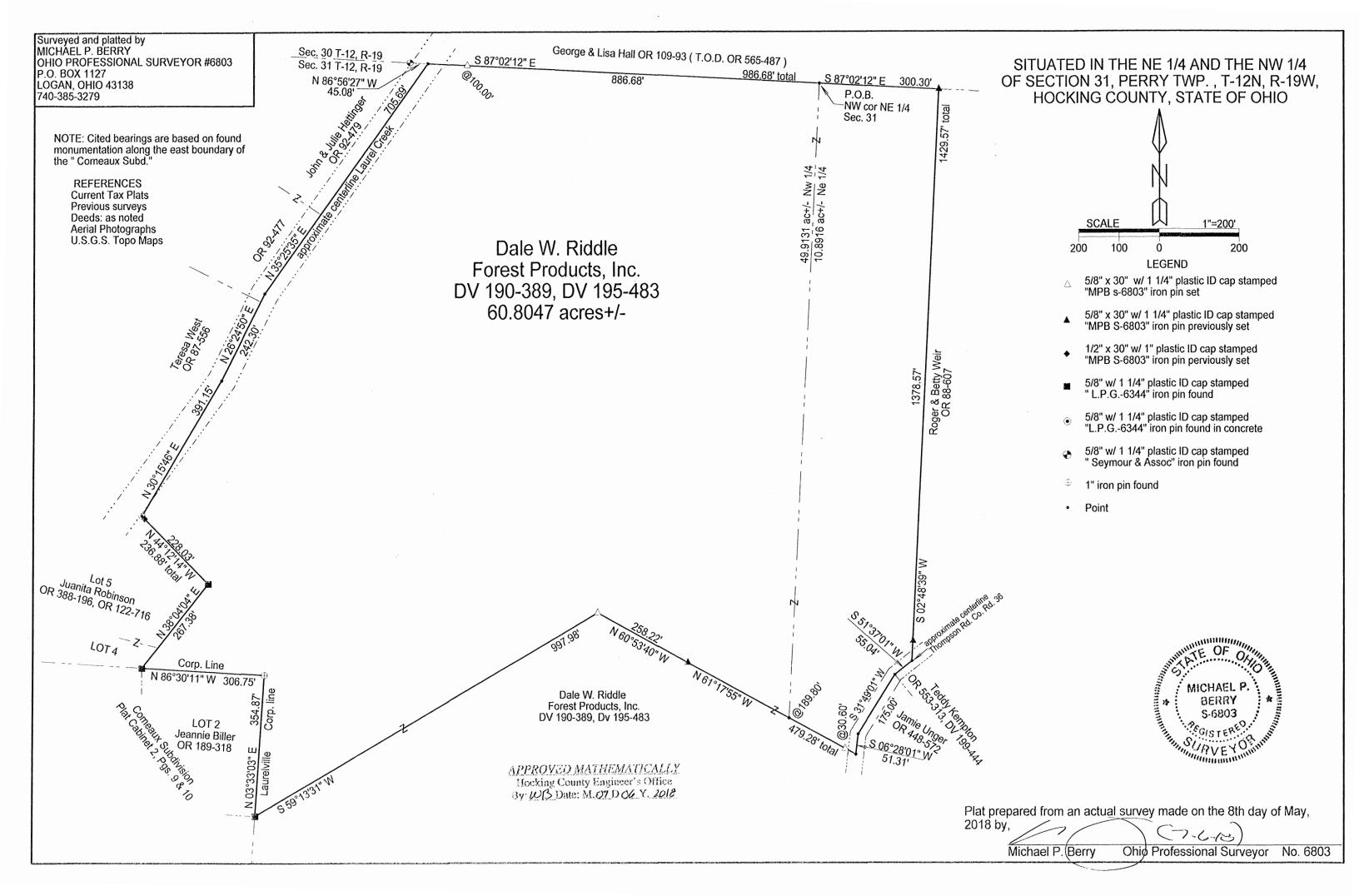
Approved · Mathematically

Nocking County Engineer's office

By 114. Date 9-9-96

Michael P. Berry

#6803



#### DESCRIPTION OF SURVEY FOR DALE RIDDLE FOREST PRODUCTS

Being a part of the 15.04 Ac, Tract 1 and the 132. Ac. Tract 2 of Vol. 190, Pg. 389, Hocking County Deed Records, situated in the NE ¼ and the NW ¼ of Sec. 31, Perry Twp., T-12N, R-19W, Hocking County, Ohio, and being more particularly described as follows;

Beginning at a point on the NW corner of said NE ¼ of Sec. 31;

Thence, with the north line of said NE ¼, S 87 degrees 02' 12" E a distance of 300.30 ft. to an iron pin previously set on the NW corner of the 34.8381 Ac. tract described in O.R. Vol. 88, Pg. 607;

Thence leaving the north line of Sec. 31 and with the west line of said 34.8381 Ac. tract, S 2 degrees 48' 39" W, passing an iron pin previously set at 1378.57 ft., going a total distance of 1429.57 ft. to a point in the approximate centerline of Co. Rd. 36 (Thompson Rd.);

Thence with previously established lines along the approximate centerline of Co. Rd. 36 the following three (3) courses:

- 1) S 51 degrees 37' 01" W a distance of 55.04 ft. to a point;
- 2) S 31 degrees 49' 01" W a distance of 175.00 ft. to a point;
- 3) S 6 degrees 28' 01" W a distance of 51.31 ft. to a point;

Thence leaving Co. Rd. 36 and with new lines the following three (3) courses:

- 1) N 61degrees 17' 55" W, passing an iron pin set at 30.60 ft. and passing a point on the west line of the previously cited 15.04 Ac. tract at 189.80 ft., going a total distance of 479.28 ft. to an iron pin previously set;
- 2) N 60 degrees 53' 40" W a distance of 258.22 ft. to an iron pin set;
- 3) S 59 degrees 13' 31" W a distance of 997.98 ft. to a Gerstner pin found on the SE corner of Lot No. 2 of the "Comeaux Subd." (Plat Cabinet 2 Pgs. 9 & 10);

Thence with the east and north lines of said Lot No. 2 and along the Village of Laurelville corporation line the following two (2) courses:

- 1) N 3 degrees 33' 03" E a distance of 354.87 ft. to a 1" iron pin found;
- 2) N 86 degrees 30' 11" W a distance of 306.75 ft. to a Gerstner pin found on the easterly boundary of Lot No. 4 of said Comeaux Subd.;

Thence, leaving said Laurelville corporation line and with the east lines of Lots 4 and 5 of said Comeaux Subd., N 38 degrees 04' 04" E a distance of 267.38 ft. to a Gerstner pin found;

Thence, with the northerly line of said Lot 5, N 44 degrees 12' 14" W, passing a ½" iron pin previously set at 228.03 ft., going a total distance of 236.88 ft. to a Gerstner pin found in concrete on the easterly bank of Laurel Creek;

Thence leaving the Comeaux Subd. and with previously surveyed lines along the approximate centerline of Laurel Creek the following three (3) courses:

- 1) N 30 degrees 15' 46" E a distance of 391.15 ft. to a point;
- 2) N 26 dégrees 24' 50" E a distance of 242.30 ft. to a point;
- 3) N 35 degrees 25' 35" E a distance of 705.69 ft. to a point on the north line of Sec. 31, said pin being referenced by a 5/8" iron pin with a 1 1/4" plastic I.D. cap "Seymour & Assoc". found which bears N 86 degrees 56' 27" W a distance of 45.08 ft,;


Thence, with said north section line and along the north line of said NW ¼, S 87 degrees 02' 12" E, passing an iron pin set at 100.00 ft., going a total distance of 986.68 ft. to the place of beginning, containing 10.8916 acres out of the 15.04 Ac. tract in the NE ¼ and 49.9131 acres out of the NW ¼, making a total of 60.8047 acres, more or less, and being subject to the right-of-way of Co. Rd. 36 and all valid easements.

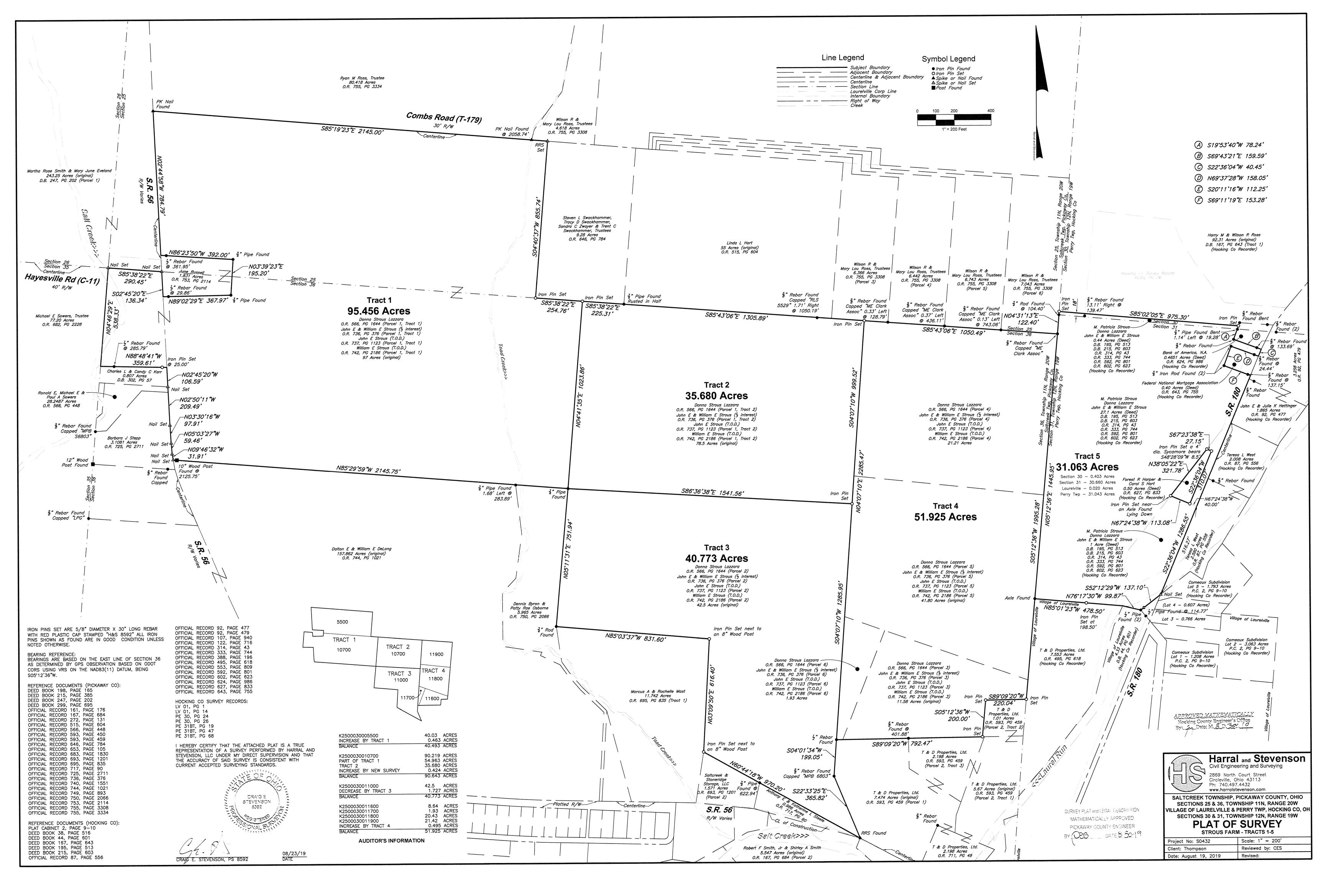
Cited bearings are based on found monumentation along the east boundary of the "Comeaux Subd.". All iron pins described as being set or previously set are, unless otherwise indicated, 5/8" X 30" with a 1 ¼" plastic I.D. cap stamped "M.P.B. S-6803".

All  $\frac{1}{2}$ " iron pins described as being previously set are  $\frac{1}{2}$ " X 30" with a 1" plastic I.D. cap stamped "M.P.B. S-6803".

All Gerstner pins described as being found are 5/8" with a 1 1/4" plastic I.D. cap stamped "L.P.G.-6344".

The above description is the result of an actual survey made by Michael P. Berry, Ohio Registered Surveyor No. 6803. On May 8, 2018.





# Legal Description Village of Laurelville & Perry Township, Hocking County, Ohio Sections 30 & 31, Township 12N, Range 19W Tract 5 – 31.063 Acres

Situated in the Village of Laurelville and the Township of Perry, County of Hocking, and State of Ohio and in the Congress Lands East of the Scioto River Sections 30 & 31, Township 12N, Range 19W being more particularly bounded and described as follows:

Being all of the remainder of a 27.1 acre tract, all of the remainder of a 1 acre tract and all of the remainder of a 0.44 acre tract described in Deed Book 195, Page 513, Deed Book 215, Page 603, Official Record 314, Page 43, Official Record 333, Page 744, Official Record 592, Page 801, and Official Record 602, Page 623, in the Hocking County Recorder's Office;

Beginning at a 5/8" Rebar Found Capped "ME Clark Assoc" at the north east corner of Section 36, Saltcreek Township, Pickaway County, also being on the line between Township 11N Range 20W and Township 12N, Range 19W and the line between Saltcreek Township, Pickaway County and Perry Township, Hocking County, being the **TRUE POINT OF BEGINNING**:

Thence with said Section, Township and Range Line, and with said Municipal Township and County Line, partly with the west line of said 27.1 acre tract and partly with the west line of said 0.44 acre tract N04°31′13″E (passing a ¾″ Rod Found at 104.40 feet) 122.40 feet to an Iron Pin Set at the north west corner of said 0.44 acre tract;

Thence with the north line of said 0.44 acre tract, being 18 feet distant and parallel to the north line of Section 31, S85°02'05"E (passing a 5/8" Rebar Found 13.11 feet Right at 139.47 feet) 975.30 feet to an Iron Pin Set in the west line of a 0.4651 acre tract described in Official Record 624, Page 986;

Thence with the west line of said 0.4651 acre tract S19°53'40"W 78.24 feet to a 5/8" Rebar Found at the south west corner of said 0.4651 acre tract;

Thence with the south line of said 0.4651 acre tract S69°43'21"E (passing a 5/8" Rebar Found at 133.69 feet) 159.59 feet to a point at the south east corner of said 0.4651 acre tract, also being in the centerline of State Route 180;

Thence with the centerline of State Route 180 S22°36'04"W 40.45 feet to a point at the north east corner of a 0.40 acre tract described in Official Record 643, Page 755;

Thence with the north line of said 0.40 acre tract N69°37'28"W (passing a 5/8" Rebar Found at 24.44 feet) 158.05 feet to a 3/4" Iron Rod Found at the north west corner of said 0.40 acre tract;

Thence with the west line of said 0.40 acre tract S20°11'16"W 112.25 feet to a ¾" Iron Rod Found at the south west corner of said 0.40 acre tract;

Thence with the south line off said 0.40 acre tract S69°11'19"E (passing a 5/8" Rebar Found at 137.15 feet) 153.28 feet to a point in the centerline of State Route 180;

Thence with the centerline of State Route 180 S22°36'04"W 1286.55 feet to a PK Nail Set where the centerline of State Route 180 intersects the south line of said 1 acre tract:

Thence with the south line of said 1 acre tract S52°12'29"W (passing a ½" Pipe Found on the north corporation line of the Village of Laurelville at 114.77 feet) 137.10 feet to a ½" Pipe Found at a corner to said 1 acre tract;

Thence continuing with the south line of said 1 acre tract N76°17'30"W 99.87 feet to a point in Laurel Run at the south west corner of said 1 acre tract, also being the south east corner of said 27.1 acre tract and said corporation line;

Thence with the south line of said 27.1 acre tract, said corporation line and the north line of a 7.553 acre tract described in Official Record 495, Page 618 N85°01'23"W (passing an Iron Pin Set at 198.50 feet) 478.50 feet to an Axle Found at the south west corner of said 27.1 acre tract, and the northwest corner of said corporation line, also being the north west corner of said 7.553 acre tract;

Thence with said Section, Township and Range Line, and with said Municipal Township and County Line, and with the west line of said 27.1 acre tract and leaving the north line of said corporation N05°12'36"E 1445.95 feet to the **TRUE POINT OF BEGINNING**:

Containing 31.063 acres, more or less;

Excepting the following tract of land:

Being all of a 0.50 acre tract described in Official Record 627, Page 833 in the Hocking County Recorder's Office;

Beginning for reference at a 5/8" Rebar Found Capped "ME Clark Assoc" at the north east corner of Section 36, Saltcreek Township, Pickaway County, also being on the line between Township 11N Range 20W and Township 12N, Range 19W and the line between Saltcreek Township, Pickaway County and Perry Township, Hocking County;

Thence with said Section, Township and Range Line, and with said Municipal Township and County Line, and with the west line of said 27.1 acre tract S05°12'36"W 1445.95 feet to an Axle Found at the south west corner of said 27.1 acre tract, also being the north west corner of said 7.553 acre tract and on the northwest corner of the incorporated Village of Laurelville;

Thence with the south line of said 27.1 acre tract and the north line of said 7.553 acre tract S85°01'23"E (passing and Iron Pin Set at 280.00 feet) 478.50 feet to a point in Laurel Run at the south west corner of said 1 acre tract, also being the south east corner of said 27.1 acre tract;

Thence with the south line of said 1 acre tract and leaving said corporation line S76°17'30"E 99.87 feet to a ½" Pipe Found at a corner to said 1 acre tract;

Thence continuing with the south line of said 1 acre tract and crossing said corporation line N52°12'29"E (passing a  $\frac{1}{2}$ " Pipe Found at 22.33 feet) 137.10 feet to a PK Nail Set where the centerline of State Route 180 intersects the south line of said 1 acre tract;

Thence with the centerline of State Route 180 N22°36'04"E 516.27 feet to a point;

Thence on a line through said 1 acre tract N67°24'38"W 40.00 feet to an Iron Pin Set at the south east corner of said 0.50 acre tract, being the **TRUE POINT OF BEGINNING**;

Thence with the south line of said 0.50 acre tract N67°24'38"W 113.08 feet to an Iron Pin Set near an Axle Found Lying Down at the south west corner of said 0.50 acre tract;

Thence with the west line of said 0.50 acre tract N38°05'22"E 321.78 feet to an Iron Pin Set at the north west corner of said 0.50 acre tract (from which a 4 foot diameter Sycamore tree bears S48°28'09"W 8.50 feet);

Thence with the north line of said 0.50 acre tract S67°23'38"E 27.15 feet to an Iron Pin Set at the north east corner of said 0.50 acre tract;

Thence with the east line of said 0.50 acre tract being 40.00 feet distant from and parallel to the centerline of State Route 180 S22°36'04"W 310.07 feet to the **TRUE POINT OF BEGINNING**;

Exception contains 0.499 acres, more or less;

Containing in total after exception 31.063 acres, 0.403 acres being in Section 30 and 30.660 acres in Section 31, 0.020 acres being in the Village of Laurelville and 31.043 acres in the Township of Perry.

Subject to all existing rights-of-way and easements of record.

Bearings are based on the east line of Section 36 as determined by GPS observation based on ODOT CORS using VRS on the NAD83(11) datum, being S05°12'36"W.

Iron Pins Set are 5/8" diameter x 30" long rebar with red plastic cap stamped "H&S 8592"

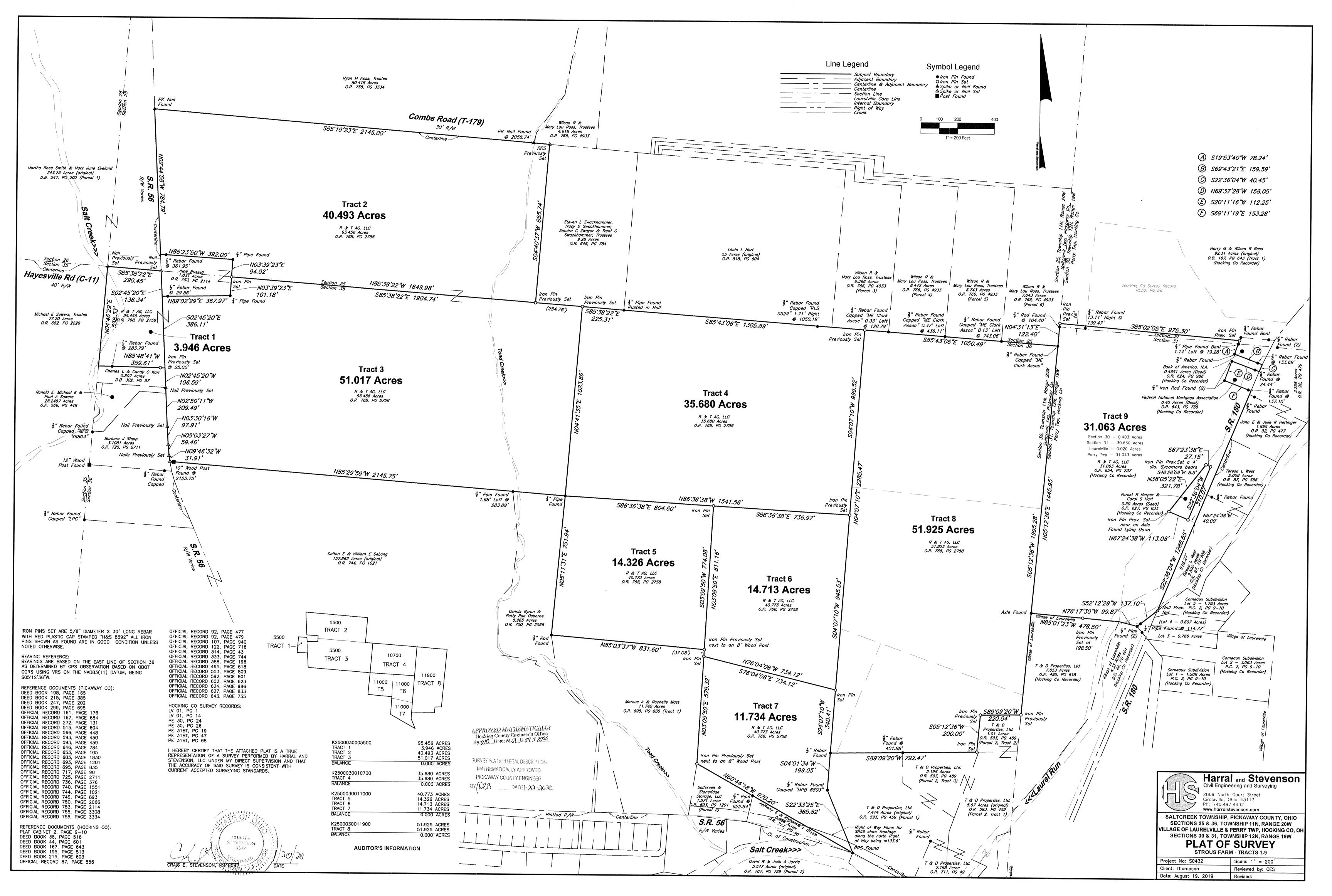
I, Craig E. Stevenson P.S. 8592, hereby certify that the foregoing legal description is a true representation of the conditions as they existed on August 22, 2019 and that the accuracy of same is consistent with accepted surveying standards.

CRAIG E STEVENSON 3592

Craig E. Stevenson P.S. 8592 Harral and Stevenson

PROYED MATHEMATICALLY
Hocking County Hoginser's Office
By: # Date: M. & D. O.K. L. L.

Date



# Legal Description Village of Laurelville & Perry Township, Hocking County, Ohio Sections 30 & 31, Township 12N, Range 19W Tract 9 – 31.063 Acres

Situated in the Village of Laurelville and the Township of Perry, County of Hocking, and State of Ohio and in the Congress Lands East of the Scioto River Sections 30 & 31, Township 12N, Range 19W being more particularly bounded and described as follows:

Being all of a 31.063 acre tract described in Official Record 654, Page 237, in the Hocking County Recorder's Office;

Beginning at a 5/8" Rebar Found Capped "ME Clark Assoc" at the north east corner of Section 36, Saltcreek Township, Pickaway County, also being on the line between Township 11N Range 20W and Township 12N, Range 19W and the line between Saltcreek Township, Pickaway County and Perry Township, Hocking County, being the **TRUE POINT OF BEGINNING**;

Thence with said Section, Township and Range Line, and with said Municipal Township and County Line and with the west line of said 31.063 acre tract N04°31'13"E (passing a ¾" Rod Found at 104.40 feet) 122.40 feet to an Iron Pin Previously Set at the north west corner of said 31.063 acre tract;

Thence with the north line of said 31.63 acre tract, being 18 feet distant and parallel to the north line of Section 31, S85°02'05"E (passing a 5/8" Rebar Found 13.11 feet Right at 139.47 feet) 975.30 feet to an Iron Pin Previously Set in the west line of a 0.4651 acre tract described in Official Record 624, Page 986;

Thence with the west line of said 0.4651 acre tract S19°53'40"W 78.24 feet to a 5/8" Rebar Found at the south west corner of said 0.4651 acre tract;

Thence with the south line of said 0.4651 acre tract S69°43'21"E (passing a 5/8" Rebar Found at 133.69 feet) 159.59 feet to a point at the south east corner of said 0.4651 acre tract, also being in the centerline of State Route 180;

Thence with the centerline of State Route 180 S22°36'04"W 40.45 feet to a point at the north east corner of a 0.40 acre tract described in Official Record 643, Page 755;

Thence with the north line of said 0.40 acre tract N69°37'28"W (passing a 5/8" Rebar Found at 24.44 feet) 158.05 feet to a ¾" Iron Rod Found at the north west corner of said 0.40 acre tract;

Thence with the west line of said 0.40 acre tract S20°11'16"W 112.25 feet to a ¾" Iron Rod Found at the south west corner of said 0.40 acre tract;

Thence with the south line off said 0.40 acre tract S69°11'19"E (passing a 5/8" Rebar Found at 137.15 feet) 153.28 feet to a point in the centerline of State Route 180;

Thence with the centerline of State Route 180 S22°36'04"W 1286.55 feet to a PK Nail Previously Set at the south east corner of said 31.063 acre tract;

Thence with the south line of said 31.063 acre tract S52°12'29"W (passing a ½" Pipe Found on the north corporation line of the Village of Laurelville at 114.77 feet) 137.10 feet to a ½" Pipe Found at a corner to said 31.063 acre tract;

Thence continuing with the south line of said 31.063 acre tract N76°17'30"W 99.87 feet to a point in Laurel Run;

Thence continuing with the south line of said 31.063 acre tract, said corporation line and the north line of a 7.553 acre tract described in Official Record 495, Page 618 N85°01'23"W (passing an Iron Pin Previously Set at 198.50 feet) 478.50 feet to an Axle Found at the south west corner of said 31.063 acre tract, and the northwest corner of said corporation line, also being the north west corner of said 7.553 acre tract;

Thence with said Section, Township and Range Line, and with said Municipal Township and County Line, and with the west line of said 31.063 acre tract and leaving the north line of said corporation N05°12'36"E 1445.95 feet to the **TRUE POINT OF BEGINNING**;

Containing 31.063 acres, more or less;

Excepting the following tract of land:

Being all of a 0.50 acre tract described in Official Record 627, Page 833 in the Hocking County Recorder's Office;

Beginning for reference at a 5/8" Rebar Found Capped "ME Clark Assoc" at the north east corner of Section 36, Saltcreek Township, Pickaway County, also being on the line between Township 11N Range 20W and Township 12N, Range 19W and the line between Saltcreek Township, Pickaway County and Perry Township, Hocking County;

Thence with said Section, Township and Range Line, and with said Municipal Township and County Line, and with the west line of said 31.063 acre tract S05°12'36"W 1445.95 feet to an Axle Found at the south west corner of said 27.1 acre tract, also being the north west corner of said 7.553 acre tract and on the northwest corner of the incorporated Village of Laurelville;

Thence with the south line of said 31.063 acre tract and the north line of said 7.553 acre tract S85°01'23"E (passing and Iron Pin Previously Set at 280.00 feet) 478.50 feet to a point in Laurel Run;

Thence continuing with the south line of said 31.063 acre tract and leaving said corporation line S76°17'30"E 99.87 feet to a ½" Pipe Found;

Thence with the south line of said 31.063 acre tract and crossing said corporation line N52°12'29"E (passing a ½" Pipe Found at 22.33 feet) 137.10 feet to a PK Nail Previously Set at the south east corner of said 31.063 acre tract, also being in the centerline of State Route 180;

Thence with the centerline of State Route 180 N22°36'04"E 516.27 feet to a point;

Thence on a line through said 31.063 acre tract N67°24'38"W 40.00 feet to an Iron Pin Previously Set at the south east corner of said 0.50 acre tract, being the **TRUE POINT OF BEGINNING**;

Thence with the south line of said 0.50 acre tract N67°24'38"W 113.08 feet to an Iron Pin Previously Set near an Axle Found Lying Down at the south west corner of said 0.50 acre tract;

Thence with the west line of said 0.50 acre tract N38°05'22"E 321.78 feet to an Iron Pin Previously Set at the north west corner of said 0.50 acre tract (from which a 4 foot diameter Sycamore tree bears S48°28'09"W 8.50 feet);

Thence with the north line of said 0.50 acre tract S67°23'38"E 27.15 feet to an Iron Pin Previously Set at the north east corner of said 0.50 acre tract;

Thence with the east line of said 0.50 acre tract being 40.00 feet distant from and parallel to the centerline of State Route 180 S22°36'04"W 310.07 feet to the **TRUE POINT OF BEGINNING**:

Exception contains 0.499 acres, more or less;

Containing in total after exception 31.063 acres, 0.403 acres being in Section 30 and 30.660 acres in Section 31, 0.020 acres being in the Village of Laurelville and 31.043 acres in the Township of Perry.

Subject to all existing rights-of-way and easements of record.

Bearings are based on the east line of Section 36 as determined by GPS observation based on ODOT CORS using VRS on the NAD83(11) datum, being S05°12'36"W.

Iron Pins Set are 5/8" diameter x 30" long rebar with red plastic cap stamped "H&S 8592"

CRAIG 5

I, Craig E. Stevenson P.S. 8592, hereby certify that the foregoing legal description is a true representation of the conditions as they existed on August 22, 2019 and that the accuracy of same is consistent with accepted surveying standards.

Craig E. Stevenson P.S. 8592

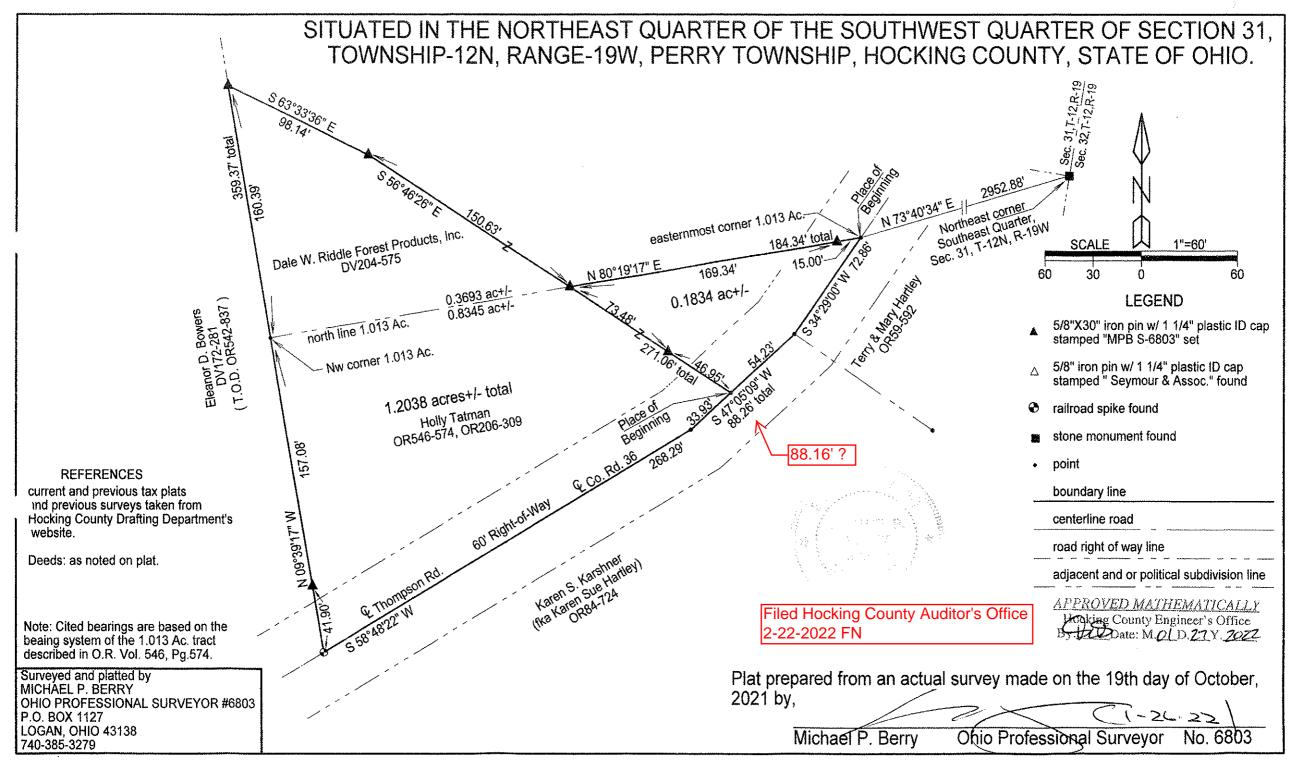
Harral and Stevenson

Date

SURVEY PLAT and LEGAL DESCRIPTION
MATHEMATICALLY APPROVED
PICKAWAY COUNTY ENGINEER

BY (DEB DATE 1-22-2020

APPROVED MATHEMATICALLY
Hocking County Engineer's Office
By: WB Date: M.O. D.24 Y 2020



### DESCRIPTION OF 0.1834 ACRE TRACT

Being a part of the 1.013 Ac. tract described in O.R. Vol. 206, Pg. 309, and O.R. vol. 546, Pg. 574, situated in the NE ¼ of the SW ¼ of Sec. 31, Perry Twp., T-12N, R-19W, Hocking County, Ohio, and being more particularly described as follows:

Beginning at a point in the center of 60 ft. wide Rd. 36 (Thompson Rd.), said point being the easternmost corner of said 1.013 Ac. tract and being referenced by a stone monument found on the NE corner of the SE ¼ of Sec. 31 which bears N 73 degrees 40' 34" E a distance of 2952.88 ft.;

Thence, with the centerline of Co. Rd. 36 the following two (2) courses:

- 1) S 34 degrees 29' 00" W a distance of 72.86 ft. to a point;
- 2) S 47 degrees 05' 09" W a distance of 54.23 ft. to a point;

Thence, with a new line, N 56 degrees 46' 26" W, passing an iron pin set at 46.95 ft., going a total distance of 120.43 ft. to an iron pin set on the north line of said 1.013 acre tract;

Thence, with said north line, N 80 degrees 19' 17" E, passing an iron pin set at 169.34 ft., going a total distance of 184.34 ft. to the Place of Beginning, containing 0.1834 acre and being subject to the right-of-way of 60 ft. wide Co. Rd. 36 and all valid easements.

Cited bearings are based on the bearing system of the 1.013 acre tract described in O.R. Vol. 546, Pg. 574.

All iron pins described as being set are 5/8" X 30" with a 1 1/4" plastic I.D. cap stamped "M.P.B. S-6803".

The above description is the result of an actual survey made by Michael P. Berry, Ohio Registered Surveyor No. 6803, on October 19, 2021.

Michael P. Berry #6803

APPROVED MATHEMATICALL (
Hocking County Engineer's Office
By: Deby Date: MOLD 27 Y. 2022

1-26-22

#### **DESCRIPTION OF 1.2038 ACRE TRACT**

Being a part of the 1.013 Ac. tract described in O.R. Vol. 206, Pg. 309, and O.R. Vol. 546, Pg. 574, and part of a tract described in Deed Vol. 204, Pg. 575, situated in the NE ¼ of the SW ¼ of Sec. 31, Perry Twp., T-12N, R-19W, Hocking County, Ohio, and being more particularly described as follows:

Beginning, for reference, at a point in the centerline of 60 ft. wide Co. Rd. 36 (Thompson Rd.), said point being the easternmost corner of said 1.013 acre tract and being referenced by a stone monument found on the NE corner of the SE ¼ of Sec. 31 which bears N 73 degrees 40' 34" E a distance of 2952.88 ft.;

Thence with the centerline of Co. Rd. 36 the following two (2) courses:

1) S 34 degrees 29' 00" W a distance of 72.86 ft. to a point;

2) S 47 degrees 05' 09" W a distance of 54.23 ft. to a point, said point being the principal Place of Beginning for the tract herein described;

Thence continuing the said Co. Rd. 36 centerline the following centerline the following two (2) courses:

1) S 47 degrees 05' 09" W a distance of 33.93 ft. to a point;

2) S58 degrees 48' 22" W a distance of 268.29 ft. to railroad spike found on SW corner of 1.013 Ac. tract;

Thence leaving said county road and with the west line of said 1.013 acre tract, N 9 degrees 39' 17" W, passing an iron pin set at 41.90 ft. and a point on the NW corner of said 1.013 acre tract at 198.98 ft., going a total distance of 359.374 ft. to an iron pin set;

Thence with new lines the following two (2) courses:

1) S 63 degrees 33' 36" E a distance of 98.14 ft. to a point;

2) S 56 degrees 46' 26" E, passing an iron pin set on the north line of said 1.013 acre tract at 150.63 ft. and passing an iron pin set at 224.11 ft., going a total distance of 271.06 ft. to the principal Place of Beginning, containing 0.8345 acre out of said 1.013 acre tract and 0.3693 acre out of the tract described in D. V. 204, Pg. 575, making a total of 1.2038 acres, more or less and being subject to the right-of-way of 60 ft. wide Co. Rd. 36 and all valid easements.

Cited bearings are based on the bearing system of the 1.013 acre tract described in O.R. Vol. 546, Pg. 574.

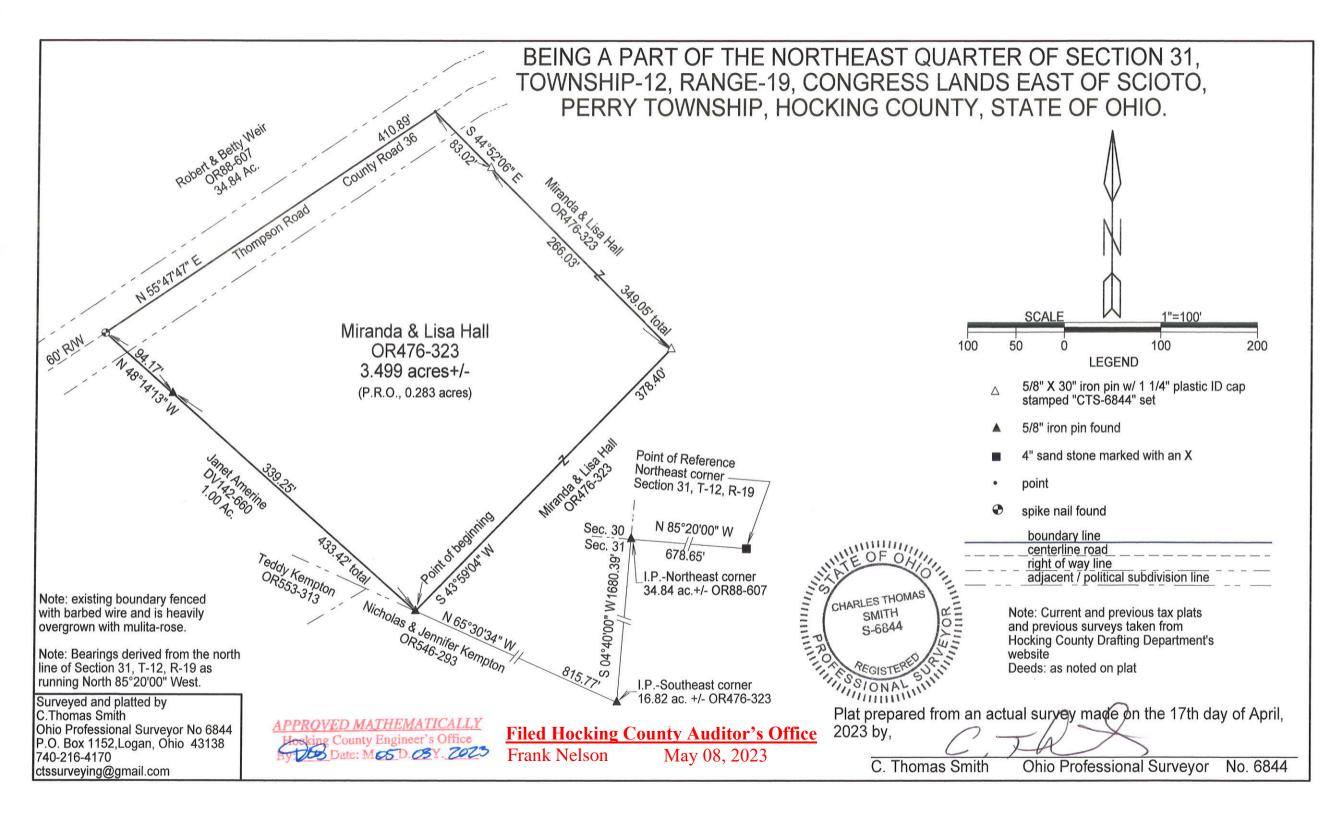
All iron pins described as being set are 5/8" X 30" with a 1  $\frac{1}{4}$ " plastic I.D. cap stamped "M.P.B. S-6803".

The above description is the result of an actual survey made by Michael P. Berry, Ohio Registered Surveyor No. 6803, on October 19, 2021.

Michael P. Berry

#6803

APPROVED MATHEMATICALLY
Howard County Engineer's Office
By DED Date: M.O. D.27 Y. 2002



# Description of a 3.499 Acre survey for Miranda Gillford

Being a part of a tract of land transferred to Miranda and Lisa Hall as recorded in Official Records Volume 476 at page 323, Hocking County Recorder's Office, Hocking County, Ohio, also being a part of the Northeast Quarter, Section 31, Township-12, Range-19, Congress Lands East of Scioto, Perry Township, Hocking County, State of Ohio and more particularly described as follows:

Beginning for reference at a 4" sandstone marked with an X being the northeast corner of said Section 31, T-12, R-19;

Thence along the north line of said Section 31,North 85°20'00" West, a distance of 679.93 feet to a 5/8" iron pin being the northeast corner of a 34.84 acre tract transferred to Roger and Betty Weir as recorded in Official Records Volume 88 at page 607;

Thence leaving said section line and along the east line of said Weir tract, crossing County Road 36 and continuing along the east boundary of tracts transferred to Randall and Rita Hardesty as recorded in Official Records Volume 207 at page 318 and Miranda and Lisa Hall as recorded in Official Records Volume 476 at page 323 South 04°40'00" West, a total distance of 1680.39 feet to an existing 5/8" iron pin, said iron pin being the southeast corner of said Hall tract;

Thence along the south line of said Hall tract North 65°30'34" West, a distance of 815.77 feet to an existing 5/8" iron pin being the point of beginning for the tract herein described;

Thence along the grantor's boundary also the boundary of a tract transferred to Janet Amerine as recorded in Deed Volume 142 at page 660 North 48°14'13" West, passing thru an existing 5/8" iron pin at a distance of 339.25 feet and going a total distance 433.42 feet an existing spike nail in County Road 36, Thompson Road, a 60 foot right of way, being the grantor's most westerly corner and being the northeast corner of a 1.00 acre tract transferred to Janet Amerine as recorded in Deed Volume 142 at page 660;

Thence along the grantor's northerly boundary also the southerly boundary of a tract transferred to Robert and Betty Weir and along the centerline construction of said County Road 36 North 55° 47' 47 "East, a distance of 410.89 feet to a point;

Thence leaving said boundary and centerline and thru the lands of the grantor the following two courses;

- South 44° 52' 06" East, passing thru a 5/8" iron pin set at a distance of 83.02 feet and going a total distance of 349.05 feet to a 5/8" iron pin set;
- 2. South 43° 59' 04" West, a distance of 378.40 feet to an existing 5/8" iron pin found being a point on the grantor's westerly boundary and being the southeast corner of said 1.00 acre tract recorded in Deed Volume 142 at page 660;

Thence along the grantor's westerly boundary and the east boundary of said 1.00 acre tract North 48° 14' 13" West, passing thru an existing 5/8" iron pin found at a distance of 339.42 feet and going a total distance of 433.42 feet back to the point of beginning containing 3.499 Acres more or less, subject to all legal easements and rights of way.

Assumed bearings derived from the north line of Section 31,T-12, R-19 as running N 85°20'00" W.

All iron pins set are 5/8"X30" rebar with a 1 1/4" plastic ID cap stamped "CTS-6844".

The above description was prepared from an actual survey made on the 17th day of April, 2023, by C. Thomas Smith, Ohio Professional Surveyor, No. 6844.

Ohio Professional Surveyor No. 6844

County Engine

Date: MOS DO3 Y 2023

**Filed Hocking County Auditor's Office** 

CHARLES THOMAS

SMITH S-6844

ONAL

Frank Nelson May 08, 2023