

Being a part of a tract of land described in Vol. 116, Pg. 6)O, Hocking Co. Deed Records, situated in the W½ of the NE¼ of Sec. 4, Salt Creek Twp., T-11N, R-19W, Hocking Co., Ohio, and being more particularly described as follows:

Beginning at the NW corner of said W of the NE4 of Sec. 4;

Thence, with the north line of said Sec. 4, S  $86^{\circ}$   $36^{\circ}$   $33^{\circ}$  E, passing an iron pin set at 7.35 ft., going a total distance of 917.43 ft. to a point in the center of Twp. Rd. No. 164, said point being referenced by an iron pin set which bears N  $76^{\circ}$  02'  $34^{\circ}$  W a distance of 32.27 ft. and further referenced by a stone monument found on the NE corner of said W½ of the NE½ which bears S  $86^{\circ}$   $36^{\circ}$   $33^{\circ}$  E a distance of 334.75 ft.;

Thence, with the center of said Twp. Rd. No. 164 the following seven (7) courses:

- 1) S  $0^{\circ}$  07' 28" E a distance of 544.92 ft. to a point;
- 2) S  $0^{\circ}$  02' 54" E a distance of 392.54 ft. to a point;
- 3) S 14° 56' 20" W a distance of 105.33 ft. to a point;
- 4) S  $30^{\circ}$  13' 44" W a distance of 224.24 ft. to a point;
- 5) S  $19^{\circ}$  07' 12" W a distance of 75.45 ft. to a point;
- 6) S  $3^{\circ}$  37' 07" W a distance of 271.15 ft. to a point;
- 7) S  $8^{\circ}$  44' 52" E a distance of 95.86 ft. to a spike nail set;

Thence, leaving said Twp. Rd. and with a new line, N  $48^{\circ}$  01' 28" W a distance of 115.73 ft. to an iron pin set;

Thence, N 51° 09' 00" W a distance of 968.53 ft. to a point on the west line of the NE% of Sec. 4, said point being referenced by an iron pin set which bears N 51° 09' 00" W a distance of 7.71 ft.;

Thence, with said west quarter-section line, N 4° 57' 59" E a distance of 1042.85 ft. to the place of beginning, containing 29.428 acres, more or less, and being subject to the right-of-way of Twp. Rd. No. 164 and all valid easements.

Cited bearings are based on a previous survey and are for the determination of angles only.

All iron pins described as being set are  $1/2"\ X\ 30"$  with an attached plastic identification cap.

The above description is the result of an actual survey made by Michael P. Berry, Ohio Registered Surveyor No. 6803, on March 28, 1988.

Approved - Mathematically
Heeking County Engineer's office
By ff Date 3-3-88

Michael P. Berry

Esst 3 3 8 .69" Bagin -Salleras X Typ. N.E. Car. - 14.W. 14 Waryne Harma N.E. 14 Sec. 4 T. 11, R. 19 Salteraok Trup. Hocking Ca, O. Dours 8-28-76 K Killenii DESCRIPTIONS Situated in the Ship of Ohio County of Hocking, Township of Seller ark being a fart of the Northwest Pranter of the Northwest Grants of the Northwest Grants of the Northwest Grants of Section No. 4-, T. 11, R. 19, and bounded as follows: Beginning at a stone, marking the Northeart corner of the Northwest quarter of the Northwest Quarter of soid Section, thence with the East line of the east Quarter. Quarter Spike in the center of a tane, thence 5.378,55-34" will 434,23 ft. to a rail road spike in the center of the horse 5.378,55-34" will 434,23 ft. to a rail road spike in the center of happy Hollow Road. the baginning: Containing 3.89 Ac. more or lass. Grantor ! C.M. Kack Sample: Ralph Boldwin APPROVED HOCKING COUNTY ENGINEER'S OFFICE

# SALT CREEK 4 T.T.

### William R. Shaw & Associates, Inc.

Consulting Engineers & Surveyors

WILLIAM R. SHAW, P.E., P.S.

614 - 385 - 4349

63 WEST MAIN ST. LOGAN, OHIO 43138

BEING A PART OF THE S.W. 14 OF THE N.E 1/4 OF SECTION A T-11-N; R-19-W SALT CREEK TWP HOCKING COUNTY OHIO

Approved - Mathematically Hocking County Auditor's Office

By Date 3-14-85 \* SUBDIVISION REGULATIONS WAIVED PENDING HEALTH DEPT. APPROVAL DATE 3.14.35 5 25 - 93-22 E 529°04-45 £ 8 24°- 40'- 34 E R. & C. KECK 116-610 ±1.833 AC 511 - 48-11 E 19.36 REFERENCES PREYIOUS SURVEYS DEEDS AS NOTED COUNTY TAX MAPS LEGEND 0 = 5/8" ERON PIN W/4. ED CAP SET. 300.03 Ø : NAIL SET V = 1" BOLT FOUND S. E. COR OF SWIA NE. 1/4, T-11, R-19. SALT CREEK THE 232.66 WEST

> **米 APPROVED** LOCAN-HOCKING COUNTY MADE AUG. & 1985 &> HEALTH DEPT.

PLAT PREPARED FROM A SURVEY

NO



## William R. Shaw & Associates, Inc.

Consulting	Engineers	& Surveyo	rs
constituing	Lighteers	O Durveyo	73

WILLIAM R. SHAW, P.E., P.S.

PHONE 614 - 385 - 4349

63 WEST MAIN ST. LOGAN, OHIO 43138

Description of Survey for Kevin Keck

Being a part of the tract of land last transferred to Cecil and Ruth Keck as recorded in Deed Book 116 at page 610, Hocking County Recorder's Office, said tract being a part of the southwest quarter of the northeast quarter of Section 4, T11N, R19W, Salt Creek Township, Hocking County, State of Ohio, and being more particularly described as follows:

Beginning at a 1" bolt found, from which the southeast corner of the southwest quarter of the northeast quarter of Section 4, T11N, R19W, bears South a distance of 300.03 feet and East a distance of 232.66 feet;

Thence North 15° 30' 28" West a distance of 408.05 feet to a 5/8" iron pin with I.D. cap set;

Thence North 69° 53' 03" East, passing a 5/8" iron pin with I.D. cap set at the base of a corner post at 90.58 feet, going a total distance of 104.74 feet to a point in the centerline of Township Road No. 164;

Thence with the centerline of said road, the following four courses:

- (1) South 25° 43' 22" East a distance of 31.91 feet to a point,
- (2) South 29° 09' 45" East a distance of 99.58 feet to a nail set,
- (3) South 24° 40' 34" East a distance of 100.16 feet to a nail set, and
- (4) South 12° 48° Db" East a distance of 79.36 feet to a point;

Thence leaving the centerline of said road, South 79° 29' 25" East, passing a 5/8" iron pin with I.D. cap set at 28.98 feet, going a total distance of 218.65 feet to a 5/8" iron pin with I.D. cap set;

Thence South 10° 50' 15" West a distance of 120.19 feet to a 5/8" iron pin with I.D. cap set;

Thence North 79° 47' 42" West, passing the centerline of Township Road No. 164 at 196.26 feet, going a total distance of 205.72 feet to a 5/8" iron pin with I.D. cap set;

Thence South 76° 48' 47" West a distance of 102.29 feet to the place of beginning, containing 1.8333 acres, more or less, subject to the right of way of Township Road No. 164 and all easements of record.

The bearings used were derived from a previous survey and are for the determination of angles only.

The above description was prepared from a survey made on August 13, 1985, by William R. Shaw, Ohio Registered Surveyor No. 6650.

Approved - Mathematically Hocking County Auditor's Office LOGAN-HOCKING COUNTY HEALTH DEPT.

Ellian Dellan

\* SUBDIVISION REGULATIONS WAIVED PENDICO MEALTH DIPT. APPROVAL

DATE 8 14 85

of which this is apart 31.93 acre tract Parcal No. Z, Administrators Deed, to Wayne E. Harmon and haura I Harmon, Recorded in Deed Vol. 113, 500.



1'= 200' Nov. 6-75

Obio, County of Hocking, Township of Saltereck, being a fart of the Zouth Half of Section No. 4, T. 11, R. 19. and bounded as follows:

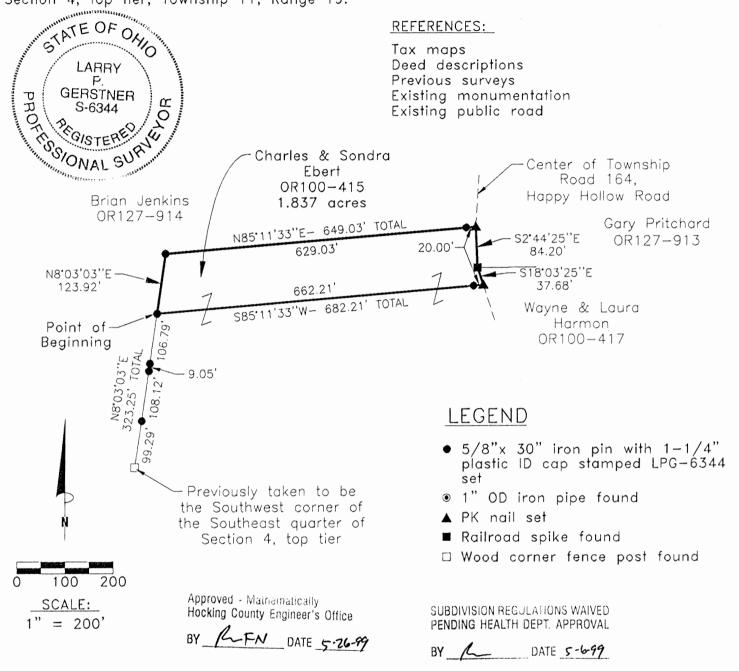
Beginning at an ironpin (Found), at the Northwest corner of the tract of which this is a part 31.83 Acre tract, Parcel No. 2, Administrators Oned, to Wayne S. Harmon, and Loura I. Harmon, Decorded in Deed Vol. 113, Page 550; Kenes with the Northline of the Granters land, N. 859- 32'-57'E. 673.58 ft, to a railroad spike in the canter line of lappy Adlow Road No. 164: Hince with the following two (2) courses along the center of said root, \$.020-25'E. 84.20 ff. to a rollroad spike, thing 5.18 - 04'E. 248.30ft. to a roilroad spike thonce leaving said road, and on a new line Through the Granton land, N.86:54'-29"W. 775.41 FF. to aniron pin in the West line of the Granters land, thance withthe west line of the Grantes land, N. 05°-51'-19"E. 227.21 ft. to the beginning. Containing 44744acres more er/as

Grantess: Charles & Bondra Flort Rt. 2 Lauralville, Ohio

4.7

### PLAT OF A NORTH 1.837 ACRE TRACT FOR CHAD EBERT 1.837 Acre

Situated in Salt Creek Township, Hocking County, Ohio; being part of the Southeast quarter of Section 4, top tier, Township 11, Range 19.



#### REFERENCE BEARING:

That made by a March 11, 1998 survey by registered surveyor no. 6044 making the West line of the Southeast quarter of Section 4, top tier, as North 8 degrees 03 minutes 03 seconds East. Bearings are based upon an assumed meridian and are to denote angles only.

#### CERTIFICATION:

I hereby certify that an actual survey was made under my supervision of the premises shown hereon on the 19th day of May, 1999 and that the plat is a correct representation of the premises as described by said survey.

Registered Surveyor No. 6344

Survey by:

Larry P. Gerstner — Engineering and Surveying '9 East Second Street, Suite A, Logan, Ohio 43138 (740) 385—4260

#### SURVEY DESCRIPTION OF A NORTH 1.837 ACRE TRACT FOR CHAD EBERT

Situated in Salt Creek Township, Hocking County, Ohio; being part of the Southeast quarter of Section 4, top tier, Township 11, Range 19; and being more particularly described as follows:

Commencing for reference at a wood corner fence post found previously taken to be the Southwest corner of the Southeast quarter of Section 4, top tier; thence North 8 degrees 03 minutes 03 seconds East a distance of 323.25 feet to a 5/8" iron pin set, passing 5/8" iron pins set at distances of 99.29 feet, 207.41 feet, and 216.46 feet and being the point of **Beginning** of the tract of land to be described;

thence continuing North 8 degrees 03 minutes 03 seconds East a distance of 123.92 feet to a 5/8" iron pin set;

thence North 85 degrees 11 minutes 33 seconds East a distance of 649.03 feet to a PK nail set in the center of Township Road 164, Happy Hollow Road, and passing a 5/8" iron pin set at a distance of 629.03 feet:

thence with the center of said Township Road 164 the following two bearings and distances:

- 1) South 2 degrees 44 minutes 25 seconds East a distance of 84.20 feet to a railroad spike found;
- 2) South 18 degrees 03 minutes 25 seconds East a distance of 37.68 feet to a PK nail set;

thence leaving the center of said Township Road 164 South 85 degrees 11 minutes 33 seconds West a distance of 682.21 feet to the point of beginning, passing a 5/8" iron pin set at a distance of 20.00 feet, containing 1.837 acres more or less, and subject to the public easement of said Township Road 164 and any other public or private easements of record.

The above 1.837 acre survey is intended to describe part of the 4.4744 acre tract as deeded to Charles and Sondra Ebert, deed reference Volume OR100, Page 415, Hocking County Recorder's Office. This survey was based upon information obtained from tax maps, deed descriptions, previous surveys, existing monumentation, and an existing public road. The reference bearing for this survey is that made by a March 11, 1998 survey by registered surveyor no. 6044 making the West line of the Southeast quarter of Section 4, top tier, as North 8 degrees 03 minutes 03 seconds East. Bearings are based upon an assumed meridian and are to denote angles only. All iron pins set by this survey are 5/8" by 30" and are capped by a 1-1/4" plastic identification cap stamped LPG-6344. The above described property was surveyed by Larry P. Gerstner, Ohio Registered Surveyor No. 6344, on May 19, 1999.

Approved - Mathematically Hocking County Engineer's Office

1 Jy Aw DATE 5-26-9

SUBDIVISION REGULATIONS WAIVED PENDING HEALTH DEPT. APPROVAL

BY 1 DATE 576-99

LARRY P.
GERSTNER S-6344 O

Survey by:

Larry P. Gerstner - Engineering and Surveying
9 East Second Street, Suite A, Logan, Ohio 43138 385-4260

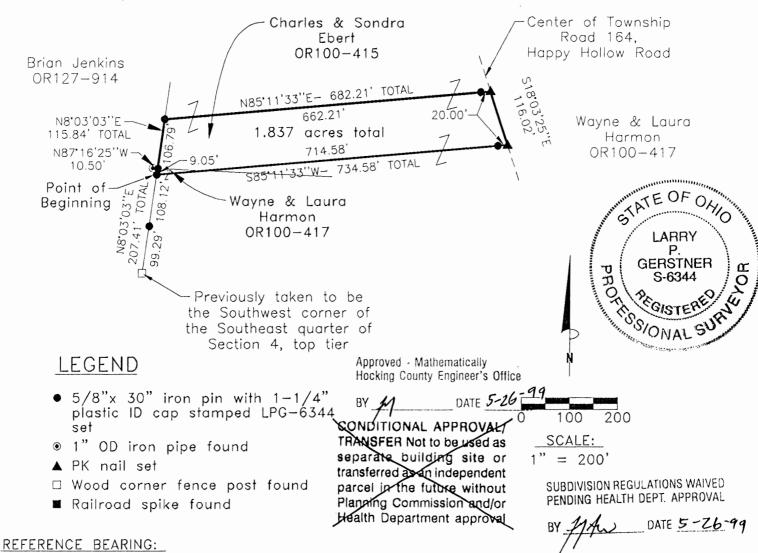
## GALT CREEK 4 AT. 1.837AL.

PLAT OF A MIDDLE 1.837 ACRE TRACT FOR CHAD EBERT

Situated in Salt Creek Township, Hocking County, Ohio; being part of the Southeast quarter of Section 4, top tier, Township 11, Range 19.

#### REFERENCES:

Tax maps Deed descriptions Previous surveys Existing monumentation Existing public road



That made by a March 11, 1998 survey by registered surveyor no. 6044 making the West line of the Southeast quarter of Section 4, top tier, as North 8 degrees 03 minutes 03 seconds East. Bearings are based upon an assumed meridian and are to denote angles only.

#### CERTIFICATION:

I hereby certify that an actual survey was made under my supervision of the premises shown hereon on the 19th day of May, 1999 and that the plat is a correct representation of the premises as described by said survey.

Surveyor

Survey by:

Larry P. Gerstner - Engineering and Surveying 9 East Second Street, Suite A, Logan, Ohio 43138 (740) 385-4260

#### SURVEY DESCRIPTION OF A MIDDLE 1.837 ACRE TRACT FOR CHAD EBERT

Situated in Salt Creek Township, Hocking County, Ohio; being part of the Southeast quarter of Section 4, top tier, Township 11, Range 19; and being more particularly described as follows:

Commencing for reference at a wood corner fence post found previously taken to be the Southwest corner of the Southeast quarter of Section 4, top tier; thence North 8 degrees 03 minutes 03 seconds East a distance of 207.41 feet to a 5/8" iron pin set, passing a 5/8" iron pin set at a distance of 99.29 feet and being the point of **Beginning** of the tract of land to be described;

thence continuing North 8 degrees 03 minutes 03 seconds East a distance of 115.84 feet to a 5/8" iron pin set, and passing a 5/8" iron pin set at a distance of 9.05 feet from which a 1" OD iron pipe found bears North 87 degrees 16 minutes 25 seconds West at a distance of 10.50 feet;

thence North 85 degrees 11 minutes 33 seconds East a distance of 682.21 feet to a PK nail set in the center of Township Road 164, Happy Hollow Road, and passing a 5/8" iron pin set at a distance of 662.21 feet:

thence with the center of said Township Road 164 South 18 degrees 03 minutes 25 seconds East a distance of 116.02 feet to a PK nail set;

thence leaving the center of said Township Road 164 South 85 degrees 11 minutes 33 seconds West a distance of 734.58 feet to the point of beginning, passing a 5/8" iron pin set at a distance of 20.00 feet, containing 1.837 acres more or less, and subject to the public easement of said Township Road 164 and any other public or private easements of record.

The above 1.837 acre survey is intended to describe part of the remaining 21.92 acres as deeded to Wayne and Laura Harmon, deed reference Volume OR100, Page 417, and part of the 4.4744 acre tract as deeded to Charles and Sondra Ebert, deed reference Volume OR100, Page 415, both of the Hocking County Recorder's Office. This survey was based upon information obtained from tax maps, deed descriptions, previous surveys, existing monumentation, and an existing public road. The reference bearing for this survey is that made by a March 11, 1998 survey by registered surveyor no. 6044 making the West line of the Southeast quarter of Section 4, top tier, as North 8 degrees 03 minutes 03 seconds East. Bearings are based upon an assumed meridian and are to denote angles only. All iron pins set by this survey are 5/8" by 30" and are capped by a 1-1/4" plastic identification cap stamped LPG-6344. The above described property was surveyed by Larry P. Gerstner, Ohio Registered Surveyor No. 6344, on May 19, 1999.

> Approved - Mainematically Hocking County Engineer's Office

DATE 5-26-99

SUBDIVISION REGULATIONS WAIVED PENDING HEALTH DEPT. APPROVAL

OHIO

LARRY

GERSTNER


Survey by:

Larry P. Gerstner - Engineering and Surveying 9 East Second Street, Suite A, Logan, Ohio 43138 385-4260 PLAT OF A SOUTH 1.837 ACRE TRACT FOR CHAD EBERT 1.837A.

Situated in Salt Creek Township, Hocking County, Ohio; being part of the Southeast quarter of Section 4, top tier, Township 11, Range 19.

#### REFERENCES:

Tax maps
Deed descriptions
Previous surveys
Existing monumentation
Existing public road



#### REFERENCE BEARING:

That made by a March 11, 1998 survey by registered surveyor no. 6044 making the West line of the Southeast quarter of Section 4, top tier, as North 8 degrees 03 minutes 03 seconds East. Bearings are based upon an assumed meridian and are to denote angles only.

#### CERTIFICATION:

I hereby certify that an actual survey was made under my supervision of the premises shown hereon on the 19th day of May, 1999 and that the plat is a correct representation of the premises as described by said survey.

Registered Surveyor No. 6344

Survey by:

Larry P. Gerstner — Engineering and Surveying 9 East Second Street, Suite A, Logan, Ohio 43138 (740) 385—4260

#### SURVEY DESCRIPTION OF A SOUTH 1.837 ACRE TRACT FOR CHAD EBERT

Situated in Salt Creek Township, Hocking County, Ohio; being part of the Southeast quarter of Section 4, top tier, Township 11, Range 19; and being more particularly described as follows:

Commencing for reference at a wood corner fence post found previously taken to be the Southwest corner of the Southeast quarter of Section 4, top tier; thence North 8 degrees 03 minutes 03 seconds East a distance of 99.29 feet to a 5/8" iron pin set and being the point of **Beginning** of the tract of land to be described;

thence continuing North 8 degrees 03 minutes 03 seconds East a distance of 108.12 feet to a 5/8" iron pin set;

thence North 85 degrees 11 minutes 33 seconds East a distance of 734.58 feet to a PK nail set in the center of Township Road 164, Happy Hollow Road, and passing a 5/8" iron pin set at a distance of 714.58 feet;

thence with the center of said Township Road 164 the following two bearings and distances:

- 1) South 18 degrees 03 minutes 25 seconds East a distance of 93.38 feet to a railroad spike found;
- 2) South 14 degrees 23 minutes 55 seconds East a distance of 14.72 feet to a PK nail set;

thence leaving the center of said Township Road 164 South 85 degrees 11 minutes 33 seconds West a distance of 782.49 feet to the point of beginning, passing a 5/8" iron pin set at a distance of 20.00 feet, containing 1.837 acres more or less, and subject to the public easement of said Township Road 164 and any other public or private easements of record.

The above 1.837 acre survey is intended to describe part of the remaining 21.92 acres as deeded to Wayne and Laura Harmon, deed reference Volume OR100, Page 417, and part of the 4.4744 acre tract as deeded to Charles and Sondra Ebert, deed reference Volume OR100, Page 415, both of the Hocking County Recorder's Office. This survey was based upon information obtained from tax maps, deed descriptions, previous surveys, existing monumentation, and an existing public road. The reference bearing for this survey is that made by a March 11, 1998 survey by registered surveyor no. 6044 making the West line of the Southeast quarter of Section 4, top tier, as North 8 degrees 03 minutes 03 seconds East. Bearings are based upon an assumed meridian and are to denote angles only. All iron pins set by this survey are 5/8" by 30" and are capped by a 1-1/4" plastic identification cap stamped LPG-6344. The above described property was surveyed by Larry P. Gerstner, Ohio Registered Surveyor No. 6344, on May 19, 1999.

LARRY P.
GERSTNER S-6344

ONAL SUMMER

Approved - Mathematically Hocking County Engineer's Office

BY K-TW DATE 5-2699

SUBDIVISION REGULATIONS WAIVED 🗲 PENDING HEALTH DEPT. APPROVAL

BY 1 DATE 5-26-99

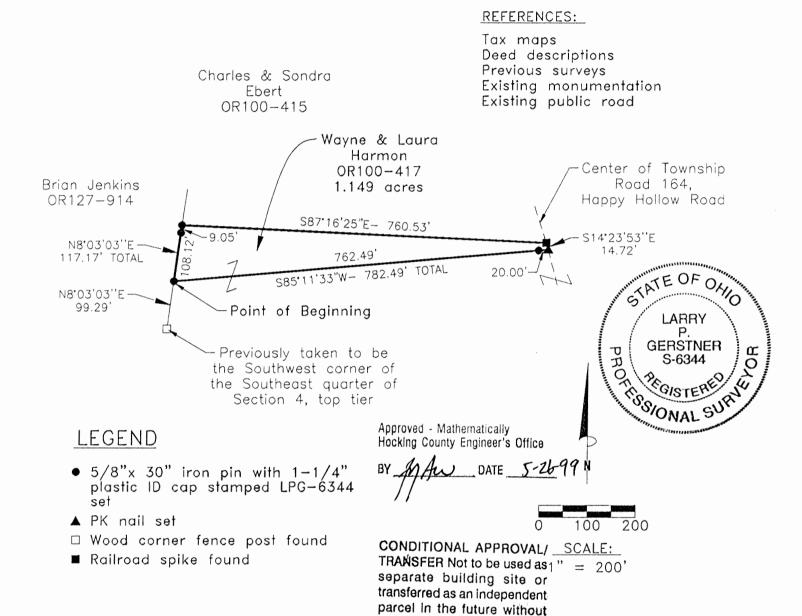
See Derp

Survey by:

Larry P. Gerstner - Engineering and Surveying
9 East Second Street, Suite A, Logan, Ohio 43138 385-4260

PLAT OF A 1.149 ACRE TRACT FOR CHAD EBERT

Situated in Salt Creek Township, Hocking County, Ohio; being part of the Southeast quarter of Section 4, top tier, Township 11, Range 19.



#### REFERENCE BEARING:

That made by a March 11, 1998 survey by registered surveyor no. 6044 making the West line of the Southeast quarter of Section 4, top tier, as North 8 degrees 03 minutes 03 seconds East. Bearings are based upon an assumed meridian and are to denote angles only.

Planning Commission and/or Health Department approval

#### CERTIFICATION:

I hereby certify that an actual survey was made under my supervision of the premises shown hereon on the 19th day of May, 1999 and that the plat is a correct representation of the premises as described by said survey.

Registered Surveyor No. 6344

Survey by:

Larry P. Gerstner — Engineering and Surveying 9 East Second Street, Suite A, Logan, Ohio 43138 (740) 385—4260

#### SURVEY DESCRIPTION OF A 1.149 ACRE TRACT FOR CHAD EBERT

Situated in Salt Creek Township, Hocking County, Ohio; being part of the Southeast quarter of Section 4, top tier, Township 11, Range 19; and being more particularly described as follows:

Commencing for reference at a wood corner fence post found previously taken to be the Southwest corner of the Southeast quarter of Section 4, top tier; thence North 8 degrees 03 minutes 03 seconds East a distance of 99.29 feet to a 5/8" iron pin set and being the point of **Beginning** of the tract of land to be described;

thence continuing North 8 degrees 03 minutes 03 seconds East a distance of 117.17 feet to a 5/8" iron pin set and passing a 5/8" iron pin set at a distance of 108.12 feet;

thence South 87 degrees 16 minutes 25 seconds East a distance of 760.53 feet to a railroad spike found in the center of Township Road 164, Happy Hollow Road;

thence with the center of said Township Road 164 South 14 degrees 23 minutes 53 seconds East a distance of 14.72 feet to a PK nail set;

thence leaving the center of said Township Road 164 South 85 degrees 11 minutes 33 seconds West a distance of 782.49 feet to the point of beginning, passing a 5/8" iron pin set at a distance of 20.00 feet, containing 1.149 acres more or less, and subject to the public easement of said Township Road 164 and any other public or private easements of record.

The above 1.149 acre survey is intended to describe part of the remaining 21.92 acres as deeded to Wayne and Laura Harmon, deed reference Volume OR100, Page 417, Hocking County Recorder's Office. This survey was based upon information obtained from tax maps, deed descriptions, previous surveys, existing monumentation, and an existing public road. The reference bearing for this survey is that made by a March 11, 1998 survey by registered surveyor no. 6044 making the West line of the Southeast quarter of Section 4, top tier, as North 8 degrees 03 minutes 03 seconds East. Bearings are based upon an assumed meridian and are to denote angles only. All iron pins set by this survey are 5/8" by 30" and are capped by a 1-1/4" plastic identification cap stamped LPG-6344. The above described property was surveyed by Larry P. Gerstner, Ohio Registered Surveyor No. 6344, on May 19, 1999.

Approved - Mathematically Hocking County Engineer's Office

BY JUSTU DATE 5-26-99

CONDITIONAL APPROVAL/ TRANSFER Not to be used as separate building site or transferred as an independent parcel in the future without Planning Commission and/or Health Department approval

LARRY P.
GERSTNER S-6344
OTHER S-6344
ONAL SURVIVE OF ONAL SUR

Survey by:

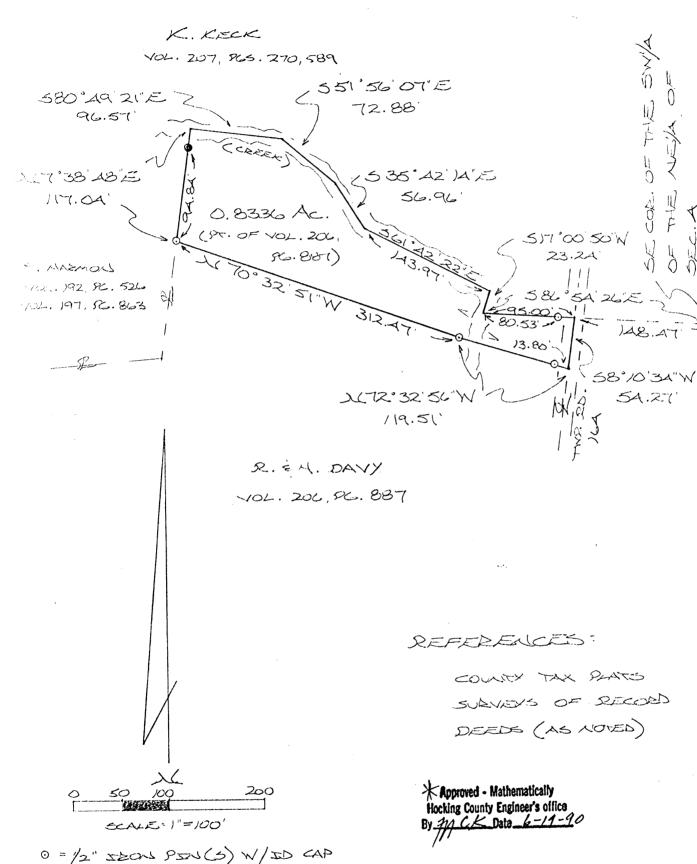
Larry P. Gerstner - Engineering and Surveying 9 East Second Street, Suite A, Logan, Ohio 43138 385-4260

SALT CREEK 4

10

DEING A SART OF THE SWIA OF THE MELA AND THE NWY OF THE SEYA OF SEC. A, SALT CRIEK TWP., T-IW, R-19W, HOCKING CO., OHIO

MOTE CETED BEAKTING ARE BASED ON THE BEAKTING SYSTEM OF THE 6.8347 AC. TRACT DESCRIBED IN VOL. 206, 96.887.



= IRON PIN(FD.)

CONDITIONAL APPROVAL/TRANSFER-Not to be used as separate building site or transferred as an independent parcel in the future without Planning Commission and/or health Dept. approval.

PLAT PREPARED FROM SURVEY MADE JUNE A, 1990, BY!

micosp.a. OHIO REGISTERED SURVEYOR WO.680

THE PROPERTY OF

#### DESCRIPTION OF SURVEY FOR MR. STEVEN HARMON

Being a part of a tract of land last transferred in Vol. 206, Pg. 887, Hocking Co. Deed Records, situated in the SW4 of the NE4 and the NW4 of the SE4 of Sec. 4, Salt Creek Twp., T-11N, R-19W, Hocking Co., Ohio, and being more particularly described as follows:

Beginning at the intersection of the south line of the NE $\frac{1}{4}$  of said Sec. 4 with the center of Twp. Rd. No. 164, said point being referenced by the SE corner of the  $5W\frac{1}{4}$  of the NE $\frac{1}{4}$  of Sec. 4 which bears S 86 $^{\circ}$  54' 26" E a distance of 148.47 ft.;

Thence, with the center of said Twp. Rd. No. 164, S  $8^{\circ}$  10' 34" W a distance of 54.27 ft. to a point;

Thence, leaving said road and with a new line, N  $72^{\circ}$  32' 56" W, passing an iron pin set at 13.80 ft., going a total distance of 119.51 ft. to an iron pin set;

Thence N  $70^{\circ}$  32' 51" W a distance of 312.47 ft. to an iron pin set on the easterly line of a 2.2917 acre tract described in Vol. 197, Pg. 863;

Thence, with said easterly line, N  $7^{\circ}$  38' 48" E, passing an iron pin found at 94.84 ft., going a total distance of 117.04 ft. to a point in an existing creek;

Thence with the center of said creek the following five (5) courses:

- l) S 80<sup>0</sup> 49' 21" E a distance of 96.57 ft. to a point;
- 2) S  $51^{\circ}$  56' 07" E a distance of 72.88 ft. to a point;
- 3) S  $35^{\circ}$  42' 14" E a distance of 56.96 ft. to a point;
- 4) S  $61^{\circ}$  42' 22" E a distance of 143.97 ft. to a point;
- 5) S  $17^{\circ}$  00' 50" W a distance of 23.24 ft. to a point on said south line of the NE $\frac{1}{3}$ ;

Thence, with said south line, S 86° 54' 26" E, passing an iron pin set at 80.53 ft., going a total distance of 95.00 ft. to the place of beginning, containing 0.8336 acre, more or less, and being subject to the right-of-way of Twp. Rd. No. 164 and all valid easements.

Cited bearings are based on the bearing system of the 6.8347 acre tract described in Vol. 206, Pg. 887.

All iron pins described as being set are  $1/2"\ X\ 30"$  with an attached plastic identification cap.

The above description is the result of an actual survey made by Michael P. Berry, Ohio Registered Surveyor No. 6803, on June 4, 1990.

Hocking County Engineer's office

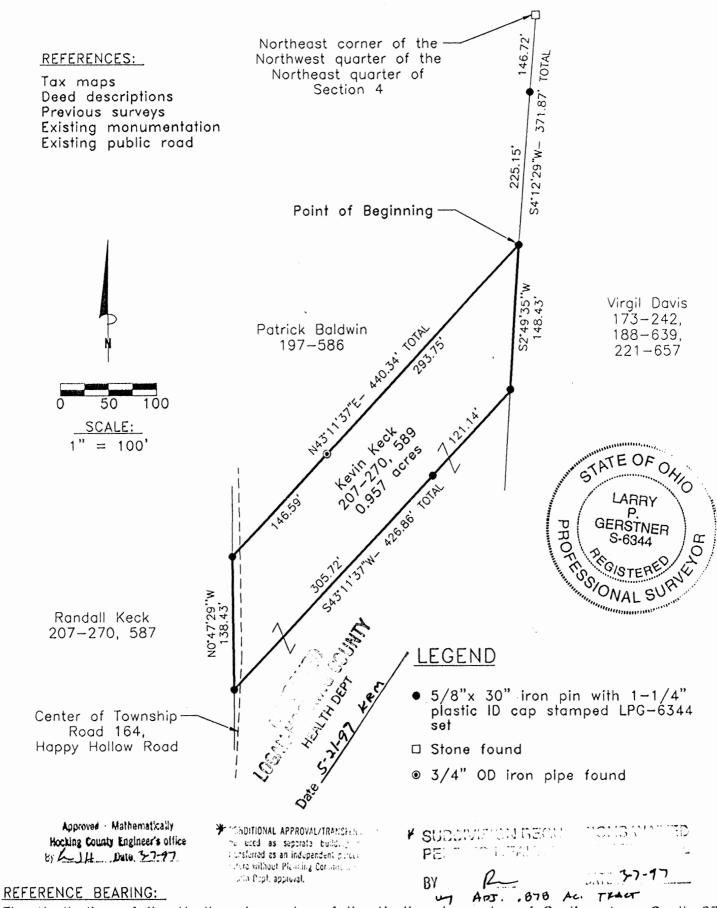
By HACK Date 6-19-90

Michael P. Berry

CONDITIONAL APPROVAL/TRANSFER-Not to be used as separate building site or transferred as an independent parcel in the future without Planning Commission and/or health Dept. approval.

PLAT OF A 0.957 ACRE TRACT FOR PATRICK BALDWIN

Situated in Salt Creek Township, Hocking County, Ohio; being part of the Northwest quarter of the Northwest quarter of Section 4, Township 11, Range 19.



The North line of the Northwest quarter of the Northeast quarter of Section 4 as South 87 degrees 08 minutes 19 seconds East. Bearings are based upon an assumed meridian and are to denote angles only.

#### CERTIFICATION:

I hereby certify that an actual survey was made under my supervision of the premises shown hereon on the 28th day of February, 1997 and that the plat is a correct representation of the premises as described by said survey.

Registered Surveyor No. 6344

Survey by:

Larry P. Gerstner — Engineering and Surveying 2 East Second Street, Suite A, Logan, Ohio 43138 (614) 385—4260

#### SURVEY DESCRIPTION OF A .957 ACRE TRACT FOR PATRICK BALDWIN

Situated in Salt Creek Township, Hocking County, Ohio; being part of the Northwest quarter of the Northeast quarter of Section 4, Township 11, Range 19; and being more particularly described as follows:

Commencing for reference at a stone found at the Northeast corner of the Northwest quarter of the Northeast quarter of Section 4; thence South 4 degrees 12 minutes 29 seconds West a distance of 371.87 feet to a 5/8" iron pin set, passing a 5/8" iron pin set at a distance of 146.72 feet, and being the point of Beginning of the tract of land to be described;

thence South 2 degrees 49 minutes 35 seconds West a distance of 148.43 feet to a 5/8" iron pin set; thence South 43 degrees 11 minutes 37 seconds West a distance of 426.86 feet to a 5/8" iron pin set and passing a 5/8" iron pin set at a distance of 121.14 feet;

thence North 0 degrees 47 minutes 29 seconds West a distance of 138.43 feet to a 5/8" iron pin set; thence North 43 degrees 11 minutes 37 seconds East a distance of 440.34 feet to the point of beginning, passing a 3/4" OD iron pipe found at a distance of 146.59 feet, containing .957 acres more or less and subject to the public easement of Township Road 164, Happy Hollow Road, and any other public or private easements of record.

The above .957 acre survey is intended to describe part of the remaining 62.69 acres of the tracts as deeded to Kevin Keck, deed reference Volume 207, Pages 270 and 589, Hocking County Recorder's Office. This survey was based upon information obtained from tax maps, deed descriptions, previous surveys, existing monumentation, and an existing public road. The reference bearing for this survey is the North line of the Northwest quarter of the Northeast quarter of Section 4 as South 87 degrees 08 minutes 19 seconds East. Bearings are based upon an assumed meridian and are to denote angles only. All iron pins set by this survey are 5/8" by 30" and are capped by a 1-1/4" plastic identification cap stamped LPG-6344. The above described property was surveyed by Larry P. Gerstner, Ohio Registered Surveyor No. 6344, on February 28, 1997.

LARRY P.
GERSTNER S-6344
OTHER S-6344
OTHER S-6344
OTHER S-6344
OTHER S-6344

CONDITIONAL APPROVAL/TRANSFER-Not to used as separate building the resustance as an independent percel in the surface without Planning Commission and the later without Planning Commission and the surface with the sur

Approved - Mathematically #
Hocking County Engineer's office
by JH Date 5-7-17

SUBDIVISION REQUIREDONS WAS PENDING HEALTH IN ART ART

BY 2 .157 Ac. TEMOT


Survey by:

Larry P. Gerstner - Engineering and Surveying
9 East Second Street - Suite A, Logan, Ohio 43138 385-4260

SALT CREEK 4TT.

PLAT OF A 0.878 ACRE TRACT FOR PATRICK BALDWIN

Situated in Salt Creek Township, Hocking County, Ohio; being part of the Northwest quarter of the Northwest quarter of Section 4, Township 11, Range 19.



The North line of the Northwest quarter of the Northeast quarter of Section 4 as South 87 degrees 08 minutes 19 seconds East. Bearings are based upon an assumed meridian and are to denote angles only.

#### CERTIFICATION:

I hereby certify that an actual survey was made under my supervision of the premises shown hereon on the 28th day of February, 1997 and that the plat is a correct representation of the premises as described by said survey.

Registered Surveyor No. 6344

Survey by:

Larry P. Gerstner — Engineering and Surveying 9 East Second Street, Suite A, Logan, Ohio 43138 (614) 385-4260

#### SURVEY DESCRIPTION OF A .878 ACRE TRACT FOR PATRICK BALDWIN

Situated in Salt Creek Township, Hocking County, Ohio; being part of the Northwest quarter of the Northeast quarter of Section 4, Township 11, Range 19; and being more particularly described as follows:

Commencing for reference at a stone found at the Northeast corner of the Northwest quarter of the Northeast quarter of Section 4; thence South 4 degrees 12 minutes 29 seconds West a distance of 146.72 feet to a 5/8" iron pin set and being the point of **Beginning** of the tract of land to be described;

thence continuing South 4 degrees 12 minutes 29 seconds West a distance of 225.06 feet to a 5/8" iron pin set;

thence South 43 degrees 11 minutes 37 seconds West a distance of 440.34 feet to a 5/8" iron pin set and passing a 3/4" OD iron pipe found at a distance of 293.75 feet;

thence North 0 degrees 47 minutes 29 seconds West a distance of 10.70 feet to a 5/8" iron pin set; thence North 34 degrees 57 minutes 51 seconds East a distance of 330.35 feet to a 5/8" iron pin set and passing a 5/8" iron pin set at a distance of 50.00 feet;

thence North 5 degrees 39 minutes 14 seconds West a distance of 135.66 feet to a 5/8" iron pin set; thence North 24 degrees 04 minutes 48 seconds East a distance of 62.88 feet to a 5/8" iron pin set; thence North 58 degrees 23 minutes 58 seconds East a distance of 136.74 feet to the point of beginning, containing .878 acres more or less and subject to the public easement of Township Road 164, Happy Hollow Road, and any other public or private easements of record.

The above .878 acre survey is intended to describe part of the 3.89 acre surveyed tract as deeded to Patrick Baldwin, deed reference Volume 197, Page 586, Hocking County Recorder's Office. This survey was based upon information obtained from tax maps, deed descriptions, previous surveys, existing monumentation, and an existing public road. The reference bearing for this survey is the North line of the Northwest quarter of the Northeast quarter of Section 4 as South 87 degrees 08 minutes 19 seconds East. Bearings are based upon an assumed meridian and are to denote angles only. All iron pins set by this survey are 5/8" by 30" and are capped by a 1-1/4" plastic identification cap stamped LPG-6344. The above described property was surveyed by Larry P. Gerstner, Ohio Registered Surveyor No. 6344, on February 28, 1997.

STATE OF

GERSTNER

OHIO

Approved Mathematically
Hocking County Engineer's office
Ev 12-14 Date 7-7-77

YSUDDAY

1957 Ac.

\*\* CONDITIONAL APPROVAL/TRANSFER the be used as separate building the transferred as an independent perceive exters without Planning Commission with Copt, approval.

Survey by:

Larry P. Gerstner - Engineering and Surveying
9 East Second Street - Suite A, Logan, Ohio 43138 385-4260

47.7.

PROFESSIONAL LAND SURVEYORS


P.O. Box 624

830 W. Hunter St. 614-385-4349

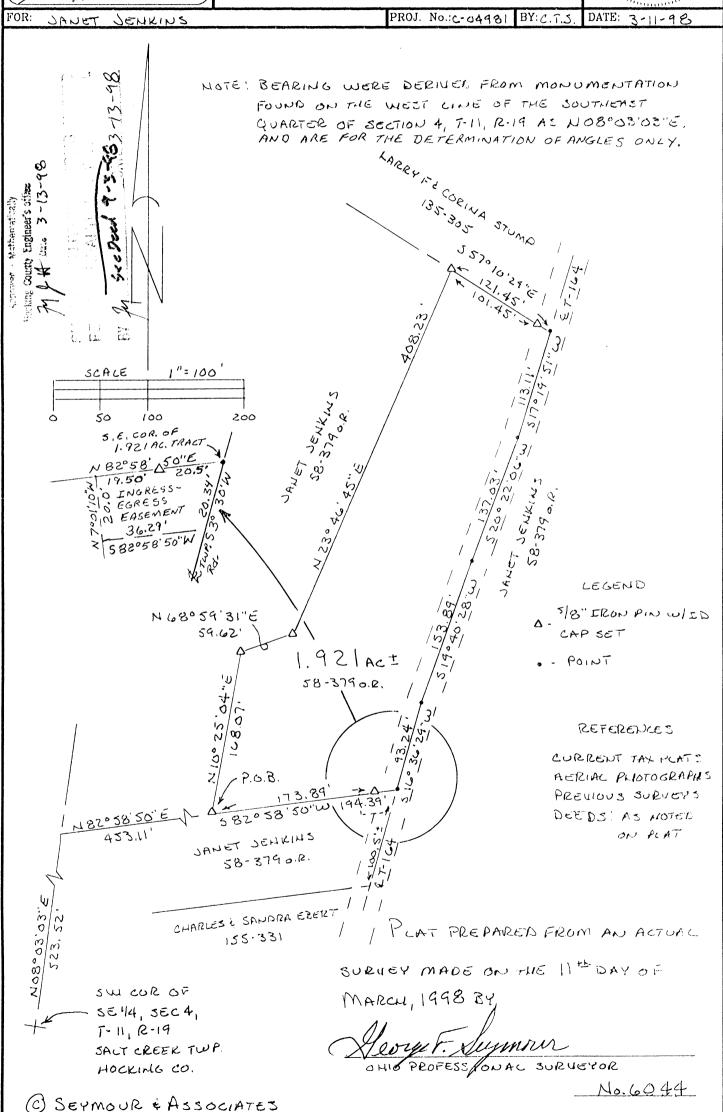
Logon, Ohio 43138

# PLAT OF SURVEY

BEING A PART OF THE SOUTHEAST QUARTER OF SECTION 4, T-11-N, R-19-W SALT CREEK TOWNSHIP, MOCICING COUNTY,



830 W. Hunter St. 614-385-4349 STATE OF CHIO.



#### EXHIBIT "A"

Being a part of the tract of and that is now or formerly in the name of Janet Jenkins as recorded in Official Record 58 at page 379, Hocking County Recorder's Office, said tract being part of the southeast quarter of Section 4, T11N, R19W, Salt Creek Township, Hocking County, State of Ohio, and being more particularly described as follows:

Beginning, for reference, at the southwest corner of the southeast quarter of Section 4;

Thence along the west line of the southeast quarter, North 08 degrees 03 minutes 03 seconds East a distance of 523.52 feet to a point;

Thence leaving the west line of the southeast quarter, North 82 degrees 58 minutes 50 seconds East a distance of 453.11 feet to a 5/8" X 30" iron pin with a plastic identification cap set and the principal place of beginning for the tract herein described;

Thence with a new line through the grantor's land the following three courses:

- 1. North 10 degrees 25 minutes 04 seconds East a distance of 168.07 feet to a 5/8" X 30" iron pin with a plastic identification cap set;
- 2. North 68 degrees 59 minutes 31 seconds East a distance of 59.62 feet to a 5/8" X 30" iron pin with a plastic identification cap set, and;
- 3. North 23 degrees 46 minutes 45 seconds East a distance of 408.23 feet to a 5/8" X 30" iron pin with a plastic identification cap set on a grantor's line;

Thence along a grantor's line, South 57 degrees 10 minutes 29 seconds East, passing through a 5/8" X 30" iron pin with a plastic identification cap set at 101.45 feet, going a total distance of 121.45 feet to a point in the center of Township Road 164;

Thence with a new line along the center of said road the following four courses:

- 1. South 17 degrees 19 minutes 51 seconds West a distance of 113.11 feet to a point;
- 2. South 20 degrees 22 minutes 06 seconds West a distance of 137.03 feet to a point;
- 3. South 19 degrees 40 minutes 28 seconds West a distance of 153.89 feet to a point, and;
- 4. South 16 degrees 36 minutes 29 seconds West a distance of 93.24 feet to a point;

Thence leaving the center of said road and continuing with a new line through the grantor's land, South 82 degrees 58 minutes 50 seconds West, passing through a 5/8" X 30" iron pin with a plastic identification cap set at 20.50 feet, going a total distance of 194.39 feet to the principal point of beginning, containing 1.921 acres, more or less, and subject to the right-of-way of Township Road 164 and all easements of record.

Included with the above described tract is an easement for ingress and egress and being more particularly described as follows:

Beginning at the southeast corner of the above described tract and in the center of Township Road 164;

Thence along the center of said road, South 03 degrees 30 minutes 00 seconds West a distance of 20.34 feet to a point;

Thence leaving the center of said road, South 82 degrees 58 minutes 50 seconds West a distance of 36.29 feet to a point;



[continued on page 2]

Page 1 of 2

#### EXHIBIT "A"


Thence North 07 degrees 01 minute 10 seconds West a distance of 20.00 feet to a point on the south line of the above described tract;

Thence along the south line of the above described tract, North 82 degrees 58 minutes 50 seconds East, passing through a 5/8" X 30" iron pin with a plastic identification cap set at 19.50 feet, going a total distance of 40.00 feet to the place of beginning of said easement;

All 5/8" X 30" iron pins with plastic identification caps set are stamped "Seymour & Associates".

The bearings used in the above described tract were based on the west line of the southeast quarter of Section 4 as bearing North 08 degrees 03 minutes 03 seconds East and are for the determination of angles only.

The above described tract was surveyed by George F. Seymour, Ohio Professional Surveyor No. 6044, March 11, 1998.





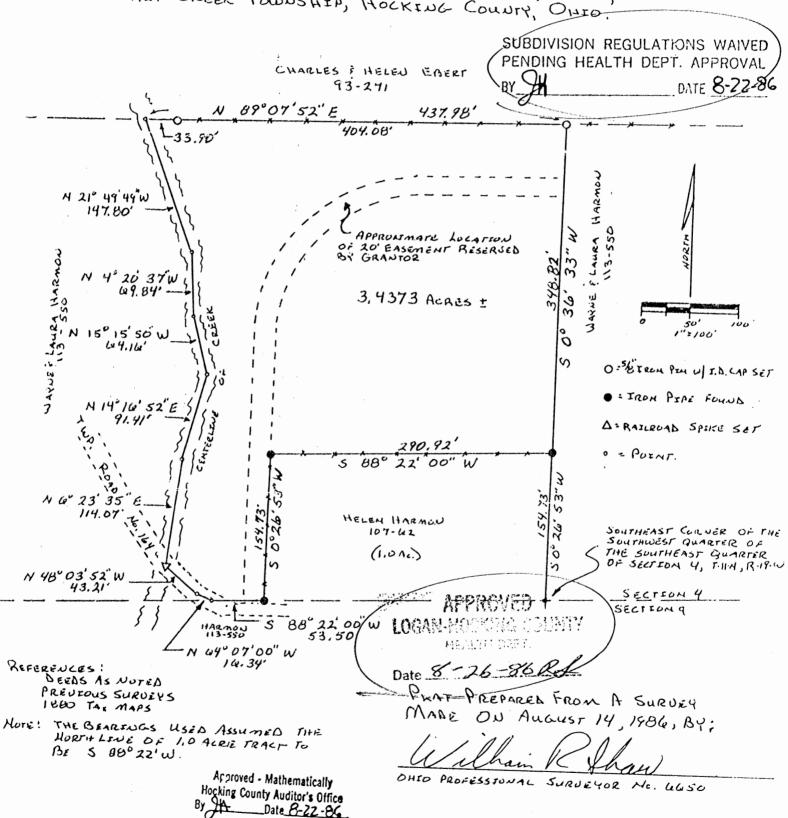
SALTCKEEK 4T.T.

William R. Shaw & Associates, Inc. 3.4373.42

CONSULTING ENGINEERS & SURVEYORS WILLIAM R. SHAW, P.E., P.S.

63 WEST MAIN STREET LOGAN OHIO 43138 (614) 385-4349

BEING A PART OF THE SOUTHWEST QUARTER OF THE SOUTHEAST QUARTER OF SECTION 4, T-11-N, R-19-W, SALT CREEK TOWNSHIP, HOCKING COUNTY, OHIO.



## William R. Shaw & Associates, Inc.

CONSULTING ENGINEERS & SURVEYORS WILLIAM R. SHAW, P.E., P.S.

63 WEST MAIN STREET LOGAN OHIO 43138 (614) 385-4349

#### Description of Survey for Wayne Harmon

Being a part of a 25.36 acre tract last transferred to Wayne and Laura Harmon as recorded in Deed Book 113 at page 550, Hocking County Recorder's Office, said tract being a part of the southwest quarter of the southeast quarter of Section 4, T11N, R19W, Salt Creek Township, Hocking County, State of Ohio, and being more particularly described as follows:

Beginning at an iron pipe found at the northeast corner of a 1.0 acre tract recorded in Deed Book 107 at page 62, said iron pipe bears North 0° 26' 53" East a distance of 154.73 feet from the southeast corner of the southwest quarter of the southeast quarter of Section 4, T11N, R19W:

Thence with the north line of said 1.0 acre tract: South 88° 22' 00" West a distance of 290.92 feet to an iron pipe found;

Thence with the west line of said 1.0 acre tract, South 0° 26' 53" West a distance of 154.73 feet to an iron pipe found on the south line of Section 4, also being the southwest corner of said 1.0 acre tract:

Thence with the section line, South 88° 22' 00" West a distance of 53.50 feet to a point in the centerline of Township Road No. 164;

Thence with the centerline of said road, the following two courses: 1) North 64° 07' 00" West a distance of 16.34 feet to a point, and 2)North 48° 03' 52" West a distance of 43.21 feet to a railroad spike set at the intersection of said road with a creek;

Thence leaving the road, and with the centerline of said creek, the following five courses:

- 1) North 6° 23' 35" East a distance of 114.07 feet to a point,
  2) North 14° 16' 52" East a distance of 91.41 feet to a point,
  3) North 15° 15' 50" West a distance of 64.16 feet to a point,
  4) North 4° 20' 37" West a distance of 69.84 feet to a point, and

- 5) North 21° 49' 49" West a distance of 147.80 feet to a point at an existing fence line, said point being on the north line of the 25.36 acre tract recorded in Deed Book 113, page 550.

Thence with the north line of said 25.36 acre tract, North 89° 07' 52" East, passing a 5/8" iron pin with I.D. cap set at 33.90 feet, going a total distance of 437.98 feet to a 5/8" iron pin with I.D. cap set;

Thence leaving the north line of said 25.36 acre tract, South 0° 36' 33" West a distance of 348.82 feet to the place of beginning, containing 3.4373 acres, more or less, subject to the right of way of Township Road No. 164 and all easements of record.

The grantor further researves a 20 foot wide easements thru the lands herein described for ingress and egress to his remaining lands.

The bearings used assumed that the north line of the 1.0 acre tract to be South 88° 22' 00" West, and are to be used for the determination of angles only.

The above description was prepared from a survey made on August 14th, 1986, by William R. Shaw, Ohio Professional Surveyor No. 6650.

SUBDIVISION REGULATIONS WAIVED Hocking County Auditor's Office

Approved - Mathematically

\_\_Date\_8-22-86

PENDING HEALTH DEPT. APPROVAL DATE 8-22-86

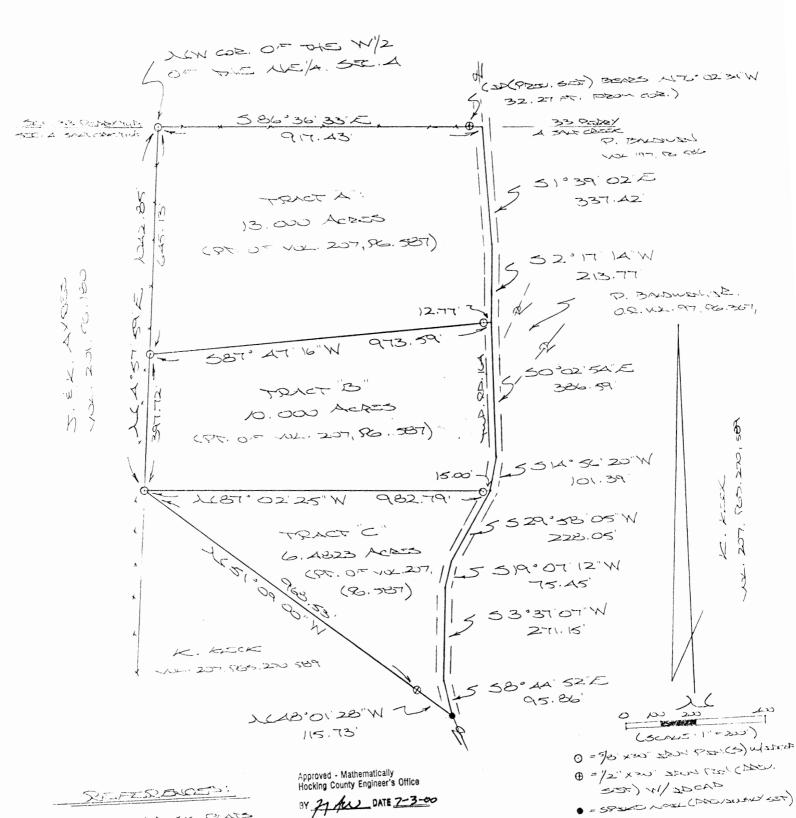
See Pla

William Phan

SALT CREEK 4 61. 13.00Ac . 10.00 Ac-かりるマラル・

SOLEVE A PART OF THE W/2 OF THE WE'/A OF ENC. A. SALT CREEK TUP., TIM, R-JAW, HOCKERS CUZ/10,.CD

NOTE: CHAR BENTHES ARE BANES ON A DESIGN SUBJECT AND ADD THE THE DESCENDENCED OF WELL ONLY.



CLUCTY YXX PRATS design to every DEEDS (NE MONEY)

BY 21 AW DATE 7-3-00

PLAT PREPUBER FROM ENDER MADE JUNE 7, 2000, PDY: ONEW REMANDED SURVEY W. 6403



#### DESCRIPTION OF SURVEY FOR MR. TOM ORLOWSKI

#### TRACT "A":

Being a part of the tract of land last transferred in Vol. 207, Pg. 587, Hocking Co. Deed Records, situated in the W 1/2 of the NE 1/4 of Sec. 4, Salt Creek Twp., T-11N, R-19W, Hocking Co., Ohio, and being more particularly described as follows:

Beginning at an iron pin set on the NW corner of the W 1/2 of the NE 1/4;

Thence, with the north line of Sec. 4, S 86 degrees 36' 33" E a distance of 917.43 ft. to a point in the center of Twp. Rd. No. 164, said point being referenced by an iron pin previously set which bears N 76 degrees 02' 34" W a distance of 32.27 ft.,

Thence with the center of said Twp. Rd. 164 the following two (2) courses:

- 1) S 1 degree 39' 02" E a distance of 337.42 ft. to a point;
- 2) S 2 degrees 17' 14" W a distance of 213.77 ft. to a point;

Thence, leaving Twp. Rd. 164 and with a new line, S 87 degrees 47' 16" W, passing an iron pin set at 12.77 ft., going a total distance of 973.59 ft. to an iron pin set on the west line of the W 1/2 of the NE 1/4;

Thence, with said west line, N 4 degrees 57' 59" E a distance of 645.13 ft. to the place of beginning, containing 13.000 acres, more or less, and being subject to the right-of-way of Twp. Rd. 164 and all valid easements.

Cited bearings are based on a previous survey and are for the determination of angles only.

All iron pins described as being set are 5/8" X 30" with an attached plastic identification cap.

All iron pins described as being previously set are 1/2" X 30" with an attached plastic identification cap.

The above description is the result of an actual survey made by Michael P. Berry, Ohio Registered Surveyor No. 6803, June 7, 2000.

.pproved - Mathematically Hocking County Engineer's Office

AU DATE 7-3-00

Michael P. Berry

#6803

#### DESCRIPTION OF SURVEY FOR MR. TOM ORLOWSKI

#### TRACT "B":

Being a part of the tract of land last transferred in Vol. 207, Pg. 587, Hocking Co. Deed Records, situated in the W 1/2 of the NE 1/4 of Sec. 4, Salt Creek Twp., T-11N, R-19W, Hocking Co., Ohio, and being more particularly described as follows:

Beginning at an iron pin set on the west line of the W 1/2 of the NE 1/4, said pin being referenced by an iron pin set on the NW corner of said W 1/2 which bears N 4 degrees 57' 59" E a distance of 645.13 ft.;

Thence, with a new line, N 87 degrees 47' 16" E, passing an iron pin set at 960.82 ft., going a total distance of 973.59 ft. to a point in the center of Twp. Rd. No. 164;

Thence with the center of said Twp. road the following two (2) courses:

- 1) S 0 degrees 02' 54" E a distance of 386.59 ft. to a point;
- 2) S 14 degrees 56' 20" W a distance of 101.39 ft. to a point;

Thence, leaving Twp. Rd. 164 and with a new line, N 87 degrees 02' 25" W, passing an iron pin set at 15.00 ft., going a total distance of 982.79 ft. to an iron pin set on the west line of the W 1/2 of the NE 1/4;

Thence, with said west line, N 4 degrees 57' 59" E a distance of 397.72 ft. to the place of beginning, containing 10.000 acres, more or less, and being subject to the right-of-way of Twp. Rd. No. 164 and all valid easements.

Cited bearings are based on a previous survey and are for the determination of angles only.

All iron pins described as being set are 5/8" X 30" with an attached plastic identification cap.

All iron pins described as being previously set are 1/2" X 30" with an attached plastic identification cap.

The above description is the result of an actual survey made by Michael P. Berry, Ohio Registered Surveyor No. 6803, June 7, 2000.

pproved - Mathematically Hocking County Engineer's Office

1 fy fur DATE 2-3-00

Michael P. Berry

#6803

#### DESCRIPTION OF SURVEY FOR MR. TOM ORLOWSKI

#### TRACT "C":

Being a part of the tract of land last transferred in Vol. 207, Pg. 587, Hocking Co. Deed Records, situated in W 1/2 of the NE 1/4 of Sec. 4, Salt Creek Twp., T-11N, R-19W, Hocking Co., Ohio, and being more particularly described as follows:

Beginning at an iron pin set on the west line of the W 1/2 of the NE 1/4, said pin being referenced by an iron pin set on the NW corner of said W 1/2 which bears N 4 degrees 57' 59" E a distance of 1042.85 ft.;

Thence, with a new line, S 87 degrees 02' 25" E, passing an iron pin set at 967.79 ft., going a total distance of 982.79 ft. to a point in the center of Twp. Rd. No. 164;

Thence with the center of said Twp. road the following four (4) courses:

- 1) S 29 degrees 58' 05" W a distance of 228.05 ft. to a point;
- 2) S 19 degrees 07' 12" W a distance of 75.45 ft. to a point;
- 3) S 3 degrees 37' 07" W a distance of 271.15 ft. to a point;
- 4) S 8 degrees 44' 52" E a distance of 95.86 ft. to a spike nail previously set;

Thence leaving Twp. Rd. 164 and with the southerly boundary of the tract of which this survey is a part the following two (2) courses:

- 1) N 48 degrees 01' 28" W a distance of 115.73 ft. to an iron pin previously set;
- 2) N 51 degrees 09' 00" W a distance of 968.53 ft. to the place of beginning, containing 6.4823 acres, more or less, and being subject to the right-of-way of Twp. Rd. 164 and all valid easements.

Cited bearings are based on a previous survey and are for the determination of angles only.

All iron pins described as being set are 5/8" X 30" with an attached plastic identification cap.

All iron pins described as being previously set are 1/2" X 30" with an attached plastic identification cap.

The above description is the result of an actual survey made by Michael P. Berry, Ohio Registered Surveyor No. 6803, June 7, 2000.

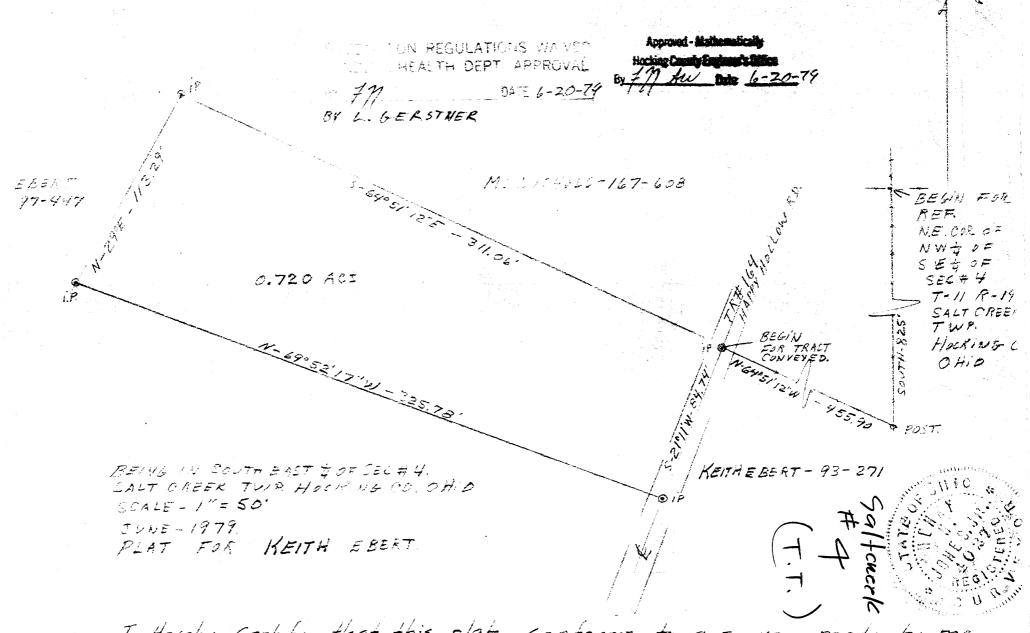
proved - Mathematically Flocking County Engineer's Office

77 AW DATE \$ 7-3-00

Michael P. Berry

46802

# PLAT OF SURVEY



I Hereby Certify that this plat conforms to a survey made by me & Bob Moore in June 1979 and that we have found the lines & Marked them as shown hereon Lewy 11. Journ J. Reg. Surv. 4027

# Aled Weser for Heith Eberh

Being a part of the Southeast Quarter of Section 4, Township II, Range 19, Salt creek Township, Hocking County, Ohio and a part of the Kalph & Martha Ebert 9.558 Aero tract (D.B. 47 page 447) and being more particularly described as follows:

Beginning for a point of reference at the Northeast corner the Northwest Quarter of the South East Quarter of Section 4, Township 11, Range 19, Saltereek Township,

Hocking County, Ohio

Thence South with and along the Qtr. Gtr. Section line for a distance of 825 feet to a post at the South east corner of the Larry & Clara Mª Nichols 18.25 acre tract (D.B. 167 p. 608)

Thence N 64° 51' 12' W with and Mª Nichols South line for a distance of 455.90 feet to an iron pin in the center line of Happy Hollow Road (Twp Rd. 164), this last Said iron pin being the true place of beginning of this description,

Thence S 21° 11' W with and along the center of Happy Hollow Road for a distance of 84.74 feet to an Iron

inia,

Thence N 69° 52' 17" W for a distance of 325.78 feet to an Iron pin;

Thense N 29° 00' E for a distance of 113.29 tech

to an Iron pin in Mª Nichols South line;

Thence S 64° 51' 12" E with and along M-Nichols South line for a distance of 311.06 feet to the Ivon pin at the true place of beginning of this description containing

o. 720 acres, more or less, of land, subject to highway and any other easements of record.

This description prepared by Henry W. Jones, Jr Reg. Surveyor No. 4027 from a survey of the property

made in June 1279
SUBDIVISION REGULATIONS WAIVED

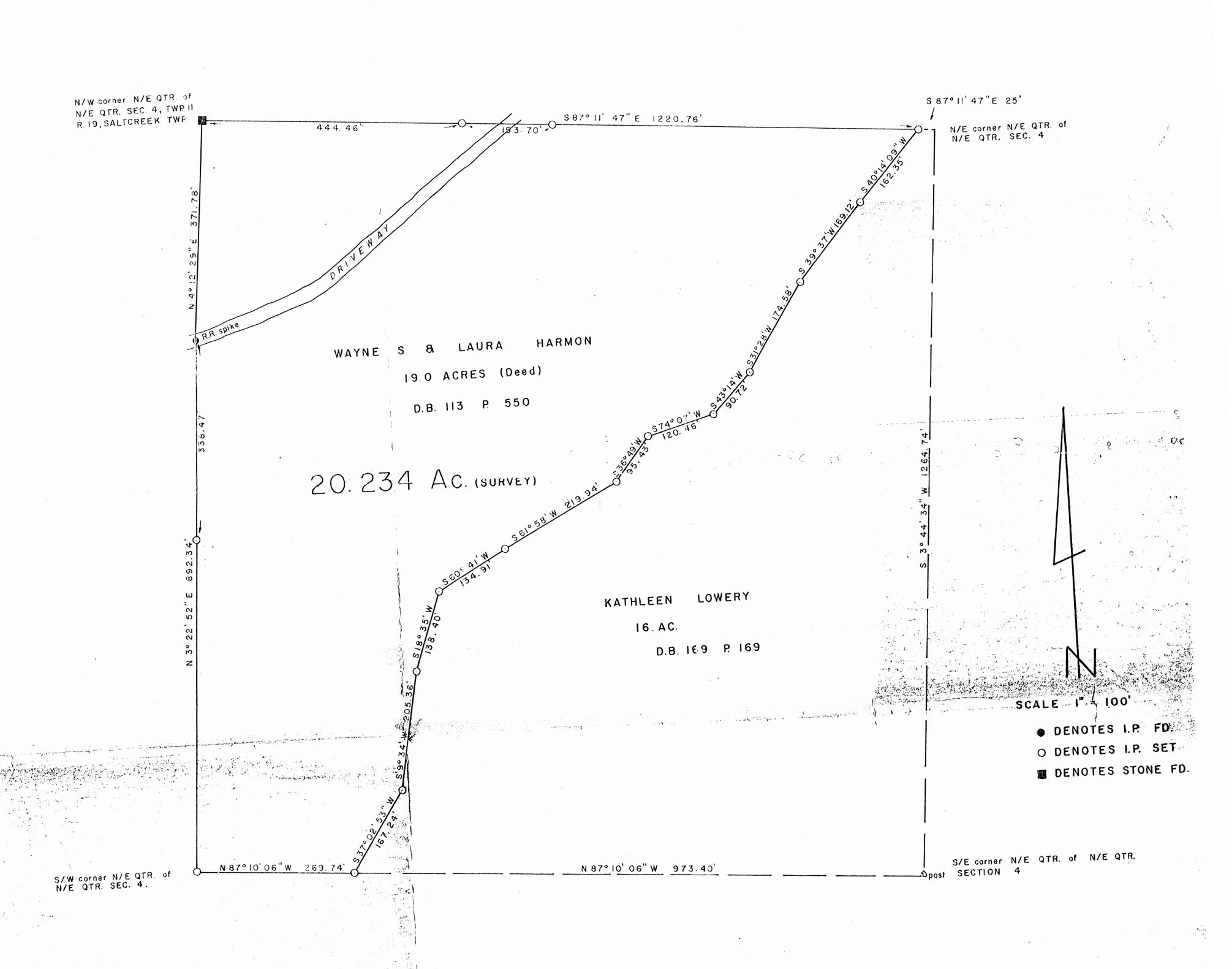
DIDING HEALTH DOPT APPROVAL

BY LI GERSTNER

Approved - Mathematically
Hocking County Engineer's Office
By 19 10 Date 6-20-79

# PLAT OF SURVEY

VIRGIL DAVIS TO DELINEATE A 20.234 ACRE TRACT OF LAND (19.0 AC. DEED, WAYNE S. & LAURA HARMON D.B. 113 P.550) IN THE NORTHEAST QUARTER OF THE NORTHEAST QUARTER SECTION 4, TOWNSHIP II, RANGE 19, SALT CREEK TOWNSHIP, HOCKING COUNTY, OHIO.



HEREBY CERTIFY THAT THIS PLAT CONFORMS TO A SURVEY MADE BY ME & BOB MOORE IN JUNE 1979

AND THAT WE HAVE FOUND THE LINES AND MARKED THEM AS SHOWN HEREON.

HENRY N. JONES, Jr.
REGISTERED SURVEYOR No. 4027

DATED JUNE 22, 1979.

Approved - Mathematically
Hocking County Engineer's Office
By Ser Fir Data G-22-75

### Virgil Davis Deed Lescription For

Being a part of the Northeast Quarter of the Northeast Quarter of Section 4, Township 11, Range 19, Saltereek Township, Hocking County, Otio and being also the Track conveyed to Wayne 5 & Laura Harmon by deed of record in Deed Book 113 page 550 (therein referred to as 19.0 acres) and being more particularly described as follows; Beginning at a Stone at the Northwest corner of the Northeast Quarter of the Northeast Quarter of Section 4, Township 11 Kange 19, Salteroek Township;

Thence 5:87° 11 47' E with and along the north Jection line for a distance of 1220.76 feet to an Iron pin, passing on Iron pin on line at 444.46 and a second Iron pin on line at 598.16 feet;

Thence Southwesterly along the edge of orchard lands the following bearings and distances with iron pins at the end of each course; S 40° 14' 09" W 142.35'; S 39° 37' W 169.12'; 5 31° 28 W 174.58'; 5 43 14' W 90.72'; 5 74° 07'W 120.46; 5 36° 49 W 95.43'; S 61° 58'W 219.94'; 5 60' 41'W 134.91'; 518° 35'W 138.40'; 59° 34'W 205.36'; 5 37" 02"53"W 167.24 to an iron pin on the south line of the northeast Quarter of the Northeast Quarter of Section 4;

Thence N 87° 10' 06" W with the above said south line for a distance of 269.74 feet to an iron pin at the South west Corner of the Northeast Quarter of the Northeast Quarter of Section 4;

Thence N 3° 22' 52" E with and along the said Qtr. Qtr. Section line for a distance of 892.34 feet to a Enilroad Spike in the center of an existing driveway, passing an iron pin on line at 553.87 feets

Thence N 4° 12' 29" E 371. 18 feet to the stone at the Place of beginning containing 20.234 Acres, more or less, of land subject to any easements of record.

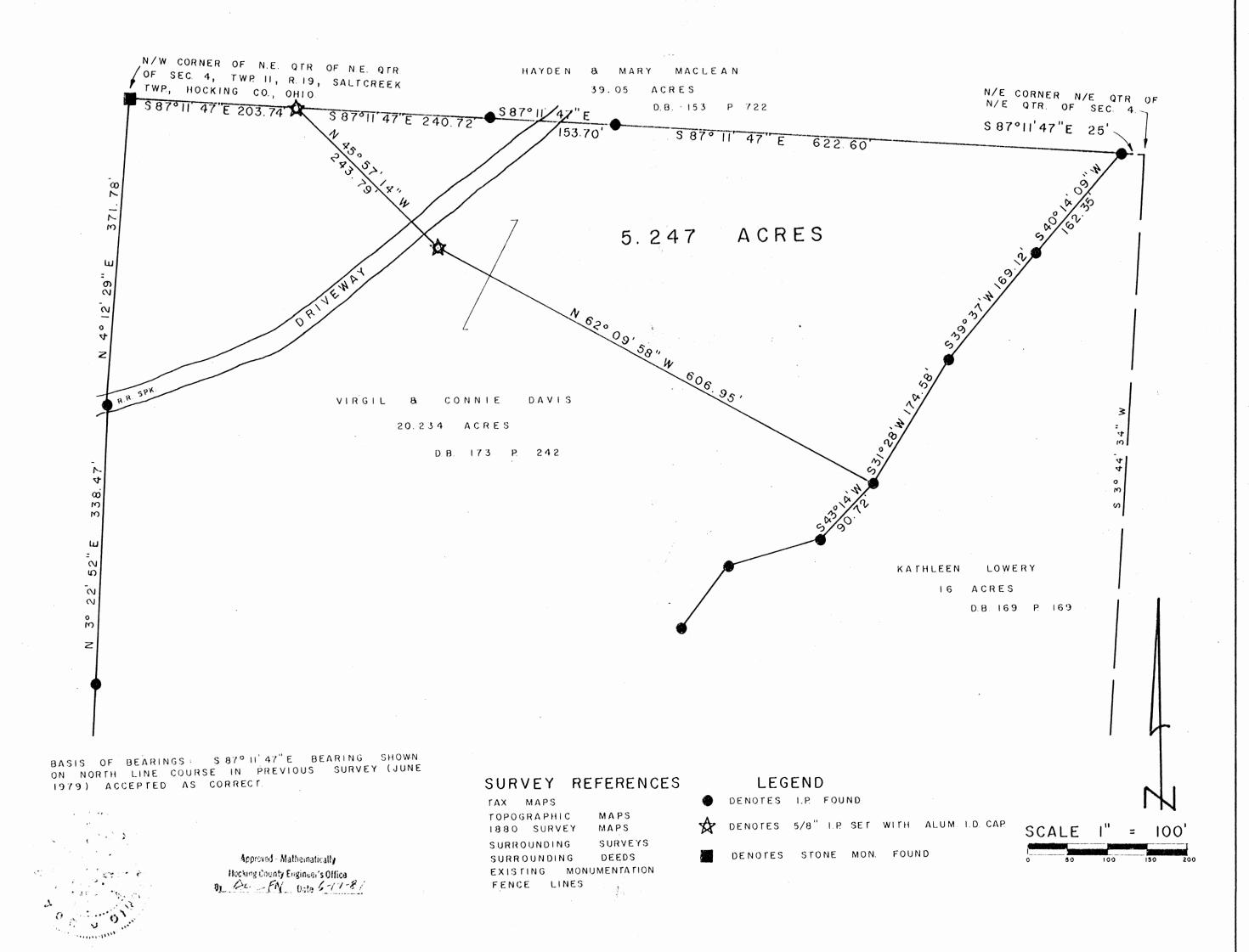
This description prepared by Henry N. Jones, Jr., Reg. Surveyor, from an actual survey of the property made in June 1929,
Approved - Mathematically

Macking County Engineer's Office

But No. Date 6-22-29

**OF** FOR SURVEY

VIRGIL & CONNIE DAVIS TO DELINEATE A 5.247 ACRE PARCEL OF LAND OUT OF THEIR 20.234 ACRE TRACT (D.B. 173 P. 242) SITUATED IN THE NORTHEAST QUARTER OF THE NORTHEAST QUARTER OF SECTION 4, TWP. II, RANGE 19, SALT CREEK TWP, HOCKING COUNTY, OHIO.



I HEREBY CERTIFY THAT THIS PLAT CONFORMS TO A SURVEY MADE BY ME & BOB MOORE IN JUNE 1981, AND THAT WE HAVE FOUND THE LINES & MARKED THEM AS SHOWN HEREON.

DATED: JUNE 17, 1981.

The Control of the Co

BY HENRY N JONES, JR. REG. SURVEYOR NO. 4027.

Mad Meser. for 5.247 De for V. Warrs Salt arek Jup Sec 4

Being a part of 20,234 acres of land transferred to Virgil & Connie Davis situated in the northeast Quarter of the northeast Quarter of Section 4, Two. 11, Range 19, Salt Creek Tup, Hocking County, Ohio as shown of record in Deed Book 173, page 242 and being more particularly described as tollows;

Beginning for a point of reference at a stone monument found at the northwest corner of the northeast Quarter of the northeast Quarter of Section 4, Twp. 11, Range 19, Salt creek Township, Hocking County, Ohio;

Township, Hoeking County, Ohio;
Thence 5 87° 11' 47" E with and along the north line of Section 4 for a distance of 203.74 feet to a 5/8" iron pin set with an aluminum identification cap, the true place of beginning of this description;

Thence continuing 5 87° 11' 47" E with and along the north line of Section 4 for a distance of, 1017.02 feet to an won pin found, passing an won pin on line at 240.72 feet, and

another from pin found on line at 394.42 feet;

Thence 5 40° 14' 09" W for a distance of 162. 35 feet to on iron pin tound;

Thence 5 39° 37' W for a distance of 169. 12 feet

to an won pin tound;

Thence 5 31° 28'W for a distance of 174.58 feet to an iron pin found;

Theore N 62' 09 58" W for a distance of 606.95 feet to a 98 inch iron pin set with an aluminum identification

Thence N 45° 57' 14" W for a distance of 243.79 teet to the iron pin of the true place of beginning of this description containing 5.247 acres, more or less, of land subject to any easements of record.

This description prepared by Honry N. Jones, Jr., Registered Surveyor No 4027 from a survey of the premises made in June, 1981. The bearings used in this description are based on the bearing shown on plat of Survey of the Grantors 20. 234 Gere north line. Said plat of survey of the 20.234 acras

track dated June 22, 1979.

Approved Mathematically Am FN 6-17-81

MENT TO AMY BY TO THE SECONDA, SO. CT., ACLOSE BARE OF THE MWY OF THE MEY SACON OF THE PARTY STATE OF THE PARTY OF THE PARTY OF THE PARTY. HONCE DESCRIPS IN OR. VOL. 210, R. ATI. 2 650 DECON- WESTON O. 878 Ac. 48ACT, OR. VOL. 343, Ro. 9C EASEMENT & COURSIES: 0 553°06'58"W 2 583° 54 32 W 44.21 3 55 0308 W 32.51 (BEEN ENSE. Q) @ 347.45 31 W 31.09 3 539.31.X.W 63.58 6 533°39 32"W 129.06 7 530 AM IN A5.06 8 544,29 51 W 31.08 9 557° 1812"W 33.93 Approved - Mathematically Hocking County Engineer's Office DATE 08-29-06 (SCALE: 1"=50") = 5/8 2800 Star (25.) W/1/2". PLANTE ID. COL STANDED . 296-6344 \* See Also Seymour Survey 300-1 GUSIC MESTES TANG JUY 17 200 / 12X: (8.29.06 ECO, CONSTRACTOR CONO

### DESCRIPTION OF EASEMENT CENTERLINE

Being a 20.0 ft. wide easement retained in Vol. 124, Pg. 676, Hocking Co. Deed Records, across part of tracts described in O.R. Vol. 343, Pg. 96, and Deed Vol. 197, Pg. 586, situated in the NW 1/4 of the NE 1/4 of Sec. 4, Salt Creek Twp., T-11N, R-19W, Hocking Co., Ohio. The centerline of said easement, as defined by an existing roadway as located on July 17, 2006, is described as follows:

Beginning at an iron pin found on the east line of the NW ¼ of the NE ¼, said pin being referenced by the northern-most corner of the 0.878 Ac. tract described in O.R. Vol. 343, Pg. 96, which bears N 4 degrees 45' 59" E a distance of 225.26 ft.;

Thence with the centerline of said existing roadway the following nine (9) courses:

- 1) S 53 degrees 06' 58" W a distance of 27.36 ft. to a point;
- 2) S 83 degrees 54' 32" W a distance of 44.21 ft. to a point;
- 3) S 56 degrees 03' 08" W a distance of 32.51 ft. to a point;
- 4) S 47 degrees 45' 31" W a distance of 31.09 ft. to a point;
- 5) S 39 degrees 31' 26" W a distance of 63.58 ft. to a point;
- 6) S 33 degrees 39' 32" W a distance of 129.06 ft. to a point;
- 7) S 30 degrees 44' 27" W a distance of 45.06 ft. to a point;
- 8) S 44 degrees 29' 51" W a distance of 31.08 ft. to a point;
- 9) S 57 degrees 18' 12" W, passing a point on the westerly line of the 0.878 Ac. tract described in O.R. 343, Pg. 96, at 23.22 ft., going a total distance of 33.93 ft. to a point of termination in the center of Twp. Rd. 164.

Cited bearings are based on the bearing system of the 10.000 Ac. tract described in O.R. Vol. 210, Pg. 471.

All iron pins described as being found are 5/8" with a 1 1/4 " plastic I.D. cap stamped "L.P.G -6344".

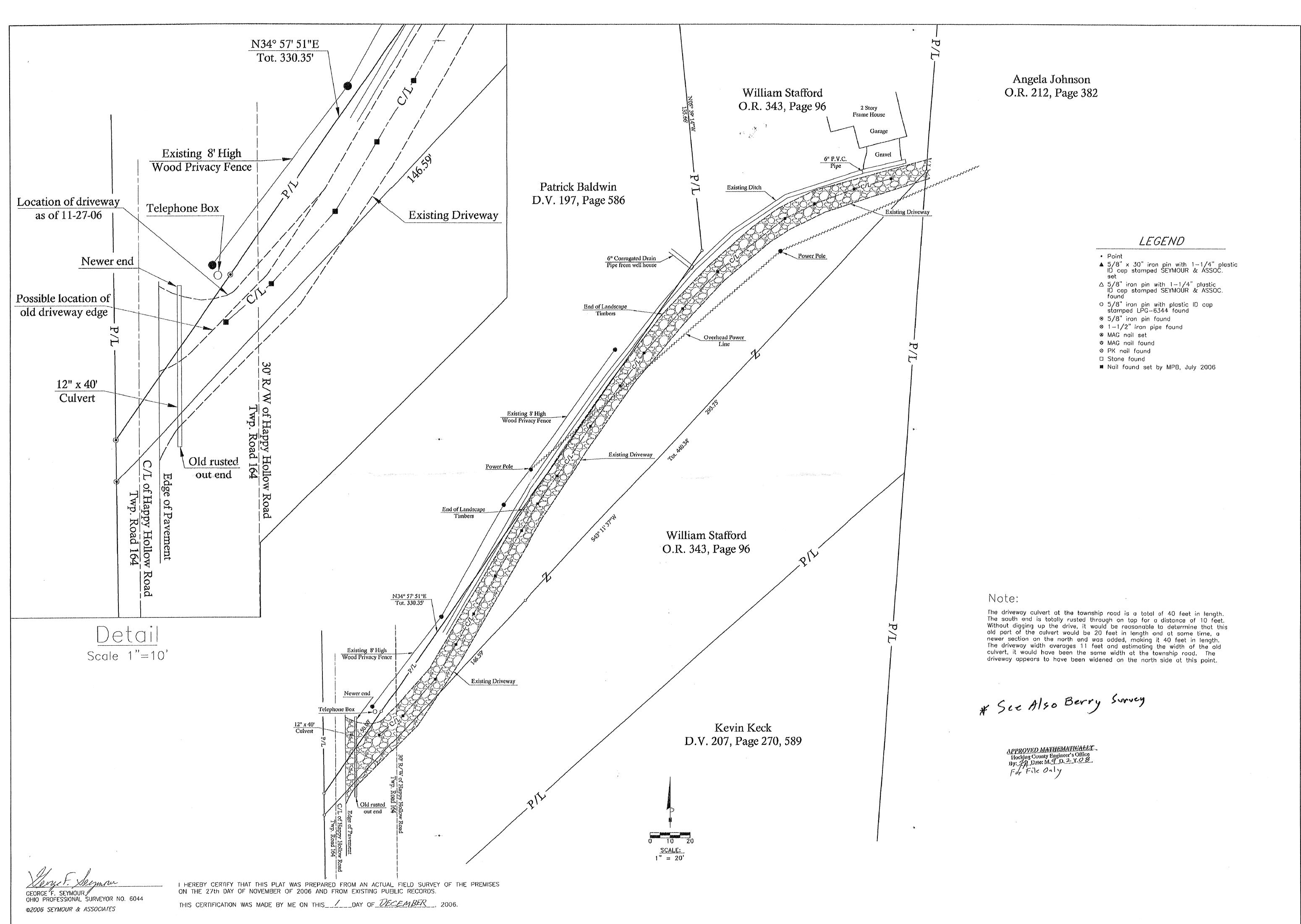
The above description is the result of an actual survey made by Michael P. Berry, Ohio Registered Surveyor No. 6803, on July 17, 2006.


Approved - Mathematically Hocking County Engineer's Office

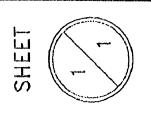
DATE 08-29-06

Michael P. Berry

#6803







BEING A PART OF THE WEST HALF OF THE NOISTHEAST QUARTER AND ALSO PART OF LOT 3, SECTION 4, TOWN SHIP-11-NORTH, RANGE-19-WEST, SALT CREEK TOWNSHIP, HOCKING COUNTY, STATE OF OHIO. NOTE: BEARINGS DERIVED FROM PREVIOUS SURVEY AND ARE FOR THE DETERMINATION OF ANGLES ONLY. TRACT \* | BEING A PART OF A 100,79 ACT TRACT RECORDED VOL 116 - PG C10 TRACT "2 BEING A PART OF AN 18.25 LI TRACT RECORDED VOL 167- PG. 608 TRACT + 1 1.78 22 ACRESI 1"= 50 SCALE 387.81 100 LEGEND OSIO" IRON PIN W/ PLASTIC ID CAP SET . - POINT REFERENCES 1.7822 AC. TRACT "1 CURRENT TAX PLATS 0.4146 AC. TRACT +2 1880 TAX PLATS 2.1968 ACREST TOTAL U.S.G.S. 70 POS DEEDS VOL 116 PG 616 VOL 167 PG 608 VOL 173 PG 73 507038' 48"W 143.63" VUL 93 PG 271 VUL 184 PG 353 WITE NEW N86°54'Z6"W SE COR WYZ NEY4 243,50 T-11, 12-19 SALT CREEK TWA TRACT # 2 O. 4146 ACRES I NE COR LOT 3 SEC 4 , T-11 , R-19 SALT CREEK TWF 221.51 584° 00' 09" W LARRY & CLARAMENICHOLS 167-608 PLAT PREPARED FROM AN ACTUAL SURVEY MADE ON THE 16th DAY OF DECEMBER 1983 by SURVEYED & PLATTED AT THE REQUEST OF LARRY MCNICHOLS WILLIAM R. SHAW & ASSOCIATES, INC. Consulting Engineers & Surveyors 63 W. Main St. Logan, OH 43138 (614) 385-4349

Consulting Engineers & Surveyors

WILLIAM R. SHAW, P.E., P.S.

PHONE 614 - 385 - 4349 63 WEST MAIN ST. LOGAN, OHIO 43138

Description of Survey for Larry McNichols

### TRACT #1

Being a part of the tract of land last transferred to Cecil and Ruth Keck as recorded in Deed Book 116 at page 610, Hocking County Recorder's Office, said tract being situated in the west half of the northeast quarter of Section 4, T11N, R19W, Salt Creek Township, Hocking County, State of Ohio, and more particularly described as follows:

Beginning for reference at the southeast corner of the west half of the northeast quarter of Section 4, T11N, R19W;

Thence North 86° 54' 26" West a distance of 573.94 feet along the south line of the west half of said northeast quarter to a point, said point being the principal place of beginning for the tract herein described;

Thence continuing along the south line of said northeast quarter, North 86° 54° 26" West a distance of 243.50 feet to a point;

Thence North  $8^{\circ}$  46  $^{\circ}$  52" West a distance of 382.62 feet to a 5/8" iron pin with I.D. cap set;

Thence South 57° 10' 02" East a distance of 387.81 feet to a point;

Thence South 7° 38' 48" West, passing a 5/8" iron pin with I.D. cap set at 24.00 feet, going a total distance of 182.63 feet to the principal place of beginning, containing 1.7822 acres, more or less, subject to all easements of record.

The bearings used in the above description were derived from a previous survey and are for the determination of angles only.

The above description was prepared from a survey made by C. Thomas Smith, Ohio Registered Surveyor No. 6844, December 16,1983.

Approved - Mathematically

Mecking County Auditor's Office

By DC Date 12-28-83

C. Thomas Smith Ps 6844

Consulting Engineers & Surveyors

WILLIAM R. SHAW, P.E., P.S.

PHONE 614 · 385 · 4349 63 WEST MAIN ST. LOGAN, OHIO 43138

Description of Survey for Larry McNichols

# TRACT #2

Being a part of the tract of land last transferred to Larry and Clara McNichols as recorded in Deed Book 167 at page 608, Hocking County Recorder's Office, said tract being situated in Lot 3 in the southeast quarter of Section 4, T11N, R19N, Salt Creek Township, Hocking County, State of Ohio, and more particularly described as follows:

Beginning for reference at the northeast corner of Lot 3 in Section 4, T11N, R19W;

Thence along the north line of Lot 3, North 86° 54' 26" West a distance of 573.94 feet to a point, said point being the principal place of beginning for the tract herein described;

Thence leaving the north line of Lot 3, South 7° 38' 48" West a distance of 60.26 feet to a 5/8" iron pin with I.D. cap set;

Thence South 84° 00° 09" West a distance of 221.51 feet to a 5/8" iron pin with I.D. cap set;

Thence North 8° 46. 52" West a distance of 97.14 feet to a point on the north line of Lot 3;

Thence along the north line of Lot 3, South 86° 54' 26" East a distance of 243.50 feet to the principal place of beginning, containing 0.4146 acres, more or less, subject to all easements of record.

The bearings used in the above description were derived from a previous survey, and are for the determination of angles only.

The above description was prepared from a survey made by C. Thomas Smith, Ohio Registered Surveyor No. 6844, December 16, 1983.

\_ C. Thomas Smith PS. 6844

Consulting Engineers & Surveyors

WILLIAM R. SHAW, P.E., P.S.

PHONE 614 · 385 · 4349 , 63 WEST MAIN ST. LOGAN, OHIO 43138

Description of Easement for Larry McNichols

Being a 30 foot wide easement for ingress and egress through a part of a 34.34 acre tract last transferred to Cecil and Ruth Keck as recorded in Deed Book 116 at page 610, and through a part of a 18.25 acre tract last transferred to Larry and Clara McNichols as recorded in Deed Book 167 at page 608, Hocking County Recorder's Office, said easement being situated in part of Lot 3 and part of the west half of the northeast quarter of Section 4, T11N, R19W, Salt Creek Township, Hocking County, State of Ohio, the centerline of said easement being more particularly described as follows:

Beginning for reference at the southeast corner of the west half of the northeast quarter of Section 4, T11N, R19W;

Thence along the south line of the west half of said northeast quarter, North 86° 54' 26" West a distance of 573.94 feet to a point;

Thence North 7° 38' 48" East a distance of 143.63 feet to a point, said point being the principal place of beginning for the centerline herein described;

Thence South 57° 08' 01" East a distance of 254.75 feet to a point;

Thence South 0° 54' 00" West, passing a point on the south line of the west half of the northeast quarter at 16.69 feet, going a total distance of 186.22 feet to a point;

Thence South 44° 59' 20" East a distance of 177.89 feet to a point in the centerline of Township Road No. 164, said point being the terminus of the centerline herein described.

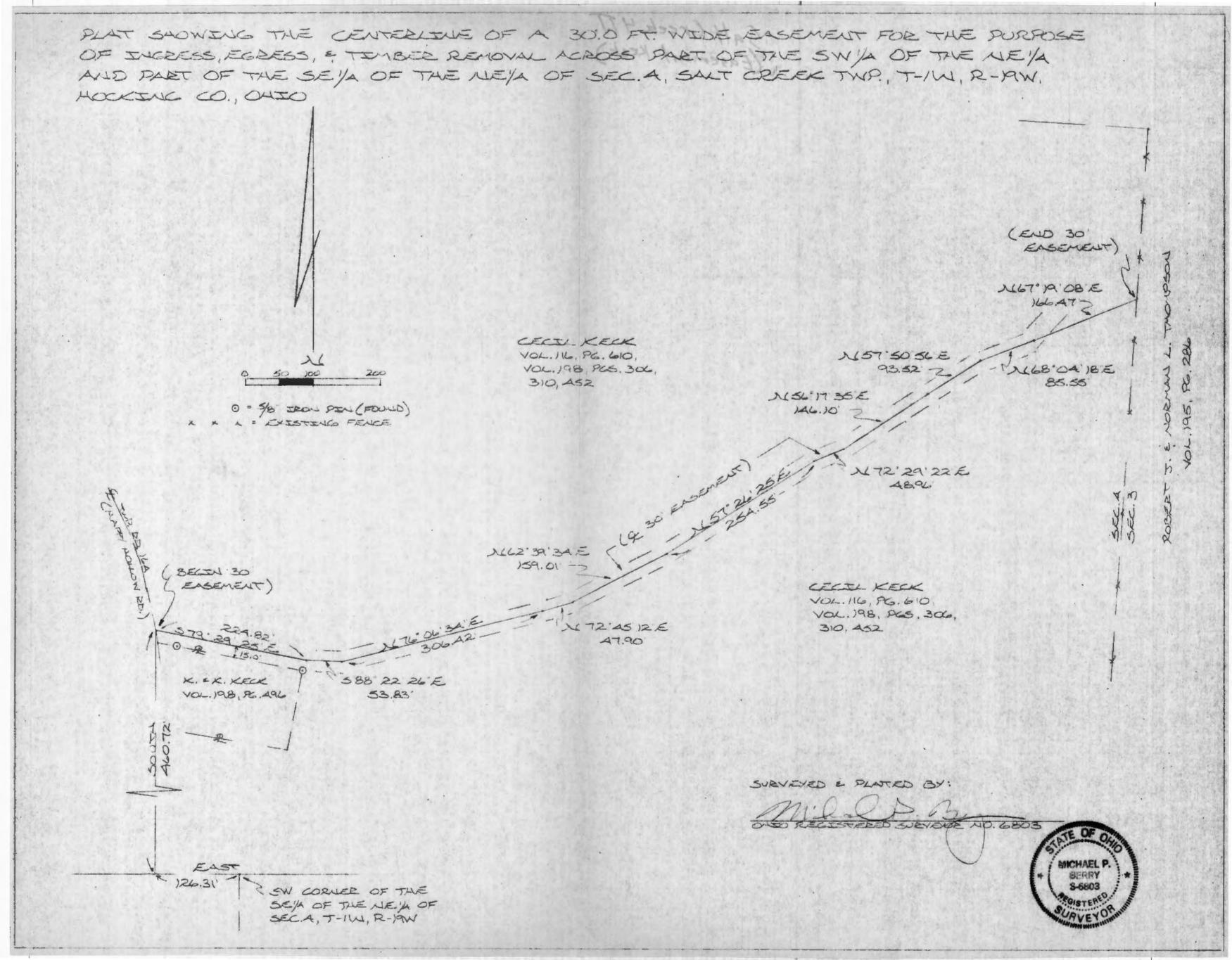
The bearings used in the above centerline description were derived from a previous survey and are for the determination of angles only.

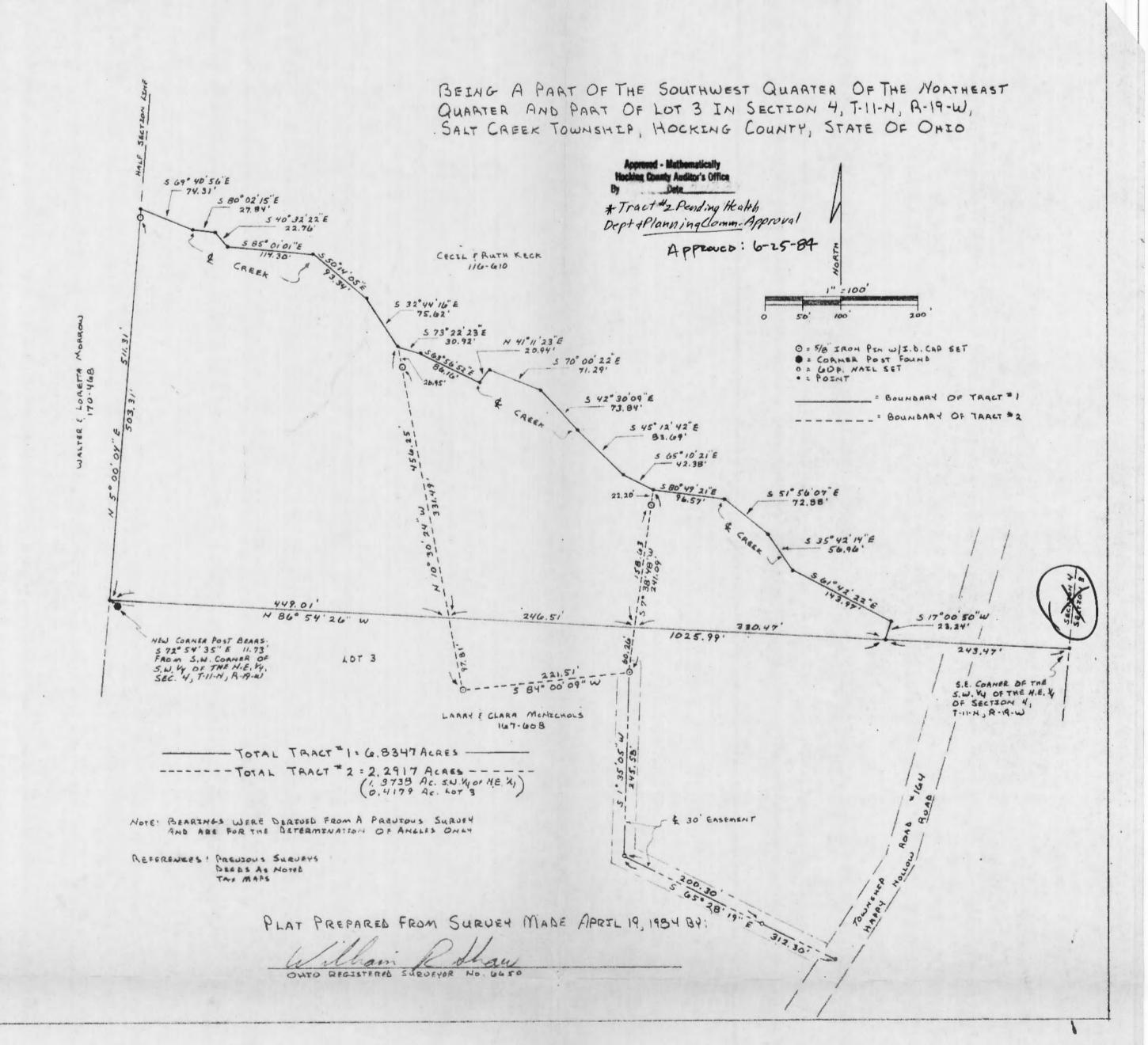
The above description is based on a survey made by C. Thomas Smith, Ohio Registered Surveyor No. 6844, on December 16, 1983.

C. Thomas Smid PS 6844

# THIS PAGE LEFT BLANK

INTENTIONALLY





Saft Creek 4 TT.
6.8347AL.
William R. Shaw & Associates, Inc.
2.2917AL.

Consulting Engineers & Surveyors

WILLIAM R. SHAW, P.E., P.S.

PHONE 614 - 385-4349 63 WEST MAIN ST. LOGAN, OHIO 43138

Description of Survey for Larry McNichols

# TRACT #1

Being a part of the tract of land last transferred to Cecil and Ruth Keck as recorded in Deed Book 116 at page 610, Hocking County Recorder's Office, said tract being a part of the southwest quarter of the northeast quarter of Section 4, T11N, R19W, Salt Creek Township, Hocking County, State of Ohio, and more particularly described as follows:

Beginning at the southwest corner of the southwest quarter of the northeast quarter of Section 4, T11N, R19W, from which a new corner post found bears South 72° 54° 35" East a distance of 11.73 feet;

Thence with the west line of said quarter quarter, North 5° 00' 04" East, passing a 5/8" iron pin with I.D. cap set at 503.31 feet, going a total distance of 511.31 feet to the centerline of a creek;

Thence leaving the west line of said quarter quarter, and with the centerline of said creek, the following eighteen courses:

- (1) South 69° 40' 56" East a distance of 74.31 feet to a point,
- (2) South 80° 02' 15" East a distance of 27.84 feet to a point,
- (3) South 40° 32' 22" East a distance of 22.76 feet to a point,
- (4) South 85° 01' 01" East a distance of 114.30 feet to a point,
- (5) South 50° 14° 05" East a distance of 93.34 feet to a point,
- (6) South 32° 44° 16" East a distance of 75.62 feet to a point, said point being referenced by a 5/8" iron pin with I.D. cap set which bears South 10° 30° 24" East a distance of 26.95 feet,
- (7) South 736 22 23" East a distance of 30.92 feet to a point,
- (8) South 63° 56' 52" East a distance of 86.16 feet to a point,
- (9) North 41° 11' 23" East a distance of 20.94 feet to a point,
- (10) South 70° 00' 22" East a distance of 71.29 feet to a point,
- (11) South 42° 30' 09" East a distance of 73.84 feet to a point,
- (12) South 45° 12' 42" East a distance of 83.69 feet to a point,
- (13) South 65° 10' 21" East a distance of 42.38 feet to a point, said point being referenced by a 5/8" iron pin with I.D. cap set which bears South 7° 38' 48" West a distance of 22.20 feet,
- (14) South 80° 49° 21" East a distance of 96.57 feet to a point,
- (15) South 51° 56' 07" East a distance of 72.88 feet to a point,
- (16) South 35° 42' 14" East a distance of 56.96 feet to a point,
- (17) South 61° 42' 22" East a distance of 143.97 feet to a point, and
- (18) South 17° 00° 50" West a distance of 23.24 feet to a point on the south line of the southwest quarter of the northeast quarter; Thence with the south line of said quarter quarter, North (continued)

 Consulting	Engineers	& Surveyors	

WILLIAM R. SHAW, P.E., P.S.

PHONE 614 - 385-4349 63 WEST MAIN ST. LOGAN, OHIO 43138

Description of Survey for Larry McNichols (continued)

86° 54° 26" West a distance of 1025.99 feet to the place of beginning, containing 6.8347 acres, more or less, subject to all easements of record.

The bearings used in the above description were derived from a previous survey and are for the determination of angles only.

The above description was prepared from a survey made on April 19, 1984, by William R. Shaw, Ohio Registered Surveyor No. 6650.

Wilham Pollan

Approved - Mathematically
Hocking County Auditor's Office
By 90 \ Date 5-17-84

Consulting Engineers & Surveyors

WILLIAM R. SHAW, P.E., P.S.

PHONE: 614 - 385 - 4349 63 WEST MAIN ST. LOGAN, OHIO 43138

# Description of Easement for Larry McNichols

Being a 30 foot wide easement for ingress and egress through a part of a 18.25 acre tract last transferred to Larry and Clara McNichols as recorded in Deed Book 167 at page 608, Hocking County Recorder's Office, said easement being situated in Lot 3 of Section 4, T11N, R19W, Salt Creek Township, Hocking County, State of Ohio, the centerline of said easement being more particularly described as follows:

Beginning for reference at the southwest corner of the southwest quarter of the northeast quarter of Section 4, T11N, R19W;

Thence with the south line of said quarter quarter, South 86° 54° 26" East a distance of 695.52 feet to a point;

Thence leaving the south line of said quarter quarter, South 7° 38' 48" West a distance of 60.26 feet to a 5/8" iron pin with I.D. set, said iron pin being the principal place of beginning for the centerline herein described;

Thence South 1° 35' 05" West a distance of 245.58 feet to a nail set;

Thence South 65° 28' 19" East, passing a nail set at 200.30 feet, going a total distance of 312.30 feet to a point in the centerline of Township Road 164, said point being the terminus of the centerline herein described.

The bearings used in the above description were derived from a previous survey and are for the determination of angles only.

The above description was prepared from a survey made on April 19, 1984, by William R. Shaw, Ohio Registered Surveyor No. 6650.

William Rollian

Consulting Engineers & Surveyors

WILLIAM R. SHAW, P.E., P.S.

PHONE 614 · 385 · 4349 63 WEST MAIN ST. LOGAN, OHIO 43138

Description of Survey for Larry McNichols

# TRACT #2

Being a part of the tracts of land last transferred to Cecil and Ruth Keck as recorded in Deed Book 116 at page 610, and Larry and Clara McNichols as recorded in Deed Book 167 at page 608, Hocking County Recorder's Office, said tract being a part of the southwest quarter of the northeast quarter and part of Lot 3, in Section 4, T11N, R19W, Salt Creek Township, Hocking County, State of Ohio, and more particularly described as follows:

Beginning at a point on the south line of the southwest quarter of the northeast quarter of Section 4, T11N, R19W, from which the southwest corner of said quarter quarter bears North 86° 54° 26" West a distance of 449.01 feet;

Thence leaving the south line of said quarter quarter, North 10° 30' 24" West, passing a 5/8" iron pin with I.D. cap set at 331.49 feet, going a total distance of 358.44 feet to the centerline of a creek;

Thence with the centerline of said creek, the following seven courses:

- (1) South 73° 22' 23" East a distance of 30.92 feet to a point,
- (2) South 63° 56' 52" East a distance of 86.16 feet to a point,
- (3) North 41° 11' 23" East a distance of 20.94 feet to a point,
- (4) South 70° 00' 22" East a distance of 71.29 feet to a point,
- (5) South 42° 30' 09" East a distance of 73.84 feet to a point,
- (6) South 45° 12' 42" East a distance of 83.69 feet to a point, and
- (7) South 65° 10° 21" East a distance of 42.38 feet to a point;

Thence leaving the centerline of said creek, South 7° 38° 48" West, passing a 5/8" iron pin with I.D. cap set at 22.20 feet, and crossing the south line of the southwest quarter of the northeast quarter at 180.83 feet, going a total distance of 241.09 feet to a 5/8" iron pin with I.D. cap set;

Thence South 84° 00° 09" West a distance of 221.51 feet to a 5/8" iron pin with I.D. cap set;

Thence North 10° 30' 24" West a distance of 97.81 feet to the place of beginning, containing 0.4179 acres, more or less in Lot 3 and 1.8738 acres, more or less, in the southwest quarter of the northeast quarter, for a total of 2.2917 acres, more or less.

The bearings used in the above description were derived from a previous survey and are for the determination of angles only.

The above description was prepared from a survey made on April 19, 1984, by William R. Shaw, Ohio Registered Survey No. 6650. APPROVED APPROVED APPROVED

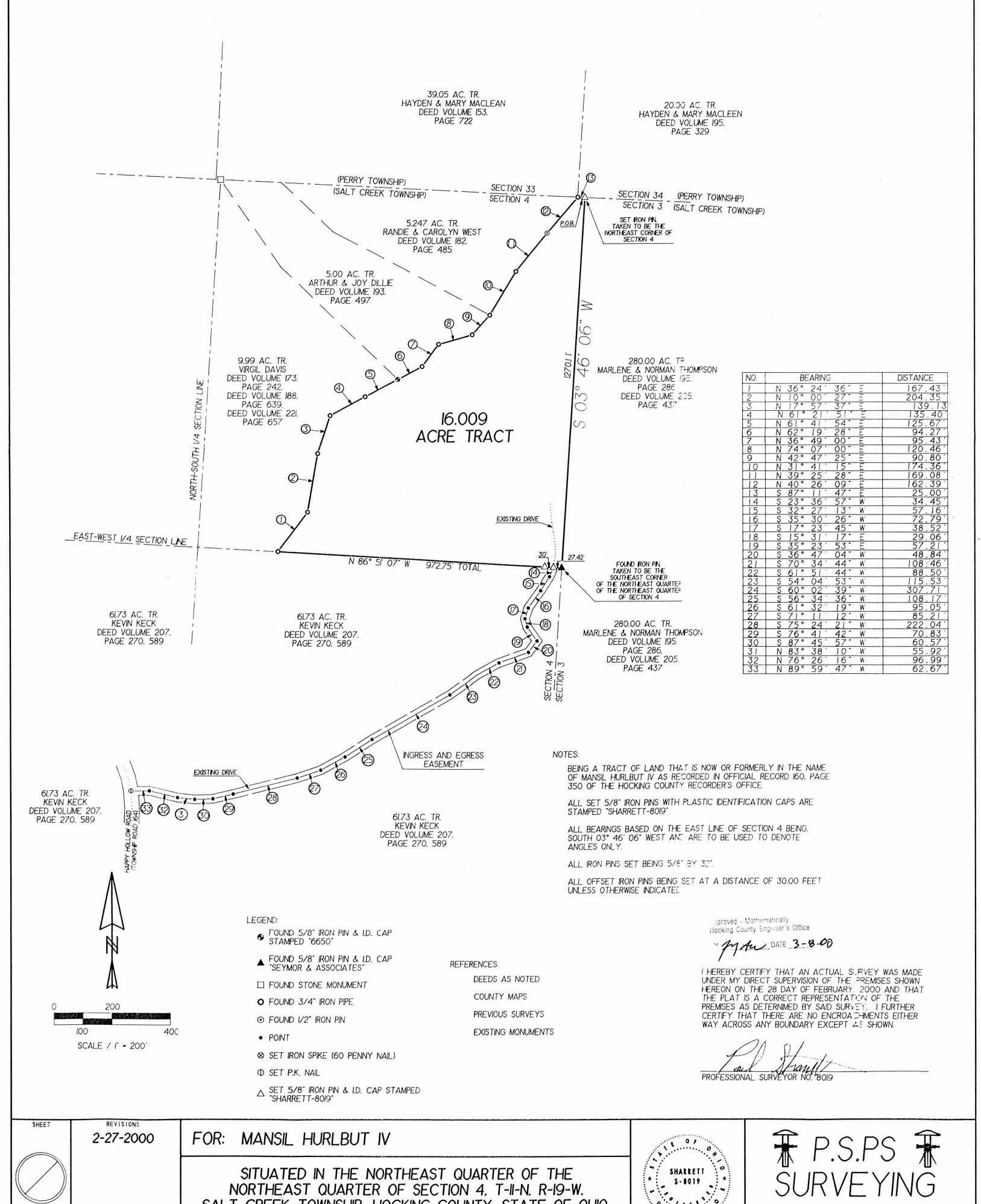
Approved - Mathematically
Hocking County Auditor's Office
By 9 0 1 Date 5-17-84

William Robbin

Date 7-5-84

HEALTH DEPT.

\* Pendina Health DeDt. + Planning Com in Approvat



SALT CREEK TOWNSHIP. HOCKING COUNTY. STATE OF OHIO.

| DRAWN | DATE | P.O. BOX 1739 CHILLICOTHE. OHIO 45601

# EXHIBIT "A" (16.009 ACRE TRACT)

Being a tract of land that is now or formerly in the name of Mansil Hurlbut IV as recorded in Official Record 160, Page 350 of the Hocking County Recorder's Office, said tract being situated in the northeast quarter of the northeast quarter of Section 4, T-11-N, R-19-W, Salt Creek Township, Hocking County, State of Ohio and being more particularly described as follows:

Beginning on a set 5/8" iron pin with a plastic identification cap set on what is taken to be the northeast corner of Section 4;

Thence along the east line of Section 4, South 03 46' 06" West a distance of 1270.11 feet to a 5/8" iron pin with a plastic identification cap found stamped "SEYMOUR & ASSOCIATES" on what is taken to be the southeast corner of the northeast quarter of the northeast quarter of Section 4;

Thence leaving the east line of Section 4 and along the south line of the northeast quarter of the northeast quarter, North 51' 07" West, passing a 5/8" iron pin with a plastic identification cap set in the center of an existing drive at 27.42 feet, passing a 5/8" iron pin with a plastic identification cap set at 57.42 feet, going a total distance of 972.75 feet to a 3/4" iron pipe found on the easterly line of a 9.99 acre tract, Deed Volume 173, Page 242, Deed Volume 188, Page 639 and Deed Volume 221, Page 657;

Thence leaving the south line of the northeast quarter of the northeast quarter of Section 4 and along the easterly line of the 9.99 acre tract the following five (5) courses:

- North 36° 24' 36" East a distance of 167.43 feet to a 3/4" iron pipe found,
- 00' 27" East a distance of 204.35 feet to a North 10 3/4" iron pipe found,
- North 17° 57' 37" East a distance of 139.13 feet to a 3.
- 3/4" iron pipe found, North 61° 21' 51" East a distance of 135.40 feet to a 3/4" iron pipe found, and;
- North 61 41' 54" East a distance of 125.67 feet to a 5. 5/8" iron pin with a plastic identification cap found, stamped "6650" on the southeasterly corner of a 5.00acre tract, Deed Volume 193, Page 497;

Thence along the easterly line of the 5.00 acre tract the following four (4) courses:

- 19' 28" East a distance of 94.27 feet to a North 62° 3/4" iron pipe found,
- 49' 00" East a distance of 95.43 feet to a North 36 2. 3/4" iron pipe found,
- North 74' 07' 00" East a distance of 120.46 feet to a 3.
- 3/4" iron pipe found, and; North 42° 47' 25" East a distance of 90.80 feet to a 3/4" iron pipe found on the southeasterly corner of a 5.247 acre tract, Deed Volume 182, Page 485;

[continued on page 2]

### EXHIBIT "A"

Thence along the easterly line of the 5.247 acre tract the following three (3) courses:

- North 31 41' 15" East a distance of 174.36 feet to a 3/4" iron pipe found,
   North 39 25' 28" East a distance of 169.08 feet to a
- 2. North 39° 25' 28" East a distance of 169.08 feet to a 1/2" iron pin found, and;
- 3. North 40' 26' 09" East a distance of 162.39 feet to a 3/4" iron pipe found on the north line of Section 4;

Thence along the north line of Section 4, South 87 11 47" East a distance of 25.00 feet to the **place of beginning**, containing 16.009 acres more or less and being subject to all legal easements and right of ways of record.

Also included with the above described tract is a ingress and egress easement (being along an existing drive), center line of said ingress and egress easement being more particularly described as follows:

Beginning for reference on found 5/8" iron pin with a plastic identification cap stamped "SEYMOUR & ASSOCIATES", located on the southeast corner of the above described tract;

Thence along the south line of the above described tract, North 86° 51' 07" West a distance of 27.42 feet to a iron pin set in the center of an existing drive, said iron pin being the **beginning** of the ingress and egress easement;

Thence leaving the south line of the above described tract and along the center of an existing drive the following twenty (20) courses:

- 1. South 23° 36' 57" West a distance of 34.45 feet to a point,
- 2. South 32' 27' 13" West a distance of 57.16 feet to a point,
- 3. South 35' 30' 26" West a distance of 72.79 feet to a point,
- 4. South 17' 23' 45" West a distance of 38.52 feet to a point,
- 5. South 15° 31' 17" East a distance of 29.06 feet to a point,
- 6. South 35° 23' 53" East a distance of 57.21 feet to a point,
- South 36' 47' 04" West a distance of 48.84 feet to a point,
   South 70' 34' 44" West a distance of 108.46 feet to a
- 8. South 70° 34' 44" West a distance of 108.46 feet to a point,
- 9. South 61' 51' 44" West a distance of 88.50 feet to a point,
- 10. South 54° 04' 53" West a distance of 115.53 feet to a point,
- 11. South 60' 02' 39" West a distance of 307.71 feet to a point,
- South 56 34' 36" West a distance of 108.17 feet to a point,
   South 61 32' 19" West a distance of 95.05 feet to a
- point,
  14. South 71' 11' 12" West a distance of 85.21 feet to a
- 15. South 75° 24' 21" West a distance of 222.04 feet to a point,

[continued on page 3]



# EXHIBIT "A"

- 16. South 76° 41' 42" West a distance of 70.83 feet to a point,
- 17. South 87° 45' 57" West a distance of 60.57 feet to a point.
- 18. North 83' 38' 10" West a distance of 55.92 feet to a point.
- point,
  19. North 76° 26' 16" West a distance of 96.99 feet to a point,
- 20. North 89° 59' 47" West a distance of 62.67 feet to a P.K. nail set in the center of Happy Hollow Road (Township Road 164), said set P.K. nail being the **end** of the ingress and egress easement.

All 5/8" iron pins with plastic identification caps set are stamped "SHARRETT-8019".

All iron pins set being 5/8" by 32".

The bearings used in the above described tract were based on the east line of Section 4 being, South 03° 46' 06" West and are to be used to denote angles only.

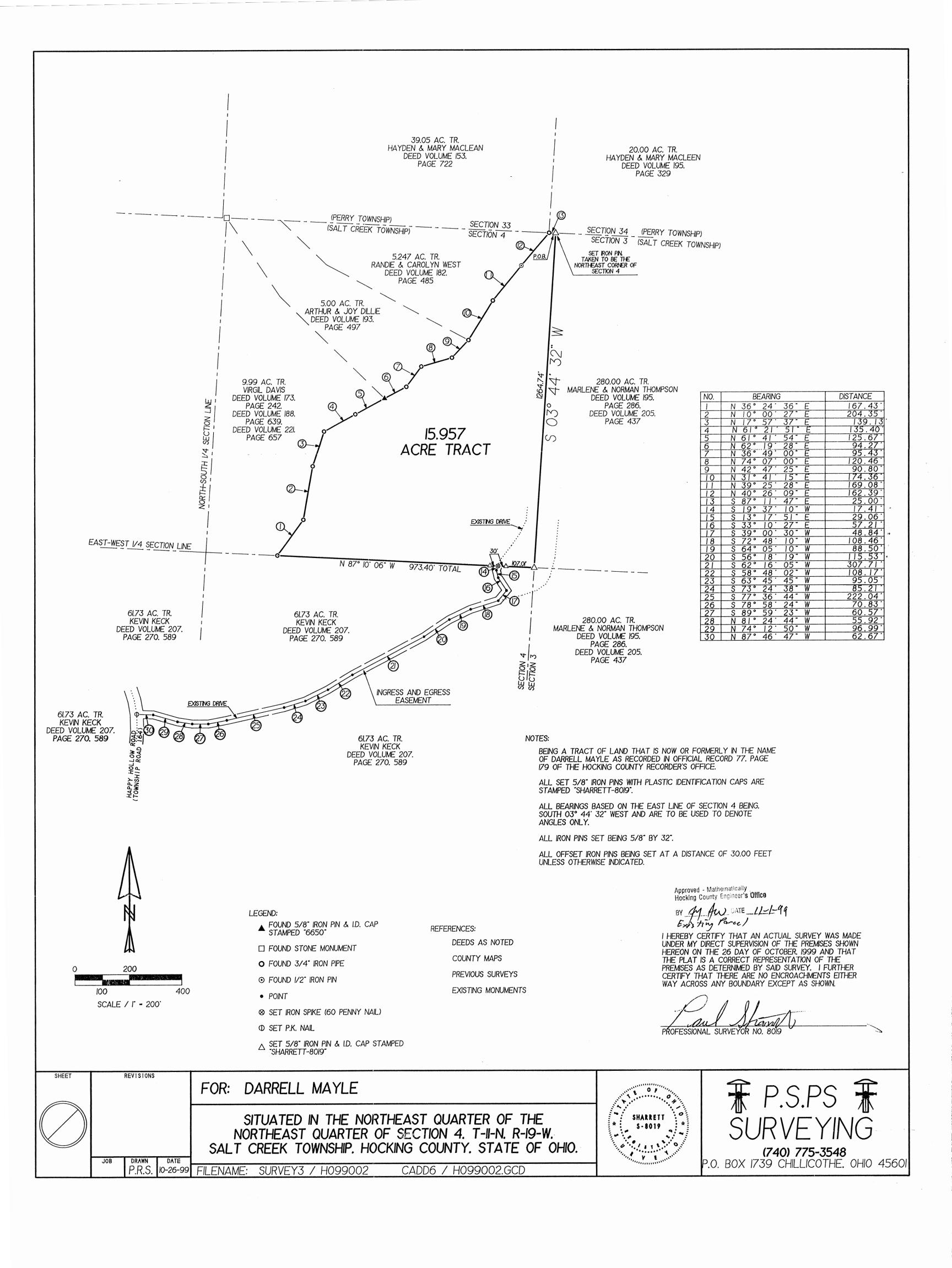
The above described tract was surveyed by Paul R. Sharrett, Ohio Professional Surveyor No. 8019, February 28, 2000.

pproved - Mathematically
Hocking County Engineer's Office

DATE 3-8-00

Taul Shantt





# EXHIBIT "A" (15.957 ACRE TRACT)

Being a tract of land that is now or formerly in the name of Darrell Mayle as recorded in Official Record 77, Page 179 of the Hocking County Recorder's Office, said tract being situated in the northeast quarter of the northeast quarter of Section 4, T-11-N, R-19-W, Salt Creek Township, Hocking County, State of Ohio and being more particularly described as follows:

Beginning on a set 5/8" iron pin with a plastic identification cap set on what is taken to be the northeast corner of Section 4;

Thence along the east line of Section 4, South 03° 44' 32" West a distance of 1264.74 feet to a 5/8" iron pin with a plastic identification cap set on what is taken to be the southeast corner of the northeast quarter of the northeast quarter of Section 4;

Thence leaving the east line of Section 4 and along the south line of the northeast quarter of the northeast quarter, North 87° 10' 06" West, passing a 5/8" iron pin with a plastic identification cap set at 107.01 feet, passing a iron spike set (60 penny nail) in the center of an existing drive at 137.01 feet, passing a 5/8" iron pin with a plastic identification cap set at 167.01 feet, going a total distance of 973.40 feet to a 3/4" iron pipe found on the easterly line of a 9.99 acre tract, Deed Volume 173, Page 242, Deed Volume 188, Page 639 and Deed Volume 221, Page 657;

Thence leaving the south line of the northeast quarter of the northeast quarter of Section 4 and along the easterly line of

- the 9.99 acre tract the following five (5) courses:
  1. North 36° 24' 36" East a distance of 167.43 feet to a 3/4" iron pipe found,
- North 10° 00' 27" East a distance of 204.35 feet to a 2.
- 3/4" iron pipe found, North 17° 57' 37" East a distance of 139.13 feet to a 3. 3/4" iron pipe found, North 61° 21' 51" East a distance of 135.40 feet to a
- 4.
- 3/4" iron pipe found, and; North  $61^{\circ}$   $41^{\circ}$  54" East a distance of 125.67 feet to a 5/8" iron pin with a plastic identification cap found, stamped "6650" on the southeasterly corner of a 5.00 acre tract, Deed Volume 193, Page 497;

Thence along the easterly line of the 5.00 acre tract the following four (4) courses:
1. North 62° 19' 28" East a distance of 94.27 feet to a

- 3/4" iron pipe found,
- North 36° 49' 00" East a distance of 95.43 feet to a 2.
- 3/4" iron pipe found, North  $74\,^{\circ}$  07' 00" East a distance of 120.46 feet to a 3.
- 3/4" iron pipe found, and; North 42° 47' 25" East a distance of 90.80 feet to a 4. 3/4" iron pipe found on the southeasterly corner of a 5.247 acre tract, Deed Volume 182, Page 485;



[continued on page 2]

### EXHIBIT "A"

Thence along the easterly line of the 5.247 acre tract the following three (3) courses:

- 1. North 31° 41' 15" East a distance of 174.36 feet to a 3/4" iron pipe found,
- 3/4" iron pipe found,
  2. North 39° 25' 28" East a distance of 169.08 feet to a 1/2" iron pin found, and;
- 1/2" iron pin found, and;
  3. North 40° 26' 09" East a distance of 162.39 feet to a 3/4" iron pipe found on the north line of Section 4;

Thence along the north line of Section 4, South 87° 11' 47" East a distance of 25.00 feet to the **place of beginning**, containing 15.957 acres more or less and being subject to all legal easements and right of ways of record.

Also included with the above described tract is a ingress and egress easement (being along an existing drive), center line of said ingress and egress easement being more particularly described as follows:

Beginning for reference on set 5/8" iron pin with a plastic identification cap located on the southeast corner of the above described tract;

Thence along the south line of the above described tract, North 87° 10' 06" West, passing a 5/8" iron pin with a plastic identification cap set at 107.01 feet, going a total distance of 137.01 feet to a iron spike set (60 penny nail) in the center of the existing drive, said iron spike being the **beginning** of the ingress and egress easement;

Thence leaving the south line of the above described tract and along the center of an existing drive the following seventeen (17) courses:

- 1. South 19° 37' 10" West a distance of 17.41 feet to a point,
- 2. South 13° 17' 51" East a distance of 29.06 feet to a point,
- 3. South 33° 10' 27" East a distance of 57.21 feet to a point,
- 4. South 39° 00' 30" West a distance of 48.84 feet to a point,
- 5. South 72° 48' 10" West a distance of 108.46 feet to a point,
- 6. South 64° 05' 10" West a distance of 88.50 feet to a point,
- 7. South 56° 18' 19" West a distance of 115.53 feet to a point,
- 8. South 62° 16' 05" West a distance of 307.71 feet to a point,
- 9. South 58° 48' 02" West a distance of 108.17 feet to a point,
- 10. South 63° 45' 45" West a distance of 95.05 feet to a point,
- 11. South 73° 24' 38" West a distance of 85.21 feet to a point,
- 12. South 77° 36' 44" West a distance of 222.04 feet to a point,

[continued on page 3]

Page 2 of 3



# EXHIBIT "A"

- 13. South 78° 58' 24" West a distance of 70.83 feet to a point.
- 14. South 89° 59' 23" West a distance of 60.57 feet to a point,
- 15. North 81° 24' 44" West a distance of 55.92 feet to a point.
- point,

  16. North 74° 12' 50" West a distance of 96.99 feet to a point,
- point,
  17. North 87° 46' 47" West a distance of 62.67 feet to a
  P.K. nail set in the center of Happy Hollow Road
  (Township Road 164), said set P.K. nail being the end of
  the ingress and egress easement.

All 5/8" iron pins with plastic identification caps set are stamped "SHARRETT-8019".

All iron pins set being 5/8" by 32".

The bearings used in the above described tract were based on the east line of Section 4 being, South  $03^{\circ}$  44' 32" West and are to be used to denote angles only.

The above described tract was surveyed by Paul R. Sharrett, Ohio Professional Surveyor No. 8019, October 26, 1999.

Approved - Mathematically Hocking County Engineer's Office

By My DATE 11-1-99 Oxposting Parcel

5 870-16-33"E 203.83" STONE FOUND BEING A PART OF THE NORTH EAST QUARTER ON THE NW. COR. OF THE NORTH EAST QUARTER OF SECTION 4 OF THE NE YA TOWNSHIP !! NORTH, RANGE ! WEST, SALT CREEK OF THE NE YA TOWNSHIP, HOCKING COUNTY ONIO RANDIE WEST VIRGIL DAVIS SCALE - 1"= 100' ± 5.00 ACRES K- 543°-14'-00"W 5 74°-07'-00"W 120.46 = STONE FOUND O : IRON PIN FOUND, SET BY H. JONES REG. SURY. \* 4027 JAMES ARMENTROUT . IRON PIN SET WITH I"ID CAP 5 610 58'-00" N

> NOTE: BEARINGS DERIVED FROM A PREVIOUS SURVEY MADE BY H. JONES REG. SURV. # 4027 AND ARE FOR THE DETERMINATION OF ANGLES ONLY.

REFERENCES; PREVIOUS SURVEYS OF RECORD DEED BOOK 179 PAGE 129 DEED BOOK 182 PAGE 485 DEED BOOK 188 PAGE 639

PLAT PREPARED FROM AN ACTUAL SURVEY MADE ON DEC. 5TH 1983 BY

WALL FRANKER

THE THEORY OF THE SHOP

DRG 12-6-81 BY SBW

WILLIAM R. SHAW & ASSOCIATES, INC. Consulting Engineers & Surveyors 63 W. Main St. Logan, OH 43138 (614) 385-4349

Consulting Engineers & Surveyors

WILLIAM R. SHAW, P.E., P.S.

PHONE 614 · 385 · 4349 63 WEST MAIN ST. LOGAN, OHIO 43138

Description of Survey for Arthur Dillie a 20.234 Ac.

Being a part of the tract of land last transferred to Virgil Davis as recorded in Deed Fook 188 at page 639, Hocking County Recorder's Office, said tract being situated in the northeast quarter of the northeast quarter of Section 4, T11N, R19W, Salt Creek Township, Hocking County, State of Ohio, and more particularly described as follows:

Beginning at a stone found on the northwest corner of the northeast quarter of the northeast quarter of Section 4, T11N, R19W;

Thence with the north line of Section 4, South 87° 16' 33" East a distance of 203.83 feet to an iron pin found;

Thence with the south line of a 5.247 acre tract recorded in Deed Book 182 at page 485, the following two courses;

- (1) South 45° 57' 14" East a distance of 243.77 feet to an iron pin found, and
- (2) South 62° 09' 58" East a distance of 606.95 feet to an iron pin found:

Thence with the east line of said 20.234 acre tract recorded in Deed Book 188 at page 639, the following four courses:

- (1) South 43° 14' 00' West a distance of 90.72 feet to an iron pin found,
- (2) South 74° 07' 00" West a distance of 120.46 feet to an iron pin found,
- (3) South 36° 49' 00" West a distance of 95.43 feet to an iron pin found, and
- (4) South 61° 58' 00" West a distance of 94.70 feet to a 5/8" iron pin with I.D. cap set;

Thence North 45° 50' 50" West a distance of 552.41 feet to a 5/8" iron pin with I,D. cap set;

Thence North 33° 56' 49" West a distance of 358.91 feet to the place of beginning, containing 5.00 acres, more or less.

The bearings used in the above described tract were derived from a previous survey by Henry Jones made in June, 1979.

The above description was prepared from a survey made by William R. Shaw, Ohio Registered Surveyor No. 6650, on December 5, 1983.

Approved - Mathematically \*
Hocking County Auditor's Office
By Al Date 12-14-19

\*\*Cree above

William R Shaw

Sec. 5 Dec. 4

Sec. 6 Dec. 6 De

DESCRIPTIONS

Situated in the State of Chio, County of Hocking,

Township of Salterack, being a pair of the North
west quarter, of the North west Overlar of Section

No. 4, T. 11, R. 19, and bounded as follows:

Beginning at an iron pin at the Southwest Corner of

the Northwest Quarter, of the Northwest Quarter, of said

Sections Honce N. 4000 E. 100.00 ft. to an iron pin

ilance S. 8600 E. 200.00 ft. to as take thance

S. 4000 W. 100.00 ft. to an iron pin thence

N. 860-00 W. 200.00 ft. to the beginning.

Containing o.46 of anacra, more or lass.

Part of a 35.34 He. tract

Caranter: Win. Nutter

BY DATE 1-8-79

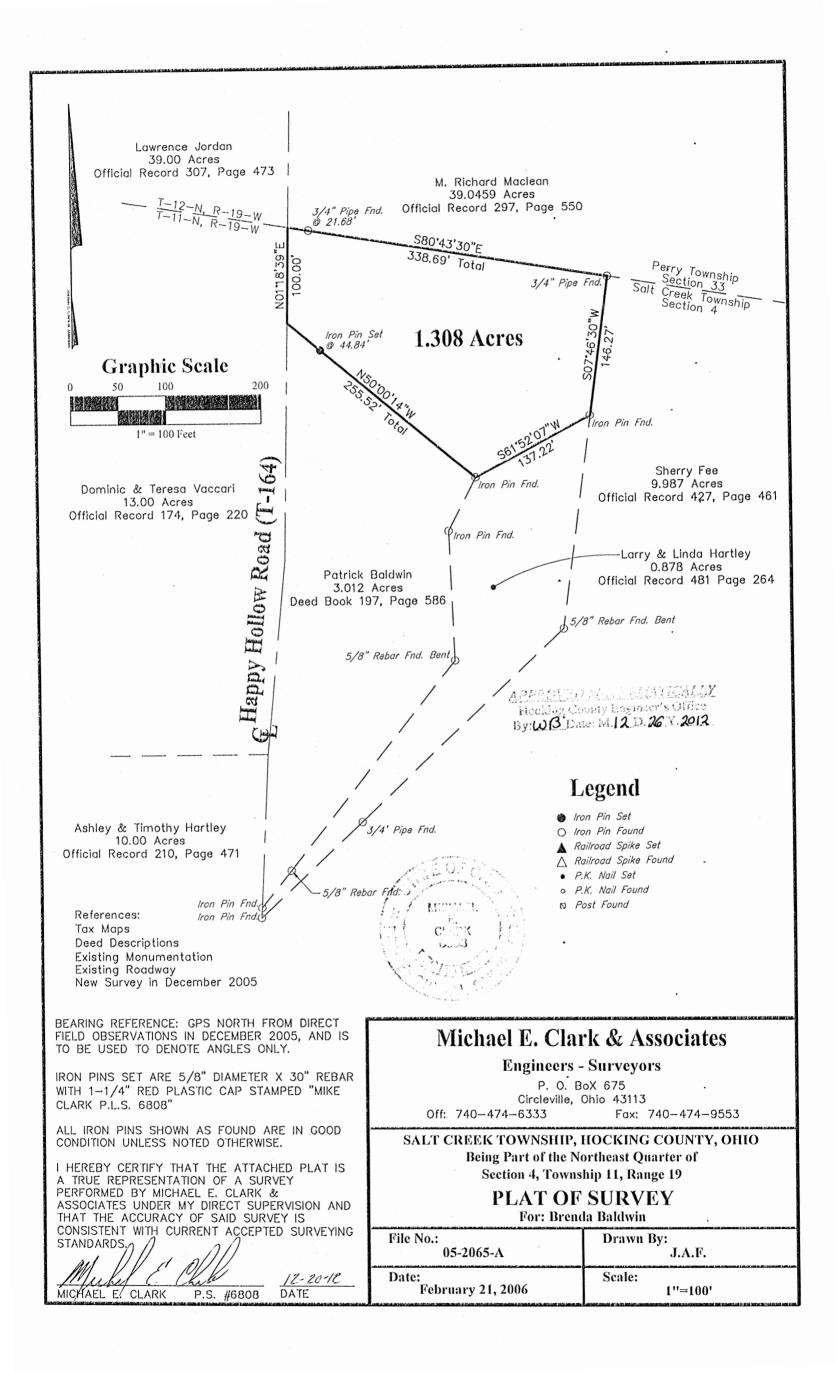
MOI TO BE USED AS A SEPERATE
BUILDING SITE OR TRANSFERED AS AN
INDEPENDENT PARCEL IN PUTORC.

REF. GO.

Exib. + M.

OCKING COUNTY ENGINEER'S DIECE





# Legal Description Salt Creek Township, Hocking County, Ohio Section 4, Township 11, Range 19 1.308 Acres

For: Brenda Baldwin

Situated in the Township of Salt Creek, County of Hocking, the State of Ohio being a part of the Northeast Quarter of Section 4, Township 11, Range 19 more particularly bounded and described as follows:

Being part of a 3.012 acre tract as described in Deed Book 197, Page 586 in the Hocking County Recorder's Office;

Beginning at a ¾" pipe found at the Northeast corner of said 3.012 acre tract, the Northwest corner of a 9.987 acre tract (reference Official Record 427, Page 461) being in the North line of Section 4 and also being in the line between Perry Township and Salt Creek Township;

Thence leaving said township line and going with the West line of said 9.987 acre tract S07°46'30"W 146.27 feet to an iron pin found at the Northeast corner of a 0.878 acre tract (reference Official Record 481, Page 264);

Thence with the West line of said 0.878 acre tract S61°52'07"W 137.22 feet to an iron pin found;

Thence leaving said West line with a new line through above referenced 3.012 acre tract N50°00'14"W 255.52 feet (passing an iron pin set at 210.68 feet) to a point in the centerline of Happy Hollow Road Township Road 164;

Thence with said centerline N01°18'39"E 100.00 feet to a the Northeast corner of a 13.00 acre tract (reference Official Record 174, Page 220), the Southeast corner of a 39.00 acre tract (reference Official Record 307, Page 473), the Southwest corner of a 39.0459 acre tract (reference Official Record 297, Page 550) being in the North line of Section 4 and also being in the line between Perry Township and Salt Creek Township;

Thence with the South line of said 39.0459 acre tract and said township line S80°43'30"E 338.69 feet (passing a ¾" pipe found at 21.68 feet) to the **POINT OF BEGINNING**;

Containing 1.308 Acres more or less.

Subject to all existing valid rights-of-way and easements of record.

All iron pins set are 5/8" X 30" rebar with a 1.25" red plastic identification cap stamped "MIKE CLARK PLS 6808".

Bearing reference for this survey is GPS North from direct field observations in December 2005, and is to be used to denote angles only.

I hereby certify that the foregoing legal description and the attached plat are a true representation of the conditions surveyed by Michael E. Clark; P.S.6808 on February 21, 2006 and that the accuracy of the same is consistent with accepted surveying standards.

File No. <u>05-2065-A</u>

Michael E. Clark,

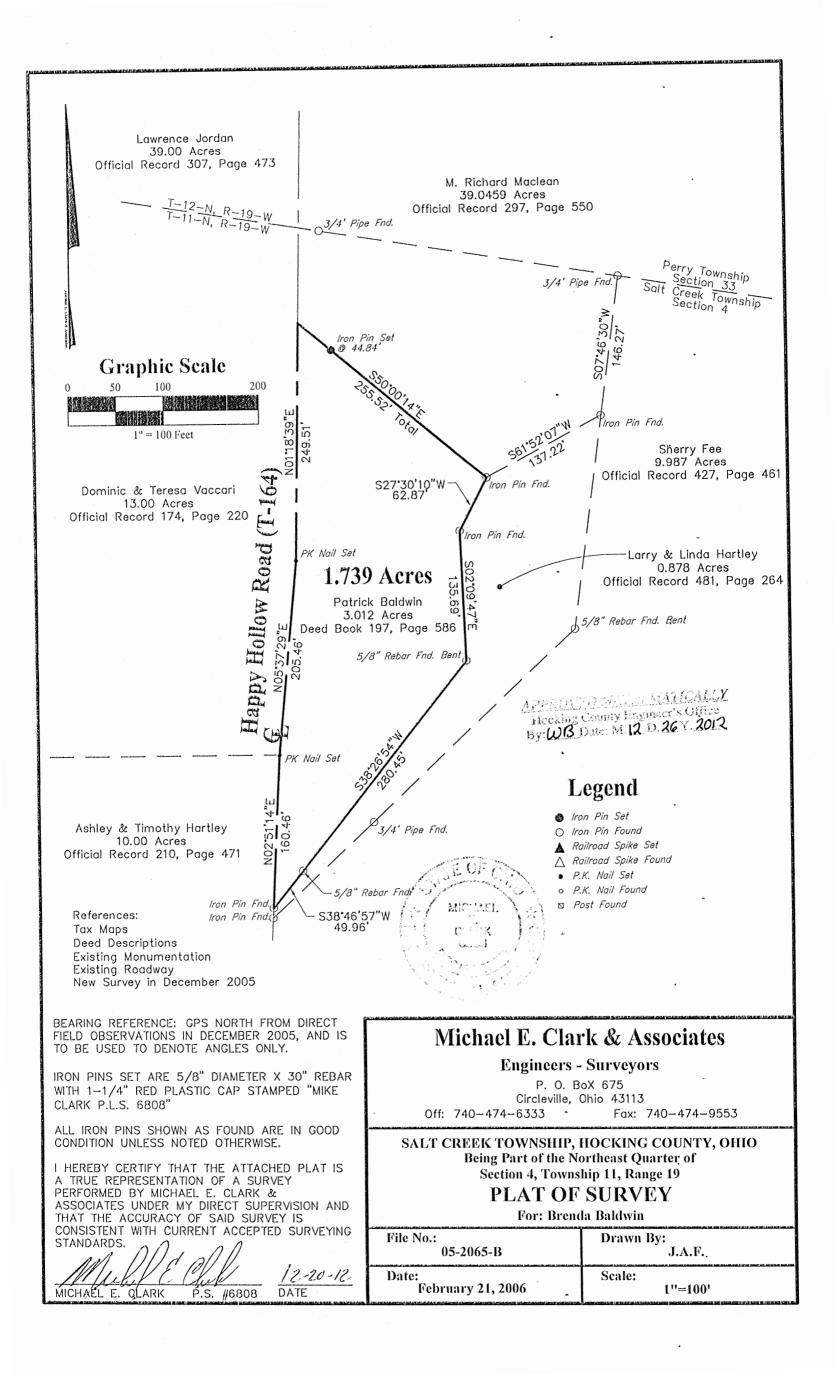
Professional Surveyor # 6808

/2-20-/7 Date

APPLOTED AND MATICALLY

Hocking County Engineer's Office

By: ωβ Date: M.J.2.D. 26 Y. 2012



# Legal Description Salt Creek Township, Hocking County, Ohio Section 4, Township 11, Range 19 1.739 Acres

For: Brenda Baldwin

Situated in the Township of Salt Creek, County of Hocking, the State of Ohio being a part of the Northeast Quarter of Section 4, Township 11, Range 19 more particularly bounded and described as follows:

Being part of a 3.012 acre tract as described in Deed Book 197, Page 586 in the Hocking County Recorder's Office;

Beginning for reference at a 3/4" pipe found at the Northeast corner of said 3.012 acre tract, the Northwest corner of a 9.987 acre tract (reference Official Record 427, Page 461) being in the North line of Section 4 and also being in the line between Perry Township and Salt Creek Township;

Thence with the West line of said 9.987 acre tract S07°46'30"W 146.27 feet to an iron pin found at the Northeast corner of a 0.878 acre tract (reference Official Record 481, Page 264);

Thence with the West line of said 0.878 acre tract S61°52'07"W 137.22 feet to an iron pin found being the TRUE POINT OF BEGINNING;

Thence continuing with said West line the following four calls;

- 1. S27°30'10"W 62.87 feet to an iron pin found;
- 2. Thence S02°09'47"E 135.69 feet to a 5/8" rebar found bent;
- 3. Thence S38°26'54"W 280.45 feet to a 5/8" rebar found;
- 4. Thence S38°46'57"W 49.96 feet to an iron pin found in the centerline of Happy Hollow Road Township Road 164;

Thence with said centerline the following three calls;

- 1. N02°51'14"E 160.46 feet to a pk nail set;
- 2. Thence N05°37'29"E 205.46 feet to a pk nail set;
- 3. Thence N01°18'39"E 249.51 feet to a point;

Thence leaving said centerline with a new line through said 3.012 acre tract S50°00'14"E 255.52 feet (passing an iron pin set at 44.84 feet) to the **TRUE POINT OF BEGINNING**;

Containing 1.739 Acres more or less. Subject to all existing valid rights-of-way and easements of record.

All iron pins set are 5/8" X 30" rebar with a 1.25" red plastic identification cap stamped "MIKE CLARK PLS 6808".

Bearing reference for this survey is GPS North from direct field observations in December 2005, and is to be used to denote angles only.

I hereby certify that the foregoing legal description and the attached plat are a true representation of the conditions surveyed by Michael E. Clark; P.S.6808 on February 21, 2006 and that the accuracy of the same is consistent with accepted surveying standards.

Michael E. Clark, P.S. 6808

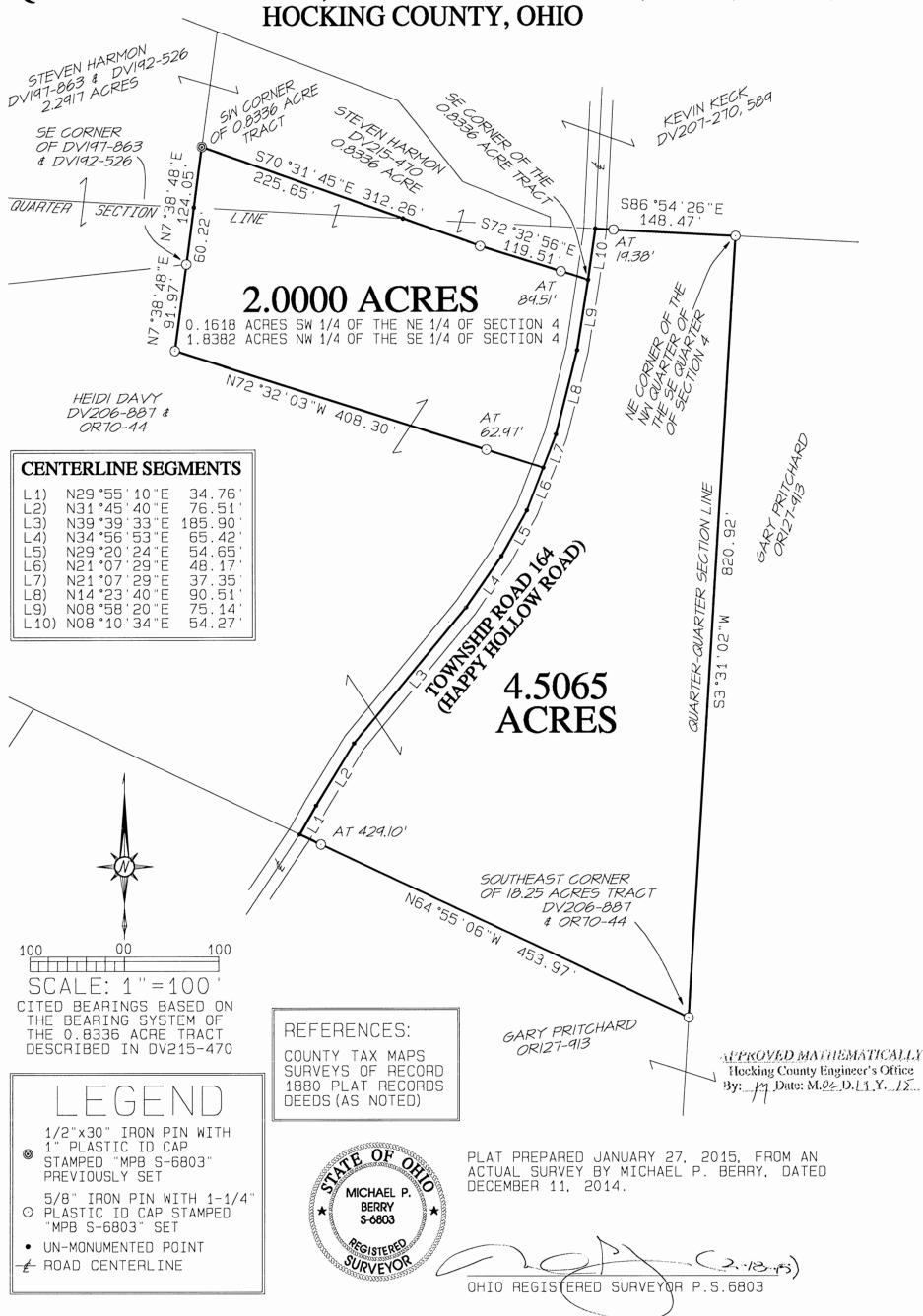
Date; File No. <u>05-2065-B</u>

12-20-12

APPROVED MAIN EMATICALLY
Hecking County Engineer's Office
By: WB Date: M. 12 D. 26 Y. 2012

# BEING PART OF THE TRACTS OF LAND DESCRIBED IN DV206-887 AND OR70-44 OF HOCKING COUNTY RECORDS

SITUATED IN THE SOUTHWEST QUARTER OF THE NORTHEAST QUARTER AND THE NORTHWEST QUARTER OF THE SOUTHEAST QUARTER OF SECTION 4, SALT CREEK TOWNSHIP, T–11N, R–19W,



# **DESCRIPTION OF 4.5065 ACRES**

Being a part of the tracts of land described in DV206-887 and OR70-44 of Hocking County Records, situated in the northwest quarter of the southeast quarter of Section 4, Salt Creek Township, T-11N, R-19W, Hocking County, Ohio and being more particularly described as follows:

Beginning at an iron pin set on the northeast corner of said northwest quarter of the southeast quarter of Section 4;

Thence, with the east line of said quarter-quarter section, South 03°31'02" West, a distance of 820.92 feet to an iron pin set on the southeast corner of the 18.25 acres tract described in DV206-887;

Thence, with the south line of said tract North 64°55'06" West, passing an iron pin set at 429.10 feet, going a total distance of 453.97 feet to a 5/8 inch iron pin found on the centerline of Township Road 164(Happy Hollow Road);

Thence with the centerline of Township Road 164, the following 10 courses:

- 1) North 29°55'10" East, a distance of 34.76 feet to a point;
- 2) North 31°45'40" East, a distance of 76.51 feet to a point;
- 3) North 39°39'33" East, a distance of 185.90 feet to a point;
- 4) North 34°56'53" East, a distance of 65.42 feet to a point;
- 5) North 29°20'24" East, a distance of 54.65 feet to a point;
- 6) North 21°07'29" East, a distance of 85.52 feet to a point;
- 7) North 14°23'40" East, a distance of 90.51 feet to a point;
- 8) North 08°58'20" East, a distance of 75.14 feet to a point;
- 9) North 08°10'34" East, a distance of 54.27 feet to a point to a point on the north line of said northwest quarter of the southeast quarter of Section 4;

Thence, with said north line, South 86°54'26" East, passing an iron pin set at 19.38 feet, going a total distance of 148.47 feet to the place of beginning, containing 4.5065 acres, more or less, and being subject to the right-of-way of Township Road 164 and all valid easements.

Cited bearings are based on the bearing system of the 0.8336 acre tract described in DV215-470.

All iron pins described as being set are 5/8 inch x 30 inches with a 1-1/4 inch plastic ID cap, stamped "MPB S-6803".

The above description is the result of an actual survey made by Michael P. Berry, Ohio Registered Surveyor P.S. 6803, on December 11, 2014.

MICHAEL P BERRY

Michael P. Berry

Ohio Registered Surveyor P.S. 6803

(2-13-15)

# **DESCRIPTION OF 2.0000 ACRES TRACT**

Being a part of the tracts of land described in DV206-887 and OR70-44 of Hocking County Records, situated in the southwest quarter of the northeast quarter and the northwest quarter of the southeast quarter of Section 4, Salt Creek Township, T-11N, R-19W, Hocking County, Ohio and being more particularly described as follows:

Beginning at a point in the center of Township Road 164(Happy Hollow Road), said point being the southeasterly corner of the 0.8336 acre tract described in DV215-470;

Thence, with the centerline of said Township Road 164, the following three(3) courses:

- 1) South 08°58'20" West, a distance of 75.14 feet to a point;
- 2) South 14°23'40" West, a distance of 90.51 feet to a point;
- 3) South 21°07'29" West, a distance of 37.35 feet to a point;

Thence, leaving Township Road 164 and with new lines, the following two(2) Courses:

- 1) North 72°32'03" West, passing an iron pin set at 62.97 feet, going a total distance of 408.30 feet to an iron pin set;
- 2) North 07°38'48" East, a distance of 91.97 feet to an iron pin set on the southeasterly of the 2.2917 acres tract described in DV197-863;

Thence, with the east line of said 2.2917 acres tract North 07°38'48" East, passing a point on the south line of said southwest quarter of the northeast quarter at 60.22 feet, going a total distance of 124.05 feet to a 1/2 inch x 30 inch iron pin with a 1 inch plastic ID cap, stamped "MPB S-6803", previously set on the southwesterly corner of the said 0.8336 acre tract;

Thence, with the southerly boundary of said 0.8336 acre tract the following two(2) courses:

- 1) South 70°31'45" East, passing a point on the north line of the northwest quarter of the southeast quarter of section 4 at 225.65 feet, going a total distance of 312.26 feet to an iron pin set;
- 2) South 72°32'56" East, passing an iron pin set at 89.51 feet, going a total distance of 119.51 feet to the place of beginning, containing 2.0000 acres, more or less, and subject to the right-of-way of Township Road 164 and all valid easements.

Cited bearings are based on the bearing system of the 0.8336 acre tract described in DV215-470.

All iron pins described as being set are 5/8 inch x 30 inches with a 1-1/4 inch plastic ID cap, stamped "MPB S-6803".

The above description is the result of an actual survey made by Michael P. Berry, Ohio Registered Surveyor P.S. 6803, on December 11, 2014

APPROVED MAIJEMATICALLY
Hocking County Engineer's Office
By: 19 Date: M. 12 D. 19 Y. 15

Michael P. Berry

Ohio Registered Surveyor P.S. 6803

2.-13-15

# URVEYING $\overline{\mathcal{O}}$ (f)Z

# AT OF

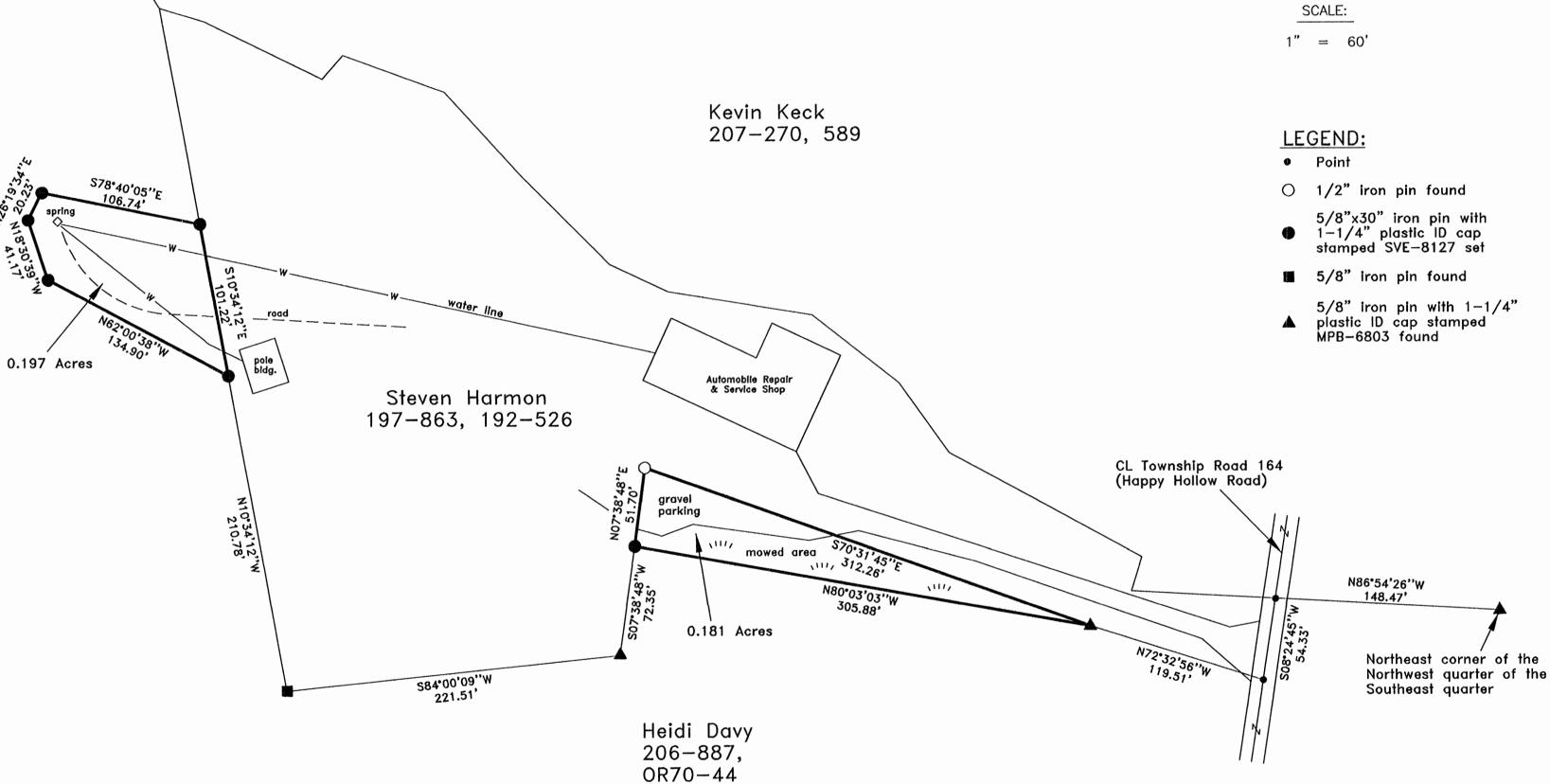
# SURVEY PLAT OF A 0.181 ACRE TRACT AND A 0.197 ACRE TRACT

Situated in Salt Creek Township, Hocking County, Ohio; being part of the Southwest quarter of the Northeast quarter and part of the Northwest quarter of the Southeast quarter of Section 4, Township 11, Range 19.









APPROVED MATHEMATICALLY
Hocking County Engineer's Office
By: CW Date: M. 7 D. 7 Y. 2015 Not a complete survey. No descriptions. For informational purposes only.

# REFERENCES:

Tax maps Deed descriptions Previous surveys Existing monumentation Existing public road

# REFERENCES BEARING:

The north line of the Southeast quarter as North 86 degrees 54 minutes 26 seconds West. Bearings are based upon an assumed meridian and are to denote angles only.

# **CERTIFICATION:**

I hereby certify that an actual survey was made under my supervision of the premises shown hereon on the 22nd day of June, 2015 and that the plat is a correct representation of the premises as described by said survey.

S. V.s. Grass Registered Surveyor No. 8127

Survey by:

S. Vince Evans Surveying — S. Vince Evans P.S. 8127 64103 Woodgeard Road, Creola, Ohio 45622 Phone (740) 380-3884 FAX (740) 596-5831

REVISIONS

SCALE

JOB NO; DRAWN BY; DATE; 1244 SVE 6/22/15



Kevin Keck

Automobile Repair & Service Shop

(0.147 acres)

parking

Heidi Davy DV206-887, OR70-44

DV207-270, 589

Situated in Salt Creek Township, Hocking County, Ohio; being part of the Southwest quarter of the Northeast quarter and part of the Northwest quarter of the Southeast quarter of Section 4, Township 11, Range 19.





SCALE:

# LEGEND:

- Point
- 1/2" iron pin found
- 5/8"x30" iron pin with 1-1/4" plastic ID cap stamped SVE-8127 set
- 5/8" iron pin found
- 5/8" iron pin with 1-1/4" plastic ID cap stamped MPB-6803 found

CL Township Road 164 DV215-470 (Happy Hollow Road) 570'31'45"E-312.26'TOTAL N80°03'03''W-305.88'TOTAL N86°54'26''W-148.47'TOTAL 129.09' N72.32.56"W-119.51"TOTAL 0.181 Acres Total (0.034 acres) Northeast corner of the Northwest quarter of the Southeast quarter

# REFERENCES:

Steven Harmon

S84'00'09"W

221.51

DV197-863, DV192-526

APPROVED MATHEMATICALLY
Hocking County Engineer's Office
By: WB Date: M. OB D. O7 Y. 2015
CW Tax maps Deed descriptions Previous surveys Existing monumentation Existing public road

# REFERENCES BEARING:

\$78\*40'05"E

0.197 Acres

The north line of the Southeast quarter as North 86 degrees 54 minutes 26 seconds West. Bearings are based upon an assumed meridian and are to denote angles only.

# **CERTIFICATION:**

I hereby certify that an actual survey was made under my supervision of the premises shown hereon on the 22nd day of June, 2015 and that the plat is a correct representation of the premises as described by said survey.

Registered Surveyor No. 8127

Survey by:

S. Vince Evans Surveying — S. Vince Evans P.S. 8127 64103 Woodgeard Road, Creola, Ohio 45622 Phone (740) 380—3884 FAX (740) 596—5831

SURVEYING S. VINCE EVANS

-5831

Ohio 45622 (740)-596-

Creola, FAX (

64103 Woodgeard Road, Phone (740)-380-3884

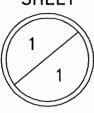
HARMON PROPERTY STEVEN AT

REVISIONS

SCALE

JOB NO: DRAWN BY: DATE: 6/22/15

SHEET



# SURVEY DESCRIPTION OF A 0.181 ACRE TRACT

Situated in Salt Creek Township, Hocking County, Ohio; being part of the Northwest quarter of the Southeast quarter and part of the Southwest quarter of the Northeast quarter of Section 4, Township 11, Range 19; and being more particularly described as follows: Being part of a 21.9594 acre tract as described in Volume 206, Page 887, and Volume OR70, Page 44, to Heidi Davy;

Commencing at a 5/8" iron pin with 1-1/4" plastic ID cap stamped MPB-6803 found at the Northeast corner of the Northwest quarter of the Southeast quarter;

Thence with the north line of the Northwest quarter of the Southeast quarter, North 86 degrees 54 minutes 26 seconds West a distance of 148.47 feet to a Point in the centerline of Township Road 164 (Happy Hollow Road), passing a 5/8" iron pin with 1-1/4" plastic ID cap stamped MPB-6803 found at a distance of 129.09 feet;

Thence leaving the north line of the Northwest quarter of the Southeast quarter and with the centerline of Township Road 164 (Happy Hollow Road), South 08 degrees 24 minutes 45 seconds West a distance of 54.33 feet to a Point;

Thence leaving the centerline of Township Road 164 (Happy Hollow Road), North 72 degrees 32 minutes 56 seconds West a distance of 119.51 feet, passing a 5/8" iron pin with 1-1/4" plastic ID cap stamped MPB-6803 found at a distance of 30.00 feet, to a 5/8" iron pin with 1-1/4" plastic ID cap stamped MPB-6803 found and being the point of **Beginning** of the tract of land to be described;

Thence North 80 degrees 03 minutes 03 seconds West a distance of 305.88 feet to a 5/8" iron pin set, passing a Point on the north line of the Northwest quarter of the Southeast quarter at a distance of 204.87 feet;

Thence North 07 degrees 38 minutes 48 seconds East a distance of 51.70 feet to a 1/2" iron pin found;

Thence South 70 degrees 31 minutes 45 seconds East a distance of 312.26 feet, passing a Point on the north line of the Northwest quarter of the Southeast quarter at a distance of 225.52 feet, to the point of beginning and containing 0.181 acres (0.034 acres out of the Northwest quarter of the Southeast quarter and 0.147 acres out of the Southwest quarter of the Northeast quarter), more or less, subject to any public or private easements of record.

The above 0.181 acre survey was based upon information obtained from tax maps, deed descriptions, previous surveys, existing monumentation, and an existing public road. The reference bearing for this survey is the north line of the Southeast quarter as North 86 degrees 54 minutes 26 seconds West. Bearings are based upon an assumed meridian and are to denote angles only.

All iron pins set by this survey are 5/8" by 30" and are capped by a 1-1/4" plastic identification cap stamped "SVE-8127".

The above described property was surveyed by S. Vince Evans, Ohio Registered Surveyor No. 8127, on June 22, 2015.

S. Vince Evans, P. S. 8127

Survey by: S. Vince Evans Surveying S. Vince Evans, P. S. 8127

64103 Woodgeard Road Creola, Ohio 43138 Phone (740) 380-3884

FAX (740) 596-5831

APPROVED MATHEMATICALLY
Hocking County Engineer's Office
By: WB Date: M.OBD.07 Y. 2015

ONAL

# SURVEY DESCRIPTION OF A 0.197 ACRE TRACT

Situated in Salt Creek Township, Hocking County, Ohio; being part of the Southwest quarter of the Northeast quarter of Section 4, Township 11, Range 19; and being more particularly described as follows:

Being part of a 21.9594 acre tract as described in Volume 206, Page 887, and Volume OR70, Page 44, to Heidi Davy;

Commencing at a 5/8" iron pin with 1-1/4" plastic ID cap stamped MPB-6803 found at the Northeast corner of the Northwest quarter of the Southeast quarter;

Thence with the north line of the Northwest quarter of the Southeast quarter, North 86 degrees 54 minutes 26 seconds West a distance of 148.47 feet to a Point in the centerline of Township Road 164 (Happy Hollow Road), passing a 5/8" iron pin with 1-1/4" plastic ID cap stamped MPB-6803 found at a distance of 129.09 feet;

Thence leaving the north line of the Northwest quarter of the Southeast quarter and with the centerline of Township Road 164 (Happy Hollow Road), South 08 degrees 24 minutes 45 seconds West a distance of 54.33 feet to a Point;

Thence leaving the centerline of Township Road 164 (Happy Hollow Road), North 72 degrees 32 minutes 56 seconds West a distance of 119.51 feet, passing a 5/8" iron pin with 1-1/4" plastic ID cap stamped MPB-6803 found at a distance of 30.00 feet, to a 5/8" iron pin with 1-1/4" plastic ID cap stamped MPB-6803 found;

Thence North 80 degrees 03 minutes 03 seconds West a distance of 305.88 feet to a 5/8" iron pin set;

Thence South 07 degrees 38 minutes 48 seconds West a distance of 72.35 feet to a 5/8" iron pin with 1-1/4" plastic ID cap stamped MPB-6803 found;

Thence South 84 degrees 00 minutes 09 seconds West a distance of 221.51 feet to a 5/8" iron pin found;

Thence North 10 degrees 34 minutes 12 seconds West a distance of 210.78 feet to a 5/8" iron pin set, and being the point of **Beginning** of the tract of land to be described;

Thence North 62 degrees 00 minutes 38 seconds West a distance of 134.90 feet to a 5/8" iron pin set;

Thence North 18 degrees 30 minutes 39 seconds West a distance of 41.17 feet to a 5/8" iron pin set;

Thence North 26 degrees 19 minutes 34 seconds East a distance of 20.23 feet to a 5/8" iron pin set;

Thence South 78 degrees 40 minutes 05 seconds East a distance of 106.74 feet to a 5/8" iron pin set;

Thence South 10 degrees 34 minutes 12 seconds East a distance of 101.22 feet to the point of beginning and containing 0.197 acres, more or less, subject to any public or private easements of record.

The above 0.197 acre survey was based upon information obtained from tax maps, deed descriptions, previous surveys, existing monumentation, and an existing public road. The reference bearing for this survey is the north line of the Southeast quarter as North 86 degrees 54 minutes 26 seconds West. Bearings are based upon an assumed meridian and are to denote angles only.

All iron pins set by this survey are 5/8" by 30" and are capped by a 1-1/4" plastic identification cap stamped "SVE-8127".

The above described property was surveyed by S. Vince Evans, Ohio Registered Surveyor No. 8127, on June 22, 2015.

S. Vince Evans, P. S. 8127

Survey by: S. Vince Evans Surveying

S. Vince Evans, P. S. 8127 64103 Woodgeard Road Creola, Ohio 43138 Phone (740) 380-3884

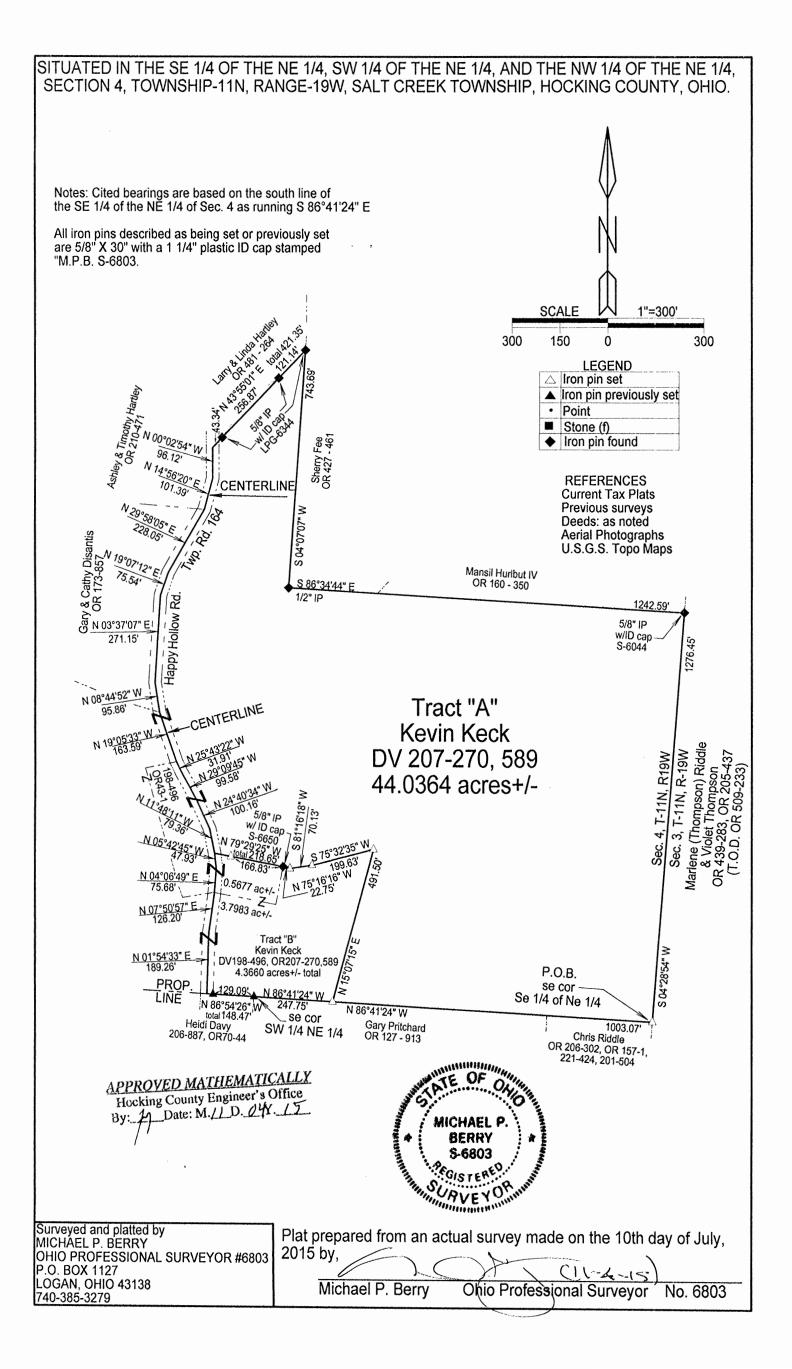
FAX (740) 596-5831

APPROVED MATHEMATICALLY

Hocking County Engineer's Office

By: WB Date: M.08 D.07 Y.2015

CW



### DESCRIPTION OF SURVEY FOR MR. KEVIN KECK

#### TRACT "A":

Being a part of tracts of land described in Vol. 207, Pgs. 270, 589, Hocking County Deed Records, consisting of part of SE ¼ of the NE ¼, the SW ¼ of the NE ¼ and the NW ¼ of the NE ¼ of Sec. 4 Salt Creek Township, T-11N, R-19W, Hocking County, Ohio, and being more particularly described as follows:

Beginning at an iron pin set on the SE corner of said SE ¼ of the NE ¼;

Thence, with the south line of said quarter-quarter section N 86 degrees 41' 24" W a distance of 1003.07 ft. to an iron pin set;

Thence with new lines the following four (4) courses:

- 1) N 15 degrees 07' 15" E a distance of 491.50 ft. to an iron pin set;
- 2) S 75 degrees 32' 35" W a distance of 199.63 ft. to an iron pin set;
- 3) S 81 degrees 16' 18" W a distance of 70.13 ft. to an iron pin set;
- 4) N 75 degrees 16' 16" W a distance of 22.75 ft. to a Shaw pin found on the eastern-most corner of the 1.833 Ac. tract described in Deed Vol. 198, Pg. 496, and O.R. Vol. 43, Pg. 1:

Thence, with the north line of said 1.833 Ac. tract, N 79 degrees 29' 25" W, passing an iron pin set at 166.83 ft., going a total distance of 218.65 ft. to a point in the center of Township Rd. No. 164 (Happy Hollow Rd.);

Thence with centerline of said Township Rd. 164 the following eleven (11) courses:

- 1) N 11 degrees 48' 11" W a distance of 79.36 ft. to a point;
- 2) N 24 degrees 40' 34" W a distance of 100.16 ft. to a point;
- 3) N 29 degrees 09' 45" W a distance of 99.58 ft. to a point;
- 4) N 25 degrees 43' 22" W a distance of 31.91 ft. to a point;
- 5) N 19 degrees 05' 33" W a distance of 163.59 ft. to a point;
- 6) N 8 degrees 44' 52" W a distance of 95.86 ft. to a point;
- 7) N 3 degrees 37' 07" E a distance of 271.15 ft. to a point;
- 8) N 19 degrees 07' 12" E a distance of 75.54 ft. to a point;
- 9) N 29 degrees 58' 05" E a distance of 228.05 ft. to a point;
- 10) N 14 degrees 56' 20" E a distance of 101.39 ft. to a point;
- 11) N 0 degrees 02' 54" W a distance of 96.12 ft. to a point;

Thence, leaving Township Rd. 164 and with the southeasterly line of the 0.957 Ac. tract described in O.R. Vol. 481, Pg. 264, N 43 degrees 55' 01" E, passing Gerstner pins found at 43.34 ft. and 300.21 ft., going a total distance of 421.35 ft. to a Gerstner pin found on the east line of the NW ¼ of the NE ¼;

Thence, with said east line, S 4 degrees 07' 07" W a distance of 743.69 ft. to a ½" iron pin found on the NW corner of said SE ¼ of the NE ¼;

Thence with the north and east lines of said quarter-quarter section the following two (2) courses:

- 1) S 86 degrees 34' 44" E a distance of 1242.59 ft. to a Seymour pin found;
- 2) S 4 degrees 28' 54" W a distance of 1276.45 ft. to the place of beginning, containing 44.0364 acres, more or less, and being subject to the right-of-way of Township Rd. 164 and all valid easements.

Cited bearings are based on the south line of the SE ¼ of the NE ¼ of Sec. 4 as running S 86 degrees 41' 24" E.

All iron pins described as being set or previously set are 5/8" X 30" with a 1 1/4" plastic I.D. cap stamped "M.P.B. S-6803".

The Shaw pin described as being found is 5/8" with a 1 1/4" plastic I.D. cap stamped "S-6650".

All Seymour pins described as being found are 5/8" with a 1 1/4" plastic I.D. cap stamped "S-6044".

All Gerstner pins described as being found are 5/8" with a 1 1/4" plastic I.D. cap stamped "L.P.G.-6344".

The above description is the result of an actual survey made by Michael P. Berry, Ohio Registered Surveyor No. 6803, on July 10, 2015.

\*\*\*\*\*\*\*\*\*\*\*\*

BERRY

APPROVED MATHEMATICALLY
Hocking County Engineer's Office
By: 1 Date: M. // D. 24. / \S

Michael P. Berry #6803

#### DESCRIPTION OF SURVEY FOR MR. KEVIN KECK

### TRACT "B":

Being a part of the 1.833 Ac. tract described in Deed Vol. 198, Pg. 496 and O.R. Vol. 43, Pg. 001, and part of tracts of land described in Deed Vol. 207, Pgs. 270, 589, situated in the SE ¼ of the NE ¼ and the SW ¼ of the NE ¼ of Sec. 4, Salt Creek Township, T-11N, R-19W, Hocking County, Ohio, and being more particularly described as follows:

Beginning at an iron pin previously set on the SE corner of said SW 1/4 of the NE 1/4;

Thence, with the south line of said quarter-quarter section, N 86 degrees 54' 26" W, passing an iron pin previously set at 129.09 ft. going a total distance of 148.47 ft. to a point in the center of Township Rd. 164 (Happy Hollow Rd.);

Thence with the centerline of said Township Rd. the following four (4) courses:

- 1) N 1 degrees 54' 33" E a distance of 189.26 ft. to a point;
- 2) N 7 degrees 50' 57" E a distance of 126.20 ft. to a point on the south line of the previously cited 1.833 Ac. tract;
- 3) N 4 degrees 06' 49" E a distance of 75.68 ft. to a point;
- 4) N 5 degrees 42' 45" W a distance of 47.93 ft. to a point;

Thence, leaving said Township Rd. and with part of the northeasterly boundary of said 1.833 Ac. tract, S 79 degrees 29' 25" E, passing an iron pin set at 51.82 ft., going a total distance of 218.65 ft. to a Shaw pin found;

Thence with new lines the following four (4) courses:

- 1) S 75 degrees 16' 16" E a distance of 22.75 ft. to an iron pin set:
- 2) N 81 degrees 16' 18" E a distance of 70.13 ft. to an iron pin set;
- 3) N 75 degrees 32' 35" E a distance of 199.63 ft. to an iron pin set;
- 4) S 15 degrees 07' 15" W a distance of 491.50 ft. to an iron pin set on the south line of the SE ¼ of the NE ¼;

Thence, with said south line, N 86 degrees 41' 24" W a distance of 247.75 ft. to the place of beginning, containing 0.5677 acre out of the previously cited 1.833 Ac. tract and 3.7983 acres out of Deed Vol. 207, Pgs. 270, 589, making a total of 4.3660 acres, more or less, and being subject to the right-of-way of Township Rd. 164 and all valid easements.

Cited bearings are based on the south line of the SE  $\frac{1}{4}$  of the NE  $\frac{1}{4}$  of Sec. 4 as running S 86 degrees 41' 24" E.

All iron pins described as being set or previously set are 5/8" X 30" with a 1 1/4" plastic I.D. cap stamped "M.P.B. S-6803".

The Shaw pin described as being found is 5/8" with a 1 1/4" plastic I.D. cap stamped "S-6650".

The above description is the result of an actual survey made by Michael P. Berry, Ohio Registered Surveyor No. 6803, on July 10, 2015.

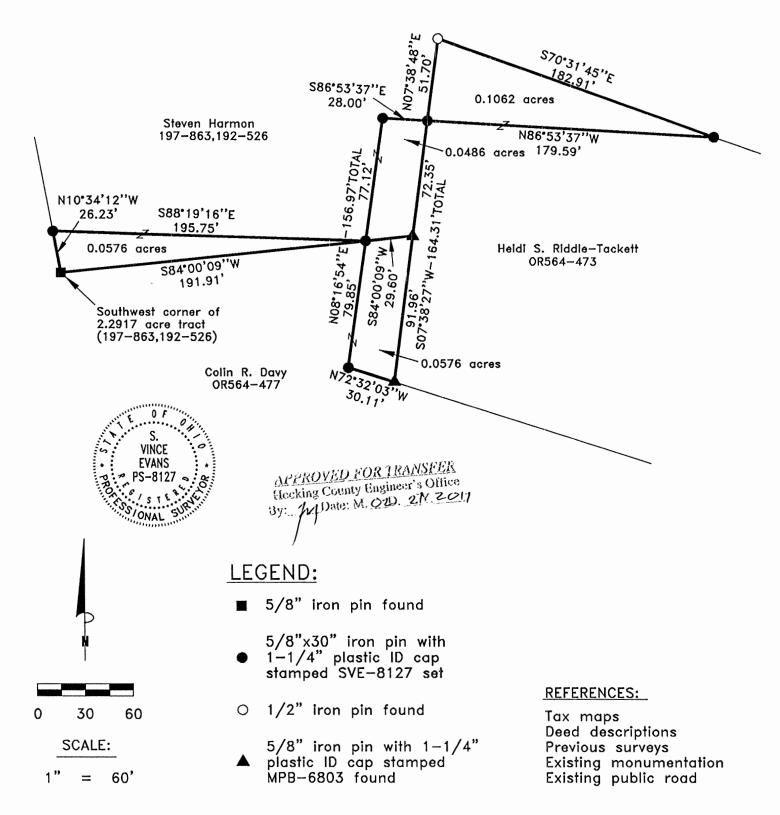
APPROVED MATHEMATICALLY
Hocking County Engineer's Office
By: 19 Date: M. // D. Off. 12

Michael P. Berry

11-4-15

#6803

Situated in Salt Creek Township, Hocking County, Ohio; being part of the Southwest quarter of the Northeast quarter and part of the Northwest quarter of the Southeast quarter of Section 4, Township 11, Range 19.



### REFERENCE BEARING:

The south line of said 2.2917 acre tract as South 84 degrees 00 minutes 09 seconds West. Bearings are based upon an assumed meridian and are to denote angles only.

### **CERTIFICATION:**

I hereby certify that an actual survey was made under my supervision of the premises shown hereon on the 13th day of February, 2017 and that the plat is a correct representation of the premises as described by said survey.

S. LS Crus

Registered Surveyor No. 8127

Survey by: S. Vince Evans S

S. Vince Evans Surveying — S. Vince Evans P.S. 8127 64103 Woodgeard Road, Creola, Ohio 45622 Phone (740) 380—3884 FAX (740) 596—5831

### SURVEY DESCRIPTION OF A 0.0576 ACRE TRACT

Situated in Salt Creek Township, Hocking County, Ohio; being part of the Northwest quarter of the Southeast quarter of Section 4, Township 11, Range 19; and being more particularly described as follows:

Being part of a 15.4529 acre tract as described in Volume OR564, Page 477, to Colin R. Davy;

Commencing at a 5/8" iron pin found at the Southwest corner of a 2.2917 acre tract (197-863,192-526);

Thence with the south line of said 2.2917 acre tract, North 84 degrees 00 minutes 09 seconds East a distance of 191.91 feet to a 5/8" iron pin set, and being the point of **Beginning** of the tract of land to be described;

Thence North 84 degrees 00 minutes 09 seconds East a distance of 29.60 feet to a 5/8" iron pin with 1-1/4" plastic ID cap stamped MPB-6803 found at the Southeast corner of said 2.2917 acre tract;

Thence South 07 degrees 38 minutes 27 seconds West a distance of 91.96 feet to a 5/8" iron pin with 1-1/4" plastic ID cap stamped MPB-6803 found;

Thence North 72 degrees 32 minutes 03 seconds West a distance of 30.11 feet to a 5/8" iron pin set;

Thence North 08 degrees 16 minutes 54 seconds East a distance of 79.85 feet to the point of beginning and containing 0.0576 acres, more or less, subject to any public or private easements of record.

The above 0.0576 acre survey was based upon information obtained from tax maps, deed descriptions, previous surveys, existing monumentation, and an existing public road. The reference bearing for this survey is the south line of said 2.2917 acre tract as South 84 degrees 00 minutes 09 seconds West. Bearings are based upon an assumed meridian and are to denote angles only.

All iron pins set by this survey are 5/8" by 30" and are capped by a 1-1/4" plastic identification cap stamped "SVE-8127".

The above described property was surveyed by S. Vince Evans, Ohio Registered Surveyor No. 8127, on February 13, 2017.

S. Vince Evans, P. S. 8127

Survey by: S. Vince Evans Surveying S. Vince Evans, P. S. 8127 64103 Woodgeard Road

Creola, Ohio 43138 Phone (740) 380-3884

FAX (740) 596-5831

APPROVED EOR TRAINSEEM
Hocking County Engineer's Office
By: J. Date: MOZD. 27X. 2017

#### SURVEY DESCRIPTION OF A 0.0576 ACRE TRACT

Situated in Salt Creek Township, Hocking County, Ohio; being part of the Northwest quarter of the Southeast quarter of Section 4, Township 11, Range 19; and being more particularly described as follows:

Being part of a 2.2917 acre tract as described in Volume 197, Page 863, and Volume 192, Page 526, to Steven Harmon;

Beginning at a 5/8" iron pin found at the Southwest corner of a 2.2917 acre tract (197-863,192-526);

Thence with the west line of said 2.2917 acre tract, North 10 degrees 34 minutes 12 seconds West a distance of 26.23 feet to a 5/8" iron pin set;

Thence South 88 degrees 19 minutes 16 seconds East a distance of 195.75 feet to a 5/8" iron pin set on the south line of said 2.2917 acre tract;

Thence with the south line of said 2.2917 acre tract, South 84 degrees 00 minutes 09 seconds West a distance of 191.91 feet to the point of beginning and containing 0.0576 acres, more or less, subject to any public or private easements of record.

The above 0.0576 acre survey was based upon information obtained from tax maps, deed descriptions, previous surveys, existing monumentation, and an existing public road. The reference bearing for this survey is the south line of said 2.2917 acre tract as South 84 degrees 00 minutes 09 seconds West. Bearings are based upon an assumed meridian and are to denote angles only.

All iron pins set by this survey are 5/8" by 30" and are capped by a 1-1/4" plastic identification cap stamped "SVE-8127".

The above described property was surveyed by S. Vince Evans, Ohio Registered Surveyor No. 8127, on February 13, 2017.

5. Vince Evans, P. S. 8127

Survey by: S. Vince Evans Surveying S. Vince Evans, P. S. 8127 64103 Woodgeard Road Creola, Ohio 43138

Phone (740) 380-3884

FAX (740) 596-5831

EPROVED FOR TRANSFER Hocking County Engineer's Office By: Ju. Date: M. 2D. 271, 2017

### SURVEY DESCRIPTION OF A 0.1062 ACRE TRACT

Situated in Salt Creek Township, Hocking County, Ohio; being part of the Southwest quarter of the Northeast quarter of Section 4, Township 11, Range 19; and being more particularly described as follows:

Being part of a 2.0000 acre tract as described in Volume OR564, Page 473, to Heidi S. Riddle-Tackett;

Commencing at a 5/8" iron pin found at the Southwest corner of a 2.2917 acre tract (197-863,192-526);

Thence with the south line of said 2.2917 acre tract, North 84 degrees 00 minutes 09 seconds East a distance of 191.91 feet to a 5/8" iron pin set;

Thence leaving the south line of said 2.2917 acre tract, North 08 degrees 16 minutes 54 seconds East a distance of 77.12 feet to a 5/8" iron pin set;

Thence South 86 degrees 53 minutes 37 seconds East a distance of 28.00 feet to a 5/8" iron pin set, and being the point of **Beginning** of the tract of land to be described;

Thence North 07 degrees 38 minutes 48 seconds East a distance of 51.70 feet to a 1/2" iron pin found;

Thence South 70 degrees 31 minutes 45 seconds East a distance of 182.91 feet to a 5/8" iron pin set;

Thence North 86 degrees 53 minutes 37 seconds West a distance of 179.59 feet, to the point of beginning and containing 0.1062 acres, more or less, subject to any public or private easements of record.

The above 0.1062 acre survey was based upon information obtained from tax maps, deed descriptions, previous surveys, existing monumentation, and an existing public road. The reference bearing for this survey is the south line of said 2.2917 acre tract as South 84 degrees 00 minutes 09 seconds West. Bearings are based upon an assumed meridian and are to denote angles only.

All iron pins set by this survey are 5/8" by 30" and are capped by a 1-1/4" plastic identification cap stamped "SVE-8127".

The above described property was surveyed by S. Vince Evans, Ohio Registered Surveyor No. 8127, on February 13, 2017.

9. W Coms S. Vince Evans, P. S. 8127

Survey by: S. Vince Evans Surveying S. Vince Evans, P. S. 8127 64103 Woodgeard Road Creola, Ohio 43138 Phone (740) 380-3884 FAX (740) 596-5831

APPROVED FOR TRANSFER
Hocking County Engineer's Office
By: 4 Date: MOZOZI Y.ZOI7

### SURVEY DESCRIPTION OF A 0.0486 ACRE TRACT

Situated in Salt Creek Township, Hocking County, Ohio; being part of the Southwest quarter of the Northeast quarter and part of the Northwest quarter of the Southeast quarter of Section 4, Township 11, Range 19; and being more particularly described as follows:

Being part of a 2.2917 acre tract as described in Volume 197, Page 863, and Volume 192, Page 526, to Steven Harmon;

Commencing at a 5/8" iron pin found at the Southwest corner of a 2.2917 acre tract (197-863,192-526);

Thence with the south line of said 2.2917 acre tract, North 84 degrees 00 minutes 09 seconds East a distance of 191.91 feet to a 5/8" iron pin set, and being the point of **Beginning** of the tract of land to be described;

Thence North 08 degrees 16 minutes 54 seconds East a distance of 77.12 feet to a 5/8" iron pin set;

Thence South 86 degrees 53 minutes 37 seconds East a distance of 28.00 feet to a 5/8" iron pin set on the east line of said 2.2917 acre tract;

Thence South 07 degrees 38 minutes 27 seconds West a distance of 72.35 feet to a 5/8" iron pin with 1-1/4" plastic ID cap stamped MPB-6803 found at the Southeast corner of said 2.2917 acre tract;

Thence with the south line of said 2.2917 acre tract, South 84 degrees 00 minutes 09 seconds West a distance of 29.60 feet to the point of beginning and containing 0.0486 acres, more or less, subject to any public or private easements of record.

The above 0.0486 acre survey was based upon information obtained from tax maps, deed descriptions, previous surveys, existing monumentation, and an existing public road. The reference bearing for this survey is the south line of said 2.2917 acre tract as South 84 degrees 00 minutes 09 seconds West. Bearings are based upon an assumed meridian and are to denote angles only.

All iron pins set by this survey are 5/8" by 30" and are capped by a 1-1/4" plastic identification cap stamped "SVE-8127".

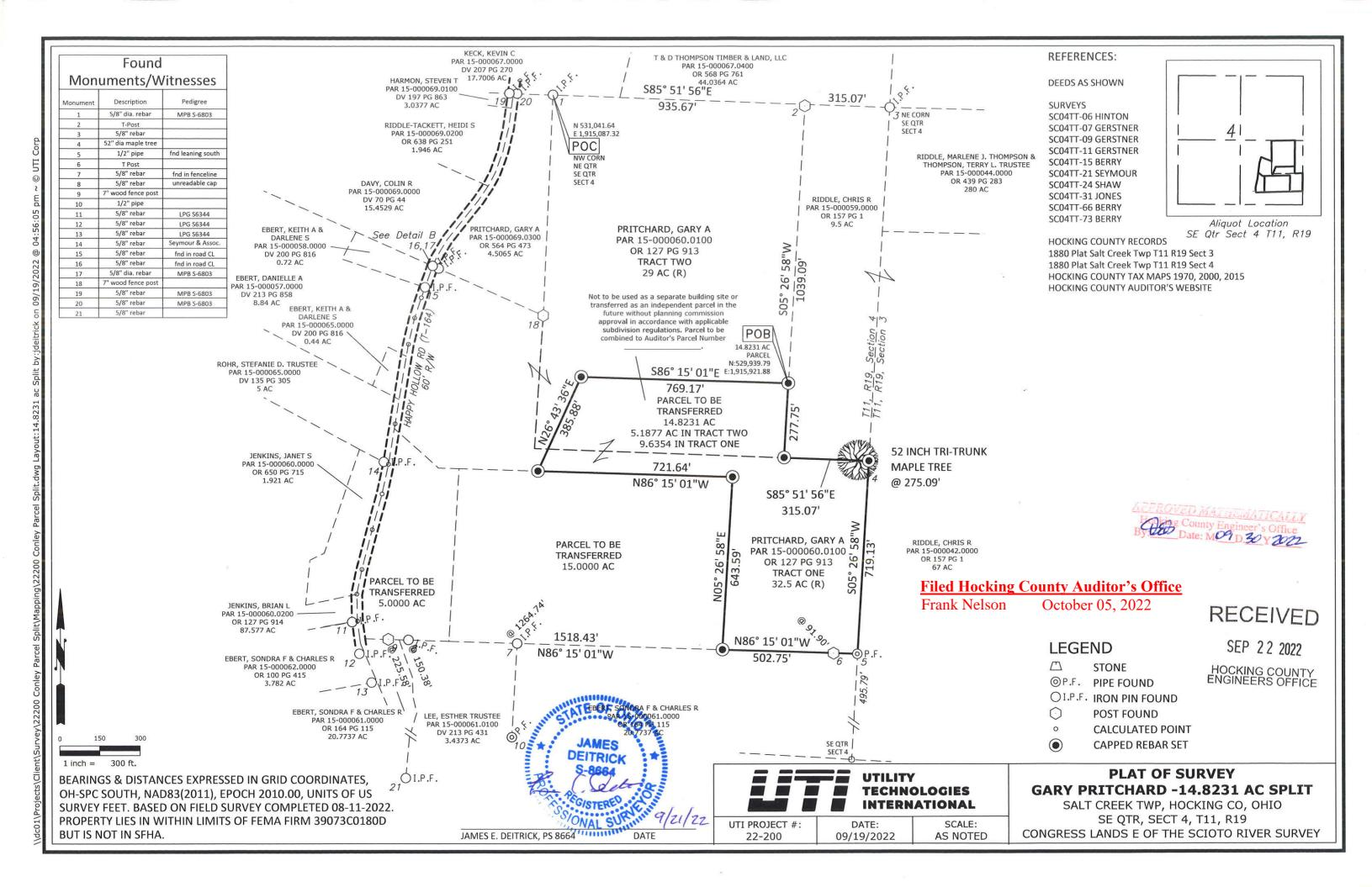
The above described property was surveyed by S. Vince Evans, Ohio Registered Surveyor No. 8127, on February 13, 2017.

S. Vince Evans, P. S. 8127

Survey by: S. Vince Evans Surveying S. Vince Evans, P. S. 8127 64103 Woodgeard Road Creola, Ohio 43138 Phone (740) 380-3884

FAX (740) 596-5831

fy 02 27 2017



# PARCEL SPLIT PART OF PARCEL 15.000060.0100 14.8231 ACRES

Situate in the State of Ohio, County of Hocking, and Township of Salt Creek, T11, R19, Section 4 of the Congress Lands East of the Scioto River Survey, bounded and described as follows:

Being a parcel of land now or formerly conveyed to Gary A Pritchard, by a deed recorded in Official Record 127, Page 913 of the records of the Hocking County Recorder's Office, more fully described as follows:

Commencing at a 5/8 inch diameter rebar (1) capped "MPB S-6803" found on the Northwest Corner of the Northeast Quarter of the Southeast Quarter of Section 4 (Grid Coordinates N 531,041.64 E 1,915,087.32), the Northwest corner of the parent tract, also being the northeast corner of a parcel of land now or formerly conveyed to Gary A Pritchard, by a deed recorded in Official Record 564, Page 473 of the records of the Hocking County Recorder's Office, said corner being found on the south line of a parcel of land now or formerly conveyed to Kevin C Keck, by a deed recorded in Deed Volume 207, Page 270 of the records of the Hocking County Recorder's Office;

Thence along the north line of the parent tract South 85°51′56″ East a distance of 935.67 feet to a T Post (2) found, witnessed by a 5/8 rebar (3) found on the Northeast Corner of the Southeast Quarter of Section 4 bearing South 85°51′56″ East a distance of 315.07 feet;

Thence following the easterly line of the parent tract and the westerly line of a parcel of land now or formerly conveyed to Chris R Riddle, by a deed recorded in Official Record 157, Page 1 of the records of the Hocking County Recorder's Office South 05°26′58″ West, a distance of 1039.09 feet to a capped rebar set, the POINT OF BEGINNING of the parcel herein described;

Thence continuing along the easterly line of the parent tract and the westerly line of said Riddle South 05°26′58″ West, a distance of 277.75 feet to a capped rebar set on a easterly corner of the subject parcel and westerly corner of said Riddle;

Thence along the northerly line of the parent tract and the southerly line of said Riddle South 85°51′56″ East a distance of 315.07 feet to a capped rebar set on the east line of Section 4, passing a 52 inch tritrunk maple tree (4) at 275.09 feet;

Thence coincident with the east line of Section 4 and the easterly line of the parent tract, and westerly line of said Riddle South 05°26′58" West, a distance of 719.13 feet to a 1/2 inch pipe (5) found at the southeast corner of the parent tract, also being the northeast corner of a parcel of land now or formerly conveyed to Sondra F & Charles R Ebert, by a deed recorded in Official Record 164, Page 115 of the records of the Hocking County Recorder's Office;

Thence along the south line of the parent tract and the north line of said Ebert North 86°15′01″ West, a distance of 502.75 feet to a capped rebar set on the southeast corner of the parcel herein described, passing a T Post (6) found at 91.90 feet;

Thence through the parent tract the following 4 courses:

- 1. North 05°26′58" East, a distance of 643.59 feet to a capped rebar set;
- 2. North 86°15′01" West, a distance of 721.64 feet to a capped rebar set;
- 3. North 26°43'36" East, a distance of 385.88 feet to a capped rebar set;
- 4. South 86°15'01" East, a distance of 769.17 feet, return to the POINT OF BEGINNING of the parcel herein described.

The above described area includes <u>part of Hocking County Auditor's Parcel Number 15.000060.0100</u>, and contains 14.8231 acres (645,695 square feet) of land, 5.1877 acres located in OR 127 PG 913 Tract Two, and 9.6354 acres in OR 127 PG 913 Tract One.

Capped Rebar Set in the above description are 5/8 inch x 30 inch long rebar set with plastic caps marked "UTI BOUNDARY MONUMENT".

The basis of bearings in this description is based on the Ohio State Plane Coordinates, South Zone, NAD83(2011), epoch 2010.00, with distances expressed in US Survey Feet, Grid.

The description was prepared in September 2022 by James E. Deitrick, P.S. No. 8664, and is based on a field survey performed by James E. Deitrick, P.S. No. 8664 in August 2022.



James E. Deitrick, Professional Surveyor #8664

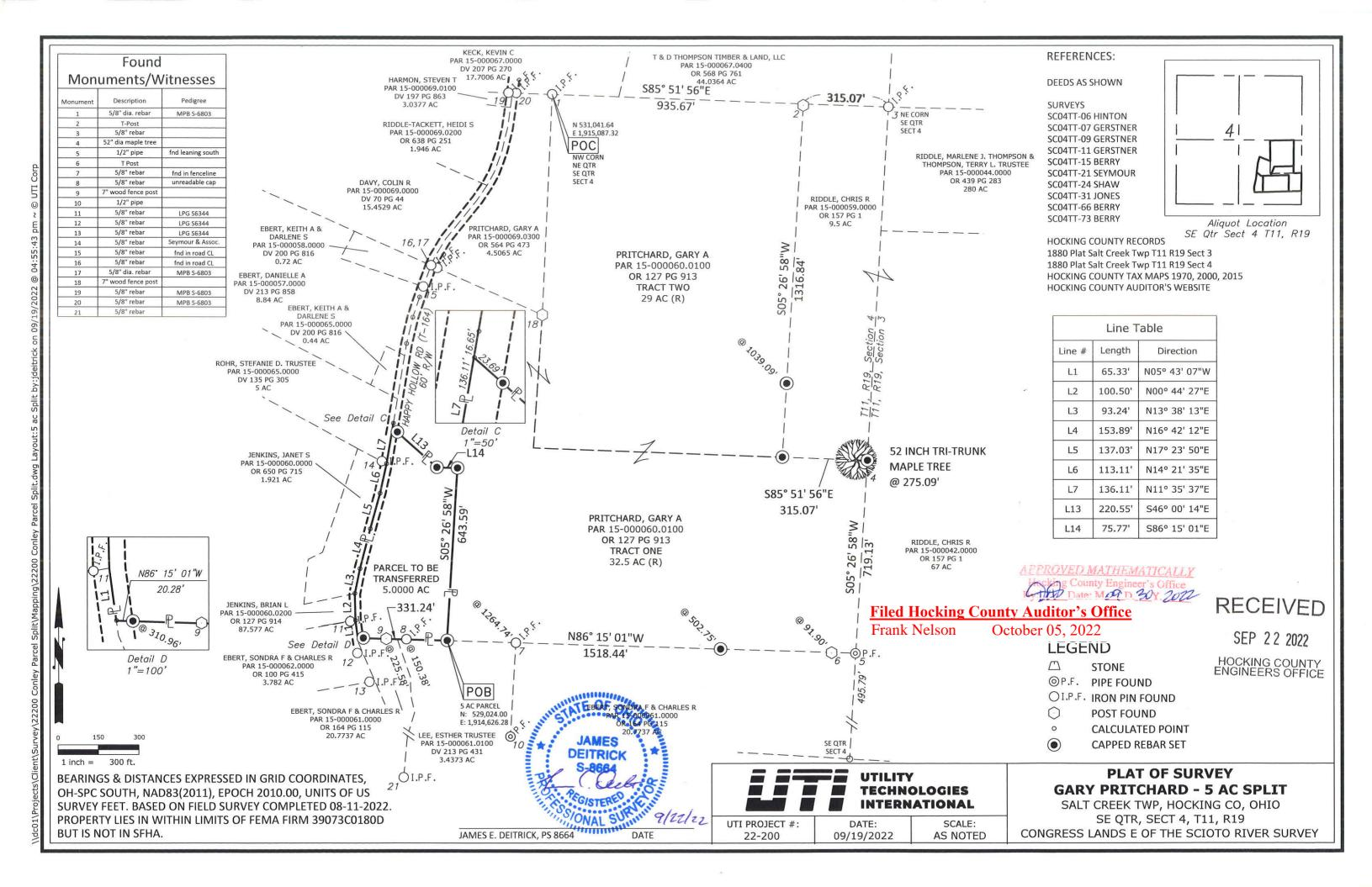
Filed Hocking County Auditor's Office
Frank Nelson October 05, 2022

APPROVED MATHEMATICALLY
Cooking County Engineer's Office
Date: M. 100 30 Y 2012

RECEIVED

SEP 22 2022

HOCKING COUNTY ENGINEERS OFFICE



## PARCEL SPLIT PART OF PARCEL 15.000060.0100 5.000 ACRES

Situate in the State of Ohio, County of Hocking, and Township of Salt Creek, T11, R19, Section 4 of the Congress Lands East of the Scioto River Survey, bounded and described as follows:

Being a parcel of land now or formerly conveyed to Gary A Pritchard, by a deed recorded in Official Record 127, Page 913 of the records of the Hocking County Recorder's Office, more fully described as follows:

Commencing at a 5/8 inch diameter rebar (1) found capped "MPB S-6803" on the Northwest Corner of the Northeast Quarter of the Southeast Quarter of Section 4 (Grid Coordinates N 531,041.64 E 1,915,087.32), the Northwest corner of the parent tract, also being the northeast corner of a parcel of land now or formerly conveyed to Gary A Pritchard, by a deed recorded in Official Record 564, Page 473 of the records of the Hocking County Recorder's Office, said corner being found on the south line of a parcel of land now or formerly conveyed to Kevin C Keck, by a deed recorded in Deed Volume 207, Page 270 of the records of the Hocking County Recorder's Office;

Thence along the north line of the parent tract South 85°51′56″ East a distance of 935.67 feet to a T Post (2) found, witnessed by a 5/8 inch rebar (3) found on the Northeast Corner of the Southeast Quarter of Section 4 bearing South 85°51′56″ East a distance of 315.07 feet;

Thence following the easterly line of the parent tract and the westerly line of a parcel of land now or formerly conveyed to Chris R Riddle, by a deed recorded in Official Record 157, Page 1 of the records of the Hocking County Recorder's Office South 05°26′58″ West, a distance of 1316.84 feet to a capped rebar set, passing a capped rebar set at 1039.09 feet;

Thence along a northerly line of the parent tract, and the southerly line said Riddle, South 85°51′56″ East a distance of 315.07 feet to a capped rebar set on the east line of Section 4, passing a 52 inch tritrunk maple tree (4) at 275.09 feet;

Thence coincident with the east line of Section 4 and the easterly line of the parent tract, and westerly line of said Riddle South 05°26′58" West, a distance of 719.13 feet to a 1/2 inch pipe (5) found at the southeast corner of the parent tract, also being the northeast corner of a parcel of land now or formerly conveyed to Sondra F & Charles R Ebert, by a deed recorded in Official Record 164, Page 115 of the records of the Hocking County Recorder's Office;

Thence along the south line of the parent tract North 86°15′01″ West, a distance of 1518.44 feet to a capped rebar set on the southeast corner of the parcel herein described, the POINT OF BEGINNING, passing a T Post (6) found at 91.90 feet, a capped rebar set at 502.75 feet, and a 5/8 inch rebar (7) found at 1264.74 feet, the northwest corner of said Ebert, also being the northeast corner of a parcel of land now or formerly conveyed to Esther Lee Estate, by a deed recorded in Deed Volume 213, Page 431 of the records of the Hocking County Recorder's Office;

Thence continuing along the south line of the parent tract North 86°15′01″ West, a distance of 331.24 feet to the centerline of Happy Hollow Road (Salt Creek Township 164, 60′ R/W), passing a 5/8 inch rebar (8) found at 150.38 feet, a 7 inch fence post (9) at 225.58 feet, and a capped rebar set at 310.96 feet;

Thence the following 7 courses along the centerline of Happy Hollow Road (Salt Creek Township 164, 60' R/W), and the westerly line of the parent tract:

- 1. (L1) North 05°43'07" West, a distance of 65.33 feet to a point;
- 2. (L2) North 00°44′27" East, a distance of 100.50 feet to a point;
- 3. (L3) North 13°38'13" East, a distance of 93.24 feet to a point;

- 4. (L4) North 16°42'12" East, a distance of 153.89 feet to a point;
- 5. (L5) North 17°23′50" East, a distance of 137.03 feet to a point;
- 6. (L6) North 14°21'35" East, a distance of 113.11 feet to a point;
- 7. (L7) North 11°35'37" East, a distance of 136.11 feet to a point;

Thence leaving the centerline of Happy Hollow Road (Salt Creek Township 164, 60' R/W), passing through lands of the parent tract, the following 3 courses:

- 1. (L13) South 46°00′14″ East, a distance of 220.55 feet to a capped rebar set, passing a capped rebar set at 23.69 feet;
- 2. (L14) South 86°15′01" East, a distance of 75.77 feet to a capped rebar set;
- 3. South 05°26′58" West, a distance of 643.59 feet, returning to the POINT OF BEGINNING of the parcel herein described.

The above described area includes <u>part of Hocking County Auditor's Parcel Number 15.000060.0100</u>, and contains 5.0000 acres (217,799) square feet) of land.

Capped Rebar Set in the above description are 5/8 inch x 30 inch long rebar set with plastic caps marked "UTI BOUNDARY MONUMENT".

The basis of bearings in this description is based on the Ohio State Plane Coordinates, South Zone, NAD83(2011), epoch 2010.00, with distances expressed in US Survey Feet, Grid.

The description was prepared in September 2022 by James E. Deitrick, P.S. No. 8664, and is based on a field survey performed by James E. Deitrick, P.S. No. 8664 in August 2022.

JAMES
DEITRICK
S-8664

GISTERES

GISTERES

9/21/22

James E. Deitrick, Professional Surveyor #8664

Filed Hocking County Auditor's Office

Frank Nelson

October 05, 2022

APPROVED MATHEMATICALLY

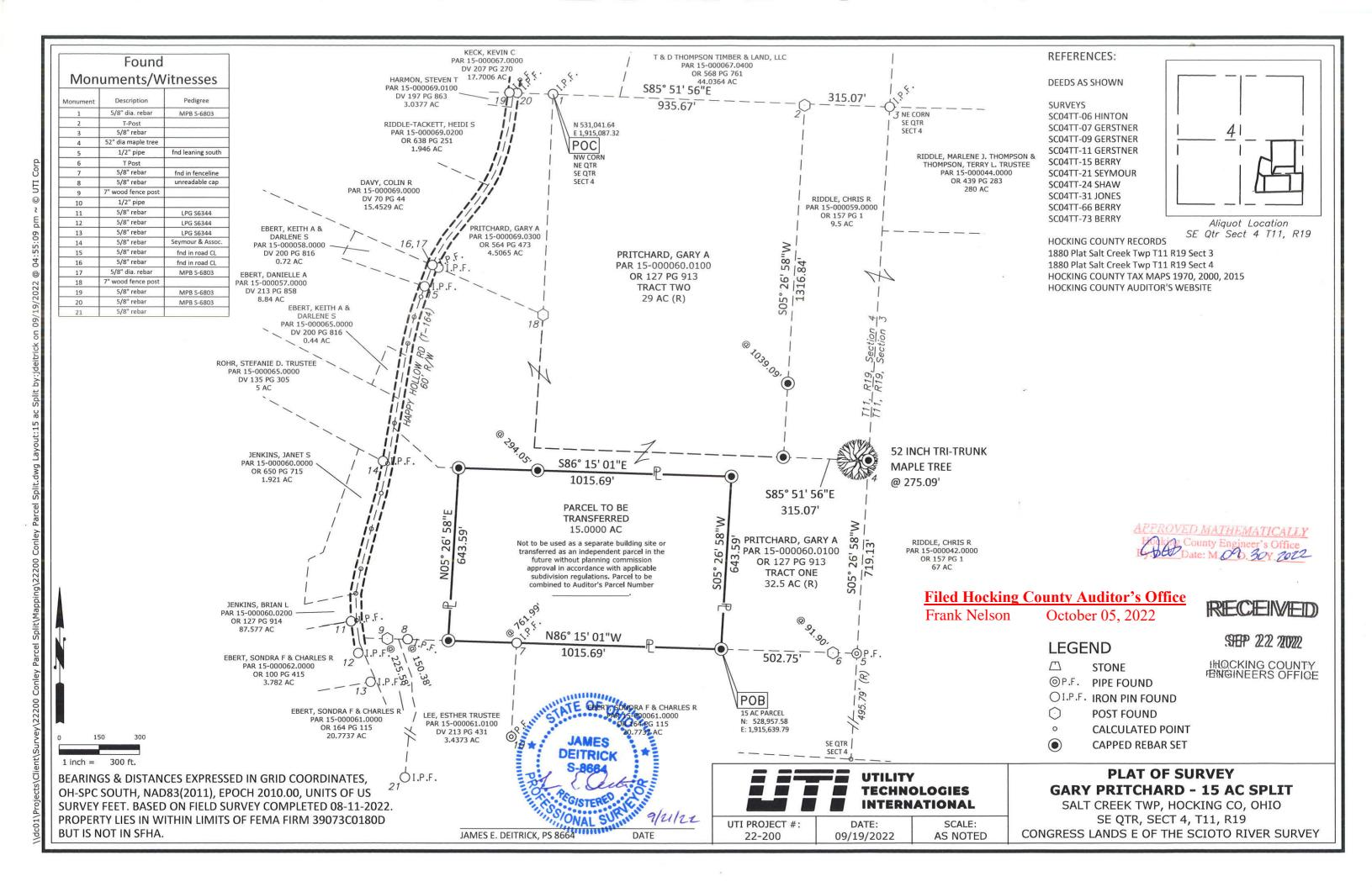
Volving County Engineer's Office

By: VCD Date: MO 9D.30Y.2022

RECEIVED

SEP 22 2022

HOCKING COUNTY ENGINEERS OFFICE



## PARCEL SPLIT PART OF PARCEL 15.000060.0100 15.000 ACRES

Situate in the State of Ohio, County of Hocking, and Township of Salt Creek, T11, R19, Section 4 of the Congress Lands East of the Scioto River Survey, bounded and described as follows:

Being a parcel of land now or formerly conveyed to Gary A Pritchard, by a deed recorded in Official Record 127, Page 913 of the records of the Hocking County Recorder's Office, more fully described as follows:

Commencing at a 5/8 inch diameter rebar (1) capped "MPB S-6803" found on the Northwest Corner of the Northeast Quarter of the Southeast Quarter of Section 4 (Grid Coordinates N 531,041.64 E 1,915,087.32), the northwest corner of the parent tract, also being the northeast corner of a parcel of land now or formerly conveyed to Gary A Pritchard, by a deed recorded in Official Record 564, Page 473 of the records of the Hocking County Recorder's Office, said corner being found on the south line of a parcel of land now or formerly conveyed to Kevin C Keck, by a deed recorded in Deed Volume 207, Page 270 of the records of the Hocking County Recorder's Office;

Thence along the north line of the parent tract South 85°51′56" East a distance of 935.67 feet to a T Post (2) found, witnessed by a 5/8 rebar (3) found on the Northeast Corner of the Southeast Quarter of Section 4 bearing South 85°51′56" East, a distance of 315.07 feet;

Thence following the easterly line of the parent tract and the westerly line of a parcel of land now or formerly conveyed to Chris R Riddle, by a deed recorded in Official Record 157, Page 1 of the records of the Hocking County Recorder's Office South 05°26′58" West, a distance of 1316.84 feet to a capped rebar set, passing a capped rebar set at 1039.09 feet;

Thence along the northerly line of the parent tract, and the southerly line said Riddle, South 85°51′56″ East a distance of 315.07 feet to a capped rebar set on the east line of Section 4, passing a 52 inch tritrunk maple tree (4) at 275.09 feet;

Thence coincident with the east line of Section 4 and the easterly line of the parent tract, and westerly line of said Riddle South 05°26′58″ West, a distance of 719.13 feet to a 1/2 inch pipe (5) found at the southeast corner of the parent tract, also being the northeast corner of a parcel of land now or formerly conveyed to Sondra F & Charles R Ebert, by a deed recorded in Official Record 164, Page 115 of the records of the Hocking County Recorder's Office;

Thence along the south line of the parent tract and the north line of said Ebert North 86°15′01″ West, a distance of 502.75 feet to a capped rebar set on the southeast corner of the parcel herein described, the POINT OF BEGINNING, passing a T Post (6) found at 91.90 feet;

Thence along the south line of the parent tract and the south line of the subject parcel North 86°15′01″ West, a distance of 1015.69 feet to the south west corner of the subject parcel, passing a 5/8 inch diameter rebar found at 761.99 feet on a northwesterly corner of said Ebert, and the northeast corner of a parcel of land now or formerly conveyed to Esther Lee Estate, by a deed recorded in Deed Volume 213, Page 431 of the records of the Hocking County Recorder's Office;

Thence the following 3 courses through the parent tract:


- 1. North 05°26′58" East, a distance of 643.59 feet to a capped rebar set;
- 2. South 86°15′01″ East, a distance of 1015.69 feet to a capped rebar set, passing a capped rebar set at 294.05 feet;
- 3. South 05°26′58" West, a distance of 643.59 feet, returning to the POINT OF BEGINNING of the parcel herein described.

The above described area includes <u>part of</u> Hocking County Auditor's Parcel Number 15.000060.0100, and contains 15.0000 acres (653,400 square feet) of land.

Capped Rebar Set in the above description are 5/8 inch x 30 inch long rebar set with plastic caps marked "UTI BOUNDARY MONUMENT".

The basis of bearings in this description is based on the Ohio State Plane Coordinates, South Zone, NAD83(2011), epoch 2010.00, with distances expressed in US Survey Feet, Grid.

The description was prepared in August 2022 by James E. Deitrick, P.S. No. 8664, and is based on a field survey performed by James E. Deitrick, P.S. No. 8664 in August 2022.



James E. Deitrick, Professional Surveyor #8664

Filed Hocking County Auditor's Office
Frank Nelson October 05, 2022

AFPROVED MATHEMATICALLY

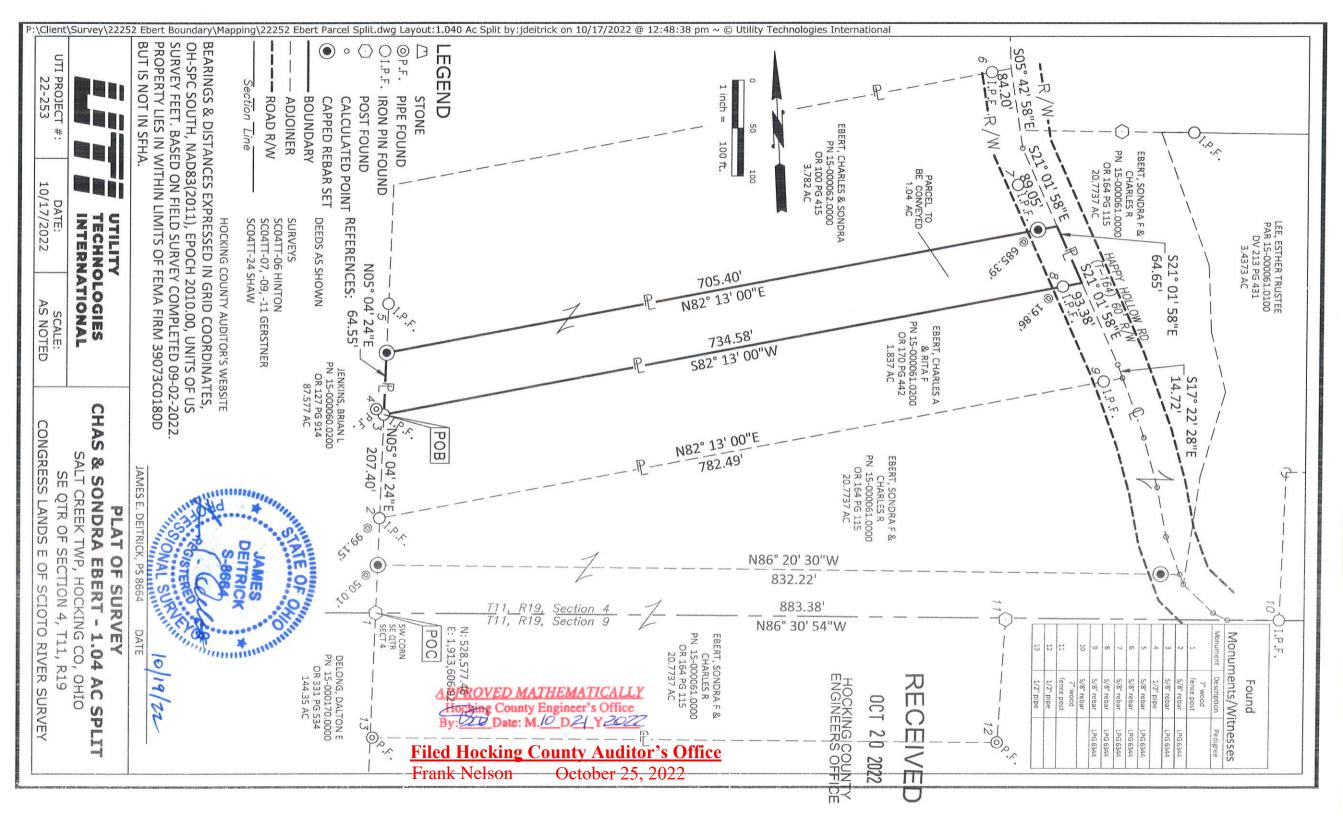
Volting County Engineer's Office

Sylved Date: MOQ D.30 Y.2022

RECEIVED

SEP 22 2022

HOCKING COUNTY ENGINEERS OFFICE



# PARCEL SPLIT PART OF PARCEL 15-000062.0000 1.040 ACRES

Situate in the State of Ohio, County of Hocking, and Township of Salt Creek, T11, R19, Section 4 of the Congress Lands East of the Scioto River Survey, bounded and described as follows:

Being a parcel of land now or formerly conveyed to Charles & Sondra Ebert, by a deed recorded in Official Record 100, Page 415 of the records of the Hocking County Recorder's Office, more fully described as follows:

Commencing at a wood fence post (1) found on the Southwest Corner of the Southeast Quarter of Section 4 (Grid Coordinates N 528,577.46, E 1,913,606.92), also being the southwest corner of a parcel of land now or formerly conveyed to Sondra F and Charles R Ebert , by a deed recorded in Official Record 164, Page 115 of the records of the Hocking County Recorder's Office, the southeast corner of a parcel of land now or formerly conveyed to Brian L Jenkins, by a deed recorded in Official Record 127, Page 914 of the records of the Hocking County Recorder's Office, and the northeast corner of a parcel of land now or formerly conveyed to Dalton E DeLong, by a deed recorded in Deed Volume 331, Page 534 of the records of the Hocking County Recorder's Office;

Thence along the east line of said Jenkins North 05°04′24″ East a distance of 207.40 feet to a 5/8 inch rebar (3) found capped "LPG 6344" on the Southwest Corner of the parent tract, the northwest corner of a parcel of land now or formerly conveyed to Charles A & Rita F Ebert, by a deed recorded in Official Record 170, Page 442 of the records of the Hocking County Recorder's Office, and the POINT OF BEGINNING of the parcel herein described, passing a capped rebar set at 50.01 feet, and a 5/8 rebar (2) found capped "LPG 6344" at 99.15 feet;

Thence coincident with the westerly line of the parent tract and the easterly line of said Jenkins North 05°04′24″ East a distance of 64.55 feet feet to a capped rebar set;

Thence passing through the parent tract North 82°13'00" East a distance of 705.40 feet to the centerline of Happy Hollow Road (Salt Creek Township 164, 60' R/W), passing a capped rebar set at 685.39 feet;

Thence along the centerline of said Happy Hollow Road South 21°01′58" East a distance of 64.65 feet to a point;

Thence passing through the parent tract South 82°13'00" West a distance of 734.58 feet, returning to the POINT OF BEGINNING of the parcel herein described, passing a 5/8 inch rebar (8) found capped "LPG 6344" at 19.86 feet.

The above described area includes <u>part of Hocking County Auditor's Parcel Number 15.000062.0000</u>, and contains 1.040 acres (45,308) square feet) of land.

Capped Rebar Set in the above description are 5/8 inch x 30 inch long rebar set with plastic caps marked "UTI BOUNDARY MONUMENT".

The basis of bearings in this description is based on the Ohio State Plane Coordinates, South Zone, NAD83(2011), epoch 2010.00, with distances expressed in US Survey Feet, Grid.

The description was prepared in October 2022 by James E. Deitrick, P.S. No. 8664, and is based on a field survey performed by James E. Deitrick, P.S. No. 8664 in September 2022.



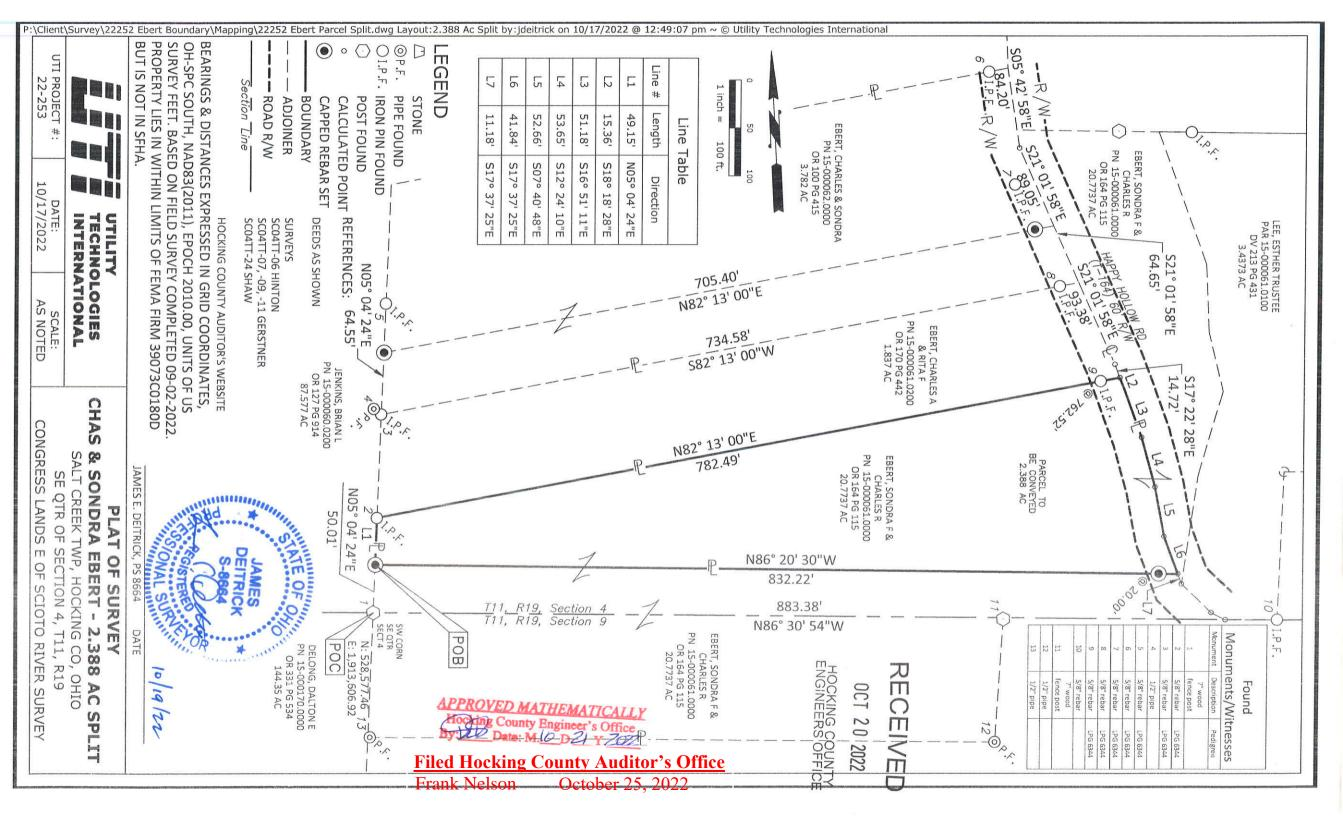
Filed Hocking County Auditor's Office
Frank Nelson October 25, 2022

Hocking County Engineer's Office
By: Date: M. 10 D 21 Y. 2022

RECEIVED

OCT 20 2022

HOCKING COUNTY ENGINEERS OFFICE



# PARCEL SPLIT PART OF PARCEL 15-000061.0000 2.388 ACRES

Situate in the State of Ohio, County of Hocking, and Township of Salt Creek, T11, R19, Section 4 of the Congress Lands East of the Scioto River Survey, bounded and described as follows:

Being a parcel of land now or formerly conveyed to Sondra F and Charles R Ebert, by a deed recorded in Official Record 164, Page 115 of the records of the Hocking County Recorder's Office, more fully described as follows:

Commencing at a wood fence post (1) found on the Southwest Corner of the Southeast Quarter of Section 4 (Grid Coordinates N 528,577.46, E 1,913,606.92), also being the southwest corner of the parent tract, the southeast corner of a parcel of land now or formerly conveyed to Brian L Jenkins, by a deed recorded in Official Record 127, Page 914 of the records of the Hocking County Recorder's Office, and the northeast corner of a parcel of land now or formerly conveyed to Dalton E DeLong, by a deed recorded in Deed Volume 331, Page 534 of the records of the Hocking County Recorder's Office;

Thence along the east line of said Jenkins North 05°04′24" East a distance of 50.01 feet to a capped rebar set on westerly line of the parent tract, and the POINT OF BEGINNING of the parcel herein described:

Thence coincident with the westerly line of the parent tract and the easterly line of said Jenkins North 05°04′24″ East a distance of 49.15 feet to a 5/8 rebar (2) found capped "LFP 6344";

Thence passing through the parent tract North 82°13′00″ East a distance of 782.49 feet to the centerline of Happy Hollow Road (Salt Creek Township 164, 60′ R/W), passing a 5/8 rebar (9) found capped "LFP 6344" at 762.52 feet;

Thence along the centerline of said Happy Hollow Road the following 5 courses:

- 1. South 18°18'28" East a distance of 15.36 feet to a point
- 2. South 16°51'11" East a distance of 51.18 feet to a point
- 3. South 12°24'10" East a distance of 53.65 feet to a point
- 4. South 07°40'48" East a distance of 52.66 feet to a point
- 5. South 17°37'25" East a distance of 41.84 feet to a point;

Thence passing through the parent tract North 86°20′30″ West a distance of 832.22 feet, returning to the POINT OF BEGINNING of the parcel herein described, passing a capped rebar set at 20.00 feet..

The above described area includes <u>part of Hocking County Auditor's Parcel Number 15.000061.0000</u>, and contains 2.388 acres (104,042) square feet) of land.

Capped Rebar Set in the above description are 5/8 inch x 30 inch long rebar set with plastic caps marked "UTI BOUNDARY MONUMENT".

The basis of bearings in this description is based on the Ohio State Plane Coordinates, South Zone, NAD83(2011), epoch 2010.00, with distances expressed in US Survey Feet, Grid.

The description was prepared in October 2022 by James E. Deitrick, P.S. No. 8664, and is based on a field survey performed by James E. Deitrick, P.S. No. 8664 in September 2022.



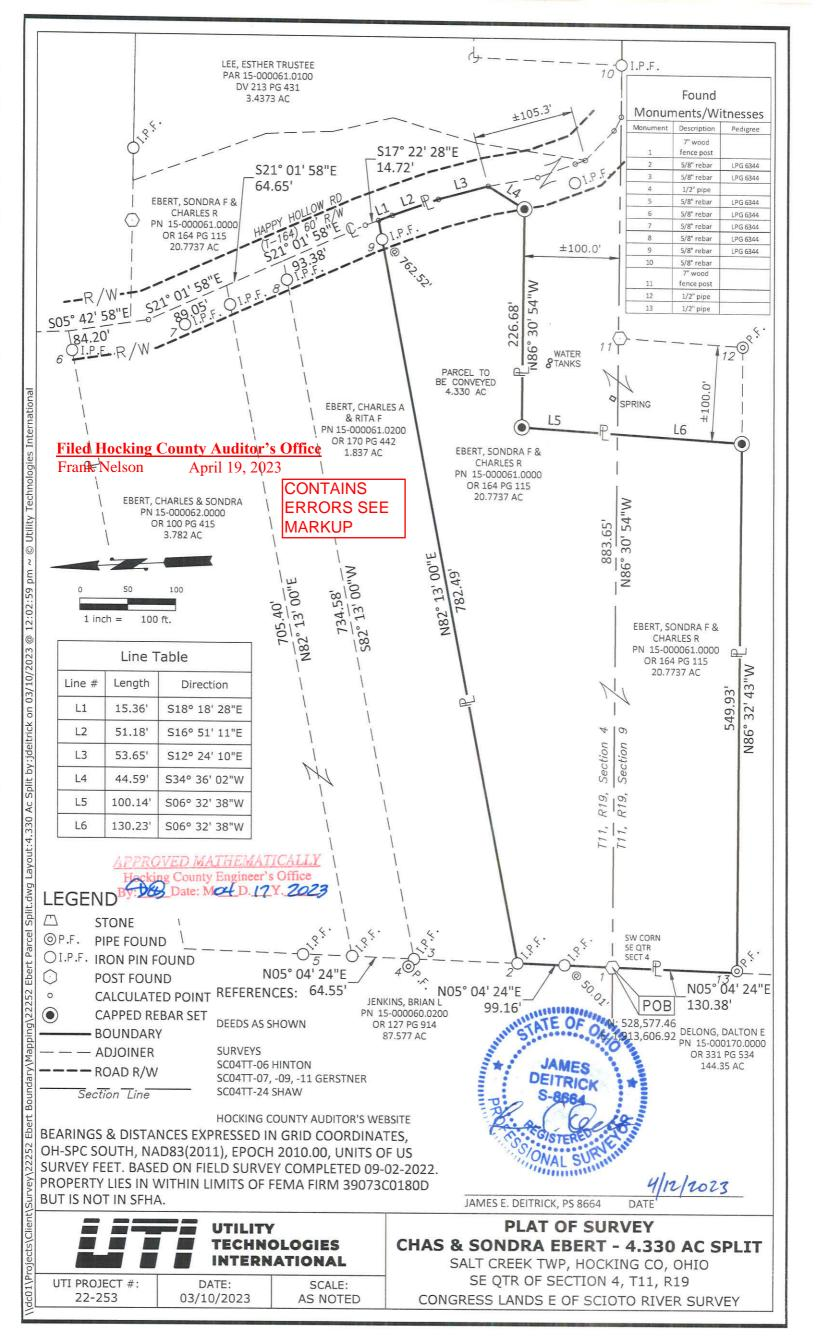
**Filed Hocking County Auditor's Office** 

Frank Nelson October 25, 2022

APPROVED MATHEMATICALLY king County Engineer's Office
Date: M. O. D. 24 Y. 2022

RECEIVED

OCT 20 2022



### **Filed Hocking County Auditor's Office**

Frank Nelson

April 19, 2023

**CONTAINS ERRORS SEE MARKUP** 

### **EXHIBIT A**

# PARCEL SPLIT PART OF PARCEL 15-000061.0000 4.330 ACRES

Situate in the State of Ohio, County of Hocking, and Township of Salt Creek, T11, R19, Section 4 of the Congress Lands East of the Scioto River Survey, bounded and described as follows:

Being a parcel of land now or formerly conveyed to Sondra F and Charles R Ebert, by a deed recorded in Official Record 164, Page 115 of the records of the Hocking County Recorder's Office, more fully described as follows:

Commencing at a wood fence post (1) found on the Southwest Corner of the Southeast Quarter of Section 4 (Grid Coordinates N 528,577.46, E 1,913,606.92), also being the southeast corner of a parcel of land now or formerly conveyed to Brian L Jenkins, by a deed recorded in Official Record 127, Page 914 of the records of the Hocking County Recorder's Office, and the northeast corner of a parcel of land now or formerly conveyed to Dalton E DeLong, by a deed recorded in Deed Volume 331, Page 534 of the records of the Hocking County Recorder's Office, and the POINT OF BEGINNING of the parcel herein described;

Thence coincident with the west line of the parent parcel and the east line of said Jenkins North  $05^{\circ}04'24''$  East a distance of 99.16 feet to a 5/8 rebar (2) found, passing a 5/8 rebar found at 50.01 feet;

Thence coincident with the north line of the parent tract and the south line of a parcel of land now or formerly conveyed to Charles A & Rita F Ebert, by a deed recorded in Official Record 170, Page 442 of the records of the Hocking County Recorder's Office North 82°13'00" East a distance of 782.49 feet to a point in the centerline of Happy Hollow Rd (Salt Creek Township Road 164), passing a 5/8 rebar (9) found at 762.52 feet;

Thence along the centerline of said Happy Hollow Road the following 3 courses:

- 1. (L1) South 18°18'28" East a distance of 15.36 feet to a point
- 2. (L2) South 16°51'11" East a distance of 51.18 feet to a point
- 3. (L3) South 12°24'10" East a distance of 53.65 feet to a point;

Thence passing through the subject parcel the following 4 courses:

- 1. (L4) South 34°36′02" West a distance of 44.59 feet to a capped rebar set, passing through the right of way of Happy Hollow Road (Salt Creek Township Road 164);
- 2. North 86°30'54" West a distance of 226.68 feet to a capped rebar set
- 3. (L5) South 06°32′38" West a distance of 100.14 feet to a point on the line between Sect 4 and Section 9
- 4. (L6) South 06°32′38" West a distance of 130.23 feet to a capped rebar set on the south line of the parent tract and the north line of said Karshner;

Thence coincident with the south line of the parent parcel and north line of said Karshner North 86°32′43″ West a distance of 549.93 feet to a 1/2 inch pipe (13) found on the west line of the parent parcel and the east line of a said Delong;

Thence coincident with the west line of the parent parcel and the east line of said Delong North 05°04′24″ East a distance of 130.38 feet, returning to the POINT OF BEGINNING of the parcel herein described.

The above described area includes <u>part of</u> Hocking County Auditor's Parcel Number 15.000061.0000, and contains 4.330 acres (188,612 square feet) of land.

Capped Rebar Set in the above description are 5/8 inch x 30 inch long rebar set with plastic caps marked "UTI BOUNDARY MONUMENT".

The basis of bearings in this description is based on the Ohio State Plane Coordinates, South Zone, NAD83(2011), epoch 2010.00, with distances expressed in US Survey Feet, Grid.

The description was prepared in March 2023 by James E. Deitrick, P.S. No. 8664, and is based on a field survey performed by James E. Deitrick, P.S. No. 8664 in September 2022.

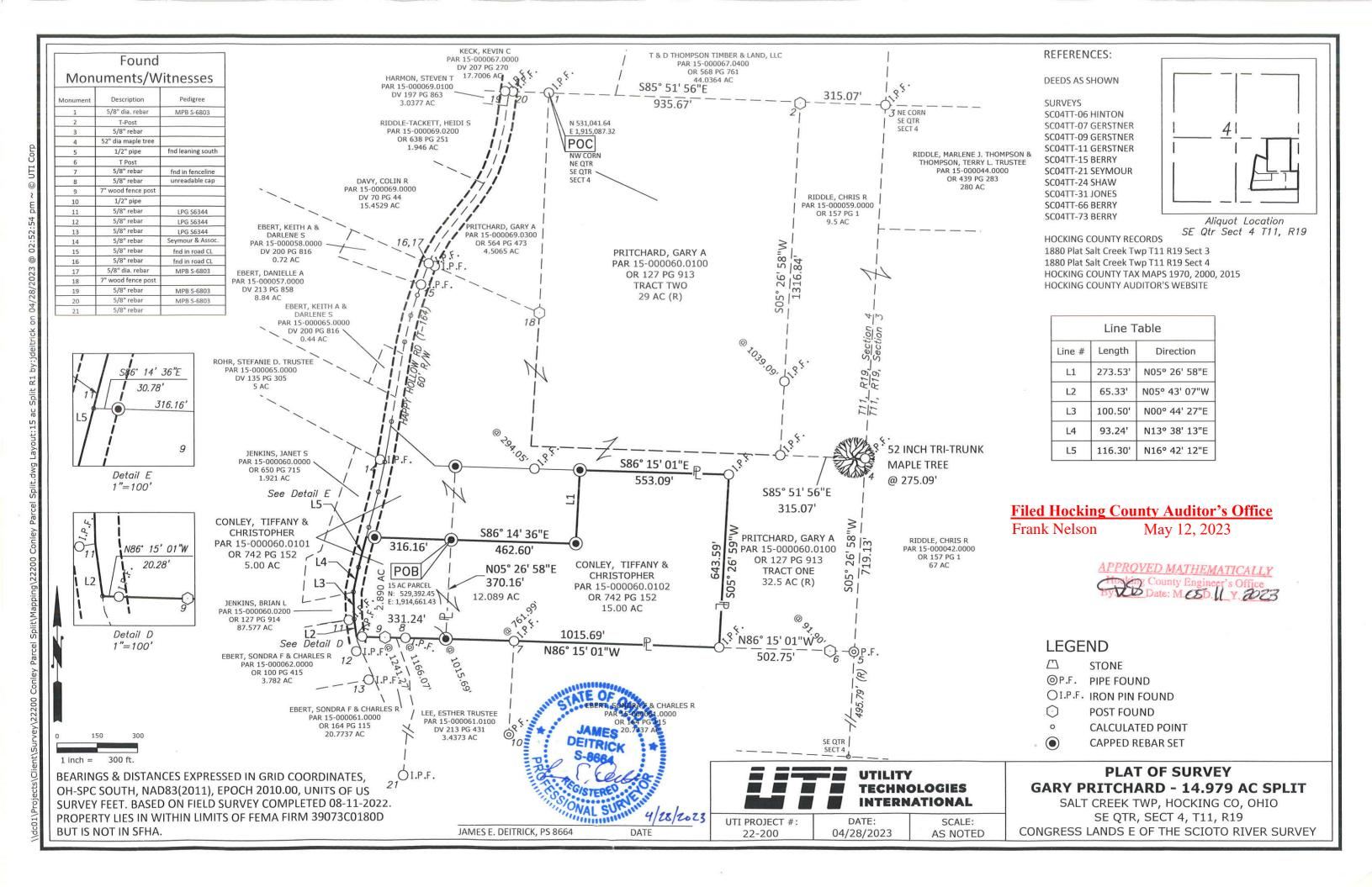
JAMES
DEITRICK
S-8664

S-8664

DEITRICK
DEITRICK
S-8664

DEITRICK
DEIT

James E. Deitrick, Professional Surveyor #8664



# PARCEL SPLIT PART OF PARCELS 15.000060.0101, 15.000060.0102 14.979 ACRES

Situate in the State of Ohio, County of Hocking, and Township of Salt Creek, T11, R19, Section 4 of the Congress Lands East of the Scioto River Survey, bounded and described as follows:

Being a parcel of land now or formerly conveyed to Tiffany A & Christopher Conley, by a deed recorded in Official Record 742, Page 152 of the records of the Hocking County Recorder's Office, more fully described as follows:

Commencing at a 5/8 inch diameter rebar (1) found capped "MPB S-6803" on the Northwest Corner of the Northeast Quarter of the Southeast Quarter of Section 4 (Grid Coordinates N 531,041.64 E 1,915,087.32), the Northwest corner of a parcel of land now or formerly conveyed to Gary A Pritchard, by a deed recorded in Official Record 127, Page 913 of the records of the Hocking County Recorder's Office, also being the northeast corner of a parcel of land now or formerly conveyed to Gary A Pritchard, by a deed recorded in Official Record 564, Page 473 of the records of the Hocking County Recorder's Office, said corner being found on the south line of a parcel of land now or formerly conveyed to Kevin C Keck, by a deed recorded in Deed Volume 207, Page 270 of the records of the Hocking County Recorder's Office;

Thence along the north line of said Pritchard OR 127 PG 913 South 85°51′56″ East a distance of 935.67 feet to a T Post (2) found, witnessed by a 5/8 inch rebar (3) found on the Northeast Corner of the Southeast Quarter of Section 4 bearing South 85°51′56″ East a distance of 315.07 feet;

Thence following the easterly line of said Pritchard OR 127 PG 913 and the westerly line of a parcel of land now or formerly conveyed to Chris R Riddle, by a deed recorded in Official Record 157, Page 1 of the records of the Hocking County Recorder's Office South 05°26′58″ West, a distance of 1316.84 feet to a capped rebar found, passing a capped rebar found at 1039.09 feet;

Thence along a northerly line of said Pritchard OR 127 PG 913, and the southerly line said Riddle, South 85°51′56″ East a distance of 315.07 feet to a capped rebar found on the east line of Section 4, passing a 52 inch tri-trunk maple tree (4) at 275.09 feet;

Thence coincident with the east line of Section 4 and the easterly line of said Pritchard OR 127 PG 913, and westerly line of said Riddle South 05°26′58″ West, a distance of 719.13 feet to a 1/2 inch pipe (5) found at the southeast corner of said Pritchard OR 127 PG 913, also being the northeast corner of a parcel of land now or formerly conveyed to Sondra F & Charles R Ebert, by a deed recorded in Official Record 164, Page 115 of the records of the Hocking County Recorder's Office;

Thence along the south line of said Pritchard OR 127 PG 913 and the north line of said Ebert North 86°15′01″ West, a distance of 502.75 feet to a capped rebar found, passing a T Post (6) found at 91.90 feet, on the southeast corner of a 15 acre parcel of land now or formerly conveyed to Tiffany & Christopher Conley, by a deed recorded in Official Record 742, Page 152 of the records of the Hocking County Recorder's Office;

Thence along the south line of said 15 acre Conley parcel North 86°15′01″ West, a distance of 1015.69 feet to a capped rebar set on the line between said 5 acre Conley and 15 acre Conley parcels, passing a 5/8 inch rebar found at 761.99 on the northwest corner of said Ebert, also being the northeast corner of a parcel of land now or formerly conveyed to Esther Lee Estate, by a deed recorded in Deed Volume 213, Page 431 of the records of the Hocking County Recorder's Office;

Thence coincident with the west line of said 15 acre Conley and the east line of said 5 acre Conley North 05°26′58″ East, a distance of 370.16 feet to a capped rebar set, the POINT OF BEGINNING of the parcel herein described;

Thence passing through lands of said 15 acre Conley the following 2 courses:

- 1. South 86°14'36" East, a distance of 462.60 feet to a capped rebar set;
- 2. North 05°26'58" East, a distance of 273.53 feet to a capped rebar set;

Thence along the north line of said 15 acre Conley and the south line of said Pritchard OR 127 PG 913 South 86°15′01″ East, a distance of 553.09 feet to a capped rebar found on the northeast corner of said 15 acre Conley;

Thence coincident with the east line of said 15 acre Conley and a west line of said Pritchard OR 127 PG 913 South 05°26′59" West, a distance of 643.59 feet to capped rebar found;

Thence North 86°15′01″ West, a distance of 1346.93 feet to the centerline of pavement of Happy Hollow Road (Salt Creek Township 164, 60′ R/W), passing a 5/8 inch rebar found at 761.99 feet, a capped rebar found on the line between said 5 acre Conley and said 15 acre Conley parcels at 1015.69 feet, a 5/8 rebar found at 1166.07 feet, and an old fence post found at 1241.27;

Thence the following 4 courses along the centerline of pavement of Happy Hollow Road (Salt Creek Township 164, 60' R/W) and the westerly line of said 5 acre Conley parcel:

- 1. (L2) North 05°43'07" West, a distance of 65.33 feet to a point;
- 2. (L3) North 00°44'27" East, a distance of 100.50 feet to a point;
- 3. (L4) North 13°38'13" East, a distance of 93.24 feet to a point;
- 4. (L5) North 16°42'12" East, a distance of 116.30 feet to a point;

Thence leaving the centerline of pavement of Happy Hollow Road (Salt Creek Township 164, 60' R/W), passing through lands of said 5 acre Conley parcel South 86°14'36" East, a distance of 316.16 feet, returning to the POINT OF BEGINNING, passing a capped rebar set at 20.28 feet.

The above described area includes <u>part of</u> Hocking County Auditor's Parcel Numbers 15.000060.0101 (2.890 acre), and 15.000060.0102 (12.089 acre), and contains a total of 14.979 acres (652,467 square feet) of land.

Capped Rebar Set in the above description are 5/8 inch x 30 inch long rebar set with plastic caps marked "UTI BOUNDARY MONUMENT".

The basis of bearings in this description is based on the Ohio State Plane Coordinates, South Zone, NAD83(2011), epoch 2010.00, with distances expressed in US Survey Feet, Grid.

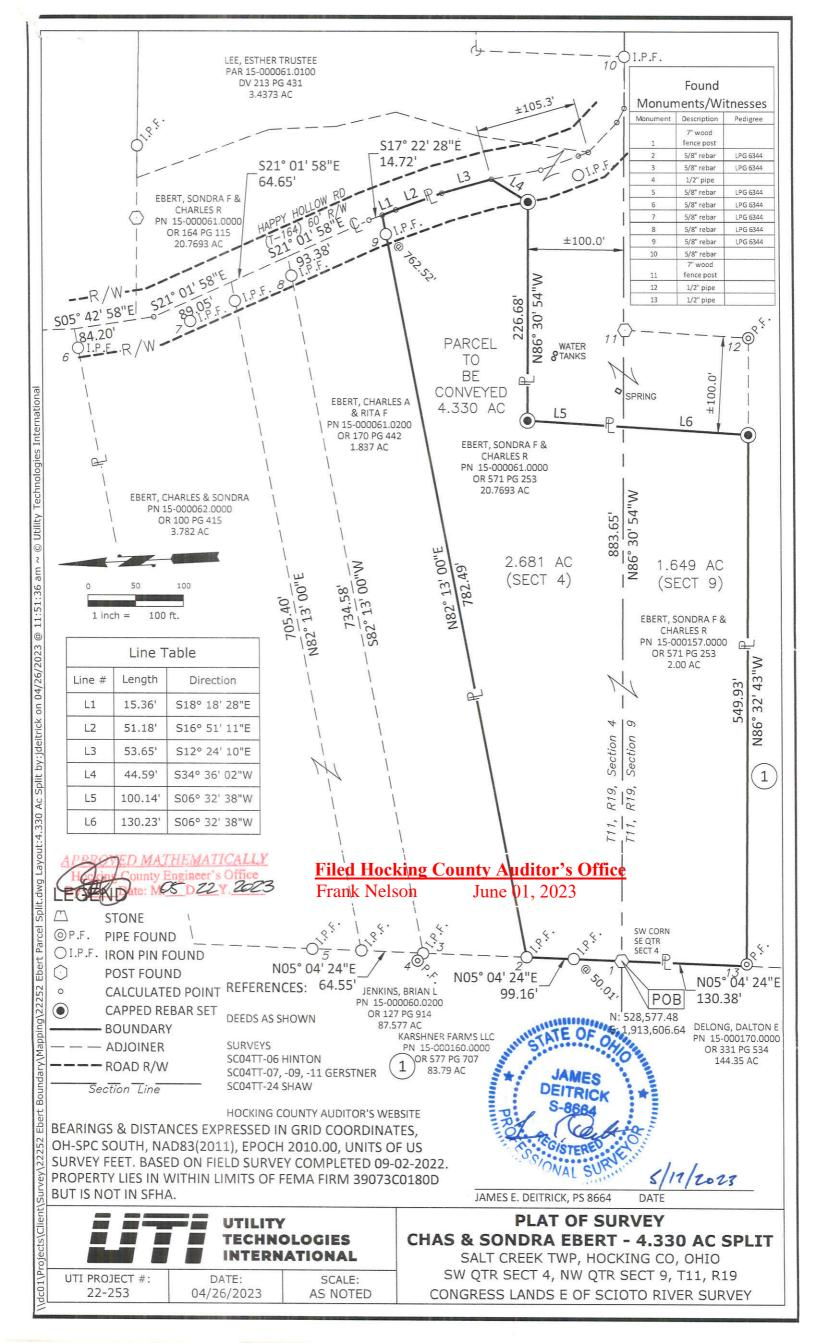
The description was prepared in April 2023 by James E. Deitrick, P.S. No. 8664, and is based on a field survey performed by James E. Deitrick, P.S. No. 8664 in August 2022.

Frank Nelson May 12, 2023

APPROVED MATHEMATICALLY
Labeling County Engineer's Office
By Date: MOS DILL Y 7023



James E. Deitrick, Professional Surveyor #8664



# PARCEL SPLIT PART OF PARCELS 15-000061.0000, 15-000157.0000 4.330 ACRES

Situate in the State of Ohio, County of Hocking, and Township of Salt Creek, T11, R19, Section 4 and Section 9 of the Congress Lands East of the Scioto River Survey, bounded and described as follows:

Being a parcel of land now or formerly conveyed to Sondra F and Charles R Ebert, by a deed recorded in Official Record 571, Page 253 of the records of the Hocking County Recorder's Office, more fully described as follows:

Commencing at a wood fence post (1) found on the Southwest Corner of the Southeast Quarter of Section 4 (Grid Coordinates N 528,577.46, E 1,913,606.92), also being the southeast corner of a parcel of land now or formerly conveyed to Brian L Jenkins, by a deed recorded in Official Record 127, Page 914 of the records of the Hocking County Recorder's Office, and the northeast corner of a parcel of land now or formerly conveyed to Dalton E DeLong, by a deed recorded in Deed Volume 331, Page 534 of the records of the Hocking County Recorder's Office, and the POINT OF BEGINNING of the parcel herein described:

Thence coincident with the west line of the parent parcel and the east line of said Jenkins North 05°04′24" East a distance of 99.16 feet to a 5/8 rebar (2) found, passing a 5/8 rebar found at 50.01 feet;

Thence coincident with the north line of the parent tract and the south line of a parcel of land now or formerly conveyed to Charles A & Rita F Ebert, by a deed recorded in Official Record 170, Page 442 of the records of the Hocking County Recorder's Office North 82°13'00" East a distance of 782.49 feet to a point in the centerline of Happy Hollow Rd (Salt Creek Township Road 164), passing a 5/8 rebar (9) found at 762.52 feet;

Thence along the centerline of pavement of said Happy Hollow Road the following 3 courses:

- 1. (L1) South 18°18'28" East a distance of 15.36 feet to a point
- 2. (L2) South 16°51′11" East a distance of 51.18 feet to a point
- 3. (L3) South 12°24′10" East a distance of 53.65 feet to a point;

Thence passing through the subject parcel the following 4 courses:

- 1. (L4) South 34°36′02" West a distance of 44.59 feet to a capped rebar set, passing through the right of way of Happy Hollow Road (Salt Creek Township Road 164);
- 2. North 86°30′54" West a distance of 226.68 feet to a capped rebar set
- 3. (L5) South 06°32′38" West a distance of 100.14 feet to a point on the line between Sect 4 and Section 9
- 4. (L6) South 06°32'38" West a distance of 130.23 feet to a capped rebar set on the south line of the parent tract and the north line of said Karshner;

Thence coincident with the south line of the parent parcel and north line of said Karshner North 86°32′43″ West a distance of 549.93 feet to a 1/2 inch pipe (13) found on the southwest corner of the parent parcel and the east line of a said Delong;

Thence coincident with the west line of the parent parcel and the east line of said Delong North 05°04′24″ East a distance of 130.38 feet, returning to the POINT OF BEGINNING of the parcel herein described.

The above described area includes <u>part of</u> Hocking County Auditor's Parcel Number 15.000061.0000 being 2.681 acres in Section 4, and <u>part of</u> Parcel Number 15-000157.0000 being 1.649 acres in Section 9, for a total of 4.330 acres (188,612 square feet) of land.

Capped Rebar Set in the above description are 5/8 inch x 30 inch long rebar set with plastic caps marked "UTI BOUNDARY MONUMENT".

The basis of bearings in this description is based on the Ohio State Plane Coordinates, South Zone, NAD83(2011), epoch 2010.00, with distances expressed in US Survey Feet, Grid.

The description was prepared in April 2023 by James E. Deitrick, P.S. No. 8664, and is based on a field survey performed by James E. Deitrick, P.S. No. 8664 in September 2022.

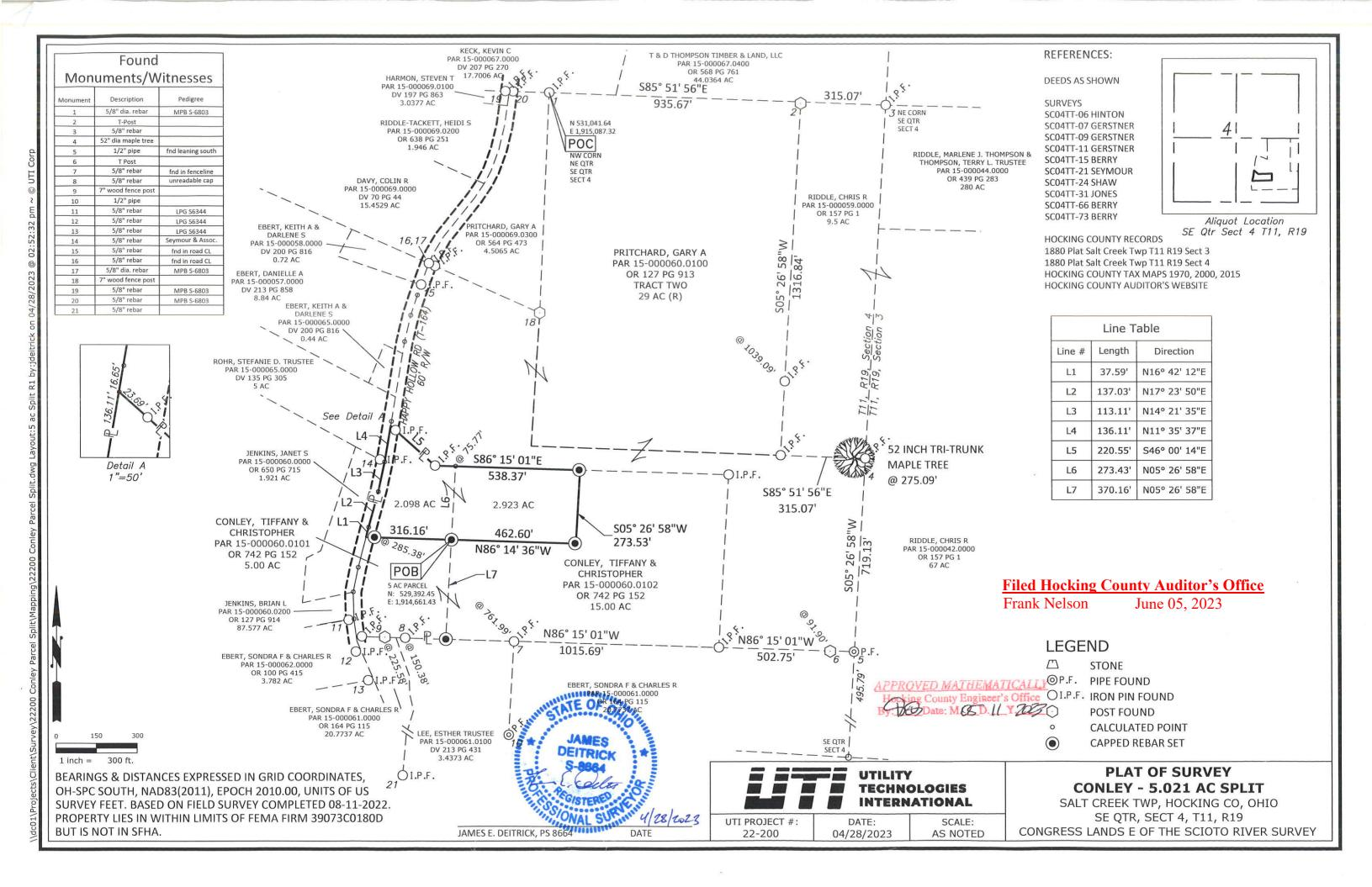
APPROVED MATHEMATICALLY
Howking County Engineer's Office
By Date: MCS D.22 Y 2023

Filed Hocking County Auditor's Office

Frank Nelson

June 01, 2023

James E. Deitrick, Professional Surveyor #8664



# PARCEL SPLIT PART OF PARCELS 15.000060.0101, 15.000060.0102 5.021 ACRES

Situate in the State of Ohio, County of Hocking, and Township of Salt Creek, T11, R19, Section 4 of the Congress Lands East of the Scioto River Survey, bounded and described as follows:

Being a parcel of land now or formerly conveyed to Tiffany A & Christopher Conley, by a deed recorded in Official Record 742, Page 152 of the records of the Hocking County Recorder's Office, more fully described as follows:

Commencing at a 5/8 inch diameter rebar (1) found capped "MPB S-6803" on the Northwest Corner of the Northeast Quarter of the Southeast Quarter of Section 4 (Grid Coordinates N 531,041.64 E 1,915,087.32), the Northwest corner of a parcel of land now or formerly conveyed to Gary A Pritchard, by a deed recorded in Official Record 127, Page 913 of the records of the Hocking County Recorder's Office, also being the northeast corner of a parcel of land now or formerly conveyed to Gary A Pritchard, by a deed recorded in Official Record 564, Page 473 of the records of the Hocking County Recorder's Office, said corner being found on the south line of a parcel of land now or formerly conveyed to Kevin C Keck, by a deed recorded in Deed Volume 207, Page 270 of the records of the Hocking County Recorder's Office;

Thence along the north line of said Pritchard OR 127 PG 913 South 85°51'56" East a distance of 935.67 feet to a T Post (2) found, witnessed by a 5/8 inch rebar (3) found on the Northeast Corner of the Southeast Quarter of Section 4 bearing South 85°51'56" East a distance of 315.07 feet;

Thence following the easterly line of said Pritchard OR 127 PG 913 and the westerly line of a parcel of land now or formerly conveyed to Chris R Riddle, by a deed recorded in Official Record 157, Page 1 of the records of the Hocking County Recorder's Office South 05°26′58″ West, a distance of 1316.84 feet to a capped rebar found, passing a capped rebar found at 1039.09 feet;

Thence along a northerly line of said Pritchard OR 127 PG 913, and the southerly line said Riddle, South 85°51′56″ East a distance of 315.07 feet to a capped rebar found on the east line of Section 4, passing a 52 inch tri-trunk maple tree (4) at 275.09 feet;

Thence coincident with the east line of Section 4 and the easterly line of said Pritchard OR 127 PG 913, and westerly line of said Riddle South 05°26′58" West, a distance of 719.13 feet to a 1/2 inch pipe (5) found at the southeast corner of said Pritchard OR 127 PG 913, also being the northeast corner of a parcel of land now or formerly conveyed to Sondra F & Charles R Ebert, by a deed recorded in Official Record 164, Page 115 of the records of the Hocking County Recorder's Office;

Thence along the south line of said Pritchard OR 127 PG 913 and the north line of said Ebert North 86°15′01″ West, a distance of 502.75 feet to a capped rebar found, passing a T Post (6) found at 91.90 feet, on the southeast corner of a 15 acre parcel of land now or formerly conveyed to Tiffany & Christopher Conley, by a deed recorded in Official Record 742, Page 152 of the records of the Hocking County Recorder's Office;

Thence along the south line of said 15 acre Conley parcel North 86°15′01″ West, a distance of 1015.69 feet to a capped rebar set on the line between said 5 acre Conley and 15 acre Conley parcels, passing a 5/8 inch rebar found at 761.99 on the northwest corner of said Ebert, also being the northeast corner of a parcel of land now or formerly conveyed to Esther Lee Estate, by a deed recorded in Deed Volume 213, Page 431 of the records of the Hocking County Recorder's Office;

Thence coincident with the west line of said 15 acre Conley and the east line of said 5 acre Conley (L8) North 05°26′58″ East, a distance of 370.16 feet to a capped rebar set, the POINT OF BEGINNING of the parcel herein described;

Thence passing through lands of said 5 acre Conley North 86°14'36" West, a distance of 316.16 feet to the centerline of pavement of Happy Hollow Road (Salt Creek Township 164, 60' R/W), passing a 5/8 inch rebar found at 285.38 feet;

Thence the following 4 courses along the centerline of Happy Hollow Road (Salt Creek Township 164, 60' R/W), and the westerly line of said 5 acre Conley parcel:

- 1. (L1) North 16°42'12" East, a distance of 37.59 feet to a point;
- 2. (L2) North 17°23'50" East, a distance of 137.03 feet to a point;
- 3. (L3) North 14°21'35" East, a distance of 113.11 feet to a point;
- 4. (L4) North 11°35'37" East, a distance of 136.11 feet to the northwest corner of the said 5 acre Conley parcel;

Thence leaving the centerline of pavement of Happy Hollow Road (Salt Creek Township 164, 60' R/W), coincident with the north line of said 5 acre Conley parcel and the south line of said Pritchard OR 127 PG 913 (L5) South 46°00'14" East, a distance of 220.55 feet to a 5/8 capped rebar found, passing a 5/8 capped rebar found at 23.69 feet;

Thence South 86°15′01" East, a distance of 538.37 feet to a capped rebar set, passing the corner between said 5 acre Conley parcel and 15 acre Conley parcel at 75.77 feet;

Thence passing through lands of said 15 acre Conley parcel the following 2 courses:

- 1. South 05°26′58" West, a distance of 273.53 feet to a capped rebar set;
- 2. North 86°14'36" West, a distance of 462.60 feet, returning to the POINT OF BEGINNING of the parcel herein described.

The above described area includes part of Hocking County Auditor's Parcel Numbers 15.000060.0101  $(2.098\ \text{acre}),\ \text{and}\ 15.000060.0102\ (2.923\ \text{acre})\ ,\ \text{and}\ \text{contains}\ \text{a}\ \text{total}\ \text{of}\ 5.021\ \text{acres}\ (218,733)\ \text{square}$ feet) of land.

Capped Rebar Set in the above description are 5/8 inch x 30 inch long rebar set with plastic caps marked "UTI BOUNDARY MONUMENT".

The basis of bearings in this description is based on the Ohio State Plane Coordinates, South Zone, NAD83(2011), epoch 2010.00, with distances expressed in US Survey Feet, Grid.

The description was prepared in April 2023 by James E. Deitrick, P.S. No. 8664, and is based on a field survey performed by James E. Deitrick, P.S. No. 8664 in August 2022.

PROVED MATHEMATICALLY D Date: MOS D. 11 Y. 2023

Filed Hocking County Auditor's Office

June 05, 2023

Frank Nelson

James E. Deitrick, Professional Surveyor #8664