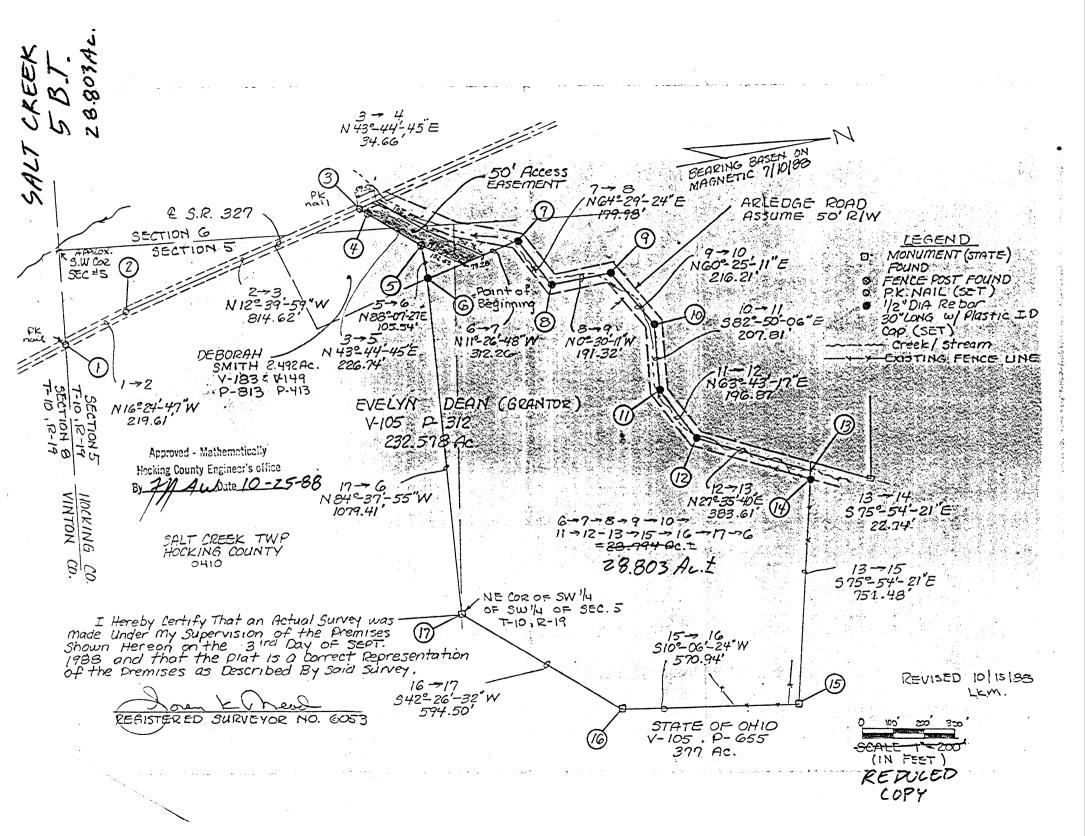
Saltereek 6 A Begin 2.492 He. Grantors: Evelyn Doan Edward F. Dean 155 Mc. Trees 2-28-74 Grantoo: Richard Smith

DESCRIPTION: Situated in the State of Ohio, County of Hocking, Township of Salt Creek, being a part of the Southeast Quarter of Section No.6, T.10, R.19, and bounded as follows:

Beginning at a P.K. nail in the center of State Roule No 321, said nail boars, Northwesterly 1,288.80 St. From the Southeast corner of Section No. 6, said nail further bears, 5,13200'W. 76,20 Ft. from file center of State Atiphway Bridge No. Hoc. 327-0021. thence N.422-56'E. 227.30 ft. to a post, thence N.872-24'E. 104.58 ft. to a post; thence 5,13206E. 386.14 ft. to a post, thence 5,73259-23'W. 294.51 ft. to a nail in the center of said road, thence will be center of said road, N.1320'W. 293.70 ft. Lothe beginning. Center of said road, N.1320'W. 293.70 ft. Lothe beginning.

APR 2 1974



DESCRIPTION OF A 28.803 ACRE SURVEY FOR ED & EVELYN DEAN, GRANTORS

Situated in Salt Creek Township, Hocking County, Ohio; being part of the northwest the southwest and the northeast quaters of the southwest quarter of Section Number 5, Township 10, Range 19; and being more particularly described as follows:

Starting for reference at a P.K. nail set, in the centerline of State Route No. 327 at the intersection of said centerline with the Hocking County and Vinton County line, said county line being the section line between Section 5 and Section 8, Township 10, Range 19; thence N 16°-24'-47" W, 219.61 feet with the centerline of State Route 327 to a point; thence N 12°-39'-59" W, 814.62 feet with the centerline of State Route No. 327 to a P.K. nail marking the northwest corner of the Deborah Smith 2.492 acre parcel as recorded in volume 183, Page 813, Hocking County Recorders Office; thence with Smiths northwesterly line, N 43 -44'-45" E, 226.74 feet to a fence post; thence with another northerly line of Smith, N 88°-07!-27" E, 105.54 feet to an iron pin set near a steel fence post marking the northeast corner of said Smith parcel and a corner of the grantor. Evelyn Dean tract of which this is a part as recorded in Volume 105, Page 312 of the Hocking County Recorders Office, and the true point of beginning of the tract herein described; thence with a new line thru the tract of which this is a part, N 11°-26'-48" W, 312.26 feet to an iron pin set on the north bank of a small creek, said point lying within the Arledge Road, (Twp. Road 194) Right of Way, the course of which follows the center of said creek; thence with six (6) new lines following the course of said creek and township road, thru the tract of which this is a part, N. 642-291-2411 E, 179.98 feet to an iron pin set in the south bank; N 0°-30!-11" W, 191.32 feet to an iron pin set in the north bank; N 60°-25!-11" E, 216.21 feet to an iron pin set in the north bank; S 82°-50!-06" E, 207.81 feet to an iron pin set in the north bank; N 63°-43!-17" E, 196/.87 feet to an iron pin set in the south bank; N 27°-35'-40" E, 383.61 feet to a point in the center of the creek and in the south line of the State of Ohio tract as recorded in Volume 105, Page 655 of the Hocking County Records; thence the states south line, S 75 -54 -21" E, 751.48 feet to a concrete monument found in the bank of a small ravine passing an iron pin set at 22.74 feet near a fence post; thence S 10°-061-24" W, 570.94 feet along an easterly line of the tract of which this is a part and a State of Ohio line to a concrete monument found on the top of a hill; thence S 42 -261-321 W, 594.50 feet with a Sate of Ohio line to a concrete monument marking the NE corner of the SW4 of the SW4 of Section No. 5, found on the side of a hill; thence with a new line, N 84°-37'-55" W, 1079.41 feet to the point of beginning and containing 28.803 acres more or less.

Also an easement for the purpose of ingress and egress to the above described 28.803 acre tract across the above referenced Dean tract, said easement being 50 feet in width and adjoining a northerly line of the above referenced Deborah Smith parcel and being more precisely described as follows:

Approved - Mathematically
Hooking County English
By AMACO Data 10-2,5-88

Beginning at a point in the center of State Route 327 at the northwest corner of Deborah Smith, 2.492 parcel as recorded in Volume 183, Page 813 of the Hocking County Recorders Office; thence N 43°-44'-45" E, 226.74 feet to a fence post, found; thence N 31°-34'-50" E, 152.53 feet to a point in a west line of the above 28.803 acre tract; thence the west line, N 11°-26'-48" N, 73.28 feet to a point; thence S 31°-34'-50" N, 202.76 feet to a point; thence S 43°-44'-45" N, 186.55 feet to a point in the center of State Route 327; thence S 12°-39'-59" E, 59.52 feet along the centerline of St. Rt. 327 to the point of beginning of this easement.

The above described 28.803 acre tract and easement are subject to all previous existing legal power line, utility, roadway easement of record.

Previous deed reference of grantor is Evelyn Dean, Volume 105, Page 312 of the Hocking County Recorders Office.

The bearings used in the above description are based on measurements made by magnetic compass on July 10, 1988.

The above description is based on an actual field survey made by Loren K. Mead, Professional Surveyor, Registration No. 6053 - State of Ohio on July 10, 1988.

Approved - Mathematically Hocking County Engineer's office

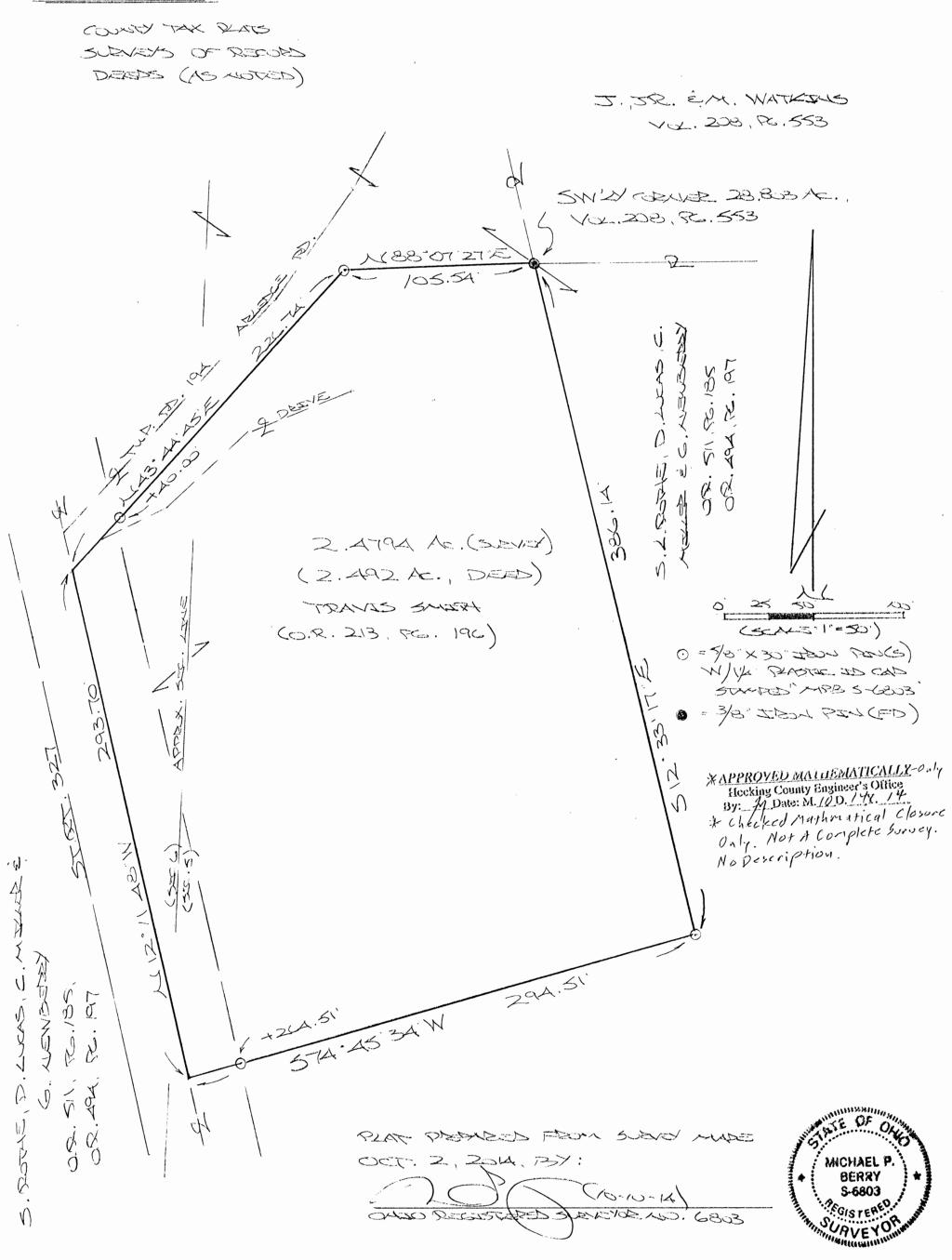
By 7/14\Date 10-25-88

10/15/80

BEJAC A PART OF THE SWIK OF SEC. 5 AND THE SELA OF SEC. 6 SALT CREEK TWP., T-10M, R-19W, HOCKER CO., OHTO

MOTE CITED BENEFICE ARE TOMBED ON THE BENEFICE SYSTEM OF THE 28.803 AC.

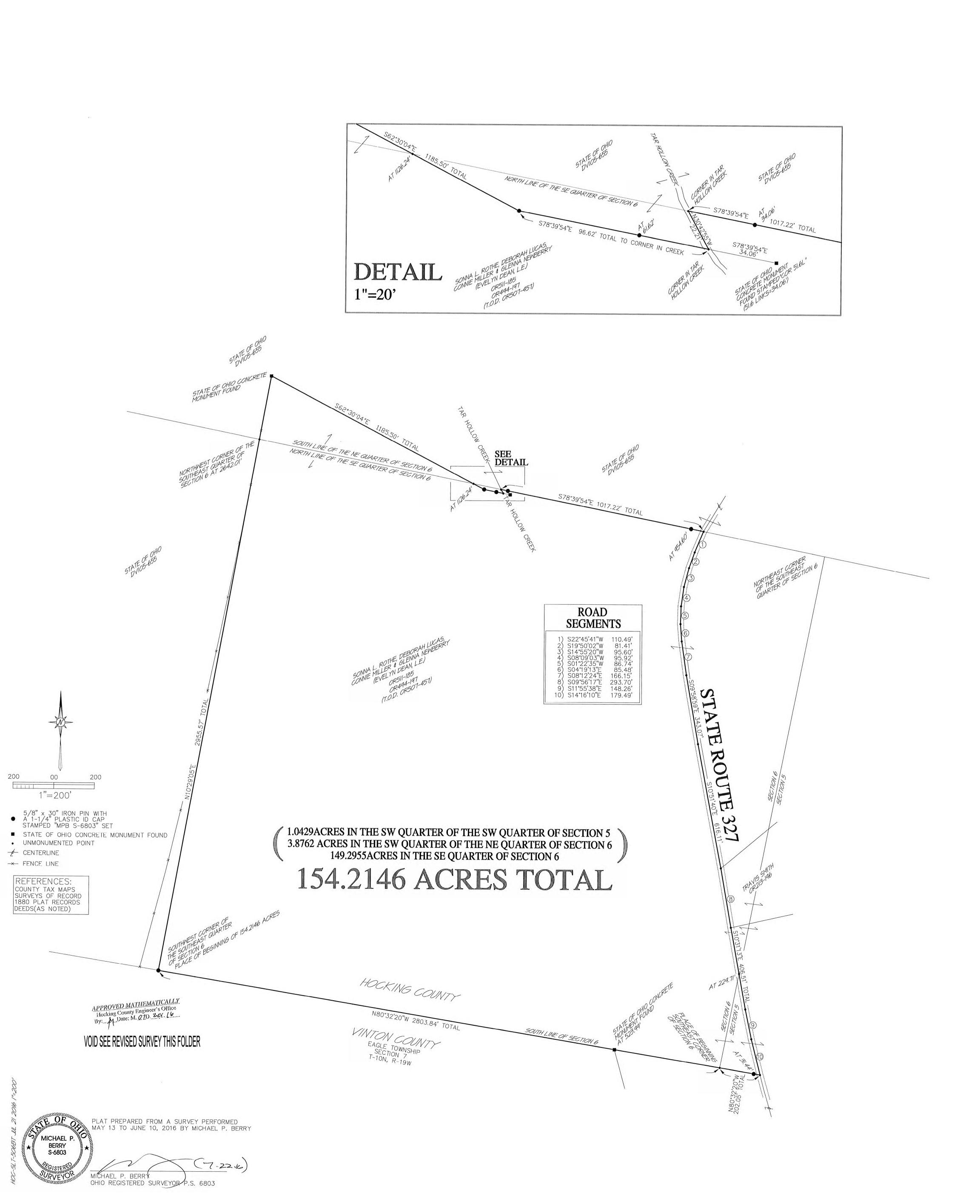
REFERENCES:



BEING A PART OF THE TRACTS OF LAND DESCRIBED IN OR494–197 AND OR511–185, HOCKING COUNTY OFFICIAL RECORDS

SITUATED IN THE SOUTHWEST QUARTER OF THE SOUTHWEST QUARTER OF SECTION 5 AND IN THE SOUTHEAST QUARTER OF SECTION 6 AND IN THE SOUTHWEST QUARTER OF THE NORTHEAST QUARTER OF SECTION 6, SALT CREEK TOWNSHIP, T-10N, R-19W, HOCKING COUNTY, OHIO

CITED BEARINGS ARE BASED ON MAGNETIC NORTH AS OBSERVED MAY 13, 2016



DESCRIPTION OF SURVEY FOR MR. DOUG WILLARD

Being a part of the tracts of land described in Vol. 494, Pg. 197, and Vol. 511, Pg. 185, Hocking County Official Records, situated in the SW ¼ of the SW ¼ of Sec. 5, T-10N, R-19W, and in the SE ¼ and the SW ¼ of the NE ¼ of Sec. 6, Salt Creek Township, T-10N, R-19W, Hocking County, Ohio, and being more particularly described as follows:

Beginning at a point on the SE corner of said Sec. 6;

Thence, with the south line of said section and along the Hocking-Vinton county line, N 80 degrees 32' 20" W, passing a State of Ohio concrete monument found at 523.99 ft., going a total distance of 2803.84 ft. to an iron pin set on the SW ¼ of said SE ¼;

Thence, with the west line of said quarter section and an extension thereof, N 10 degrees 29' 05" E, passing the NW corner of said SE ¼ at 2642.01 ft., going a total distance of 2955.57 ft. to a State of Ohio concrete monument found;

Thence with the southerly boundary of the 5.93 Ac. tract described in Deed Vol. 105, Pg. 655, the following three (3) courses:

- 1) S 62 degrees 30' 04" E, passing a point on the south line of the SW ¼ of the NE ¼ at 1126.24 ft., going a total distance of 1185.50 ft. to an iron pin set;
- 2) S 78 degrees 39' 54" E, passing an iron pin set at 61.62 ft., going a total distance of 96.62 ft. to a point in Tar Hollow Creek, said point being referenced by a State of Ohio concrete monument stamped "corner 51.6 L" which bears S 78 degrees 39' 54" E a distance of 34.06 ft.;
- 3) with the approximate centerline of Tar Hollow Creek, N 30 degrees 42' 55" W a distance of 22.21 ft. to a point on the north line of the SE ¼ of Sec. 6;

Thence, with said north line, S 78 degrees 39' 54" E, passing iron pins set at 34.06 ft. and 954.60 ft., going a total distance of 1017.22 ft. to a point in the center of State Route 327;

Thence, with the centerline of said State Route the following thirteen (13) courses:

- 1) S 22 degrees 45' 41" W a distance of 110.49 ft. to a point;
- 2) S 19 degrees 50' 02" W a distance of 81.41 ft. to a point;
- 3) S 14 degrees 55' 20" W a distance of 95.60 ft. to a point;
- 4) S 8 degrees 09' 03" W a distance of 95.92 ft. to a point;
- 5) S 1 degree 22' 35" W a distance of 86.74 ft. to a point;
- 6) S 4 degrees 19' 13" E a distance of 85.48 ft. to a point;
- 7) S 8 degrees 12' 24" E a distance of 166.15 ft. to a point;
- 8) S 9 degrees 58' 59" E a distance of 343.07 ft. to a point;
- 9) S 10 degrees 51' 40" E a distance of 616.11 ft. to a point;
- 10) S 9 degrees 56' 17" E a distance of 293.70 ft. to a point;
- 11) S 10 degrees 31' 13" E, passing a point on the west line of the SW ¼ of the SW ¼ of Sec. 5 at 229.71 ft., going a total distance of 406.51 ft. to a point;
- 12) S 11 degrees 55' 38" E a distance of 148.26 ft. to a point;
- 13) S 14 degrees 16' 10" E a distance of 179.49 ft. to a point on the south line of Sec. 5:

Thence, leaving St. Rt. 327 and with said south line, N 80 degrees 32' 20" W, passing an iron pin set at 31.44 ft., going a total distance of 202.05 ft. to the place of beginning, containing 1.0429 acres in the SW ¼ of the SW ¼ of Sec. 5, 3.8762 acres in the SW ¼ of the NE ¼ of Sec. 6, and 149.2955 acres in the SE ¼ of Sec. 6, making a total of 154.2146 acres, more or less, and being subject to the right-of-way of St. Rt. 327 and all valid easements.

Cited bearings are based on magnetic north as observed May 13, 2016.

All iron pins described as being set are 5/8" X 30" with a 1 1/4" plastic I.D. cap stamped "M.P.B. S-6803".

The above description is the result of an actual survey made by Michael P. Berry, Ohio Registered Surveyor No. 6803, from May 13 to June 10, 2016.

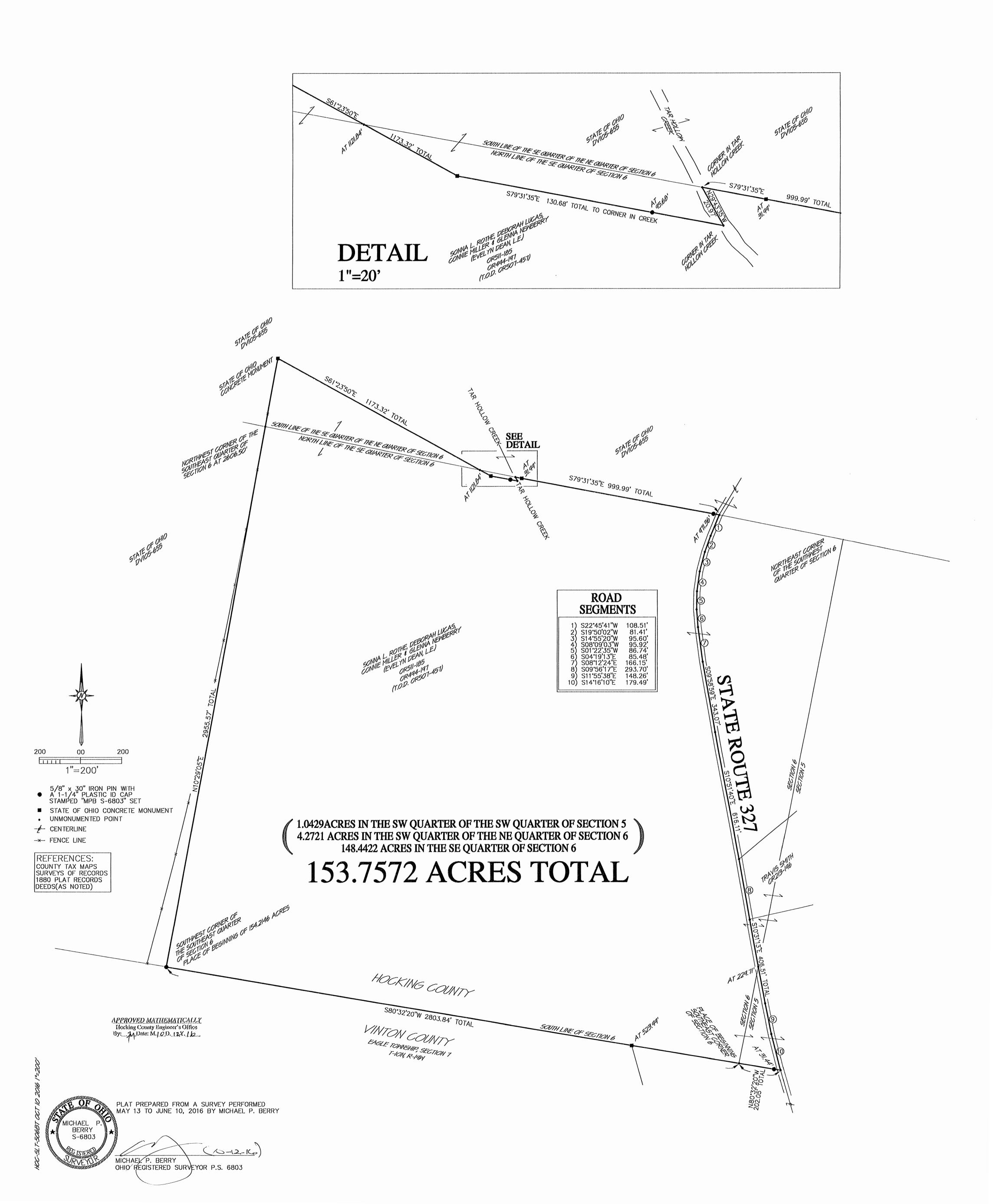
APPROVED MATHEMATICALLY
Hocking County Engineer's Office
By: A Date: M. P.D. 274-16

WICHAEL P.
BERRY
S 6803

Wichael P. Berry #6803

BEING A PART OF THE TRACTS OF LAND DESCRIBED IN OR494–197 AND OR511–185, HOCKING COUNTY OFFICIAL RECORDS

SITUATED IN THE SOUTHWEST QUARTER OF THE SOUTHWEST QUARTER OF SECTION 5 AND IN THE SOUTHEAST QUARTER OF SECTION 6 AND IN THE SOUTHWEST QUARTER OF THE NORTHEAST QUARTER OF SECTION 6, SALT CREEK TOWNSHIP, T-10N, R-19W, HOCKING COUNTY, OHO



DESCRIPTION OF SURVEY FOR MR. DOUG WILLARD

Being a part of the tracts of land described in Vol. 494, Pg. 197, and Vol. 511, Pg. 185, Hocking County Official Records, situated in the SW ¼ of the SW ¼ of Sec. 5, T-10N, R-19W, and in the SE ¼ and the SW ¼ of the NE ¼ of Sec. 6, Salt Creek Township, T-10N, R-19W, Hocking County, Ohio, and being more particularly described as follows:

Beginning at a point on the SE corner of said Sec. 6;

Thence, with the south line of said section and along the Hocking-Vinton county line, N 80 degrees 32' 20" W, passing a State of Ohio concrete monument found at 523.99 ft., going a total distance of 2803.84 ft. to an iron pin set on the SW ¼ of said SE ¼;

Thence, with the west line of said quarter section and an extension thereof, N 10 degrees 29' 05" E, passing the NW corner of said SE 1/4 at 2606.50 ft., going a total distance of 2955.57 ft. to a State of Ohio concrete monument found;

Thence with the southerly boundary of the 5.93 Ac. tract described in Deed Vol. 105, Pg. 655, the following three (3) courses:

- 1) S 61 degrees 23' 50" E, passing a point on the south line of the SW ¼ of the NE ¼ at 1121.84 ft., going a total distance of 1173.32 ft. to a State of Ohio concrete monument found;
- 2) S 79 degrees 31' 35" E, passing an iron pin set at 95.68 ft., going a total distance of 130.68 ft. to a point in Tar Hollow Creek;
- 3) with the approximate centerline of Tar Hollow Creek, N 29 degrees 43' 35" W a distance of 20.97 ft. to a point on the north line of the SE ¼ of Sec. 6;

Thence, with said north line, S 79 degrees 31' 35" E, passing a State of Ohio concrete monument at 31.99 ft., and passing an iron pin set at 971.36 ft., going a total distance of 999.99 ft. to a point in the center of St. Rt. 56;

Thence, with the centerline of said State Route the following thirteen (13) courses:

- 1) S 22 degrees 45' 41" W a distance of 108.51 ft. to a point;
- 2) S 19 degrees 50' 02" W a distance of 81.41 ft. to a point;
- 3) S 14 degrees 55' 20" W a distance of 95.60 ft. to a point;
- 4) S 8 degrees 09' 03" W a distance of 95.92 ft. to a point;
- 5) S 1 degree 22' 35" W a distance of 86.74 ft. to a point;
- 6) S 4 degrees 19' 13" E a distance of 85.48 ft. to a point;
- 7) S 8 degrees 12' 24" E a distance of 166.15 ft. to a point;
- 8) S 9 degrees 58' 59" E a distance of 343.07 ft. to a point;
- 9) S 10 degrees 51' 40" E a distance of 616.11 ft. to a point;
- 10) S 9 degrees 56' 17" E a distance of 293.70 ft. to a point;
- 11) S 10 degrees 31' 13" E, passing a point on the west line of the SW ¼ of the SW ¼ of Sec. 5 at 229.71 ft., going a total distance of 406.51 ft. to a point;
- 12) S 11 degrees 55' 38" E a distance of 148.26 ft. to a point;
- 13) S 14 degrees 16' 10" E a distance of 179.49 ft. to a point on the south line of Sec.

Thence, leaving St. Rt. 327 and with said south line, N 80 degrees 32' 20" W, passing an iron pin set at 31.44 ft., going a total distance of 202.05 ft. to the place of beginning, containing 1.0429 acres in the SW ¼ of the SW ¼ of Sec. 5, 4.2721 acres in the SW ¼ of the NE ¼ of Sec. 6, and 148.4422 acres in the SE ¼ of Sec. 6, making a total of 153.7572 acres, more or less, and being subject to the right-of-way of St. Rt. 327 and all valid easements.

Cited bearings are based on magnetic north as observed May 13, 2016.

All iron pins described as being set are 5/8" X 30" with a 1 $\frac{1}{4}$ " plastic I.D. cap stamped "M.P.B. S-6803".

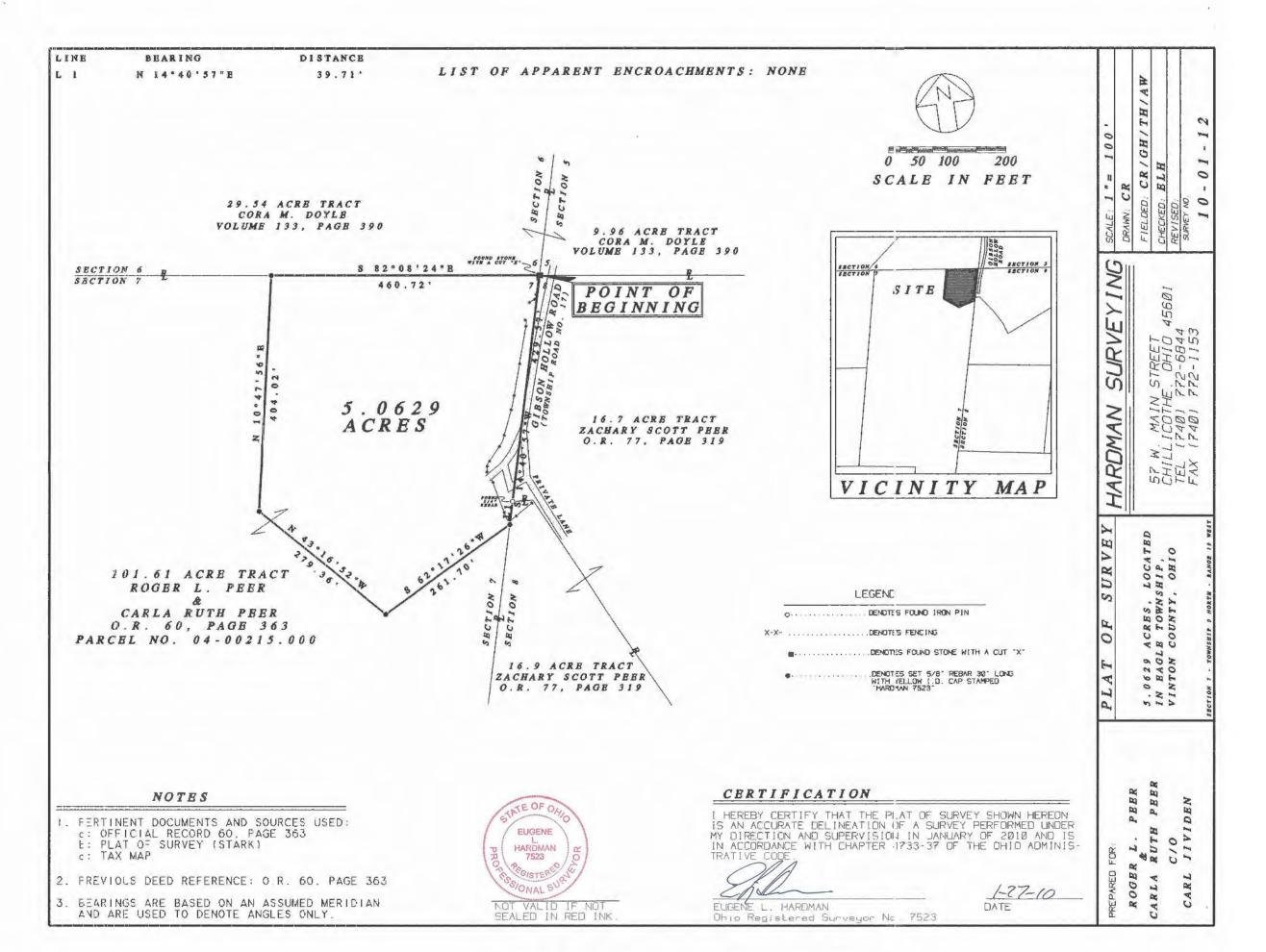
The above description is the result of an actual survey made by Michael P. Berry, Ohio Registered Surveyor No. 6803, from May 13 to June 10, 2016.

APPROVED MATHEMATICALLY
Hocking County Engineer's Office
By: 14 Date: M. 10D. 12Y. 16

MICHAEL P.

BERRY
S.6803

S. 10 A C. 10



SITUATED IN THE NORTHWEST QUARTER OF THE SOUTHWEST QUARTER AND THE SOUTHWEST QUARTER OF THE SOUTHWEST QUARTER OF SECTION 5, T-10N, R-19W AND THE SOUTHEAST QUARTER OF SECTION 6, T-10N, R-19W, SALT CREEK TOWNSHIP, HOCKING COUNTY, STATE OF OHIO. **SCALE** 1"=200" State of Ohio DV 105-655 200 100 200 108.51 State of Ohio DV 105-655 P.O.B., NW cor NW 1/4 SW 1/4 Sec. 5, T-10, R-19 N 14°55'20" E N 08°09'02" E Sonna L. Rothe, Deborah Lucas, 95.92 Connie Miller & Glenna Newberry N 01°22'35" E OR 511-185, OR 494-197 86.74 (T.O.D. OR 507-457) N 04°19'13" W 23.9272 acres +/- total S 86°07'50" W 284,88' total **LEGEND** Joseph Jr. & Mindy Watkins DV 208-553 5/8" X 30 " iron pin w/ 1 1/4" plastic ID cap stamped " MPB S-6803 " set P.O.B. 5/8" X 30" iron pin w/ 1 1/4" plastic ID cap stamped " MPB S-6803 " previously set approximate center creek 1/2" X 30" iron pin w/ 1 " plastic ID cap 1.N 45°42'49" E 154.26' total stamped " S-6053 " found 2.N 28°13'50" E 144.17' total 3.N 10°45'04" E 97.57 State of Ohio concrete monument found 75.99' 4.N 26°39'11" E Point <u>creek</u> REFERENCES 89°37'02" W Current Tax Plats Previous surveys Deeds: as noted N 10°51'40" W 67.63' Aerial Photographs U.S.G.S. Topo Maps Travis Smith OR 213-196 BY STE OF OCH ATE OF APPROVED MATHEMATICALLY Hocking County Engineer's Office By: <u>CW</u> Date: M. & D. 9 Y. 2018 MICHAEL - BERRY * 5-6803

**GISTEREO Note: Cited bearings are based on Magnetic North as observed May, 13, 2016. Surveyed and platted by Plat prepared from an actual survey made on the 22nd day of March, MICHAEL P. BERRY 2018 by OHIO PROFESSIONAL SURVEYOR #6803 €8.9.18 P.O. BOX 1127 LOGAN, OHIO 43138 Michael P. Berry Ohio Professional Surveyor No. 6803 740-385-3279

DESCRIPTION OF 23.9272 ACRE TRACT

Being a part of the tracts of land described in Vol. 494, Pg. 197, and Vol. 511, Pg. 185, Hocking County Official Records, situated in the NW ¼ of the SW ¼ and SW ¼ of SW ¼ of Sec. 5, T-10N, R-19W, and in the SE ¼ of Sec. 6, Salt Creek Twp., T-10N, R-19W, Hocking County, Ohio, and being more particularly described as follows:

Beginning at a State of Ohio concrete monument found on the NW corner of said NW ¼ of the SW ¼ of said Sec. 5;

Thence, with the north line of said NW ¼ of the SW ¼, S 78 degrees 14' 39" E a distance of 872.76 ft. to a State of Ohio concrete monument found;

Thence leaving said north line and with part of the west boundary of the 34.00 Ac. tract transferred to the State of Ohio in Deed Vol. 105, Pg. 655, S 26 degrees 20' 43" W a distance of 189.62 ft. to a point on the northern-most corner of the 28.803 Ac. tract described in Deed Vol. 208, Pg. 553, said point being referenced by a Mead pin found which bears S 73 degrees 43' 50" E a distance of 22.74 ft.;

Thence with the westerly boundary of said 28.803 Ac. tract and primarily within the right-of-way of Arledge Rd. (Twp. Rd. No. 194) the following six (6) courses:

- 1) S 29 degrees 40' 40" W a distance of 384.28 ft. to a Mead pin found;
- 2) S 65 degrees53' 19" W a distance of 196.77 ft. to a Mead pin found;
- 3) N 80 degrees 38' 52" W a distance of 207.80 ft. to a Mead pin found;;
- 4) S 62 degrees 35' 35" W a distance of 216.28 ft. to a Mead pin found;
- 5) S 1 degrees 42' 18" W a distance of 191.40 ft. to a Mead pin found;
- 6) S 66 degrees 41' 48" W a distance of 180.05 ft. to a Mead pin found;

Thence, leaving said Twp road right-of-way and continuing with the westerly boundary of said 28.803 Ac. tract, S 9 degrees 18' 14" E a distance of 312.23 ft. to a Mead pin found on the northeasterly corner of the 2.492 Ac. tract described in O.R Vol. 213, Pg. 196;

Thence with the northerly boundary of said 2.492 Ac. tract the following two (2) courses:

- 1) N 89 degrees 37' 02" W a distance of 105.54 ft. to an iron pin previously set;
- 2) S 46 degrees 00' 07" W, passing an iron pin previously set at 186.74 ft., and passing a point on the east line of Sec. 6 at 61.26 ft., going a total distance of 226.74 ft. to a point in the center of St. Rt. 327;

Thence, with the centerline of said State route, N 10 degrees 51' 40" W a distance of 67.63 ft. to a point; Thence leaving St. Rt. 327 and with the approximate centerline of a small creek and primarily within the right-of-way of Twp. Rd. No. 194 (Arledge Rd.) the following four (4) courses:

- 1) N 45 degrees 42' 49" E, passing an iron pin set at 40.81 ft., going a total distance of 154.26 ft. to a point;
- 2) N 28 degrees 13' 50" E, passing a point on the west line of Sec. 5 at 104.31 ft., going a total distance of 144.17 ft. to a point;
- 3) N 10 degrees 45' 04" E a distance of 97.57 ft. to a point;
- 4) N 26 degrees 39' 11" E a distance of 75.99 ft. to a Mead pin found on the western-most corner of said 28.803 Ac. tract;

Thence leaving said 28.803 Ac. tract and with new lines the following two (2) courses:

- 1) N 13 degrees 55' 56" W, passing a point on the east line of Sec. 6 at 81.56 ft., going a total distance of 314.33 ft. to an iron pin set;
- 2) S 86 degrees 07' 50" W, passing an iron pin set at 248.48 ft., going a total distance of 284.88 ft. to a point in the center of St. Rt. 327;

Thence with the centerline of said State route the following Eight (8) courses:

- 1) N 9 degrees 58' 59" W a distance of 195.12 ft. to a point;
- 2) N 8 degrees 12' 24" W a distance of 166.15 ft. to a point;
- 3) N 4 degrees 19' 13" W a distance of 85.48 ft. to a point;
- 4) N 1 degrees 22' 35" E a distance of 86.74 ft. to a point;
- 5) N 8 degrees 09' 02" E a distance of 95.92 ft. to a point;
- 6) N 14 degrees 55' 20" E a distance of 95.60 ft. to a point;
- 7) N 19 degrees 50' 02" E a distance of 81.41 ft. to a point;
- 8) N 22 degrees 45' 41" E a distance of 108.51 ft. to a point on the north line of said SE ¼ of Sec. 6;

Thence leaving St. Rt. 327 and with said north line, S 79 degrees 38' 23" E, passing an iron pin set at 25.00 ft., going a total distance of 489.64 ft. to the place of beginning, containing 13.9186 acres in Sec. 5 and 10.0086 acres in Sec. 6, making a total of 23.9272 acres, more or less, and being subject to the rights-of-way of Twp. Rd. 194, St. Rt. 327, and all valid easements.

Cited bearings are based on Magnetic North as observed May 13, 2016.

All iron pins described as being set or previously set are 5/8" X 30" with a 1 1/4" plastic I.D. cap stamped "M.P.B. S-6803".

All Mead pins described as being found are ½" with a 1" plastic I.D. cap stamped "S-6053".

The above description is the result of an actual survey made by Michael P. Berry, Ohio Registered Surveyor No. 6803, on March 22, 2018.

APPROVED MATHEMATICALLY
Hocking County Engineer's Office
By: (//V Data: M. 8 D. 9 Y. 2018

Michael P. Berry #6803

Michael P. Berry #6803

Michael P. Berry #6803

DESCRIPTION OF 3.6786 ACRE TRACT

Being a part of the tracts of land described in Vol. 494, Pg. 197, and Vol. 511, Pg. 185, Hocking County Official Records, situated in the SW ¼ of the SW ¼ and the NW ¼ of the SW ¼ of Sec. 5, T-10N, R-19W, and in the SE ¼ of Sec. 6, Salt Creek Twp., T-10N, R-19W, Hocking County, Ohio, and being more particularly described as follows:

Beginning at a point on the west line of said Sec. 5 from which a State of Ohio concrete monument found on the NW corner of the NW ¼ of the SW ¼ of Sec. 5 which bears N 10 degrees 29' 40" E a distance of 1028.37 ft.;

Thence, with a new line, S 13 degrees 55' 56" E a distance of 81.56 ft. to a Mead pin found on the western-most corner of the 28.803 Ac. tract described in Deed Vol. 208, Pg. 553;

Thence with new lines along the approximate center of a small creek and primarily within the right-of-way of Twp. Rd. No. 194 (Arledge Rd.) the following four (4) courses:

- 1) S 26 degrees 39' 11" W a distance of 75.99 ft. to a point;
- 2) S 10 degrees 45' 04" W a distance of 97.57 ft. to a point;
- 3) S 28 degrees 13' 50" W, passing a point on the east line of Sec. 6 at 39.86 ft., going a total distance of 144.17 ft. to a point;
- 4) S 45 degrees 42' 49" W, passing an iron pin set at 113.45 ft., going a total distance of 154.26 ft. to a point in the center of St. Rt. 327;

Thence with the centerline of said State route the following two (2) courses:

- 1) N 10 degrees 51' 40" W a distance of 548.48 ft. to a point;
- 2) N 9 degrees 58' 59" W a distance of 147.94 ft. to a point;

Thence leaving St. Rt. 327 and with new lines the following two (2) courses:

- 1) N 86 degrees 07' 50" E, passing an iron pin set at 36.40 ft., going a total distance of 284.88 ft. to an iron pin set;
- 2) S 13 degrees 55' 56" E a distance of 232.77 ft. to the place of beginning, containing 0.1005 acre in Sec. 5 and 3.5781 acres in Sec. 6, making a total of 3.6786 acres, more or less, and being subject to the rights-of-way of Twp. Rd. No. 194, St. Rt. 327, and all valid easements.

Cited bearings are based on the magnetic North as observed May 13, 2016.

All iron pins described as being set are 5/8" X 30" with a 1 1/4" plastic I.D. cap stamped "M.P.B. S-6803".

All Mead pins described as being found are ½" with 1" plastic I.D cap stamped "S-6053". The above description is the result of an actual survey made by Michael P. Berry, Ohio Registered Surveyor No. 6803, on March 22, 2018.

munimum)

BERRY

APPROVED MATHEMATICALLY

Hocking County Engineer's Office

By: W Dats: M. 8 D. 9 Y. 2018

Michael P. Berry

#6803



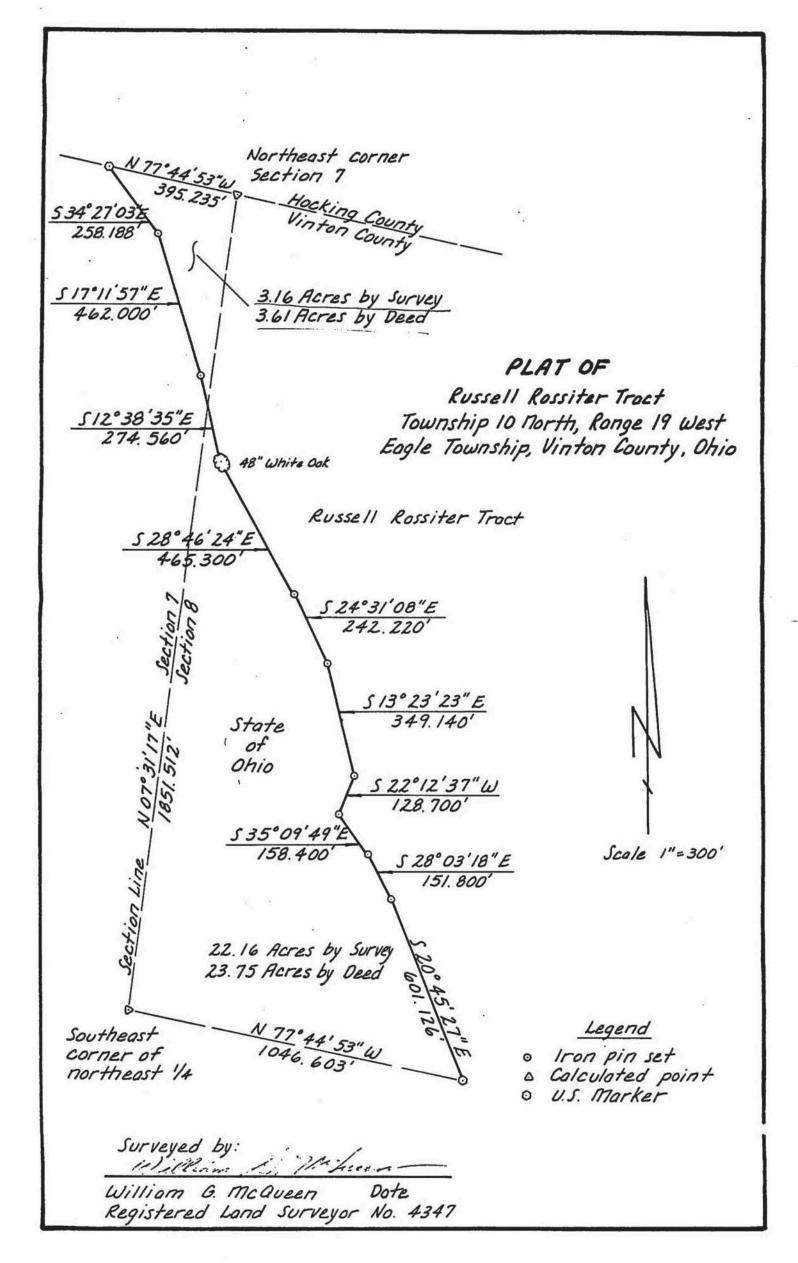
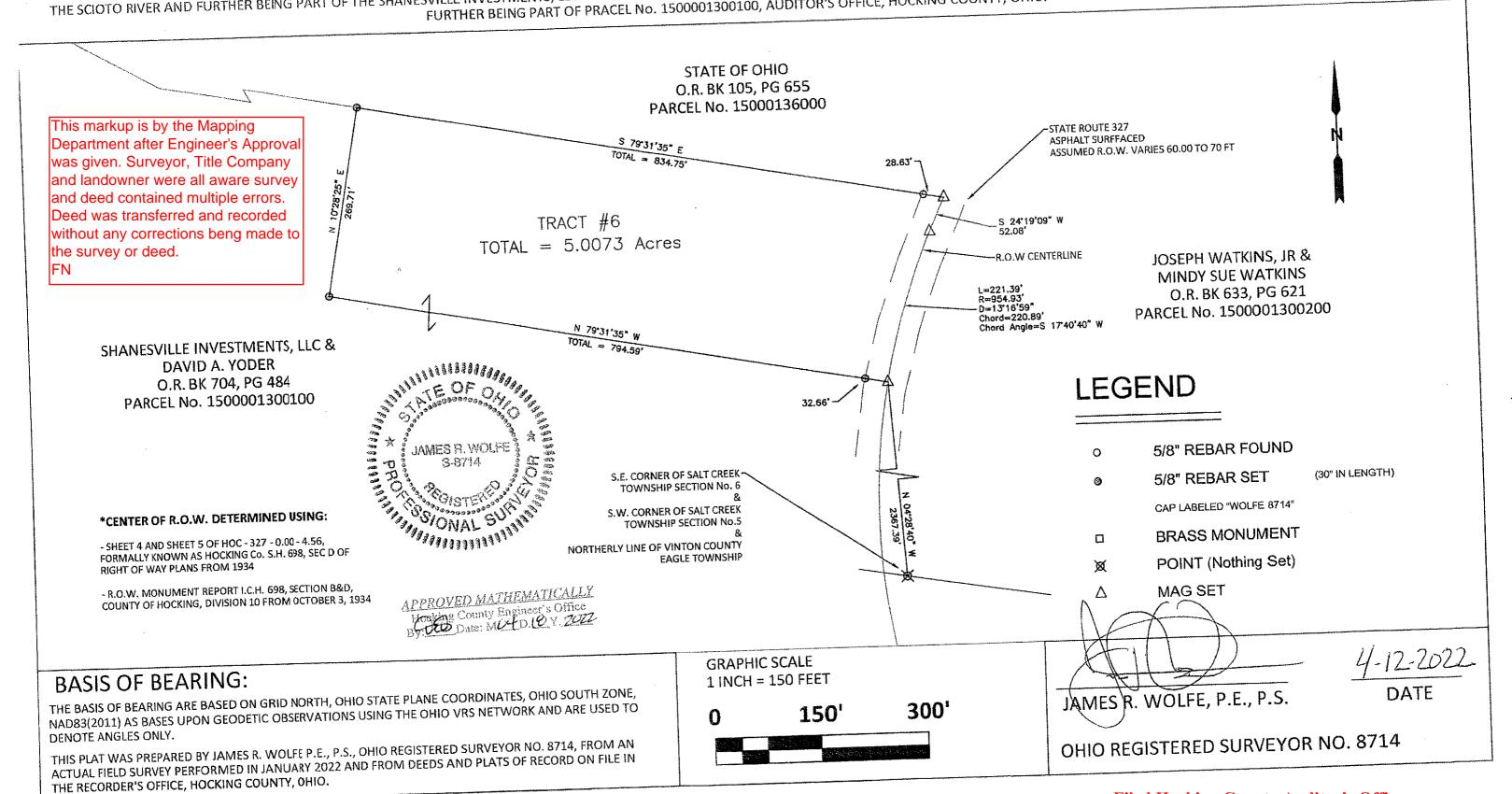


EXHIBIT OF A 5.0073 ACRE TRACT (TRACT #6)

SITUATE IN THE STATE OF OHIO, COUNTY OF HOCKING, TOWNSHIP OF SALT CREEK, ALSO BEING PART OF THE SOUTHEAST QUARTER OF SECTION No. 6, TOWNSHIP 10 NORTH, RANGE 19 WEST OF THE CONGRESS LANDS EAST OF THE SCIOTO RIVER AND FURTHER BEING PART OF THE SHANESVILLE INVESTMENTS, LLC AND DAVID A. YODER PROPERTY BY DEED OF OFFICIAL RECORD BOOK 704, PAGE 484, RECORDER'S OFFICE, HOCKING COUNTY, OHIO AND FURTHER BEING PART OF PRACEL No. 1500001300100, AUDITOR'S OFFICE, HOCKING COUNTY, OHIO.



Filed Hocking County Auditor's Office Frank Nelson April 27, 2022

April 27, 2022

DESCRIPTION OF A

5.0073 ACRE TRACT, TRACT #6 (SPLIT)

SALT CREEK TOWNSHIP

HOCKING COUNTY, OHIO

Situate in the State of Ohio, County of Hocking, Township of Salt Creek, also being part of the Southeast Quarter of Section No. 6, Township 10 North, Range 19 West of the Congress Lands East of the Scioto River and further being part of the Shanesville Investments, LLC and David A. Yoder property by Deed of Official Record Book 704, Page 484, Recorder's Office, Hocking County, Ohio and further being part of Parcel No.1500001300100, Auditor's Office, Hocking County, Ohio and being more particularly bounded and described as follows:

Commencing for reference at a Point marking the Southeast Corner of Salt Creek Township Section No. 6, said Point also being the Southwest corner of Salt Creek Township Section No. 5, said Point also being on the Northerly Line of Vinton County Eagle Township;

Thence North 04°28'40" West a distance of 2367.39 FT to a Mag Nail (Set) on the Centerline of Right of Way of Ohio State Route 327 (Asphalt Surfaced, Assumed Right of Way Width of the West side of Ohio State Route 327 is 30.00 FT, Total Right of Way Width Varies 60.00 FT to 70.00 FT), said Mag Nail (Set) also being on the Westerly Line of the Joseph Watkins Jr. and Mindy Sue Watkins property recorded in Official Record Book 633, Page 621, Recorder's Office, Hocking County, Ohio, said Mag Nail (Set) also being on the Easterly Line of the Shanesville Investments, LLC and David A. Yoder property, said Mag Nail (Set) also being the TRUE PLACE OF BEGINNING of the herein described tract of land;

Thence North 79°31'35" West a distance of 794.59 FT across the Shanesville Investments, LLC and David A. Yoder property, passing a Iron Pin (Set) at 32.66 FT, to a Iron Pin (Set);

Thence North 10°28'25" East a distance of 269.71 FT across the Shanesville Investments, LLC and Daivd A. Yoder property to a Iron Pin (Set), said Iron Pin (Set) also being on the Southerly Line of the State of Ohio property recorded in Official Deed Volume 105, Page 655, Recorder's Office, Hocking County, Ohio, said Iron Pin (Set) also being on the Northerly Line of the Shanesville Investments, LLC and David A. Yoder property:

Thence South 79°31'35" East a distance of 834.75 FT along the Southerly Line of the State of Ohio property, along the Northerly Line of the Shanesville Investments, LLC and David A. Yoder property, passing a 5/8" Iron Pin Stamped "MPB S-6803" (Found) at 806.12 FT to a Mag Nail (Set) on the Centerline of Right of Way of Ohio State Route 327, said Mag Nail (Set) being the Northwesterly Corner of the Joseph Watkins Jr. and Mindy Sue Watkins property, said Mag Nail (Set) also being the Northeasterly Corner of the Shanesville Investments, LLC and David A. Yoder property;

Thence South 24°19'09" West a distance of 52.08 FT along the Centerline of Right of Way of Ohio State Route 327, along the Westerly Line of the Joseph Watkins Jr. and Mindy Sue Watkins property, along the Easterly Line of the Shanesville Investments, LLC and David A. Yoder property to a Mag Nail (Set);

Thence 221.39 FT on a Curve to the Left, along the Center of Right of Way of Ohio State Route 327, along the Westerly Line of the Joseph Watkins, JR and Mindy Sue Watkins property, along the Easterly Line of the Shanesville Investments, LLC and David A. Yoder property with a Radius of 954.93 FT and with a Chord of which bears South 17°40'40" West, 220.89 FT to the TRUE PLACE OF BEGINNING containing 5.0073 ACRES more or less, subject to all easements, restrictions, and rights-of-way or record.

The bearings described herein are based on Grid North, Ohio State Plane Coordinates, Ohio South Zone, NAD83(2011) as based upon geodetic observations using the Ohio VRS network and are used to denote angles only. All Iron Pins set are 5/8" O.D. Rebar, 30 inches in length with pink plastic identification caps labeled "WOLFE 8714".


This description was prepared by James R. Wolfe, P.E., P.S., Ohio Registered Surveyor No. 8714, from an actual field survey of the premises made in January 2022 and also from deeds and plats of record, Recorder's Office, Hocking County, Ohio.

James R. Wolfe

Ohio Registered Surveyor No. 8714

APRIL 12, 2022

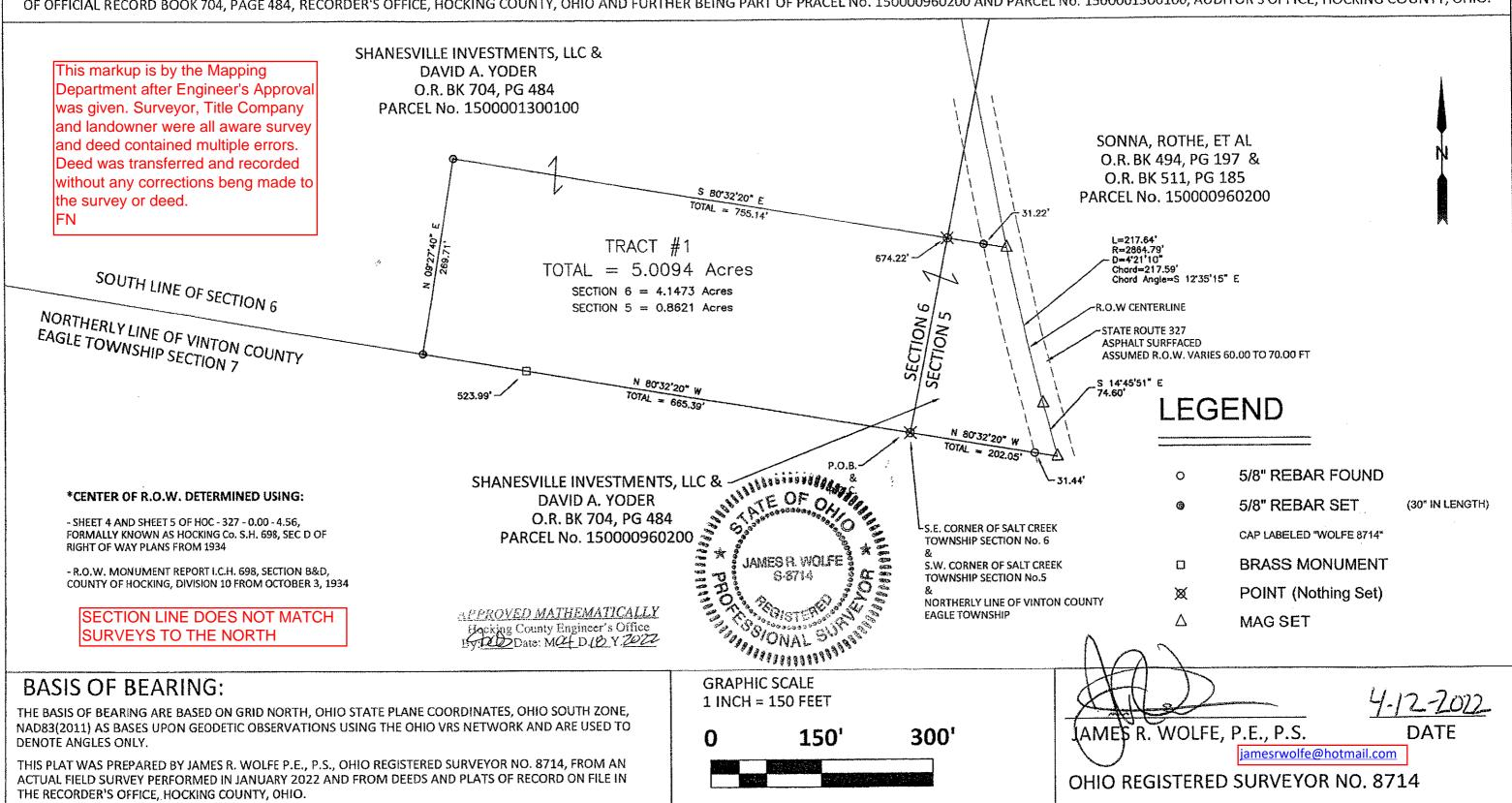
Date



APPROVED MATHEMATICALLY
Hacking County Engineer's Office
BY DEED Date: MCHD @ Y ZOZZ

EXHIBIT OF A 5.0094 ACRE TRACT (TRACT #1)

SITUATE IN THE STATE OF OHIO, COUNTY OF HOCKING, TOWNSHIP OF SALT CREEK, ALSO BEING PART OF THE SOUTHWEST QUARTER OF THE SOUTHWEST QUARTER OF SECTION No. 5 AND BEING PART OF THE SOUTHEAST QUARTER OF SECTION No. 6, TOWNSHIP 10 NORTH, RANGE 19 WEST OF THE CONGRESS LANDS EAST OF THE SCIOTO RIVER AND FURTHER BEING PART OF THE SHANESVILLE INVESTMENTS, LLC AND DAVID A. YODER PROPERTY BY DEED OF OFFICIAL RECORD BOOK 704, PAGE 484, RECORDER'S OFFICE, HOCKING COUNTY, OHIO AND FURTHER BEING PART OF PRACEL No. 150000960200 AND PARCEL No. 1500001300100, AUDITOR'S OFFICE, HOCKING COUNTY, OHIO.



DESCRIPTION OF A

5.0094 ACRE TRACT, TRACT #1 (SPLIT) SALT CREEK TOWNSHIP

HOCKING COUNTY, OHIO

Situate in the State of Ohio, County of Hocking, Township of Salt Creek, also being part of the Southwest Quarter of the Southwest Quarter of Section No. 5 and being part of the Southeast Quarter of Section No. 6, Township 10 North, Range 19 West of the Congress Lands East of the Scioto River and further being part of the Shanesville Investments, LLC and David A. Yoder property by Deed of Official Record Book 704, Page 484, Recorder's Office, Hocking County, Ohio and further being part of Parcel No. 15000960200 and Parcel No. 1500001300100, Auditor's Office, Hocking County, Ohio and being more particularly bounded and described as follows:

Commencing for reference at a Point marking the Southeast Corner of Salt Creek Township Section No. 6, said Point also being the Southwest corner of Salt Creek Township Section No. 5, said Point also being on the Northerly Line of Vinton County Eagle Township, said Point also being the TRUE PLACE OF BEGINNING of the herein described tract of land;

Thence North 80°32'20" West a distance of 665.39 FT along the Southerly Line of Salt Creek Township Section No.6, along the Northerly line of Vinton County Eagle Township Section No. 7, along the Southerly Line of the Shanesville Investments, LLC and David A. Yoder property, passing a State of Ohio Concrete Monument With A Bronze Disc at 523.99 FT to an Iron Pin (Set);

Thence North 09°27'40" East a distance of 269.71 FT across the Shanesville Investments, LLC and David A. Yoder property to a Iron Pin (Set);

Thence South 80°32'20" East a distance of 753.93 FT across the Shanesville Investments, LLC and David A. Yoder property, passing the East Line of Section No. 6 and West Line of Section No. 5 North and South at 674.22 FT, passing a Iron Pin (Set) at 723.92 FT to a Mag Nail (Set) on the Centerline of Right of Way of Ohio State Route 327 (Asphalt Surfaced, Assumed Right of Way Width of West Side of Ohio State Route 327 of 30.00 FT, Total Right of Way Varies 60.00 FT to 70.00 FT), said Mag Nail (Set) also being on the westerly line of the Sonna, Rothe, ET AL property recorded in Official Record Book 494, Page 197 and Official Record Book 511, Page 185, Recorder's Office, Hocking County, Ohio, said Mag Nail (Set) also being on the Easterly Line of the Shanesville Investments, LLC and David A. Yoder property;

Thence 217.64 FT on a Curve to the Left, along the Center of Right of Way of Ohio State Route 327, along the Westerly Line of the Sonna, Rothe, ET AL property, along the Easterly Line of the Shanesville Investments, LLC and David A. Yoder property with a Radius of 2864.79 FT and with a Chord of which bears South 12°35'15" East, 217.59 FT to a Mag Nail (Set);

Thence South 14°45'51" East a distance of 74.60 FT along the Center of Right of Way of Ohio State Route 327, along the Westerly Line of the Sonna Rothe, ET AL property, along the Easterly Line of the Shanesville Investments, LLC and David Yoder property to a Mag Nail (Set) on the Centerline of Ohio State Route 327, said Mag Nail (Set) also being on the Southerly Line of Section No. 5, said Mag Nail (Set) also being on the Northerly Line of Vinton County Eagle Township Section No. 8, said Mag Nail (Set) also being the Southwesterly Corner of the Sonna Rothe, ET AL property, said Mag Nail (Set) also being the Southeasterly Corner of the Shanesville Investments, LLC and David Yoder property;

Thence North 80°32'20" East a distance of 202.05 FT along the Southerly Line of Section No. 5, along the Northerly Line of Vinton County Eagle Township Section No. 8, passing a 5/8" Iron Pin Stamped "MPB S-6803" (Found) at 31.44 FT to the TRUE PLACE OF BEGINNING containing 5.0094 ACRES more or less, subject to all easements, restrictions, and rights-of-way or record.

In the above described 5.0094 Acre Tract (Tract #1) 0.8621 Acres are Part of Hocking County Auditor Parcel No. 150000960200 of Salt Creek Township Section No. 5 and 4.1473

Acres are Part of Hocking County Auditor Parcel No. 150001300100 of Salt Creek Township Section No. 6.

The bearings described herein are based on Grid North, Ohio State Plane Coordinates, Ohio South Zone, NAD83(2011) as based upon geodetic observations using the Ohio VRS network and are used to denote angles only. All Iron Pins set are 5/8" O.D. Rebar, 30 inches in length with pink plastic identification caps labeled "WOLFE 8714".

This description was prepared by James R. Wolfe, P.E., P.S., Ohio Registered Surveyor No. 8714, from an actual field survey of the premises made in January 2022 and also from deeds and plats of record, Recorder's Office, Hocking County, Ohio.

James R. V

Ohio Registered Surveyor No. 8714

Date

Hosking County Engineer's Office by: Description Date: MO4D 16 Y 2022

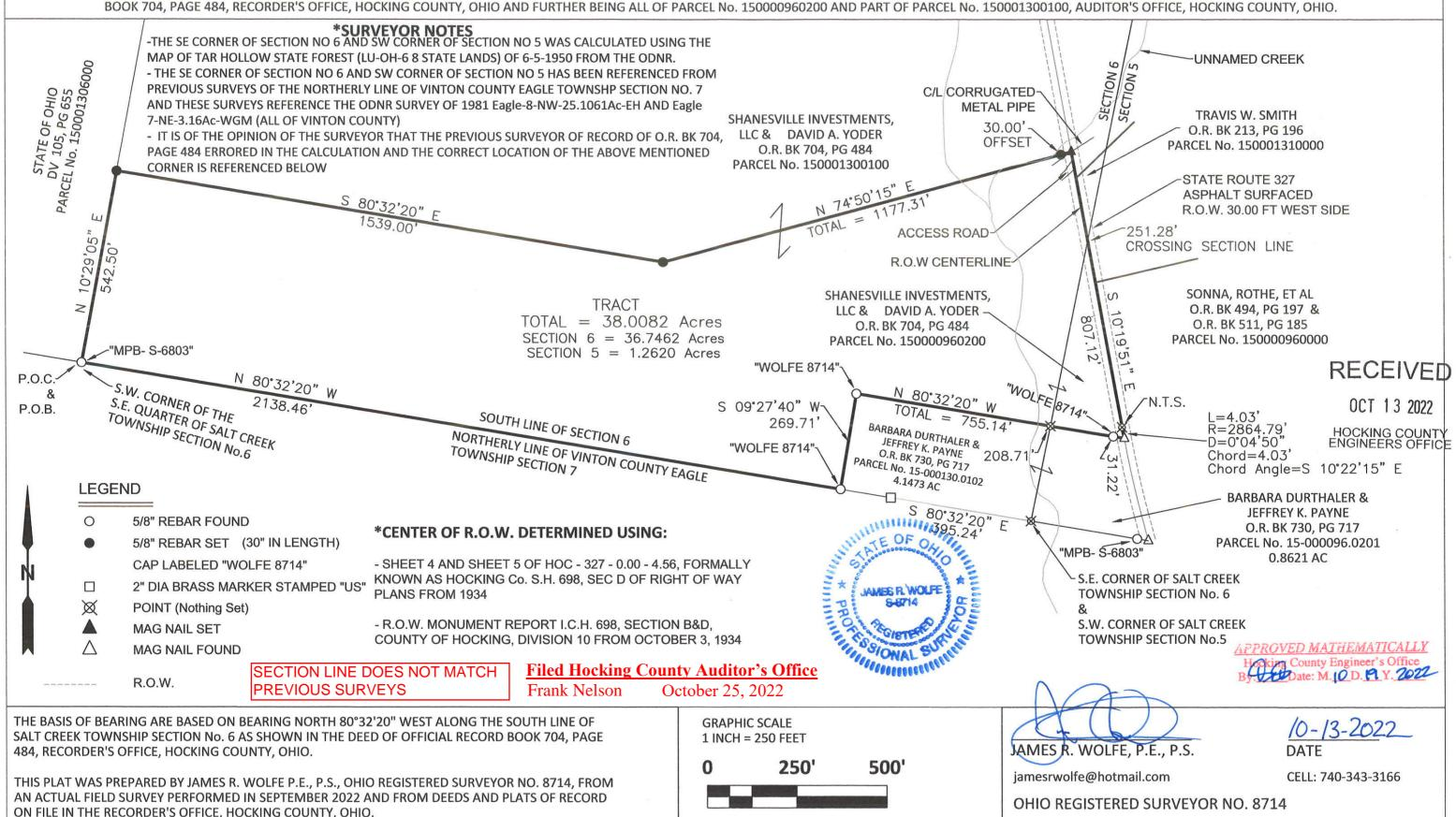
JAMES R. WOLFE S-8714 OS

Filed Hocking County Auditor's Office

April 27, 2022 Frank Nelson

EXHIBIT OF A 38.0082 ACRE TRACT

SITUATE IN THE STATE OF OHIO, COUNTY OF HOCKING, TOWNSHIP OF SALT CREEK, ALSO BEING PART OF THE SOUTHWEST QUARTER OF THE SOUTHWEST QUARTER OF SECTION No.6, TOWNSHIP 10 NORTH, RANGE 19 WEST OF THE CONGRESS LANDS EAST OF THE SCIOTO RIVER AND FURTHER BEING PART OF THE SHANESVILLE INVESTMENTS, LLC AND DAVID A. YODER PROPERTY BY DEED OF OFFICIAL RECORD BOOK 704, PAGE 484, RECORDER'S OFFICE, HOCKING COUNTY, OHIO AND FURTHER BEING ALL OF PARCEL No. 150000960200 AND PART OF PARCEL No. 150001300100, AUDITOR'S OFFICE, HOCKING COUNTY, OHIO.



DESCRIPTION OF A 38.0082 ACRE TRACT SALT CREEK TOWNSHIP HOCKING COUNTY, OHIO

Situate in the State of Ohio, County of Hocking, Township of Salt Creek, also being part of the Southwest Quarter of the Southwest Quarter of Section No. 5 and being part of the Southeast Quarter of Section No. 6, Township 10 North, Range 19 West of the Congress Lands East of the Scioto River and further being part of the Shanesville Investments, LLC and David A. Yoder property by Deed of Official Record Book 704, Page 484, Recorder's Office, Hocking County, Ohio and further being All of Parcel No. 150000960200 and Part of Parcel No. 150001300100, Auditor's Office, Hocking County, Ohio and being more particularly bounded and described as follows:

Commencing for Reference at a Iron Pin (Found) w/ a Yellow ID Cap Stamped "MPB S-6803" marking the Southwest Corner of the Southeast Quarter of Salt Creek Township Section No. 6, said Iron Pin (Found) also being on the Northerly Line of Vinton County Eagle Township Section No. 7, said Iron Pin (Found) also being the Southwesterly Corner of the Shanesville Investments, LLC and David A. Yoder property, said Iron Pin (Found) also being the Southeasterly Corner of the State of Ohio Property Recorded in Deed Volume 105, Page 655, Recorder's Office, Hocking County, Ohio, said Iron Pin (Found) also being the TRUE PLACE OF BEGINNING of the herein described tract of land;

Thence North 10°29'05" East a distance of 542.50 FT along the Westerly Line of the Shanesville Investments, LLC and David A. Yoder property, along the Easterly Line of the State of Ohio property to a Iron Pin (Set);

Thence South 80°32'20" East a distance of 1539.00 FT across the Shanesville Investments, LLC and David A. Yoder property to a Iron Pin (Set);

Thence North 74°50'15" East a distance of 1177.31 FT across the Shanesville Investments, LLC and David A. Yoder property passing a Iron Pin (Set) at 1147.31 FT to a Mag Nail (Set) on the Centerline of Right of Way of Ohio State Route 327 (Asphalt Surfaced, Right of Way Width of West Side of Ohio State Route 327 of 30.00 FT, Total Right of Way Varies 60.00 FT to 70.00 FT), said Mag Nail (Set) also being on the Easterly Line of the Shanesville Investments, LLC and David A. Yoder property, said Mag Nail (Set) also being on the Westerly Line of the Travis W. Smith property Recorded in Official Record Book 213, Page 196, Recorder's Office, Hocking County, Ohio;

Thence South 10°19'51" East a distance of 807.12 FT along the Centerline of Right of Way of Ohio State Route 327, along the Easterly Line of the Shanesville Investments, LLC and David A. Yoder property, along the Westerly Line of the Travis W. Smith property, along the Westerly Line of the Sonna Rothe, ET AL property Recorded in Official Record Book 494, Page 197 and Official Record Book 511, Page 185, Recorder's Office, Hocking County, Ohio, Passing the East Line of Section No. 6 and West Line of Section No. 5 North and South at 251.28 FT to a Point on the Centerline of Right of Way of Ohio State Route 327;

Thence 4.03 FT on a Curve to the Left, along the Center of Right of Way of Ohio State Route 327, along the Westerly Line of the Sonna, Rothe, ET AL property, along the Easterly Line of the Shanesville Investments, LLC and David A. Yoder property with a Radius of 2864.79 FT, with a Chord of which bears South 10°22'15" East, 4.03 FT, with a Delta of 00°04'50" to a Mag Nail (Found), said Mag Nail (Found) also being the Southeasterly Corner of the Shanesville Investments LLC, and David A. Yoder property, said Mag Nail (Found) also being the Northeasterly Corner of the Barbara Durthaler and Jeffrey K. Payne property Recorded in Official Record Book 730, Page 717, Recorder's Office, Hocking County, Ohio;

Thence North 80°32'20" West a distance of 755.14 FT along the Southerly Line of the Shanesville Investments, LLC and David A. Yoder property, along the Northerly Line of the Barbara Durthaler and Jeffrey K. Payne property, passing a Iron Pin w/ a Pink ID Cap Stamped "WOLFE 8714" (Found) at 31.22 FT, passing the Westerly Line of Section No. 5 and the Easterly Line of Section No. 6 at 208.71 FT to a Iron Pin w/ a Pink ID Cap Stamped "WOLFE

8714" (Found), said Iron Pin (Found) also being the Northwesterly Corner of the Barbara Durthaler and Jeffrey K. Payne property;

Thence South 09°27'40" West a distance of 269.71 FT along the Easterly Line of the Shanesville Investments, LLC property, along the Westerly Line of the Barbara Durthaler and Jeffrey K. Payne property to a 5/8" Iron Pin w/ A Pink ID Cap Stamped "WOLFE 8714" (Found), said Iron Pin (Found) also being the Southeasterly Corner of the Shanesville Investments, LLC and David A. Yoder property, said Iron Pin (Found) also being the Southwesterly Corner of the Barbara Durthaler and Jeffrey K. Payne property, said Iron Pin (Found) also being on the Southerly Line of Hocking County Salt Creek Township Section No. 6, Said Iron Pin (Found) also being on the Northerly Line of Vinton County Eagle Township Section No. 7;

Thence North 80°32'20" West a distance of 2138.46 FT along the Southerly Line of Salt Creek Township Section No. 6, along the Northerly Line of Vinton County Eagle Township Section No. 7, along the Southerly Line of the Shanesville Investments, LLC and David A. Yoder property to the **TRUE PLACE OF BEGINNING** containing **38.0082 ACRES** more or less, subject to all easements, restrictions, and rights-of-way or record.

In the above described **38.0082** Acre Tract, **1.2620** Acres are ALL of Hocking County Auditor Parcel No. 150000960200 of Salt Creek Township Section No. 5 and **36.7462** Acres are **PART** of Hocking County Auditor Parcel No. 150001300100 of Salt Creek Township Section No. 6.

The bearings described herein are based on the bearing North 80°32'20" West along the South Line of Salt Creek Township Section No. 6, as shown in the Deed of Official Record Book 704, Page 484, Recorder's Office, Hocking County, Ohio. All Iron Pins set are 5/8" O.D. Rebar, 30 inches in length with 1.25" diameter pink plastic identification caps labeled "WOLFE 8714".

This description was prepared by James R. Wolfe, P.E., P.S., Ohio Registered Surveyor No. 8714, from an actual field survey of the premises made in September 2022 and also from deeds and plats of record, Recorder's Office, Hocking County, Ohio.

James R. Wolfe

Ohio Registered Surveyor No. 8714

Date

Filed Hocking County Auditor's Office

Frank Nelson

October 25, 2022

APPROVED MATHEMATICALLY
Hooking County Engineer's Office
by Date: M. O. D. 19 Y. 2022

RECEIVED

OCT 13 2022

HOCKING COUNTY ENGINEERS OFFICE