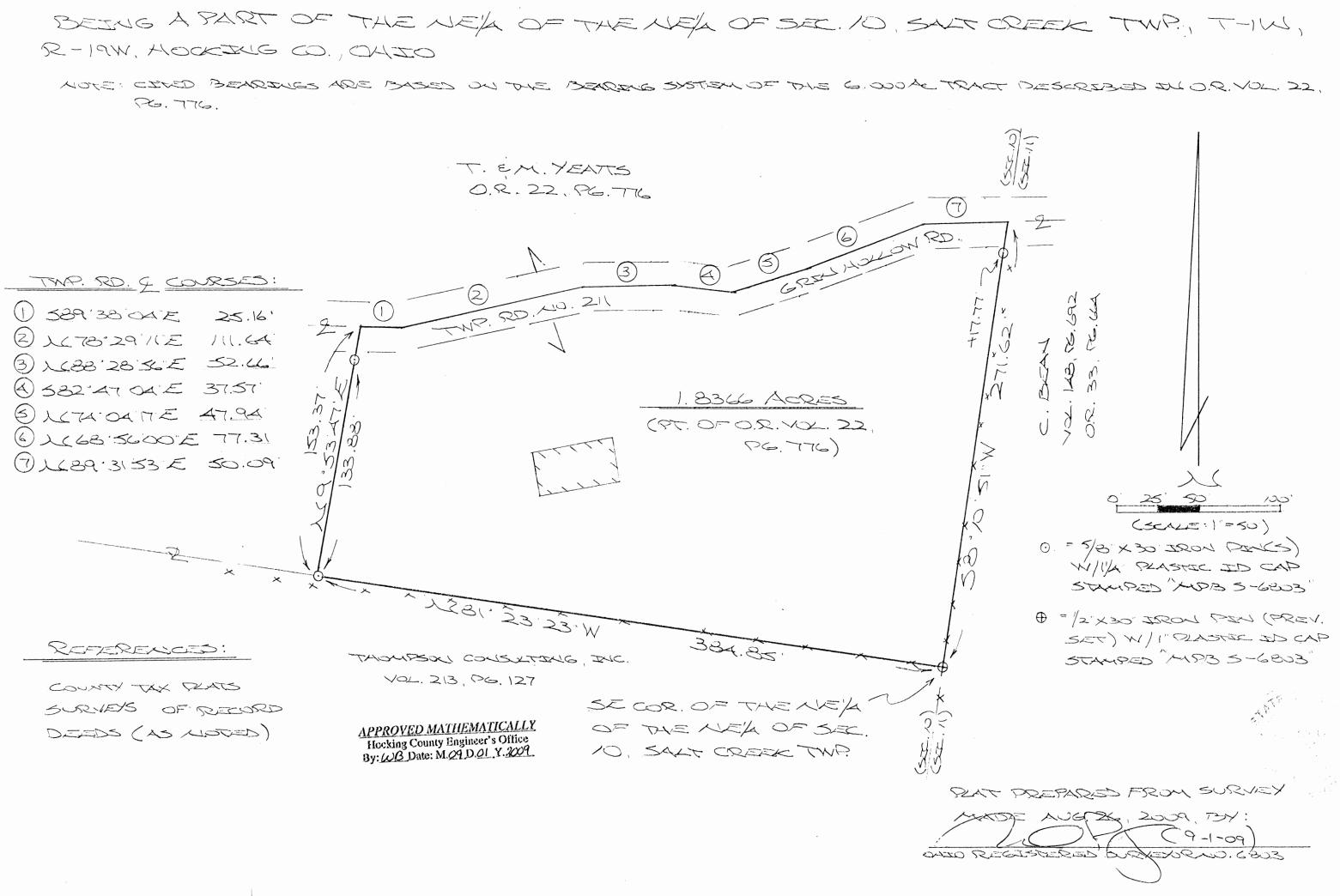
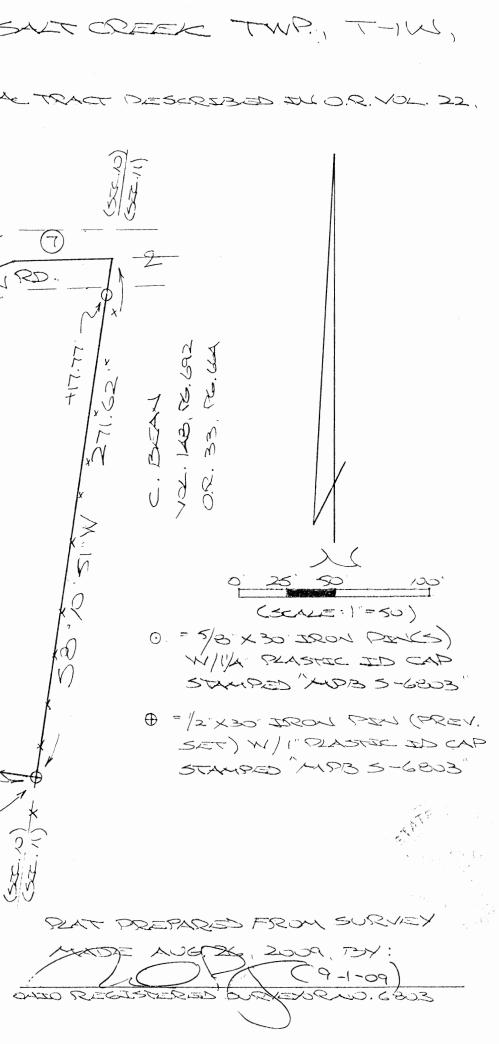
PG. 776.





DESCRIPTION OF SURVEY FOR MR. & MRS. THOMAS YEATTS

Being a part of the 6.000 Ac. tract described in Vol. 22, Pg. 776, Hocking Co. Official Records, situated in the NE ¼ of the NE ¼ of Sec. 10, Salt Creek Twp., T-11N, R-19W, Hocking Co., Ohio, and being more particularly described as follows:

Beginning at an iron pin previously set on the SE corner of said NE ¼ of the NE ¼;

Thence, with the south line of said quarter-quarter section, N 81 degrees 23' 23" W a distance of 384.85 ft. to an iron pin set;

Thence, with a new line, N 9 degrees 53' 47" E, passing an iron pin set at 133.88 ft., going a total distance of 153.37 ft. to a point in the center of Twp. Rd. 211 (Grin Hollow Rd.);

Thence with the centerline of said Twp. road the following seven (7) courses:

- 1) S 89 degrees 38' 04" E a distance of 25.16 ft. to a point;
- 2) N 78 degrees 29' 11" E a distance of 111.64 ft. to a point;
- 3) N 88 degrees 28' 56" E a distance of 52.66 ft. to a point;
- 4) S 82 degrees 47' 04" E a distance of 37.57 ft. to a point;
- 5) N 74 degrees 04' 17" E a distance of 47.94 ft. to a point;
- 6) N 68 degrees 56' 00" E a distance of 77.31 ft. to a point;
- 7) N 89 degrees 31' 53" E a distance of 50.09 ft. to a point on the east line of Sec. 10;

Thence, with said east line, S 8 degrees 10' 51" W, passing an iron pin set at 17.77 ft., going a total distance of 271.62 ft. to the place of beginning, containing 1.8366 acres, more or less, and being subject to the right-of-way of Twp. Rd. 211 and all valid easements.

Cited bearings are based on the bearing system of the 6.000 Ac. tract described in O.R. Vol. 22, Pg. 776.

All iron pins described as being set are 5/8" X 30" with a 1 ¼" plastic I.D. cap stamped "M.P.B. S-6803".

All iron pins described as being previously set are $\frac{1}{2}$ " X 30" with a 1" plastic I.D. cap stamped M.P.B. S-6803".

The above description is the result of an actual survey made by Michael P. Berry, Ohio Registered Surveyor No. 6803, on Aug. 26, 2009.

APPROVED MATHEMATICALLY Hecking County Engineer's Office By: WB Date: M 09 D. 01, Y. 2009

Michael P. Berry **#680**

5.00 AL. William R. Shaw & Associates, Inc. 63 WEST MAIN STREET LOGAN OHIO 43138 CONSULTING ENGINEERS & SURVEYORS (614) 385-4349 WILLIAM R. SHAW, P.E., P.S. BEING A PART OF THE NORTHWEST QUARTER OF THE NORTHEAST QUARTER OF SECTION 10, T-11-N, R.19-W, SALT CREEK TOWNSHIP, HOCKING COUNTY, OHIO T, P. D. PROPERTIES SECTION 3 87° 12' 29"E SECTION ID 446.69' 20% 760.98 Twp RA NORTHEAST CORNER OF THE NORTHWEST No. QUARTER OF THE H. E MARY RUTH MOORE 144-609 NORTHEAST QUARTER 2 OF SECTION 10, 466.69 MOORE T-11-N, R.19.W, APPROY . SALT CREEK TWP, LOCATION Y) g 439.04 5,000 ACRES = : ġ MARY ω, 0 J 15 3 2 Ĵ r ン Ĵ m ALBERT BERT 47. F 50 IND 0 3 LEGEND S O=5/B'IRON PIN W/J.D. CAP SET · = POINT 466.69' REFERENCES N 87° 12' 29" 41 TAX MAPS DEEDS AS NOTED ALBERT H. & MARY RUTH MOORE 144-609 BASIS OF BEARINGS ASSUMED SECTION LINE TO BE 5 87.12' 29" E .

Approved - Mathematically Hocking County Auditor's Office By <u>44</u>_____Date <u>5-14-87</u>

> PLAT PREPARED FROM A SURVEY MADE ON MAY 13 ++ , 1987, BY:

Salt Creek 10

OHIO PROFESSIONAL SURVEYOR NO. 4650

William R. Shaw & Associates, Inc.

CONSULTING ENGINEERS & SURVEYORS WILLIAM R. SHAW, P.E., P.S. 63 WEST MAIN STREET LOGAN OHIO 43138 (614) 385-4349

Description of Survey for Albert Moore

Being a part of a tract of land last transferred to Albert H. and Mary Ruth Moore as recorded in Deed Book 144 at page 609, Hocking County Recorder's Office, said tract being a part of the northwest quarter of the northeast quarter of Section 10, T-11-N, R-19-W, Salt Creek Township, Hocking County, State of Ohio, and being more particularly described as follows:

Beginning at a point on the north line of Section 10, T-11-N, R-19-W, from which the northeast corner of the northwest quarter of the northeast quarter of Section 10 bears South 87 12' 29" East a distance of 760.98 feet;

Thence leaving the section line, South 2 47' 31" West, passing a 5/8" iron pin with I.D. cap set at 27.65 feet, going a total distance of 466.69 feet to a 5/8" iron pin with I.D. cap set;

Thence North 87 12' 29" West a distance of 466.69 feet to a 5./8" iron pin with I.D. cap set;

Thence North 2 47' 31" East a distance of 466.69 feet to a 5/8" iron pin with I.D. cap set on the north line of said section;

Thence with the section line, South 87 12' 29" East a distance of 466.69 feet to the place of beginning, containing 5.000 acres, more or less, subject to the right of way of Township Roads No. 211 and No. 502, and all easements of record.

The bearings used assumed the north line of Section 10 to be South 87 12' 29" East, and are to be used for the determination of angles only.

The above description was prepared from a survey made on May 13th, 1987, by William R. Shaw, Ohio Professional Surveyor No. 6650.

Approved - Mathematically Hocking County Auditor's Office Date 5-14-87

William R Shaw

Salt Creek 10 2.00 Ac. BEING A PART OF THE SW/4 OF THE SE'/A OF SEC. 10, J-11N, R-JAW, SALT CREEK TWP, HOCKING CO., OHIO G. PAXTON YOL. 64 AG. 594 NOTE: CITED BEARINGS ARE ROTATED TO A PREVIOUS SURLIEY AND ADE 2.00 ACRES FOR THE DETERMENTION OF ANGLES ONLY. (PT. OF VOL. 168 FG. 275) HEALTH DEPT. APPROV REGULATIONS WAI NAR! PENDING HEAD L.E. HOEY へ VOL.168 PG. 275 SCALE:)"= 100' 100 0 = IRON PIN(s) W/J.D. CAP q 00.80.ND.11 · ANE (F) M. STUMP VOL. 126 PG. 50 D. YAN CUREN JB" SUGAR TREE STUMP 102.176 85.622 REFERENCES: COUNTY TAX PLATS 1830 AKAT RECORDS I HEREBY DECLARE THIS PLAT TO BEA. SURVEYS OF RECORD TRUE AND ACCURATE REPORTENTATION OF DEEDS (AS NOTED THE PREMISES SHOWN HEREON AS DETER-ON FLAT) MINED BY AN ACTUM. SURVEY MADE UNDER MY DIRECT SUPERVISION ON THE 22." DAY OF JULY, 1983. EVEYDEND.6803 OUTO REGISTERED SI APPROVED LOGAN-HOCKING COUNTY SW COR. OF THE SELL HEALTH DEPT. OF SEC. XO, SALT CREEK Date 11-22-83 JWP.

DESCRIPITION OF SURVEY FOR PAUL MILLER

Situated in the SW ¼ of the SE ¼ ofSec. 10, Salt Creek Twp., T-lIN R-19W and being a part of a 4.0024 acre tract as recorded in the Hocking County Deed Records in Vol. 168, . Pg. 275 and being more particularily described as follows:

Beginning, for reference, at an 18" sugar tree stump found on the west line of said 4.0024 acre tract from which a point in the center of Co. Rd. No. 11 found by previous survey to be the SW corner of the SE $\frac{1}{4}$ of said Sec. 10, Salt Creek Twp., bears S 10^o 59' 37" W 473.87 ft.;

Thence, with the west line of said 4.0024 acre tract, N 8° 28' 31" E 524.49 ft. to an iron pin set with an attached identification cap, said pin being the principal place of beginning for the tract herein described;

Thence, continuing with the west line of said 4.0024 acre tract, N 8^o 28' 31" E 297.61 **ft. to an axle found on the most northerly corner of said 4.0024 acre tract;**

Thence, with the east line of said 4.0024 acre tract, S 31° 03' 54" E, passing an iron pin set with an attached identification cap at 660.13 ft., going a total distance of 678.63 ft. to a point in the center of Co. Rd. No. 11;

Thence, with the center line of Co. Rd. No. 11 S 61⁰ 23' 23" W 161.50 ft. to a point;

Thence, leaving the center line of said Co. Rd. No. 11, N 19^o 41' 14" W passing an iron pin set with an attached identification cap at 17.60 ft., going a total distance of 221.31 ft. to an iron pin set with at attached identification cap;

Thence, N 48° 44' 22" W 236.40 ft. to the principal place of beginning, containing 2.00 acres and being subject to the right-of-way of Co. Rd. No. 11 and all easements of record.

The above description was prepared from a survey made by Michael P. Berry, Ohio Registered Surveyor No. 6803, on July 22, 1983.

Citied bearings are rotated to a previous survey and are for the determination of angles only.

Approved - Mathematically Hocking County Engineer's office Date 7-29-83

19

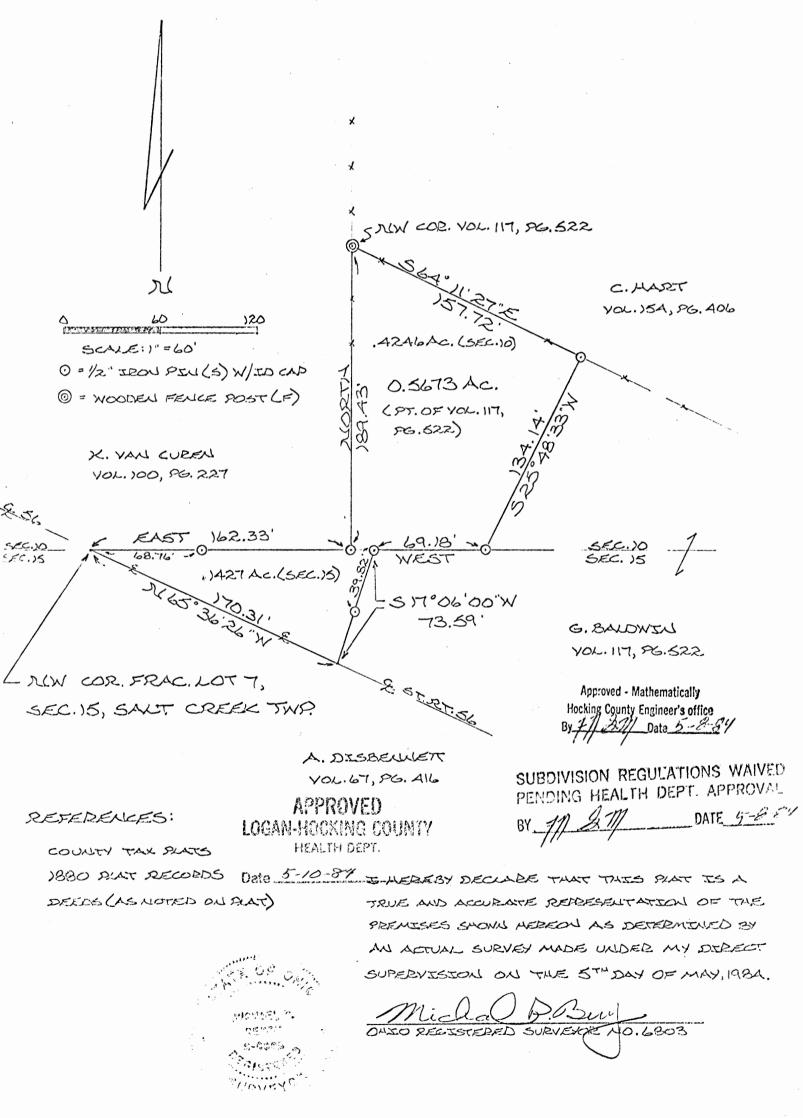
SUBDIVISION REGULATIONS WAIVED PENDING HEALTH DEPT. APPROVAL 7-29-83 DATE

APPROVED LOGAN-HOCKING COUNTY HEALTH DEPT. Date 11-29-83

6803 Ρ. Berry

Salt Creek 10+15 BEILIG A PART OF THE SW/A OF SEC. 10 AND A PA OF FRAC. LOT 7 OF SEC. 15 OF SALT CREEK TWP., T-MN, R-19W, HOCKING CO., OHIO

NOTE BEARINGS ARE BASED ON THE NORTH LINE OF SEC. 15 AS RUNNING DUE EAST WEST



DESCRIPTION OF SURVEY FOR JOE BALDWIN

Being a part of a tract of land described in Vol. 117, Pg. 522, Hocking Co. Deed
Records, situated in the SW¼ of Sec. 10 and in Frac. Lot 7 of Sec. 15 of Salt Creek
Twp., T-11N, R-19W, Hocking Co., Ohio, and being more particulary described as follows:
Beginning at the intersection of the centerline of St. Rt. 56 and the North line
of said Sec. 15, said point being the NW corner of Frac. Lot 7 of said Sec. 15;
Thence, with the North line of Sec. 15, East, passing an iron pin set at 68.76 ft.,

going a total distance of 162.33 ft. to an iron pin set;

Thence, with the west line of a 1.0 acre tract described in Vol. 117, Pg. 522, North a distance of 189.43 to a wooden fence post found on the NW corner of said 1.0 acre tract;

Thence, with the North line of said 1.0 acre tract, S 64⁰ 11' 27" E a distance of 157.72 ft. to an iron pin set;

Thence, leaving the North line of said 1.0 acre tract, S 25° 48' 33" W a distance of 134.14 ft. to an iron pin set on the North line of said Sec. 15;

Thence, with the North line of Sec. 15, West a distance of 69.18 ft. to an iron pin set;

Thence, leaving the North line of Sec. 15, S 17° 06' 00" W, passing an iron pin set at 39.82 ft. going a total distance of 73.59 ft. to a point in the center of St. Rt. 56;

Thence, with the center of St. Rt. 56, N 65° 36' 26" W a distance of 170.31 ft. to the place of beginning, containing 0.5673 acres, more or less, of which 0.1427 acres are in Sec. 15 and 0.4246 acres are in Sec. 10.

The above described tract is subject to the right-of-way of St. Rt. 56 and all valid easements.

Cited bearings are based on the North line of Sec. 15 as running due East and West. All iron pins described as being set are 1/2" X 30" with an attached identification cap.

The above description is the result of an actual survey made by Michael P. Berry, Ohio Registered Surveyor, No.6803, on May 5, 1984.

Approved - Mathematically ocking County Engineer's office _Date__2~

NO

SUBDIVISION REGULATIONS WAIVED PENDING HEALTH DEPT. APPROVAL DATE

1. 1. 14

7

APPROVED LOGAN-HOCKING COUNTY HEALTH DEPT.

Date 5-10-84

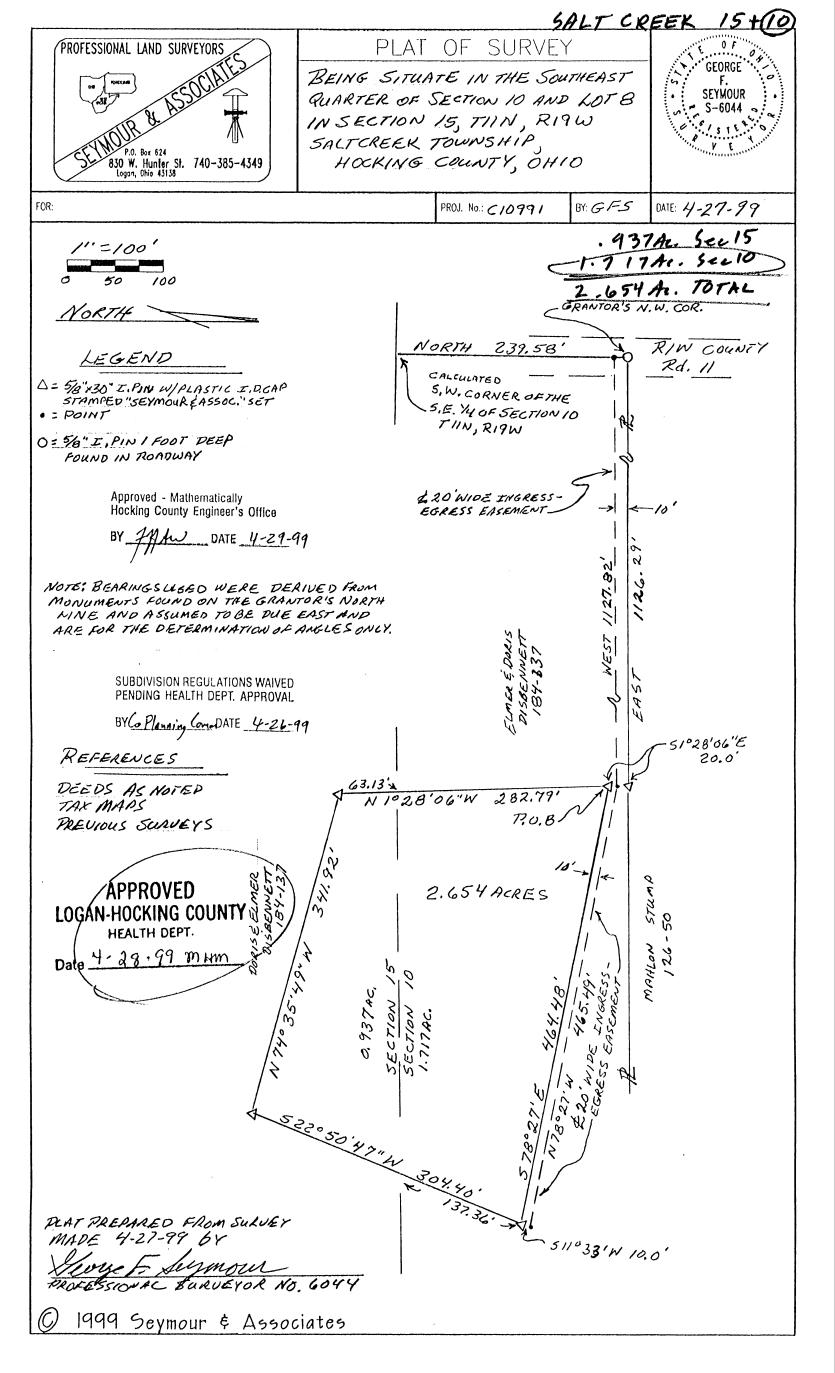


EXHIBIT "A"

Being a part of the tract of land that is now or formerly in the name of Elmer and Doris Disbennett as recorded in Deed Book 184 at page 137, Hocking County Recorder's Office, said tract being situated in the southeast quarter of Section 10 and Lot 8 in Section 15, Township-11-North, Range-19-West, Salt Creek Township, Hocking County, State of Ohio, and being more particularly described as follows:

Beginning for reference at the calculated southwest corner of the southeast quarter of Section 10 Township-11-North, Range-19-West;

Thence North a distance of 239.58 feet to a 5/8" iron pin found one foot below the surface of County Road 11 on the grantor's northwest corner;

Thence along the grantor's north line East a distance of 1,126.29 feet to a $5/8" \times 30"$ iron pin with a plastic identification cap set;

Thence leaving the grantor's north line South 01 degrees 28 minutes 06 seconds East a distance of 20.00 feet to a $5/8" \times 30"$ iron pin with a plastic identification cap set to the principal point of beginning of the tract herein described;

Thence South 78 degrees 27 minutes East a distance of 464.48 feet to a 5/8" X 30" iron pin with a plastic identification cap set;

Thence South 22 degrees 50 minutes 47 seconds West crossing the section line between Sections 10 and 15 at 137.36 feet going a total distance of 304.40 feet to a $5/8" \times 30"$ iron pin with a plastic identification cap set;

Thence North 74 degrees 35 minutes 49 seconds West a distance of 341.92 feet to a 5/8" X 30" iron pin with a plastic identification cap set;

Thence North 01 degrees 28 minutes 06 seconds West crossing the section line between Sections 15 and 10 at 63.13 feet going a total distance of 282.79 feet to the principal point of beginning containing 1.717 acres in Section 10 and 0.937 acres in Section 15 making a total of 2.654 acres, more or less, and subject to all easements of record.

Included with the above described tract is a 20 foot wide ingress-egress easement more particularly described as follows:

Beginning at a point in the centerline of the 20 foot wide ingress-egress easement from which the northeast corner of the above described tract bears South 11 degrees 33 minutes West a distance of 10.00 feet;

Thence along the center of said 20 foot wide ingress-egress easement North 78 degrees 27 minutes West a distance of 465.49 feet to a point and West 1,127.82 feet to a point within the right-of-way of County Road 11 and the termination of said 20 foot wide ingress-egress easement;

All 5/8" X 30" iron pins with plastic identification caps set are stamped "Seymour & Associates".

The bearings used in the above described tract were derived from monuments found on the grantor's north line and are assumed to be due east and are for the determination of angles only.

The above described tract was surveyed by George F. Seymour, Ohio Professional Surveyor No. 6044, April 27, 1999.

SUBDIVISION REGULATIONS WAIVED

Hocking County Engineer's Office	PENDING HEALTH DEPT. APPROVAL
BY _ 71 pr DATE _ 4-29-99	BY Co Planning Comm DATE 4-26-99
APPROVED LOGAN-HOCKING COUNT	Y
(HEALTH DEPT.	
Date 4-28-99 m. 400-	

Approved - Mathematically

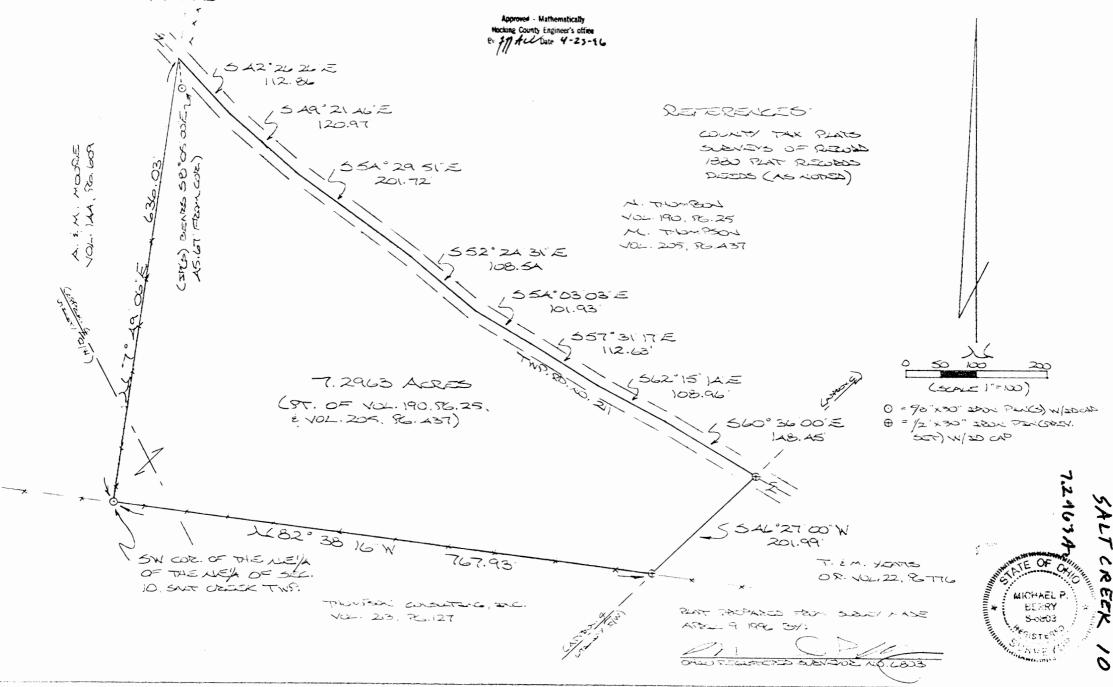


alt rub May 14-71 Sei 10 1'=100' + This Desc Mas Been Corrected By A New Surfley Of . 57AL. See This Foller 0,55 Ac. 155.20 N.73=39W Basin Tom Disbennet DESCRIPTION: Situated in the State of Ohio, County of Hocking, Township of Saltereek, being a part of the Southeast Quarter of Section No. 10, T. 11, R. 19, and bounded as follows: Beginning at an ison pin at the Southeast corner of the Haynes Methodist Church, and being at the Southwest corner of the tract of which this is a part, thence with the East line of the Haynes is the dist Church Lot N. 3"-00" = 299.00 fl. to an ail in the Big Pine Road; thenes, with the conter line of said road, N. 58°-21E 8.50 A. to a nail, thener S.200.00E. 369.00 ft. to an iron pin, there N.73°-39'W. 155.20 /2. To the beginning. Containing 0.55 of anacre, more or loss. Grantes: Danny Van Curren Than for M. Stump.

Star Backson Back

BEING A PART OF THE NEX OF THE NEX OF SEC. 10, SANT CREEK TWP:, T-IN, R-RW, MOCKING CO., ONDO

NOTE: CATED BENZELOS AZE BADED OL THE BENZELOS OFFICE OF THE 6.000 AC. TRACT DESCRIBED IN O.R. VOL. 22, 96.776



DESCRIPTION OF SURVEY FOR MRS. MARLENE RIDDLE

Being a part of a tract of land described in Vol. 190, Pg. 25, and Vol. 205, Pg. 437, Hocking Co. Deed records, situated in the NE 1/4 of the NE 1/4 of Sec. 10, Salt Creek twp., T-11N, R-19W, Hocking Co., Ohio, and being more particularly described as follows:

Beginning at an iron pin set on the SW corner of said NE 1/4 of the NE 1/4; Thence, with the west line of said quarter-quarter section, N 7 degrees 49' 06" E a distance of 636.03 ft. to a point in the center of Twp. Rd. No. 211, said point being referenced by an iron pin set which bears S 8 degrees 05' 00" E a distance of 45.67 ft.;

Thence with the center of said Twp. road the following eight (8) courses:

1) S 42 degrees 26' 26" E a distance of 112.86 ft. to a point;

- 2) S 49 degrees 21' 46" E a distance of 120.97 ft. to a point;
- 3) S 54 degrees 29' 51" E a distance of 201.72 ft. to a point;
- 4) S 52 degrees 24' 31" E a distance of 108.54 ft. to a point;
- 5) S 54 degrees 03' 03" E a distance of 101.93 ft. to a point;
- 6) S 57 degrees 31' 17" E a distance of 112.63 ft. to a point;
- 7) S 62 degrees 15' 14" E a distance of 108.96 ft. to a point;

8) S 60 degrees 36' 00" E a distance of 148.45 ft. to an iron pin previously set on the westerly boundary of the 6.000 Ac. tract described in O.R. Vol. 22, Pg. 776;

Thence, with said westerly boundary and along the approximate centerline of an existing utility right-of-way, S 46 degrees 27' 00" W a distance of 201.99 ft. to an iron pin previously set on the south line of said NE 1/4 of the NE 1/4;

Thence, with said south line, N 82 degrees 38' 16" W a distance of 767.93 ft. to the place of beginning, containing 7.2963 acres, more or less, and being subject to the right-of-way of Twp. Rd. No. 211 and all valid easements.

Cited bearings are based on the bearing system of the 6.000 Ac. tract described in O.R. Vol. 22, Pg. 776;

All iron pins described as being set are $5/8" \times 30"$ with an attached plastic identification cap.

All iron pins described as being previously set are 1/2" X 30" with an attached plastic identification cap.

The above description is the result of an actual survey made by Michael P. Berry, Ohio Registered Surveyor No. 6803, on April 9, 1996.

Approved - Mathematically Hocking County Engineer's office Fr JAW Date 9-23-96

Michael P. Berry #6803

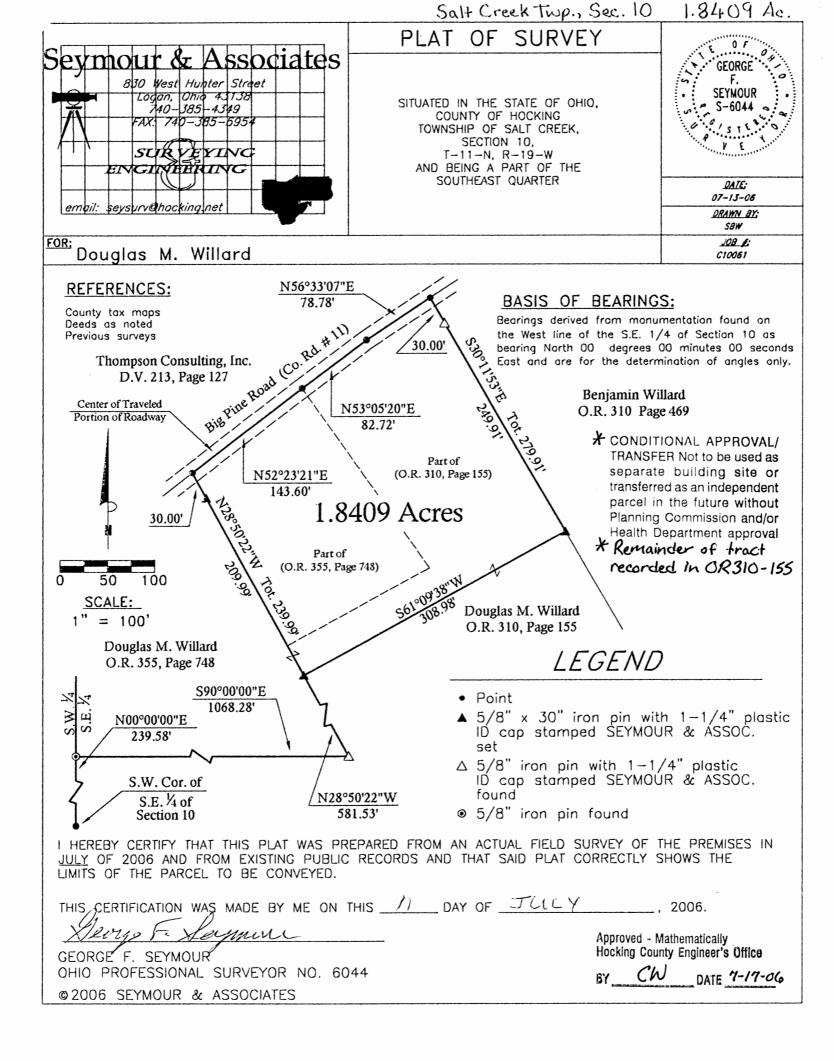


EXHIBIT "A" 1.8409 ACRE TRACT

Being a part of the tract of and that is now or formerly in the name of Douglas M. Willard, as recorded in Official Record 355 at page 748 and Official Record 310 at page 155, Hocking County Recorder's Office, said tract being part of the Southeast quarter of Section 10, T11N, R19W, Salt Creek Township, Hocking County, State of Ohio, and being more particularly described as follows:

Beginning for reference at a point taken to be the Southwest corner of the Southeast quarter of Section 10, T11N, R19W;

Thence along the West line of the Southeast quarter, North 00 degrees 00 minutes 00 seconds East a distance of 239.58 feet to a 5/8" iron pin found;

Thence South 90 degrees 00 minutes 00 seconds East a distance of 1,068.28 feet to a 5/8" X 30" iron pin with a 1 1/4" plastic identification cap stamped "Seymour & Associates" found;

Thence North 28 degrees 50 minutes 22 seconds West a distance of 581.53 feet to a 5/8" X 30" iron pin with a 1 1/4" plastic identification cap stamped "Seymour & Associates" set for the principle place of beginning of the tract herein described;

Thence North 28 degrees 50 minutes 22 seconds West, passing through a 5/8" X 30" iron pin with a 1 1/4" plastic identification cap stamped "Seymour & Associates" set at 209.99 feet, going a total distance of 239.99 feet to a point in the center of the traveled portion of Big Pine Road (County Road 11);

Thence along the center of the traveled portion of said road, the following three courses:

- 1. North 52 degrees 23 minutes 21 seconds East a distance of 143.60 feet to a point;
- 2. North 53 degrees 05 minutes 20 seconds East a distance of 82.72 feet to a point, and;
- North 56 degrees 33 minutes 07 seconds East a distance of 78.78 feet to a point; 3.

Thence leaving the center of the traveled portion of said road, and along the West line of a tract in the name of Benjamin Willard recorded in Official Record 310 at page 469, South 30 degrees 11 minutes 53 seconds East, passing through a 5/8" X 30" iron pin with a 1 1/4" plastic identification cap stamped "Seymour & Associates" found at 30.00 feet, going a total distance of 279.91 feet to a 5/8" X 30" iron pin with a 1 1/4" plastic identification cap stamped "Seymour & Associates" set;

Thence South 61 degrees 09 minutes 38 seconds West a distance of 308.98 feet to the principle place of beginning containing 1.8409 acre, more or less, and subject to the right-of-way of Big Pine Road (County Road 11) and all easements of record.

The bearings used in the above described tract were based on monumentation found on the West line of the Southeast quarter of Section 10 as bearing, North 00 degrees 00 minutes 00 seconds East and are for the determination of angles only.

This description was prepared from an actual survey conducted by George F. Seymour, Ohio Professional Surveyor No. 6044, in July of 2006.

George F. Seymour, P.S. 6044

Approve	d - Math	nematicaliy	Office
Hocking	County	Engineer's	
	CW	DATE	7-17-06

GEORGE F Date SEYMOUR S-6044 SVONAL SURV CONDITIONAL APPROVAL/

TRANSFER Not to be used as separate building site or transferred as an independent parcel in the future without Planning Commission and/or Health Department approval * Remainder of tract recorded in OR310-155

Seymour & Asso 830 W. Hunter St. Logan, Ohio 43138 Associates

PLAT OF 1.00 Acres in the SE 1/4 of Section Nº 10, T.II, R.19, Salt Creek Township Hocking County - State of Otio

Approved - Mathematically Hocking County Engineer's Office

Scale

1"=100'

117.00

Acre

Elmer Disbennett

D& 125 73 987

1230 39:00 D

Spile NY

an

57303715

12 Jacobs

recorded

Deco

رى 40

· Book

Fage 292

Meddo ...

Surveyed by; WR Harton Heg. 514. 5465 Mar 1950

DESCRIPTION OF A 1.00 ACRE TRACT OF LAND SITUATED IN THE SOUTHEAST QUARTER OF SECTION 10; TOWNSHIP 11; RANGE 19; SALTCREEK TOWNSHIP; HOCKING COUNTY; OHIO AND BEING MORE ACCURATELY DESCRIBED AS FOLLOWS:

BEGINNING AT A IRON PIN IN THE SOUTHEAST CORNER OF THE HAYNES METHODIST CHURCH LOT AS RECORDED IN DEED BOOK 48 PAGE 292 OF THE HOCKING COUNTY DEED RECORDS; SAID IRON PIN BEING THE SOUTHWEST CORNER OF A 0.55 ACRE THACT OF LAND RECORDED IN DEED POOK 133 PAGE 651 OF THE HOCKING COUNTY DEED RECORDS; THENCE SOUTH 73-39' EAST A DISTANCE OF 155.20 FEET TO A IRON PIN THE TRUE PLACE OF BEGINNING; THENCE NORTH 9-46' WEST A DISTANCE OF 338.73 FEET TO A SPIKE IN THE CENTERLINE OF BIG PINE ROAD; THENCEWITH THE CENTERLINE OF SAID ROAD NORTH 71-28' EAST A DISTANCE OF 117.00 FEET TO A SPIKE; THENCE SOUTH9-46' EAST A DISTANCE OF 413.26 FEET TO A IRON PIN; THENCE NORTH 73-39' WEST A DISTANCE OF 128.79 FEET TO A IRON PIN THE TRUE PLACE OF BEGINNING AND CONTAINING 1.00 ACRES OF LAND SUBJECT TO ALL EASEMENTS AND RIGHT-OF-WAYS OF RECORD. A SURVEY OF THE ABOVE WAS MADE IN MARCH 1980 BY W.R.HORTON REGISTERED SURVEYOR 5465.

Approved - Mathematically Hocking County Engineer's Office Data 4-30

PLAT OF Big Poa 0.57 Acres in the S.E. Spike 1/4 of Section No 10, TIL, R. 19, Salt Creek Township Ň Mahlom Hocking County - State of Ohio Stomp Scale D,B, 126-13,50 1"= 100' Approved - Mathematically Hocking County Engineer's Office II Date 4-30-80 Surveyed by: WR. Horton reg. sur. 5165 Elmer Mar 1980 Disbennett OB. 125-19 987

CORRECTIVE DEED

DESCRIPTION OF A 0.57 ACRE TRACT OF LAND SITUATED IN THE SOUTHEAST QUARTER OF SECTION 10; TOWNSHIP 11; RANGE 19; SALTCREEK TOWNSHIP; HOCKING COUNTY'OHIO AND BEING MORE ACCURATELY DESCRIBED AS FOLLOWS:

BEGINNING AT A IRON PIN IN THE SOUTHEAST CORNER OF THE HAYNES METHODIST CHURCH LOT AS RECORDED IN DEED BOOK 48 PAGE 292 OF THE HOCKING COUNTY DEED RECORDS. AND ALSO BEING THE SOUTHWEST CORNER OF THE TRACT WHICH THIS A PART; THENCE WITH THE EAST LINE OF THE HAYNES METHODIST CHURCH LOT NORTH 16°_{-11} EAST A DISTANCE OF 299.29 FEET TO A SPIKE IN THE CENTERLINE OF BIG PINE ROAD; THENCE WITH SAID ROAD NORTH 71°_{-28} EAST A DISTANCE OF 8.50 FEET TO A SPIKE; THENCE SOUTH 9[°]_46' EAST A DISTANCE OF 338.73 FEET TO A IRON PIN; THENCE NORTH 73°_{-39} WEST A DISTANCE OF 155.20 FEET TO A IRON PIN THE TRUE PLACE OF BEGINNING AND CONTAINING 0.57 ACRES OF LAND SUBJECT TO ALL EASEMENTS AND RIGHT-OF-WAYS OF RECORD

A SURVEY OF THE ABOVE WAS MADE IN MARCH 1980 BY W.R.HORTON REGISTERED SURVEYOR 5465.

Approved - Mathematically Hocking County Engineer's Office Data 4-30-80

BASIS OF BEARINGS: Bearings derived from monumentation found on the South line of Section 10 as bearing South 89 degrees 55 minutes 49 seconds West and are for the determination of angles only.	Seymour & Associates 830 West Hunter Street Logan, Ohio 43138 740-385-4349 FAX: 740-385-5954 SLIEVEYINC ENCINEERINC email: seysurv@ohiahills.com	PLAT OF Being a part of the So Section 10, Saltcreek R-19-W, Hocking	Township, T-11-N,	DATE: 21 21 JURE 2001 DRAWN BY: RAC JOB B: C10011
Section 10 Section 11 Section 12 Section 1	N1733 Bearings derived f the South line of degrees 55 minute the determination 52"E- 87.28 Lester & Waveline Whitcraft 166-283	rom monumentation f Section 10 as bearin es 49 seconds West o	g South 89	
 LEGEND Point Point 5/8" iron pin with 1-1/4" plastic ID cap stamped SEYMOUR & ASSOC. set 5/8" iron pin with ID cap stamped MPB 6803 found 1" iron pipe found PK nail set Existing corner post I HEREBY CERTIFY THAT THIS PLAT WAS PREPARED FROM AN ACTUAL FIELD SURVEY OF THE PREMISES IN JUNE OF 2001 AND FROM EXISTING PUBLIC RECORDS AND THAT SAID PLAT CORRECTLY SHOWS THE LIMITS OF THE PARCEL TO BE CONVEYED. 	$\begin{array}{c} 330.89'\\ 81.26\\ $	9' 01"E 5' That 29''W $571\cdot38'01"E-8$ 71' Tract Two 4.093 acres Joyc 00 01 01 01 01 01 01 01 01 01	213-127 ^{94.18} , Joseph & Bet Baldwin 191-776 re Van Curen R161-725, OR40-150 6 acres total* *(4.25 acre by deed)	^a ^b ^b ^b ^b ^b ^b ^b ^b
 PK nail set Existing corner post I HEREBY CERTIFY THAT THIS PLAT WAS PREPARED FROM AN ACTUAL FIELD SURVEY OF THE PREMISES IN JUNE OF 2001 AND FROM EXISTING PUBLIC RECORDS AND THAT SAID PLAT CORRECTLY SHOWS THE LIMITS OF THE PARCEL TO BE CONVEYED. 	 Point 5/8" iron pin with 1-1/4" p ID cap stamped SEYMOUR & set 5/8" iron pin with ID cap sta MPB 6803 found 	lastic ASSOC.	162.20' TOTAL enter of State Route 56	Point of Beginning Tract Two
THIS CERTIFICATION WAS MADE BY ME ON THIS <u>Let</u> DAY OF <u>Care</u> , 2001. <u>Loty</u> <u>F</u> , <u>Lu</u> <u>Mon</u> GEORGE F. SEYMOUR OHIO PROFESSIONAL SURVEYOR NO. 6044	 PK nail set Existing corner post Ex	REPARED FROM AN ACTU.	Deeds as not Previous surve AL FIELD SURVEY OF AID PLAT CORRECTLY	ed eys The premises in

EXHIBIT "A" 1.473 ACRE TRACT

Being a part of the tract of and that is now or formerly in the name of Joyce Van Curen, as recorded in Official Record 161 at page 725 and Official Record 40 at page 150, Hocking County Recorder's Office, and most particularly being all of Tract I in the previously sited Official Records, said tract being situated in the Southwest quarter of Section 10, T11N, R19W, Salt Creek Township, Hocking County, State of Ohio, and being more particularly described as follows:

Beginning for reference at an iron pin with a plastic identification cap stamped "MPB-6803" found on the Southeast corner of the grantor's land, from which the Southeast corner of the Southwest quarter of Section 10 bears, (by Deed) North 89 degrees 55 minutes 49 seconds East a distance of 51 Rods;

Thence along the grantor's South line, South 89 degrees 55 minutes 49 seconds West, passing through an iron pin with a plastic identification cap stamped "MPB-6803" found at 93.63 feet, going a total distance of 162.20 feet to a point in the center of State Route 56;

Thence along the grantor's South line, the following three courses:

- 1. North 66 degrees 03 minutes 16 seconds West a distance of 578.29 feet to a point;
- 2. North 64 degrees 38 minutes 26 seconds West a distance of 176.54 feet to a point, and;
- 3. North 62 degrees 10 minutes 19 seconds West a distance of 37.48 feet to a "P.K." Nail set on the original Southeast corner of Tract I in the Deed, as recorded in Official Record 161 at page 725, and being the principle place of beginning of the tract herein described;

Thence continuing along the South line of the grantor's land, and the center of State Route 56, the following two courses:

- 1. North 62 degrees 10 minutes 19 seconds West a distance of 59.48 feet to a point, and;
- 2. North 61 degrees 06 minutes 49 seconds West a distance of 369.36 feet to a point;

Thence leaving the center of State Route 56, North 17 degrees 33 minutes 52 seconds East, passing through a $5/8" \times 30"$ iron pin with a plastic identification cap set at 30.64 feet, going a total distance of 117.92 feet to a $5/8" \times 30"$ iron pin with a plastic identification cap set on the Northwest corner of Tract I in the Deed, as recorded in Official Record 161 at page 725;

Thence along the grantor's North line, South 73 degrees 14 minutes 59 seconds East a distance of 330.89 feet to a wooden fence corner post found;

Thence continuing along the grantor's North line, South 26 degrees 51 minutes 20 seconds East a distance of 81.29 feet to a 1" iron pipe found;

Thence continuing along the grantor's North line, South 71 degrees 38 minutes 01 second East a distance of 22.76 feet to a point in an open ditch;

Thence along the center of said open ditch, and the East line of Tract I, as recorded in Official Record 161 at page 725, South 13 degrees 36 minutes 29 seconds West a distance of 147.71 feet to the principle place of beginning containing 1.473 acres, more or less, (0.50 acres Deed) and subject to the right-of-way of State Route 56 and all easements of record.

The above description was prepared from an actual field survey in order to correct any inaccuracies and inadequacies of Tract I, as recorded in Official Record 161 at page 725, Hocking County Recorder's Office.

All 5/8" X 30" iron pins with plastic identification caps set are stamped "Seymour & Associates".

The bearings used in the above described tract were based on monumentation found on the South line of Section 10 as bearing, South 89 degrees 55 minutes 49 seconds West and are for the determination of angles only.

The above described tract was surveyed by George F. Seymour, Ohio Professional Surveyor No. 6044, in June of 2001.

Sound County Englished Soffice 11 JA 35 WALL 6-26 CI

Seymour & Associates 830 W. Hunter St. Logan, Ohio 43138 (740) 385-4349

EXHIBIT "A" 4.093 ACRE TRACT

Being a part of the tract of and that is now or formerly in the name of Joyce Van Curen, as recorded in Official Record 161 at page 725 and Official Record 40 at page 150, Hocking County Recorder's Office, and being all of what is known as Tract II in the above sited Official Records, said tract being situated in the Southwest quarter of Section 10, T11N, R19W, Salt Creek Township, Hocking County, State of Ohio, and being more particularly described as follows:

Beginning at an iron pin with a plastic identification cap stamped "MPB-6803" found on the Southeast corner of Tract II, as recorded in Official Record 161 at page 725, on the South line of Section 10, from which a point taken to be the Southeast corner of the Southwest quarter of Section 10 bears, (by Deed) North 89 degrees 55 minutes 49 seconds East a distance of 51 Rods;

Thence along the South line of Section 10, the grantor's South line and the South line of Tract II, of the above sited Deed, South 89 degrees 55 minutes 49 seconds West, passing through an iron pin with a plastic identification cap stamped "MPB-6803" found at 93.63 feet, going a total distance of 162.20 feet to a point in the center of State Route 56;

Thence along the South line of the above sited Tract II, and the grantor's South line, the following three courses:

- 1. North 66 degrees 03 minutes 16 seconds West a distance of 578.29 feet to a point;
- 2. North 64 degrees 38 minutes 26 seconds West a distance of 176.54 feet to a point, and;
- 3. North 62 degrees 10 minutes 19 seconds West a distance of 37.48 feet to a "P.K." Nail set on the Southwest corner of the above sited Tract II;

Thence leaving the centerline of State Route 56, and along the West line of Tract II of the above sited Deed, in the center of an open ditch, North 13 degrees 36 minutes 29 seconds East a distance of 147.71 feet to a point being the Northwest corner of the previously sited Tract II, from which a 1" iron pipe found bears, North 71 degrees 38 minutes 01 second West a distance of 22.76 feet;

Thence along the North line of the above sited Tract II, South 71 degrees 38 minutes 01 second East a distance of 894.18 feet to a wooden corner post found being the Northeast corner of the above sited Tract II, and the grantor's Northeast corner;

Thence along the grantor's East line, South 00 degrees 00 minutes 00 seconds East a distance of 189.43 feet to the point of beginning containing 4.093 acres, more or less, (3.75 acres Deed) and subject to the right-of-way of State Route 56 and all easements of record:

The above description was prepared from an actual field survey in order to correct any inaccuracies and inadequacies of Tract II, as recorded in Official Record 161 at page 725, Hocking County Recorder's Office.

All 5/8" X 30" iron pins with plastic identification caps set are stamped "Seymour & Associates".

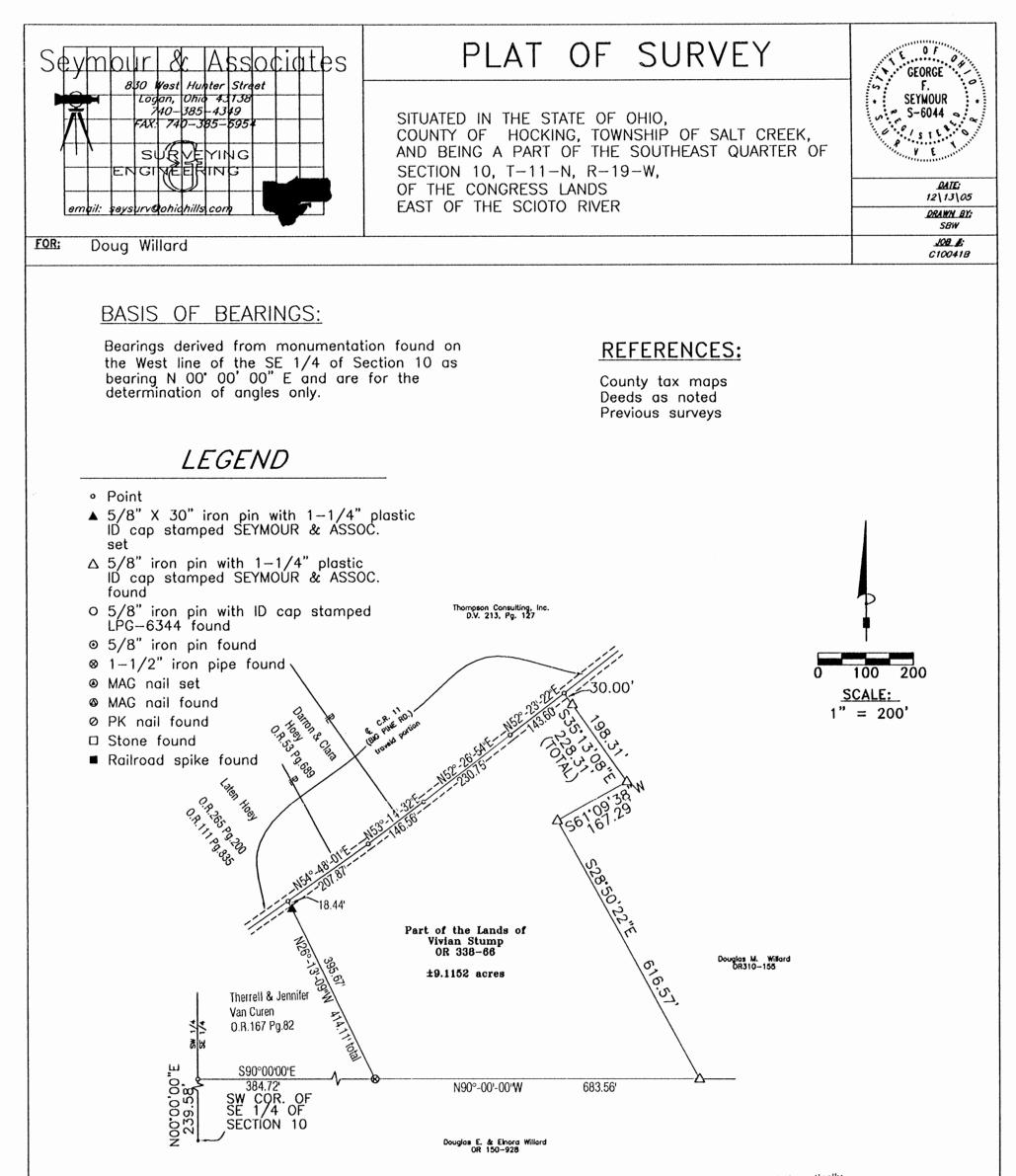
The bearings used in the above described tract were based on monumentation found on the South line of Section 10 as bearing, South 89 degrees 55 minutes 49 seconds West and are for the determination of angles only.

The above described tract was surveyed by George F. Seymour, Ohio Professional Surveyor No. 6044, in June of 2001.

proved - Mathematically Hocking County Engineer's Office

74 53 DATE 6-26-01 Existin, Purcl

Seymour & Associates 830 W. Hunter St. Logan, Ohio 43138 (740) 385-4349



Approved - Mathematically Hocking County Engineer's Office

BY CW DATE 12-15-05

I HEREBY CERTIFY THAT THIS PLAT WAS PREPARED FROM AN ACTUAL FIELD SURVEY OF THE PREMISES IN DECEMBER OF 2005 AND FROM EXISTING PUBLIC RECORDS AND THAT SAID PLAT CORRECTLY SHOWS THE LIMITS OF THE PARCEL TO BE CONVEYED.

THIS CERTIFICATION WAS MADE BY ME ON THIS 12 DAY OF DECEMBER, 2005.

GEORGE F. SEYMOUR OHIO PROFESSIONAL SURVEYOR NO. 6044

© 2005 SEYMOUR & ASSOCIATES

EXHIBIT "A" 9.1152 ACRE TRACT

Being a part of the tract of and that is now or formerly in the name of Vivian Stump, as recorded in Official Record 338 at page 66, Hocking County Recorder's Office, said tract being situated in the Southeast quarter of Section 10, T11N, R19W, Salt Creek Township, Hocking County, State of Ohio, and being more particularly described as follows:

Beginning for reference at a point taken to be the Southwest corner of the Southeast quarter of Section 10;

Thence North 00 degrees 00 minutes 00 seconds East a distance of 239.58 feet to a point;

Thence South 90 degrees 00 minutes 00 seconds East a distance of 384.72 feet to a 1-1/2" iron pipe found on the grantor's southwest corner and the principal place of beginning of the tract herein described;

Thence along the grantor's west line North 26 degrees 13 minutes 09 seconds West passing through a $5/8" \times 30"$ iron pin with a 1-1/4" plastic identification cap stamped "Seymour & Associates" set at 395.67 feet, going a total distance of 414.11 feet to a point in the center of the traveled portion of County Road No.11 (Big Pine Road);

Thence along the center of the traveled portion of said road the following four courses:

- 1. North 54 degrees 48 minutes 01 second East a distance of 207.87 feet to a point,
- 2. North 53 degrees 14 minutes 32 seconds East a distance of 146.56 feet to a point,
- 3. North 52 degrees 26 minutes 54 seconds East a distance of 230.75 feet to a point, and
- 4. North 52 degrees 23 minutes 22 seconds East a distance of 143.60 feet to a point;

Thence leaving said road and along the grantor's east line the following three courses:

- South 35 degrees 13 minutes 08 seconds East, passing through a 5/8" iron pin with a 1-1/4" plastic identification stamped "Seymour & Associates" found at 30.00 feet, going a total distance of 228.31 feet to a 5/8" iron pin with a 1-1/4" plastic identification cap stamped "Seymour & Associates" found
- 2. South 61 degrees 09 minutes 38 seconds West a distance of 167.29 feet to a 5/8" iron pin with a 1-1/4" plastic identification cap stamped "Seymour & Associates" found, and
- 3. South 28 degrees 50 minutes 22 seconds East a distance of 616.57 feet to a 5/8" iron pin with a 1-1/4" plastic identification cap stamped "Seymour & Associates" found;

Thence along the grantor's south line North 90 degrees 00 minutes 00 seconds West a distance of 683.56 feet to the principal place of beginning, containing 9.1152 acres, more or less, subject to the right of way of County Road No. 11 and all easements of record.

The bearings used in the above described tract were based on monumentation found on the West line of the Southeast quarter of Section 10 as bearing, North 00 degrees 00 minutes 00 seconds East are for the determination of angles only.

This description was prepared from a survey by George F. Seymour, Ohio Professional Surveyor No. 6044, in December of 2005.

eorge to Sommen c_{j} * George F. Seymour, P.S. 6044 GEORGE F. SEYMOUR PROX SSIONAL SUR

Pec. 12.0 Dated

Approved - Mathematically Hocking County Engineer's Office CN DATE 12-15-05

Seymour & Associates 830 W. Hunter St. Logan, Ohio 43138

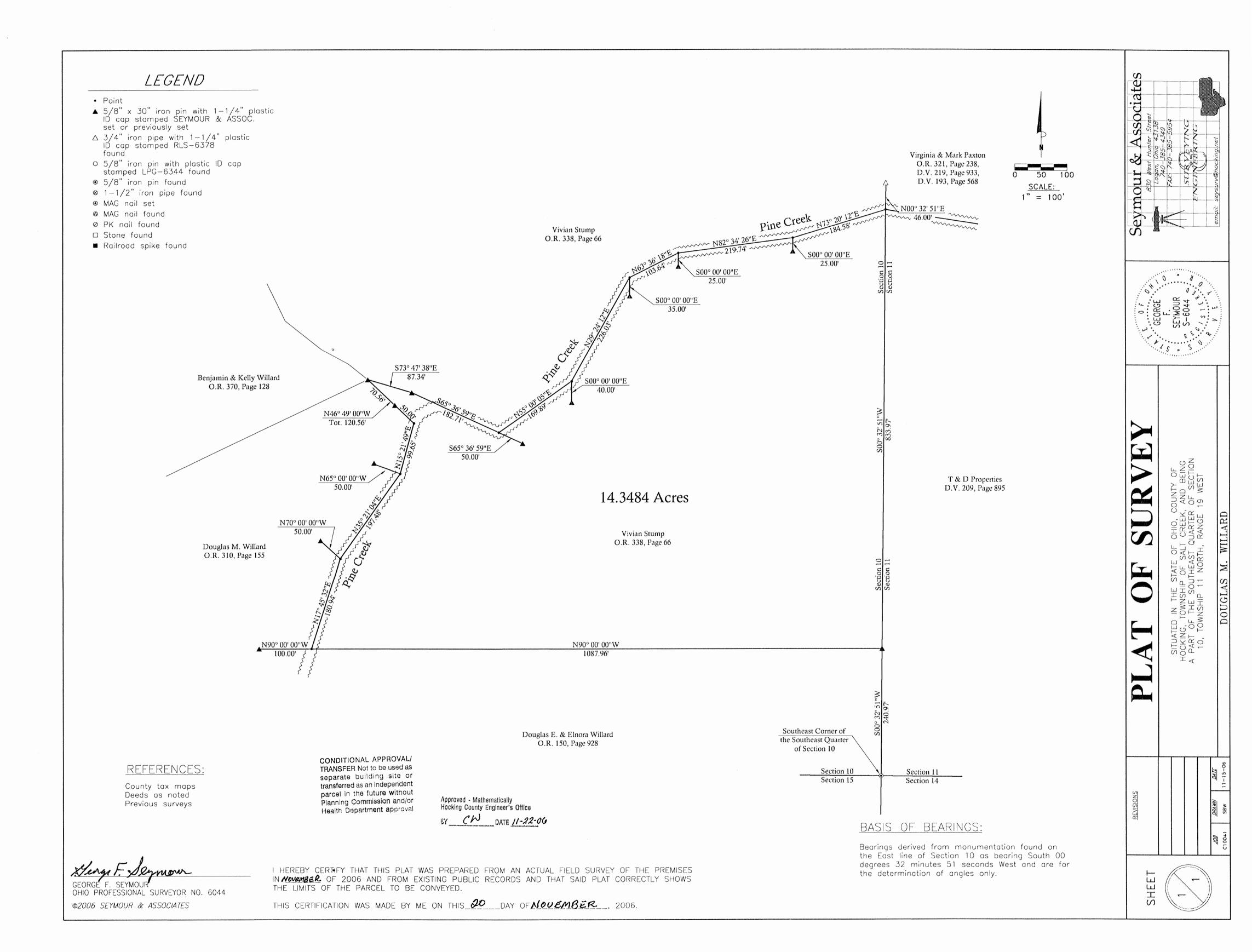


EXHIBIT "A" 14,3484 ACRE TRACT

Being a part of the tract of land that is now or formerly in the name of Vivian Stump, as recorded in Official Record 338 at page 66, Hocking County Recorder's Office, said tract being situated in the Southeast quarter of Section 10, T11N, R19W, Salt Creek Township, Hocking County, State of Ohio, and being more particularly described as follows:

Beginning at a 5/8"X30" iron pin with a 1 1/4" plastic identification cap stamped "Seymour & Associates" set on the East line of Section 10 from which a 5/8" iron pin found and taken to be on the Southeast corner of the Southeast quarter of Section 10 bears, South 00 degrees 32 minutes 51 seconds West a distance of 240.97 feet;

Thence leaving the East line of Section 10, and along the Grantor's South line, North 90 degrees 00 minutes 00 seconds West a distance of 1,087.96 feet to a point in the centerline of Pine Creek from which a 5/8" iron pin with a 1 1/4" plastic identification cap stamped "Seymour & Associates" previously set for reference bears, North 90 degrees 00 minutes 00 seconds West a distance of 100.00 feet;

Thence leaving the Grantor's South line, and along the Grantor's West line the following four courses:

- North 17 degrees 45 minutes 32 seconds East a distance of 180.94 feet to a point in Pine Creek from which a 5/8" iron pin with a 1 1/4" plastic identification cap stamped "Seymour & Associates" previously set for reference bears, North 70 degrees 00 minutes 00 seconds West a distance of 50.00 feet;
- North 35 degrees 21 minutes 04 seconds East a distance of 197.48 feet to a point in Pine Creek from which a 5/8" iron pin with a 1 1/4" plastic identification cap stamped "Seymour & Associates" previously set for reference bears, North 65 degrees 00 minutes 00 seconds West a distance of 50.00 feet;
- 3. North 15 degrees 21 minutes 49 seconds East a distance of 99.65 feet to a point in the center of Pine Creek, and;
- 4. Leaving the center of Pine Creek, and continuing along the Grantor's line, North 46 degrees 49 minutes 00 seconds West, passing through a 5/8" iron pin with a 1 1/4" plastic identification cap stamped "Seymour & Associates" previously set at 50.00 feet, going a total distance of 120.56 feet to a 5/8" iron pin with a 1 1/4" plastic identification cap stamped "Seymour & Associates" previously set;

Thence with a new line through the Grantor's land, the following seven courses:

- 1. South 73 degrees 47 minutes 38 seconds East a distance of 87.34 feet to a 5/8"X30" iron pin with a 1 1/4" plastic identification cap stamped "Seymour & Associates" set;
- South 65 degrees 36 minutes 59 seconds East a distance of 182.71 feet to a point in the center of Pine Creek from which a 5/8"X30" iron pin with a 1 1/4" plastic identification cap stamped "Seymour & Associates" set for reference bears, South 65 degrees 36 minutes 59 seconds East a distance of 50.00 feet;
- North 55 degrees 00 minutes 05 seconds East a distance of 169.89 feet to a point in Pine Creek from which a 5/8"X30" iron pin with a 1 1/4" plastic identification cap stamped "Seymour & Associates" set for reference bears, South 00 degrees 00 minutes 00 seconds East a distance of 40.00 feet;
- North 29 degrees 24 minutes 12 seconds East a distance of 226.03 feet to a point in Pine Creek from which a 5/8"X30" iron pin with a 1 1/4" plastic identification cap stamped "Seymour & Associates" set for reference bears, South 00 degrees 00 minutes 00 seconds East a distance of 35.00 feet;
- North 63 degrees 36 minutes 18 seconds East a distance of 103.64 feet to a point in Pine Creek from which a 5/8"X30" iron pin with a 1 1/4" plastic identification cap stamped "Seymour & Associates" set for reference bears, South 00 degrees 00 minutes 00 seconds East a distance of 25.00 feet;
- North 82 degrees 34 minutes 26 seconds East a distance of 219.74 feet to a point in Pine Creek from which a 5/8"X30" iron pin with a 1 1/4" plastic identification cap stamped "Seymour & Associates" set for reference bears, South 00 degrees 00 minutes 00 seconds East a distance of 25.00 feet, and;

Seymour & Associates 830 W. Hunter St. Logan, Ohio 43138

EXHIBIT "A" 14.3484 ACRE TRACT (Con't)

7. North 73 degrees 20 minutes 12 seconds East a distance of 184.58 feet to a point in Pine Creek on the Grantor's East line and the East line of Section 10 from which a 3/4" iron pipe with a 1 1/4" plastic identification cap stamped "RLS-6378" found bears, North 00 degrees 32 minutes 51 seconds East a distance of 46.00 feet;

Thence leaving the center of Pine Creek, and along the Grantor's East line, South 00 degrees 32 minutes 51 seconds West a distance of 833.97 feet to the point of beginning containing 14.3484 acres, more or less, and subject to all easements of record;

This tract is to be held in continuous and contiguous ownership with an adjacent tract and is not be used as a separate building site.

The bearings used in this survey were based on monumentation found on the East line of Section 10 as bearing, South 00 degrees 32 minutes 52 seconds West and are for the determination of angles only.

The above described tract was surveyed by George F. Seymour, Ohio Professional Surveyor No. 6044, in November of 2006.

Approved - Mathematically Hocking County Engineer's Office DATE 11-22-00 CW BY

George F. Seymour, P.S. 6044

CONDITIONAL APPROVAL/ TRANSFER Not to be used as separate building site or transferred as an independent parcel in the future without Planning Commission and/or Health Department approval

C SGE F 20 \mathcal{O} SEYMOUR S-6044 Date SONAL SY

830 W. Hunter St. Logan, Ohio 43138 Seymour & Associates

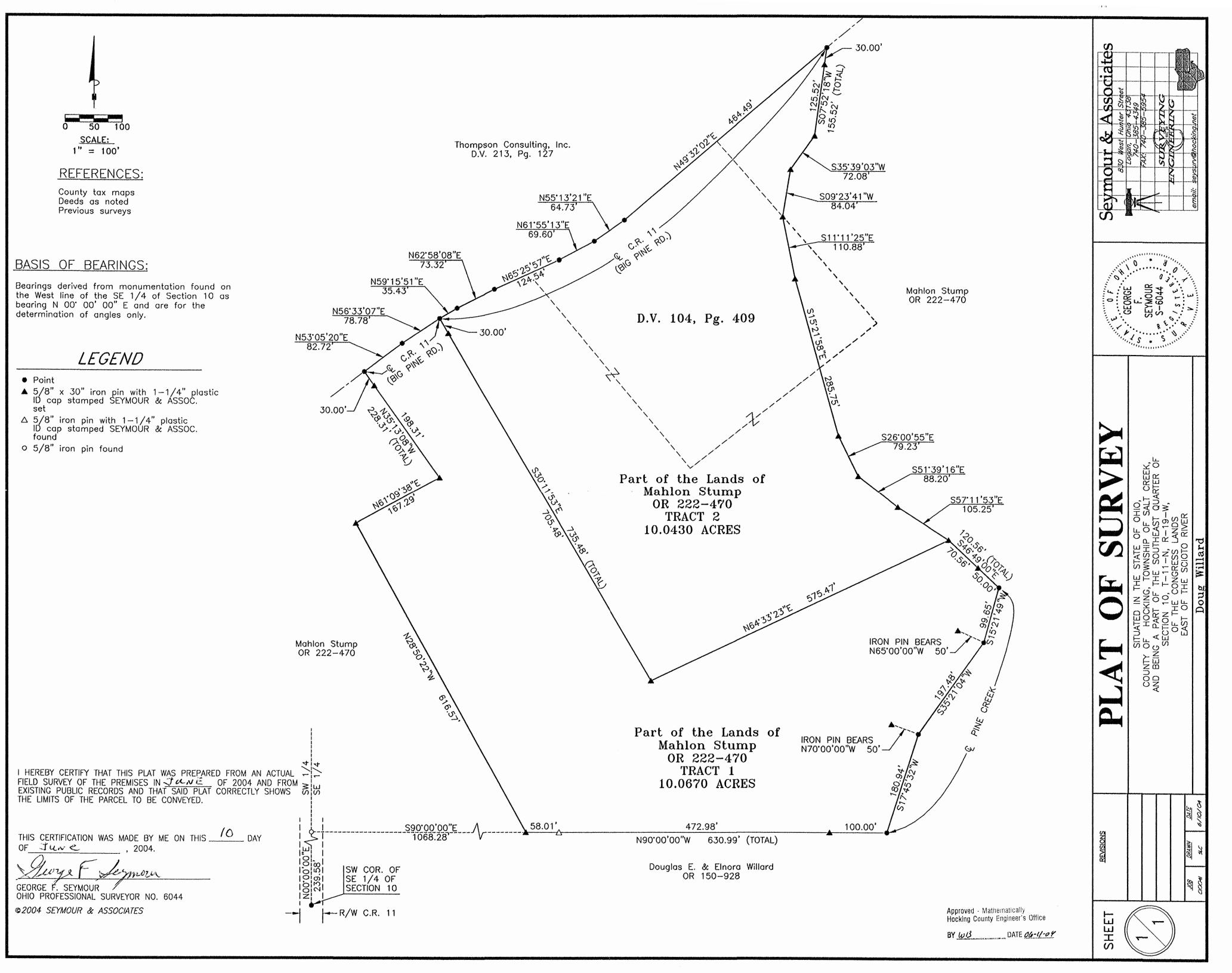


EXHIBIT "A" 10.0430 ACRE TRACT

Being a part of the tract of and that is now or formerly in the name of Mahlon Stump, as recorded in Official Record 222 at page 470 and a part of the tract recorded in Deed Book 104 at page 409, Hocking County Recorder's Office, said tract being situated in the Southeast quarter of Section 10, T11N, R19W, Salt Creek Township, Hocking County, State of Ohio, and being more particularly described as follows:

Beginning for reference at a point taken to be the Southwest corner of the Southeast quarter of Section 10;

Thence North 00 degrees 00 minutes 00 seconds East a distance of 239.58 feet to a 5/8" iron pin found;

Thence South 90 degrees 00 minutes 00 seconds East a distance of 1,068.28 feet to a 5/8" X 30" iron pin with a 1 1/4" plastic identification cap stamped "Seymour & Associates" set

Thence North 28 degrees 50 minutes 22 seconds West a distance of 616.57 feet to a 5/8" X 30" iron pin with a 1 1/4" plastic identification cap stamped "Seymour & Associates" set;

Thence North 61 degrees 09 minutes 38 seconds East a distance of 167.29 feet to a 5/8" X 30" iron pin with a 1 1/4" plastic identification cap stamped "Seymour & Associates" set;

Thence North 35 degrees 13 minutes 08 seconds West, passing through a 5/8" X 30" iron pin with a 1 1/4" plastic identification cap stamped "Seymour & Associates" set at 198.31 feet, going a total distance of 228.31 feet to a point in the centerline of Big Pine Road (County Road 11);

Thence along the centerline of said road, the following two courses:

- 1. North 53 degrees 05 minutes 20 seconds East a distance of 82.72 feet to a point, and;
- 2. North 56 degrees 33 minutes 07 seconds East a distance of 78.78 feet to a point, said point being the principle place of beginning of the tract herein described;

Thence continuing along the centerline of said road, the following six courses:

- 1. North 59 degrees 15 minutes 51 seconds East a distance of 35.43 feet to a point;
- 2. North 62 degrees 58 minutes 08 seconds East a distance of 73.32 feet to a point
- 3. North 65 degrees 25 minutes 57 seconds East a distance of 124.54 feet to a point;
- 4. North 61 degrees 55 minutes 13 seconds East a distance of 69.60 feet to a point;
- 5. North 55 degrees 13 minutes 21 seconds East a distance of 64.73 feet to a point, and;
- 6. North 49 degrees 32 minutes 02 seconds East a distance of 464.49 feet to a point;

Thence leaving the centerline of said road, South 07 degrees 52 minutes 18 seconds West, passing through a $5/8" \times 30"$ iron pin with a 1 1/4" plastic identification cap stamped "Seymour & Associates" set at 30.00 feet, going a total distance of 155.52 feet to a $5/8" \times 30"$ iron pin with a 1 1/4" plastic identification cap stamped "Seymour & Associates" set,

Thence South 35 degrees 39 minutes 03 seconds West a distance of 72.08 feet to a 5/8" X 30" iron pin with a 1 1/4" plastic identification cap stamped "Seymour & Associates" set;

Thence South 09 degrees 23 minutes 41 seconds West a distance of 84.04 feet to a 5/8" X 30" iron pin with a 1 1/4" plastic identification cap stamped "Seymour & Associates" set;

Thence South 11 degrees 11 minutes 25 seconds East a distance of 110.88 feet to a 5/8" X 30" iron pin with a 1 1/4" plastic identification cap stamped "Seymour & Associates" set;

Thence South 15 degrees 21 minutes 58 seconds East a distance of 285.75 feet to a 5/8" X 30" iron pin with a 1 1/4" plastic identification cap stamped "Seymour & Associates" set;

Thence South 26 degrees 00 minutes 55 seconds East a distance of 79.23 feet to a 5/8" X 30" iron pin with a 1 1/4" plastic identification cap stamped "Seymour & Associates" set;

Thence South 51 degrees 39 minutes 16 seconds East a distance of 88.20 feet to a 5/8" X 30" iron pin with a 1 1/4" plastic identification cap stamped "Seymour & Associates" set;

Seymour & Associates 830 W. Hunter St. Logan, Ohio 43138 (740) 385-4349

EXHIBIT "A" 10.0430 ACRE TRACT (Con't)

Thence South 57 degrees 11 minutes 53 seconds East a distance of 105.25 feet to a 5/8" X 30" iron pin with a 1 1/4" plastic identification cap stamped "Seymour & Associates" set;

Thence South 64 degrees 33 minutes 23 seconds West a distance of 575.47 feet to a 5/8" X 30" iron pin with a 1 1/4" plastic identification cap stamped "Seymour & Associates" set;

Thence North 30 degrees 11 minutes 53 seconds West, passing through a 5/8" X 30" iron pin with a 1 1/4" plastic identification cap stamped "Seymour & Associates" set at 705.48 feet, going a total distance of 735.48 feet to the principle place of beginning containing 10.0430 acres, more or less, and subject to the right-of-way of Big Pine Road (County Road 11) and all easements of record.

The bearings used in the above described tract were based on monumentation found on the West line of the Southeast quarter of Section 10 as bearing, North 00 degrees 00 minutes 00 seconds East are for the determination of angles only.

The above described tract was surveyed by George F. Seymour, Ohio Professional Surveyor No. 6044, in June of 2004.

George F. Seymour, P.S



June 10 E Dated

Approved - Mathematically Hocking County Engineer's Office

BY 6013 DATE 04-11-04

830 W. Hunter St. Logan, Ohio 43138 (740) 385-4349 Seymour & Associates

EXHIBIT "A" 10.0670 ACRE TRACT

Being a part of the tract of and that is now or formerly in the name of Mahlon Stump, as recorded in Official Record 222 at page 470, Hocking County Recorder's Office, said tract being situated in the Southeast quarter of Section 10, T11N, R19W, Salt Creek Township, Hocking County, State of Ohio, and being more particularly described as follows:

Beginning for reference at a point taken to be the Southwest corner of the Southeast quarter of Section 10;

Thence North 00 degrees 00 minutes 00 seconds East a distance of 239.58 feet to a 5/8" iron pin found;

Thence South 90 degrees 00 minutes 00 seconds East a distance of 1,068.28 feet to a 5/8" X 30" iron pin with a 1 1/4" plastic identification cap stamped "Seymour & Associates" set, said pin being the principle place of beginning of the tract herein described;

Thence North 28 degrees 50 minutes 22 seconds West a distance of 616.57 feet to a 5/8" X 30" iron pin with a 1 1/4" plastic identification cap stamped "Seymour & Associates" set;

Thence North 61 degrees 09 minutes 38 seconds East a distance of 167.29 feet to a 5/8" X 30" iron pin with a 1 1/4" plastic identification cap stamped "Seymour & Associates" set;

Thence North 35 degrees 13 minutes 08 seconds West, passing through a 5/8" X 30" iron pin with a 1 1/4" plastic identification cap stamped "Seymour & Associates" set at 198.31 feet, going a total distance of 228.31 feet to a point in the centerline of Big Pine Road (County Road 11);

Thence along the centerline of said road, the following two courses:

- 1. North 53 degrees 05 minutes 20 seconds East a distance of 82.72 feet to a point, and;
- 2. North 56 degrees 33 minutes 07 seconds East a distance of 78.78 feet to a point;

Thence leaving the centerline of said road, South 30 degrees 11 minutes 53 seconds East, passing through a $5/8" \times 30"$ iron pin with a 1 1/4" plastic identification cap stamped "Seymour & Associates" set at 30.00 feet, going a total distance of 735.48 feet to a $5/8" \times 30"$ iron pin with a 1 1/4" plastic identification cap stamped "Seymour & Associates" set;

Thence North 64 degrees 33 minutes 23 seconds East a distance of 575.47 feet to a 5/8" X 30" iron pin with a 1 1/4" plastic identification cap stamped "Seymour & Associates" set;

Thence South 46 degrees 49 minutes 00 seconds East, passing through a 5/8" X 30" iron pin with a 1 1/4" plastic identification cap stamped "Seymour & Associates" set at 70.56 feet, going a total distance of 120.56 feet to a point in the centerline of Pine Creek;

Thence along the centerline of Pine Creek, the following three courses:

- South 15 degrees 21 minutes 49 seconds West a distance of 99.65 feet, from which a 5/8" X 30" iron pin with a 1 1/4" plastic identification cap stamped "Seymour & Associates" set for reference bears, North 65 degrees 00 minutes 00 seconds West a distance of 50.00 feet;
- 2. South 35 degrees 21 minutes 04 seconds West a distance of 197.48 feet to a point, from which a 5/8" X 30" iron pin with a 1 1/4" plastic identification cap stamped "Seymour & Associates" set for reference bears, North 70 degrees 00 minutes 00 seconds West a distance of 50.00 feet, and;
- 3. South 17 degrees 45 minutes 32 seconds West a distance of 180.94 feet to a point on the Grantor's South line;

Seymour & Associates 830 W. Hunter St. Logan, Ohio 43138 (740) 385-4349

EXHIBIT "A" 10.0670 ACRE TRACT (Con't)

Thence leaving the centerline of Pine Creek, and along the Grantor's South line, North 90 degrees 00 minutes 00 seconds West, passing through a 5/8" X 30" iron pin with a 1 1/4" plastic identification cap stamped "Seymour & Associates" set at 100.00 feet and passing through a 5/8" iron pin with a 1 1/4" plastic identification cap stamped "Seymour & Associates" set at 572.98 feet, going a total distance of 630.99 feet to the principle place of beginning containing 10.0670 acres, more or less, and subject to the right-of-way of Big Pine Road (County Road 11) and all easements of record.

The bearings used in the above described tract were based on monumentation found on the West line of the Southeast quarter of Section 10 as bearing, North 00 degrees 00 minutes 00 seconds East are for the determination of angles only.


The above described tract was surveyed by George F. Seymour, Ohio Professional Surveyor No. 6044, in June of 2004.

George F. Seymour, P.S. 6044

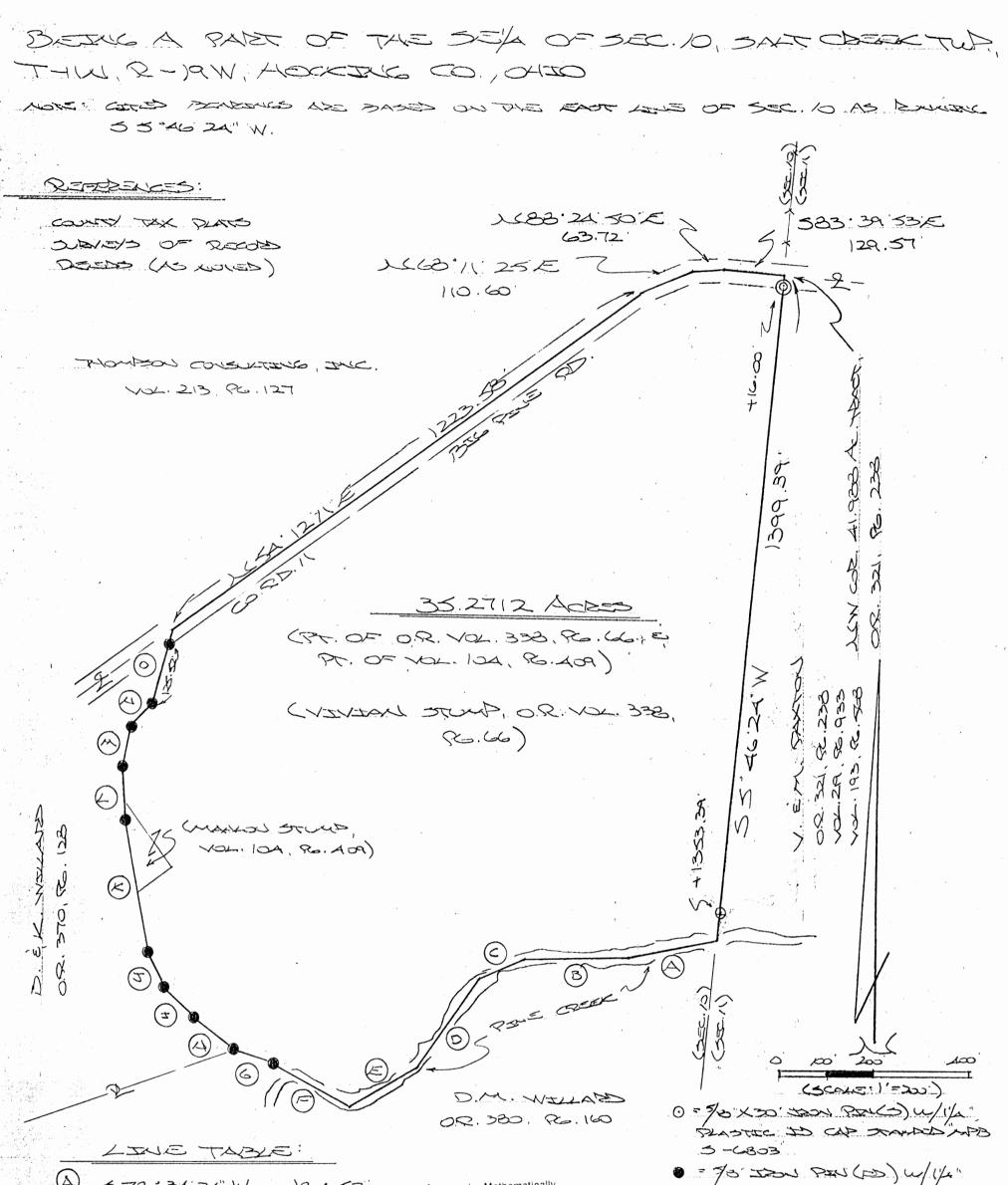
une 10 Dated

Approved - Mathematically Hocking County Engineer's Office

DATE 06-1104



830 W. Hunter St. Logan, Ohio 43138 (740) 385–4349 Seymour & Associates



(A)578'34'24" W)BA 53 3 387-A8:34 W 219.74 (c)563°50 26 W 103.CA Ø 534.38.20 W 226.03 Ē 360')A 13 W 169.89 F 160.22 SI W 182.71 (G)X(68,33 30 W 87.34 1551-28 -59 W (4) 105.29 (I) LLAG'25 35 W 88.21 J. 20 31 43 W 79.1A' @ 2(10'10'21 W 285.75 OLLS'SA AB W 110.88' (\sim) ()A·38:23E 84.05 (4)(40°47 33)E 72.04 (0) (13°03'55'E 155.52

Approved - Mathematically Hocking County Engineer's Office BY <u>(U13</u> DATE <u>01-23-08</u>

READER AD CAP JEANDED "Somate Assoc." ◎ = 3/" you sole (the) € = 3/4 " 2001 5505 (cob) - W/ 1/2" CERTIFIC AD CA THONA 3.2.0.63785

PLAR SZERIZZO IZZAN JANES MADE TAL. 14, 2003, BY: 1-23-02 CCED, an some teleperson and

DESCRIPTION OF SURVEY FOR MR. MARK PAXTON

Being a part of tracts of land described in Vol. 104, Pg. 409, Hocking Co. Deed Records and Vol. 338, Pg. 66, Hocking Co. Official Records, situated in the SE ¼ of Sec. 10, Salt Creek Twp., T-11N, R-19W, Hocking Co., Ohio, and being more particularly described as follows:

Beginning at the intersection of the centerline of Co. Rd. 11 with the east line of Sec. 10, said point being the NW corner of the 41.988 Ac. tract described in O.R. Vol. 321, Pg. 238;

Thence, with said east section line, S 5 degrees 46' 24" W, passing a $\frac{3}{4}$ " iron pipe found at 16.00 ft. and a $\frac{3}{4}$ " iron pipe found with a $\frac{1}{2}$ " plastic I.D. cap stamped "J.L.C. 6378" at 1353.39 ft., going a total distance of 1399.39 ft. to a point in the center of Pine Creek:

Thence with predetermined lines along the meanderings of the centerline of Pine Creek the following six (6) courses:

- 1) S 78 degrees 34' 24" W a distance of 184.53 ft. to a point;
- 2) S 87 degrees 48' 34" W a distance of 219.74 ft. to a point;
- 3) S 68 degrees 50' 26" W a distance of 103.64 ft. to a point;
- 4) S 34 degrees 38' 20" W a distance of 226.03 ft. to a point;
- 5) S 60 degrees 14' 13" W a distance of 169.89 ft. to a point;
- 6) N 60 degrees 22' 51" W, leaving said creek, a distance of 182.71 ft. to an iron pin found;

Thence N 68 degrees 33' 30" W a distance of 87.34 ft. to an iron pin found on the southeasterly corner of the 10.043 Ac. tract described in O.R. Vol. 370, Pg. 128;

- Thence with the easterly boundary of said tract the following eight (8) courses:
 - 1) N 51 degrees 58' 59" W a distance of 105.29 ft. to an iron pin found;
 - 2) N 46 degrees 25' 35" W a distance of 88.21 ft. to an iron pin found;
 - 3) N 20 degrees 51' 43" W a distance of 79.14 ft. to an iron pin found;
 - 4) N 10 degrees 10' 21" W a distance of 285.75 ft. to an iron pin found;
 - 5) N 5 degrees 59' 48" W a distance of 110.88 ft. to an iron pin found;
 - 6) N 14 degrees 38' 23" E a distance of 84.05 ft. to an iron pin found;
 - 7) N 40 degrees 47' 33" E a distance of 72.04 ft. to an iron pin found;
 - 8) N 13 degrees 03' 55", passing an iron pin found at 125.52 ft., going a total distance of 155.52 ft. to a point in the center of Co. Rd. 11 (Big Pine Rd.);

Thence with the centerline of said county road the following four (4) courses:

- 1) N 54 degrees 12' 11" E a distance of 1223.58 ft. to a point;
- 2) N 68 degrees 11' 25" E a distance of 110.60 ft. to a point;
- 3) N 88 degrees 24' 50" E a distance of 63.72 ft. to a point;
- 4) S 83 degrees 39' 53" E a distance of 129.57 ft. to the place of beginning, containing 35.2712 acres, more or less, and being subject to the right-of-way of Co. Rd. 11 and all valid easements.

Cited bearings are based on the east line of Sec. 10 as running S 5 degrees 46' 24" W. All iron pins described as being found are 5/8" with a 1 ¼" plastic I.D. cap stamped "Seymour & Assoc.".

The above description is the result of an actual survey made by Michael P. Berry, Ohio Registered Surveyor No. 6803, on Jan. 16, 2008.

Approved - Mathematically Hocking County Engineer's Office

EY WB DATE 01-23-08

Michael P. Berry #`6803

Mahlan Stump Danny Lee Van Curen Reserved 20' Right of Way 23,0 0-1,20 5 82° 30' 06" E 387.62' Total 40.0' I.P. I.P. I.P. 324,62 03.50 30 x 82.33' Barn Disbenn 1.85AS 203,62 N Douglas Earl & Elnona Frances Willord 4 a' N. 19 54 Existing Fere 53 2 Sty Fr. BIG chich. Resid. smoke 4se 2 4 S 2 S.W. Corner SEC. 10, TIIN, RIGW # S.E. 4, Sec. 345,17' 36.41 I.P. N 82°23' 03" W 404.58'Total to ¢ I.P. I.P. SEC. 15, TIIN, RIGW EUGENE G. VININGS Professional Surveyor Elmer F. Disbennett 15-17 North paint St. Chillicothe, Ohio -PRINTED 10-21-80 Approved - Mathematically Hocking County Engineer's Office SURVEY FOR ELMER F. DISBENNETT EUGENE G. VININGS SUBDIVISION REGULATIONS WAIVED Pt. S.E. & Q. Sec. 10, TIIN, RIGN of BY Da 4152 DATE 5-2-0/ SALT CREEK TWP, Hocking COUNTY, O Scale 1"=40" 9-10-1980 File Nº 2709-HH

Eugene G. Vinings

SURVEYING • MAPPING SUBDIVIDING • AERIALS CONSTRUCTION LAY-OUT LAND DEVELOPMENT CONSULTANT

PROFESSIONAL SURVEYOR

FIDELITY BUILDING 15-17 NORTH PAINT STREET CHILLICOTHE OHIO 45601 TELEPHONE: 773-1335 AREA CODE: 614

October 20, 1980

DESCRIPTION OF A 1.85 ACRE TRACT FOR: ELMER F. DISBENNETT Grantor

DOUGLAS EARL WILLARD & ELNONA FRANCES WILLARD Grantees 19471 Big Pine Road Laurelville OH 43135

Situate in the State of Ohio, County of Hocking, Township of Salt Creek and being a part of the Southeast Quarter of Section 10, T 11 N, R 19 W, bounded and described as follows:

Beginning at a spike in the centerline of Big Pine Road and the South line of Section 10, the Southwest corner of the Southeast Quarter of said township and range; thence with said centerline N $12^{\circ} 16' \mu\mu$ " E 203.50 feet to a spike in said centerline; thence through the tract of which this is a part and with the south line of a 20.0 foot right of way, reserved, S $82^{\circ} 30' 06"$ E 387.62feet to an iron pin, passing iron pins at 23.0 feet and 347.62 feet; thence S $7^{\circ} 29' 5\mu"$ W 203.62 feet to an iron pin; thence N $82^{\circ} 23' 03"$ W 404.58 feet to the place of beginning, passing iron pins at 36.41 feet and 381.58 feet, and containing ONE and EIGHTY FIVE HUNDREDTHS (1.85) ACRES, subject to all legal right of ways for highway purposes, as based on a survey numbered 2709-HH by Eugene G. Vinings, Professional Surveyor, Reg. No. 4161, State of Ohio on September 10, 1980.

The above described tract being a part of the First Tract as conveyed to Elmer F. Disbennett by Alfred Disbernett on the day of , 19 and recorded in Volume , Page , Hocking County Ohio Deed Records.

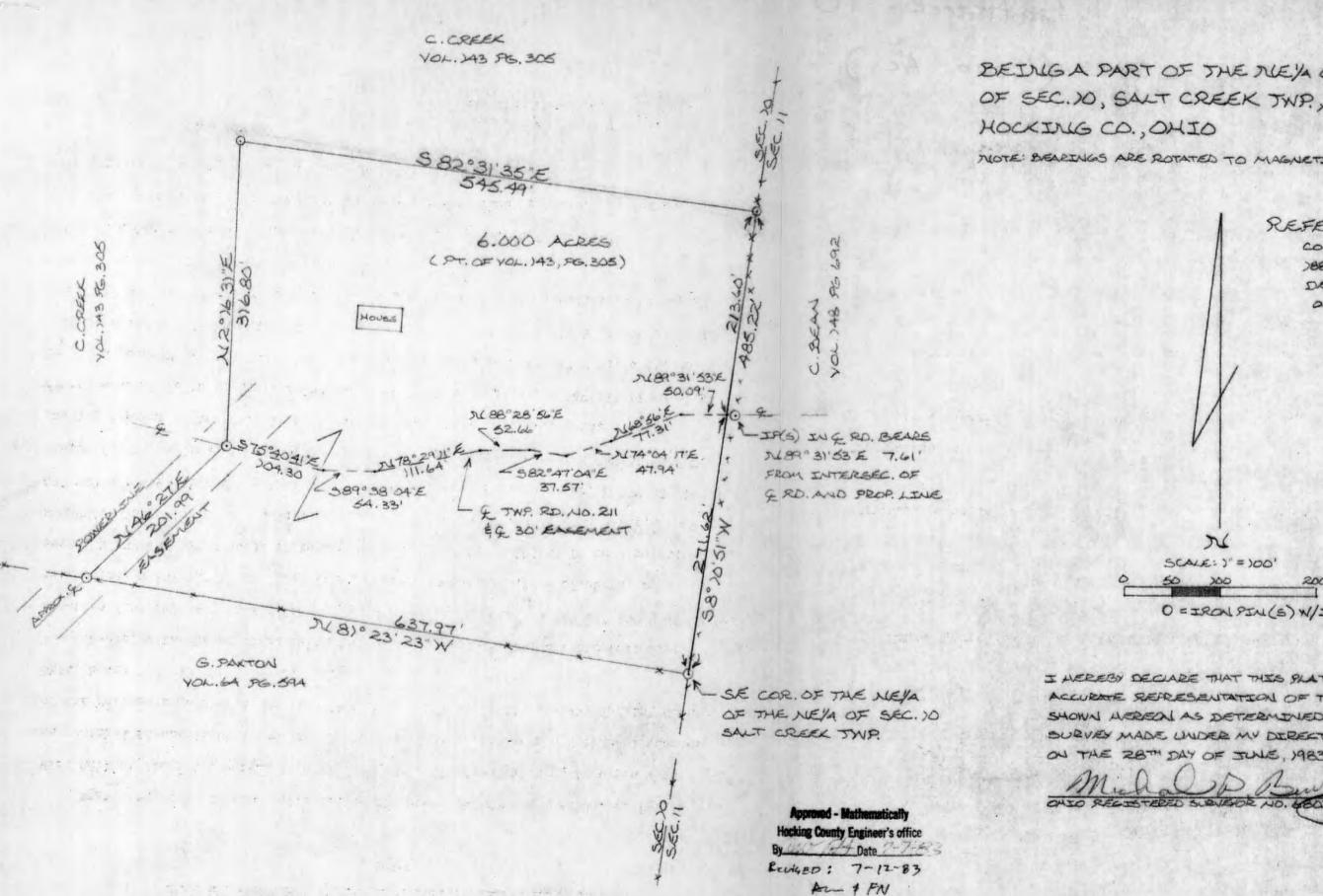
Eugene G. Vinings, Prof. Surveyor Reg. No. 1161. State of Ohio

EGV:bv

Surv file no 2709-HH

Approved - Mathematically **Hocking County Engineer's Office** Br Klugm Date 3-2-8/

MY BCC DATE 3-2-81



BEING A PART OF THE NEW OF THE NEW OF SEC. 10, SALT CREEK JWP., J-1W, R-19W

NOTE: BRARINGS ARE ROTATED TO MAGNETIC NORTH AS OF 6-28-83

REFERENCES: COUNTY TAX PLATS DEBO PLAT RECORDS DEEDS (AS NOTED ON PLAT)

N SCALE:)"=)00' O = IRON PIN(S) W/ID CAP

I HEREBY DECLARE THAT THIS PLAT IS A TRUE AND ACCURATE REPRESENTATION OF THE PREMISES SHOWN MEREON AS DETERMINED BY AN ACTUAL SURVEY MADE UNDER MY DIRECT SUPERVISION ON THE 28TH DAY OF JULE, 1983. TH OF

a second

资料的

DESCRIPTION OF 6.000 ACRE TRACT

Being a part of the Northeast Quarter of the Northeast Quarter of Section 10, Salt Creek Twp., T-11N, R-19W, Hocking County, Ohio and being more particularly described as follows: Beginning at an iron pin with an attached identification cap set in an existing fence corner on the Southeast corner of said Northeast Quarter of the Northeast Quarter of Section 10, T-11N, R-19W;

Thence, with the South line of said Northeast Quarter of the Northeast Quarter and along an existing fence, N 81° 23' 23" W 637.97 ft. to an iron pin with an attached identification cap sep in the approximate centerline of an existing powerline easement;

Thence, with the approximate centerline of said powerline easement, N 46° 27' E 201.99 ft. to an iron pin with an attached identification cap set in the centerline of Twp. Rd. No. 211;

Thence, N 2º 16' 31" E 316.80 ft. to an iron pin set with an attached identification cap;

Thence S 82° 31' 35" E 545.49 ft. to an iron pin with an attached identification cap set on the East line of Section 10, T-11N, R-19W;

Thence, with the East line of saidSection 10, S 8⁰ 10' 51" W, passing a point in the centerline of Twp. Rd. No. 211 at 213.60 ft. from which an iron pin with an attached identification cap set in the centerline of said Twp. Rd. bears N 89° 31' 53" E 7.61 Ft., going a total distance of 485.22 ft. to the place of beginning, containing 6.000 acres, more or less, and being subject to the right-of-way of Twp. Rd. No. 211 and all easements of record.

The above described tract is also subject to a portion of 30.0 ft. ingress and egress easement lying along the existing centerline of Twp. Rd. No. 211, the centerline of which is described as follows:

Beginning at a point in the center of Twp. Rd. No. 211 from which the Southeast corner of the Northeast Quarter of the Northeast Quarter of Section 10, T-11N, R-19W bears S 8° 10' 51" W 271.62 ft.;

Thence, with the centerline of said Twp. Rd. No. 211 the following eight (8) courses: S 89° 31' 53" W 50.09 ft. to a point; S 68° 56' W 77.31 ft to a point; S 74° 04' 17" W 47.94 ft to a point; N 82° 47' 04" W 37.57 ft. to a point; S 88° 28' 56" W 52.66 ft to a point; S 78° 29' 11" W 111.64 ft to a point; N 89° 38' 04" W 54.33 ft. to a point; and N 75° 40' 41" W 104.30 ft. to an iron pin with an attached identification cap set in the centerline of said Twp. Rd. No. 211.

Cited bearings are rotated to magnetic North as of June 28th, 1983.

-1-

The above description was prepared from a survey made by Michael P. Berry, Ohio Registered Surveyor No. 6803, on June 28th, 1983.

Approved - Mathematically Hocking County Engineer's office By CUN Date 7-7-835

Michael P. Ber

Prior deed reference: Volume 143, Page 305 Hocking County Deed Records.

DESCRIPTION OF CENTERLINE OF A 30.0 FT. INGRESS AND EGRESS EASEMENT

Beginning at a railroad spike set in the center of County Road No. 11 (Big Pine Rd.) at its intersection with Twp. Rd. No. 211, from which an iron pin with an attached identification cap set on the Southeast corner of the Northeast Quarter of the Northeast Quarter of Section 10 Salt Creek Twp., T-11N, R-19W, Hocking County, Ohio, bears S80⁰ 52' 45"W 1159.46 ft.;

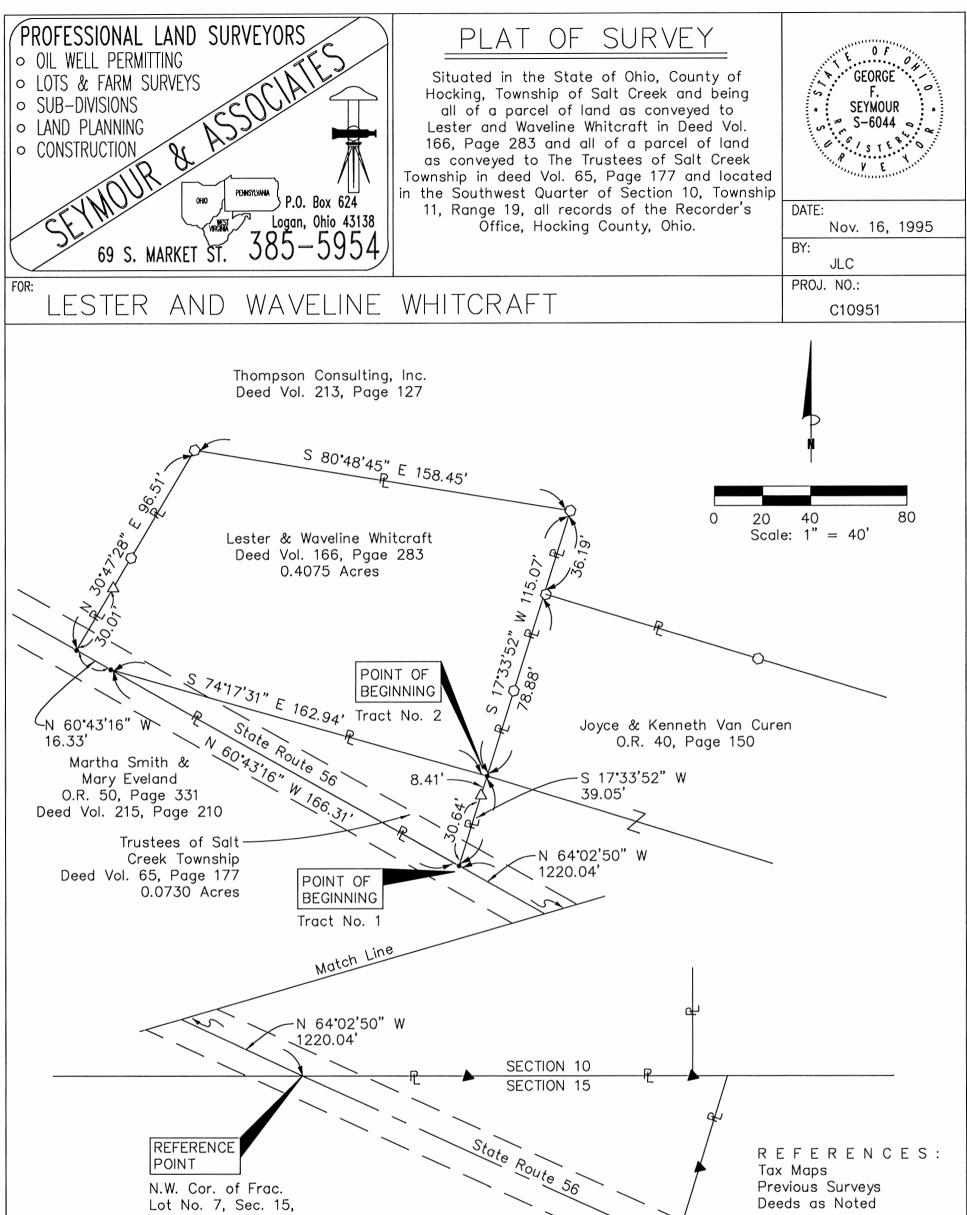
Thence, with the existing centerline of said Twp. Rd. No. 211 the following nineteen (19) courses: N 73° 26" 38" W 210.36 ft to a point; N 78° 14' 16" W 40.79 ft. to a point; S 84° 23' 18" W 45.54 ft to a point; S 66° 25' 17" W 67.36 ft. to a point; S 73° 04' 37" W 44.82 ft. to a point; S 85° 49' 44" W 103.39 ft to a point; S 86° 41' 18" W 145.87 ft. to a point: N 86° 09' 25" W 117.49 ft to a point; N 80° 07' 28" W 174.97 ft. to a point; N 81° 32' 10" W 56.80 ft to a point; N 74° 35' 10" W 116.69 ft. to an iron pin set with an attached identification cap: S 89° 31' 53" W, passing a point on the East line of said Section 10 at 7.61 ft., going a total distance of 57.70 to a point; S 68° 56' W 77.31 ft to a point; S 74° 04' 17" W 47.94 ft. to a point; N 82° 47' 04" W 37.57 ft. to a point; S 88° 28' 56" W 52.66 ft. to a point; S 78° 29' 11" W 111.64 ft. to a point; N 89° 38' 04" W 54.33 ft. to a point; and N 75° 40' 41" W 104.30 ft to an iron pin with an attached identification cap set on the West line of a 6.000 acre tract.

Cited bearings are rotated to magnetic North as of June 28th, 1983.

The above description was prepared from a survey made by Michael P. Berry, Ohio Registered Surveyor No. 6803 on June 28th, 1983.

-2-

Michael P. Berry



N.W. Cor. of Frac. Lot No. 7, Sec. 15, Twp. 1, Range 19.

LEGEND

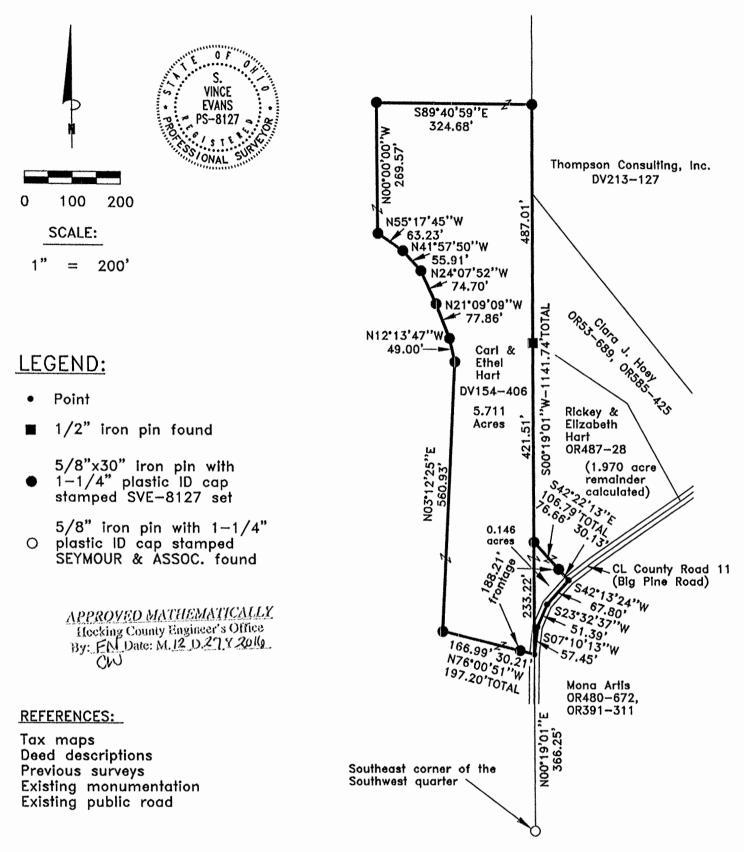
- 5/8" iron pin set with plastic ID cap Δ SEYMOUR & ASSOC.
- 5/8" iron pin found with plastic ID cap '6803"
- Fence Post Found O

Point ٠

NOTE:The bearing system for this plat is based on monuments found on the South line of Section 10 and bears N 90' 00' 00" W and are for the determination of angles only.

Tax Maps Previous Surveys Deeds as Noted I HEREBY CERTIFY THAT THIS PLAT WAS PREPARED FROM AN ACTUAL FIELD SURVEY OF THE PREMISES IN ______OF 19____ AND FROM EXISTING IN _____OF 19____ AND FROM EXISTING PUBLIC RECORDS AND THAT SAID PLAT CORRECTLY SHOWS THE LIMITS OF THE PARCEL TO BE From: Seymour 2.012 M CONVEYED. THIS CERTIFICATION WAS MADE BY ME ON THIS_____ DAY OF _, 19___. GEORGE F. SEYMOUR OHIO PROFESSIONAL SURVEYOR NO. 6044

Situated in Salt Creek Township, Hocking County, Ohio; being part of the Southeast quarter and part of the Southwest quarter, both of Section 10, Township 11, Range 19.



REFERENCE BEARING:

The east line of the Southwest quarter as North 00 degrees 19 minutes 01 seconds East. Bearings are based upon an assumed meridian and are to denote angles only.

CERTIFICATION:

I hereby certify that an actual survey was made under my supervision of the premises shown hereon on the 15th day of December, 2016 and that the plat is a correct representation of the premises as described by said survey.

Sur Comp Registered Surveyor No. 8127

Survey by:

S. Vince Evans Surveying - S. Vince Evans P.S. 8127 64103 Woodgeard Road, Creola, Ohio 45622 Phone (740) 380-3884 FAX (740) 596-5831

SURVEY DESCRIPTION OF A 5.711 ACRE TRACT

Situated in Salt Creek Township, Hocking County, Ohio; being part of the Southwest quarter of Section 10, Township 11, Range 19; and being more particularly described as follows:

Being part of a 75.50 acre tract as described in Deed Volume 154, Page 406 to Carl and Ethel Hart.

Commencing at a 5/8" iron pin with 1-1/4" plastic ID cap stamped SEYMOUR & ASSOC. found at the Southeast corner of the Southwest quarter;

Thence with the east line of the Southwest quarter, North 00 degrees 19 minutes 01 seconds East a distance of 366.25 feet to a Point in the centerline of County Road 11 (Big Pine Road), and being the point of **Beginning** of the tract of land to be described;

Thence leaving the east line of the Southwest quarter and the centerline of County Road 11 (Big Pine Road), North 76 degrees 00 minutes 51 seconds West a distance of 197.20 feet to a 5/8" iron pin set, passing a 5/8" iron pin set on the westerly right of way of County Road 11 (Big Pine Road) at a distance of 30.21 feet;

Thence North 03 degrees 12 minutes 25 seconds East a distance of 560.93 feet to a 5/8" iron pin set;

Thence North 12 degrees 13 minutes 47 seconds West a distance of 49.00 feet to a 5/8" iron pin set;

Thence North 21 degrees 09 minutes 09 seconds West a distance of 77.86 feet to a 5/8" iron pin set;

Thence North 24 degrees 07 minutes 52 seconds West a distance of 74.70 feet to a 5/8" iron pin set;

Thence North 41 degrees 57 minutes 50 seconds West a distance of 55.91 feet to a 5/8" iron pin set;

Thence North 55 degrees 17 minutes 45 seconds West a distance of 63.23 feet to a 5/8" iron pin set;

Thence North 00 degrees 00 minutes 00 seconds West a distance of 269.57 feet to a 5/8" iron pin set;

Thence South 89 degrees 40 minutes 59 seconds East a distance of 324.68 feet to a 5/8" iron pin set on the east line of the Southwest quarter;

Thence with the east line of the Southwest quarter, South 00 degrees 19 minutes 01 seconds West a distance of 1141.74 feet, passing a ¹/₂" iron pin found at a distance of 487.01 feet and passing a 5/8" iron pin set at a distance of 908.52 feet to the point of beginning and containing 5.711 acres, more or less, subject to any public or private easements of record.

The above 5.711 acre survey was based upon information obtained from tax maps, deed descriptions, previous surveys, existing monumentation, and an existing public road. The reference bearing for this survey is the east line of the Southwest quarter as North 00 degrees 19 minutes 01 seconds East. Bearings are based upon an assumed meridian and are to denote angles only.

All iron pins set by this survey are 5/8" by 30" and are capped by a 1-1/4" plastic identification cap stamped "SVE-8127".

The above described property was surveyed by S. Vince Evans, Ohio Registered Surveyor No. 8127, on December 15, 2016.

5. Vince Evans, P. S. 8127

Survey by: S. Vince Evans Surveying S. Vince Evans, P. S. 8127 64103 Woodgeard Road Creola, Ohio 45622 Phone (740) 380-3884 FAX (740) 596-5831



APPROVED MATHEMATICALLY Hocking County Engineer's Office By: FN Date: M. 12 D. 2714. 2016 CW

SURVEY DESCRIPTION OF A 0.146 ACRE TRACT

Situated in Salt Creek Township, Hocking County, Ohio; being part of the Southeast quarter of Section 10, Township 11, Range 19; and being more particularly described as follows:

Being part of a 2.0024 acre tract as described in Volume OR487, Page 28 to Rickey and Elizabeth Hart.

Commencing at a 5/8" iron pin with 1-1/4" plastic ID cap stamped SEYMOUR & ASSOC. found at the Southeast corner of the Southwest quarter;

Thence with the east line of the Southwest quarter, North 00 degrees 19 minutes 01 seconds East a distance of 366.25 feet to a Point in the centerline of County Road 11 (Big Pine Road), and being the point of **Beginning** of the tract of land to be described;

Thence with the east line of the Southwest quarter and leaving the centerline of County Road 11 (Big Pine Road), North 00 degrees 19 minutes 01 seconds East a distance of 233.22 feet to a 5/8" iron pin set;

Thence leaving the east line of the Southwest quarter, South 42 degrees 22 minutes 13 seconds East a distance of 106.79 feet to a Point in the centerline of County Road 11 (Big Pine Road), passing a 5/8" iron pin set on the westerly right of way of County Road 11 (Big Pine Road) at a distance of 76.66 feet;

Thence with the centerline of County Road 11 (Big Pine Road), the following 3 bearings and distances:

1) South 42 degrees 13 minutes 24 seconds West a distance of 67.80 feet to a Point;

2) South 23 degrees 32 minutes 37 seconds West a distance of 51.39 feet to a Point;

3) South 07 degrees 10 minutes 13 seconds West a distance of 57.45 feet to the point of beginning and containing 0.146 acres, more or less, subject to any public or private easements of record.

The above 0.146 acre survey was based upon information obtained from tax maps, deed descriptions, previous surveys, existing monumentation, and an existing public road. The reference bearing for this survey is the east line of the Southwest quarter as North 00 degrees 19 minutes 01 seconds East. Bearings are based upon an assumed meridian and are to denote angles only.

All iron pins set by this survey are 5/8" by 30" and are capped by a 1-1/4" plastic identification cap stamped "SVE-8127".

The above described property was surveyed by S. Vince Evans, Ohio Registered Surveyor No. 8127, on December 15, 2016.

5. Lo huns

S. Vince Evans, P. S. 8127

Survey by: S. Vince Evans Surveying S. Vince Evans, P. S. 8127 64103 Woodgeard Road Creola, Ohio 45622 Phone (740) 380-3884 FAX (740) 596-5831



APPROVED MATHEMATICALLY Hocking County Engineer's Office By: FN Date: M. 12 D.27 Y. 2016 CW

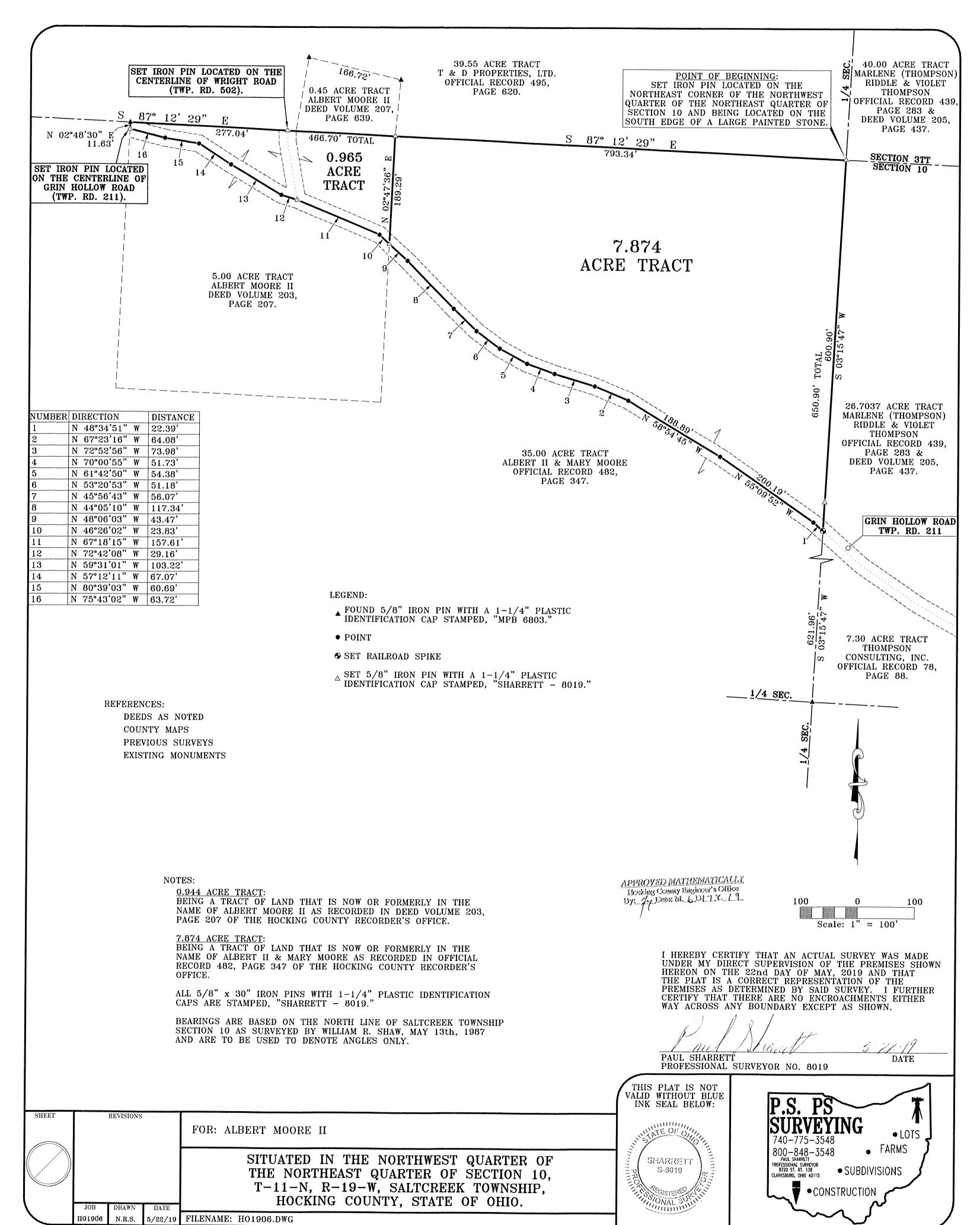


EXHIBIT "A" (0.965 ACRE TRACT)

Being a tract of land that is now or formerly in the name of Albert Moore II as recorded in Deed Volume 203, Page 207 of the Hocking County Recorder's Office, said tract being situated in the northwest quarter of the northeast quarter of Section 10, T-11-N, R-19-W, Saltcreek Township, Hocking County, State of Ohio and being more particularly described as follows:

Beginning for reference on a set 5/8" iron pin with a 1-1/4" plastic identification cap located on the northeast corner of the northwest quarter of the northeast quarter of Section 10;

Thence along the north line of the northwest quarter of the northeast quarter of Section 10, North 87° 12' 29" West a distance of 793.34 feet to a 5/8" iron pin with a 1-1/4" plastic identification cap set being the **principal place of beginning** of the tract herein described;

Thence leaving the north line of the northwest quarter of the northeast quarter of Section 10 and along the grantor's property line, South 02° 47' 36" West a distance of 189.29 feet to a 5/8" iron pin with a 1-1/4" plastic identification cap set in the center of Grin Hollow Road (Township Road 211);

Thence with a line through the grantor's property and along the center of Grin Hollow Road the following seven (7) courses:

- 1. North 46° 26' 02" West a distance of 23.83 feet to a point,
- 2. North 67° 18' 15" West a distance of 157.61 feet to a point,
- 3. North 72° 42' 08" West a distance of 29.16 feet to a point,
- 4. North 59° 31' 01" West a distance of 103.22 feet to a point,
- 5. North 57° 12' 11" West a distance of 67.07 feet to a point,
- 6. North 80° 39' 03" West a distance of 60.69 feet to a point, and;
- 7. North 75° 43' 02" West a distance of 63.72 feet to a 5/8" iron pin with a 1-1/4" plastic identification cap set on the grantor's west property line;

Thence leaving the center of Grin Hollow Road and along the grantor's west property line, North 02° 48' 30" East a distance of 11.63 feet to a 5/8" iron pin with a 1-1/4" plastic identification cap found stamped MPB 6803" on the grantor's northwest corner;

Thence along the north line of the northwest quarter of the northeast quarter of Section 10, South 87° 12' 29" East, passing a 5/8" iron pin with a 1-1/4" plastic identification cap set in the centerline of Wright Road (Township Road 502) at 277.04 feet, going a total distance of 466.70 feet to the **principal place of beginning**, containing 0.965 acres more or less and being subject to the right of way of Grin Hollow Road (Township Road 211), Wright Road (Township Road 502), and all other legal easements of record.

All 5/8" x 30" iron pins with 1-1/4" plastic identification caps set are stamped, "SHARRETT - 8019".

Bearings based on the north line of Saltcreek Township Section 10 as surveyed by William R. Shaw, May 13th, 1987 and are to be used to denote angles only.

The above described tract was surveyed by Paul R. Sharrett, Ohio Professional Surveyor No. 8019, May 23, 2019 [HO1906].

ATE OF SHARRETT S-8019 Paul Sharrettt Date ONAL

<u>APPROVED</u> MATHEMATICALLY Mccking County Engineer's Office By: _____Pate: M. __D. __1Y. ____

EXHIBIT "A" (7.874 ACRE TRACT)

Being a tract of land that is now or formerly in the name of Albert II and Mary Moore as recorded in Official Record 482, Page 347 of the Hocking County Recorder's Office, said tract being situated in the northwest quarter of the northeast quarter of Section 10, T-11-N, R-19-W, Saltcreek Township, Hocking County, State of Ohio and being more particularly described as follows:

Beginning on a set 5/8" iron pin with a 1-1/4" plastic identification cap located on the northeast corner of the northwest quarter of the northeast quarter of Section 10;

Thence along the east line of the northwest quarter of the northeast quarter of Section 10, South 03° 15' 47" West, passing a 5/8" iron pin with a 1-1/4" plastic identification cap set at 600.90 feet, going a total distance of 650.90 feet to a railroad spike set in the center of Grin Hollow Road (Township Road 211);

Thence leaving the east line of the northwest quarter of the northeast quarter of Section 10 and along the center of Grin Hollow Road the following eleven (11) courses:

- North 48° 34' 51" West a distance of 22.39 feet to a point, 1.
- North 55° 09' 52" West a distance of 200.19 feet to a point, 2.
- North 58° 54' 45" West a distance of 188.89 feet to a point, 3.
- 4. North 67° 23' 16" West a distance of 64.08 feet to a point,
- North 72° 52' 56" West a distance of 73.98 feet to a point, North 70° 00' 55" West a distance of 51.73 feet to a point, 5.
- 6.
- North 61° 42' 50" West a distance of 54.38 feet to a point, 7.
- North 53° 20' 53" West a distance of 51.18 feet to a point, 8.
- North 45° 56' 43" West a distance of 56.07 feet to a point, 9.
- North 44° 05' 10" West a distance of 117.34 feet to a point, and; 10.
- 11. North 48° 06' 03" West a distance of 43.47 feet to a 5/8" iron pin with a 1-1/4" plastic identification cap set on the easterly property line of an existing 5.00 acre tract (Deed Volume 203, Page 207);

Thence leaving the center of Grin Hollow Road and along the property line of the existing 5.00 acre tract, North 02° 47' 36" East a distance of 189.29 feet to a 5/8" iron pin with a 1-1/4" plastic identification cap set on the north line of the northwest quarter of the northeast quarter of Section 10:

Thence along the north line of the northwest quarter of the northeast quarter of Section 10, South 87° 12' 29" East a distance of 793.34 feet to the place of beginning, containing 7.874 acres more or less and being subject to the right of way of Grin Hollow Road (Township Road 211) and all other legal easements of record.

All 5/8" x 30" iron pins with 1-1/4" plastic identification caps set are stamped, "SHARRETT - 8019".

Bearings based on the north line of Saltcreek Township Section 10 as surveyed by William R. Shaw, May 13th, 1987 and are to be used to denote angles only.

The above described tract was surveyed by Paul R. Sharrett, Ohio Professional Surveyor No. 8019, May 23, 2019 [HO1906].

Date

Paul Sharrettt

PROVED MATHEMATICALLY Sching County Engineer's Office y: 1. Data: M. 6. D. 17. Y. 19



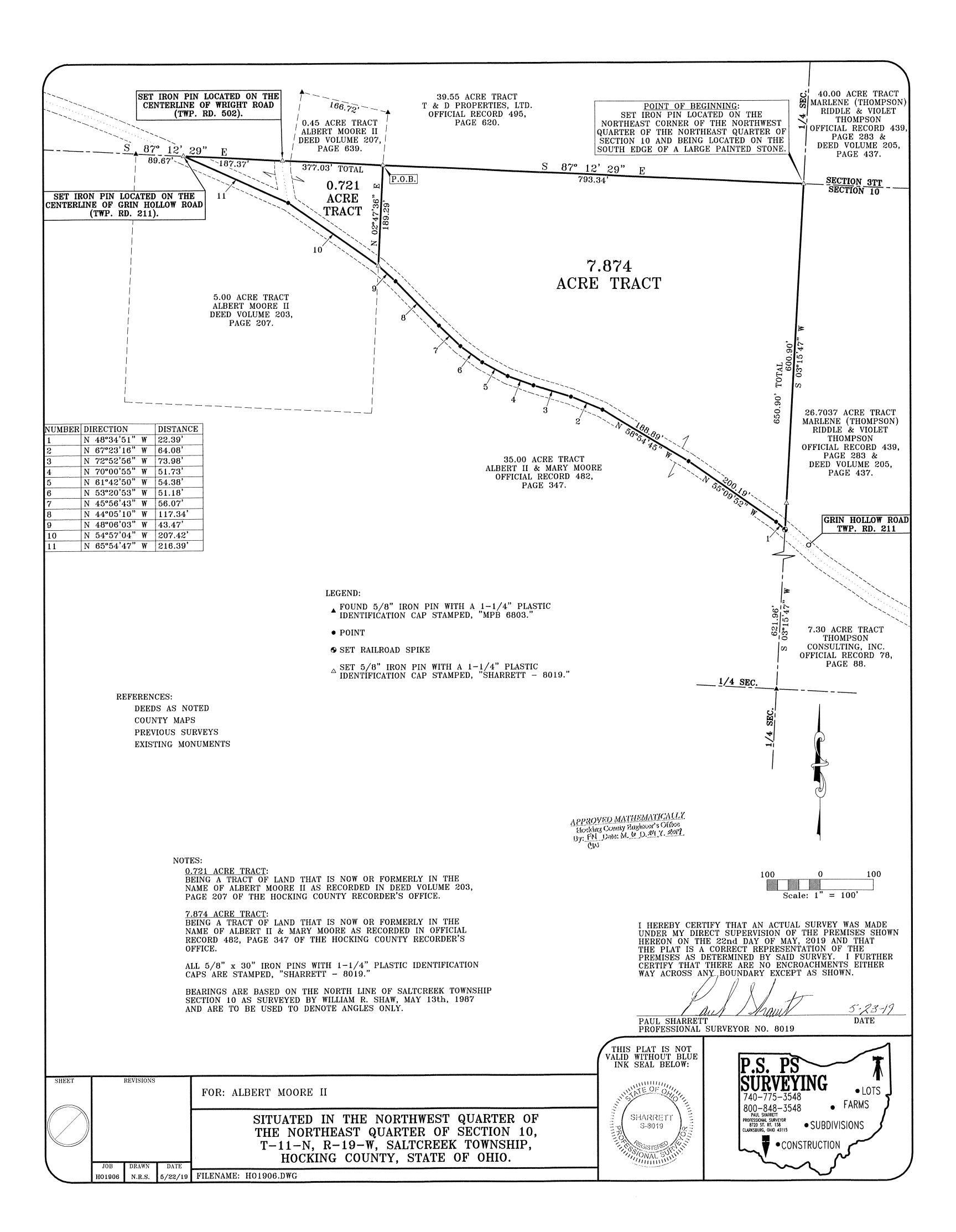


EXHIBIT "A" (0.721 ACRE TRACT)

Being a tract of land that is now or formerly in the name of Albert Moore II as recorded in Deed Volume 203, Page 207 of the Hocking County Recorder's Office, said tract being situated in the northwest guarter of the northeast guarter of Section 10, T-11-N, R-19-W, Saltcreek Township, Hocking County, State of Ohio and being more particularly described as follows:

Beginning for reference on a set 5/8" iron pin with a 1-1/4" plastic identification cap located on the northeast corner of the northwest quarter of the northeast quarter of Section 10:

Thence along the north line of the northwest quarter of the northeast quarter of Section 10, North 87° 12' 29" West a distance of 793.34 feet to a 5/8" iron pin with a 1-1/4" plastic identification cap set being the principal place of beginning of the tract herein described;

Thence leaving the north line of the northwest quarter of the northeast quarter of Section 10 and along the grantor's property line, South 02° 47' 36" West a distance of 189.29 feet to a 5/8" iron pin with a 1-1/4" plastic identification cap set in the center of Grin Hollow Road (Township Road 211);

Thence with a line through the grantor's property and along the center of Grin Hollow Road the following two (2) courses:

- North 54° 57' 04" West a distance of 207.42 feet to a point, and; 1.
- North 65° 54' 47" West a distance of 216.39 feet to a 5/8" iron pin with a 1-2. 1/4" plastic identification cap set on the grantor's north line, said iron pin bears, South 87° 12' 29" East, 89.67 feet from a 5/8" iron pin with a 1-1/4" plastic identification cap found stamped, "MPB 6803" on the grantor's northwest corner;

Thence along the north line of the northwest guarter of the northeast guarter of Section 10, South 87° 12' 29" East, passing a 5/8" iron pin with a 1-1/4" plastic identification cap set in the centerline of Wright Road (Township Road 502) at 187.37 feet, going a total distance of 377.03 feet to the principal place of beginning, containing 0.721 acres more or less and being subject to the right of way of Grin Hollow Road (Township Road 211), Wright Road (Township Road 502), and all other legal easements of record.

All 5/8" x 30" iron pins with 1-1/4" plastic identification caps set are stamped, "SHARRETT - 8019".

Bearings based on the north line of Saltcreek Township Section 10 as surveyed by William R. Shaw, May 13, 1987 and are to be used to denote angles only.

The above described tract was surveyed by Paul R. Sharrett, Ohio Professional Surveyor No. 8019, May 23, 2019 [HO1906].

Paul Sharrettt

Date



APPROVED MATHEMATICALLY Hocking County Engineer's Office By: FN_Date: M. 6 D. 24 Y. 2019 CW

EXHIBIT "A" (7.874 ACRE TRACT)

Being a tract of land that is now or formerly in the name of Albert II and Mary Moore as recorded in Official Record 482, Page 347 of the Hocking County Recorder's Office, said tract being situated in the northwest quarter of the northeast quarter of Section 10, T-11-N, R-19-W, Saltcreek Township, Hocking County, State of Ohio and being more particularly described as follows:

Beginning on a set 5/8" iron pin with a 1-1/4" plastic identification cap located on the northeast corner of the northwest quarter of the northeast quarter of Section 10;

Thence along the east line of the northwest quarter of the northeast quarter of Section 10, South 03° 15' 47" West, passing a 5/8" iron pin with a 1-1/4" plastic identification cap set at 600.90 feet, going a total distance of 650.90 feet to a railroad spike set in the center of Grin Hollow Road (Township Road 211);

Thence leaving the east line of the northwest quarter of the northeast quarter of Section 10 and along the center of Grin Hollow Road the following eleven (11) courses:

- North 48° 34' 51" West a distance of 22.39 feet to a point, 1.
- North 55° 09' 52" West a distance of 200.19 feet to a point, 2.
- North 58° 54' 45" West a distance of 188.89 feet to a point, 3.
- 4. North 67° 23' 16" West a distance of 64.08 feet to a point,
- North 72° 52' 56" West a distance of 73.98 feet to a point, North 70° 00' 55" West a distance of 51.73 feet to a point, 5.
- 6.
- North 61° 42' 50" West a distance of 54.38 feet to a point, 7.
- North 53° 20' 53" West a distance of 51.18 feet to a point, 8.
- North 45° 56' 43" West a distance of 56.07 feet to a point, 9.
- North 44° 05' 10" West a distance of 117.34 feet to a point, and; 10.
- 11. North 48° 06' 03" West a distance of 43.47 feet to a 5/8" iron pin with a 1-1/4" plastic identification cap set on the easterly property line of an existing 5.00 acre tract (Deed Volume 203, Page 207);

Thence leaving the center of Grin Hollow Road and along the property line of the existing 5.00 acre tract, North 02° 47' 36" East a distance of 189.29 feet to a 5/8" iron pin with a 1-1/4" plastic identification cap set on the north line of the northwest quarter of the northeast quarter of Section 10:

Thence along the north line of the northwest quarter of the northeast quarter of Section 10, South 87° 12' 29" East a distance of 793.34 feet to the place of beginning, containing 7.874 acres more or less and being subject to the right of way of Grin Hollow Road (Township Road 211) and all other legal easements of record.

All 5/8" x 30" iron pins with 1-1/4" plastic identification caps set are stamped, "SHARRETT - 8019".

Bearings based on the north line of Saltcreek Township Section 10 as surveyed by William R. Shaw, May 13th, 1987 and are to be used to denote angles only.

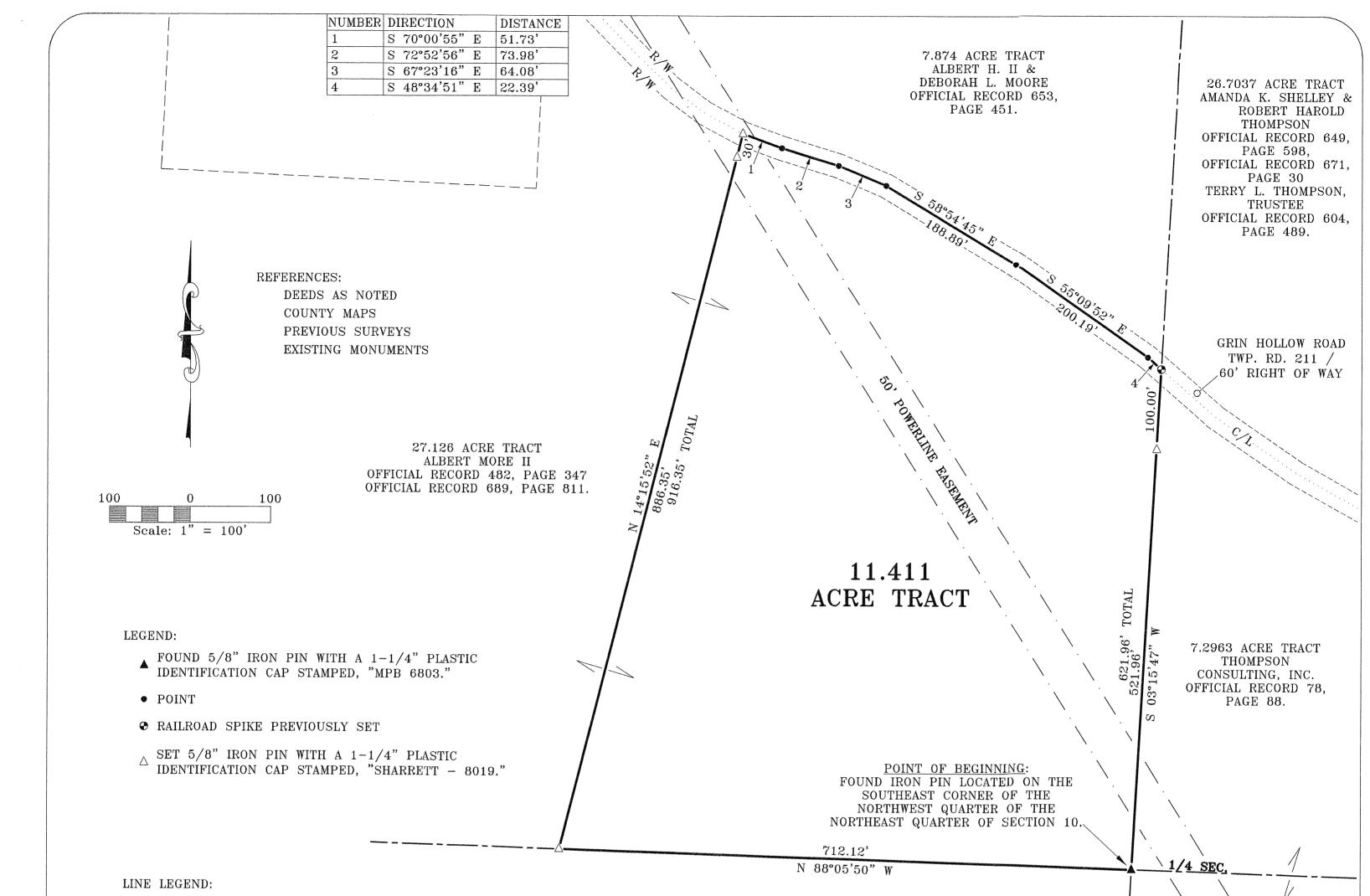
The above described tract was surveyed by Paul R. Sharrett, Ohio Professional Surveyor No. 8019, May 23, 2019 [HO1906].

Date

Paul Sharrettt

PROVED MATHEMATICALLY Sching County Engineer's Office y: 1. Data: M. 6. D. 17. Y. 19





1/4, 1/2, OR SECTION LINE

SURVEYED LINE

OTHER PROPERTY LINE

ROAD RIGHT OF WAY

ROAD CENTERLINE

84 ACRE TRACT THOMPSON CONSULTING, INC. DEED VOLUME 213, PAGE 127.

> APPROVED MATHEMATICALLY Hocking County Engineer's Office By: (W Date: M. 4. D. 8 ¥. 2021

SEC.

NOTES:

·

in the state of the second second

BEING A PART OF A TRACT OF LAND THAT IS NOW OR FORMERLY IN THE NAME OF ALBERT MOORE II AS RECORDED IN OFFICIAL RECORD 482, PAGE 347 AND OFFICIAL RECORD 689, PAGE 811 OF THE HOCKING COUNTY RECORDER'S OFFICE.

11.411 ACRE TRACT BEING SUBJECT TO ALL LEGAL EASEMENTS AND RIGHT OF WAYS OF RECORD.

BEARINGS AND DISTANCES REFLECTED ON THIS PLAT MAY NOT MATCH SURROUNDING SURVEYS DUE TO INACCURACIES FOUND ON SURROUNDING SURVEYS AND IN THE FIELD.

ALL 5/8" x 30" IRON PINS WITH 1-1/4" PLASTIC IDENTIFICATION CAPS ARE STAMPED, "SHARRETT - 8019."

BEARINGS ARE BASED ON THE EAST LINE OF THE NORTHWEST QUARTER OF THE NORTHEAST QUARTER OF SECTION 10 BEING, SOUTH 03° 15' 47" WEST AND ARE TO BE USED TO DENOTE ANGLES ONLY.

I HEREBY CERTIFY THAT AN ACTUAL SURVEY WAS MADE UNDER MY DIRECT SUPERVISION OF THE PREMISES SHOWN HEREON ON THE 3rd DAY OF MARCH, 2021 AND THAT THE PLAT IS A CORRECT REPRESENTATION OF THE PREMISES AS DETERMINED BY SAID SURVEY. I FURTHER CERTIFY THAT THERE ARE NO ENCROACHMENTS EITHER WAY ACROSS ANY BOUNDARY EXCEPT AS SHOWN.

3-3-21

PAUL SHARRETT, P.S. 8019

DATE

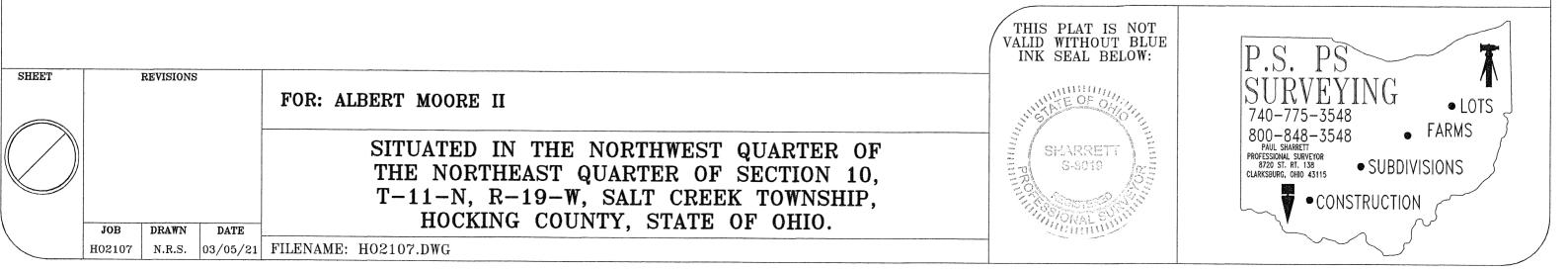


EXHIBIT "A" (11.411 ACRE TRACT)

Being a part of a tract of land that is now or formerly in the name of Albert Moore II as recorded in Official Record 482, Page 347 and Official Record 689, Page 811 of the Hocking County Recorder's Office, said tract being situated in the northwest quarter of the northeast quarter of Section 10, T-11-N, R-19-W, Salt Creek Township, Hocking County, State of Ohio and being more particularly described as follows:

Beginning on a found 5/8" iron pin with a 1-1/4" plastic identification cap stamped "MPB 6803" on the southeast corner of the northwest quarter of the northeast quarter of Section 10;

Thence along the south line of the northwest quarter of the northeast quarter of Section 10, North 88° 05' 50" West a distance of 712.12 feet to a 5/8" iron pin with a 1-1/4" plastic identification cap set;

Thence leaving the south line of the northwest quarter of the northeast quarter of Section 10 and with a line through the grantor's property, North 14° 15' 52" East, passing a 5/8" iron pin with a 1-1/4" plastic identification cap set at 886.35 feet, going a total distance of 916.35 feet to a 5/8" iron pin with a 1-1/4" plastic identification cap set in the center of Grin Hollow Road (Township Road 211 / 60' Right of Way);

Thence along the center of Grin Hollow Road the following six (6) courses:

- 1. South 70° 00' 55" East a distance of 51.73 feet to a point,
- 2. South 72° 52' 56" East a distance of 73.98 feet to a point,
- 3. South 67° 23' 16" East a distance of 64.08 feet to a point,
- 4. South 58° 54' 45" East a distance of 188.89 feet to a point,
- South 55° 09' 52" East a distance of 200.19 feet to a point, and;
 South 48° 34' 51" East a distance of 22.39 feet to a railroad spike previously set found on the east line of the northwest quarter of the northeast quarter of Section 10;

Thence leaving the center of Grin Hollow Road and along the east line of the northwest quarter of the northeast quarter of Section 10, South 03° 15' 47" West, passing a 5/8" iron pin with a 1-1/4" plastic identification cap set at 100.00 feet, going a total distance of 621.96 feet to the place of beginning, containing 11.411 acres more or less and being subject to the right of way of Grin Hollow Road (Township Road 211 / 60' Right of Way) and all other legal easements of record.


All iron pins set being 5/8" x 30" with a 1-1/4" plastic identification cap stamped "SHARRETT 8019".

All bearing based on the east line of the northwest quarter of the northeast quarter of Section 10 being, South 03° 15' 47" West and are to be used to denote angles only.

The above described tract was surveyed by Paul R. Sharrett, Ohio Professional Surveyor No. 8019, March 3, 2021, [HO2107].

Paul Sharrett, P.S. 80 Date

APPROVED MATHEMATICALLY Hocking County Engineer's Office By: CIV Date: M.4 D.8 y.2021



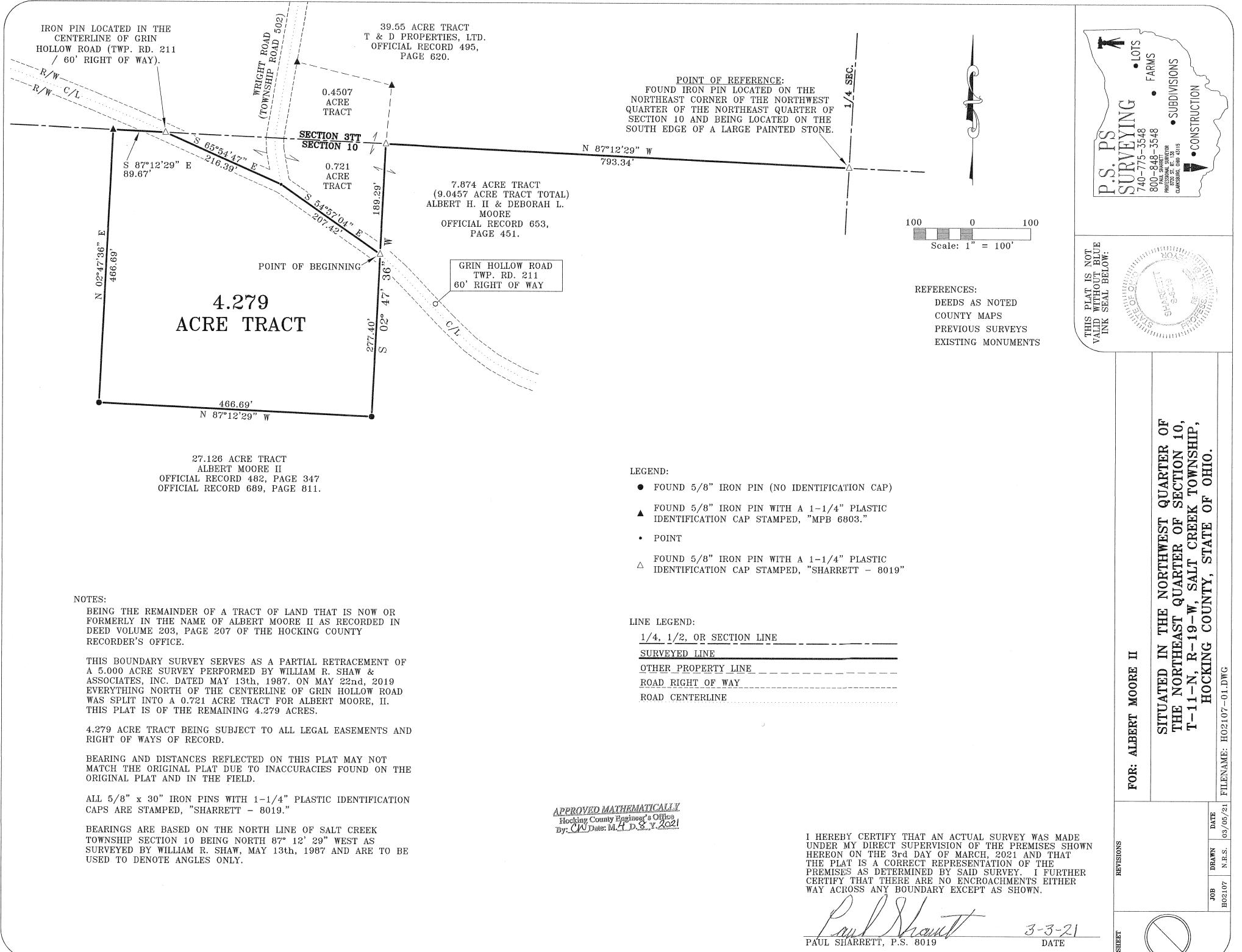


EXHIBIT "A" (4.279 ACRE TRACT)

Being the remainder of d tract of land that is now or formerly in the name of Albert II Moore as recorded in Deed Volume 203, Page 207 of the Hocking County Recorder's Office, said tract being situated in the northwest quarter of the northeast quarter of Section 10, T-11-N, R-19-W, Salt Creek Township, Hocking County, State of Ohio and being more particularly described as follows:

Beginning for reference on a found 5/8" iron pin with a 1-1/4" plastic identification cap stamped "SHARRETT - 8019" on the northeast corner of the northwest quarter of the northeast quarter of Section 10;

Thence along the north line of Section 10, North $87^{\circ} 12' 29''$ West a distance of 793.34 feet to a 5/8'' iron pin with a 1-1/4'' plastic identification cap found stamped "SHARRETT – 8019" on the northeast corner of a 0.721 acre tract (Official Record 653, Page 451);

Thence leaving the north line of Section 10 and along the property line of the 0.721 acre tract, South 02° 47' 36" West a distance of 189.29 feet to a 5/8" iron pin with a 1-1/4" plastic identification cap found stamped "SHARRETT – 8019" in the center of Grin Hollow Road (Township Road 211 / 60' Right of Way), said iron pin being the **principal place of beginning** of the tract herein described:

Thence leaving the center of Grin Hollow Road and along the grantor's property line the following three (3) courses:

- 1. South 02° 47' 36" West a distance of 277.40 feet to a 5/8" iron pin found (no identification cap),
- 2. North 87° 12' 29" West a distance of 466.69 feet to a 5/8" iron pin found (no identification cap, and;
- 3. North 02° 47' 36" East a distance of 466.69 feet to a 5/8" iron pin with a 1-1/4" plastic identification cap found stamped "MPB 6803" on the north line of Section 10;

Thence along the north line of Section 10, South $87^{\circ} 12' 29''$ East a distance of 89.67 feet to a 5/8'' iron pin with a 1-1/4'' plastic identification cap found stamped "SHARRETT – 8019'' in the center of Grin Hollow Road;

Thence along the center of Grin Hollow Road the following two (2) courses:

- 1. South 65° 54' 47" East a distance of 216.39 feet to a point, and;
- 2. South 54° 57' 04'' East a distance of 207.42 feet to the **principal place of beginning**, containing **4.279 acres** more or less and being subject to the right of way of Grin Hollow Road (Township Road 211 / 60' Right of Way) and all other legal easements of record.

All bearing based on the north line of Section 10 being North 87° 12' 29" West as surveyed by William R. Shaw, May 13, 1987 and are to be used to denote angles only.

The above described tract was surveyed by Paul R. Sharrett, Ohio Professional Surveyor No. 8019, March 3, 2021, [HO2107].

Paul Sharrett, P.S. 8019 Date



APPROVED MATHEMATICALLY Hocking County Engineer's Office By: CN Date: M. D. E.Y. 2000

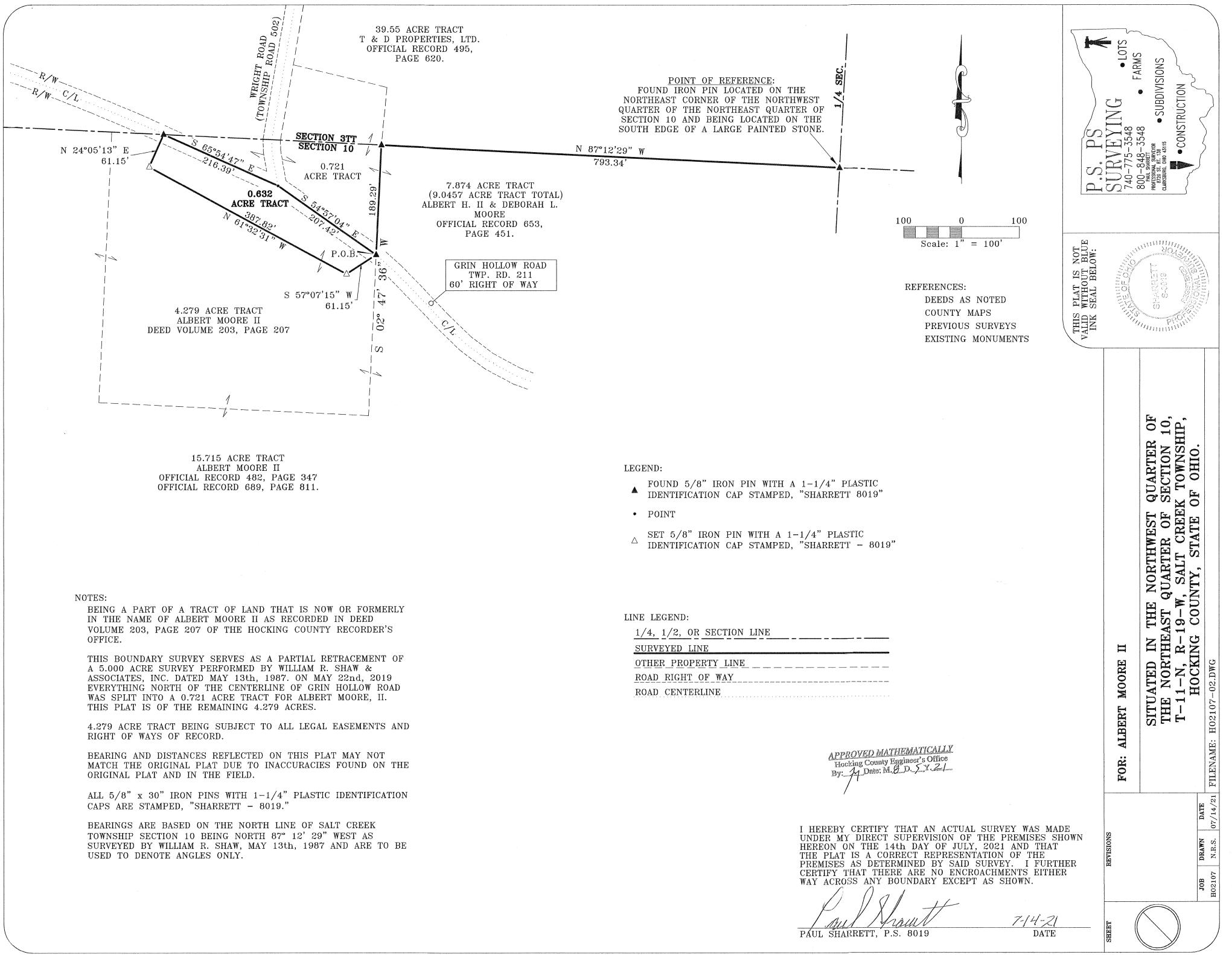


EXHIBIT "A" (0.632 ACRE TRACT)

Being a part of a tract of land that is now or formerly in the name of Albert II Moore as recorded in Deed Volume 203, Page 207 of the Hocking County Recorder's Office, said tract being situated in the northwest quarter of the northeast quarter of Section 10, T-11-N, R-19-W, Salt Creek Township, Hocking County, State of Ohio and being more particularly described as follows:

Beginning for reference on a found 5/8" iron pin with a 1-1/4" plastic identification cap stamped "SHARRETT - 8019" on the northeast corner of the northwest quarter of the northeast quarter of Section 10;

Thence along the north line of Section 10, North 87° 12' 29" West a distance of 793.34 feet to a 5/8" iron pin with a 1-1/4" plastic identification cap found stamped "SHARRETT – 8019" on the northeast corner of a 0.721 acre tract (Official Record 653, Page 451);

Thence leaving the north line of Section 10 and along the property line of the 0.721 acre tract, South 02° 47' 36" West a distance of 189.29 feet to a 5/8" iron pin with a 1-1/4" plastic identification cap found stamped "SHARRETT - 8019" in the center of Grin Hollow Road (Township Road 211 / 60' Right of Way), said iron pin being the principal place of beginning of the tract herein described:

Thence leaving the center of Grin Hollow Road and with a line through the grantor's property the following three (3) courses:

- 1. South 57° 07' 15" West a distance of 61.15 feet to a 5/8" iron pin with a 1-1/4" plastic *identification cap set,*
- 2. North 61° 32' 31" West a distance of 387.82 feet to a 5/8" iron pin with a 1-1/4" plastic identification cap set, and;
- North 24° 05' 13" East a distance of 61.15 feet to a 5/8" iron pin with a 1-1/4" plastic identification cap found stamped "SHARRETT – 8019" in the center of Grin Hollow Road;

Thence along the center of Grin Hollow Road the following two (2) courses:

- 1. South 65° 54' 47" East a distance of 216.39 feet to a point, and;
- 2. South 54° 57' 04" East a distance of 207.42 feet to the principal place of beginning, containing 0.632 acres more or less and being subject to the right of way of Grin Hollow Road (Township Road 211 / 60' Right of Way) and all other legal easements of record.

All bearings are based on the north line of Section 10 being North 87° 12' 29" West as surveyed by William R. Shaw, May 13, 1987 and are to be used to denote angles only.

The above described tract was surveyed by Paul R. Sharrett, Ohio Professional Surveyor No. 8019, July 14, 2021, [HO2107].

AX. Paul Sharrett, P.S. 8019



APPROVED MATHEMATICALLY Hocking County Engineer's Office By:_____Date: M. B_D. 5_ Y. 2/ Rv