

# PRITCHARD LAND SURVEYING, INC.



Ernest L. Pritchard, P.S. 283 S. McArthur Street • Chillicothe, Ohio 45601 Phone: (614) 773-5039

Description of a 0.257 Acre Tract for Arron Redman

Situated in the Township of Salt Creek, County of Hocking, State of Ohio, and being a part of Section 18, Township 11 North, Range 19 West, and also being a part of a 2.6519 Acre Tract conveyed to Cena Jeanette Hettinger and Chris Eugene Hart by Fiduciary Deed dated August 18, 1993 and recorded in Volume 25, Page 104 of the Hocking County Official Records, and being more precisely described as follows:

Beginning at an iron pin (set) at the southeast corner of Section 13, T-10N, R-20W, Colerain Township, Ross County, Ohio and Arron Redman (Vol. \_\_\_\_, Pg. \_\_\_\_ R.C.D.R.; 1.020 ac. tr.);

Thence, along a portion of the east line of Section 13, T-10N, R-20W and said Arron Redman and a portion of the west line of Section 18, T-11N, R-19W, N00°06'04"W, 290.19 feet to and iron pin (set);

Thence, with a new division line through the tract of which this is a part N83°56'33"E, 37.84 feet to a point;

Thence, along the centerline of S.R. 327 with the following four (4) courses:

S01°12'51"E, 77.46 feet to a point, S01°21'27"W, 152.85 feet to a point, S12°11'37"W, 99.94 feet to a point, S23°01'47"W, 35.56 feet to a railroad spike (found);

Thence, along a portion of the west line of Section 18, T-11N, R-19W, N00°06'08"W, 66.47 feet to the place of beginning.

Containing 0.257 acres.

Bearings are based upon magnetic north.

Subject to the existing road right-of-way of S.R. 327.

All iron pins set are 5/8" dia. re-bar with I.D. cap stamped "PRITCHARD P.S. 6837".

The foregoing description was based upon a survey made June 27, 1997 by Ernest L. Pritchard, Ohio Registered Professional Surveyor #6837.





· K.

SALT CREEK 18 2.9829 AL. BESILG A PART OF THE SWITA OF THE NWITA OF SEC. 18, SALT CREEK TWP., T-114, R-19W, ACKSUG CO., 0450

NOTE: CITED BENETALGE AND BASED OU THE WEST LINE OF SEC. 18 AS RUNNING DUE MORTH & SOUTH.

NEW COR. OF THE SW/A 7 OF THE NW /A OF SEC. 18, T-1W, R-19W 8 PN NO H (JRON PIPE (FD.) BEARS 1 383'25'29 W 0.56 FT. VOL. 69,56.102 FROM COR.) (83°25'29'E 267.94 SW COR. 0.61 AC. TRACT, VOL. 109, 96.102 5月°2530万 392.85 2.9829 Ac. (PT. OF YOL ی الا 0 D. CAMPBELL 139, 86.775) VOL. 134, Ro. 185 26.652 VOL. 200, 86. 565 578° 02' 23'W 101.17:0 256.)A X V えの リアカイマノ 5115 j. Ŕ 2 g x 200 739 REFERENCES: SCALE: )"=200' = /2" store PIN(5) W/ID CAP ω ñ d COUNTY TAX PLATES 707 = R/R SPIKE (FD.) D SURVERS OF RECORD = JRON PIDE (FD.)  $(\odot)$ DEEDS (AS NOTED) Approved - Mathematically APPROVED Hocking County Engineer's office By M GH Date 6-LOGAN-HOCKING COUNTY HEALTH DEPT. SUBDIVISION REGULATIONS WAIVED Date JUN 21, 1990 MHM PENDING HEALTH DEPT APPROVAL ANTAN MULTINI JATE 6-21-90 **O** BY PLAT PREPARED FROM GURVEY MADE MICHAEL F JULLE A, 1990, BY: HIMM BERRY Ń - Q  $\mathcal{N}$ Ζ., OUSD REGISTERED SURVEYOR A 4803 6.

Being a part of the premises last transferred to David J. & Linda White in Vol. 139, Pg. 775, Hocking Co. Deed Records, situated in the SW4 of the NW4 of Sec. 18, Salt Creek Twp., T-11N, R-19W, Hocking Co., Ohio, and being more particularly described as follows:

Beginning at a point on the west line of said Sec. 18, said point being the SW corner of an 0.61 acre tract described in Vol. 109, Pg. 102, and being referenced by the NW corner of the SW½ of the NW½ of Sec. 18 which bears, by previous survey, North a distance of 825.00 ft., said beginning point being further referenced by an iron pipe found which bears S  $83^{\circ}$  25' 29" W a distance of 0.56 ft.;

Thence, with the south line of said 0.61 acre tract, N  $83^{\circ}$  25' 29" E a distance of 267.94 ft. to a R/R spike found in the center of St. Rt. No. 327;

Thence, with the center of St. Rt. 327 S  $14^{\circ}$  25' 30" E a distance of 392.85 ft. to a point;

Thence, leaving said road and with a new line, S 78° 02' 23" W, passing an iron pin set at 26.65 ft., going a total distance of 256.14 ft. to an iron pin set;

Thence S 77° 14' 41" W, passing an iron pin set at 101.17 ft., going a total distance of 116.32 ft. to a point on the west line of said Sec. 18;

Thence, with said west line, North a distance of 428.55 ft. to the place of beginning, containing 2.9829 acres, more or less, and being subject to the right-of-way of St. Rt. 327 and all valid easements.

Cited bearings are based on the west line of Sec. 18 of Salt Creek Twp. as running due North & South.

All iron pins described as being set are  $1/2" \ge 30"$  with an attached plastic identification cap.

The above description is the result of an actual survey made by Michael P. Berry, Ohio Registered Surveyor No. 6803, on June 4, 1990.

Approved - Mathematically Hocking County Engineer's office Date 6-

6803

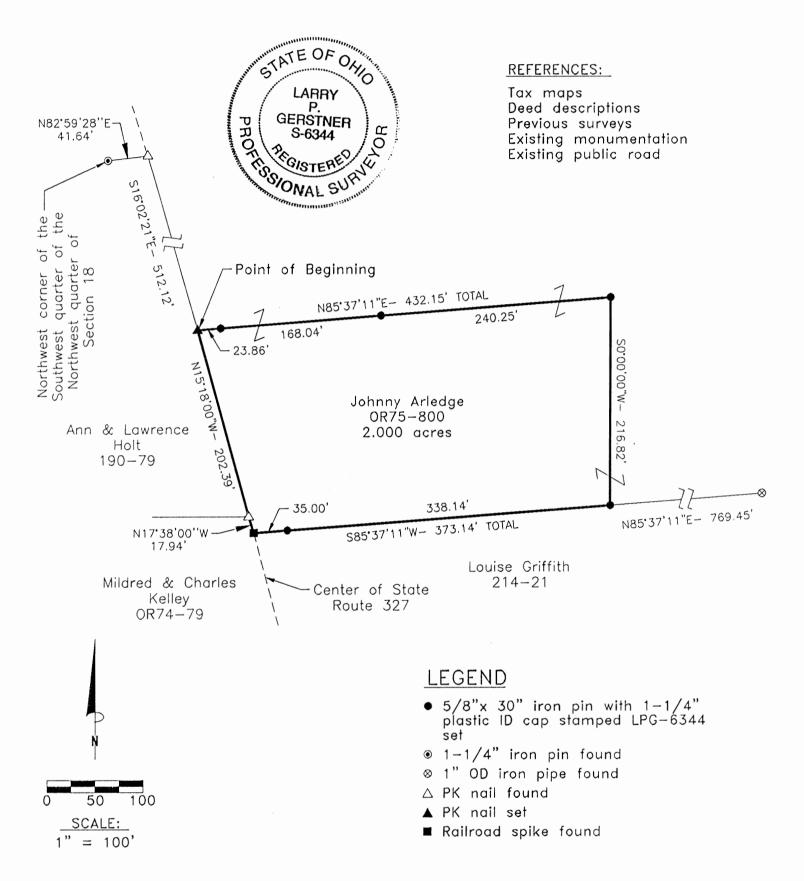
SUBDIVISION REQUINTIONS WAIVED PENDING HEALTH DEPT APPROVAL

DATE 6-21-90

APPROVED LOGAN-HOCKING COUNTY HEALTH DEPT. Date JUN 21, 1990 M HM

SALT CREEK 18 2.00 A.

Situated in Salt Creek Township, Hocking County, Ohio; being part of the Southwest quarter of the Northwest quarter of Section 18, Township 11, Range 19.



#### REFERENCE BEARING:

The West line of Section 18 as South 0 degrees 00 minutes 00 seconds West. Bearings are based upon an assumed meridian and are to denote angles only.

#### CERTIFICATION:

I hereby certify that an actual survey was made under my supervision of the premises shown hereon on the 28th day of April, 1998 and that the plat is a correct representation of the premises as described by said survey.

Approved - Mathematically Hocking County Engineer's office By KEN Date 5-1-18	SUBDIVISION REGULATIONS WAIVED PENDING HEALTH DEPT. APPROVAL
6) <u>A</u> Data 5 1-1	BYDATE_5-1-98 Registered Surveyor No. 6344
Survey by:	Larry P. Gerstner - Engineering and Surveying 9 East Second Street, Suite A, Logan, Ohio 43138 (740) 385-4260

## SURVEY DESCRIPTION OF A 2.000 ACRE TRACT FOR JOHNNY ARLEDGE

Situated in Salt Creek Township, Hocking County, Ohio; being part of the Southwest quarter of the Northwest quarter of Section 18, Township 11, Range 19; and being more particularly described as follows:

Commencing for reference at a 1-1/4" iron pin found at the Northwest corner of the Southwest quarter of the Northwest quarter of Section 18; thence North 82 degrees 59 minutes 28 seconds East a distance of 41.64 feet to a PK nail found in the center of State Route 327; thence South 16 degrees 02 minutes 21 seconds East a distance of 512.12 feet to a PK nail set in the center of State Route 327 and being the point of **Beginning** of the tract of land to be described;

thence leaving the center of State Route 327 North 85 degrees 37 minutes 11 seconds East a distance of 432.15 feet to a 5/8" iron pin set and passing 5/8" iron pins set at distances of 23.86 feet and 191.90 feet;

thence South 0 degrees 00 minutes 00 seconds West a distance of 216.82 feet to a 5/8" iron pin set, from which a 1" OD iron pipe found bears North 85 degrees 37 minutes 11 seconds East at a distance of 769.45 feet;

thence South 85 degrees 37 minutes 11 seconds West a distance of 373.14 feet to a railroad spike found in the center of State Route 327 and passing a 5/8" iron pin set at a distance of 338.14 feet;

thence with the center of State Route 327 the following two bearings and distances:

1) North 17 degrees 38 minutes 00 seconds West a distance of 17.94 feet to a PK nail found;

2) North 15 degrees 18 minutes 00 seconds West a distance of 202.39 feet to the point of beginning, containing 2.000 acres more or less, subject to the public easement of State Route 327 and any other public or private easements of record.

The above 2.000 acre survey is intended to describe part of the 19.49 acre tract as deeded to Johnny Arledge, deed reference Volume OR75, Page 800, Hocking County Recorder's Office. This survey was based upon information obtained from tax maps, deed descriptions, previous surveys, existing monumentation, and an existing public road. The reference bearing for this survey is the West line of Section 18 as South 0 degrees 00 minutes 00 seconds West. Bearings are based upon an assumed meridian and are to denote angles only. All iron pins set by this survey are 5/8" by 30" and are capped by a 1-1/4" plastic identification cap stamped LPG-6344. The above described property was surveyed by Larry P. Gerstner, Ohio Registered Surveyor No. 6344, on April 28, 1998.



Approved - Mathematically Hocking County Engineer's office Au Date 5-1-98 aug P. Deste

SUBDIVISION REQULATIONS WAINED PENDING HEALTH DEPT APPTICIAL BY DATE 5-1-48

Survey by: Larry P. Gerstner - Engineering and Surveying 9 East Second Street, Suite A, Logan, Ohio 43138 385-4260

SAItcher K #19 1353 1880 East 80 Rods N.W. Cari, 5.w. 14, 25Ac. N.W. 1/4, Se S of Sec, 18 Balt Citork Tupis Hecking Co., Q, 597 <sup>-</sup> 5.88°-16'-53'E. 2.563 Ac. 88:12'-26''LU. 1129,80' 1'= 300' July 3-78

DESCRIPTION: Situated in the State of Ohio, County of Hocking Township of Balt Greek, being a part of the Southwest Quarter, of the Northwest Quarter of Section No. 18, T. 11, R. 19, and bounded as follows:

Beginning at a corner post at the Southeast corner of the tract herein described and the "outheast corner of the tract of which this tract was a part, 25.00 acres, said post bears, East 80.00 rods and South 50.00 rods from the Northwest cor ner of the Southwest Quarter, of the North west Quarter of said Section No. 18; t hence N.88°-12\*\*26"W. 1129.80 ft. to a railroad spike in the center of State Route No. 327; thence with the center of said State Route No. 327, N.08°-17\*W. 99.00 ft. to a railroad spike; thence leaving said road, S 38°-16'-53"E. 1144.02 ft. to an iron pin; thence South 99.00 ft. to the beginning.

Containing 2.563 acres, more or less, being a new survey of the same premises as described in Deed Vol. 142 Page 619, said to contain 2.3 acres, now owned by Jerry E. Keaton and Lois L. Keaton. +631

> Approved - Mathematically Hocking County Engineer's Office By AMIENNC Date 427-78



Salt Creek 18 N.W. Corner Of S/W /4 of N/W /4 of Section 18 Township 11, Engely Salt Creek Township Deed Call- 1320 I,P,Set O.B. 5. 17°03'E. Spt. 23.20 A"-L 25 Acre original Harold H. Hudson Deed Brok 101, 79309 dree ~ 825 14-Acs S. 20022 Approved - Mathematically Hocking County Engineer's office Sy P-FN Date 10-14-83 ų P. R. Spike Set Бy\_ 77.76 0 of NW 14 P.O.B. Farcels A + B 28" For SURDIVISION REGULATIONS Parce / 1/2 NG HEALTH DEPT. AT "B" 09.50 th MW. C. .. Of 4/2 DATE 10-14-87 AACS MAGNETZ 202 APPROVED R.R.Spike 5.8. CEERS POUNTY 10030 てもつ 85°00'E 10-27-83 Parcel 200 R. R. Spike Set 0.67 t Acs Deed Call-11.58.2 Deed Call- 1058. Deed Call W~ 1320 Not To Save 268.20' 5.85°00'W, Note: Parcel "1" To Rasurvey 1/102 Division of Tract in D.B. 109, 19102 SURVEY & DIVISION OF PART et.P. 8 OF HAROLD H. HUDSON 25 ACRE TRACT, SINATED IN SEC. 18, TOWNSNIPI, RANGE 19, SALT CREEK, TOWNSHIP, HOCKING COUNTY ATTIC 3 ر) 0 G.H. SMITH SURVETORS OF GILBERT SMITH ALL CORNERS WERE MARKED AS FER I SHOWN WITH (IRON PINS SET) HAVE G.H.SMITH S-5888 THIS SURVEY WAS AS SHOWN ON THIS DRAWING, NO THI AND/OR THPLIED EXCEPT CORNERS WERE MARKED AS PER THIS THOSE PLASTIC YELLOWCAP Repared for the ci AS SHOWN ON THIS DRAWING, NO THIRD PAR EXTENDED AND/OR IMPLIED EXCEPT FOR SA CONTRACTORS. ADJOINING PROPERTY OWNERS LIENTS, AGENTS, AND/OR ARE NOT COVERED. Revisions & Notes: SURVEY OF PARCEL B: G.H.SMITH SURVEYORS . ٩. JOB NO P.O. BOX 40302 83C-11250 LOCKPORT CT. • CINCINNATI, OHIO 45240 FIELD BY: R. DATE: OCT. 07 OFFICE: 10A 851-9079 887-5027 ORAWN BY GNS DATE: OCT. SCALE: 1" = 1001

Parce / A"

2

DESCRIPTION OF A 1.14 ACRES OF LAND SITUATED IN THE SOUTHWEST QUARTER OF THE NORTHWEST QUARTER OF SECTION 18; TOWNSHIP 11; RANGE 19; SALTCREEK TOWNSHIP; KOCKING COUNTY ONIO AND BEING MORE ACCURATELY DESCRIBED AS FOLLOWS:

BEGINNING AT AN IRON PIN SET WITH AN I.D. CAP IN THE NORTHWEST CORNER OF THE SOUTHWEST QUARTER OF THE NORTHWEST QUARTER OF SECTION 18; THENCE NORTH  $85^{\circ}$  CO'EAST A DISTANCE OF 41.59 FEET TO A SPIKE FO. IN THE CENTERLINR OF STATE ROUTE 327; THENCE WITH THE CENTERLINE OF SAID ROAD SOUTH  $17^{\circ}$  CO'EAST A DISTANCE OF 23.20 FEET TO A SPIKE SET; THENCE SOURH  $13^{\circ}$  46'EAST A DISTANCE OF 465.28 FEET TO A SPIKE SET; THENCE NORTH  $81^{\circ}$  CO'WEST A DISTANCE OF 177.76 FEET TO A IRON PIN SET WITH AN I.D.CAP IN THE BOSS AND BOCKING COUNTY LINE; THENCE WITH SAID COUNTY LINE NORTH  $2^{\circ}$  CO'EAST, A DISTANCE OF 443.28 FEET TO AN IRON PIN THE TRUE PLACE OF BEGINNING AND CONTAINING 1.14 ACRES OF LAND SUBJECT TO ALL EASEMENTS AND RIGHT-OF-WAYS OF RECORDS. A SURVEY OF THE ABOVE WAS MADE IN SEPTEMBER 1983 BY G.N.SMITH REGISTERED SUBVEYOR 5888. The Basis of Bearings for This Survey was Established by using magnetic Nouth. This Survey is A Part of a Tract Recorded in Deed Book 101, Page 309 (Parcel A also Deed Book 109, Page 103

> Approved - Mathematically Hocking County Engineer's offic. By P. F.N. Date 10-14-07

> > E 10-14-83

BY A DAT

Purcel "B"

DESCRIPTION OF A 1.14 ACRE PARCEL OF LAND SITUATED IN THE SOUTHWEST QUARTER OF THE NORTHWEST QUARTER OF SECTION 18; TOWNSHIP 11; RANGE 19; SALTCREEK TOWNSHIP; MOCKING COUNTY; ONIO AND BEING MORE ACCURATELY DESCRIBED AS FOLLOWS:

OMYMANGING AT AN IRON PIN SET WITH AN I.D.CAP IN THE NORTHWEST CORNER OF THE SOUTHWEST QUARTER OF THE NORTHWEST QUARTER OF SECTION 18; THENCE WITH ROSS AND MOCKING COUNTY LINE SOUTH 2-09 WEST A DISTANCE OF 443.28 FEET TO AN IRON PIN SET-WITH AN I.D.CAP; THE TRUE PLACE OF BEGINNING; THENCESOUTH 81-06 EAST A DISTANCE OF 177.76 FEET TO A SPIKE SET IN THE CENTERLINE OF STATE ROUTE 327; THENCE WITH THE CENTERLINE OF SAID ROAD SOUTH 13-09 EAST A DISTANCE OF 223.70 FEET TO A SPIKE SET IN THE CENTERLINE OF STATE ROUTE 327; THENCE SOUTH 85-00' WEST A DISTANCE OF 237.41 FEET TO AN IRON PIN WITH AN I.D.CAP SET IN THE ROSS AND MOCKING COUNTY LINE; THENCE WITH SAID COUNTY LINE NORTH 2-09 EAST A DISTANCE OF 266.22 FEET TO AN IRON PIN THE TRUE PLACE OF BEGINNING AND CONTAINING 1.14 ACRES OF LAND SUBJECT TO ALL EASEMENTS AND RIGHT-OF-WAYS OF RECORD.

A SURVEY OF THE ABOVE WAS MADE IN SEPTEMBER 1983 BY G.N. SMITH REGISTERED SURVEYOR 5808. This Basis of Bearings for This Survey was established by using Magnetic Nonth. This survey is a Part of a Tract Recorded IN Deed Book 101, Page 309 (Parcel "B" also Deed Book 109, Page 107)

> Approved - Mathematically Hocking County Engineer's offic. By D-FN Date (0-14-03

SUBDIVISION REGULATIONS WAIVED FOROUNG HEALTH DEPT. ADDREV DATE (014-87

Parcel "C."

CORRECTIVE DEED

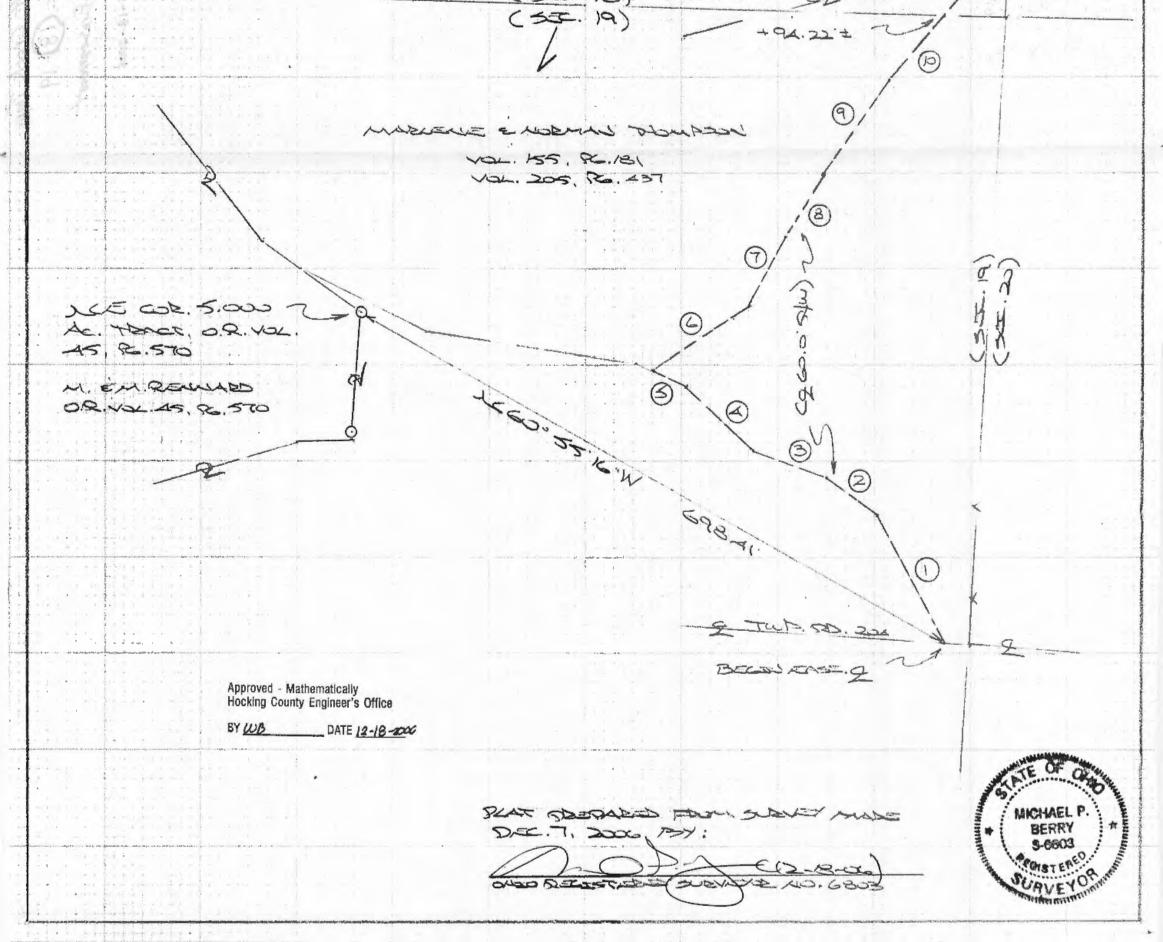
DESCRIPTION OF A 0.67 ACRES OF LAND SITUATED IN THE SOUTHWEST QUARTER OF THE NORTHWEST QUARTER OF SECTION 18, TOWNSHIP 11, RANGE 19; SALT CREEK TOWNSHIP, NOCKING COUNTY, OHIO AND BEING MORE ACCURATELY DESCRIBED AS FOLLOWS:

BEGINNING AT AN IRON PIN SET WITH AN I. D. CAP IN THE NORTHWEST CORNER OF THE SOUTHWEST QUARTER OF THE NORTHWEST QUARTER OF SECTION 18; THENCE WITH THE ROSS AND NOCKING COUNTY LINE SOUTH 2-09 WEST A DISTANCE OF 709.50 FEET TO AN IRON PIN WITH AN I.D. CAP SET; THENCE NORTH 85-00 EAST A DISTANCE OF 237.41 FEET TO A SPIKE SET IN THE CENTERLINE OF STATE ROUTE 327; THENCE SOUTH 13-09 EAST A DISTANCE OF 115.77 FEET TO A SPIKE SET IN THE CENTERLINE OF STATE ROUTE 327; THENCE SOUTH 85-00 WEST A DISTANCE OF 268.20 FEET TO AN IRON PIN WITH AN I.D. CAP SET IN THE ROSS AND WOCKING COUNTY LINE; THENCE WITH SAID COUNTY LAME NORTH 2-09 EAST A DISTANCE OF 115.50 FEET TO AN IRON PIN THE TRUE PLACE OF BEGINNING AND CONTALLING 0.67 ACRES OF LAND SUBJECT TO ALL EASEMENTS AND \*1GHT-OF-WAYS OF RECORD.

A SURVE OF THE ABOVE WAS MADE IN SEPT. 1983 BY G.H. SMITH RECISTERED SURVEYOR 5888. The Basis of Bearing for This Survey was Established by using Magnetic Nouth. This survey is A Part of A tract Recorded in Deed Book 101, Page 309. (Parcel "C" also Deed Book 109, Page 102)

> Approved - Mathematically Hocking County Engineer's office 5y/0-14-87

PLAT SHOWING CENTERLINE OF 60.0 FT. WIDE INGRESS AND ISDEES EASENVENT ACDOSS PART OF DIS NEX OF THE NEW OF SEC. 19 AND ACROSS SART OF THE SEX OF THE SEX OF SER. 18, SALT ODER TUP, THU, 2-19W, Macasico CO., OHIO 1 WOTE: CIENT AD TO MERCE AND NO CECHE SALENCE STORE CIENCE STOL AC. TEACT DESCRIPTED EN OR. VOL. 45, PG. 570. GN O ESSEMENT & COLOSES: B () XS 28'A9 A7"W 153.75 2) 1652 AG'IL W 2 E 63.89' 3 2670-45 24 W 84.27 けい (A) LE AT'IS'IL'W 92.10 (3) ILCO : 34'AT'W 39,99 () 262,250,20 E 122.88 (TILZ'SA'OS'E 76.93' (8) XC31'22'00'E 77.29' 50 12 200 ALX 31 AXE 118.73' (Server: )=>00) AND AND AG @ LC 39. AZ'AIE 122.03 (me. was) had were act of a (1) 2522'A9'SO'E W/1" PLASSE ID GAD STANDED 30.06' R "A.D.B5-6303" @ LLB'AL'35E 192.81 r'A (3) 160 AQ 08 W 181.96' 3 (ALL) AUDE 216.01 a (B) 23.2011E 182.32 w (F) XC 6'00'00'E 152.00' (7) LC 26 00 00 E 77.42' 0 Sq. P. Dawy 0 ( ST. 18)



### DESCRIPTION OF EASEMENT CENTERLINE

Being a 60.0 ft. wide easement for the purpose of ingress and egress across part of tracts described in Vol. 155, Pg. 181, and Vol. 205, Pg. 437, Hocking Co. Deed Records, situated in the NE ¼ of the NE ¼ of Sec. 19 and the SE ¼ of the SE ¼ of Sec. 18, Salt Creek Twp., T-11N, R-19W, Hocking Co., Ohio. The centerline of said easement is described as follows:

Beginning at the intersection of the centerline of a private roadway with the centerline of Twp. Rd. No 204 from which an iron pin previously set on the NE corner of the 5.000 Ac. described in O.R. Vol. 45, Pg. 570, bears N 60 degrees 55' 16" W a distance of 698.41 ft.;

Thence with the centerline of said private roadway the following seventeen (17) courses:

- 1) N 28 degrees 49' 47" W a distance of 153.75 ft. to a point;
  - 2) N 52 degrees 46' 11" W a distance of 63.89 ft. to a point;
  - 3) N 70 degrees 45' 24" W a distance of 84.27 ft. to a point;
  - 4) N 47 degrees 15' 16" W a distance of 92.10 ft. to a point;
  - 5) N 60 degrees 34' 47" W a distance of 39.99 ft to a point;

6) N 57 degrees 50' 59" E a distance of 122.88 ft. to a point;

- 7) N 25 degrees 54' 05" E a distance of 76.93 ft. to a point;
- 8) N 31 degrees 22' 00" E a distance of 77.29 ft. to a point;
- 9) N 34 degrees 19' 26" E a distance of 118.73 ft. to a point;

10) N 39 degrees 42' 41" E a distance of 122.03 ft. to a point;

- 11) N 22 degrees 49' 50" E a distance of 30.06 ft. to a point;
- 12) N 8 degrees 46' 35" E a distance of 192.81 ft. to a point;
- 13) N 0 degrees 49' 08" W a distance of 181.96 ft. to a point;
- 14) N 1 degrees 41' 30" E a distance of 216.01 ft. to a point;
- 15) N 3 degrees 20' 11" E a distance of 182.32 ft. to a point;
- 16) N 6 degrees 00' 00" E a distance of 152.00 ft. to a point;
- 17) N 26 degrees 00' 00" E a distance of 77.42 ft. to a point of termination on the east line of the SE ¼ of the SE ¼ of Sec. 18.

Cited bearings are based on the bearing system of the 5.000 Ac. tract described in O.R. Vol. 45, Pg. 570.

All iron pins described as being previously set are  $\frac{1}{2}$ " X 30" with a 1" plastic I.D. cap stamped "M.P.B. S-6803".

The above description is the result of an actual survey made by Michael P. Berry, Ohio Registered Surveyor No. 6803, on Dec. 7, 2006.

Approved - Mathematically Hocking County Engineer's Office

BY WB DATE 12-18-2000

-(8-CIŻ Michael P. Berry #6803 0

BETWE A PAST OF THE W/2 OF THE SW/4 OF SEC. 18, SALT CREEK TUP, T-IW, R-AW, Hockshie Co., 0450 NOTE CARED DEALERING ARE BASED ON A SARVIOUS SUMMER AND ARE FOR THE DEDEMINATION OF ANNALS GUIN. 20 D. 11. WHERE, W. 139, 86.775 A. ALW LOR. 10.60 AC. TRACT, Te C VOL. 193, 95. 247 3 205.28 - 4 ARK . LEA 29 OUE 1 US 5' STA RESERIED BY SEENSOUD (Astimas) 518"1047 W 247.92" 133 1df 25 50-513 51 29"W 22 120.49 5 4 6159 Vir 10X 40 ALA N 58° 35 34 W 6 502 133.87 E. REDAE. ET.AL. 193-447, ELC. 10.40 (SA° 38 ON W 349.71 K PN 3 W'TH'TI'EE 131.75 h A 5 50 100 200 N 50"08'58"W SCALE 1=100 0 72.35 0 O=/2" show Pow(5)w(50 cap · = seon Pari (FD.). · = S.K. MAEL (FD) H-A - EXISTING FEAKE REFERENCES "12'51'E COUNTY TAX PLATS 51 SURLEYS OF REARD 391.73 1800 PLAT RECORDS DEEDS (AS NOTED) Approved - Mathematically 1749 Hocking County Engineer's By A JH . Date 31993 264 1 400 CONDITIONAL APPROVAL/TRANSFER-Net to 27. be used as separate building site or transferred as an independent parcel in the Inture without Planning Commission and/or 215.00 health Dept. approval. A 21'27 W 152.85 BEARS Ł 50.05 (SUE) 512°1137'W 99.94 0 523°01'A7"W 35.56 OF OF DIE OF CHI MICHAEL P. FLAT PREPARED FROM SUBJEY MAD BER AY MADOCH 17, 1993, 15Y: S-5/203 FGISTER COC Wandersten section 18 OND RECENCED SUEVOOR/AU. 6803

#### DESCRIPTION OF SURVEY FOR MR, DALE RIDDLE

SALT CREEK

2.6519 AL.

Being a part of a tract of land last transferred in Vol. 193, Pg. 447, Hocking Co, Deed Records, situated in the W<sup>1</sup><sub>2</sub> of the SW<sup>1</sup><sub>4</sub> of Sec. 18, Salt Creek Twp., T-11N, R-19W, Hocking Co., Ohio; and being more particularly described as follows:

Beginning at an iron pin found on the NW corner of the 10.60 acre tract described in Vol. 193, Pg. 447;

Thence, with the north line of said 10.60 acre tract, N 89<sup>0</sup> 29' 04" E a distance of 205.28 ft. to a P.K. nail found in the center of St. Rt. 327;

Thence with the center of St. Rt. 327 the following ten (10) courses:

1) S  $18^{\circ}$  10' 47" W a distance of 247.92 ft. to a point;

2) S 13<sup>0</sup> 51' 29" W a distance of 120.49 ft. to a point;

3) S 8° 35' 34" W a distance of 133.87 ft. to a point;

4) S  $4^{\circ}$  38' 04" W a distance of 349.71 ft. to a poing;

5) S 3<sup>0</sup> 17' 47" W a distance of 131.75 ft. to a point;

6) S  $0^{\circ}$  08' 58" W a distance of 72.35 ft. to a point;

7) S 1<sup>o</sup> 12' 51" E a distance of 391.73 ft. to a point;

8) S  $1^{\circ}$  21' 27" W a distance of 152.85 ft. to a point;

9) S  $12^{\circ}$  11' 37" W a distance of 99.94 ft. to a point;

10) S 23<sup>o</sup> 01' 47" W a distance of 35.56 ft. to a point, said point being referenced by an iron pin set which bears N 5<sup>o</sup> 18' 27" E distance of 50.05 ft.;

Thence, with the west line of Sec. 18, N  $0^{\circ}$  25' 32" W a distance of 1710.40 ft. to the place of beginning, containing 2.6519 acres, more or less, and being subject to the right-of-way of St. Rt. 327 and all valid easements.

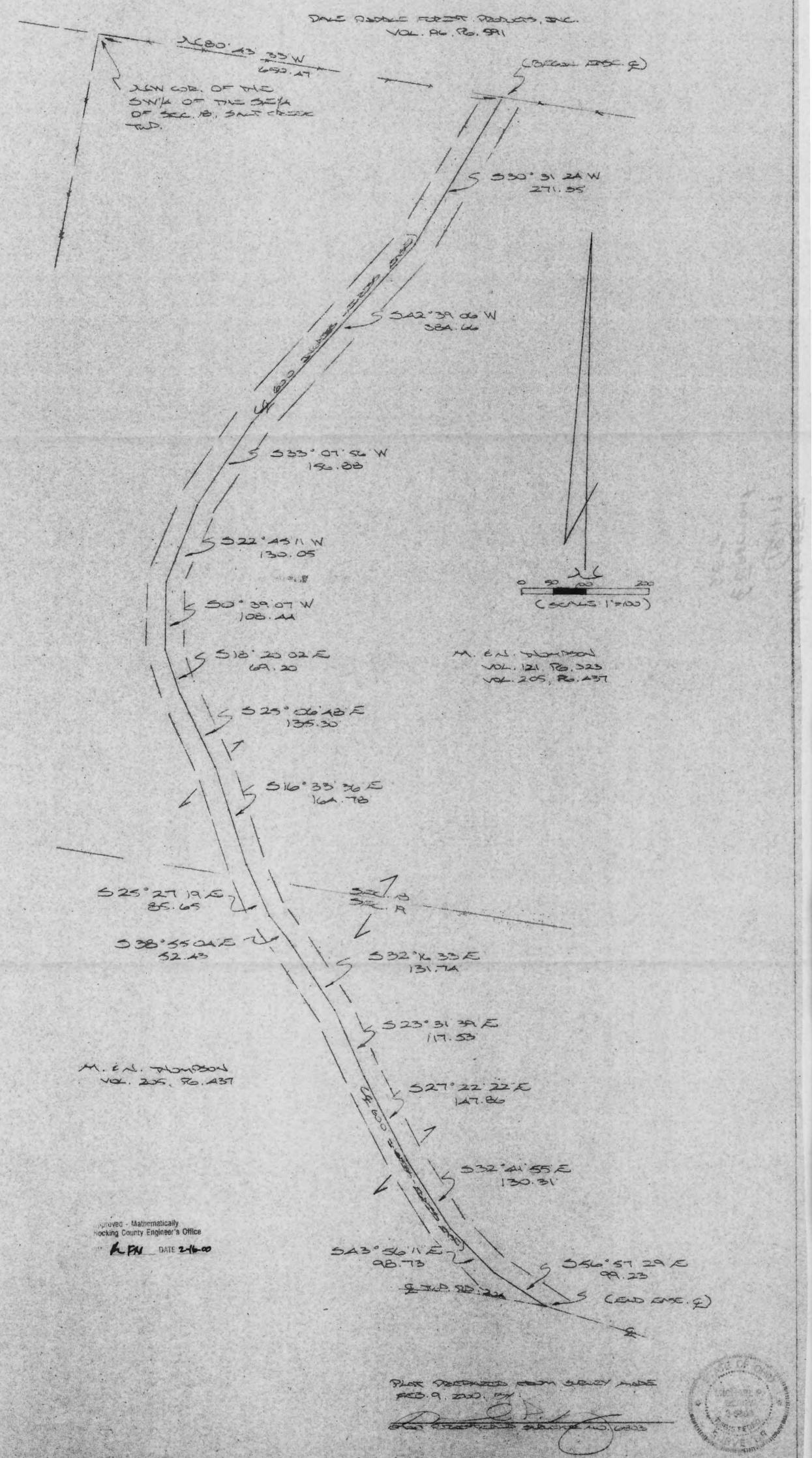
Cited bearings are based on a previous survey and are for the determination of angles only.

All iron pins described as being set are 1/2" X 30" with an attached plastic identification cap.

The above description is the result of an actual survey made by Michael P. Berry, Ohio Registered Surveyor No. 6803, on March 17, 1993.

Michael P. Berry #6803

★ CONDITIONAL APPROVAL/TRANSFER-Not to be used as separate building site or transferred as an independent parcel in the future without Planning Commission and/or health Dept. approval. PLAT HOUSE CONTRACTOR OF 60.0 FT. USDE DIGERS - SCHOOL FARE-MOST ACROSS THE SWIA OF THE SELIA OF DEC. 18, T-IW. R-AW. AD ACROSS THE NIWIA OF THE NUE/A OF SEC. A, SART CROCK TUP., T-IW. R-AW. ADJUSTIC 60., 0450





### **DESCRIPTION OF 60.0 FT. WIDE EASEMENT**

Being a non-exclusive 60.0 ft. wide easement for the purpose of ingress and egress across part of tracts of land described in Vol. 205, Pg. 437, Hocking Co. Deed Records, situated in the SW 1/4 of the SE 1/4 of Sec. 18, T-11N, R-19W, and in the NW 1/4 of the NE 1/4 of Sec. 19, Salt Creek Twp., T-11N, R-19W, Hocking Co., Ohio. The centerline of said easement is described as follows:

Beginning at a point on the north line of the SW 1/4 of the SE 1/4 of Sec. 18 from which the NW corner of said quarter-quarter section bears N 80 degrees 43' 33" W a distance of 650.47 ft.;

Thence with said easement centerline the following sixteen (16) courses:

1) S 30 degrees 31' 24" W a distance of 271.35 ft. to a point;

2) S 42 degrees 39' 06" W a distance of 384.66 ft. to a point;

3) S 33 degrees 07' 56" W a distance of 156.88 ft. to a point;

4) S 22 degrees 45' 11" W a distance of 130.05 ft. to a point;

5) S 0 degrees 39' 07" W a distance of 108.44 ft. to a point;

6) S 18 degrees 20' 02" E a distance of 69.20 ft. to a point;

7) S 25 degrees 06' 48" E a distance of 135. 30 ft. to a point;

8) S 16 degrees 33' 36" E a distance of 164.78 ft. to a point;

9) S 25 degrees 27' 19" E a distance of 85.65 ft. to a point;

10) S 38 degrees 55' 04" E a distance of 52.43 ft. to a point;

10) 5 56 degrees 55 04 E a distance of 52.45 It. to a point,

11) S 32 degrees 16' 33" E a distance of 131.74 ft. to a point;

12) S 23 degrees 31' 39" E a distance of 117.53 ft. to a point; 13) S 27 degrees 22' 22" E a distance of 147. 86 ft. to a point;

15) S 27 degrees 22 22 E a distance of 147. 60 ft. to a point,

14) S 32 degrees 41' 55" E a distance of 130.31 ft. to a point;

15) S 43 degrees 56' 11" E a distance of 98.73 ft. to a point;

16) S 56 degrees 57' 29" E a distance of 99.23 ft. to a point of termination in the center of Twp. Rd. No. 204;

The above description is the result of an actual survey made by Michael P. Berry, Ohio Registered Surveyor No. 6803, on February 9, 2000.

Approved - Mathematically Hocking County Engineer's Office

Michael P. Berry #6803

FAI DATE 2-16-00

BEING A PART OF THE SWILL OF THE NWILL AND PART OF THE NWILL OF THE SWILL OF SEC. 18. SALT CREEK TWP, T-IW, R-AW, HOCKING CO., AND PART OF THE EX OF THE SEX OF SEC. 13, COLERAINE TWP., T-LOU, R-20W, ROSS CO., OHIO NOTE CAMED DEABANKS ARE BASED ON THE WEST LANE OF SEC. 18 OF SALT CREEK TWP. AS RUNNING DUE NORTH & SOUTH. NEW COR. OF THE TOL 20: 943,6 Mer. SWYA OF THENWYA OF SEE.18, T-IW R-AW H. AUSTONIN NOL. 109, 55-102 Q-2183 25 291 C. 6 K. STOUT 204, PC. 592 ( SPON PEPECE) BEARS ? 267.9A NIN COR. OF THE E'/2 OF 583"25"29 W 0.5% FT. 12 514°2530"E THE SELA OF SEC. 13. FROM COR.) COLERASALE TWP., ROSS CO. A28.05 1309.36 1189°, 54' 32'E 1305.59 8 DAVED J. & LINDA WAITE 272 (MOCKENE CO. DEED VOL. 139, PG. 775) K512º/1'32"E D. CAMPBELL d) 20.9236 Ac. (TOTAL) 130.29' VOL. 134, PG. 185 ND. 15:56 29:57 E (10,9645 AC., SEC. 13; COLERATHE TWP., ROSS CO.) NF 9 N 82 26 02 W Ac., 86.0A CEREK いてけ 553"14'27 W 1321.24 8.A' 1959. 120.44 K 5514°25'46W O \$ 142.93 15 .520' OL'40'W 98.01 0 - 521'48'00 W 346.81 3CALE: )"=200 589°29'04'W O= \$8' IRON PIN(S) W/ID CAP STAMPED "S-6044" 205.28 W = IRON PIN (FOUND) E. RIDDLE, ET. N. ) = JEON PIPE (FOUND) 159-512, 192-603, A = R/R SPICE (FOUND) Approved - Mathematically \* 191-209, 193-247 · = P.K. NAEL (FOUND) Hocking County Engineer's office \* \* \* \* \* = EXISTING FIENCE By A-PN Date 1-22-86 I HEREBY DECLARE THAT THIS PLAT IS A TRUE AND For ADC. CO. Existing Treact ACCUERTE REPRESENTATION OF THE PREMISES REFERENCES: SHOWN HEREON AS DETERMENTED BY AN ACTUAL SUDVEY MADE UNDER MY DIRECT SUPERVISION COUNTY TAX PLATS ON THE 18TH DAY OF JANUARY, 1988. SURVEYS OF EECOED and service sister of 10.6803 DEEDS (AS NOTED) MICHAEL P BERRY 5-6803

### DESCRIPTION OF SURVEY FOR DAVID & LINDA WHITE

Being the premises last transferred to David J. & Linda White in Vol. 139, Pg. 775, Hocking Co. Deed Records, situated in the SW½ of the NW½ and in the NW½ of the SW½ of Sec. 18, Salt Creek Twp., T-11N, R-19W, Hocking Co., and in part of the E½ of the SE½ of Sec. 13, Coleraine Twp., T-10N, R-20W, Ross Co., Ohio, and being more particularly described as follows:

Beginning at a point on the west line of said Sec. 18, said point being the SW corner of an 0.61 acre tract described in Vol. 109, Pg. 102, and being referenced by the NW corner of the SW¼ of the NW¼ of Sec. 18 which bears, by previous survey, North a distance of 825.00 ft., said beginning point being further referenced by an iron pipe found which bears S 83<sup>o</sup> 25' 29" W a distance of 0.56 ft.;

Thence, with the south line of said 0.61 acre tract, N  $83^{\circ}$  25' 29" E a distance of 267.94 ft. to a R/R spike found in the center of St. Rt. No. 327;

Thence, with the center of St. Rt. 327 the following seven (7) courses:
1) S 14<sup>o</sup> 25' 30" E a distance of 428.05 ft. to a point;
2) S 12<sup>o</sup> 11' 32" E a distance of 130.29 ft. to a point;
3) S 6<sup>o</sup> 29' 57" E a distance of 86.04 ft. to a point;
4) S 3<sup>o</sup> 14' 27" W a distance of 120.44 ft. to a point;
5) S 14<sup>o</sup> 25' 46" W a distance of 142.93 ft. to a point;
6) S 20<sup>o</sup> 01' 40" W a distance of 98.01 ft. to a point;
7) S 21<sup>o</sup> 48' 00" W a distance of 346.81 ft. to a P.K. nail found on the north line of a 10.6 acre tract described in Vol. 159, Pg. 516;

Thence, with said north line, S 89° 29' 04" W a distance of 205.28 ft. to an iron pin set on the west line of Sec. 18 of Salt Creek Twp.;

Thence, with said west line, North a distance of 585.90 ft. to a point;

Thence, leaving said section line and with an existing fence projecting through the  $E_2^1$  of the SE4 of said Sec. 13 of Coleraine Twp., Ross Co., N 82<sup>o</sup> 26' 02" W, passing an iron pin set at 8.19 ft., going a total distance of 1321.24 ft. to an iron pin set on the west line of said  $E_2^1$  of the SE4 of Sec. 13;

Thence, with said west line, N 0° 04' 44" E a distance of 276.68 ft. to an iron pin found on the NW corner of said  $E_2^{l_2}$  of the SE4 of Sec. 13;

Thence, with the north line of said  $E_{2}^{1}$ , N 89<sup>0</sup> 54' 32" E, passing an iron pin set at 1305.59 ft., going a total distance of 1309.36 ft. to a point on the west line of Sec. 18 of Salt Creek Twp.;

Thence, with said west line, North a distance of 232.69 ft. to the place of beginning, containing 10.9645 acres in Sec. 13 of Coleraine Twp., Ross Co., and 9.9591 acres in Sec. 18 of Salt Creek Twp., Hocking Co., making a total of 20.9236 acres, more or less, and being subject to the right-of-way of St. Rt. No. 327 and all valid easements.

- 1 -

Cited bearings are based on the west line of Sec. 18 of Salt Creek Twp. as running due North & South.

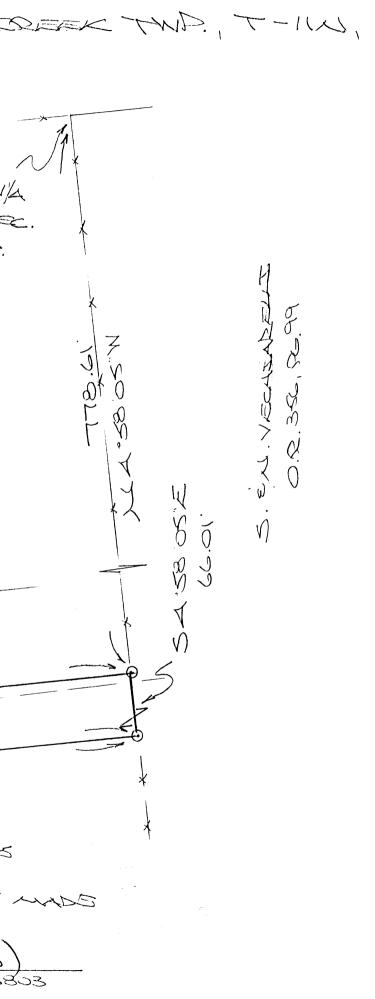
All iron pins described as being set are  $5/8" \times 30"$  with an attached plastic identification cap stamped "S-6044".

The above description is the result of an actual survey made under the supervision of Michael P. Berry, Ohio Registered Surveyor No. 6803, on January 18, 1988.

Michael P. Berry #6803

Approved - Mathematically # Hocking County Engineer's clice By <u>P-FN</u> Date 1-22-08 For Hac. Co. Existing TRACT

BEILG A PART OF THE SW/A OF THE NW/A OF SEC. 18, SALT CREEK TWP., T-11N, 2-19W, HOCKERIG CO., OKTO NOTE: CITED BEREINGS ARE BASED ON A PREVIDUS SUBJEY AND ARE FOR THE DEDEMONTION OF ALLES ONLY. LE COR OF THE SWA REFERENCES: OF THE NW/ OF SE. 18, SALT OREEK TWA. COUNTY TAX TLATS SURVEXS OF RECORD 1880 PLAT RECORDS VOL. 133, PE. 317 DEEDS (AS NOTED) APPROVED MATHEMATICALLY Hocking County Engineer's Office By: <u>14</u>\_Date: M.<u>29</u> D.<u>16</u>Y. <u>2010</u> 50 00 200 ( SCARE = 1 "= 100) 0 = 5/3 × 30 JRON PSx (5) W/1/4" PLASTER ID CAP STATED " MB 3-6803" 3 L. GOSFFOR VOL. 214. 85.21 PZZ Mr. 1122.07 - TOSA Ď (83'55'12"E 1.6917 Ac. 11416.55 (2/W JZ 0. R. 356, R. 99) 1093.15 111.11 583°55'12"W A. E.K. STEELE O.R. 102, R. 745 J.E.H. WALTVE O.R. 194, PG. 506 PLAT DESTRESS FROM SELAT TALS JUXX\_19. 2010 C8-10-10 SCHORE SXCHARE CENTERDER OFAC



#### **DESCRIPTION OF SURVEY FOR MR. NICK VECHIARELLI**

Being the "right-of-way" tract described in Vol. 356, Pg. 99, Hocking Co. Official Records, situated in the SW ¼ of the NW ¼ of Sec. 18, Salt Creek Twp., T-11N, R-19W, Hocking Co., Ohio, and being more particularly described as follows:

Beginning at an iron pin set on the east line of the SW ¼ of the NW ¼ from which the NE corner of said quarter-quarter section bears N 4 degrees 58' 05" W a distance of 778.61 ft.;

Thence, with said east line, S 4 degrees 58' 05" E a distance of 66.01 ft. to an iron pin set; Thence S 83 degrees 55' 12" W, passing an iron pin set at 1093.15 ft., going a total distance of 1111.11 ft. to a point in the center of St. Rt. 327;

Thence with the centerline of said State route, N 14 degrees 25' 30" W a distance of 66.71 ft. to a point;

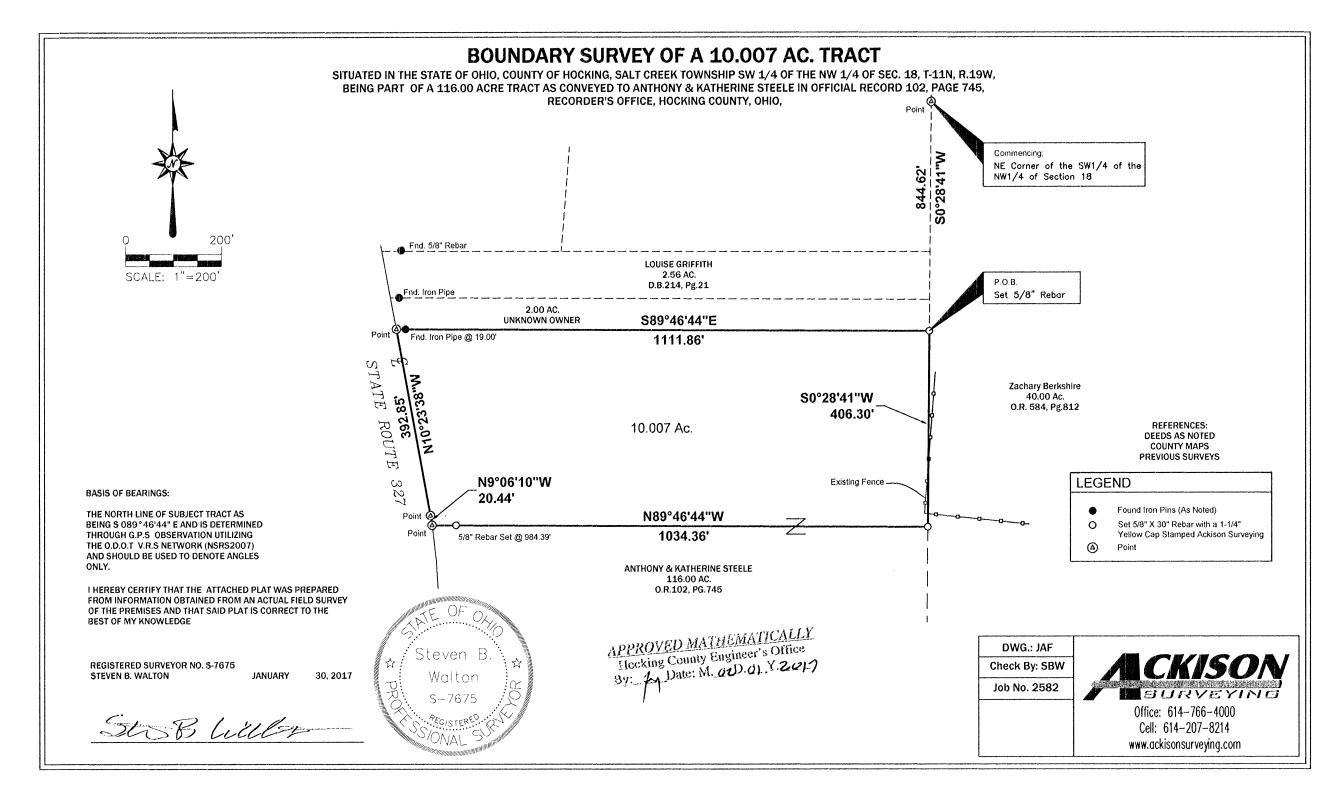
Thence, leaving St. Rt. 327 and with the south line of the 25.0 Ac. tract described in O.R. Vol. 75, Pg. 800, N 83 degrees 55' 12" E, passing an iron pin set at 16.55 ft., going a total distance of 1122.07 ft. to the place of beginning, containing 1.6917 acres, more or less, and being subject to the right-of-way of St. Rt. 327 and all valid easements.

Cited bearings are based on a previous survey and are for the determination of angles only. All iron pins described as being set are 5/8" X 30" with a 1 <sup>1</sup>/<sub>4</sub>" plastic I.D. cap stamped "M.P.B. S-6803".

The above description is the result of an actual survey made by Michael P. Berry, Ohio Registered Surveyor No. 6803, on July 19, 2010.

APPROVED MATHEMATICALLY Hocking County Engineer's Office By:\_\_\_\_\_\_Date: MOBD.10 Y.2010

#680 Michael P. Bérry



# Legal Description of a 10.007 Acre Tract

Situated in the State of Ohio, County of Hocking, Township of Salt Creek Southwest Quarter of the Northwest Quarter of Section 18 Township 11N, Range 19W being part of a 116.00 acre tract as conveyed to Anthony & Katherine Steele in Official Record 102, Page 745, hereon referred to as Grantor, records stated herein are from the Recorder's Office, Hocking County, Ohio and being more particularly described as follows;

Beginning at a Set 5/8" Rebar at the Northeast corner of the Grantor's tract, the Southeast corner of a 2.00 acre tract with an unknown owner and in the West line of a 40.00 acre tract as conveyed to Zachary Berkshire in Official Record 584, Page 812 being South 00°28'41" West a distance of 844.62 feet distant from the Northwest corner of said Berkshire tract at the Northeast corner of the Southwest Quarter of the Northeast Quarter of Section 18 being the <u>TRUE POINT OF BEGINNING</u> of the herein described 10.007 acre tract;

Thence continuing with the West line of said Berkshire tract and the East line of the Grantor's tract South 00°28'41" West a distance of 406.30 feet to a Set 5/8" Rebar;

Thence with a new line through the Grantor's tract North 89°46'44" West passing a Set 5/8" Rebar at 984.39 feet a total distance of 1034.36 feet to a point in the centerline of State Route 327;

Thence with the centerline of State Route 327 North 09°06'10" West a distance of 20.44 feet to a point;

Thence again with said centerline North 10°23'38" West a distance of 392.85 feet to a point at the Northeast corner of the Grantor's tract and the Southwest corner of the above referenced 2.00 acre tract with unknown owner;

Thence with the South line of said 2.00 acre tract and the North line of the Grantor's tract South 89°46'44" East passing a Found Iron Pipe at 19.00 feet a total distance of 1111.86 feet to the <u>TRUE POINT OF BEGINNING</u> containing 10.007 acres.

Subject to all easements, rights-of-way or restrictions of record.

This description was prepared by Steven B. Walton Surveying and Mapping under the direct supervision of Steven B. Walton Registered Surveyor No. S-7675. And a Plat of survey is attached hereto and made a part hereof.

Basis of Bearing is the North line of the Subject tract being South 89°46'44" East as determined through G.P.S. observation utilizing the O.D.O.T. V.R.S. Network (NSRS2007) and should be used to denote angles only.

Deed References and Documents as Recorded in the Hocking County, Ohio Recorder's Office.

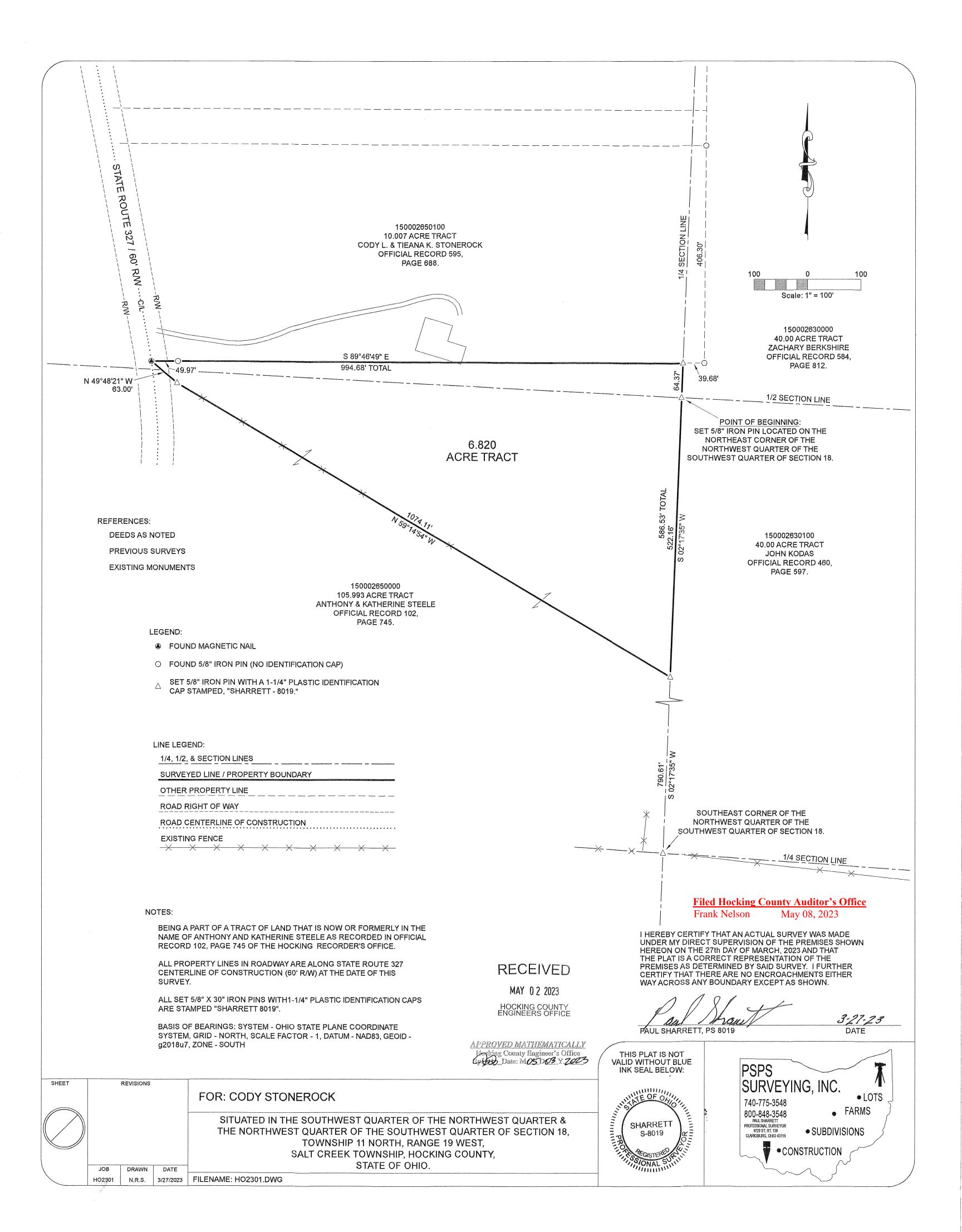
All Iron Pins set are 5/8" X 30" rebar with a 1-1/4" yellow plastic cap reading Ackison Surveying.

Steven B. Walton

Registered Surveyor No.S-7675

January 30, 2017 Job.No. #2582

APPROVED MALIEMATICALLY Hocking County Engineer's Office By: 11\_Date: M. Q.D. 01. Y. 2017



# EXHIBIT "A" (6.820 ACRE TRACT)

Being a part of a tract of land that is now or formerly in the name of Anthony and Katherine Steele as recorded in Official Record 102, Page 745 of the Hocking County Recorder's Office, said tract being situated in the southwest quarter of the northwest quarter and the northwest quarter of the southwest quarter of Section 18, Township 11 North, Range 19 West, Salt Creek Township, Hocking County, State of Ohio and being more particularly described as follows:

Beginning on a set 5/8" iron pin with a 1-1/4" plastic identification cap located on the northeast corner of the northwest quarter of the southwest quarter of Section 18;

Thence along the east line of the northeast quarter of the southwest quarter of Section 18, South 02° 17' 35" West a distance of 522.16 feet to a 5/8" iron pin with a 1-1/4" plastic identification cap set, said iron pin bears, North 02° 17' 35" East, 790.61 feet from a 5/8" iron pin with a 1-1/4" plastic identification cap set on the southeast corner of the northwest quarter of the southwest quarter of Section 18;

Thence leaving the east line of the northwest quarter of the southwest quarter of Section 18 and with a line through the grantor's property the following two (2) courses:

- 1. North 59° 14' 54" West a distance of 1074.11 feet to a 5/8" iron pin with a 1-1/4" plastic identification cap set, and;
- 2. North 49° 48' 21" West a distance of 63.00 feet to a magnetic nail found on the southwest corner of a 10.007 acre tract (Official Record 595, Page 688), said magnetic nail being in the center line of construction of State Route 327 (60' R/W);

Thence leaving the center line of construction of State Route 327 and along the property line of the 10.007 acre tract, South 89° 46' 49" East, passing a 5/8" iron pin with a 1-1/4" plastic identification cap found (no identification cap) at 49.97 feet, going a total distance of 994.68 feet to a 5/8" iron pin with a 1-1/4" plastic identification cap set on the east line of the southwest quarter of the northwest quarter of Section 18;

Thence along the east line of the southwest quarter of the northwest quarter of Section 18, South 02° 17' 35" West a distance of 64.37 feet to the place of beginning, containing 6.820 acres more or less and being subject to the right of way of State Route 327 (60' R/W) and all other legal easements of record.

All property lines in roadway are along State Route 327 centerline of construction (60' R/W) at the date of this survey.

All 5/8" x 30" iron pins with 1-1/4" plastic identification caps set are stamped, "SHARRETT 8019".

Basis of bearings: SYSTEM - OHIO STATE PLANE COORDINATE SYSTEM, GRID - NORTH, SCALE FACTOR - 1, DATUM - NAD83, GEOID - g2018u7, ZONE - SOUTH.

The above described tract was surveyed by Paul R. Sharrett, Ohio Professional Surveyor No. 8019, March 27, 2023 [HO2301].

Date

Paul Sharrett, PS 8019

RECEIVED

MAY 0 2 2023 HOCKING COUNTY ENGINEERS OFFICE



**Filed Hocking County Auditor's Office** Frank Nelson May 08, 2023

PPROVED MATHEMATICALLY Date: MOSDO3Y.2023