

BEING A PART OF LOT NUMBER 6 AND LOT NUMBER EIGHT OF SECTION 12 AS DELINEATED ON A PLAT OF SECTION 12 AND RECORDED IN PLAT BOOK A-4 PAGE 364 OF THE HOCKING COUNTY PLAT RECORDS, TOWNSHIP 12, RANGE 16, OF THE OHIO COMPANY'S PURCHASE, STARR TOWNSHIP, HOCKING COUNTY, OHIO AND BEING FURTHER DESCRIBED AS FOLLOWS:

BEGINNING AT A POINT MARKED BY AN IRON PIN SET (5/8 INCH REBAR) AT THE NORTHWESTERLY CORNER OF LOT NUMBER EIGHT; THENCE NORTH 08 DEGREES 10 MINUTES 07 SECONDS WEST 190.00 FEET TO A POINT MARKED BY AN EXISTING IRON PIN (3/4 INCH REBAR), SAID POINT BEING THE SOUTH WEST CORNER OF A TRACT CONVEYED TO JAMES D. MC GATHEY AS RECORDED IN DEED BOOK VOLUME 189 PAGE 556 OF THE HOCKING COUNTY DEED RECORDS; THENCE NORTH 81 DEGREES 49 MINUTES 53 SECONDS EAST 617.48 FEET ALONG THE SOUTH LINE OF THE SAID MC GATHEY TRACT TO A POINT IN THE CENTER OF COUNTY ROAD NUMBER 26 (LAUREL RUN ROAD), PASSING A POINT MARKED BY AN EXISTING IRON PIN (5/8 INCH REBAR) AT 587.48 FEET; THENCE SOUTH 02 DEGREES 37 MINUTES 37 SECONDS WEST 193.42 FEET TO A POINT IN THE SAID CENTER OF COUNTY ROAD NUMBER 26, SAID POINT BEING ON THE NORTH LINE OF LOT NUMBER EIGHT; THENCE SOUTH 05 DEGREES 24 MINUTES 57 SECONDS WEST 629.64 FEET TO A POINT IN THE COUNTY ROAD NUMBER 26; THENCE NORTH 47 DEGREES 00 MINUTES 40 SECONDS WEST 658.68 FEET TO A POINT MARKED BY AN IRON PIN SET (5/8 INCH REBAR), PASSING A POINT MARKED BY AN IRON PIN SET (5/8 INCH REBAR) AT 40.00 FEET; THENCE NORTH 08 DEGREES 10 MINUTES 07 SECONDS WEST 99.00 FEET TO A POINT MARKED BY AN IRON PIN SET (5/8 INCH REBAR); THENCE SOUTH 81 DEGREES 49 MINUTES 53 SECONDS WEST 20.25 FEET TO THE PLACE OF BEGINNING.

CONTAINING 7.025 MORE OR LESS ACRES (TOTAL), 2.614 MORE OR LESS ACRES IN LOT NUMBER 6 AND 4.411 MORE OR LESS ACRES IN LOT NUMBER EIGHT, SUBJECT TO ALL LEGAL ROAD RIGHT-OF-WAYS OF COUNTY ROAD NUMBER 26, AND ALL EASEMENTS AND RIGHT-OF-WAYS OF RECORD.

BEARINGS ARE BASED ON THE ABOVE MENTIONED SOUTH LINE OF THE JAMES D. MC GATHEY TRACT.

ALL IRON PINS SET ARE 5/8 INCH X 30 INCH REINFORCING ROD WITH PLASTIC MONUMENT CAP WITH "BIEDENBACH-PS 5718" STAMPED ON THE CAP.

I HEREBY CERTIFY THE ABOVE DESCRIPTION TO BE CORRECT AS PREPARED BY ME, THIS 10TH DAY OF JUNE 1985.

W. J. W. J. Transminiment E OF

5718 69.

NE Y E

W. J.
BIEDENBACH

/BIEDENBACH REG. SURVEYOR \$5718

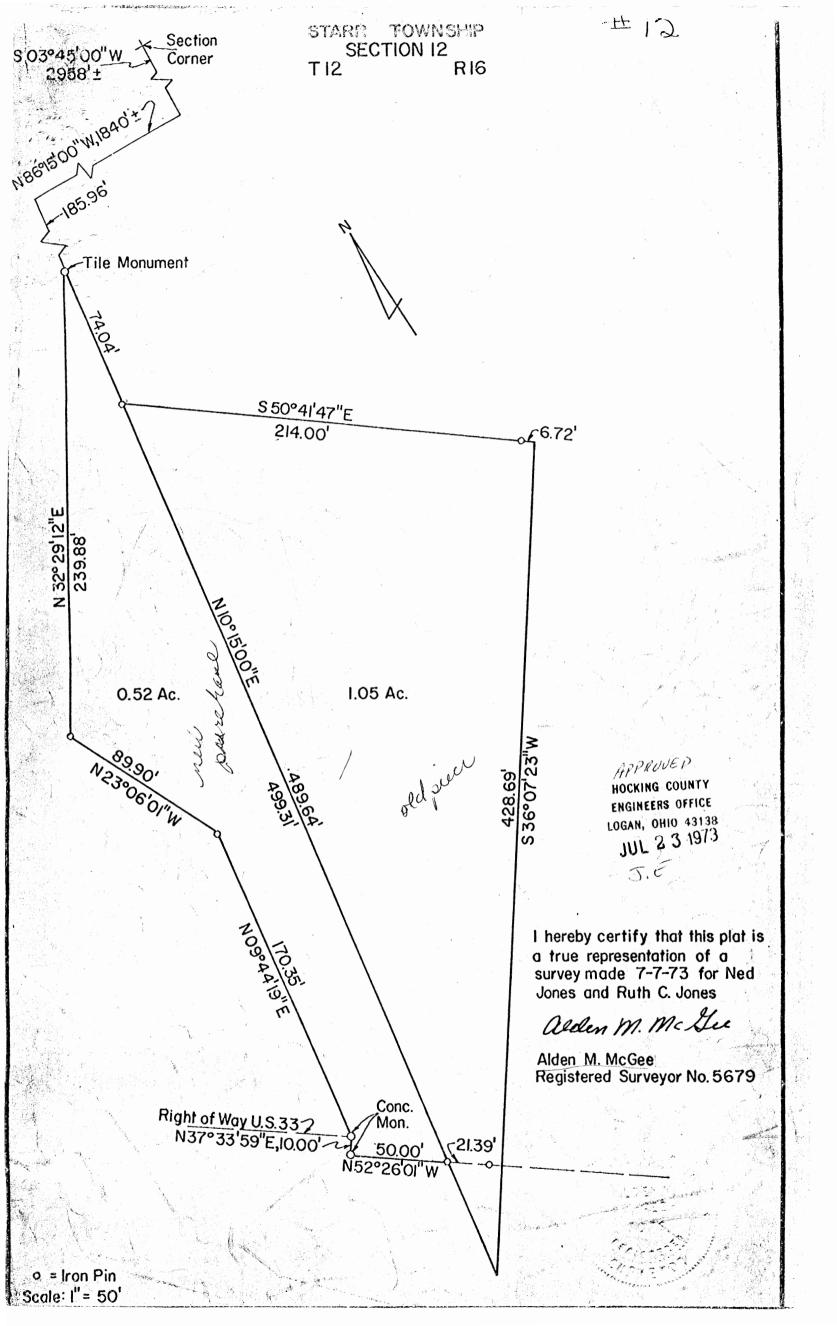
2146 OHIO OIL

Approved - Mathematically Hocking County Engineer's office

By 1/1 Au Date 6-10-85 HEXISTING Parcel

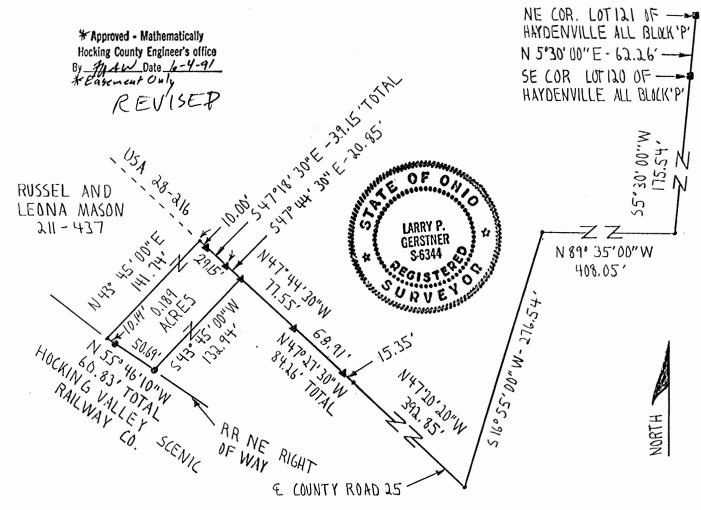
# THIS PAGE LEFT BLANK

INTENTIONALLY



PLAT OF 0.189 ACRE EASEMENT OF INGRESS AND EGRESS FOR RUSSEL MASON

Situated in Starr Township, Hocking County, Ohio; being a surveyed easement of ingress and egress; and being part of the Northwest quarter of Section 12, Township 12, Range 16.



# SCALE: 1" = 100'

#### LEGEND:

- 1" iron pin found
- point
- A PK nail set
- 5/8" iron pin with 11/4" plastic ID cap set

# REFERENCES:

Tax maps
Deed descriptions
Previous surveys
Existing monumentation
Platted subdivision
Existing public road

# REFERENCE BEARING:

Plat of Haydenville Allotment Subdivision.

I hereby certify that an office survey was done on June 4, 1991 from an actual survey which was made under my supervision of the premises shown hereon on the 3rd day of May, 1991 and that the plat is a correct representation of the premises as described by said survey.

Registered Surveyor No. 6344

Survey by:

Larry P. Gerstner - Engineering and Surveying 119 West Main St., Logan, Ohio 43138 385-4260

#### SURVEY DESCRIPTION OF 0.189 ACRE EASEMENT

#### OF INGRESS AND EGRESS FOR RUSSEL MASON

Situated in Starr Township, Hocking County, Ohio; being a surveyed easement of ingress and egress; being part of the Northwest quarter of Section 12, Township 12, Range 16; and being more particularly described as follows:

Commencing for reference at a 1" iron pin found at the Southeast corner of Lot 120 of the Haydenville Allotment Block "P", from which a 1" iron pin found at the Northeast corner of Lot 121 of the Haydenville Allotment Block "P" bears North 5 degrees 30 minutes 00 seconds East at a distance of 62.26 feet; thence South 5 degrees 30 minutes 00 West a distance of 175.54 feet to a point; thence North 89 minutes 00 seconds West a distance of 408.05 feet to a point; thence South 16 degrees 55 minutes 00 seconds West a distance of 276.54 to a point in County Road 25, Haydenville Road, thence continuing with said County Road 25 the following three bearings and distances:

- 1) North 47 degrees 20 minutes 20 seconds West a distance of feet to a point;
- 2) North 47 degrees 27 minutes 30 seconds West a distance of 84.26 feet to a PK nail set and passing a PK nail set in the center of a bridge a distance of 15.35 feet;
- 3) North 47 degrees 44 minutes 30 seconds East a distance of 77.55 feet to a PK nail set and being the point of Beginning of the easement to described:

thence leaving the center of said County Road 25 South 43 degrees 45 minutes 00 seconds West a distance of 132.94 feet to a 5/8" iron pin set on the Northeast right of way of the Hocking Valley Scenic Railway;

thence following the Northeast right of way of said railway North 55 degrees 46 minutes 10 seconds West a distance of 60.83 feet point and passing a 5/8" iron pin set at a distance of 50.69 feet;

thence leaving the Northeast right of way of said railway North 43 degrees 45 minutes 00 seconds East a distance of 141.74 feet to a in the center of said County Road 25;

thence with the center of said County Road 25 the following two bearings and distances:

- 1) South 47 degrees 18 minutes 30 seconds East a distance of 39.15 to a PK nail set and passing a PK nail set at a distance of 10.00 feet:
- 2) South 47 degrees 44 minutes 30 seconds East a distance of 20.85 feet to the point of beginning containing 0.189 acres more or less, subject to the public easement of said County Road 25 and any other easements of record.

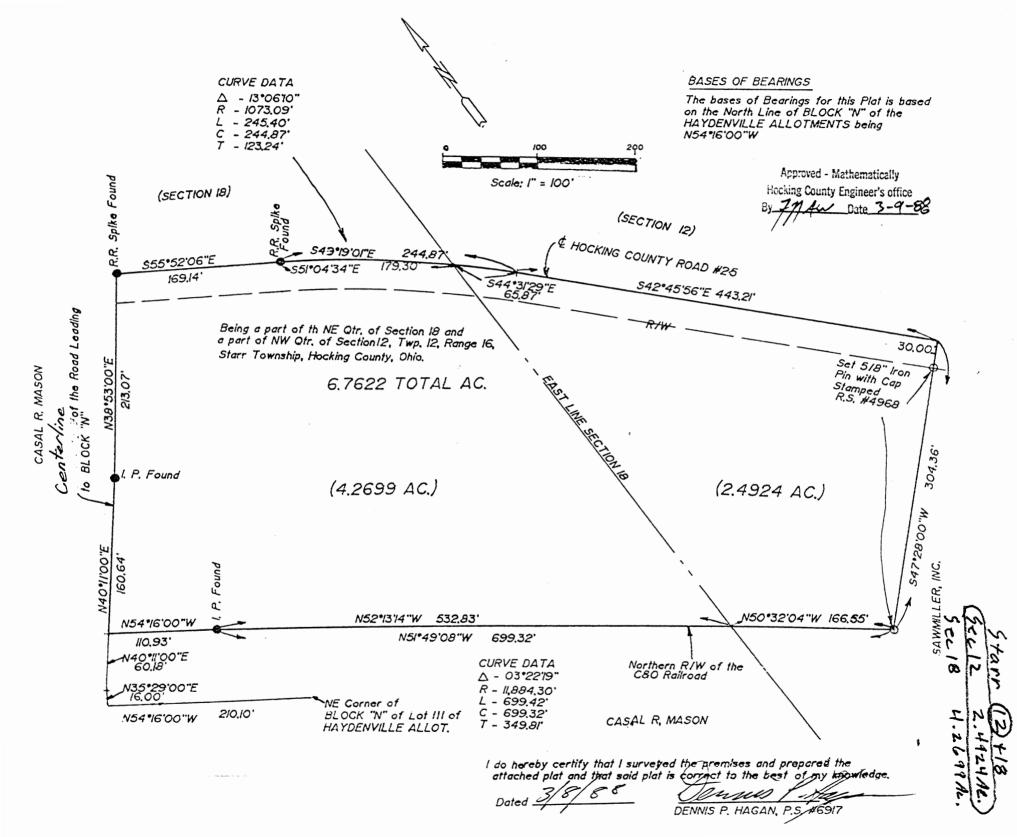
The above 0.189 acre easement survey is intended to be part of 30.18 acre property deeded to Russel and Leona Mason, deed reference Volume 211, Page 437, Hocking County Recorder's Office. This was based upon information obtained from tax maps, deed descriptions, previous surveys, existing monumentation, a platted subdivision, and an existing public road. The reference bearing for this survey is the TARDY A TARDY plat of Haydenville Allotment Subdivision. All iron pins set by this The

Hocking County Engineer's office

By MAW Date 6-4-9/ \* Prisonentally Survey by:

Larry P. Gerstner - Engineering and Surveying 119 West Main Street, Logan, Ohio 43138 385-4260

Tawy (



#### DEED DESCRIPTION

BEING A PART OF THE NORTHEAST QUARTER OF SECTION 18 AND A PART OF THE NORTHWEST QUARTER OF SECTION 12, TOWNSHIP 12, RANGE 16, STARR TOWNSHIP, HOCKING COUNTY, OHIO AND BEING MORE PARTICULARLY DES-CRIBED AS FOLLOWS:

COMMENCING AT THE NORTHEAST CORNER OF LOT 111, BLOCK "N" OF THE HAYDENVILLE ALLOTMENTS; THENCE NORTH 54°16'00" WEST, WITH THE NORTH LINE OF BLOCK "N" LOTA DISTANCE OF 210.10 FEET TO A POINT; THENCE NORTH 35°29'00" EAST A DISTANCE OF 16.00 FEET TO THE SOUTHERN RIGHT-OF-WAY LINE OF THE C & O RAILROAD, SAID LINE ALSO BEING THE CENTERLINE OF THE ROAD LEADING TO SAID BLOCK "N"; THENCE NORTH 40°11'00" EAST A DISTANCE OF 60.18 FEET TO A POINT AT THE INTERSECTION OF THE NORTHERN RIGHT-OF-WAY LINE OF THE C & O RAILROAD WITH THE CENTERLINE

OF THE ROAD LEADING TO SAID BLOCK "N", SAID POINT ALSO BEING THE POINT OF BEGINNING OF THIS DESCRIPTION; THENCE WITH SAID CENTERLINE

THE FOLLOWING TWO (2) COURSES: NORTH 40° 11'00" EAST A

DISTANCE OF 160.64 FEET TO A FOUND IRON PIN; NORTH 38°53'00" EAST A DISTANCE OF 213.07 FEET TO A FOUND RAILROAD SPIKE IN THE CENTERLINE OF HOCKING COUNTY ROAD NO. 25; THENCE SOUTH 55° 52'06" EAST, WITH SAID CENTERLINE, A DISTANCE OF 169.14 FEET TO A FOUND SPIKE, SAID SPIKE BEING AT THE BEGINNING OF A TANGENT CURVE CONCAVE TO THE SOUTHWEST, HAVING A CENTRAL ANGLE OF 13°06'10" AND A RADIUS OF 1073.09 FEET, THE CORD OF WHICH BEARS SOUTH 49°19'01" EAST A DISTANCE OF 244.87 FEET TO A POINT; THENCE CONTINUING WITH SAID CENTERLINE ALONG THE ARC OF SAID CURVE, PASSING THE EAST LINE OF SAID SECTION 18 AT A DISTANCE OF 179.50 FEET, A TOTAL DISTANCE OF 245.40 FEET TO THE TERMINUS OF SAID CURVE; THENCE CONTINUING WITH SAID CENTERLINE SOUTH 42° 45'56" EAST A DISTANCE OF 443.21 FEET TO THE NORTHWEST CORNER OF A 3.81 ACRE TRACT HERETOFORE SOLD BY C. R. MASON TO SAWMILLER, INC.; THENCE SOUTH HERETOFORE SOLD BY C. R. MASON TO SAWMILLER, INC.; THENCE SOUTH 47° 28'00" WEST, WITH THE WEST LINE OF SAID 3.81 ACRE TRACT, PASSING A 5/8" IRON PIN SET WITH CAP STAMPED R.S. 4968 AT A DISTANCE OF 30.00 FEET, A TOTAL DISTANCE OF 304.36 FEET TO A 5/8" IRON PIN SET WITH CAP STAMPED R.S. 4968 ON THE NORTHERN RIGHT-OF-WAY LINE OF THE C & O RAILROAD, SAID IRON PIN BEING THE POINT OF CUSP OF A NON-TANGENT CURVE CONCAVE TO THE SOUTHWEST, HAVING A CENTRAL ANGLE OF 03°22'19" AND A RADIUS OF 11,884.30 FEET, THE CORD OF WHICH BEARS NORTH 51°49'08" WEST A DISTANCE OF 699.32 FEET TO A POINT; THENCE WITH SAID RIGHT-OF-WAY LINE ALONG THE ARC OF SAID CURVE, PASSING THE EAST LINE OF SAID SECTION 18 AT A DISTANCE OF 166.55 FEET, A TOTAL DISTANCE OF 699.42 FEET TO A FOUND IRON PIN AT THE TERMINUS OF SAID CURVE; THENCE CONTINUING WITH SAID RIGHT-OF-WAY LINE NORTH 54° 16'00" WEST A DISTANCE OF 110.93 FEET TO THE POINT OF BEGINNING, CONTAINING 6.7622 ACRES MORE OR LESS, SUBJECT TO ALL LEGAL EASEMENTS AND RIGHT-OF-WAYS OF RECORD.

THE ABOVE 6.7622 ACRE SURVEY IS INTENDED TO DESCRIBE A PORTION OF VOLUME 153, PAGE 438, AND A PORTION OF A GLEN GERY CORPORATION TRACT AS RECORDED IN VOLUME 124, PAGE 39, HOCKING COUNTY RECORDER'S OFFICE. A 140.604 ACRE TRACT OF LAND DEEDED TO C. R. MASON AS RECORDED IN

THE BEARINGS OF THE ABOVE DESCRIPTION ARE BASED ON THE NORTH LINE OF BLOCK "N" OF THE HAYDENVILLE ALLOTMENTS BEING NORTH 54°16'00" WEST.

THE ABOVE DESCRIPTION WAS BASED ON A SURVEY DONE BY JOHN W. HAGAN, OHIO REGISTERED SURVEYOR NO. 4968 ON JULY 20, 1983.

DENNIS P. HAGAN, P.E., P.S. OHIO REGISTERED SHOWS

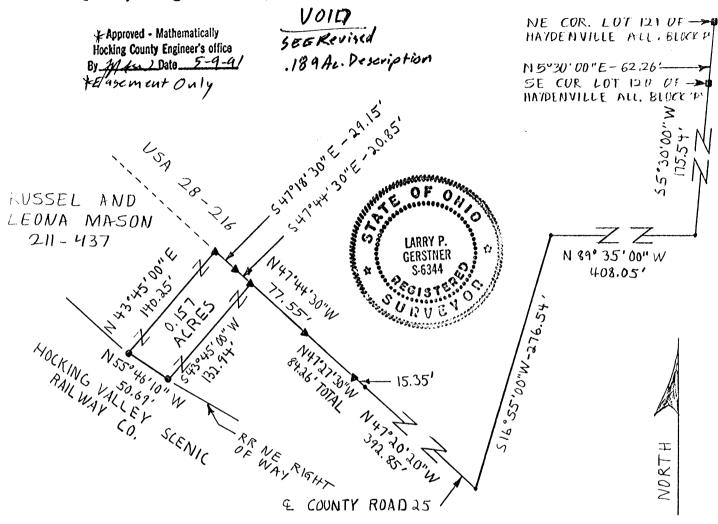
OHIO REGISTERED SURVEYOR NO. 6917

Approved - Mathematically

iceling County Entineer's office 3-4-88

PLAT OF 0.157 ACRE EASEMENT OF INGRESS AND EGRESS FOR RUSSEL MASON

Situated in Starr Township, Hocking County, Ohio; being a surveyed easement of ingress and egress; and being part of the Northwest quarter of Section 12, Township 12, Range 16.



#### SCALE:

1" = 100'

0 25 50 75 100

#### LEGEND:

- 1" iron pin found
- · point
- PK nail set
- 5/8" iron pin with 1¼" plastic ID cap set

# REPERENCES:

Tax maps
Deed descriptions
Previous surveys
Existing monumentation
Platted subdivision
Existing public road

# REPERENCE BEARING:

Plat of Haydenville Allotment Subdivision.

I hereby certify that an actual survey was made under my supervision of the premises shown hereon on the 3rd day of May, 1991 and that the plat is a correct representation of the premises as deseribed by said survey.

Registered Surveyor No. 6344

Survey by:

Larry P. Gerstner - Engineering and Surveying 119 West Main St., Logan, Ohio 43138 385-4260

#### SURVEY DESCRIPTION OF 0.157 ACRE EASEMENT

#### OF INGRESS AND EGRESS FOR RUSSEL MASON

Situated in Starr Township, Hocking County, Ohio; being a easement of ingress and egress; being part of the Northwest quarter of Section 12, Township 12, Range 16; and being more particularly described as follows:

Commencing for reference at a 1" iron pin found at the Southeast corner of Lot 120 of the Haydenville Allotment Block "P", from which a 1" iron pin found at the Northeast corner of Lot 121 of the Haydenville Allotment Block "P" bears North 5 degrees 30 minutes 00 seconds East a distance of 62.26 feet; thence South 5 degrees 30 minutes West a distance of 175.54 feet to a point; thence North 89 degrees minutes 00 seconds West a distance of 408.05 feet to a point; South 16 degrees 55 minutes 00 seconds West a distance of 276.54 feet to a point in County Road 25, Haydenville Road, thence continuing with said County Road 25 the following three bearings and distances:

- 1) North 47 degrees 20 minutes 20 seconds West a distance of 392.85 feet to a point:
- 2) North 47 degrees 27 minutes 30 seconds West a distance of 84.26 feet to a PK nail set and passing a PK nail set in the center of a bridge at a distance of 15.35 feet;
- 3) North 47 degrees 44 minutes 30 seconds East a distance of 77.55 feet to a PK nail set and being the point of Beginning of the easement to be described:

thence leaving the center of said County Road 25 South 43 degrees 45 minutes 00 seconds West a distance of 132.94 feet to a 5/8" iron pin set on the Northeast right of way of the Hocking Valley Scenic Railway;

thence following the Northeast right of way of said railway North 55 degrees 46 minutes 10 seconds West a distance of 50.69 feet to a 5/8" iron pin set;

thence leaving the Northeast right of way of said railway North degrees 45 minutes 00 seconds East a distance of 140.25 feet to PKnail set in the center of said County Road 25;

thence with the center of said County Road 25 following the two bearings and distances:

- 1) South 47 degrees 18 minutes 30 seconds East a distance of 29.15 feet to a PK nail set;
- 2) South 47 degrees 44 minutes 30 seconds East a distance of 20.85 to the point of beginning containing 0.157 acres more or less, to the public easement of said County Road 25 and any easements of record.

The above 0.157 acre easement survey is intended to be part of a 30.18 acre property deeded to Russel and Leona Mason, deed reference Volume 211, Page 437, Hocking County Recorder's Office. This survey was based upon information obtained from tax maps, deed descriptions, previous surveys, existing monumentation, a platted subdivision, and an pped by a 1-1/4 property was surveyed on May 3, 1991. existing public road. The reference bearing for this survey is the plat of Haydenville Allotment Subdivision. All iron pins set by this survey are capped by  $a_{\rm c} 1-1/4$ " plastic identification cap. The above described property was surveyed by Larry P. Gerstner, Ohio Registered Surveyor No.

\*Easement Only
\*Approved - Mathematically Hocking County Engineer's office

By Mew Date 5-1-9 Survey by:

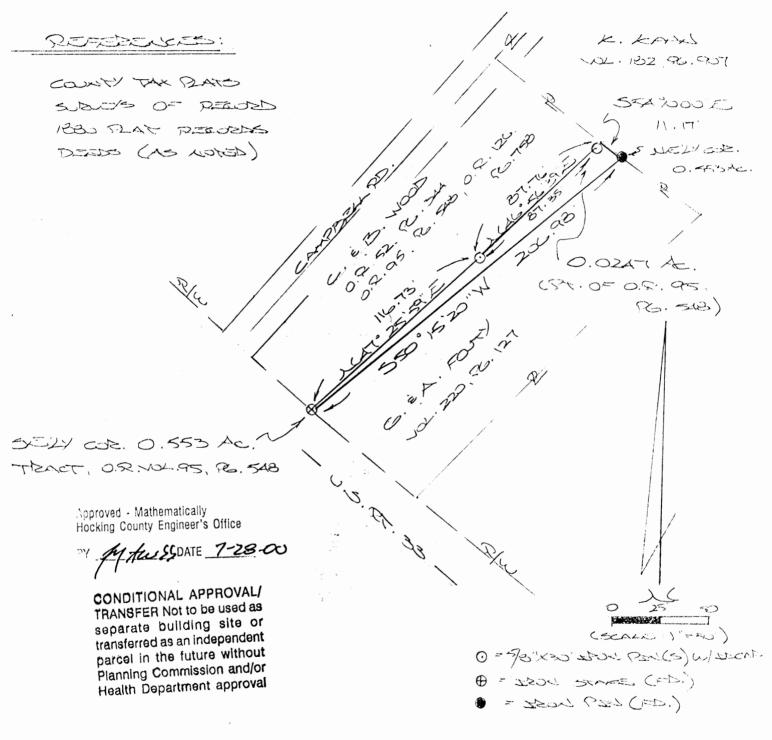
Larry P. Gerstner - Engineering and Surveying 119 West Main Street, Logan, Ohio 43138


GERSTNER

STARR 12

BETTE A PART OF FRAC. LOT NO. 1 OF SIT. 12 STARE TUP, T-12N, R-16W, HOCKERS CO., O-WO BEAK ELLES BANGE OU THE BEARING SYNCEN O

DESCRIBED DU OR, VOL. 95, PG. SAB THE 0.553 AC. YEART





#### DESCRIPTION OF SURVEY FOR MR. GAIL FOUTY

Being a part of the 0.553 Ac. tract described in Vol. 95, Pg. 548, Hocking Co. Official Records, situated in Frac. Lot No. 1 of Sec. 12, Starr Twp., T-12N, R-16W, Hocking Co., Ohio, and being more particularly described as follows:

Beginning at an iron stake found on the southeasterly corner of said 0.553 Ac. tract;

Thence with new lines the following two (2) courses:

- 1) N 47 degrees 25' 59" E a distance of 116.73 ft. to an iron pin set;
- 2) N 46 degrees 56' 39" E, passing an iron pin set at 87.35 ft., going a total distance of 87.76 ft. to a point on the north line of said 0.553 Ac. tract;

Thence S 54 degrees 10' 00" E a distance of 11.17 ft. to an iron pin found on the NE corner of said 0.553 Ac. tract;

Thence, with the easterly line of said tract, S 50 degrees 15' 20" W a distance of 206.98 ft. to the place of beginning, containing 0.0247 acre, more or less, and being subject to all valid easements.

Cited bearings are based on the bearing system of the 0.553 Ac. tract described in O.R. Vol. 95, Pg. 548.

All iron pins described as being set are 5/8" X 30" with an attached plastic identification cap.

The above description is the result of an actual survey made by Michael P. Berry, Ohio Registered Surveyor No. 6803, on May 20, 2000.

proved - Mathematically Hocking County Engineer's Office

Michael P. Berry

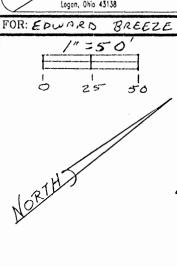
#6803

CONDITIONAL APPROVAL/ TRANSFER Not to be used as separate building site or transferred as an independent parcel in the future without Planning Commission and/or Health Department approval

STARR 12 987Ac. 0 ... GEORGE SEYMOUR S-6044 a .... V E PROJ. No.: 5/248/ BY: GFS DATE: 4-2-98 20' RT. R.R. & STA. 3029+60 Approved - Mathematically Hocking County Engineer's office Jy Au 30 4-3-98 Existing Parcel N3505612'E Ø Ġ NOTE: SURVEY WAS MADE TO CORRECT AWY TO CORRECT AND
ENADERUNCIES AND
ENACCURACIES IN THE
DEED RECORDED IN
D.B, 219 Pg. 295 40 RIW 20'RT. R.R. & STA. 3034+96.7 30 20'LT, R.R. & 5ra. 3036+15.43 o Ve 161.98' & COUNTY ROAD #26 AND & R.R. STA, 3036 + 40.0

PROFESSIONAL LAND SURVEYORS HOCKING COUNTY

BEING A PART OF FRACTIONAL LOT 6 IN SECTION 12 TIZN, RIGW, STARR TOWNSAIP, P.O. Box 624 830 W. Hunter St. 614-385-4349 Logon, Ohio 43138 01410



RICHARD & JUDITH MCSATHEY

N340/5171W

161.34.

LEGEND = CONC. R.R. MONUMENT = POINT (FOWD) A . POINT --- : FENCE

D=CONCRETE MONUMENT V= FB" I. PIN W/PCASTIC L.D. CAP STAMPED "SEYMORN EASSOC!" SET O= I, PIPE FOUND

Δ = I.PIN N/PLASTIC I.O. CAP STAMPED "P.S. 6650" FOUND

N22059'53"E INSIDE 87.

> CURVE DATA DELTA 3°23'25.7" O RADJUS 3840.08' W LC=227.23

> > FENCE

524033

32"E

0.989 ACRE EDWARD BREEZE & TILL LITTLER 219-295

529° 54'09"W 124.85' WILLIAM COOK 0.R.85-212 000

PRIVACY FENCE

P.O.B. 559°11'38"E 15,58' 115.26 COUNTY 546026'25"W ROAD# 26

TAMES MEGATHEY N 46°08' BEARINGS DERIVED FROM RAILROAD R/W MONUMENTS FOUND AT STA 3029 + GO AND 3034+96.7 AS BEARING 558°36'24" E AND ARE FOR THE DETERMINATION OF ANGLES ONLY.

PLAT PREPARED FROM SURUEY MADE 3-28-98 64

Solge F. Suymour SURVEJOR NO. 6044

REFERENCES DEEDS ABNOTED PREVIOUS SURVEYS TAY MAPS

20' R/W

© SEYMOUR EASSOCIATES 1998

# EXHIBIT "A"

Being all of the tract of land that is now or formerly in the name of Edward Breeze and Jill Littler as recorded in Deed Book 219 at page 295, Hocking County Recorder's Office, said tract being part of Fractional Lot 6 in Section 12, T12N, R16W, Starr Township, Hocking County, State of Ohio, and being more particularly described as follows:

Beginning at a point in the center of County Road 26 and a northeasterly corner to the grantor from which the intersection of the centerline of County Road 26 and the centerline of railroad station 3036+40.0 bears North 46 degrees 08 minutes 32 seconds East a distance of 161.98 feet;

Thence along the center of said road and the grantor's easterly line, South 46 degrees 26 minutes 25 seconds West a distance of 115.26 feet to a point being the grantor's southeast corner;

Thence leaving the center of said road along the grantor's south line the following four courses:

- North 39 degrees 15 minutes 17 seconds West, passing through a 5/8" iron pin with a plastic identification cap stamped "P.S. 6650" found at 30.03 feet, going a total distance of 161.34 feet to concrete monument found;
- 2. North 06 degrees 47 minutes 53 seconds West a distance of 62.77 feet to a concrete monument found;
- 3. North 63 degrees 11 minutes 20 seconds West a distance of 87.42 feet to a concrete monument found, and;
- 4. North 22 degrees 59 minutes 53 seconds East a distance of 131.61 feet to a 5/8" X 30" iron pin with a plastic identification cap set on the grantor's northwest corner and on the southerly right-of-way of C & O Railroad, said iron pin being referenced by a concrete railroad monument found 20.0 feet right of railroad centerline station 3029+60 which bears North 56 degrees 54 minutes 41 seconds West a distance of 311.97 feet, also being referenced by a 5/8" iron pin with a plastic identification cap stamped "P.S. 6650" found which bears North 56 degrees 51 minutes 36 seconds West a distance of 157.99 feet and being referenced by an iron pipe found which bears North 85 degrees 56 minutes 12 seconds East a distance of 0.48 feet;

Thence along said right-of-way line and the grantor's north line, with a curve to the left having a radius of 3840.08 feet and a delta of 03 degrees 23 minutes 25.7 seconds, the chord bearing South 60 degrees 56 minutes 05 seconds East a distance of 227.20 feet to a concrete railroad monument found 20.0 feet right of railroad centerline station 3034+96.7 on a grantor's corner;

Thence leaving said right-of-way line and along a grantor's line, South 29 degrees 54 minutes 09 seconds West a distance of 124.85 feet to an iron pipe found, said iron pipe being referenced by a 5/8" X 30" iron pin with a plastic identification cap set which bears South 54 degrees 33 minutes East a distance of 1.48 feet;

Thence continuing along a grantor's line the following two courses:

- 1. South 59 degrees 06 minutes 35 seconds East a distance of 81.47 feet to a 5/8" X 30" iron pin with a plastic identification cap set, and;
- 2. South 59 degrees 11 minutes 38 seconds East a distance of 15.58 feet to the point of beginning, containing 0.987 acre, more or less, and subject to the right-of-way of County Road 26 and all easements of record.

The above description was prepared to correct any inadequacies and inaccuracies in the Deed recorded in Deed Book 219 at page 295.

All 5/8" X 30" iron pins with plastic identification caps set are stamped "Seymour & Associates".

The bearings used in the above described tract were derived from railroad right-of-way monuments found at station 3029+60 and 3034+96.7 as bearing South 58 degrees 36 minutes 24 seconds East and are for the determination of angles only.

The above described tract was surveyed by George F. Seymour, Ohio Professional Surveyor No. 6044, March 28, 1998.

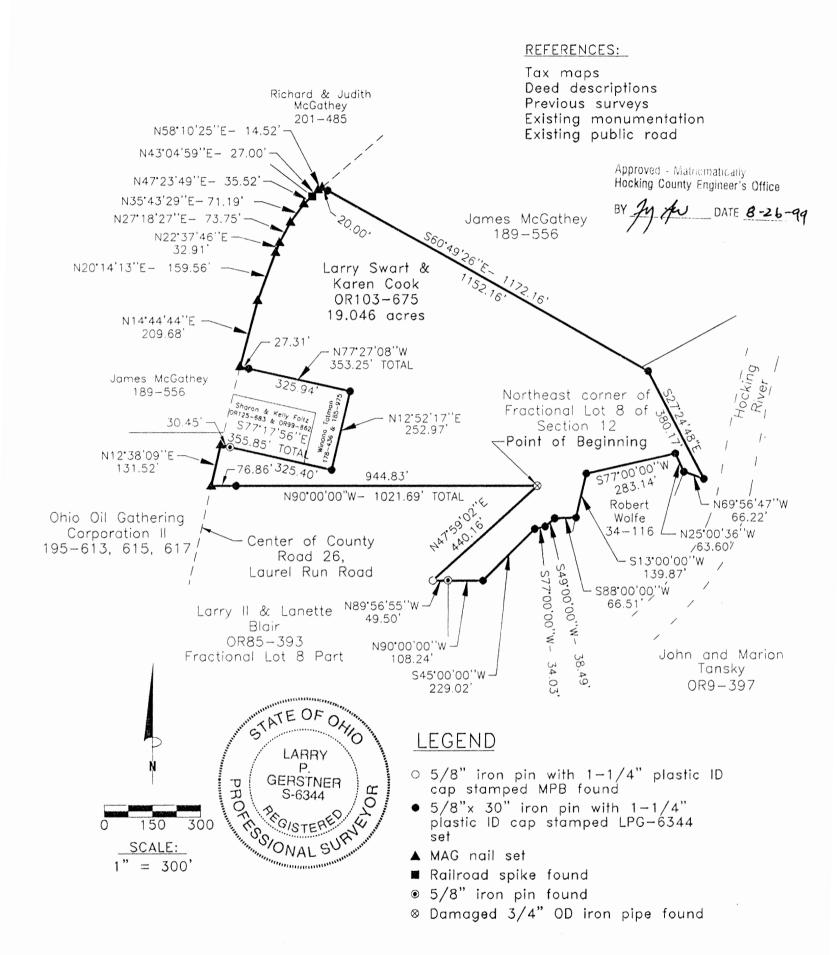


Approved - Mathematically
Hocking County Engineer's office
Lydu Date 4-3-98
Existing Parcel

PLAT OF A 19.046 ACRE TRACT FOR LARRY SWART

19.046 Az.

Situated in Starr Township, Hocking County, Ohio; being part of Fractional Lot 6 of Section 12, Township 12, Range 16.



#### REFERENCE BEARING:

The North line of Fractional Lot 8 of Section 12 as North 90 degrees 00 minutes 00 seconds West. Bearings are based upon an assumed meridian and are to denote angles only.

## **CERTIFICATION:**

I hereby certify that an actual survey was made under my supervision of the premises shown hereon on the 12th day of August, 1999 and that the plat is a correct representation of the premises as described by said survey. OM OM

Registered Surveyor No. 6344

Survey by:

Larry P. Gerstner - Engineering and Surveying 9 East Second Street, Suite A, Logan, Ohio 43138 (740) 385-4260

#### SURVEY DESCRIPTION OF A 19.046 ACRE TRACT FOR LARRY SWART

Situated in Starr Township, Hocking County, Ohio; being part of Fractional Lot 6 of Section 12, Township 12, Range 16; and being more particularly described as follows:

**Beginning** at a damaged 3/4" OD iron pipe found at the Northeast corner of Fractional Lot 8 of Section 12; thence with the North line of Fractional Lot 8 North 90 degrees 00 minutes 00 seconds West a distance of 1021.69 feet to a MAG nail set in the center of County Road 26, Laurel Run Road, and passing a 5/8" iron pin found at a distance of 944.83 feet;

thence leaving the North line of Fractional Lot 8 and with the center of said County Road 26 North 12 degrees 38 minutes 09 seconds East a distance of 131.52 feet to a MAG nail set;

thence leaving the center of said County Road 26 South 77 degrees 17 minutes 56 seconds East a distance of 355.85 feet to a 5/8" iron pin set and passing a 5/8" iron pin found at a distance of 30.45 feet;

thence North 12 degrees 52 minutes 17 seconds East a distance of 252.97 feet to a 5/8" iron pin set; thence North 77 degrees 27 minutes 08 seconds West a distance of 353.25 feet to a MAG nail set in the center of said County Road 26 and passing a 5/8" iron pin set at a distance of 325.94 feet;

thence with the center of said County Road 26 the following eight bearings and distances:

- 1) North 14 degrees 44 minutes 44 seconds East a distance of 209.68 feet to a MAG nail set;
- 2) North 20 degrees 14 minutes 13 seconds East a distance of 159.56 feet to a MAG nail set;
- 3) North 22 degrees 37 minutes 46 seconds East a distance of 32.91 feet to a MAG nail set;
- 4) North 27 degrees 18 minutes 27 seconds East a distance of 73.75 feet to a MAG nail set;
- 5) North 35 degrees 43 minutes 29 seconds East a distance of 71.19 feet to a MAG nail set;
- 6) North 47 degrees 23 minutes 49 seconds East a distance of 35.52 feet to a railroad spike found;
- 7) North 43 degrees 04 minutes 59 seconds East a distance of 27.00 feet to a MAG nail set;
- 8) North 58 degrees 10 minutes 25 seconds East a distance of 14.52 feet to a MAG nail set;

thence leaving the center of said County Road 26 South 60 degrees 49 minutes 26 seconds East a distance of 1172.16 feet to a 5/8" iron pin set and passing a 5/8" iron pin set at a distance of 20.00 feet;

thence South 27 degrees 24 minutes 48 seconds East a distance of 380.17 feet to a 5/8" iron pin set on the bank of the Hocking River;

thence North 69 degrees 56 minutes 47 seconds West a distance of 66.22 feet to a 5/8" iron pin set; thence North 25 degrees 00 minutes 36 seconds West a distance of 63.60 feet to a 5/8" iron pin set; thence South 77 degrees 00 minutes 00 seconds West a distance of 283.14 feet to a 5/8" iron pin set; thence South 13 degrees 00 minutes 00 seconds West a distance of 139.87 feet to a 5/8" iron pin set; thence South 88 degrees 00 minutes 00 seconds West a distance of 66.51 feet to a 5/8" iron pin set; thence South 49 degrees 00 minutes 00 seconds West a distance of 38.49 feet to a 5/8" iron pin set; thence South 77 degrees 00 minutes 00 seconds West a distance of 34.03 feet to a 5/8" iron pin set; thence South 45 degrees 00 minutes 00 seconds West a distance of 229.02 feet to a 5/8" iron pin set; thence South 90 degrees 00 minutes 00 seconds West a distance of 108.24 feet to a 5/8" iron pin found; thence North 89 degrees 56 minutes 55 seconds West a distance of 49.50 feet to a 5/8" iron pin with 1-1/4" plastic ID cap stamped MPB found;

thence North 47 degrees 59 minutes 02 seconds East a distance of 440.16 feet to the point of beginning, containing 19.046 acres more or less, and subject to the public easement of said County Road 26 and any other public or private easements of record.

The above 19.046 acre survey is intended to describe all of the 18.94 acre tract as deeded to Larry Swart and Karen Cook, deed reference Volume OR103, Page 675, Hocking County Recorder's Office. This survey was based upon information obtained from tax maps, deed descriptions, previous surveys, existing monumentation, and an existing public road. The reference bearing for this survey is the North line of Fractional Lot 8 of Section 12 as North 90 degrees 00 minutes 00 seconds West. Bearings are based upon an assumed meridian and are to denote angles only. All iron pins set by this survey are 5/8" by 30" and are capped by a 1-1/4" plastic identification cap stamped LPG-6344. The above described property was surveyed by Larry P. Gerstner, Ohio Registered Surveyor No. 6344, on August 23, 1999.

Approved - Mathematically Hocking County Engineer's Office

4 Jy ku DATE 8-26-99

Lang Polite

LARRY P
GERSTNER S-6344

OTTO STORAGE ON AL SURface of the storage of the storage

Survey by:

Larry P. Gerstner - Engineering and Surveying 9 East Second Street, Suite A, Logan, Ohio 43138 385-4260

STARR \* Has Not Been WOUSED ONDEED LOT ZPT Yet And will Not BeAccepted with Out A Proper Plat + Description.

FRO OF S

# 1 PA

# 10 C A 1 T 8

FROM RECORD

OF SURVEYS BOOK

#1 PAGE 209

HOCKING COUNTY

EN GINEERS

OFFICE

Surveyed March 20. 1908 at request, of David H. Kern and Ohio Patton Jas. Bebout

STARK

ALBERT W, SEABRIGHT
MINING ENGINEER
LOGAN, OHIO

Faim-1-20

Eghriam Campboll Survey

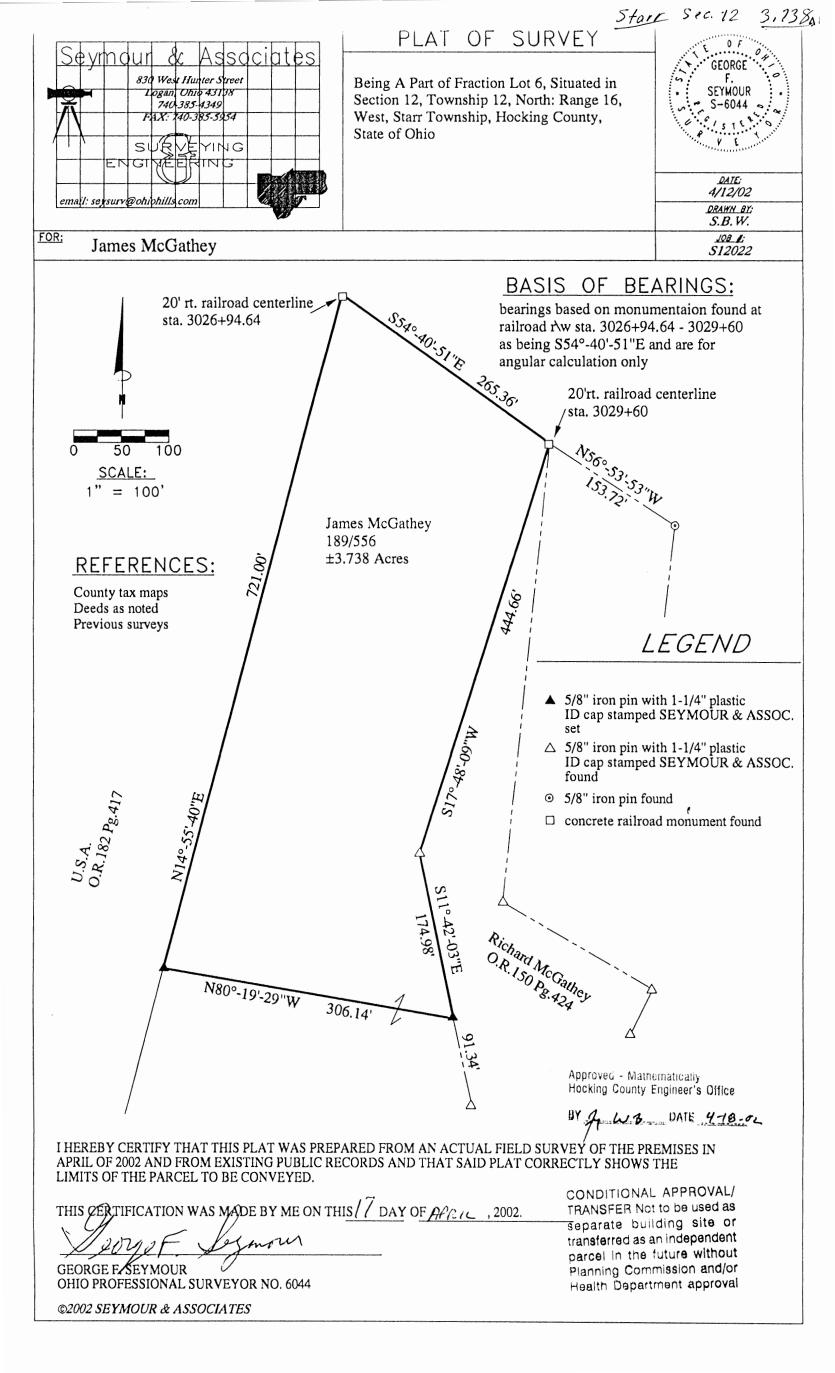
300. 12 . 13 . 16 Stary

Boing a part of Lot I and a part of the rest one-half of Section 13. Township 12 North, Range 16 West, Ohio River Survey, Ohio Company Ragehase, in Starr Township. Hooking county, Onio. and being 18. 989 across off the tract of land owned by Ephrian Campbell (deceased) as recorded in Vol. 18, Pago 218. Hooking County Recorder's Office, reference to which is herein made. beginning for the said 18.989 agre tract at a stone from which a 140 Hickory bears 8 40° B 34.5 ft., and a dead Hickory 140 diameter bears S 13 E 8 fb., said store being South 1640 fb. ard N 26 -15 W 1704. B from the Northeast corner of said Soction 13; thence with magnetic bearing of the year 1888. 28 -45 W 187.20 fb.; thonce 3 10 -18 W 1137.5 fb., to a corner, now marked by a stone; thence 5 86 -1818 409.44 ft. to an Iron pin sot in the Township Road; a 40" white Oak bears 3 83 -10 E 22.4 and a 40" Sycamore boars II 38" -30 W 54.51, thence with the meanderings of the centor of the call Township Rad, N 20 -1212 109.39 ft. thongo N 15 -291E 145.7 38; Bhongo N 24° 40'B 311.0 38; Bhongo N 9° 408'B 94.84 38; Bhongo N 3 -87 W 216.69 fb; bhongo N 16 -50'E 214.4 fb; bhongo N 5 -33'E 22783 It. to a 30th Sygamore, thence continuing with the said if 5 -33 k bearing 20 ft. to an Iron pin; thence y 36 -18 W 620.48 ft. to the place of beginning, containing 18,089 acro.

> Donated, June 1982 36 ALBERT W. SEABRIGHT, P.E. COUNTY ENGINEER 1949 - 101

Sketch with travers Shede

Slave 12 variation (3, 107.9 Feet SOUTH LE 1050.0 Feet WEST OF N.E. COR. SEC. 12 1.46 ACRES Moderal Complete PENCIL TRACT IS 2,7735Ac. IN 137-687 It Closes Good & Minus SCALE 1 = 100' I.P. found The Two Actual Surveys Leaves .7825AL. Not Accounting For Variation -7825 AL. **APPROVED** HOCKING COUNTY ENGINEER'S OFFICE SURVEY OF A 1.46 ACRE TRACT IN SEC. 12, TOWNSHIP 12, RANGE 16, STARR TOWNSHIP, HOCKING COUNTY, OHIO FOR EDWARD W. FISHER SURVEYED DEC. 9, 1970 by HAROLD D. WHALEY Harold D, Whaley REG. SURV. NO. 4986



# EXHIBIT "A" 3.738 ACRE TRACT

Being a part of the tract of land that is now or formerly in the name of James McGathey, as recorded in Deed Book 189 at page 556, Hocking County Recorder's Office, said tract being part of Fractional Lot 6 in Section 12, T12N, R16W, Starr Township, Hocking County, State of Ohio, and being more particularly described as follows:

Beginning at concrete railroad monument found on the right-of-way 20.00 foot right of Railway Centerline Station 3029+60;

Thence along the Grantor's East line, South 17 degrees 48 minutes 09 seconds West a distance of 444.66 feet to a 5/8" X 30" iron pin with a plastic identification cap stamped "Seymour & Associates" found;

Thence continuing along the East line, South 11 degrees 42 minutes 03 seconds East a distance of 174.98 feet to a 5/8" X 30" iron pin with a plastic identification cap set;

Thence with a new line through the Grantor's land, North 80 degrees 19 minutes 29 seconds West a distance of 306.14 feet to a 5/8" X 30" iron pin with a plastic identification cap set on the Grantor's West line;

Thence along the Grantor's West line, North 14 degrees 55 minutes 40 East a distance of 721.00 feet to a concrete railroad monument found on the Southerly right-of-way of the railroad said monument being 20.00 foot right of Railway Centerline Station 3026+94.64;

Thence along the right-of-way of said railroad, South 54 degrees 40 minutes 51 seconds East a distance of 265.36 feet to the point of beginning containing 3.738 acres, more or less, and subject to all easements of record.

All 5/8" X 30" iron pins with plastic identification caps set are stamped "Seymour & Associates".

The bearings used in the above described tract were based on monumentation found on the right-of-way of Railway Centerline Station 3026.94.64 and 3029+60 as bearing, South 54 degrees 40 minutes 51 seconds East and are for the determination of angles only.

The above described tract was surveyed by George F. Seymour, Ohio Professional Surveyor No. 6044, in April of 2002.

Approved - Mathematically Hocking County Engineer's Office

BY 11 W B DATE 4-18-02

CONDITIONAL APPROVAL/ TRANSFER Not to be used as separate building site or transferred as an Independent parcel in the future without Planning Commission and/or Health Department approval

Seymour & Associates 830 W. Hunter St. Logan, Ohio 43138 (740) 385-4340

STARK 12 BEING A PART OF FRAC. LOT NO. 1 OF SEC. 12. STADE TUP, T-124, R-16W, HOUSE CO., 0400 MORE CETTED PATTERED ARE BANDO ON THE BEARDS STORM OF THE O. 1242 Ac. 1870ACT DEELECTED EN O.R. WIL. 93, PC. 528. 1801Ac . N. 68. 30. 23. C. J. E. W. Mass 12 2 E 40 1908 ON . S. 23. E. 280 4 25 60 Sec. 4. as as 09 R ( SCALE 1"=20") = 5/8"X30" LOCAE" CEX" (6/2 = = xbou PxPE (FD.) = 2800 PAD (FD.) 548° 30 00 W REFERENCES 25.00 COUNTY TAX PLATS SLEVEYS OF RECORD 1800 PLAT RECORDS DEEDS (AS MOTES) Appreved - Mathematically Hoching County Engineer's office E. R. PY DEA 7-51-97 PRETARED FROM S MICHAEL P 70 30 AGT, BY: CONDITIONAL APPROVALITRANSFER Not !: BERRY a used as separate building site. ture without Planning Commission and ELES. CON PROSENT CONTRACTOR CONT taith Pept approval

#### DESCRIPTION OF SURVEY FOR MR. & MRS. JAMES WOOD

Being a part of a tract of land last transferred in Vol. 52, Pg. 344, Hocking Co. Official Records, situated in Frac. Lot No. 1 of Sec. 12, Starr Twp., T-12N, R-16W, Hocking Co., Ohio, and being more particularly described as follows:

Beginning at the northeasterly corner of the 0.1242 Ac. tract described in 0.R. Vol. 93, Pg. 529, said corner being referenced by an iron pipe found which bears S 48 degrees 30'

00" W a distance of 25.00 ft.;

Thence, with the northerly line of said 0.1242 Ac. tract, N 54 degrees 05' 33" W, passing an iron pin found at 212.13 ft., going a total distance of 224.17 ft. to a point in the center of Twp. Rd. No. 534;

Thence, with the center of said Twp. road, N 35 degrees 54' 00" E a distance of 35.00

ft. to a point;

Thence, with a new line, S 54 degrees 05' 33" E, passing an iron pin set at 9.26 ft., going a total distance of 224.17 ft. to an iron pin set;

Thence S 35 degrees 54' 27" W a distance of 35.00 ft. to the place of beginning, containing 0.1801 acre, more or less, and being subject to the right-of-way of Twp. Rd. No. 534 and all valid easements.

Cited bearings are based on the bearing system of the 0.1242 Ac. tract described in O.R. Vol. 93, Pg. 529.

All iron pins described as being set are 5/8" X 30" with an attached plastic identification cap.

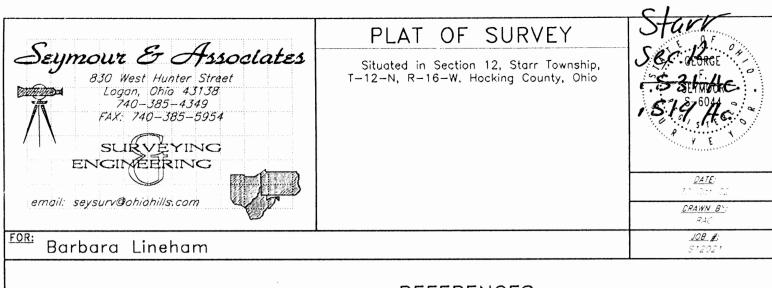
The above description is the result of an actual survey made by Michael P. Berry, Ohio Registered Surveyor NO. 6803, on June 20, 1997.

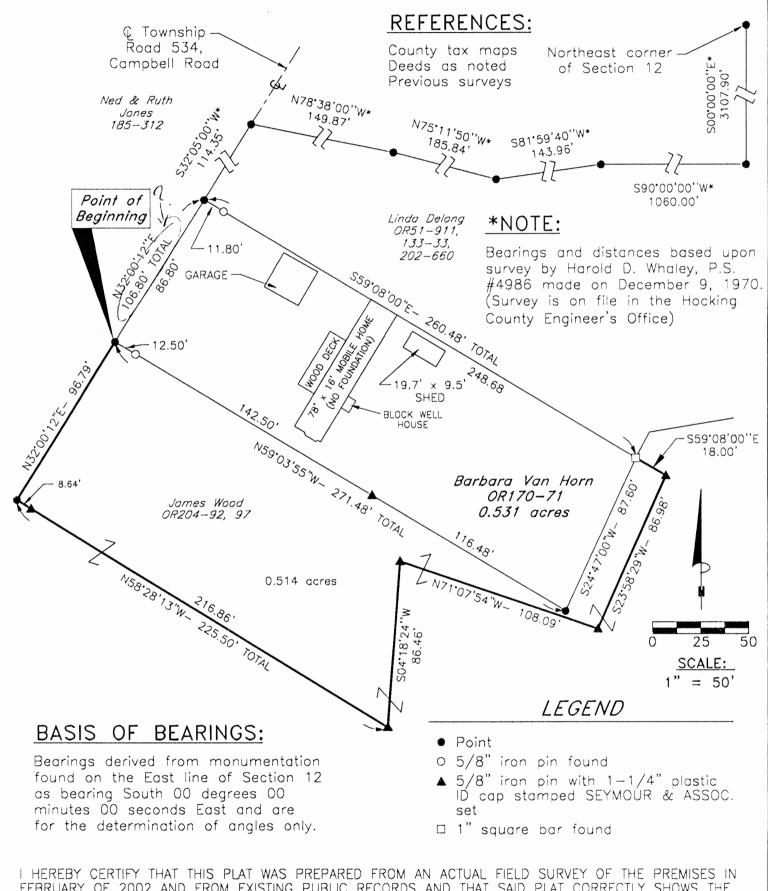
Approved - Mathematically Hocking County Engineer's Office WFW Cate 7-23-77

Michael P. Berry

#6803

COMDITIONAL APPROVAL/TRANSFER-Not be used as separate building site transferred as an independent parcel in tutors without Planning Commission are each Dept. approval.





GEORGE F. SEYMOUR
OHIO PROFESSIONAL SURVEYOR NO. 6044

©2002 SEYMOUR & ASSOCIATES

Approved Matnematically Hocking County Engineer's Office

BY / M B DATE /1-12-02

CONDITIONAL APPROVAL/
TRANSFER Not to be used as separate building site or transferred as an independent parcel in the future without Planning Commission and/or Health Department approval

Department approval

W. 22 DATE 1/- (202

8

# EXHIBIT "A" 0.514 ACRE TRACT

Being a part of the tract of land that is now or formerly in the name of James Wood, as recorded in Official Record 204 at page 92 and page 97, Hocking County Recorder's Office, said tract being part of Section 12, T12N, R16W, Starr Township, Hocking County, State of Ohio, and being more particularly described as follows:

Beginning for reference at what is called out to be the Northeast corner of Section 12, Starr Township, based upon a survey by Harold D. Whaley, P.S. #4986, made on December 9, 1970 (survey on file in the Hocking County Engineer's Office), said survey is described in Official Record 170 at page 71, Hocking County Recorder's Office;

Thence with the East line of Section 12, and the lines as recorded by Harold D. Whaley, South 00 degrees 00 minutes 00 seconds East a distance of 3,107.90 feet to a point;

Thence leaving said section line, and continuing with the bearings and distances based on the Harold D. Whaley survey, the following six courses:

- 1. South 90 degrees 00 minutes 00 seconds West a distance of 1,060.00 feet to a point;
- 2. South 81 degrees 59 minutes 40 seconds West a distance of 143.96 feet to a point;
- 3. North 75 degrees 11 minutes 50 seconds West a distance of 185.84 feet to a point;
- 4. North 78 degrees 38 minutes 00 seconds West a distance of 149.87 feet to a point in the center of Campbell Road, Township Road 534;
- 5. Along the center of said road, South 32 degrees 05 minutes 00 seconds West a distance of 114.35 feet to a point, and;
- 6. South 32 degrees 00 minutes 12 seconds West a distance of 86.80 feet to a point at the most Westerly corner of a tract as recorded in Official Record 170 at page 71 and the principle place of beginning of the tract herein described;

Thence leaving the center of said road, and along the Southwesterly line of the tract as recorded in Official Record 170 at page 71, South 59 degrees 03 minutes 55 seconds East, passing through a 5/8" iron pin found at 12.50 feet and passing through a 5/8" X 30" iron pin with a plastic identification cap set at 155.00 feet, going a total distance of 271.48 feet to a point being the most Southerly corner of said tract;

Thence along the Southeasterly line of said tract, North 24 minutes 47 minutes 00 seconds East a distance of 87.60 feet to a 1" square bar found being the Northeasterly corner of said tract;

Thence South 59 degrees 08 minutes 00 seconds East a distance of 18.00 feet a 5/8" X 30" iron pin with a plastic identification cap set;

Thence South 23 degrees 58 minutes 29 seconds West a distance of 86.98 feet to a 5/8" X 30" iron pin with a plastic identification cap set;

Thence North 71 degrees 07 minutes 54 seconds West a distance of 108.09 feet to a 5/8" X 30" iron pin with a plastic identification cap set;

Thence South 04 degrees 18 minutes 24 seconds West a distance of 86.46 feet to a 5/8" X 30" iron pin with a plastic identification cap set;

Thence North 58 degrees 28 minutes 13 seconds West, passing through a 5/8" X 30" iron pin with a plastic identification cap set at 216.86 feet, going a total distance of 225.50 feet to a point in the center of Campbell Road, Township Road 534;

Thence along the center of said road, North 32 degrees 00 minutes 12 seconds East a distance of 96.79 feet to the principle place of beginning containing 0.514 acres, more or less, and subject to the right-of-way of Township Road 534 and all easements of record.

The above described tract is to be held in continuous and contiguous ownership with a tract as recorded in Official Record 170 at page 71 and is not to be used as a separate building site.

All 5/8" X 30" iron pins with plastic identification caps set are stamped "Seymour & Associates".

The bearings used in the above described tract were based on the East line of Section 12 as bearing, North 00 degrees 00 minutes 00 seconds East and are for the determination of angles only.

Fam 16

Description of

Emmitt Patton 2.7735 Acre Tract Section 12, T12, R16, Starr Twp. Hocking County, Ohio. Survey December 8, 1937.

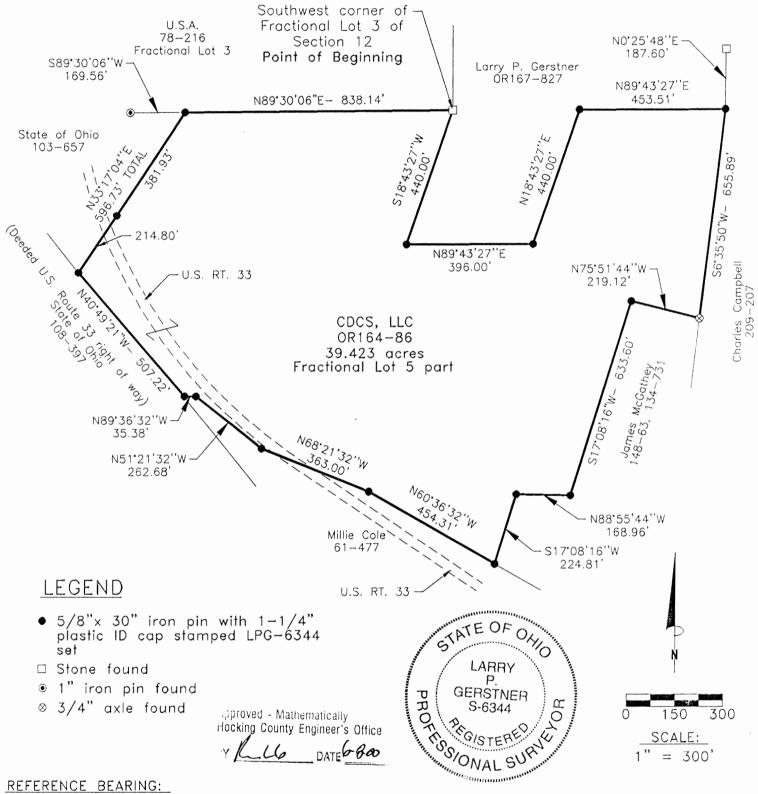
Being a part of the NE Sec. 12, Township 12, Range 16, Starr Twp., Hocking County, Ohio, beginning at an iron pin on the Southeast corner of the Otto Evans .48 acre tract, said iron pin being 3107.9 ft. South and 1060 ft. west of the northeast corner of said Section 12; thence S 81°-49'W 155.97 ft., a 26" Sycamore bears north 2 ft; thence N 82°-54'W 154.75 ft. to a stump; thence N 77°-13'W 165.89 ft. to a stake in the east limit of the township road; thence with the east limit of the said township road S 32°-35'W 342.26 ft. to an iron pin; thence S 57°-31'E 206.42 ft. to a post, an iron pin bears S 31°-51'W 5.44 ft; thence S 81'-50'E 41.06 ft. to a brick monument marked "X"; thence N 57°-47'E 69.15 ft. to a 12" Sassafras; thence N 24°-47'E 190.75 ft. to a 10" Hickory; thence N 75°-31'E 190.15 ft. to a 12" Hickory; thence N 52°-08'E 93.08 ft. to an 18" Black Oak; thence N 37°-13'E 71.38 ft. to the place of beginning, containing 2.7735 acres.

Donated, Juno 1982, by LEERT W. SEABRIGHT, P.E., P CUNTY ENGINEER 1949 - 10 PLAT OF A 39.423 ACRE TRACT FOR DAN DOZER

Situated in Starr Township, Hocking County, Ohio; being part of Fractional Lot 5 of Section 12, Township 12, Range 16.

#### REFERENCES:

Tax maps Deed descriptions Previous surveys Existing monumentation Existing public road



# REFERENCE BEARING:

The North line of Fractional Lot 5 of Section 12 as North 89 degrees 30 minutes 06 seconds East. Bearings are based upon an assumed meridian and are to denote angles only.

# CERTIFICATION:

I hereby certify that an actual survey was made under my supervision of the premises shown hereon on the 1st day of June, 2000 and that the plat is a correct representation of the premises as described by said survey.

au Registered Surveyor No. 6344

Survey by:

Larry P. Gerstner — Engineering and Surveying 9 East Second Street, Suite A, Logan, Ohio 43138 (740) 385-4260

#### SURVEY DESCRIPTION OF A 39.423 ACRE TRACT FOR DAN DOZER

Situated in Starr Township, Hocking County, Ohio; being part of Fractional Lot 5 of Section 12, Township 12, Range 16; and being more particularly described as follows:

Beginning at stone found at the Southwest corner of Fractional Lot 3 of Section 12 on the North line of Fractional Lot 5; thence South 18 degrees 43 minutes 27 seconds West a distance of 440.00 feet to a 5/8" iron pin set;

thence North 89 degrees 43 minutes 27 seconds East a distance of 396.00 feet to a 5/8" iron pin set; thence North 18 degrees 43 minutes 27 seconds East a distance of 440.00 feet to a 5/8" iron pin set; thence North 89 degrees 43 minutes 27 seconds East a distance of 453.51 feet to a 5/8" iron pin set from which a stone found bears North 0 degrees 25 minutes 48 seconds East at a distance of 187.60 feet; thence South 6 degrees 35 minutes 50 seconds West a distance of 655.89 feet to a 3/4" axle found; thence North 75 degrees 51 minutes 44 seconds West a distance of 219.12 feet to a 5/8" iron pin set; thence South 17 degrees 08 minutes 16 seconds West a distance of 633.60 feet to a 5/8" iron pin set; thence North 88 degrees 55 minutes 44 seconds West a distance of 168.96 feet to a 5/8" iron pin set; thence South 17 degrees 08 minutes 16 seconds West a distance of 224.81 feet to a 5/8" iron pin set; thence North 60 degrees 36 minutes 32 seconds West a distance of 454.31 feet to a 5/8" iron pin set; thence crossing the pavement of U.S. Route 33 North 68 degrees 21 minutes 32 seconds West a distance of 363.00 feet to a 5/8" iron pin set;

thence North 51 degrees 21 minutes 32 seconds West a distance of 262.68 feet to a 5/8" iron pin set; thence North 89 degrees 36 minutes 32 seconds West a distance of 35.38 feet to a 5/8" iron pin set on the Northeast right of way of deeded U.S. Route 33 property;

thence with the Northeast right of way of deeded U.S. Route 33 property North 40 degrees 49 minutes 21 seconds West a distance of 507.22 feet to a 5/8" iron pin set;

thence leaving the Northeast right of way of deeded U.S. Route 33 property and recrossing the pavement of U.S. Route 33 North 33 degrees 17 minutes 04 seconds East a distance of 596.73 feet to a 5/8" iron pin set, passing a 5/8" iron pin set at a distance of 214.80 feet, and from which a 1" iron pin found bears South 89 degrees 30 minutes 06 seconds West at a distance of 169.56 feet;

thence North 89 degrees 30 minutes 06 seconds East a distance of 838.14 feet to the point of beginning, containing 39.423 acres more or less, and subject to the public easement of U. S. Route 33 and any other public or private easements of record.

The above 39.423 acre survey is intended to describe part of Parcel 4, Tract 1, as deeded to CDCS, LLC, deed reference Volume OR164, Page 86, Hocking County Recorder's Office. This survey was based upon information obtained from tax maps, deed descriptions, previous surveys, existing monumentation, and an existing public road. The reference bearing for this survey is the North line of Fractional Lot 5 of Section 12 as North 89 degrees 30 minutes 06 seconds East. Bearings are based upon an assumed meridian and are to denote angles only. All iron pins set by this survey are 5/8" by 30" and are capped by a 1-1/4" plastic identification cap stamped LPG-6344. The above described property was surveyed by Larry P. Gerstner, Ohio Registered Surveyor No. 6344, on June 1, 2000. STATE OF OHIO

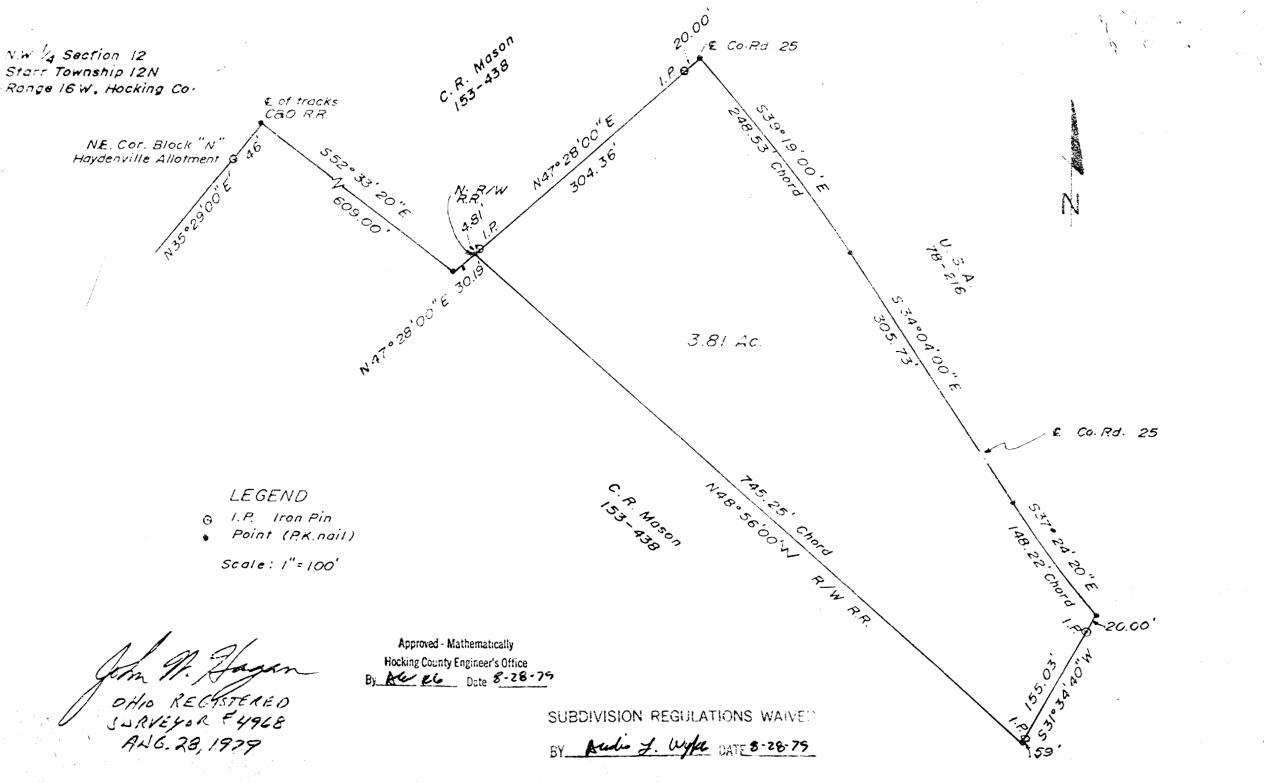
pproved - Mathematically Hocking County Engineer's Office

LARRY GERSTNER

S-6344

Survey by:

Survey



#### DEED DESCRIPTION

Being a part of the Northwest quarter of Section 12, Township 12-N, Range 16-W, Starr Township, Hocking County, Ohio and more particularly described as follows:

Beginning, for reference, at an iron pin in the northeast corner of Block "N" of the Haydenville Allotments; thence N35 29 00 E 46.00 feet to a point in the centerline of the Hocking Valley Railroad tracks; thence along a curve to the right in the tracks having a radius 11868.25 feet along a chord of length 609.00 feet of bearing S52°33'20'E to a point; thence N47°28'90"E 30.19 feet to a point on the northern right-of-way of the Hocking Valley Railroad and the principal place of beginning of the tract herein to be conveyed; thence continuing N47°28'00"E 304.36 feet to a point in the centerline of Hocking County Road 25 and passing over reference iron pins at 4.81 feet and 284.36 feet; thence along the centerline of County Road 25 on a curve to the right having radius 1547.78 feet and chord of S39°19'00"E 248.53 feet to a point; thence along the centerline of County Road 25 S34 04 00 E 305.73 feet to a point; thence along the centerline of County Road 25 around a curve to the left having radius 332.98 feet and chord S37°24'20"E 148.22 feet to a point; thence S31° 34'40'W 155.03 feet to a point on the Hocking Valley Railroad rightof-way and passing reference iron pins at 20.00 feet and 154.44 feet; thence along the right-of-way of Hocking Valley Railroad along a curve to the left having radius 11868.25 feet and chord N48° 56'00'W 745.25 feet to the place of beginning containing 3.81 acres, more or less, subject to all legal highway, railroad and Hocking Canal easements of record.

Dated: AUG. 201979

OHIO REGISTERED SURVEYOR #4968

Approved - Mathematically
Hocking County Engineer's Office
By Aur CC Date 8-78-72

SUBDIVISION REGULATIONS WAIVED

BY Sudis Z lyper DATE 8-28-79

5TAR. R. 12) Track & C.& O Rail Road-RR Spike ALBERT W. SEABRIGHT MINING ENGINEER Laurel Run Road & County Road 26 Grantar's North Line Val 145 pg 103 **APPROVED** HOCKING COUNTY ENGINEER'S OFFICE N 19258-30'E 10655 PLAT prepared for PROY GLENN NI9219'E 56.82' PHLot6, Sec 12 Green Twp Tizn RIEW Hocking County, Ohio CECILE GLENN Vol 195/19 103 1.0013ac+ Lot 6 Sec. 12 Starr TWO TIZN RIGHTS Donated, June 1982, by Hocking County Ohio ALBERT W. SEABRIGHT, P.E., P. COUNTY ENGINEER 1940 - 190 1.0013 acres x Survey by AN. Scabught P.E. Scale 1"= 100' July 24- Aug 26 1995 W. 266.72 Fife 3D-302

Starr 12

8:16 bril form

CECILLE GLENN SELL-OUT Vol. 145/103
Pt. Lot 6, Sec. 12, Starr Twp., Tl2N, Rl6W, Hocking County

Being a part of Lot 6, Section 12, Starr Township, Tl2N, R16W, Hocking County, State of Ohio, and further described as commencing at a railroad spike set at the intersection of Laurel Run Road, County Number 26, and the center line of the track of the C. & O. Railroad; thence on long chord courses of the center line of said County Road, South 61 degrees - 12 minutes - 49 seconds West 168.52 feet to a point; thence South 66 degrees - 25 minutes - 12 seconds West 185.58 feet to a spike, an iron pin set on the north line of the Grantor's land, recorded in Volume 145, Page 103, Hocking County Deed Record, bears South 53 degrees - 45 minutes East 31.42 feet; thence continuing on said center line of the County Road, South 47 degrees - 11 minutes - 55 seconds West 162.20 feet to a point; thence South 28 degrees - 22 minutes - 05 seconds West 243.51 feet to a point; thence South 21 degrees - 54 minutes - 23 seconds West 271.96 feet to a spike, and being the place of beginning for the parcel of land herein conveyed; thence leaving said center line of the County Road, South 70 degrees - 16 minutes East 266.80 feet to an iron pin and passing an iron pin at 30.30 feet; thence South 19 degrees - 45 minutes - 30 seconds West 163.37 feet to an iron pin; thence North 70 degrees - 16 minutes West 266.72 feet to a spike in said center line of the County Road and passing an iron pin at 236.27 feet; thence on said center line

19 degrees - 58 minutes - 30 seconds East 106.55 feet to the place of beginning, containing 1.0013 acres, more or less, excepting rights of the said County Road.

The description for this parcel of land was prepared by Albert Seabright from survey made by him July 29-August 26, 1975.

NOTE TO ATTORNEY;

Oil and gas rights may have been acquired.

Donated, Juno 1982, by ADERT W. SEABRICHT, P.E., P ACUNTY ENGINEER 1949 - 188



PLAT OF 10.687 ACRE TRACT FOR SAWMILLER INC.

Northeast line of Block 'N' of Haydenville Allotment as North 54 degrees 16 minutes 00 seconds West.

I hereby certify that an actual survey was made under my supervision of the premises shown hereon on the 6th day of June, 1988 and that the plat is a correct representation of the premises as described by said survey.

Registered Surveyor No. 6344

Survey by:

Larry P. Gerstner - Engineering and Surveying 119 West Main St., Logan, Ohio 43138 385-4260

Situated in Starr Township, Hocking County, Ohio; being part of the Northeast quarter of Section 18 and part of the Northwest quarter of Section 12, both of Township 12, Range 16; and being more particularly described as follows:

Commencing for reference at a damaged 1" iron pin found at the Northeast corner of Lot 111 of Block 'N' of the Haydenville Allotments; thence with the Northeast line of said Block 'N' North 54 degrees 16 minutes 00 seconds West a distance of 210.70 feet to a point and passing a 1" iron pin found at the Northwest corner of Lot 108 at a distance of 194.35 feet; thence leaving said Block 'N' North 40 degrees 11 minutes 00 seconds East a distance of 76.23 feet to a 5/8" iron pin set in the center of Township Road 1043 on the Northeast boundary of the Hocking Valley Scenic Railway and being the point of Beginning of the tract of land to be described; thence leaving said railway boundary and with the center of Township Road 1043 the following two bearings and distances North 40 degrees 11 minutes 00 seconds East a distance of 160.64 feet to a 5/8" iron pin set; thence North 37 degrees 39 minutes 00 seconds East a distance of 153.60 feet to a 5/8" iron pin set; thence North 43 degrees 14 minutes 00 seconds East a distance of 44.26 feet to a 5/8" iron pin set; thence North 2 degrees 42 minutes 50 seconds East a distance of 17.53 feet to a PK nail set at a damaged railroad spike found in the center of County Road 25, Haydenville Road; thence with the center of said County Road 25 the following six bearings and distances South 56 degrees 56 minutes 10 seconds East a distance of 169.15 feet to a nail found and passing PK nails set at distances of 60.49 feet and 135.49 feet; thence with a curve to the right having a radius of 965.15 feet and a chord bearing South 51 degrees 01 minutes 40 seconds East at a distance of 221.88 feet to a nail found and passing PK nails set along the chord at distances of 41.34 feet, 116.34 feet, and 191.34 feet; thence South 43 degrees 44 minutes 10 seconds East a distance of 494.46 feet to a nail found, passing PK nails set at distances of 44.46 feet, 119.46 feet, 194.46 feet, 269.46 feet, 344.46 feet, and 419.46 feet , and from which a damaged 5/8" iron pin found bears South 47 degrees 28 minutes 00 seconds West at a distance of 30.33 feet; thence with a curve the right having a radius of 1495.49 feet and a chord bearing South degrees 20 minutes 40 seconds East at a distance of 248.55 feet to nail found; thence South 34 degrees 12 minutes 10 seconds East a distance of 305.68 feet to a nail found; thence with a curve to the left having a radius of 1258.33 feet and a chord bearing South 37 degrees 34 minutes 50 seconds East at a distance of 148.28 feet to a PK nail found; thence leaving said County Road 25 South 31 degrees 16 minutes 10 seconds West a distance of 155.06 feet to a 5/8" iron pin set on the Northeast boundary of the Hocking Valley Scenic Railway and passing 5/8" iron pins found at distances of 30.00 feet and 154.47 feet; thence with said railway boundary on a curve to the left having a radius of 11,884.30 feet and a chord bearing North 50 degrees 47 minutes 16 seconds West at a distance of 1463.62 feet to a point on an old railroad scale and passing points on the arc of said curve the following fourteen chord bearings and distances North 48 degrees 03 minutes 39 seconds West a distance of 164.47 feet to a 5/8" iron pin set, North 48 degrees 14 minutes 25 seconds West a distance of 100.02 feet to a 5/8" iron pin set, North 48 degrees 43 minutes 20 seconds West a distance of 99.97 feet to a 5/8" iron pin set, North 49 degrees 12 minutes 16 seconds West a distance of 100.02 feet to a 5/8" iron pin set, North 49 degrees 41 minutes 12 seconds

West a distance of 100.02 feet to a 5/8" iron pin set, North 50 degrees 10 minutes 08 seconds West a distance of 99.97 feet to a 5/8" iron pin set, North 50 degrees 39 minutes 03 seconds West a distance of 100.02 feet to a point on the outside rail and from which a 5/8" iron pin found bears South 66 degrees 28 minutes 20 seconds East at a distance of 19.37 feet, North 51 degrees 07 minutes 59 seconds West a distance of 99.97 feet to a point on the outside rail, North 51 degrees 36 minutes 54 seconds West a distance 100.02 feet to a point on the outside rail, North 52 degrees 05 minutes seconds West a distance of 100.02 feet to a point on the outside rail, North 52 degrees 34 minutes 45 seconds West a distance of 99.97 feet to a point on the outside rail, North 53 degrees 03 minutes 41 seconds West a distance 100.02 feet to a point on the outside rail, North 53 degrees 32 minutes 36 seconds West a distance of 99.97 feet to a point on the outside rail, and North 54 degrees 01 minutes 32 seconds West a distance of 100.02 feet to said point on an old railroad scale; thence North 54 degrees 16 minutes 00 seconds West a distance of 110.93 feet to the point of beginning containing 10.687 acres more or less, with 6.302 acres in Section 12 and 4.385 acres in Section 18, subject to the public easements of said Township Road 1043 and County Road 25 and any private easements of record.

The above 10.687 acre survey is intended to be a revised survey from discovered previous survey errors and describes all of two seperate surveys dated August 28, 1979 by registered surveyor no. 4968 and March 8, 1988 by registered surveyor no. 6917 as deeded to Sawmiller Inc., deed references Volumes 173, 180, and 182, Pages 692, 237, and 43 and Volume 206, Pages 242 and 279, Hocking County Recorder's Office. This survey was based upon information obtained from tax maps, deed descriptions, previous surveys, existing monumentation, a platted subdivision, railroad plans, highway plans and an existing public road. The reference bearing for this survey is the Northeast line of Block 'N' of Haydenville Allotment as North 54 degrees 16 minutes 00 seconds West. All iron pins set by this survey are capped by a 1-1/4" plastic identification cap. The above described property was surveyed by Larry P. Gerstner, Ohio Registered Surveyor No. 6344, on June 6, 1988.

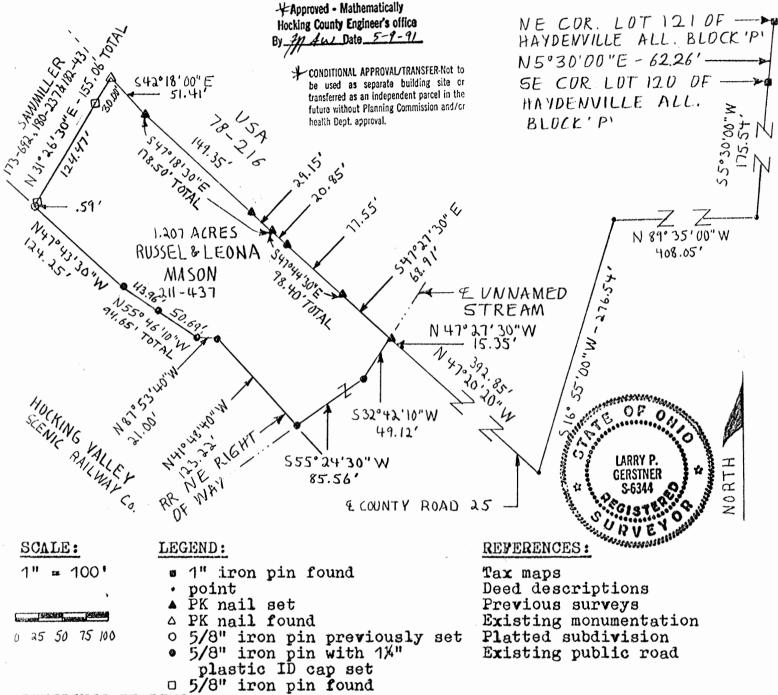
LARRY P.
GERSTNER
S-6344
DVE

Approved - Mathematically
Hecking County Engineer's office

Survey by:

Larry P. Gerstner - Engineering and Surveying 119 West Main Street, Logan, Ohio 43138 385-4260 PLAT OF 1.207 ACRE TRACT FOR SAWMILLER INC.

Situated in Starr Township, Hocking County, Ohio; and being part of the Northwest quarter of Section 12, Township 12, Range 16.



#### REFERENCE BEARING:

Plat of Haydenville Allotment Subdivision.

I hereby certify that an actual survey was made under my supervision of the premises shown hereon on the 3rd day of May, 1991 and that the plat is a correct representation of the premises as described by said survey.

Registered Surveyor No. 6344

Survey by: Larry P. Gerstner - Engineering and Surveying 119 West Main St., Logan, Ohio 43138 385-4260

Situated in Starr Township, Hocking County, Ohio; being part of the Northwest quarter of Section 12, Township 12, Range 16; and being more particularly described as follows:

Commencing for reference at a 1" iron pin found at the Southeast corner of Lot 120 of the Haydenville Allotment Block "P", from which a 1" iron pin found at the Northeast corner of Lot 121 of the Haydenville Allotment Block "P" bears North 5 degrees 30 minutes 00 seconds East at a distance of 62.26 feet; thence South 5 degrees 30 minutes 00 seconds West a distance of 175.54 feet to a point; thence North 89 degrees 35 minutes 00 seconds West a distance of 408.05 feet to a point; thence South 16 degrees 55 minutes 00 seconds West a distance of 276.54 feet to a point in County Road 25, Haydenville Road, thence continuing with said County Road 25 the following two bearings and distances:

- 1) North 47 degrees 20 minutes 20 seconds West a distance of 392.85 feet to a point;
- 2) North 47 degrees 27 minutes 30 seconds West a distance of 15.35 feet to a PK nail set in the center of a bridge and being the point of Beginning of the tract of land to be described:

thence leaving said County Road 25 and following the center of an unnamed stream the following two bearings and distances:

- 1) South 32 degrees 42 minutes 10 seconds West a distance of 49.12 feet to a 5/8" iron pin set;
- 2) South 55 degrees 24 minutes 30 seconds West a distance of 85.56 feet to a 5/8" iron pin set on the Northeast right of way of the Hocking Valley Scenic Railway;

thence leaving the center of said creek and following the Northeast right of way of said railway the following four bearings and distances:

- 1) North 41 degrees 48 minutes 40 seconds West a distance of 123.22 feet to a 5/8" iron pin set;
- 2) North 87 degrees 53 minutes 40 seconds West a distance of 21.00 feet to a 5/8" iron pin set;
- 3) North 55 degrees 46 minutes 10 seconds West a distance of 94.65 feet to a 5/8" iron pin set and passing a 5/8" iron pin set at a distance of 50.69 feet;
- 4) North 47 degrees 43 minutes 30 seconds West a distance of 124.25 feet to a 5/8" iron pin previously set:

thence leaving the Northeast right of way of said railway North 31 degrees 26 minutes 30 seconds East a distance of 155.06 feet to a PK nail found in the center of said County Road 25 and passing 5/8" iron pins found at distances of .59 feet and 125.06 feet;

thence with the center of said County Road 25 the following four bearings and distances:

1) South 42 degrees 18 minutes 00 seconds East a distance of 51.41 feet to a PK nail set;

- 2) South 47 degrees 18 minutes 30 seconds East a distance of 178.50 feet to a PK nail set and passing a PK nail set at a distance of 149.35 feet;
- 3) South 47 degrees 44 minutes 30 seconds East a distance of 98.40 feet to a PK nail set and passing a PK nail set at a distance of 20.85 feet;
- 4) South 47 degrees 27 minutes 30 seconds East a distance of 68.91 feet to the point of beginning containing 1.207 acres more or less, subject to the public easement of said County Road 25 and private easements of record.

The above 1.207 acre survey is intended to be 140.604 acre Parcel 1. part of .279 acre parcel two, and part of 30.18 acre and .44 acre tracts which are part of that property deeded to Russel and Leona Mason, deed reference Volume Page 437, Hocking County Recorder's Office. This survey information based upon obtained from tax maps. descriptions, previous surveys, existing monumentation. platted subdivision, and an existing public road. The reference bearing for this survey is the plat of Haydenville Allotment Subdivision. All iron pins set by this survey or previously set are capped by a 1-1/4" plastic identification cap. The above described property was surveyed by Larry P. Gerstner, Registered Surveyor No. 6344, on May 3, 1991.



+ Approved - Mathematically
Hocking County Engineer's office
By + Lu Date 5-9-41

CONDITIONAL APPROVAL/TRANSFER-Not to be used as separate building site or transferred as an independent parcel in the future without Planning Commission and/or health Dept. approval.

Survey by:

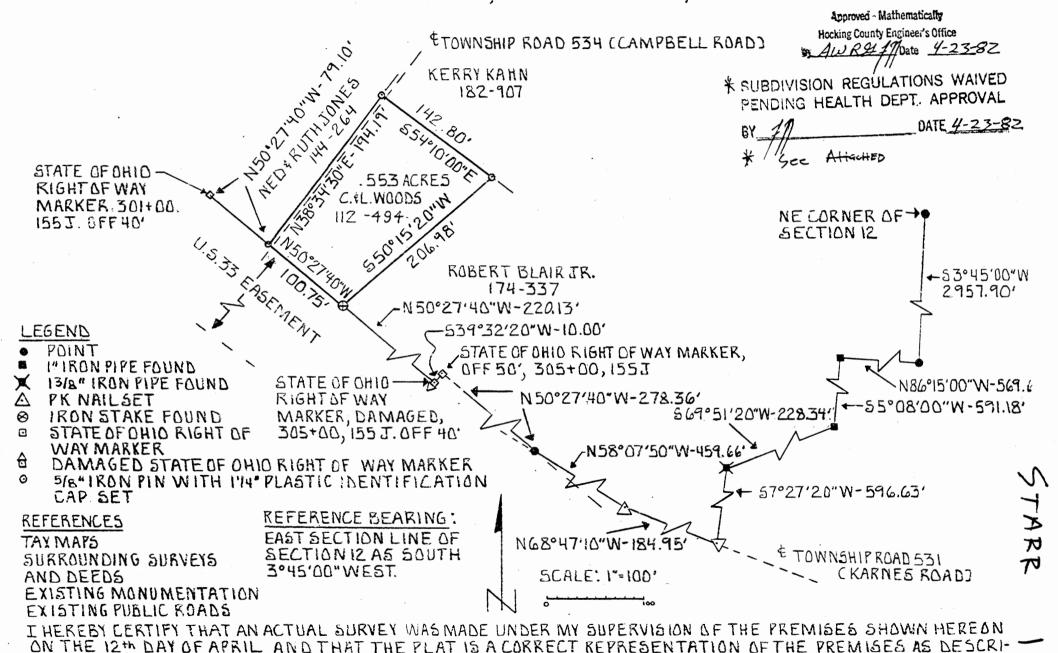
Larry P. Gerstner - Engineering and Surveying 119 West Main Street, Logan, Ohio 43138 385-4260 119 W. MAIN ST. LOGAN. OHIO

BED BY SAID SURVEY.

### SURVEY FOR CLARANCE WOODS

385-4260 APRILICIAS

BEING PART OF LOT I OF SECTION 12, TOWNSHIP 12, RANGE 16, TOWNSHIP OF STARR, COUNTY OF HOCKING, STATE OF OHIO.



REGISTERED SURVEYOR NO. 6344

#### EARTH WORKS

119 W. Main St. Logan, Ohio 385-4260 April 12, 1982

#### SURVEY DESCRIPTION OF 0.553 ACRE TRACT FOR CLARANCE WOODS

.. Situated in the Township of Starr, County of Hocking, and State of Ohio; being part of Lot 1 of Section 12, Township 12, Range 16; and being more particularly described as follows:

Commencing for reference at the Northeast corner of Section 12. Starr Township; thence along the East boundary of said Section 12 South 3°45'00" West 2957.90 feet to a point; thence leaving said East boundary of said Section 12 North 86°15'00" West 569.64 feet to a 1" iron pipe found; thence South 5°08'00" West 591.18 feet to a 1" iron pipe found; thence South 69°51'20" West 228.34 feet to a 1 3/8" iron pipe found; thence South 7°27'20" West 596.63 feet to a PK nail set in the center of said Township Road 531, Karnes Road; thence continuing along said Township Road 531 the following two bearings and distances North 68\*47'10" West 184.95 feet to a PK nail set; thence North 58° 07'50" West 459.66 feet to a point on the Right of Way of U.S. 33; thence leaving said Township Road 531 and following the Right of Way of U.S. 33 the next four bearings and distances North 50°27'40" West 278.36 feet to a State of Ohio Right of Way marker 305+00, 155 J, off 50 feet; thence South 39° 32'20" West 10.00 feet to a damaged State of Ohio Right of Way marker 305+00, 155 J, off 40 feet; thence North 50°27'40" West 220.13 feet to an iron stake found and the point of Beginning for this survey; thence North 50°27'40" West 100.75 feet to a 5/8" iron pin set in the edge of Township Road 534. Campbell Road, from which a State of Ohio Right of Way marker 301+00, 155 J, off 40 feet bears North 50° 27'40" West at 79.10 feet; thence leaving said

#### -- Page 2, 0.553 acre survey for Clarance Woods --

Right of Way of U.S. 33 North 38° 34'30" East 194.19 feet to a 5/8" iron pin set; thence South 54°10'00" East 142.80 feet to a 5/8" iron pin set; thence South 50°15'20" West 206.98 feet to the point of beginning, containing 0.553 acres more or less subject to the public easement of Township Road 534, Campbell Road.

The above described 0.553 acre survey description is intended to describe a portion of the remaining parent tract after various exceptions have been taken from the property of Clarance William Woods and Louise Pauline Woods, deed reference Volume 112, Page 494, Hocking County Recorder's Office. This survey was based upon information obtained from tax maps, surrounding surveys and deeds, existing monumentation, and an existing public road. The reference bearing for this survey is one set by previous surveys with the East Section line of Section 12 as South 3°45'00" West. All iron pins set by this survey are capped by a 1 1/4" plastic identification cap. The above described property was surveyed by Larry P. Gerstner, Ohio Registered Surveyor No. 6344, on April 12, 1982.

Approved - Mathematically
Hocking County Engineer's Office

1 AURILI Date 4-23-82

Registered Surveyor No. 6344

¥ SUBDIVISION REGULATIONS WAIVED PERDING HEALTH DEPT. APPROVAL

DATE 4-23-82

SE ATTACHED

#### LOGAN-HOCKING COUNTY HEALTH DEPARTMENT

605 St. Rt. 664, Logan, Ohio 43138 Telephone: (614) 385-3030

November 15, 1988

William Wood 38766 U.S. Rt. 33 Nelsonville OH 45764

Dear Mr. Wood:

The Logan-Hocking County Board of Health met on November 14, 1988 and granted your variance request for a separate deed for your .533 acres from your 17 acre tract.

Should you have any questions please contact the Health Department.

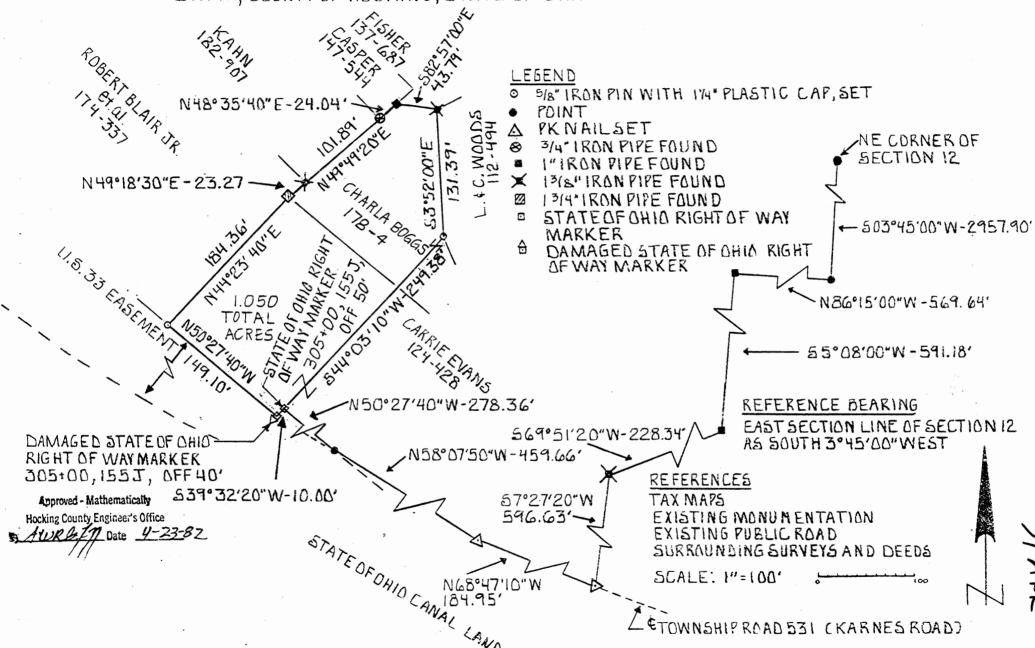
Sincerely,

Michael H. Moore, R.S.

Director of Environmental Health

MHM/da

BEING PART OF LOTI OF SECTION 12 TOWNSHIP 12, RANGE 16, TOWNSHIP OF STARR, COUNTY OF HOCKING, STATE OF OHIO.



I HEREBY CERTIFY THAT AN ACTUAL SURVEY WAS MADE UNDER MY SUPERVISION OF THE PREMISES SHOWN HEREDY ON THE 12th DAY OF AFRIL. AND THAT THE PLAT IS A CORRECT REPRESENTATION OF THE PREMISES AS DESCRIBED BY SAID SURVEY.

RECUSTERED SURVEYOR NO. 6344

N

#### EARTH WORKS

119 W. Main St. Logan, Ohio 385-4260 April 21, 1982

### SURVEY DESCRIPTION OF 1.050 ACRE TRACT FOR CHARLA BOGGS

Situated in the Township of Starr, County of Hocking, and State of Ohio; being part of Lot 1 of Section 12, Township 12, Range 16; and being more particularly described as follows:

Commencing for reference at the Northeast corner of Section 12, Starr Township; thence along the East boundary of said Section 12 South 3045'00" West 2957.90 feet to a point; thence leaving said East boundary of said Section 12 North 86°15'00" West 569.64 feet to a 1" iron pipe found: thence South 5008'00" West 591.18 feet to a 1" iron pipe found: thence South 69°51'20" West 228.34 feet to a 1-3/8" iron pipe found: thence South 7°27'20" West 596.63 feet to a PK nail set in the center of Township Road 531, Karnes Road; thence continuing along the center of said Township Road 531 the following two bearings and distances North 68°47'10" West 184.95 feet to a PK nail set; thence North 58°07'50" West 459.66 feet to a point on the Right of Way of U.S. 33; thence leaving said Township Road 531 and following the Right of Way of U.S. 33 the following three bearings and distances North 50°27'40" West 278.36 feet to a State of Ohio Right of Way marker 305+00, 155J, off 50 feet and the point of Beginning for this survey; thence South 39°32'20" West 10.00 feet to a damaged State of Ohio Right of Way marker 305+00, 155J, off 40 feet; thence North 50°27'40" West 149.10 feet to a 5/8" iron pin set; thence leaving said Right of Way of U.S. 33 and continuing North 44°23'40" East 184.36 feet to a 1-3/4" iron pipe found; thence North 49018'30" East 23.27 feet to a 1-3/8 " iron pipe found; thence North 49049'20" East 101.89 feet to a

3/4" iron pipe found; thence North 48°35'40" East 24.04 feet to a 1" iron pipe found; thence South 82°57'00" East 43.79 feet to a 1 3/8" iron pipe found; thence South 3°52'00" East 131.39 feet to a 5/8" iron pin set; thence South 44°03'10" West 249.38 feet to the point of beginning, containing 1.050 acres more or less.

The above described 1.050 acre survey description is intended to describe part of the .60 acre tract of land belonging to Charla

J. Boggs deed reference Volume 178, Page 4, Hocking County Recorder's Office and part of a 1.42 acre tract of land belonging to Carrie Evans deed reference Volume 124, Page 428, Hocking County Recorder's Office.

This survey was based upon information obtained from tax maps, surrounding surveys and deeds, existing monumentation, and an existing public road. The reference bearing for this survey is one set by previous surveys with the East Section line of Section 12 as South 3 45'00" West.

All iron pins set by this survey are capped by a 12% plastic identification cap. The above described property was surveyed by Larry P.

Gerstner, Ohio Registered Surveyor No. 6344, on April 12, 1982.

Approved - Mathematically
Hocking County Engineer's Office

MANNE 11 Date 4-23-82

Registered Surveyor No. 6344

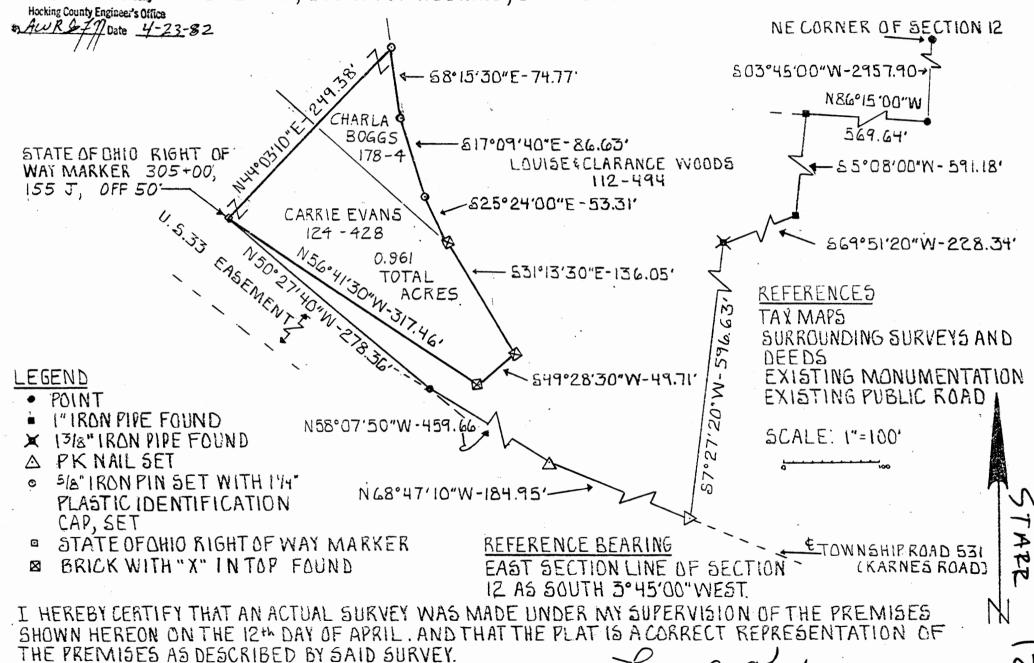
119 W. MAIN ST. LOGAN, OHIO

## SURVEY FOR CARRIE EVANS

385-1240 APRIL 21,1987

Approved - Mathematically

BEING PART OF LOTI OF SECTION 12, TOWNSHIP 12, RANGE 16, TOWNSHIP OF STARR, COUNTY OF HOCKING, STATE OF OHIO.



REGISTÉRED SURVEYOR, NO. 6344

#### EARTH WORKS

119 W. Main St. Logan, Ohio 385-4260 April 12, 1982

#### SURVEY DESCRIPTION OF 0.961 ACRE TRACT FOR CARRIE EVANS

Situated in the Township of Starr, County of Hocking, and State of Ohio; being part of Lot 1 of Section 12, Township 12, Range 16; and being more particularly described as follows:

Commencing for reference at the Northeast corner of Section 12. Starr Township; thence along the East boundary of said Section 12 South 3°45'00" West 2957.90 feet to a point; thence leaving said East boundary of said Section 12 North 86°15'00" West 569.64 feet to a 1" iron pipe found; thence South 5008 00" West 591.18 feet to a 1" iron pipe found; thence South 69°51'20" West 228.34 feet to a 1 3/8" iron pipe found; thence South 7°27'20" West 596.63 feet to a PK nail set in the center of Township Road 531, Karnes Road; thence continuing along the center of said Township Road 531 the following two bearings and distances North 68°47'10" West 184.95 feet to a PK nail set; thence North 58°07'50" West 459.66 feet to a point on the Right of Way of U.S. 33; thence leaving said Township Road 531 and following the Right of Way of U.S. 33 North 50°27'40" West 278.36 feet to a State of Ohio Right of Way marker 305+00, 155 J. off 50 feet and the point of Beginning for this survey; thence leaving said Right of Way of U.S. 33 North 44°03'10" East 249.38 feet to a 5/8" iron pin set; thense South 8°15'30" East 74.77 feet to a 5/8" iron pin set; thence South 17°09'40" East 86.63 feet to a 5/8" iron pin set; thence South 25°24'00" East 53.31 feet to a brick with an "X" in the top; thence South 31°13'30" East 136.05 feet to a brick with lace an "X" in the top: thence South 49°28'30" West 49.71 feet to a brick

-- Page 2, 0.961 acre survey for Carrie Evans --

with an "X" in the top; thence North 56°41'30" West 317.46 feet to the point of beginning containing 0.961 acres more or less.

The above described 0.961 acre survey description is intended to describe part of the .60 acre tract of land belonging to Charla

J. Boggs deed reference Volume 178, Page 4, Hocking County Recorder's Office and part of a 1.42 acre tract of land belonging to Carrie Evans deed reference Volume 124, Page 428, Hocking County Recorder's Office.

This survey was based upon information obtained from tax maps, surrounding surveys and deeds, existing monumentation, and an existing public road. The reference bearing for this survey is one set by previous surveys with the East Section line of Section 12 as South 3°45'00" West. All iron pins set by this survey are capped by a 1 1/4" plastic identification cap. The above described property was surveyed by Larry P. Gerstner, Ohio Registered Surveyor No. 6344, on April 12, 1982.

Approved - Mathematically
Hocking County Engineer's Office

AURIA FADate 4-23-82

Registered Surveyor No. 6344

| Tree of the state | FRANK 4. WOLFE   | <b>=</b>          | N.E. CORNER SECTION IZ                                  |                |
|---|--|-------------------|---|----------------|
| (EOND)  | 86°15'E 115.50'  | Nac.12,M          | 945   |                |
| 13°45'E 19500'  | 0.<br>2.<br>2.<br>2.<br>2.<br>2.<br>3.<br>4.<br>5.<br>4.<br>5.<br>4.<br>5.<br>6.<br>6.<br>6.<br>6.<br>6.<br>6.<br>7.<br>7.<br>8.<br>8.<br>8.<br>8.<br>8.<br>8.<br>8.<br>8.<br>8.<br>8.<br>8.<br>8.<br>8. |                   | SECTION 12<br>SECTION 6                                 | WATKING COLORS |
| Z   | ° 15W 115.50' J. ROLL  | FR LOT 1, SE      | SURVEY- 0.51<br>CTION 12, TOWN 12<br>P., HOCKING CO., O | RANGE 16       |
| VEST  | TA CHESHER   |                   | im M. Walk  |                |
|   | OCKING COUNTY ENGINEER'S OFFICE OFFICE   | SUBDIVISION REGUL | DATE 1/-/7-78   | TRACT 3        |

Starr Sec. 12

### PERCRIPTION - 0.517 ACRES TRACT 3

Situated in the Township of Starr, County of Hocking, State of Ohio and being a part of Fractional Lot No. 1. Section 12, Town, 12, Range 16 more particularly described as follows:

Commencing at the northeast corner of Section 12; thence south 3045'00" west along the section line 1640 feet to a point; thence north 86°15'00" west 945.00 feet to an iron pin, said iron pin being the place of beginning for the tract of land herein described; thence south 3045'00" west 195.00 feet to an iron pin; thence north 86°15'00" west 115.50 feet to an iron pin; thence north 3045'00" east 195.00 feet to an iron pin: thence south 86°15'00" east 115.50 feet to the place of beginning and containing 0.517 acres, more or less.

Subject to all rights of way and easement of record.

Prepared by: William M. Watkins
Registered Surveyor #5216

SUBDIVISION REGULATIONS WAIVED BY LA PROPERTY DATE 11-17-78

#### ALBERT W. SEABRIGHT MINING ENGINEER LOGAN, OHIO

Donated, June 1982, by ALBERT W. SEABRIGHT, P.E., P. COUNTY ENGINEER 1949 - 100

Two parts Lot 1, Sec. 12, Starr Twp., Hooking County
From Emmitt Patton

Being a part of the south part of Lot 1, Sec. 12, Starr Township, Hocking County, State of Ohio, more particularly described as follows:

Beginning at a stake in the run, which stake bears south 2988 ft. and West 574.2 ft. from the northeast corner of said Section 12; thence

South 2 degrees - 47 West 566.30 to an iron pin, the northeast corner of the Mahaffey tract, reference Vol. 77, Page 328, Hooking County Recorder's Office; thence

South 66 degrees - 41' West 232,2 ft., to a Mahaffey corner;

thence

South 3 degrees - 01' West, 558.39 ft. to an iron pin, being on the north right of way line of the State Route #31; thence

North 69 degrees - 08' West 369.04 ft. to an iron pin, being the southeast corner of the Leffler tract, reference Vol. 80, Page 12, said Recorder's Office; thence

North 21 degrees - 11' East 79.2 ft. to a sycamore stump; thomas

North 45 degrees - 18 West 158.0 ft. to an iron pin; thence

South 44 degrees - 02' West 85.90 ft, to an iron pin, being the northeast corner of the Evans tract, reference Vol. 70, Page 373, and Vol. 71, Page 121; thence with the said Evans tract boundary, North 34 degrees - 56' West 136 ft.; thence

North 32 degrees - 28' West 54.8 ft.; thence

North 23 degrees - 26' West 87.7 ft.; thence

North 13 degrees - 26' West 74.8 ft.; thence

North 8 degrees - 26' West 131 ft., to a brick monument, being a corner for the Wend tract, reference Vol. 78, Page 423, in said Recorder's Office; thence with the said Wend tract boundary, North 57 degrees - 47' East 69.15 ft. to a 12" sassafras tree; thence

North 24 degrees - 47' East 190.75 ft. to a 10" Hickory; thence

North 75 degrees - 31' East 190.15 ft. to a 12" Hickory; thence

North 52 degrees - 08' East 93.08 ft, to an 18" Black Oak; thence

North 37 degrees - 13' Bast 71.38 ft. to an iron pin, being the southeast corner of an Evans tract, reference Vol. 78, Page 486, in said Recorder's Office, thence North 3 degrees - 32' East 150.0 ft. to an iron pin

. 2 .

on the William Campbell line, reference Vol. 79, Page 547; thence with the said Campbell line South 88 degrees - 13' East 488.35 ft. to the place of beginning, containing 16.18 Acres.

Also the following described tract, being a part of the south part of Lot 1, said Section 12, more particularly described as follows: Beginning at the intersection of the North right of way line of the state highway, and the Fast right of way line of the township road; said beginning being South 35232/ ft. and West 1955.95 ft. from the northeast corner said Section 12; thence with the said township right of way line, North 37 degrees - 21' East 196.01 ft. to a post; thence South 53 degrees - 36' East 123.47 ft. to a stake; thence South 48 degrees - 52' West 205.36 ft. to an iron pin on the said north right of way line of the state highway; thence North 50 degrees - 38' West 82.54 ft. to the place of beginning, containing .46 Aores.

Donated, June 1982, by ALBERT W. SEABRIGHT, P.E. COUNTY ENGINEER 1945

DATE 8-2-98

PROFESSIONAL LAND SURVEYORS

P.O. 80x 624

830 W. Hunter St. 614-385-4349
Logon, Ohio 43138

## PLAT OF SURVEY

BEING A PART OF LOT 6, SECTION 12, T-12-N, R-16-W, STARR TOWNSHIP, HOCKING COUNTY, STATE OF OMIO.



DATE: 9 PROJ. No.: 512482 BY: CTS FOR: MCGATHE 2.034h. NOTE: BEARINGS WERE DERIVED FROM RAILROAD PLW MONUMENTS FOUND AT STA 3029+60 AND 3034+96.7 1.895Ac. AS BEARING S 58° 36' 24" E AND ARE FOR THE DETERMINATION 20'RT. R.R. & STA. 3029+60 James McGATHEY 1"=100 RICHARD & JUDITH M'GATHEY 200 50 160 TRACT I 2.034 ACt LEGEND O-CONC. RAIL ROAD MONUMENT FOUND ■-EXISTING RAILROAD SPIKE · - POINT 20. 0- 98" X 30" IRUN PIN W/ ID CAP 57, STAMED SEYMOUR & ASSOC, 357 NO50 EXISTING IRON PIN STAMPED P3-6650 & E RAILROAD STA 3036+40 TRACT II 1.895 ACT 26°30'24"E 51.42' 238°05'31"W 35.52' 26° 25'11" W 318°00'09"W 8.0.9 7.27' JAMES MEGATHEY 518°00'09"W 30,74! 66.48 189.556 513°19'28"W 32.91 REFERENCE S PLAT PREPARED FROM AN ACTUAL SURVEY MADE ON THE 15 DAY OF CURRENT TAX PLATS SEPTEMBER, 1998 BY PREUIOUS SURVEYS ymour DEEDS: AS MOTED OMIN PROFESSIONAL SURVEYUR See Peed 7-12-99 No. 6044 SUBDIVISION REGULATIONS WAIVED Approved - Mathernatically

#### EXHIBIT "A"

Being a part of the tract of land that is now or formerly in the name of James McGathey as recorded in Deed Book 189 at page 556, Hocking County Recorder's Office, said tract being part of Lot 6 in Section 12, T12N, R16W, Starr Township, Hocking County, State of Ohio, and being more particularly described as follows:

Beginning at a point in the center of County Road 26 and the grantor's east line from which the intersection of the centerline of County Road 26 and Railroad Centerline Station 3036+40 bears North 42 degrees 16 minutes 44 seconds East a distance of 501.25 feet;

Thence leaving the center of said road and with a new line through the grantor's land the following four courses:

- 1. North 63 degrees 52 minutes 36 seconds West, passing through a 5/8" X 30" iron pin with a plastic identification cap set at 26.74 feet, going a total distance of 197.85 feet to a 5/8" X 30" iron pin with a plastic identification cap set;
- 2. North 26 degrees 30 minutes 24 seconds East a distance of 51.92 feet to a 5/8" X 30" iron pin with a plastic identification cap set;
- 3. North 59 degrees 51 minutes 01 second West a distance of 179.53 feet to a 5/8" X 30" iron pin with a plastic identification cap set, and;
- 4. North 05 degrees 57 minutes 50 seconds East a distance of 476.17 feet to a concrete railroad monument found 20.0 feet right of Railroad Centerline Station 3029+60 on the grantor's northerly line and the southerly line of Hocking Valley Scenic Railway Company;

Thence along the grantor's northerly line and the south line of the Hocking Valley Scenic Railway Company, South 56 degrees 53 minutes 53 seconds East a distance of 153.72 feet to an iron pin with an identification cap stamped PS 6650 found on the grantor's northeasterly corner;

Thence leaving the line of the Hocking Valley Scenic Railway Company and along the grantor's easterly line the following three courses:

- 1. South 06 degrees 30 minutes 36 seconds West a distance of 309.36 feet to an iron pin with an identification cap stamped PS 6650 found;
- 2. South 23 degrees 40 minutes 24 seconds West a distance of 79.82 feet to an iron pin with an identification cap stamped PS 6650 found, and;
- 3. South 62 degrees 10 minutes 26 seconds East, passing through a 5/8" X 30" iron pin with a plastic identification cap set at 249.44 feet, going a total distance of 287.76 feet to a railroad spike found in the center of County Road 26 and the grantor's most easterly corner;

Thence continuing along the grantor's easterly line and along the center of said road the following three courses:

- 1. South 38 degrees 05 minutes 31 seconds West a distance of 35.52 feet to a point;
- 2. South 26 degrees 25 minutes 11 seconds West a distance of 71.19 feet to a point, and;
- 3. South 18 degrees 00 minutes 09 seconds West a distance of 7.27 feet to the point of beginning, containing 2.034 acres, more or less, and subject to the right-of-way of County Road 26 and all easements of record.

All 5/8" X 30" iron pins with plastic identification caps set are stamped "Seymour & Associates".

The bearings used in the above described tract were based on railroad right-of-way monuments found at stations 3029+60 and 3034+96.7 as bearing South 58 degrees 36 minutes 24 seconds East and are for the determination of angles only.

The above described tract was surveyed by George F. Seymour, Ohio Professional Surveyor No. 6044, September 1, 1998.

PROFESSIONAL LAND
SURVEYORS
SURVEYORS
SEYMOUR & ASSOCIATES
SEYMOUR & ASSOCIATES
SEYMOUR & 14.385.4349

Approved - Mathematically Hocking County Engineer's Office BY MFN DATE 1-298

SUBDIVISION REGULATIONS WAIVED PENDING HEALTH DEPT APPROVAL

BY DATE \$2.78

#### EXHIBIT "A"

Being a part of the tract of land that is now or formerly in the name of James McGathey as recorded in Deed Book 189 at page 556, Hocking County Recorder's Office, said tract being part of Lot 6 in Section 12, T12N, R16W, Starr Township, Hocking County, State of Ohio, and being more particularly described as follows:

Beginning at a point in the center of County Road 26 and the grantor's east line from which the intersection of the centerline of County Road 26 and Railroad Centerline Station 3036+40 bears North 42 degrees 16 minutes 44 seconds East a distance of 501.25 feet;

Thence along the center of County Road 26 and the grantor's east line the following two courses:

- 1. South 18 degrees 00 minutes 09 seconds West a distance of 66.48 feet to a point, and;
- 2. South 13 degrees 19 minutes 28 seconds West a distance of 32.91 feet to a point;

Thence leaving the center of said road and with a new line through the grantor's land the following three courses:

- 1. North 70 degrees 56 minutes 56 seconds West, passing through a 5/8" X 30" iron pin with a plastic identification cap set at 30.74 feet, going a total distance of 332.30 feet to a 5/8" X 30" iron pin with a plastic identification cap set;
- 2. North 11 degrees 42 minutes 02 seconds West a distance of 266.32 feet to a 5/8" X 30" iron pin with a plastic identification cap set, and;
- 3. North 17 degrees 48 minutes 09 seconds East a distance of 444.66 feet to a concrete railroad monument found 20.0 feet right of Railroad Centerline Station 3029+60 on the grantor's northerly line and the southerly line of Hocking Valley Scenic Railway Company;

Thence leaving the line of the Hocking Valley Scenic Railway Company and continuing with a new line through the grantor's land the following four courses:

- 1. South 05 degrees 57 minutes 50 seconds West a distance of 476.17 feet to a 5/8" X 30" iron pin with a plastic identification cap set;
- 2. South 59 degrees 51 minutes 01 second East a distance of 179.53 feet to a 5/8" X 30" iron pin with a plastic identification cap set;
- 3. South 26 degrees 30 minutes 24 seconds West a distance of 51.92 feet to a 5/8" X 30" iron pin with a plastic identification cap set, and;
- 4. South 63 degrees 52 minutes 36 seconds East, passing through a 5/8" X 30" iron pin with a plastic identification cap set at 171.11 feet, going a total distance of 197.85 feet to the point of beginning, containing 1.895 acres, more or less, and subject to the right-of-way of County Road 26 and all easements of record.

All 5/8" X 30" iron pins with plastic identification caps set are stamped "Seymour & Associates".

The bearings used in the above described tract were based on railroad right-of-way monuments found at stations 3029+60 and 3034+96.7 as bearing South 58 degrees 36 minutes 24 seconds East and are for the determination of angles only.

The above described tract was surveyed by George F. Seymour, Ohio Professional Surveyor No. 6044, September 1, 1998.

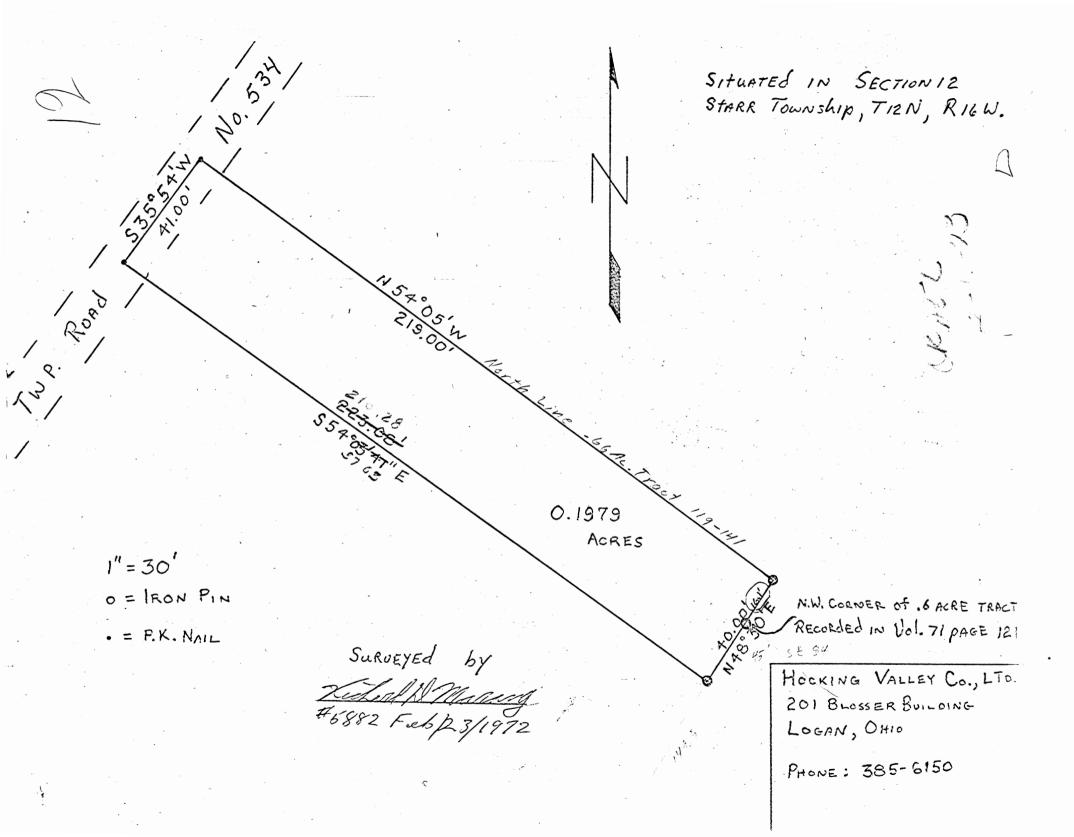
Approved - Mathematically Hocking County Engineer's Office

BY R FN DATE 8-298

SecPect 7-12.-99 SUBDIVISION REGULATIONS WAIVED PENDING HEALTH DEPT. APPROVAL

BY N DATE 8-298





Being a part of Section 12, Starr Township, T 12 N, R 18 W, Hocking County, Ohio, and being more full described as follows:

Beginning at an iron pin at the Northwest corner of Guy Evans

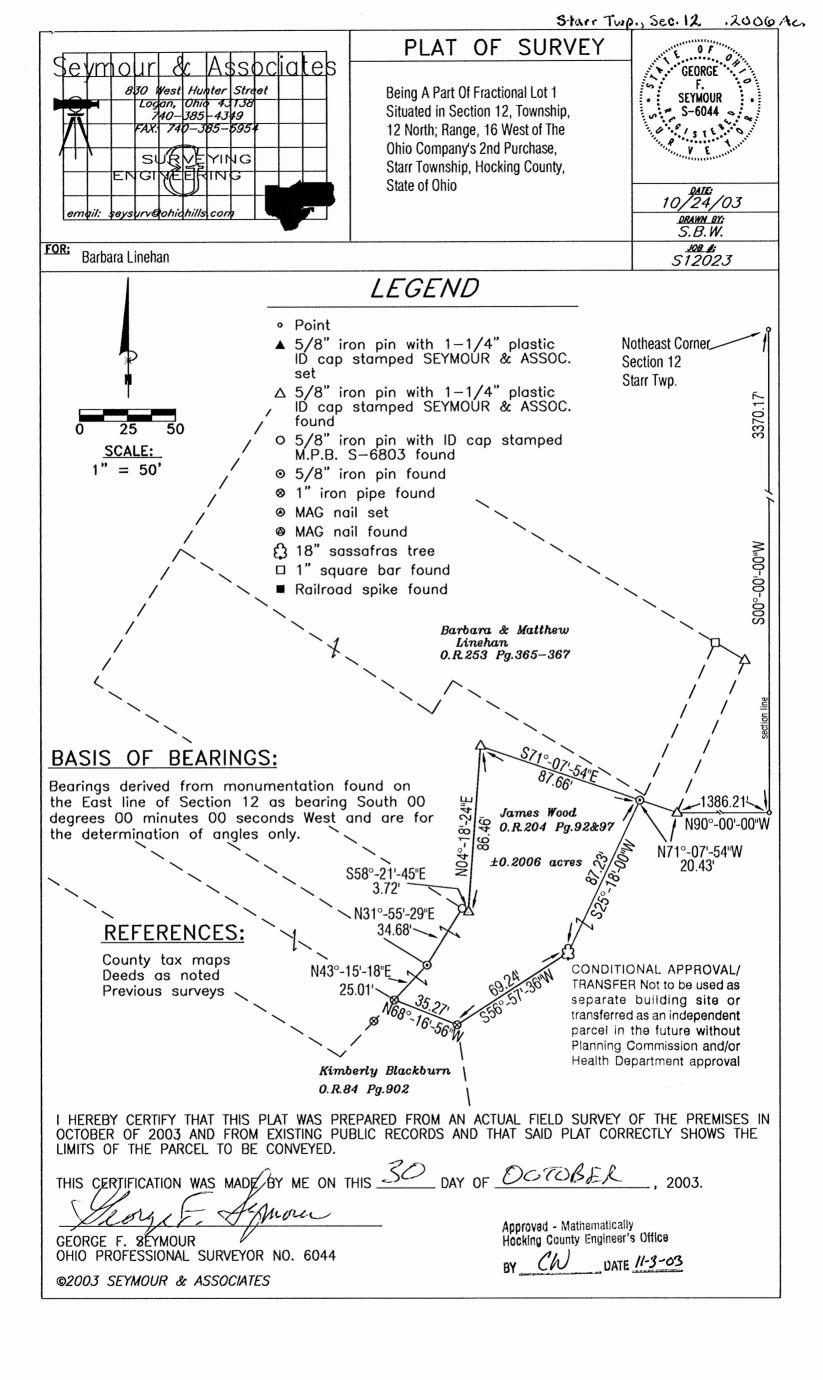
.6 acre tract as recorded in Volume 71, Page 121, and being the principal place of beginning for the tract herein conveyed; thence North 48° 30'

East 16.1 feet to an iron pin; thence North 54° 05' West 219 feet to a nail in center of Township Road No. 534; thence with the center of said Road South 35° 54' West 41 feet to a nail; thence leaving said Road South 54° 03'-41" East 223:08 feet to an iron pin; thence North 48° 30' East 210.23

23.9 feet to the place of beginning.

The above tract, containing .1979 acres, was surveyed February 23, 1972, by Richard D. Marang, Registered Surveyor No. 5882.

Richard D. Marang



### EXHIBIT "A" 0.2006 ACRE TRACT

Being a part of the tract of land that is now or formerly in the name of James Wood, as recorded in Official Record 204 at page 92 and page 97, Hocking County Recorder's Office, said tract being part Fractional Lot 1 in Section 12, T12N, R16W, of The Ohio Company's 2<sup>nd</sup> Purchase, Starr Township, Hocking County, State of Ohio, and being more particularly described as follows:

Beginning for reference at the Northeast corner of Section 12, T12N, R16W;

Thence along the East line of Section 12, South 00 degrees 00 minutes 00 seconds West a distance of 3,370.17 feet to a point;

Thence leaving the East line of Section 12, North 90 degrees 00 minutes 00 seconds West a distance of 1,386.21 feet to a 5/8" X 30" iron pin with a plastic identification cap stamped "Seymour & Associates" found;

Thence North 71 degrees 07 minutes 54 seconds West a distance of 20.43 feet to a 5/8" iron pin found, said pin being the principle place of beginning of the tract herein described;

Thence continuing through the Grantor's land, South 25 degrees 18 minutes 00 seconds West a distance of 87.23 feet to an 18" Sassafras tree;

Thence South 56 degrees 57 minutes 36 seconds West a distance of 69.24 feet to a 1" iron pipe found on the Northeast corner of a tract in the name Kimberly Blackburn, as recorded in Official Record 84 at page 902;

Thence along the Northerly line of the Kimberly Blackburn tract, North 68 degrees 16 minutes 56 seconds West a distance of 35.27 feet to a 1" iron pipe found;

Thence North 43 degrees 15 minutes 18 seconds East a distance of 25.01 feet to a 5/8" iron pin found;

Thence North 31 degrees 55 minutes 29 seconds East a distance of 34.68 feet to an iron pin with a plastic identification cap stamped "MPB-S6803" found;

Thence South 58 degrees 21 minutes 45 seconds East a distance of 3.72 feet to a 5/8" X 30" iron pin with a plastic identification cap stamped "Seymour & Associates" found;

Thence North 04 degrees 18 minutes 24 seconds East a distance of 86.46 feet to a 5/8" X 30" iron pin with a plastic identification cap stamped "Seymour & Associates" found;

Thence South 71 degrees 07 minutes 54 seconds East a distance of 87.66 feet to the principle place of beginning containing 0.2006 acres, more or less, and subject to all easements of record.

All 5/8" X 30" iron pins with plastic identification caps set are stamped "Seymour & Associates".

The bearings used in the above described tract were based on the East line of Section 12 as bearing, South 00 degrees 00 minutes 00 seconds West and are for the determination of angles only.

The above described tract was surveyed by George F. Seymour, Ohio Professional Surveyor No. 6044, in October of 2003.

SEYMOUR

ONAL SURVINIONAL SURVINIONA SU

George F. Seymour, P.S. 604

Approved - Mathematically Hocking County Engineer's Office

BY CW DATE 11-3-03

Oct. 30 - 03
Date

CONDITIONAL APPROVAL/ TRANSFER Not to be used as separate building site or transferred as an independent parcel in the future without Planning Commission and/or Health Department approval

Seymour & Associates 830 W. Hunter St. Logan, Ohio 43138 (740) 385-4349

100' 6.1030 ACRES CHARLES & SYLVIA DOZER JOHN & BARBARA MEGATHEY 142-747 15. 1031 ACRES PK. Fd. CHRISTOPHER VEIDT FENCE LINE Robbert & Martorie Price . 156-447 LEGEND OIP DET: 30"X 1"OD Iron PIPE W/ PLASTIC CAP MARKED EMHET INC. Plat of Survey 21.2061 Acres REFERENCE BEARING . PREVIOUS SURVEY Located in Section 12, Lot 6, Town 12 REFERENCES Range 16, Starr Township TAX MAPS
EXISTING DEED DESCRIPTIONS
EXISTING DEED DESCRIPTIONS
EXISTING MONUMENTATION
EXISTING PUBLIC ROAD
EXISTING RAIL ROAD DATA Hocking County Ohio Scale I"=100' June 10 1982 For Don McGathey Prepared By EVANS, MECHWART, HAMBLETON & TILTON, INC. CONSULTING ENGINEERS AND SURVEYORS GAHANNA, OHIO ATHENS, OHIO Approved - Mathematically

Registered Surveyor #6535

Approved - Mathematically

Hocking County Engineer's Office

R. Suc R.C. Date 1224-83

#### DESCRIPTION OF 6.1030 ACRES

Situated in Section 12, Lot 6, Town 12, Range 16, Starr

Township, Hocking County Ohio and being more particularly

described as follows:

Commencing at a point in Hocking County Road 26 (Laurel Run Road) said point being in the southerly right of way line of the Cheseapeak and Ohio Railway Company south 52° 31' west 39.39 feet from Station 3036 + 55.7; 'thence with said Laurel Run Road south 48° 52' 07" west 243.70 feet to a P.K. Nail found at the point of beginning of the tract herein described; thence continuing along said road south 48° 52' 07" west 88.06 feet to a P.K. Nail found; thence south 33° 46' 41" west 27.00 feet to a railroad spike set; thence leaving the road north 66° 06' 08" west 716.61 feet to a 3/4" I.D. Iron pipe set, passing a 3/4" I.D. Iron pipe set at 41.36 feet; thence north 15° 00' 29" east 479.00 feet to a concrete monument found on the south right of way line of the C & O Railroad; thence along the right of way line south 54° 29' 52" east 264.64 feet to a concrete monument found; thence along a curve to the left having a radius of 3839.8 feet the long chord of which bears south 56° 57' 51" east 312.00 feet to a 3/4" solid iron pin found; thence leaving the right of way south 23° 05' 55" west 132.50 feet to a 3/4" iron pin found; thence south 63° 13' 49" east 87.56 feet to a 3/4" solid iron pin found; thence south 6° 47' 09" east 62.95 feet to a 3/4" solid iron pin found; thence south 39° 10' 09" east 161.23 feet to the center of the road, passing a 3/4" solid iron pin at 131.23 feet, said point in the road being the point of beginning of the tract herein described containing 6.1030 acres.

The above 6.1030 acres surveyed is intended to describe part of a 21.94 acre tract presently or formerly belonging to John &

Continued .....

Barbara McGathey.

Hocking County Deed Reference: Volume 142, Page 747
This survey was based upon information obtained from Tax Maps existing descriptions, previous deed descriptions, previous surveys, consulting with surrounding land owners, existing monumentation and existing public road. The reference bearings for this survey is agree with the bearings of previous survey.
All pins set by this survey are a 30" long 3/4" inside diameter iron pipe with a 1" yellow plastic identification cap.

Prepared by: Evans, Mechwart, Hambleton & Tilton, Inc.

Registered Surveyor #6535

Approved - Mathematically
Hocking County Engineer's Office

Doc RG Date 6-24-82

#### DESCRIPTION OF 15.1031 ACRES

Situated in Section 12, Lot 6, Town 12, Range 16, Starr Township, Hocking County Ohio and being more particularly described as follows:

Commencing at a point in Hocking County Road 26 (Laurel Run Road) said point being in the southerly right of way line of the Cheseapeake and Ohio Railway Company south 52° 31' west 39.39 feet from Station 3036 + 55.7; thence with said County Road south 48° 52' 07" west 243.70 feet; thence south 48° 52' 07" **38.06** west 86-0 feet; thence south 33° 56' 41" west 27.0 feet to a railroad spike set at the point of beginning of the tract herein described; thence continuing along Laurel Run Road, County Road 26 south 33° 46' 41" west 73.01 feet to a P.K. Nail found; thence south 20° 28' 52" west 99.97 feet to a P.K. Nail found; thence south 10° 55' 55" west 199.93 feet to a P.K. Nail found; thence south 5° 16' 54" west 399.82 feet to a P.K. Nail found; thence leaving the road south 81° 49' 53" west 617.89 feet to a 3/4" solid iron pipe found, passing a 3/4" solid iron pipe found at 30 feet; thence north 13° 21' 50" west 397.12 feet to a 3/4" soild iron pin found; thence north 15° 00' 29"east 766.65 feet to a 3/4" I.D. Iron pipe set; thence south 66° 06' 08" east 716.61 feet to a railroad spike set in the centerline of County Road 26, passing a 3/4" solid iron pipe set at 675.25 feet, said railroad spike being the point of beginning of the tract herein described, containing 15.1031 acres.

The above 15.1031 acres description is intended to describe part of a 21.94 acre tract now or formerly belonging to John &

Continued .....

Barbara McGathey. Hocking County Deed Reference: Volume 142, Page 747, Hocking County Deed Records.

This survey was based upon information obtained from tax maps, existing descriptions, previous deed descriptions, previous surveys, consulting with surrounding land owners, existing monumentation and existing public road. The reference bearings for this survey are the previous survey. All iron pins set in this survey are 30" long 3/4" inside diameter iron pipes with a plastic 1" yellow identification cap.

Prepared by: Evans, Mechwart, Hambleton & Tilton, Inc.

Registered Surveyor #6535


Approved - Mathematically
Hocking County Engineer's Office
The Control Date 1998

522 26 18 8 Sharrandy Sua-5 JRUEY FOLDER 27-626

higher-diens the short shiper all the by their hiered?

They we share the shiper able of the hier are concederation of I willing and shire able in a seconderation of I william him the of the bounds of the beauty of the bounds of the said and a seconderation of I william him the seconderation of I william him to the seconderation of I would be such the second of th

Clast of last of Tractional Lattin 6 Dec Min 12 Range 16



and all the Edale Tille and Internet of the said granton wither in Lower one Equity, of, in and & the said fromen, dogsther with all the french gas and apple themes, because he has been found the french fresh themes.

Throw all More by these Presents: telford Ster DT I tipe For That Vic Villera Stiers and Elizabeth Store her Vige of the Court Benjamin Farden Freskrig and state of Chio in consideration of Fartier humes Forter toward to us paid by Benjamin Fronden the receipt whereof is here withoutedged, to have I much Bargain, Sei- und Convey to the said Benjamin Fraden his heirs and assigned foreign the following Read & state setuale in the Tarresup of Star County of Trockers and State of Chio and Burneled and Described as follows Berrie a Pair Tractione Fot 11" 6 Decline No 12 Vaniship No 12 Range Wit 16 Whio Company & Cinchae Hocking County Our Beginning at a Point in the south me of sain Let of 6 and 12.00 ch? East of the south drest comer wice it I tener East 15.38 che to the Fort Bank of the Hocking River there the West Bank of said Rever 8 49 Vt 701 cht theme East 2.89 cht to the So Bank of said River thence by the South and East Bank of Said River N 496 4.50 ch! thence N 88 & 30 ch! thence N 65 6 4.10 ch! thence N 25 Vt 5. cht to a Port on the West Bank of said River thence Il 60 Vt 17.76 ch! to the center of the County road thence by the center of said road & 82/2 Vr 8.83 thence & 17 1/2 It 7.11 cht thence & 11 1/2 It 4.64 cht to Beginning containing 22.00 www Clast of Part of Fractional Lot No 6 See No 12 Range 16

Janes Land St. Land St. 6.00

Equity, of, in and to the said promises; Together with all the privileges and applicances to the same belonging, and all the rento issues and profile thereof.

To Have and to Hoold the same to the only proper use of the said grantee his her and assigns forever. and assigns former.

And the said Helford Store and Elizabeth Stores for themselves and for their hims, execution and administration doth hereby Covenant with the said gran his heirs and assigns that they are the true and lawful owners of the said premiser, and have full power to convey the same; that the title so conveyed is Clear, The And Unincum bered; and further that they will Hawart and Defend the same against all claim or claims, of all persons, whomesoever. whomesoever. In Witness Thurs the said Wilford Stiers and Elizabeth Stiers his Wife hereby releases her right and expectancy of Dower in the promises have hereinto set their hands this 6 day of October in the year of an Line me that and eight hundred and ...

Signed and acknowledged to start the start that the the st Wilfard Stiers Elizabeth Stiers anna Pierce The State of Chir County of Arching 88

Be It Renermbered, That on the 6 day of Cetaber in the year of one Level one.

thousand eight hundred and Uniety Unie before me the subscriber James Danis Surveyor in and for said County, personally came Hilfard Stors and Elizabeth Sters the granters in the foregoing Deed, and acknowledged the signing thereof to be their voluntary ach, for the uses and perposes therein Ire Testimony Wherief, I have hereunts subscribed my name in the day and year last deforesaid James Davis S. H. lo. B.

Recented Oct 6"1899 at 10 Welich ame Recorded Oct 10" 1899

Pecerden

CECILLE GLENN SELL-OUTTO ROY J. GLENN JR., ( Vol 145/105

PtLot 6, Sec. 12, Start Township, T1211; P 16 W,'
Hocking County, Ohio

Survey by A.W. Scabnight P.E. Sunc 13, 1976

Scale 1=100'

HOCKING COUNTY ENGINEER'S OFFICE

30 Walnut 512-30W 420'

albeit W. Seabright

FILE 30 336,

ALBERT W.

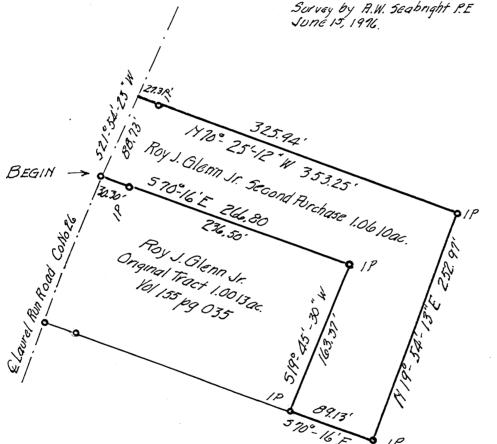
CECILLE GLENN SELL-OUTTO ROY J. GLENN JR., ( Vol 145/103 1.0610 ac +

PtLot 6, Sec. 12, Starr Township, T1211; R16W, Hocking County, Ohio

Survey by A.W. Seabright P.E. Sune 13, 1996.

Scale 1'=100'

Seurl Parcel



APPROVED

Donated, June 1982, by W. SEABRIGHT, P.E. JTY ENLINEER 1949 - 1

35 Walnut 512 - 36W 420'

File30 336,

ROY J. GLENN, Sr. from ESTATE OF CECILLE GLENN, 1.0610 Acres
Part Lot 6, Starr Twp., T12N, R16W
Hocking County, Ohio

Being a part of Lot 6, Section 12, Starr Township, T12N, R16W, and commencing at a railroad spike set at the intersection of the Laurel Run Road, County Number 26, and the center line of the track of the C. & O. Railroad; thence on the long chord courses of the center line of said County Road, South 61 degrees - 12 minutes - 49 seconds West 168.52 feet to a point; thence South 66 degrees - 25 minutes - 12 seconds West 185.58 feet to a spike, an iron pin set on the north line of the Grantor's land, recorded in Volume 145, Page 103, Hocking County Deed Record, bears South 53 degrees -45 minutes East 31.42 feet; thence continuing on said center line of the County Road, South 47 degrees - 11 minutes - 55 seconds West 162.20 feet to a point; thence South 28 degrees - 22 minutes - 05 seconds West 243.51 feet to a point; thence South 21 degrees - 54 minutes - 23 seconds West 271.46 feet to a spike, and being the place of beginning for the parcel of land herein conveyed, said place of beginning is also the northwest corner for the 1.0013 acre parcel of land purchased by the Grantee from said Grantor herein, as recorded in Volume 155, Page 35, in said Deed Record; thence on the north line of said 1.0013 acre parcel, South 70 degrees - 16 minutes East 266.80 feet to an iron pin and passing an iron pin at 30.30 feet; thence on the east line of said 1.0013 acre parcel South 19 degrees - 45 minutes - 30 seconds West 163.37 feet to an iron pin; thence leaving said 1.0013 acre parcel South 70 degrees -16 minutes East 89.13 feet to an iron pin, a 30-inch Walnut tree bears South 12 degrees - 30 minutes West 42.00 feet; thence North 19 degrees - 54 minutes -13 seconds East 252.97 feet to an iron pin; thence North 70 degrees - 25 minutes - 12 seconds West 353.25 feet to a point in the center line of said County Road, and passing an iron pin at 325.94 feet; thence on said center line of said road South 21 degrees - 54 minutes - 23 seconds West 88.73 feet to the place of beginning, containing 1.0610 Acres, more or less.

NOTE TO ATTORNEY - The Grantor, as of December, 1979, may not be the Estate of Cecille Glenn.

Approved - Mathematically
Hocking County Engineer's Office
By Date 12-14-79

### ALBERT W. SEABRIGHT, P.E. 104 MORTH STREET LOGAN, ONIO 43138

ROY GLENN, 2nd purchase from acre abutting first acre Vol. 155, Page 035 from Cecille Glenn (Vol. 45, Page 103) Pt. Lot 6, Sec. 12, Starr Twp., T12N, R16W Hocking County, Ohio

Being a part of Lot 6, Section 12, Starr Township, T12N, R16W, Hocking County and State of Ohio, more particularly described as being a parcel of land 1.0610 acres, more or less, adjoining the Grantee's 1.0013 acre tract described in Volume 155, Page 035, Hocking County Deed Record, on the northeast and southwest sides and beginning at the spike set in the center line of Laurel Run Road, County Road Number 26; thence on the northeast line of said tract, recorded in Vol. 155, Page 035, South 70 degrees - 16 minutes East 266.80 feet to an iron pin and passing an iron pin at 30.30 feet; thence on the southeast line of said tract, recorded in Vol. 155, Page 035, South 19 degrees - 45 minutes -30 seconds West 163.37 feet to an iron pin; thence leaving said tract South 70 degrees - 16 minutes East 89.13 feet to an iron pin, a 30-inch Walnut bears South 12 degrees - 30 minutes West 42.0 feet; thence North 19 degrees - 54 minutes - 13 seconds East 252.97 feet to an iron pin; thence North 70 degrees - 25 minutes - 12 seconds West 353.25 feet to the said center line of the road and passing an iron pin at 325.94 feet; thence on said center line of the road, South 21 degrees - 54 minutes - 23 seconds West 88.73 feet to the place of beginning, and containing the said 1.0610 acres, more or less.

This description was prepared by Albert W. Seabright from survey made June 15, 1976.

Donated, June 1982, by ALBERT W. SEABRIGHT, P.E., P. COUNTY ENGINEER 1949 - 100.

(# Dis Post Halo & Sot Post
(5) Affer movins Post Indo Line and
at 89°-1" Fill Halo 3 Massure 89-1" from 1999 along Flag Lins Dy Word Land Plan Bad 19 Set Play Poles in Line with 1PA-1PC 10 Measure 89'01" from 1PC along Lins and for Second Acro.
Noth & Seat side That (2) Set Flag in Line 198-1PA Har TWP. 50012 O Set Flag In Line 1PA-198

( Reset Flog at 178-to Line 178-191). OME asuro 89- 1" From 1100 in @ Oug Post Holo & Sot Post into Line & 89-1" From 190- Fill Hole Flas Line 89-1"

Know you will not have the middle of the poost 89-12 from but you will be able to set the center of the post closely on

29 an Ohio DEC 171975 Pole Mag Line.

Ward Mary

Situated in the Township of Starr, County of Hocking, State of Ohio and being a part of Section 12, Township 12, Range 16 more particularly described as follows:

TRACT #1: Commencing at a point in Hocking County Road 26 (Laurel Run Road) said point being in the southerly fight of way line of the Chesapeake And Ohio Railway South 52° 31' west 39.39 feet from Station  $3036 \pm 55.7$ ; thence with said County Road south  $48^\circ$  5207" west 243.70 feet to a point said point being the place of beginning for the track herein described, thence with Hocking County Road 26 the following courses, south 48 52 07 west 87,92 feet; south 33 42 53 west 100.01 feet; south 20 28 55" | west 100,00 feet; south 10 55 | 55" west 200.00 feet; south 50 16' 54" west 399,98 feet; thence leaving said County Road 26 south 81 49! 53" west 617.77 feet to an iron pin, passing an iron pin at 30.00 feet; thence north 13 21'/50" west 396.93 feet towan iron pin; thence north 15° 00% 29" east 1245.41 feet to a concrete fight of way marker in the southerly right of way of the Chesapeake and Ohio Ratilway, thence with said southerly right of way south 54 29' 52" east 264.50 feet to a concrete right of waymarker south 35° 30% west 20.00 feet from station 3029 # 60; thence on a curve to the left with a radius of 3839.83 feet south 56° 57° 51" east a cord distance of 311.86 feet to an iron pin found; thence leaving said right of way line south 230 05 55 4 west 132.25 feet to an iron pin found; thence south 63 13 49

east 87.54 feet to an iron pin found; thence south 6 47' 09"
east 62.84 feet to an iron pin found; thence south 39 10' 09"
east 161.07 feet to the place of beginning, passing an iron pin
at 131.07 feet and containing 21.194 acres more or less excepting

(Laurel Run Road) said point in Hocking County Road 26

(Laurel Run Road) said point being in the southerly right of way

line of the Chesapeake and Ohio Railway south 52 31' east 39.39

feet from station 3036 + 55.7; thence with said right of way line
on a curve to the left having a radius of 3854.83 feet south 68

11' 59" east a cord distance of 475.08 feet to a concrete right
of way marker; thence continuing with said right of way line south
71° 43' 48" east 698.87 feet to a point; thence leaving said right
of way line south 52° 31' 12" west 333.74 feet to an iron pin;
thence north 70° 07' 44" west 1147.15 feet to a point in County
Road 26, passing an iron pin at 1117.15 feet; thence with County
Road 26 north 48° 52' 07" east 317.24 feet to the place of
beginning and containing 7.196 acres more or less excepting the
right of way of County Road 26.

This description is written from a survey of the premises made in April, 1973.

Prepared by: Evans, Mechwart, Hambleton & Tilton, Inc.

Registered Surveyor #5216

CLECE SECTION OF THE COUNTY ENGINEERS OFFICE OF THE COUNTY OF THE COUNTY

MAY 7 19/5



### Know all Men by these Presents

Uhut

FLORA E. TAYLOR and RALPH TAYLOR, wife and husband,

of the county of Hocking and State of Ohio Grantor's in consideration of the sum of One Dollar and other good and valuable considerations to them paid by TEXAS RICHARD WILLISON and CAROLYN SUE WILLISON,

of the County of Hocking and State of Ohio Grantee's the receipt whereof is hereby acknowledged, do hereby grant, bargain, sell and convey to the said Grantee's

TEXAS RICHARD WILLISON and CAROLYN SUB WILLISON,

following Real Estate situated in the County of Hocking in the State of Ohio and in the Township and bounded and described as follows:

Beginning at Northeast corner of Section 12, Starr Township, Hocking County, Ohio; thence South 3° 45' West 2097 feet along the East line of Section 12; thence North 86° 15' West 1241 feet; thence South 3° 57' East 216.9 feet to the place of beginning of the tract herein described and conveyed. Thence North 64° 15' West 250 feet along the south line of a 1.16 acre tract; thence South 3° 45' West 88 feet; thence South 64° 15' East 250 feet; thence North 3° 57' West 88 feet to place of beginning, containing 1/2 acre, more or less.

This description made from survey made on December 4, 1968, by John Owens, Registered Surveyor No. 2322.

Deed Reference: Volume 117, Page 397, Record of Deeds, Hocking County, Ohio.



their hoirs and assians forever

Begin at NE Corner of Section 12 Stone Sup Noching County, Chio Ithence S 3° 45'W 2097! along the East lone of Section, 12. thence N. 86° 15' W. 1241. feet thence S. 3° 57' E. 216.9' to the place of la genning of the tract herein described and conveyed. Thence N. 64° 15' W. 250' along the Pouth line of a 1.16 2 tract. thence S. 3° 45' W. 88 feet. Thence S 64° 15' E. 250 feet. Thence N. 3° 57' W. 88 feet to place of lagrinning Containing ½ 2 ±

NE. Car. Sec. 12 7 25 A.S. W. 2271 N. 86. 15 W. 1241.

N. 88. 15 W. 88. 15 W. 88. 15 W. 88. 15 W. 88.

Sec. 12 Star 0.490 ACRES APPRUSID HOCKING COUNTY ENGINEERS OFFICE LOGAN, OHIO 13:38 OCT 3 1973 PLAT OF SURVEY PART OF EUGENE CHESHER PROPERT SEE. 12, TIZ, RIG, STARR THE, HOCKING CO., OHIO

William M. Watkins REGISTERED SURVEYOR MAZIE

### DESCRIPTION

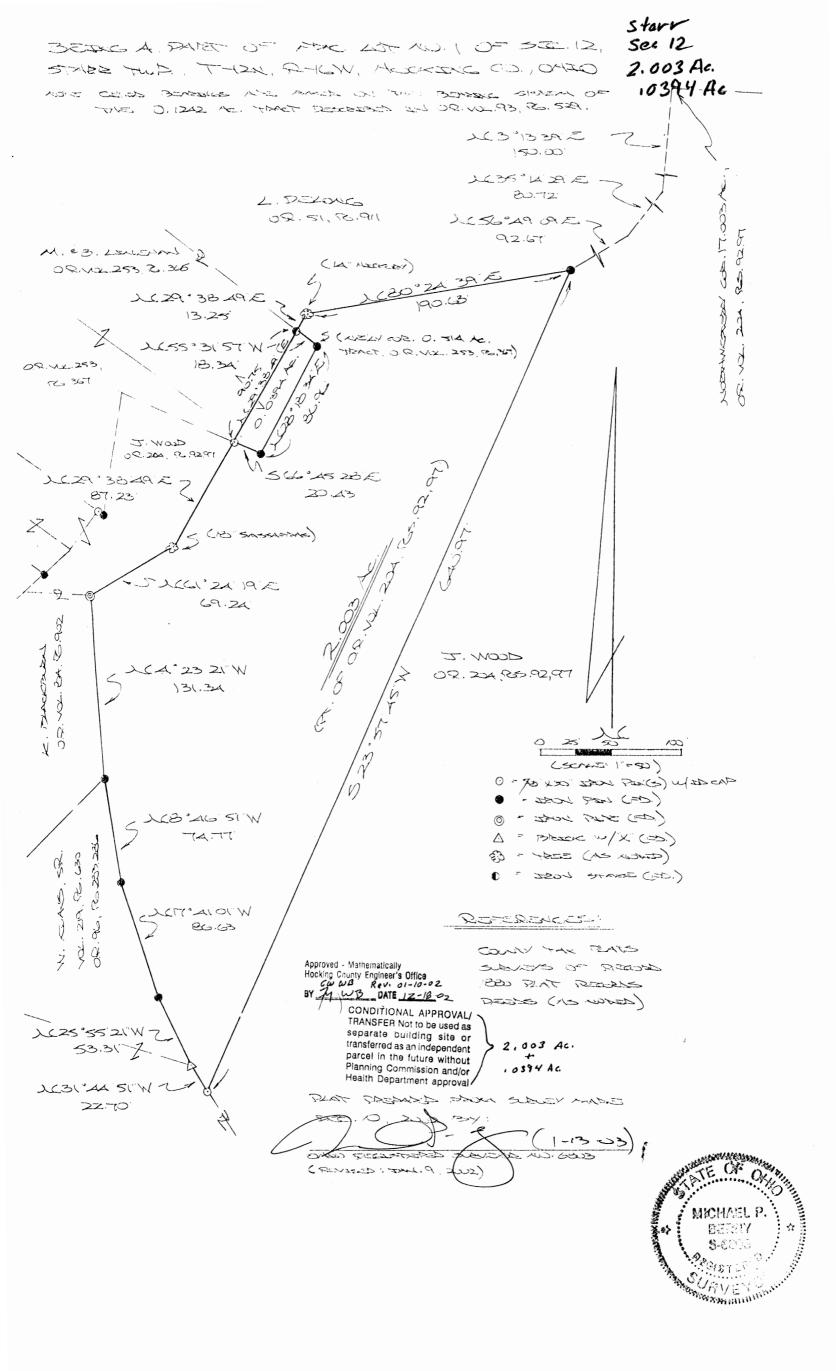
Situated in the Township of Starr, County of Hocking and State of Chio and being a part of Section 12, Township 12, Range 16 bounded and described as follows:

Commencing at the northeast corner of Section 12; thence with the east line of Section 12 South 3045; West 2938.00, feet to a point; thence North 86°15; West 1208.00 feet to a point; thence North 86°15; West 1208.00 feet to a point; thence North 86°15; West 248.35 feet to a point in the Township Road; thence with said Township Road North 22°45; East 341.24 feet to a point; thence continuing with said Road North 9°45; East 113.18 feet to an ignificant, said iron pin being the place of beginning for the tract here in described; whence with the center of said Township Road North 5°23; West 179.95, feet to an iron pin; bhence North 63°36; East 107.30 feet; thence South 26°25; East 143.95 feet to an iron pin; thence South 95°40; West 173.58 feet to the place of beginning and containing 0.490 acres more or less excepting the right of way of the Township Road.

Description by:

\*\* " " nografered surveyor #5216, J

Aranguer) Hocking county Engineers office



### **DESCRIPTION OF 0.0394 AC. TRACT**

Being a part of the 0.514 Ac. tract described in O. R. Vol. 253, Pg. 367, Hocking Co. Official Records, situated in Frac. Lot No. 1 of Sec. 12, Starr Twp., T-12N, R-16W, Hocking Co., Ohio, and being more particularly described as follows:

Beginning at an iron pin found on the northeasterly corner of said 0.514 Ac. tract; Thence, with the easterly line of said tract, S 28 degrees 18' 34" W a distance of 86.96 ft. to an iron pin found;

Thence, with part of the southerly boundary of said tract, N 66 degrees 45' 28" W a distance of 20.43 ft. to an iron pin set;

Thence, with part of the west boundary of the 17.003 Ac. tract described in O. R. Vol. 204, Pgs. 92, 97, N 29 degrees 38' 49" E a distance of 90.75 ft. to an iron stake found;

Thence, with part of the north boundary of said 0.514 Ac. tract, S 55 degrees 31' 57" E a distance of 18.34 ft. to the place of beginning, containing 0.0394 acres, more or less, and being subject to all valid easements.

Cited bearings are based on bearing systems of the 0.1242 Ac. tract described in O. R. Vol. 93, Pg. 529.

All iron pins described as being set are 5/8" X 30" with an attached identification cap. The above description is the result of an actual survey made by Michael P. Berry, Ohio Registered Surveyor No. 6803, on Dec. 10, 2002.

Approved - Mathematically Hocking County Engineer's Office

BY WA CW DATE O1-13-62

CONDITIONAL APPROVAL/ TRANSFER Not to be used as separate building site or transferred as an independent parcel in the future without Planning Commission and/or Health Department approval Michael P. Berry

#6803

### **DESCRIPTION OF 2.003 AC. TRACT**

Being a part of the 17.003 Ac. tract described in Vol. 204, Pgs. 92,97, situated in Frac. Lot No. 1 of Sec. 12, Starr Twp., T-12N, R-16W, Hocking Co., Ohio, and being more particularly described as follows:

Beginning at an iron pin found on the northwesterly boundary of said 17.003 Ac. tract from which the NW corner of said tract bears N 56 degrees 49' 09" E a distance of 92.67 ft., N 35 degrees 14' 29" E a distance of 80.72 ft., and N 3 degrees 13' 39" E a distance of 150.00 ft.;

Thence, with a new line, S 23 degrees 57' 45" W a distance of 640.97 ft. to an iron pin set; Thence with part of the westerly boundary of said 17.003 Ac. parent tract the following seven (7) courses:

- 1) N 31 degrees 44' 51" W a distance of 22.70 ft. to a brick with an "X" in the top;
- 2) N 25 degrees 55' 21" W a distance of 53.31 ft. to an iron pin found;
- 3) N 17 degrees 41' 01" W a distance of 86.63 ft. to an iron pin found;
- 4) N 8 degrees 46' 51" W a distance of 74.77 ft. to an iron pin found;
- 5) N 4 degrees 23' 21" W a distance of 131.34 ft. to an iron pipe found;
- 6) N 61 degrees 24' 19" E a distance of 69.24 ft to a dead 18" Sassafras tree;
- 7) N 29 degrees 38' 49" E a distance of 87.23 ft. to an iron pin set;

Thence with part of the easterly boundary of the 0.514 Ac. tract described in O. R. Vol. 253, Pg. 367, the following three (3) courses:

- 1) S 66 degrees 45' 28" E a distance of 20.43 ft. to an iron pin found;
- 2) N 28 degrees 18' 34" E a distance of 86.96 ft. to an iron pin found;
- 3) N 55 degrees 31' 57" W a distance of 18.34 ft. to an iron stake found;

Thence with part of the westerly boundary of the 17.003 Ac. tract of which this survey is a part the following two (2) courses;

- 1) N 29 degrees 38' 49" E a distance of 13.25 ft. to a 14" Hickory tree;
- 2) N 80 degrees 24' 39" E a distance of 190.63 ft. to the place of beginning, containing 2.003 acres, more or less, and being subject to all valid easements.

Cited bearings are based on the bearing system of the 0.1242 Ac. tract described in O. R. Vol. 93, Pg. 529.

All iron pins described as being set are 5/8" X 30" with an attached identification cap. The above description is the result of an actual survey made by Michael P. Berry, Ohio Registered Surveyor No. 6803. On Dec. 10, 2002.

Approved - Mathematically Hocking County Engineer's Office

BY 27 WB DATE 12-18-02

CONDITIONAL APPROVAL/ TRANSFER Not to be used as separate building site or transferred as an independent parcel in the future without Planning Commission and/or Health Department approval

Michael P. Berry

#6803

U.E. CORNER SECTIONIZ RANK J. WOLFE 121-48 STONE STONE (FOUND) 1060.50 O. 330 AC. ,77°48'12"W 127.08' VESTA CHESHER 148-118 PLAT OF SURVEY 0.330 ACRES FR. LOT 1, SECTION 12, TOWH 12, RANGE 16 SUBDIVISION REGULATIONS WAINED STARR THE HOCKING CO. OHIO PENDING HEALTH DEPT. APPROVAL SCALE: 1"-50' SURVEYED-SEPT. 23,1978 DATE 11-17-78 SURVEYOR Nº 5216 OCKING COUNTY ENGINEER'S OFFICE TRACT 1

### PERCRIPTION - 0.330 ACRES

Situated in the Township of Starr, County of Hocking, State of Chio and being a part of Fractional Lot No. 1, Section 12, Town 12, Range 16, more particularly described as follows:

commencing at the northeast corner of Section 12; thence south 3°45'00" west along the section line 1640 feet to a point; thence north 86°15'00" west 1060.50 feet to an iron pin, said iron pin being the place of beginning for the tract of land herein described, passing an iron pin at 945.00 feet; thence south 3°45' 00" west 98.97 feet to an iron pin; thence south 77°48'12" west 127.08 feet to an iron pin in the center line of Starr Township Road 534; thence north 2°55'12" east along the center line of said Township Road 133.90 feet to an iron pin found at the end of said road thence south 86°15'00" east 124.13 feet to the place of beginning and containing 0.330 acres, more or less.

Subject to all rights of way and easements of record.

SUBDIVISION REGULATIONS WAIVED Prepared by: William M. Watkins

Registered Surveyor #5216

DATE COUNTY ENGINEER'S OFFICE

BETTLE A PART OF PECC. LOT MO. 8 OF SEC. 12, STATE TUP., T-12N, R-16W, HOCK ING CO., 0450 MORE: CEYED DEADERUS ADE BANED ON THE BANKEY OF THE M. ADET AC. YEACH DESCRIBED IN O.R. VOL. 185, PG. 393. ILM COR. OF 14. AZGT AC. TRACT. O.R. VOL. 85, PG. 393 L. SWART E K. COOK (PDev. JET) 08.103, 86.675 583.00.06.2 175.10 1.8369 Ackes (Pr. of OR. VOL. 85, Ro. 393) 5 323.18 ANW (%) 20:02.02. 5 (3040C) 2(8) 23:35"W 119.92, (SEALE: 1=50:) 30 750 MR WILL OEX 8/2" The SET W/1/4' PLASTIC DD EUBLIC EUN LIAMITE AND REFIELENCES COUNTY TAX PLATS Approved - Mathematically Hocking County Engineer's Office SURVICES OF RECORD DATE 03-22-02 1880 PLAT RECORDS Diss (15 worst) PLAT DOSAND POOR SOLVE MARCH 19.

### DESCRIPTION OF 1.8369 ACRE TRACT

Being a part of the 14.4267 Ac. tract described in Vol. 85, Pg. 393, Hocking Co. Official Records, situated in Frac. Lot No. 8 of Sec. 12, Starr Twp., T-12N, R-16W, Hocking Co., Ohio, and being more particularly described as follows:

Beginning at the intersection of the north line of Frac. Lot No. 8 with the centerline of Co. Rd. 26, said point being the NW corner of the present 14.4267 Ac. parent tract;

Thence, with the north line of Frac. Lot No. 8, S 83 degrees 00' 06" E, passing an iron pin set at 29.00 ft. and an iron pin previously set at 76.86 ft., going a total distance of 475.10 ft. to an iron pin set;

Thence with new lines the following five (5) courses:

- 1) S 6 degrees 59' 34" W a distance of 164.21 ft. to an iron pin set;
- 2) N 80 degrees 43' 35" W a distance of 347.98 ft. to an iron pin set;
- 3) S 23 degrees 18' 41" W a distance of 22.61 ft. to an iron pin set;
- 4) S 75 degrees 10' 29" W a distance of 39.15 ft. to an iron pin set;
- 5) N 70 degrees 50' 54" W, passing an iron pin set at 102.45 ft., going a total distance of 119.92 ft. to a point in the center of Co. Rd. 26;

Thence with the centerline of said county road, N 18 degrees 23' 19" E a distance of 164.65 ft. to the place of beginning, containing 1.8369 acres, more or less, and being subject to the right-of-way of Co. Rd. 26 and all valid easements.

Cited bearings are based on the bearings system of the 14.4267 Ac. tract described in O.R. Vol. 85, Pg. 393.

All iron pins described as being set or previously set are 5/8" X 30" with a 1 1/4" plastic I.D. cap stamped "M.P.B. S-6803".

The above description is the result of an actual survey made by Michael P. Berry, Ohio Registered Surveyor No. 6803, on March 19, 2007.

Approved - Mathematically Hocking County Engineer's Office

BY WB DATE 03-22-07

Michael P. Berry

#6803

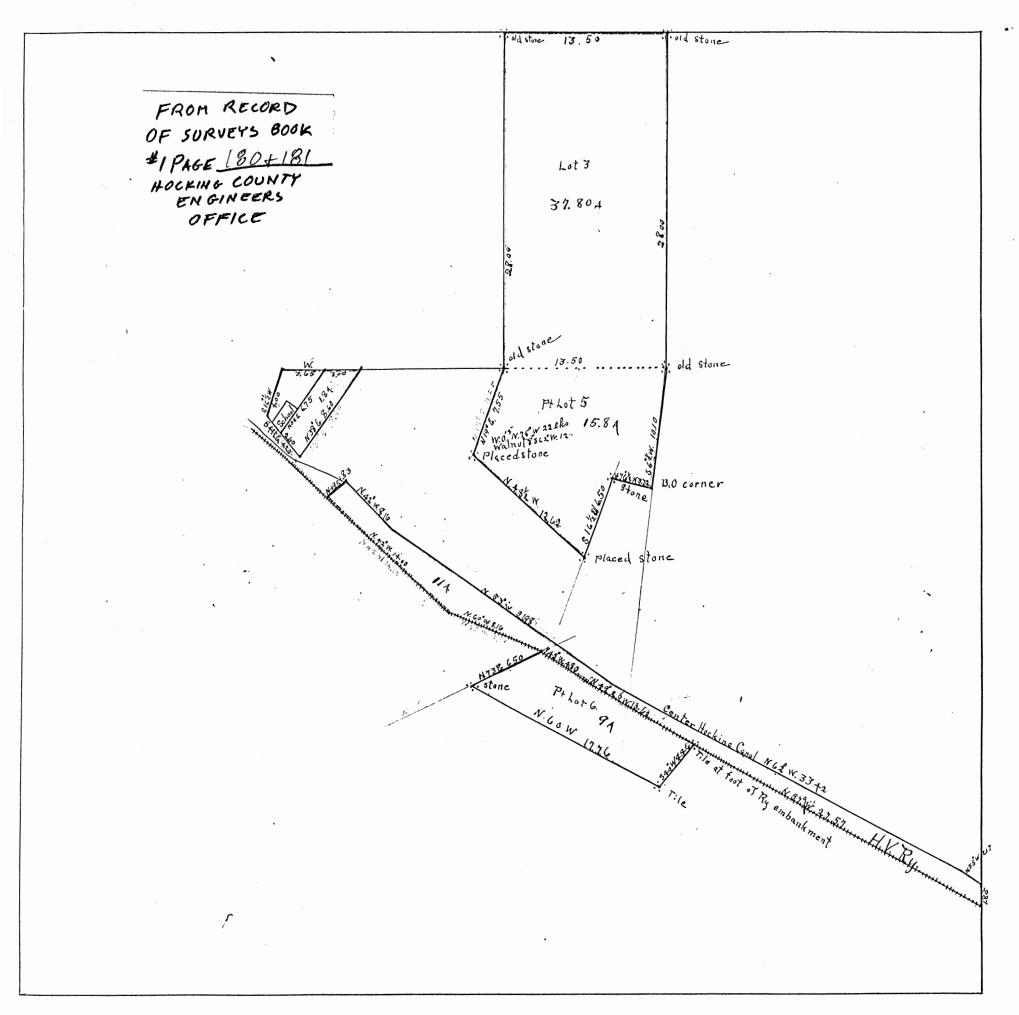
Sec 12. Tp. 12 R. 16

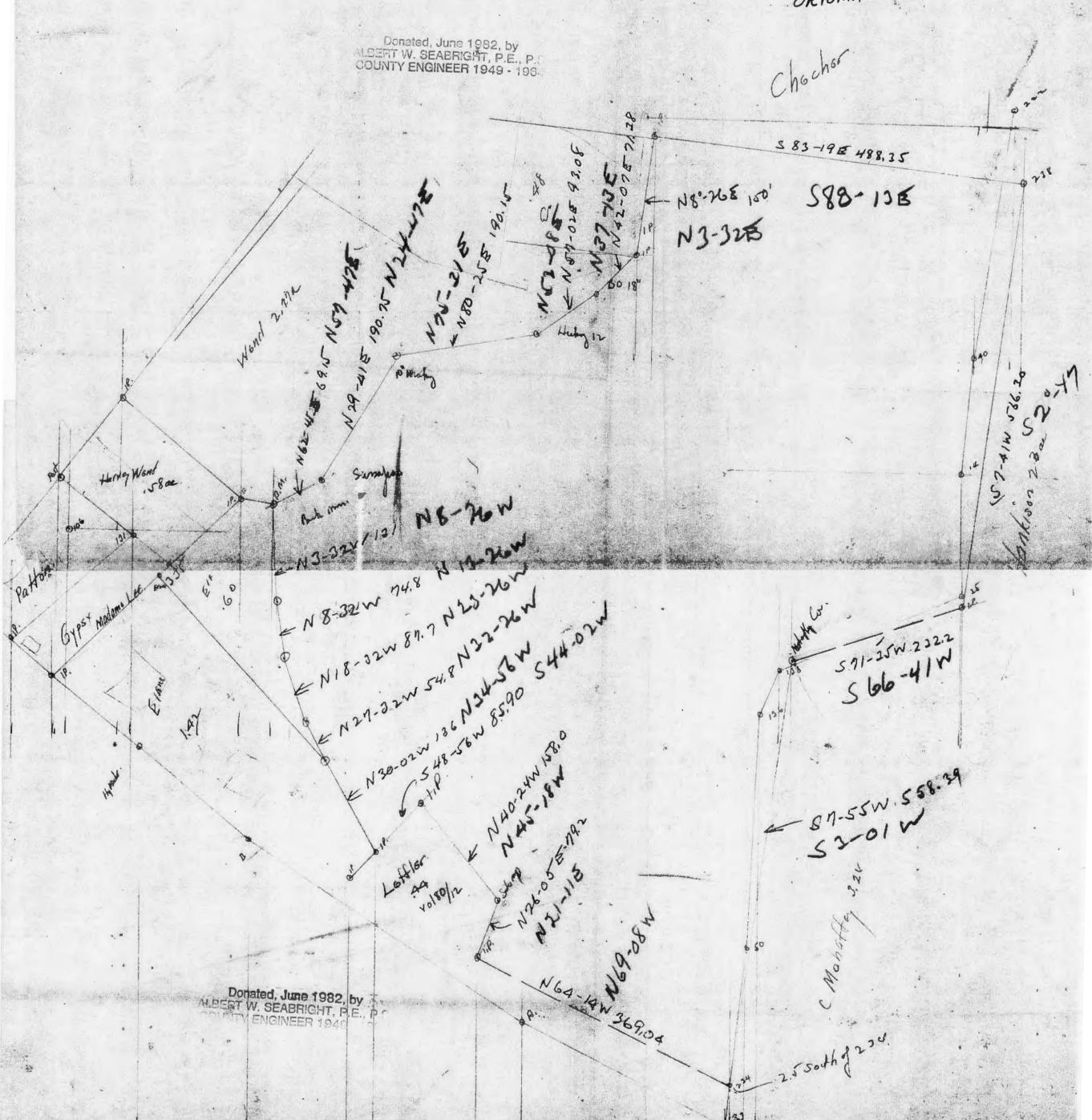
At request of Elizabeth Stiers made surveys of three tracts to ascertain accrage of each. Courses and bearings, stones and witness trees marked on plat.

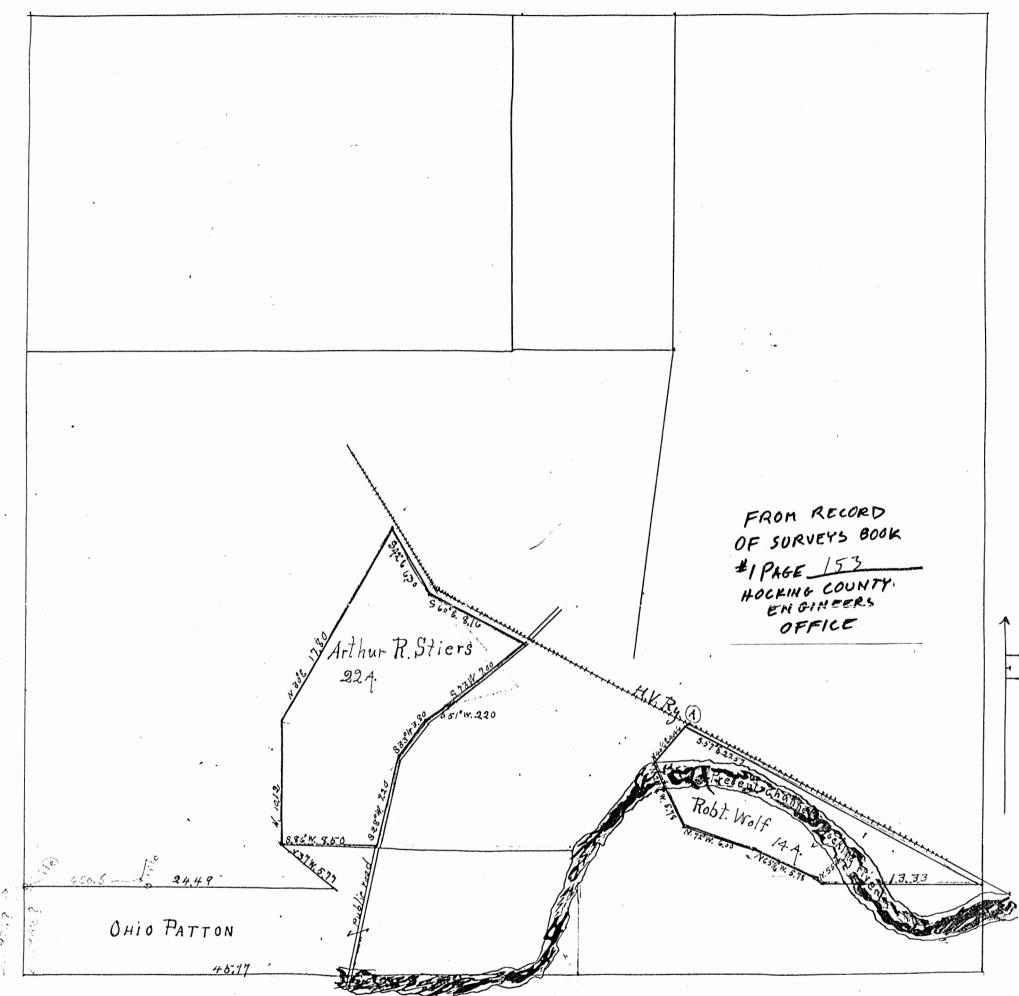
Chain carriers arthur Stiers

Surveyed March 21st 1909

Launo Bebout Surya Hoching 6.

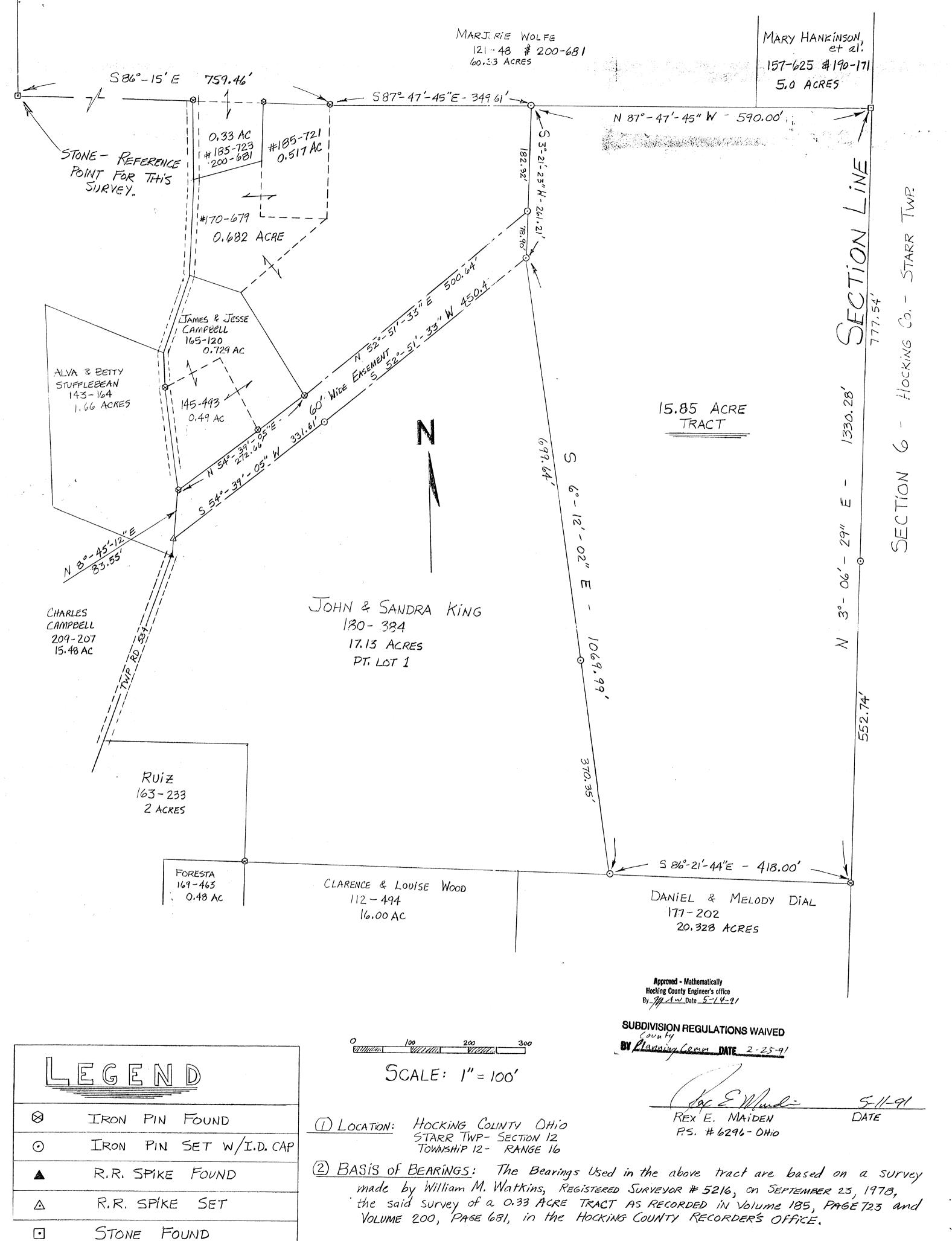






Surveyed Oct 22.9 1906. Arthur R Stiers tract surveyed Dec 26th 1506. Placed stone at point marked A. Scale 8cho to 12.

Janus Bebout S. H. Co.



.

### Property Description

Situated in Starr Township, Hocking County, Ohio; being part of the northeast quarter of Section 12, Township 12, Range 16, and being more particularly described as follows:

Commencing for reference at a stone found at the southwest corner of a 60.33 acre tract as deeded to MARJORIE WOLFE and recorded in deed reference Volume 121, Page 48, and Volume 200, Page 681, Hocking County Recorders Office; then South 86 degrees 15' East -- 759.46 feet to an iron pin found; thence South 87 degrees 47' 45" East -- 349.61 feet to an iron pin set, the true point of beginning for this survey. Thence from this point of beginning South 3 degrees 21' 23" West -- 261.21 feet to an iron pin set, passing an iron pin set at 182.32 feet along the same bearing, thence South 6 degrees 12' 02" East --1069.99 feet to an iron pin set, passing an iron pin set at 699.64 feet along the same bearing, thence South 86 degrees 21' 44" East -- 418.00 feet to an iron pin found; thence North 3 degrees 06' 29" East -- 1330.28 feet to a stone found, passing an iron pin set at 552.74 feet along the same bearing line, the said line being the east line of Section 12, Starr Township, Hocking County; thence North 87 degrees 47' 45" West -- 590.00 feet to the iron pin at the point of beginning, containing 15.85 acres, more or less, and accessible from Starr Township Road 534 via the following easement;

Commencing for reference at a stone found at the southwest corner of a 60.33 acre tract as deeded to MARJORIE WOLFE and recorded in deed reference Volume 121, Page 48 and Volume 200, Page 681, Hocking County Recorder's Office; thence South 86 degrees 15' East -- 759.46 feet to an iron pin found; thence South 87 degrees 47' 45" East -- 349.61 feet to an iron pin set; thence South 3 degrees 21' 23" West -- 182.32 feet to an iron pin set, the true point of beginning of this easement. Thence South 3 degrees 21' 23" West -- 78.90 feet to an iron pin set; thence South 52 degrees 51' 33" West -- 450.47 feet to an iron pin set; thence South 54 degrees 39' 05" West -- 331.61 feet to a Railroad Spike set in the center of Township Road 534; thence along centerline of the Road North 8 degrees 45' 12" East -- 83.55 feet to an iron pin found; thence North 54 degrees 39' 05" East -- 272.66 feet to an iron pin found; thence North 52 degrees 51' 33" East -- 500.64 feet to the point of beginning, yielding a 60' wide easement from Township Road 534 to the 15.85 acre tract previously described, said easement for purposes of ingress and egress.

This survey was based upon information obtained from tax maps, deed descriptions, previous surveys, existing monumentation, and an existing township road. The reference bearing for this survey is a September 23, 1978 survey by William M. Watkins, registered surveyor No. 5216. All iron pins set for this survey are capped by a 1 1/4" plastic identification cap. The above described property was surveyed by REX E. MAIDEN, Ohio Registered Surveyor No. 6296.

Approved - Mathematically
Hocking County Engineer's office
By MA Date 5-14-9/

SUBDIVISION REGULATIONS WAIVED

BY Planning Camer DATE 2-25-91

# Seymour & Associates 830 West Hunter Street Logan, Ohio 43138 740-385-4349 FAX: 740-385-5954 SURVEYING MARPING email: \$eysurv@hocking.net

### PLAT OF SURVEY

SITUATED IN THE STATE OF OHIO, COUNTY OF HOCKING, TOWNSHIP OF STARR, T-12-N, R-16-W, IN FRACTIONAL LOT 6, SECTION 12



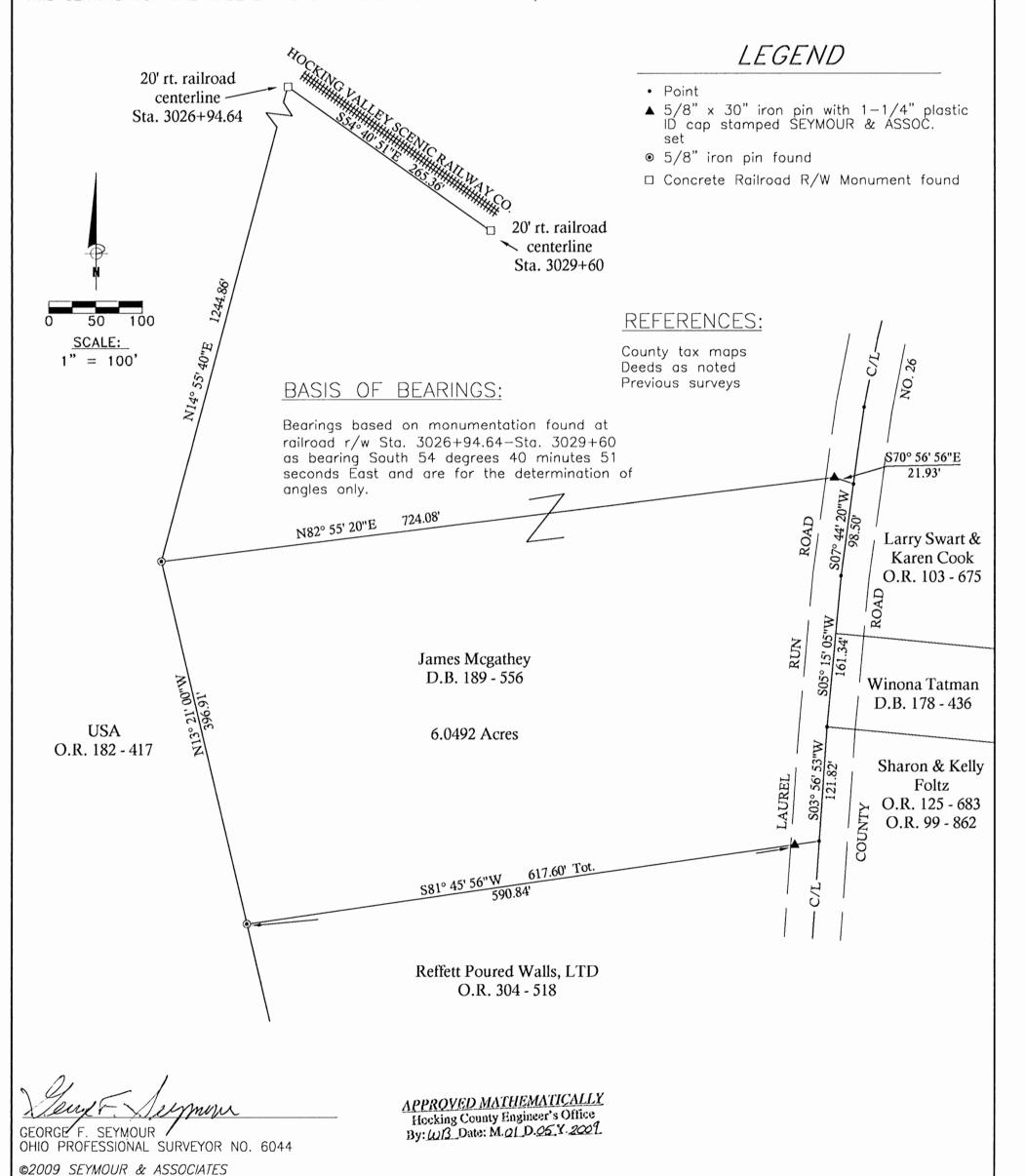
| DATE;     |  |
|-----------|--|
| 01-02-09  |  |
| DRAWN BY: |  |
| GFS       |  |
| JOB #:    |  |

S12082

FOR: James McGathey

I HEREBY CERTIFY THAT THIS PLAT WAS PREPARED FROM AN ACTUAL FIELD SURVEY OF THE PREMISES IN AUGUST OF 2008 AND FROM EXISTING PUBLIC RECORDS AND THAT SAID PLAT CORRECTLY SHOWS THE LIMITS OF THE PARCEL TO BE CONVEYED.

THIS CERTIFICATION WAS MADE BY ME ON THIS 2nd DAY OF JANUARY, 2009.



### EXHIBIT "A" 6.0492 ACRE TRACT

Being a part of the tract of land that is now or formerly in the name of James McGathey, as recorded in Deed Book 189 at page 556, Hocking County Recorder's Office, said tract being part of Fractional Lot 6 in Section 12, T12N, R16W, Starr Township, Hocking County, State of Ohio, and being more particularly described as follows:

Beginning, for reference, at concrete railroad monument found on the right-of-way 20.00 foot right of Railway Centerline Station 3029+60;

Thence along the right-of-way of said railroad, North 54 degrees 40 minutes 51 seconds West a distance of 265.36 feet to a concrete railroad monument found on the Southerly right-of-way of the railroad said monument being 20.00 foot right of Railway Centerline Station 3026+94.64;

Thence along the Grantor's West line, South 14 degrees 55 minutes 40 seconds West a distance of 1244.86 feet to a 5/8" iron pin found for the principal point of beginning of the tract herein described;

Thence with a new line through the Grantor's land, North 82 degrees 55 minutes 20 seconds East a distance of 724.08 feet to a 5/8" X 30" iron pin with a plastic identification cap set;

Thence South 70 degrees 56 minutes 56 seconds East a distance of 21.93 feet to a point in the center of Laurel Run Road (County Road # 26);

Thence along the center of said road the following three courses:

- 1. South 07 degrees 44 minutes 20 seconds West a distance of 98.50 feet to a point,
- 2. South 05 degrees 15 minutes 05 seconds West a distance of 161.34 feet to a point, and
- 3. South 03 degrees 56 minutes 53 seconds West a distance of 121.82 feet to a point;

Thence leaving the center of said road and along the south line of the grantor, South 81 degrees 45 minutes 56 seconds West, passing through a 5/8" iron pin set at 26.76 feet, going a total distance of 617.60 feet to a 5/8" iron pin found;

Thence along the Grantor's West line, North 13 degrees 21 minutes 00 West a distance of 396.91 feet to the principal point of beginning containing 6.0492 acres, more or less, and subject to all easements of record and the right of way of County Road #26.

All iron pin set are 5/8" X 30" with 1-1/4" plastic identification caps set are stamped "Seymour & Associates".

The bearings used in this tract were based on monumentation found on the right-of-way of Railway Centerline Station 3026.94.64 and 3029+60 as bearing, South 54 degrees 40 minutes 51 seconds East and are for the determination of angles only.

This description was prepared from a survey by George F. Seymour, Ohio Professional Surveyor No. 6044, in August of 2008.

Date

George F. Seymour, P.S. 6044

SEORGE F.

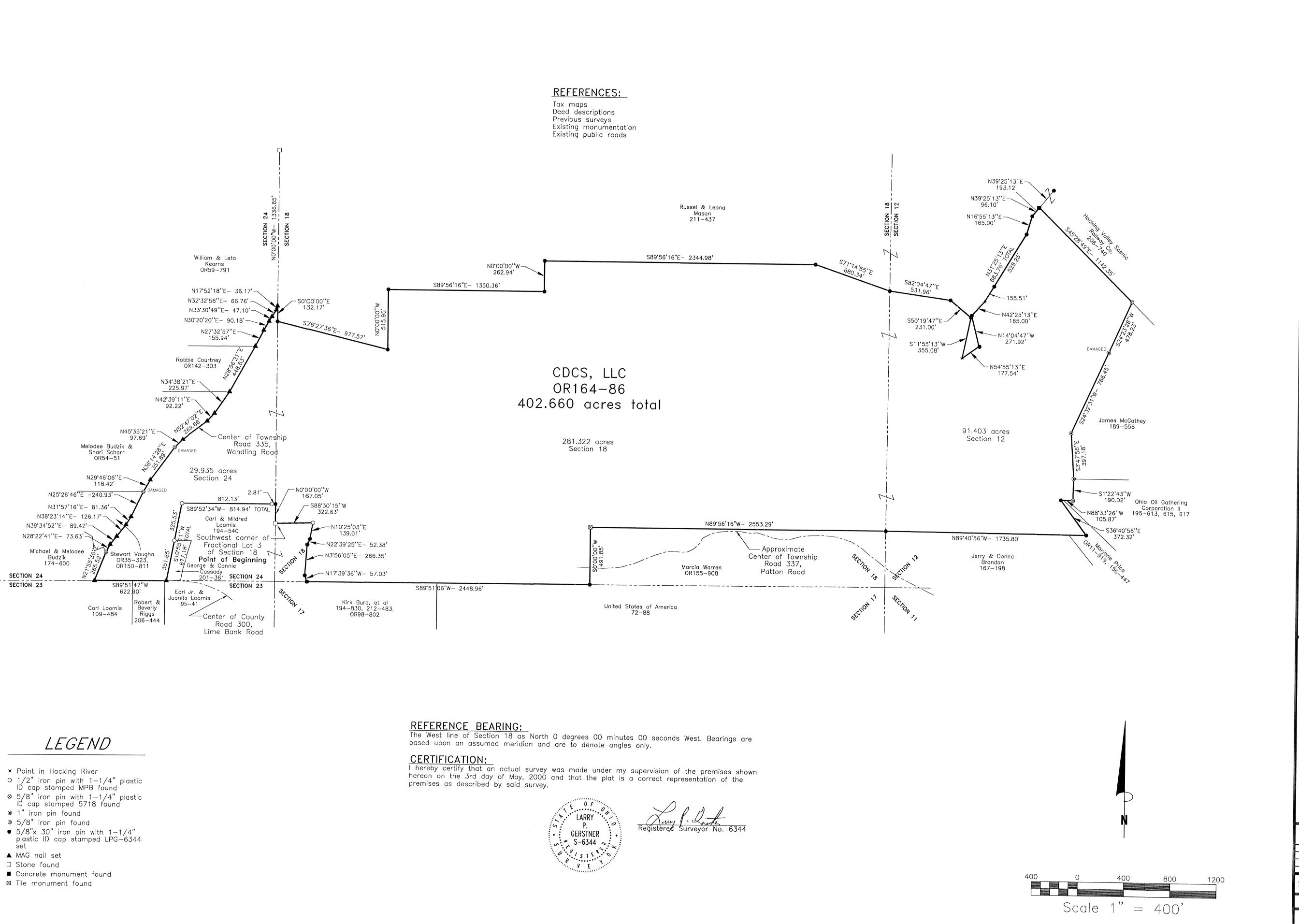
SSIONAL SUR!

Hocking County Engineer's Office By: \(\omega B\) Date: MO1 D.05 Y. 2009.

<u>APPROVED MATHEMATICALLY</u>

Seymour & Associates 830 W. Hunter St.

Logan, Ohio 43138



LARRY P. GERSTINER ENGINEERING & SURVEYING

7 of Section 12, being part 4 of Section 18, and being 1nd 10 of Section 24, all of Range 16.

Situated in Starr Township, Hocking part of Fractional Lots 6 and 7 of of Fractional Lots 2, 3, and 4 of 9 part of Fractional Lots 8, 9, and 10

LARRY P.
GERSTNER
S-6344

Larry P. Gerstner Ohio P.E. #39713 Ohio P.S. #6344

REVISIONS

Scale: 1" = 400'| JOB NO: | DRAWN BY: | DATE: | 5-09-00

SHEET

1
1

### SURVEY DESCRIPTION OF A 402.660 ACRE TRACT FOR DAN DOZER

Situated in Starr Township, Hocking County, Ohio; being part of Fractional Lots 6 and 7 of Section 12, being part of Fractional Lots 2, 3, and 4 of Section 18, and being part of Fractional Lots 8, 9, and 10 of Section 24, all of Township 12, Range 16; and being more particularly described as follows:

**Beginning** at stone found at the Southwest corner of Fractional Lot 3 of Section 18; thence with the West line of Section 18 North 0 degrees 00 minutes 00 seconds West a distance of 167.05 feet to a 5/8" iron pin set;

thence leaving the West line of Section 18 and going into Section 24 South 89 degrees 52 minutes 34 seconds West a distance of 814.94 feet to a ½" iron pin with 1-1/4" plastic ID cap stamped MPB found and passing a ½" iron pin with 1-1/4" plastic ID cap stamped MPB found at a distance of 2.81 feet;

thence South 10 degrees 55 minutes 11 seconds West a distance of 677.18 feet to a MAG nail set on the South line of Section 24 in the surface of County Road 300, Lime Bank Road, and passing a ½" iron pin with 1-1/4" plastic ID cap stamped MPB found at a distance of 325.53 feet;

thence with the South line of Section 24 and the surface of said County Road 300 South 89 degrees 51 minutes 47 seconds West a distance of 622.90 feet to a MAG nail set at the intersection of Township Road 335, Wandling Road;

thence leaving the South line of Section 24 and the surface of said County Road 300 and with the center of said Township Road 335 the following eighteen bearings and distances:

- 1) North 21 degrees 55 minutes 36 seconds East a distance of 265.52 feet to a 5/8" iron pin found;
- 2) North 28 degrees 22 minutes 41 seconds East a distance of 73.63 feet to a MAG nail set;
- 3) North 39 degrees 34 minutes 52 seconds East a distance of 89.42 feet to a MAG nail set;
- 4) North 38 degrees 23 minutes 14 seconds East a distance of 126.17 feet to a MAG nail set;
- 5) North 31 degrees 57 minutes 16 seconds East a distance of 81.36 feet to a MAG nail set;
- 6) North 25 degrees 26 minutes 46 seconds East a distance of 240.93 feet to a damaged 5/8" iron pin found;
  - 7) North 29 degrees 46 minutes 06 seconds East a distance of 118.42 feet to a MAG nail set;
- 8) North 36 degrees 14 minutes 28 seconds East a distance of 351.89 feet to a damaged 5/8" iron pin found;
  - 9) North 45 degrees 35 minutes 21 seconds East a distance of 97.69 feet to a MAG nail set;
  - 10) North 52 degrees 47 minutes 02 seconds East a distance of 269.66 feet to a MAG nail set;
  - 11) North 42 degrees 39 minutes 11 seconds East a distance of 92.22 feet to a MAG nail set;
  - 12) North 34 degrees 38 minutes 21 seconds East a distance of 225.97 feet to a MAG nail set;
  - 13) North 28 degrees 56 minutes 21 seconds East a distance of 448.63 feet to a MAG nail set;
  - 14) North 27 degrees 32 minutes 57 seconds East a distance of 155.94 feet to a MAG nail set;
  - 15) North 30 degrees 20 minutes 20 seconds East a distance of 90.18 feet to a MAG nail set;
  - 16) North 33 degrees 30 minutes 49 seconds East a distance of 47.10 feet to a MAG nail set; 17) North 32 degrees 32 minutes 56 seconds East a distance of 66.76 feet to a MAG nail set;
- 18) North 17 degrees 52 minutes 18 seconds East a distance of 36.17 feet to a MAG nail set on the East line of Section 24, from which a stone found bears North 0 degrees 00 minutes 00 seconds West at a distance of 1336.85 feet;

thence leaving the center of said Township Road 335 and with the East line of Section 24 South 0 degrees 00 minutes 00 seconds East a distance of 132.17 feet to a 5/8" iron pin set;

thence leaving the East line of Section 24 and going back into Section 18 South 76 degrees 27 minutes 36 seconds East a distance of 977.57 feet to a 5/8" iron pin set;

thence North 0 degrees 00 minutes 00 seconds West a distance of 515.95 feet to a 5/8" iron pin set; thence South 89 degrees 56 minutes 16 seconds East a distance of 1350.36 feet to a 5/8" iron pin set; thence North 0 degrees 00 minutes 00 seconds West a distance of 262.94 feet to a 5/8" iron pin set; thence South 89 degrees 56 minutes 16 seconds East a distance of 2344.98 feet to a 5/8" iron pin set; thence South 71 degrees 14 minutes 55 seconds East a distance of 680.34 feet to a 5/8" iron pin set on the East line of Section 18;

thence going into Section 12 South 82 degrees 04 minutes 47 seconds East a distance of 531.96 feet to a 5/8" iron pin set;

thence South 50 degrees 19 minutes 47 seconds East a distance of 231.00 feet to a 5/8" iron pin set; thence South 11 degrees 5 minutes 13 seconds West a distance of 355.08 feet to a point in the Hocking River;

thence North 54 degrees 55 minutes 13 seconds East a distance of 177.54 feet to a 5/8" iron pin set; thence North 14 degrees 04 minutes 47 seconds West a distance of 271.92 feet to a 5/8" iron pin set; thence North 42 degrees 25 minutes 13 seconds East a distance of 165.00 feet to a point in the Hocking River;

thence North 31 degrees 25 minutes 13 seconds East a distance of 683.76 feet to a 5/8" iron pin set and passing a 5/8" iron pin set at a distance of 155.51 feet;

thence North 16 degrees 55 minutes 13 seconds East a distance of 165.00 feet to a 5/8" iron pin set; thence North 39 degrees 25 minutes 13 seconds East a distance of 96.10 feet to a concrete monument found on the Southwest right of way of the Hocking Valley Scenic Railroad, from which a 5/8" iron pin set bears North 39 degrees 25 minutes 13 seconds East at a distance of 193.12 feet;

thence with the Southwest right of way of the Hocking Valley Scenic Railroad South 45 degrees 28 minutes 49 seconds East a distance of 1142.35 feet to a 5/8" iron pin found;

thence leaving the Southwest right of way of the Hocking Valley Scenic Railroad South 24 degrees 23 minutes 28 seconds West a distance of 478.23 feet to a damaged 1" iron pin found;

thence South 24 degrees 32 minutes 31 seconds West a distance of 766.45 feet to a 1" iron pin found; thence South 3 degrees 47 minutes 56 seconds East a distance of 397.18 feet to a 1" iron pin found; thence South 1 degree 22 minutes 43 seconds West a distance of 190.02 feet to a 5/8" iron pin with 1-1/4" plastic ID cap stamped 5718 found;

thence North 88 degrees 33 minutes 26 seconds West a distance of 105.87 feet to a 5/8" iron pin set; thence South 36 degrees 40 minutes 56 seconds East a distance of 372.32 feet to a 5/8" iron pin set; thence North 89 degrees 40 minutes 56 seconds West a distance of 1735.80 feet to a 5/8" iron pin set on the West line of Section 12;

thence going back into Section 18 North 89 degrees 56 minutes 16 seconds West a distance of 2553.29 feet to a tile monument found;

thence South 0 degrees 00 minutes 00 seconds West, passing Township Road 337, Patton Road, a distance of 491.85 feet to a 5/8" iron pin set on the South line of Section 18;

thence with the South line of Section 18 South 89 degrees 51 minutes 06 seconds West a distance of 2448.96 feet to a 5/8" iron pin set;

thence leaving the South line of Section 18 North 17 degrees 39 minutes 36 seconds West a distance of 57.03 feet to a 5/8" iron pin set;

thence North 3 degrees 56 minutes 05 seconds East a distance of 266.35 feet to a 5/8" iron pin set; thence North 22 degrees 39 minutes 25 seconds east a distance of 52.38 feet to a 5/8" iron pin set; thence North 10 degrees 25 minutes 03 seconds East a distance of 139.01 feet to a ½" iron pin with 1-1/4" plastic ID cap stamped MPB found;

thence South 88 degrees 30 minutes 15 seconds West a distance of 322.63 feet to the point of beginning, containing 402.660 acres more or less with 91.403 acres more or less being in Section 12, 281.322 acres more or less being in Section 18, and 29.935 acres more or less being in Section 24, and subject to the public easement of said County Road 300 and said Township Roads 335 and 337 and any other public or private easements of record.

The above 402.660 acre survey is intended to describe part of the various tracts as deeded to CDCS, LLC, deed reference Volume OR164, Page 86, Hocking County Recorder's Office. This survey was based upon information obtained from tax maps, deed descriptions, previous surveys, existing monumentation, and existing public roads. The reference bearing for this survey is the West line of Section 18 as North 0 degrees 00 minutes 00 seconds West. Bearings are based upon an assumed meridian and are to denote angles only. All iron pins set by this survey are 5/8" by 30" and are capped by a 1-1/4" plastic identification cap stamped LPG-6344. The above described property was surveyed by Larry P. Gerstner, Ohio Registered Surveyor No. 6344, on May 3, 2000.

.pproved - Mathematically Hocking County Engineer's Office

STATEOR

Type Date 5-11-as Law Practe

Survey by:

Larry P. Gerstner - Engineering and Surveying
9 East Second Street, Suite A, Logan, Ohio 43138 385-4260

BEING A PART OF FRA. LOT NO. 1 OF SEE. 12, STAR TWO. T-12M, R-1CW, MOCKING, CO., ONED CELLYA TO HAMPANDO BY SOT DAY ON CENTRADA LINGUARDA DE PORTO DE PORTO PORTO DE LA LA CONTRADA DE LA CONTRADA DEL CONTRADA DEL CONTRADA DE LA CONTRADA DEL CONTRADA DE LA CONTRADA DEL CONTRADA DE LA CONTRADA DE LA CONTRADA DE LA CONTRADA DEL CONTRADA DEL CONTRADA DE LA CONTRADA DEL CON المناب M. EJ. BEALDON OR. 253, 96, 149 586,9850 E JONSY JESS ( SON WILL 115.55 OR. VOL. 279, 86.357 58°4133'E 349.73 13°26 23E (IA) TRACE "A": 98,99 2.A(3) JUTT AT ONE (Pr. 0002. VOL. 31, PC. 634) 126.99 (21(5) SOMES N 25" C.CAMOBELL ("U 55 27 W 854) OR. 25% St., GAZ 人人人で3人工でたっ 166.25 アイノに、ハントン人 91.8x NEO 9 162L Cloo. O zako Esta Porto. 36/62 list of the way 155.85 CCS J.Charles (500/5:1"mas) 052.162 か、ライングという R. 333 0= 48'XXX' XXXX DENCS) W/1/4" Finster Man. EBSCENT CENTRE PAS CE VIL. 221, Sc. 1 mess 0 = 70 2200 PES (ES) W/1/2" VOL. 143, 92.164 - Limitary depute 400 d. I 62X 0 = 98, 2000 0000 (10) m/1/4 as on some sold 26 825 50 E @ = 200 PM= (D) ST2= 113.12 DEVIOUS OA TO TEACH 15.947 ADES CEPERIOS: ( KES. 27, 1/E. 201, PC - 39) COUNTY TAK PLATE 162(°45'50E details of passes 341.24 adense of the cold ( MARK E. E JUANITA F. Desite (As Moves) (noducada C.CAMPORL 09.253,56. 6002 235.57' ---LC87"13"42"W 227.57 R. EV. RUZZ VOL. 163, 82,233 5W COR. 15.85 /c. TEACT, OR. VX. 279, 56.357 758°, 15, 52, M M. RH. 637.10 MULLER. 08.180, 8. D, EL. 13021 C1537 上、とらりないとう! DR. 100, 8c. 941 02.256, 2.51 Approved - Mathematically Hooking County Engineer's Office 84 21 WB DATE 9-14-05 BOOK END MOSE DERRECRE TAIS OSTERED 534.C 10 FERT. 12, 2005, 34:

MAN SURVEYOU

9-40x)

ECOS CON ANELLA CONCORPO CONCO

### DESCRIPTIOIN OF SURVEY FOR MR. & MRS. MARK BRANDON

### TRACT "A":

Being a part of parcel 1 and all of parcels No. 2 and No. 3 of the tract transferred to Mark E. and Juanita F. Brandon in Vol. 311, Pg. 834, Hocking Co. Official Records, situated in Frac. Lot No. 1 of Sec. 12, Starr Twp., T-12N, R-16W, Hocking Co., Ohio, and being more particularly described as follows:

Beginning at an iron pin found on the NW corner of the 15.85 Ac. tract described in O.R. Vol. 279, Pg. 357;

Thence, with part of the east line of the tract of which the survey is a part, S 3 degrees 26' 00" W a distance of 70.15 ft. to a point in the center of a small creek;

Thence with the meanderings of said creek the following six (6) courses:

- 1) S 69 degrees 15' 44" W, passing an iron pin set at 6.30 ft., going a total distance of 64.03 ft. to an iron pin set;
- 2) N 89 degrees 46' 58" W a distance of 115.39 ft. to a point from which an iron pin set bears N 25 degrees 55' 27" W a distance of 8.56 ft.;
- 3) S 56 degrees 24' 24" W a distance of 142.81 ft. to an iron pin set;
- 4) S 50 degrees 06' 34" W a distance of 92.52 ft. to a point;
- 5) S 28 degrees 34' 31" W a distance of 70.50 ft. to a point;
- 6) S 58 degrees 22' 26" W a distance of 104.82 ft. to a point on the east line of the 0.729 Ac. tract described in O.R. Vol. 162, Pg. 833;

Thence with the easterly boundary of said 0.729 Ac. tract following two (2) courses:

- 1) N 31 degrees 10' 03" W, passing an iron pin set at 19.45 ft., going a total distance of 56.62 ft. to a 2" iron pipe found;
- 2) N 71 degrees 11' 01" W, passing an iron pin set at 79.84 ft., going a total distance of 91.84 ft. to a point in the center of Twp. Rd. 534;

Thence, with the centerline of said Twp. road, N 4 degrees 34' 27" E a distance of 166.25 ft. to a 1" iron pipe found on the SW corner of the 0.33 Ac. tract described in O.R. Vol. 253, Pg. 149;

Thence with the south and east lines of said 0.33 Ac. tract the following two (2) courses:

- 1) N 77 degrees 47' 04" E a distance of 126.99 ft. to a 5/8" iron pin found with a 1 1/4" I.D. cap stamped "Knisely-7231";
- 2) N 3 degrees 46' 28" E a distance of 98.90 ft. to a 1" iron pipe found on the north line of the tract of which this survey is a part;

Thence with said north line the following two (2) courses:

- 1) S 86 degrees 08' 50" E a distance of 115.55 ft. to a 1" iron pipe found;
- 2) S 87 degrees 41' 33" E a distance of 349.73 ft. to the place of beginning, containing 2.4763 acres, more or less, and being subject to the right-of-way of Twp. Rd. 534 and all valid easements.

Cited bearings were arbitrarily assigned and are for the determination of angles only. All iron pins described as being set are 5/8" X 30" with a 1 1/4" I.D. cap stamped "M.P.B. S-6803".

All iron pins described as being found are, unless otherwise indicated, 5/8" with a 1 1/4" I.D. cap stamped "Maiden-6296".

The above description is the result of an actual survey made by Michael P. Berry, Ohio Registered Surveyor No. 6803, on September 12, 2005.

Approved - Mathematically Hocking County Engineer's Office

BY 71 WB DATE 9-14-05

Michael P. Berry

#6803

# DESCRIPTION OF SURVEY FOR MR. & MRS. MARK BRANDON

### TRACT "B":

Being a part of the first parcel of the tract of land transferred to Mark E. & Juanita F. Brandon in Vol. 311, Pg. 834, Hocking Co. Official Records, situated in Frac. Lot No. 1 of Sec. 12, Starr Twp., T-12N, R-16W, Hocking Co., Ohio, and being more particularly described as follows:

Beginning at an iron pin found on the SW corner of the 15.85 acre tract described in O.R. Vol. 279, Pg. 357;

Thence, with the south line of the tract of which this survey is a part, N 86 degrees 12' 36" W a distance of 637.10 ft. to a 3" iron pipe found on the easterly boundary of the 2.00 Ac. tract described in O.R. Vol. 163, Pg. 233;

Thence with the east and north lines of said 2.00 Ac. tract the following two (2) courses:

- 1) N 2 degrees 06' 26" E a distance of 200.22 ft. to a 1" iron pipe found;
- 2) N 87 degrees 13' 42" W, passing an iron pin set at 235.57 ft., going a total distance of 247.57 ft. to a point in the center of Twp. Rd. No. 534;

Thence with the centerline of said Twp. road the following two (2) courses:

- 1) N 21 degrees 45' 50" E a distance of 341.24 ft. to a point;
- 2) N 8 degrees 45' 50" E a distance of 113.18 ft. to a point;

Thence with the south and east lines of tracts described in O.R. Vol. 162, Pg. 833 and Vol. 145, Pg. 493 the following two (2) courses:

- 1) N 54 degrees 37' 52" E, passing an iron pin set at 15.00 ft., going a total distance of 272.55 ft. to a 3" iron pipe found;
- 2) N 31 degrees 10' 03" W a distance of 158.88 ft. to a point in the center of a small creek, said point being referenced by an iron pin set which bears N 31 degrees 10' 03" W a distance of 19.45 ft.;

Thence with the meanderings of said creek the following six (6) courses:

- 1) N 58 degrees 22' 26" E a distance of 104.82 ft. to a point;
- 2) N 28 degrees 34' 31" E a distance of 70.50 ft. to a point;
- 3) N 50 degrees 06' 34" E a distance of 92.52 ft. to iron pin set;
- 4) N 56 degrees 24' 24" E a distance of 142.81 ft. to a point from which an iron pin set bears N 25 degrees 55' 27" W a distance of 8.56 ft.;
- 5) S 89 degrees 46' 58" E a distance of 115.39 ft. to an iron pin set;
- 6) N 69 degrees 15' 44" E, passing an iron pin set at 57.73 ft., going a total distance of 64.03 ft. to a point on the east boundary of the tract of which this survey is a part;

Thence with said east boundary the following two (2) courses:

- 1) S 3 degrees 26' 00" W, passing an iron pin found at 111.91 ft., going a total distance of 190.87 ft. to an iron pin found;
- 2) S 6 degrees 10' 30" E a distance of 1069.79 ft. to the place of beginning, containing 15.9647 acres, more or less, and being subject to the right-of-way of Twp. Rd. 534 and all valid easements.

Cited bearings were arbitrarily assigned and are for the determination of angles only. All iron pins described as being set are 5/8" X 30" with a 1 1/4" I.D. cap stamped "M.P.B. S-6803".

All iron pins described as being found are, unless otherwise indicated, 5/8" with a 1 1/4" I.D. cap stamped "Maiden-6296".

The above description is the result of an actual survey made by Michael P. Berry, Ohio Registered Surveyor No. 6803, on September 12, 2005.

Approved - Mathematically Hocking County Engineer's Office

BY 11 WB DATE 9-14-05

Michael P. Bérry

#6803

DEING A PART OF FRAC. LOT NO. 1 OF SEC. 12, STARR TWP, T-12N, R-16W, HOCKING CO., OHIO

XUNE CITIED PREASURS ARE BASED ON THE BEARING SYSTEM OF THE Z. ATIS AC. TRACT DESCRIPED IN O.D. YOL. 405, 86,212. JUL, ECCON 3RT WITE. ME Cal. 2.4763 Ac. TRACT. OR. 405, Sc. 212 O.R. VOL. AOS, 86. 212 587.41 33 E LL38'ALLE 327.01 61.92 53°26'00'W 25/129/18/E 70.15 87.83 2520A 2013E (ZKZ) BZMZ V132. 2.2608 Ac. 5527W 8.85.) (St. OF O.R. 405, 86.212) (PREVISET) 125.89 26.58"W/-569°15 44 W 115.39 CA.03' 356 22 22 W 142.81 (PREV. SET) 550" OL 34 W REPUBLICES: 92.52 COUNTY TAX PLATS CLOSER TO EXENSIVE R. EL. JOHNSON O.R. BAL, SE. AAS 1880 PLAT RECORDS 523, 34, 31, W (SREV. SET) DESTON CAS MOTES 70.50 91.84. (SCALE: 1=50.) 0 = 30 X 30 IDAN PEN (SET OR SEEN. SET) W/1/2" SKNSTIC IS CAS SOMMES" NOB 558, 22, 26 M 5-6803 104.82 X 31303W CENCER (CD) LES VORE = 0 56.62' = 73 2000 SELCED) W/ 1/4 DASTIC LD APPROVED MATHEMATICALLY COD STANDED "MADEL - 629C Hocking County Engineer's Office J. CAMPBELL By: WB Date: M.04 D.14 Y. 2009 PLAT DETAIN SCHLANGE CEAKED TAIR 08.162,8.333 ONSO RECEIVED SURVEY

## DESCRIPTION OF SURVEY FOR MR. & MRS. MARK BRANDON

Being a part of the 2.4763 Ac. tract described in Vol. 405, Pg. 212, Hocking Co. Official Records, situated in Frac. Lot No. 1 of Sec. 12, Starr Twp., T-12N, R-16W, Hocking Co., Ohio, and being more particularly described as follows:

Beginning at an iron pin found on the NE corner of the previously cited 2.4763 Ac. parent tract;

Thence, with the east line of said tract, S 3 degrees 26' 00" W a distance of 70.15 ft. to a point in the center of a small creek;

Thence with meanderings of said creek the following six (6) courses:

- 1) S 69 degrees 15' 44" W, passing an iron pin previously set at 6.30 ft., going a total distance of 64.03 ft. to an iron pin set;
- 2) N 89 degrees 46' 58" W a distance of 115.39 ft. to a point from which an iron pin previously set bears N 25 degrees 55' 27" W a distance of 8.56 ft.:
- 3) S 56 degrees 24' 24" W a distance of 142.81 ft. to an iron pin previously set;
- 4) S 50 degrees 06' 34" W a distance of 92.52 ft. to a point;
- 5) S 28 degrees 34' 31" W a distance of 70.50 ft. to a point;
- 6) S 58 degrees 22' 26" W a distance of 104.82 ft. to a point on the east line of the 0.729 Ac. tract described in O.R. Vol. 162, Pg. 833;

Thence with the easterly boundary of said 0.729 Ac. following two (2) courses:

- 1) N 31 degrees 10' 03" W, passing an iron pin previously set at 19.45 ft., going a total distance of 56.62 ft. to a 2" iron pipe found;
- 2) N 71 degrees 11' 01" W, passing an iron pin previously set at 79.84 ft., going a total distance of 91.84 ft. to a point in the center of Twp. Rd. 534 (Campbell Rd.);

Thence, with the west line of the tract of which this survey is a part and within the right-of-way of Twp. Rd. 534, N 4 degrees 34' 27" E a distance of 166.25 ft. to a 1" iron pipe found on the SW corner of the 0.33 Ac. tract described in O.R. Vol. 405, pg. 212;

Thence leaving Twp. Rd. 534 and with new lines the following four (4) courses:

- 1) N 79 degrees 03' 28" E a distance of 125.89 ft. to an iron pin set;
- 2) N 84 degrees 40' 43" E a distance of 29.27 ft. to an iron pin set;
- 3) N 61 degrees 29' 18" E a distance of 87.83 ft. to an iron pin set;
- 4) N 38 degrees 41' 11" E a distance of 61.92 ft. to an iron pin set on the north line of the tract of which this survey is a part;

Thence, with said north line, S 87 degrees 41' 33" E a distance of 327.01 ft. to the place of beginning, containing 2.2608 acres, more or less, and being subject to the right-of-way of Twp. Rd. 534 and all valid easements.

All iron pins described as being set are 5/8" X 30" with a 1 ¼" plastic I.D. cap stamped "M.P.B. S-6803".

All iron pins described as being found or previously set are 5/8" with a 1  $\frac{1}{4}$ " plastic I.D. cap stamped "Maiden-6296".

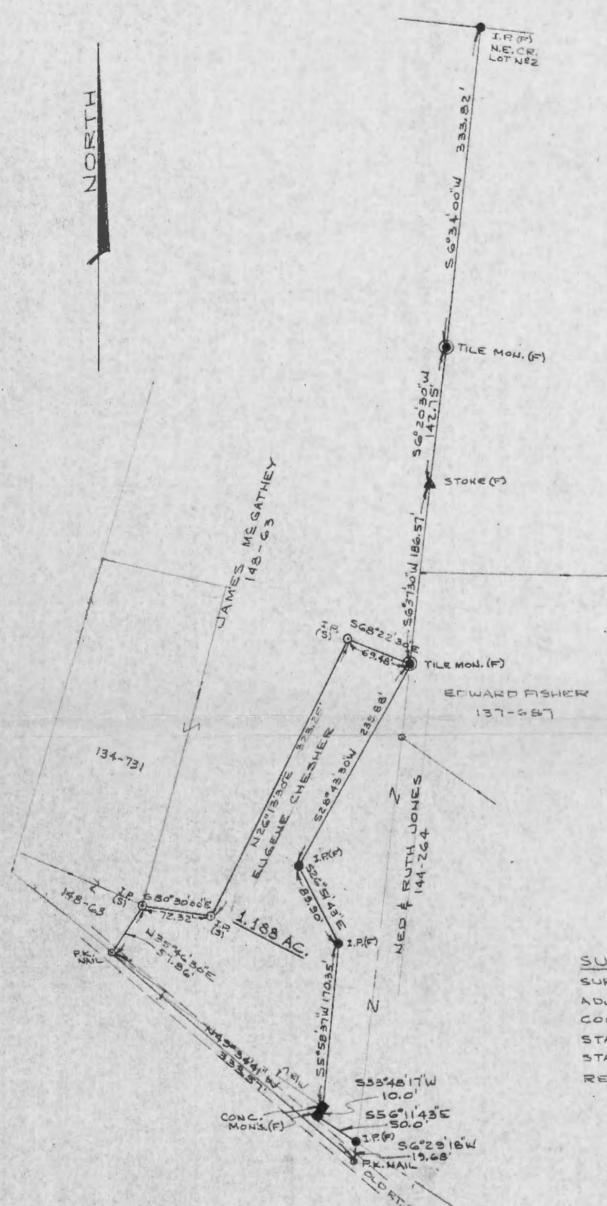
The above description is the result of an actual survey made by Michael P. Berry, Ohio Registered Surveyor No. 6803, on March 31, 2009.

APPROVED MATHEMATICALLY
Hocking County Engineer's Office
By: WA Date: MQ4D.14 Y.2009.

Michael P. Berry

#6803

1-K-X



SURVEY REFERENCES

SURVEYS OF ADJOINING PROPERTIES
ADJOINING PROPERTY DEEDS
COUNTY TAX PLAT MAPS
STATE HIGHWAY DRAWINGS
STATE HIGHWAY EASEMENT
RECORDS.

OF

WATKING

B-5216

SO WILLIAM M.

Approved - Mathematically
Hocking County Engineer's office
By 41 DW Date 5-4-83
\*\* Existing Parcel

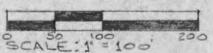
PLAT OF SURVEY-1.188 ACRES

REMAINDER OF EUGENE & JUANITA CHESHER PROPERTY

VOL. ITG, PAGE 415 & VOL. 180, PAGE 465

PART OF LOT HS. 2, SECTION 12, TOWHIZ, RANGIG

STARR TWR, HOCKING CO., OHIO



O = IROU PIUS SET IN 1973

. TIROU PINS FOUND IN 1973 .

@ = TILE MONUMENTS FOUND IN 1973

A - STONE FOUND IN 1973

= CONCRETE MONUMENTS FOUND IN 1978

0 = SURVEYOR'S PK. NAIL SET IN 1975

APRIL 14,1983

THEREBY CERTIFY THAT THIS PLAT WAS FREPARED. FROM AN ACTUAL SURVEY OF THE SURROUNDING TRACTS AND IS INTENDED TO SHOW THE REMAINING ACREAGE IN THE EUGENE CHESHER PROPERTY. THIS SURVEY WAS DER FORMED IN DECEMBER, 1973.

William M. Watkins

WILLIAM M. WATKING PEGISTERED SURVEYOR Nº 8-5216

STARR12 1.188Ac.

### DESCRIPTION - 1.188 ACRES

REMAINDER OF EUGENE & JUANITA CHESHER PROPERTY
VOLUME 176, PAGE 415, AND 180, PAGE 465

Situated in the Township of Starr, County of Hocking, State of Ohio and being a part of Lot No. 2, Section 12, Town 12, Range 16, Ohio Company Purchase, wore particularly described as follows:

Commencing at an iron pin found at the northeast corner of Lot No. 2; thence south 6034'00" west 333.82 feet to a tile monument found; thence south 6020'30" west 142.75 feet to a stone found; thence south 6°37'30" west 186.57 feet to a tile monument found, said tile monument being the place of beginning for the tract of land herein described; thence south 28043'30" west 239.88 feet to an iron min found; thence mouth 26051'43" east 89.90 feet to an iron win found; thence mouth 50 45.37" west 170.35 feet to a concrete right of way monument found; thence south 33 48 17 west 10.0 feet to a concrete right of way monument found: thence south 56 11'43" east 50.0 feet to an iron win found; thence south 6°29'18" west 19.68 feet to a surveyors P.K. nail set in the eduter line of eld Ohio Route 31; thence north 49034'41" west along the center line of old Ohio Route 31, 333.57 feet to a surveyors P.K. nail set, thence north 35046 '30" east 57.86 feet to an iron win set; thence south 30°39 '99" east 72.32 feet to an iron win set, thence north 26013130" east 323.25 feet to an iron pin set; thence south 68022130" east 69.48 feet to the place of beginning and containing 1.188 acres.

Subject to all legal rights of way and easements of record.

I hereby edrtify that this description was prepared from an actual survey of the surrounding tracts and is intended to describe the remaining acreage in the Eugene and Juanita Chesher property!

This survey was performed under my direction in December, 1973.

Approved - Mathematically
Hocking County Engineer's office
By # 10 C Data 5-4-83

William M. Watkins
William W. Watkins

(3, 10T.9 Feat SOUTH 5 91 53 ADW 15 1,060.0 Feet West OF N.E. COR. SEC. 12 Million Contral STATE TON A SCALE 1'= 100' I.P. Daw

SURVEY OF A 146 ACRE TRACT IN SEC 12, TOWNSHIP 12, PANGE 16. STARE TOWNSHIP, HOTEVING COUNTY, OHIO OF EDWARD W. FISHER

# HAROLD D. ("DALE") WHALEY

REGISTERED SURVEYOR NO. 4986
ALBANY, OHIO

Lots, Farms, Subdivisions and Construction Staking

0.97 Acre Tract

Situated in Sec. 12, Township 12, Range 16, Starr Township, Hocking County, Ohio and being more particularly described as follows:

Beginning at a point 3,107.9 feet SOUTH & 1,060.0 feet WEST of

the Northeast corner of Sec. 12;

Thence S. 81° 59' 40" W. (passing 1.10 feet SOUTH of a pipe in concrete at 7.06 feet) 11,3.96 feet to an iron pipe 2 feet from a 26" Sycamore;

Thence N. 75° 11' 50" W., 185.84 feet to a point in the centerline of T. R. No. 534;

Thence S. 23° 58' 50" W., 165.55 feet to the North line of a 0.531 Acre tract;

Thence along said North line S. 590 08! E., 96.93 feet to an iron pin;

Thence N. 240 47' E., 13.25 feet to an 18" Hickory Tree;

Thence N. 75° 31' É., 190.15 feet to a 12" Hickory Tree;

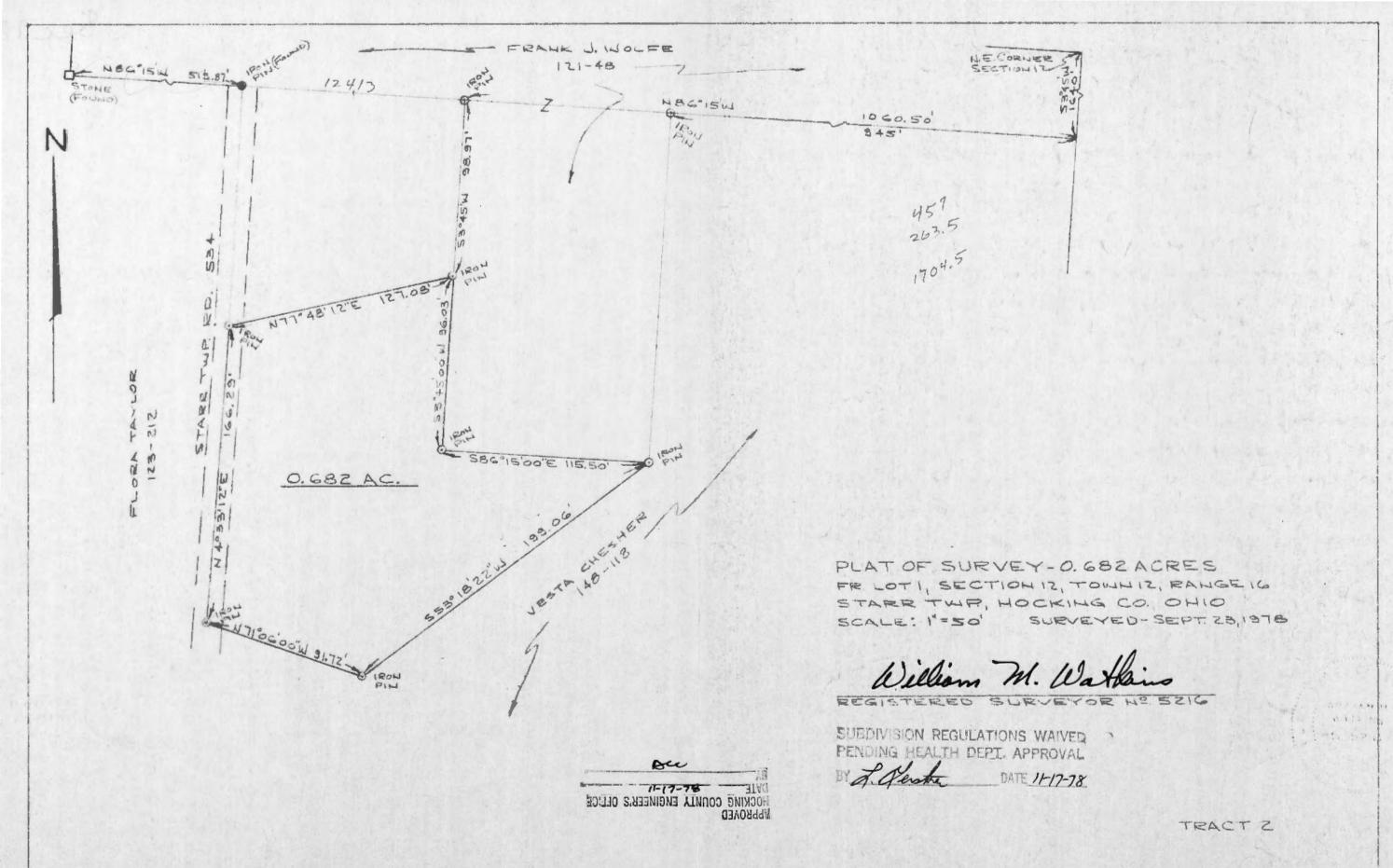
Thence N. 520 08' E., 93.08 feet to an 18" Black Oak;

Thence N. 37° 13' E., 71.38 feet to the point of beginning, containing 0.97 acre and being part of a 2.7735 acre tract described in Vol. 92, Page 292 of the Hocking County Deed Records.

Surveyed Dec. 9, 1970 by HAROLD D. WHALEY

Placete D. Whaley Reg. Surveyor No. 4986

| APPROVED | ENGINEER'S | OFFICE |
|----------|------------|--------|
| BY       |            |        |



# DESCRIPTION - 0.682 ACRES

Situated in the Township of Starr, County of Hocking, State of Ohio and being a part of Fractional Lot No. 1, Section 12, Town 12, Range 16, more particularly described as follows:

thence south 3°45'00" west along the Section line 1640 feet to a point; thence north 86°15'00" west 1060.50 feet to an iron pin, passing an iron pin at 945.00 feet; thence south 3°45'00" west 98.97 feet to an iron pin, said iron pin being the place of beginning for the tract of land herein described; thence continuing south 3°45'00" west 96.03 feet to an iron pin; thence south 86° 15'00" east 115.50 feet to an iron pin; thence south 53°18'22" west 199.06 feet to an iron pin; thence north 71°06'00" west 91.72 feet to an iron pin; thence north 71°06'00" west 91.72 feet to an iron pin in the center line of Starr Township Road 534; thence north 4°33'12" east along the center line of the Township Road 166.29 feet to an iron pin; thence north 77°48' 12" east 127.08 feet to the place of beginning and containing 0.682 acres, more or less.

Subject to all rights of way and easements of record.

Prepared by: William M. Waskins.
Registered Surveyor #5216

HONED COUNTY ENGINEER'S OFFICE

J. G. enster 1 20 11-17-78

BEING A PART OF LOT 6, SITUATED IN SECTION 12, T-12-N, R-16-W, STARR TOWNSHIA, HOCKING COUNTY, STATE OF OHIO C.50. STA. 3034+55.7 C.FO. RATLEDAD 5 56° 57' 51" E SOUTH RIW LINE T 157.94 5 52° 31'W 39.39' TUTERSECTION OF SOUTH AND C.TO. RAYLROAD AND RICHARD HARBERTY PHILLIP F KARIA COFFMAN 185-314 (0.99 Ac.) 5 63° 11 20 E 87,42 Approved - Mathematically Hocking County Auditor's Office SCALE! I'S 50' \* See Description LEDGEND 1.8366 ACRES TAMES D. MEGATHEY O : 46 IEDH PEU WI I.D. CAPSET (80,002 sq. Fr.) 189- 550 0 : 34 PEAB FOUND 0 : CONCESTE MODUMENT FOUND A : RAJLROAD SPEKS FOUND = : CONCRETE RIW MONUMENT FOUND TUZOF # . REFERENCES PREUZOUS SURVEYS 5 33 46 41 W TAX MAPS 249.37 DEEDS AS NOTED CHRISTOPHER VEINT, et al. N 61° 52' 53" W BASIS OF BEARTNOS N 64º 12'30" W Assumed South Lauf OF C. O. RAZLEDAD RIW TO BE S 56° 57' 51" E JAMES D. MCGATHEY WILLIAM R. SHAW & ASSOCIATES, INC. Consulting Engineers & Surveyors 63 W. Main St. Logan, OH 43138 (614) 385-4349

| REVISIONS | BY  |
|-----------|-----|
|           | l v |
|           |     |
|           |     |
|           |     |

PLAT PREPARED
FROM A SURVEY
MADE ON
MOVEMBER 7th,
1986, BY:
William R Shaw
ONTO PROFESSIONAL
SURVEYOR NO. 6650

|    | DRAN  | NN     |
|----|-------|--------|
| w  | CHECK | VED.   |
|    | CHEC  | KEU    |
|    | DAT   | E      |
| 11 | -3.8  | 36     |
|    | SCA   |        |
| 1  | = 5   | 0      |
|    | JOB   | NO.    |
|    | SHE   | ET     |
|    | 1     |        |
|    |       |        |
| OF | 1     | SHEETS |

# William R. Shaw & Associates, Inc.

CONSULTING ENGINEERS & SURVEYORS WILLIAM R. SHAW, P.E., P.S.

63 WEST MAIN STREET LOGAN OHIO 43138 (614) 385-4349

## Description of Survey for Don McGathey

Being a part of a 28.39 acre tract last transferred to James D. McGathey as recorded in Deed Book 189 at page 556, Hocking County Recorder's Office, said tract being a part of Lot 6, situated in Section 12, T12N, R16W, Starr Township, Hocking County, State of Ohio, and being more particularly described as follows:

Beginning for reference at a point in the centerline of County Road No. 26 at the south right of way of the C.& O. Railroad, from which the C. & O. centerline station 3036+55.7 bears North 52° 31' East a distance of 39.39 feet;

Thence with the centerline of said road, South 48° 52° 07" West a distance of 243.70 feet to a point at the southeast corner of a 0.99 acre tract recorded in Deed Book 185 at page 314, said point being the principal place of beginning for the tract herein described;

Thence continuing with the centerline of said road, South 48° 52' 07" West a distance of 38.06 feet to a point, and South 33° 46' 41" West a distance of 27.00 feet to a railroad spike found;

Thence leaving the centerline of said road, North 64° 12' 30" West a distance of 38.32 feet to a 5/8" iron pin with I.D. cap set;

Thence North 61° 52' 53" West a distance of 249.37 feet to a 5/8" iron pin with I.D. cap set;

Thence North 23° 42' 09" East a distance of 79.65 feet to a 5/8" iron pin with I.D. cap set;

Thence North 6\* 33' 28" East a distance of 309.48 feet to a 5/8" iron pin with I.D. cap set on the south right of way of the C. & O. Railroad, a concrete right of way monument found bears North 56° 57' 51" West a distance of 153.98 feet;

Thence with the south line of said railroad, South 56° 57' 51" East a distance of 157.94 feet to a 3/4" iron pipe found at the northwest corner of said 0.99 acre tract;

Thence leaving the south right of way line of said railroad, and with the west and south lines of said 0.99 acre tract, the following four courses:

- 1) South 22° 59' 53" West a distance of 131.90 feet to a concrete monument found,
- 2) South 63° 11' 20" East a distance of 87.42 feet to a concrete monument found,
- 3) South 6° 47' 53" East a distance of 62.77 feet to a concrete monument found, and
- 4) South 39° 15' 17" East, passing a 5/8" iron pin with I.D. cap

(continued)

SECURING THE FUEL OF

set at 131.34 feet, going a total distance of 161.34 feet to the principal place of beginning, containing 1.8366 acres, more or less, subject to the right of way of County Road No. 26 and all easements of record.

The bearings used assumed the south right of way of the C. & O. Railroad to be South 56° 57' 51" East, and are to be used for the determination of angles only.

The above description was prepared from a survey made on November 7th, 1986, by William R. Shaw, Ohio Professional Surveyor No. 6650.

Buckey Steel and the second of the second of

William PShaw

SUBDIVISION REGULATIONS WAIVED PENDING HEALTH DEPT. APPROVAL

DATE 11-10:

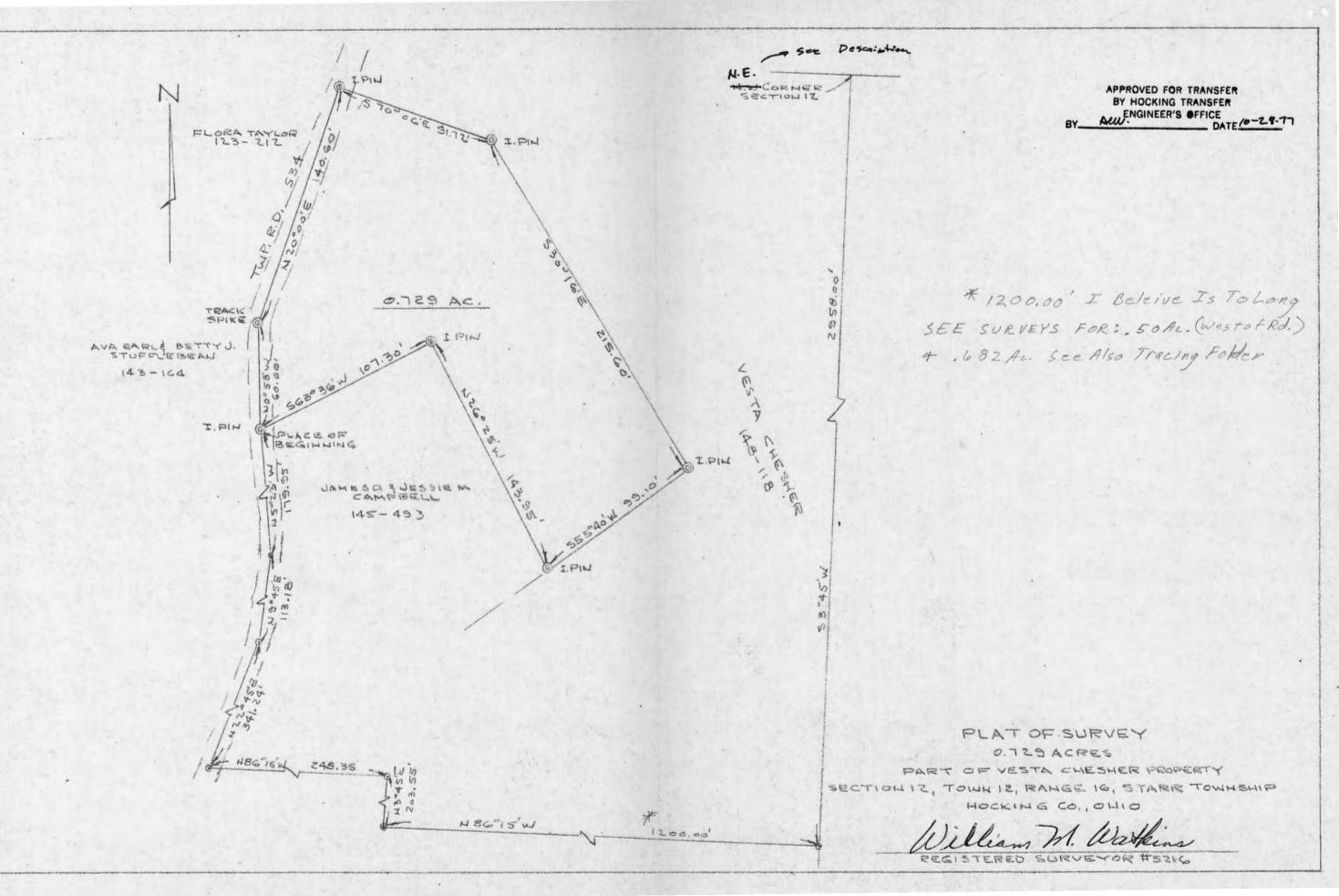
Approved - Mathematically
Hocking County Auditor's Office
By Date //-/0-85

APPROVED (\*\*)
LOGAN-HOCKING COUNTY

Date 11-24-86 Kg

- 10 Logar STATE ROUTE NO 21 S43509E 5755 Wide nater non dry - HOCKING CANAL 0 46 74E

|            | •   | •  |     | 4    | 1    | 9           |     |          |            | 8   | •         | Adva. |
|------------|-----|----|-----|------|------|-------------|-----|----------|------------|-----|-----------|-------|
|            | 4   | ,  | 1   | ·    | y 6  | ۱ ۱         |     |          | , 1        |     | į         |       |
|            |     |    | ١   | - 21 | ) (  | ) (         | 1 4 | . (      | . ~        | , ^ | 0         |       |
|            |     |    | 1   |      | , ,- |             | 1   | ,        |            |     | 17        |       |
|            | 1.2 | 11 | 1   |      |      | (           | /9  | ť        | á          | 1   | <i></i>   |       |
| 125        | 1   | ,  |     |      |      | Į,          |     | , a. 40  | ť          | 7,  |           |       |
| Jes<br>Tra | Ü   |    |     |      |      | 1           | *   |          |            | e v |           |       |
| ( '        |     |    |     |      |      | •           | ×   | Þ        | ÷          | Ð   | 3         |       |
|            |     |    |     |      | 4    | 1           | *   | 45       | 0          | 13  | (1)       |       |
|            |     |    |     |      | !    | <b>1</b> 73 | .6  | ſ.       | ۲.         | Α,  | <u></u>   |       |
|            |     |    |     |      | 72,  |             | rp  | <i>t</i> | :          | 4   | Z         |       |
|            |     |    |     |      |      |             |     |          | 4,0        |     |           |       |
|            |     |    |     |      |      | 2           |     |          |            |     |           |       |
|            | 1   | 7  | 7   | 1    | Ċ.   | į.          | œ   | 7        | <i>f</i> : | -2" | 2         | ۸     |
|            |     |    |     |      |      |             | à   | ćş.      | ť.,        |     | ĻÌ.       | AL.   |
|            | p.  | ¥  | 19  | *    | ÷    | ø           | er  | 4        | ,AL        | 椒   | <b>(b</b> |       |
|            | ¥   | 9  | 3   | 3:   | 4    |             | 4   | A        | *          | ø   | 4         |       |
|            | 12  | 4  | ų!! | \$   | 9    | •           | 4   | ħ.       | *          | •7  | *         |       |



Stone VZ

# DESCRIPTION 0.729 ACRES

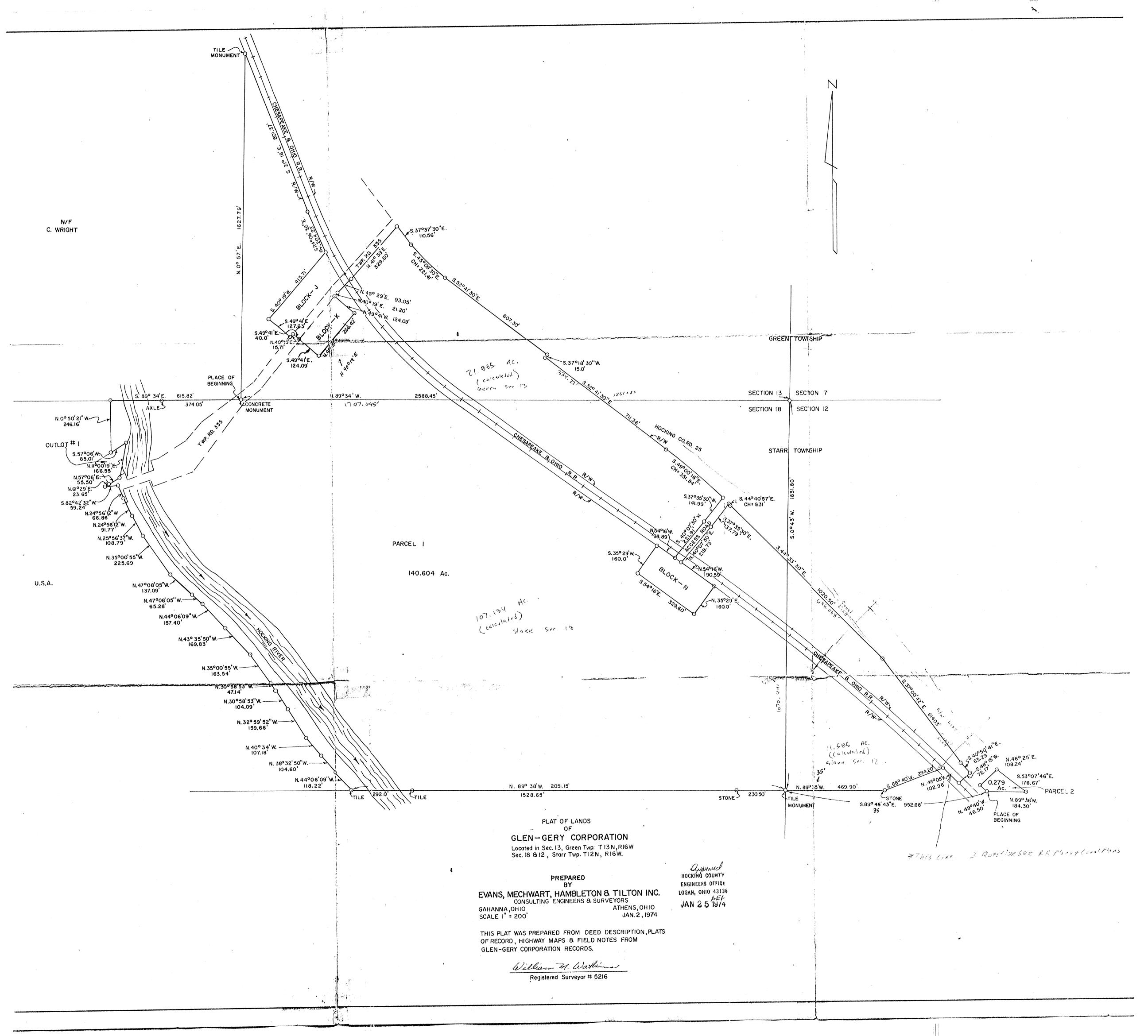
Situated in the Township of Starr, County of Hockins, State of Ohio and being a part of Section 12, Town 12, Range 16 bounded and described as follows:

Commoncing at the northeast corner of Section 12; thence with the east line of said Section south 3045' west 2958.00 feet to a point; thence north 86°15' west 1200.00 feet to a point; thence north 3045' east 203.55 feet to a rdint; thence north  $\delta 6^{\circ}$ 15' west 248.35 feet to a point in Township Road 534; thence with the Township Road the following courses: north 22°45' east 341.24 feet; north 9°45' east 113.18 &et to an iron min; north 5°23' west 179.95 feet to an iron min; said pin being the place of beginning for the tract of land herein described; thence continuing with the Township Road, north 0°58 west 60.00 feet to a track spike; thence with the township road north 20000 east 140.60 feet to an iron pin; thence leaving the township road, south 70006 east 91.72 feet to an iron pin; thence south 30°16' cast 215.60 feet to an iron pin; thence south 55°40' west 99.10 feet to an iron min; thence north 26°25' west 143.95 feet to an iron pin: thence south 63°36! west 107.30 feet to the place of beginning and containing 0.729 acres more or less subject to the right of way of Township Road 534.

Prepared by William M. Working
Registered Surveyor #5216

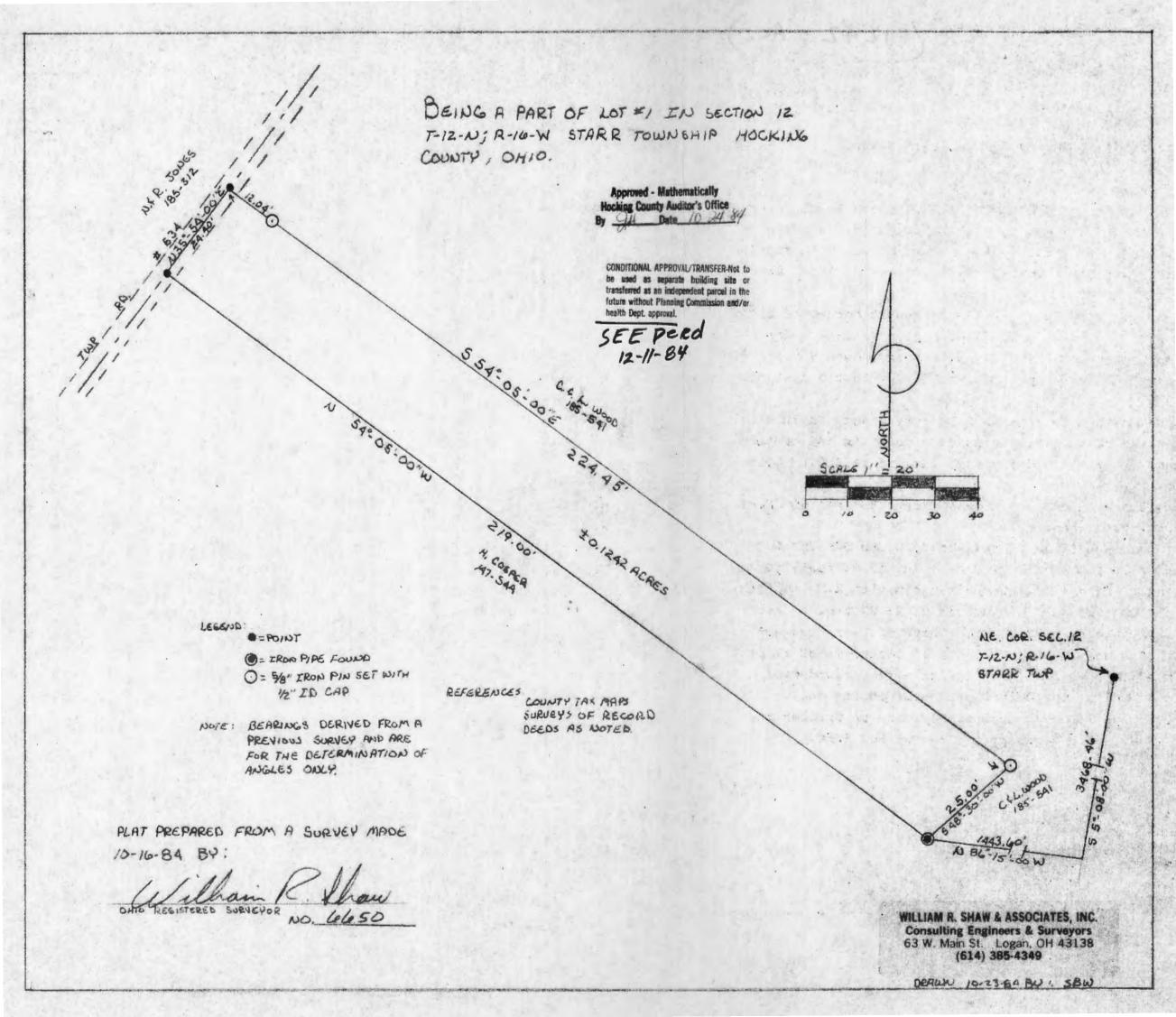
APPROVED FOR TRANSFER BY THE HOCKING COUNTY ENGINEER'S OFFICE

34 AUV. DATE 9-24-77



# THIS PAGE LEFT BLANK

INTENTIONALLY



# William R. Shaw & Associates, Inc.

| Consulting | g Engineers | હ | Surveyors |  |
|------------|-------------|---|-----------|--|
|------------|-------------|---|-----------|--|

WILLIAM R. SHAW, P.E., P.S.

PHONE 614 · 385 · 4349 63 WEST MAIN ST. LOGAN, OHIO 43138

Description of Survey for William Maxson

Being a part of the tract of land last transferred to Clarence and Louise Wood as recorded in Deed Book 185 at page 541, Hocking County Recorder's Office, said tract being a part of Lot 1 in Section 12, T12N, R16W, Starr Township, Hocking County, State of Ohio, and being more particularly described as follows:

Beginning at an iron pipe found at the northeast corner of a 0.19 acre tract recorded in Deed Book 147 at page 544, from which the northeast corner of Section 12, T12N, R16W bears South 86° 15' 00" East a distance of 1443.60 feet and North 5° 08' 00" East a distance of 3468.46 feet;

Thence along the north line of said 0.19 acre tract, North 54° 05' 00" West a distance of 219.00 feet to a point in the centerline of Township Road 534 at the northwest corner of said 0.19 acre tract;

Thence with the centerline of said road, North 35° 54' 00" East a distance of 24.40 feet to a point;

Thence leaving the centerline of said road, South 54° 05° 00" East, passing a 5/8" iron pin with I.D. cap set at 12.04 feet, going a total distance of 224.45 feet to a 5/8" iron pin with I.D. cap set;

Thence South 48° 30' 00" West a distance of 25.00 feet to the place of beginning, containing 0.1242 acres, more or less, subject to the right of way of Township Road 534 and all easements of record.

The bearings used in the above description were derived from a previous survey and are for the determination of angles only.

The above description is based on a survey made on October 16, 1984, by William R. Shaw, Ohio Registered Surveyor No. 6650.

Approved - Mathematically
Hocking County Auditor's Office
By H Date 10-24-81

CONDITIONAL APPROVAL/TRANSFER-Not to be used as separate building site or transferred as an independent parcel in the future without Planning Commission and/or health Dept. approval.

SEE DEED 12-11-84 William R. Shan

# THIS PAGE LEFT BLANK

INTENTIONALLY

# THIS PAGE LEFT BLANK

INTENTIONALLY

72.321 @ I.P.

HOCKING COUNTY
ENGINEERS OFFICE
FIGAN, OHIO \$3138

APR 1 8 1974

WARRANTY DEED

Rnow all Menby these 4

Chat

EUGENE CHESHER and VESTA CHESHER, husband and wife,

of the Township

County of

Hocking

and State of Onio

Grantor's , in consideration of the sum of

One Dollar and other good and valuable considerations

them mandbi

JAMES D. McGATHEY

Logan

County of Hocking

and State of Ohio

Grantee the receipt whereof is hereby

acknowledged, do

neredy grant, burgain, sell and convey to the said

Grantee, JAMES D. MCGATHEY,

his heirs and assigns forever the

following Real Estate situated in the County of

in the State of Onio

and in the Township

Starr

and bounded and described as follows

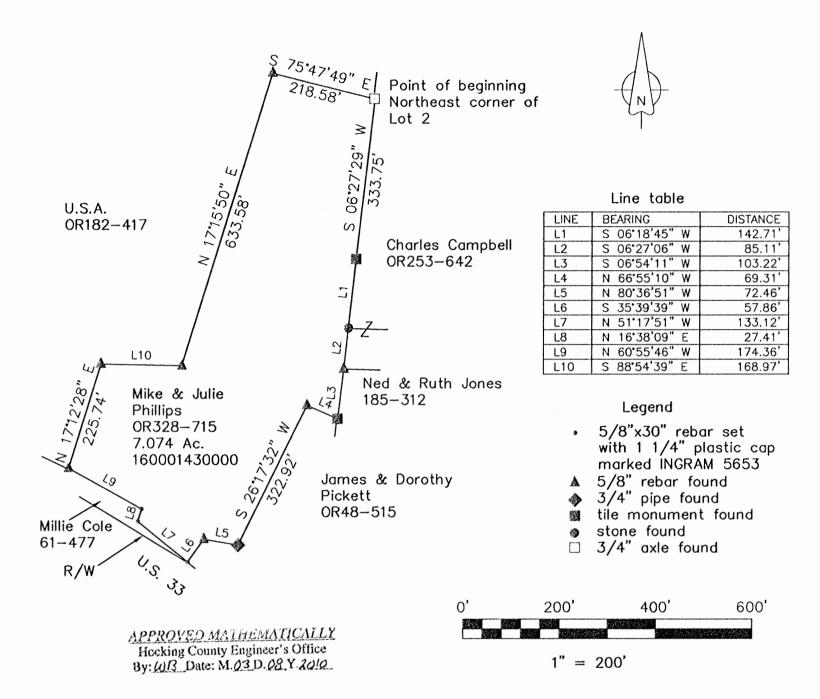
Situated in the Township of Starr, County of Hocking, State of Ohio and being a part of 16t No. 2. Section 12, Township 12, Range 16, Ohio Company Purchase bounded and described as follows:

TRACT 1: Beginning at an iron pin at the northeast corner of Lot No. 2: thence South 6° 34' West 333.82 feet to a tile monument; thence South 6° 20' 30" West 142.75 feet to a stone; thence South 6° 37' 30" West 186.57 feet to a tile monument; thence North 68° 22' 30" West 69.48 feet to an iron pin; thence South 26° 13' 30" West 323.25 feet to an iron pin; thence North 80° 30' West 72.32 feet to an iron pin; thence North 15° 35' 15" East 339.28 feet to an iron pin; thence North 77° 18' 08" West 135.69 feet to an iron pin in the west line of Lot No. 2; thence with the west line of Lot No. 2 North 16° 45' East 633.60 feet to an iron pin; thence South 76° 18' Fast 219 12 feet to the place of beginning and containing 4 822 agree more. 76° 15' East 219.12 feet to the place of beginning and containing 4.822 acres more or less.


TRACT 2: Beginning at an iron pin, said iron pin being North 76° 15' East 219.12 feet; thence South 16° 45' West 940.50 feet from the northeast corner of Lot No. 2; thence South 64° 10' 20" East 144.03 feet to an iron pin; thence South 35° 46' 30" West 57.86 feet to a point in the old road; thence with said road North 51° 11' West 133.12 feet to a point; thence North 16° 45' East 27.41 feet to the place of beginning and containing 0:133 acres more or less.

The above described Tract 2 subject to a 5 foot wide easement for access to a gas meter and maintenance and repair of the gas line to said meter described as follows: Seginning at a point in the east line of Tract 2, North 35° 46' 30" East 35.00 feet from the southeast corner of said tract; thence in a westerly direction 40.50 less.

The within description prepared from a survey made by William M. Watkins, Registered Surveyor #5216.



Situated in the State of Ohio, County of Hocking, Township of Starr, Section 12, and being part of Fractional Lots 2 & 5, T—12, R—16, Ohio Company Purchase, and being all of the lands of Mike & Julie Phillips, as described in OR328—715. Bearings are assumed, and are for the determination of angles only. Prepared from deeds, tax maps, existing monumentation, and adjoining surveys. Prepared from a field survey made by William B. Ingram, Professional Surveyor No. 5653 in February of 2010.



William B. Ingram P.S. 5653 3/3/10 Situate in the State of Ohio, County of Hocking, Township of Starr, Section 12, and being part of Fractional Lots 2 & 5, T—12, R—16, Ohio Company Purchase, and being all of the lands of Mike & Julie Phillips, as described in OR328—715.

Beginning at a 3/4" axle found at the Northeast corner of Fractional Lot 2;

Thence along the West lines of Charles Campbell, OR253—642, S 06°27'29" W a distance of 333.75' to a tile monument found;

Thence continuing along said West lines S 06°18'45" W a distance of 142.71' to a stone found;

Thence continuing along said West lines S 06'27'06" W a distance of 85.11' to a 5/8" rebar found;

Thence along the West line of Ned & Ruth Jones, 185—312, S 06'54'11" W a distance of 103.22' to a tile monument found;

Thence along the lines of James & Dorothy Pickett, OR48-515, N 66\*55'10" W a distance of 69.31' to a 5/8" rebar found;

Thence continuing along said Pickett S 26°17'32" W a distance of 322.92' to a 3/4" pipe found;

Thence continuing along said Pickett N 80'36'51" W a distance of 72.46' to a 5/8" rebar found;

Thence continuing along said Pickett S 35\*39'39" W a distance of 57.86' to a 5/8" rebar set;

Thence along the line of Millie Cole, 61—477, N 51°17'51" W a distance of 133.12' to a 5/8" rebar set;

Thence continuing along the lines of said Cole, N 16'38'09" E a distance of 27.41' to a 5/8" rebar set;

Thence continuing along said Cole N 60'55'46" W a distance of 174.36' to a 5/8" rebar found;

Thence along the lines of U.S.A., OR182-417, N 17°12'28" E a distance of 225.74' to a 5/8" rebar found;

Thence continuing along said U.S.A. S 88'54'39" E a distance of 168.97' to a 5/8" rebar found;

Thence continuing along said U.S.A. N 17'15'50" E a distance of 633.58' to a 5/8" rebar found:

Thence continuing along said U.S.A. S 75°47′49" E a distance of 218.58' to the point of beginning, containing 7.074 acres, more or less, and being subject to all legal easements and rights of way of record.

Bearings are assumed, and are for the determination of angles only. Iron pins set are 5/8"x30" rebar with a 1 1/4" plastic cap marked INGRAM 5653. Prepared from an actual field survey made by William B. Ingram, Professional Surveyor No. 5653 in February of 2010.

APPROVED MATHEMATICALLY
Hocking County Engineer's Office
By: UB Date: M.03 D.08 Y.2010

William B. Ingram P.S. 5653
3/3/10

PREMISES SHOWN HEREON ON THE 12th DAY OF APRIL 1982 AND THAT THE PLAT IS A CORRECT REPRESENTATION OF THE PREMISES AS DESCRIBED BY SAID SURVEY.

REGISTERED SURVEYOR NO. 6344

# EARTH WORKS

119 W. Main St. Logan, Ohio 385-4260 April 12, 1982

# SURVEY DESCRIPTION OF 17,003 ACRE TRACT FOR CLARANCE WOODS

Situated in the Township of Starr, County of Hocking, and State of Ohio; being part of Lot 1 of Section 12, Township 12, Range 16; and being more particularly described as follows:

Commencing for reference at the Northeast corner of Section 12 Starr Township; thence along the East boundary of said Section 12 South 03°45'00" W. 2957.90 feet to a point; thence leaving said East boundary of said Section 12 North 86°15'00" West 569.64 feet to a 1" iron pipe found and the point of Beginning for this survey; thence South 5°08'00" West 591.18 feet to a 1" iron pipe found; thence South 69°51'20" West 228.34 feet to a 1 3/8" iron pipe found; thence South 7°27'20" West 596.63 feet to a PK nail set in the center of Township Road 531, Karnes Road, and passing a 5/8" iron pin set at 586.63 feet; thence continuing along the center of said Township Road 531, the following two bearings and distances North 68°47'10" West 184.95 feet to a PK nail set and passing a PK nail set at 6.41 feet; thence North 58° 07'50" West 459.66 feet to a point on the Right of Way of U.S. 33 and passing a PK nail set at 214.33 feet; thence leaving said Township Road 531 and following the Right of Way of U.S. 33 North 50°27'40" West 278.36 feet to a State of Ohio Right of Way marker 305+00, 155 J, off 50 feet; thence South 56°41'30" East 317.46 feet to a brick with an "X" in the top; thence South 58°13'20" East 200.44 feet to a 5/8" iron pin found; thence North 25°16'30" East 79.20 feet to a 5/8" iron pin set; thence North 39°46'50" West 165.54 feet to a 5/8" iron pin set; thence South 44° 46° 30" West 85.90 feet to a brick with an "X" in the top; thence

North 31°13'30" West 136.05 feet to a brick with an "X" in the top; thence North 25°24'00" West 53.31 feet to a 5/8" iron pin set; thence North 17°09'40" West 86.63 feet to a 5/8" iron pin set; thence North 8°15'30" West 74.77 feet to a 5/8" iron pin set; thence North 3°52'00" West 131.39 feet to a 1 3/8" iron pipe found from which a 1" iron pipe found bears North 82°57'00" West at 43.79 feet; thence North 61°55'40" East 69.24 feet to a 18" diameter Sassafras tree; thence North 30°10'10" East 89.90 feet to a 1/2" iron pin found from which a 5/8" iron pin found bears North 54014'10" West at 11.24 feet; thence continuing North 30°10'10" East 88.08 feet to a damaged 5/8" square iron bar found; thence continuing North 30°10'10" East 13.25 feet to a 14" diameter Hickory tree; thence North 80°56'00" East 190.63 feet to a 5/8" iron pin set; thence North 57°20'30" East 92.67 feet to a 5/8" iron pin set; thence North 35°45'50" East 80.72 feet to a 5/8" iron pin set; thence North 3°45'00" East 150.00 feet to a 5/8" iron pin set; thence South 86°15'00" East 478.14 feet to the point of beginning, containing 17.003 acres more or less subject to the public easement of Township Road 531, Karnes Road.

The above described 17.003 acre survey description is intended to describe a portion of the remaining parent tract after various exceptions have been taken from the property of Clarance William Woods and Louise Pauline Woods, deed reference Volume 112, Page 494, Hocking County Recorder's Office. This survey was based upon information obtained from tax maps, surrounding surveys and deeds, existing monumentation, and an existing public road. The reference bearing for this survey is one set by previous surveys with the East Section Line of Section 12 as South 3°45'00" West. All iron pins set by this survey are capped by

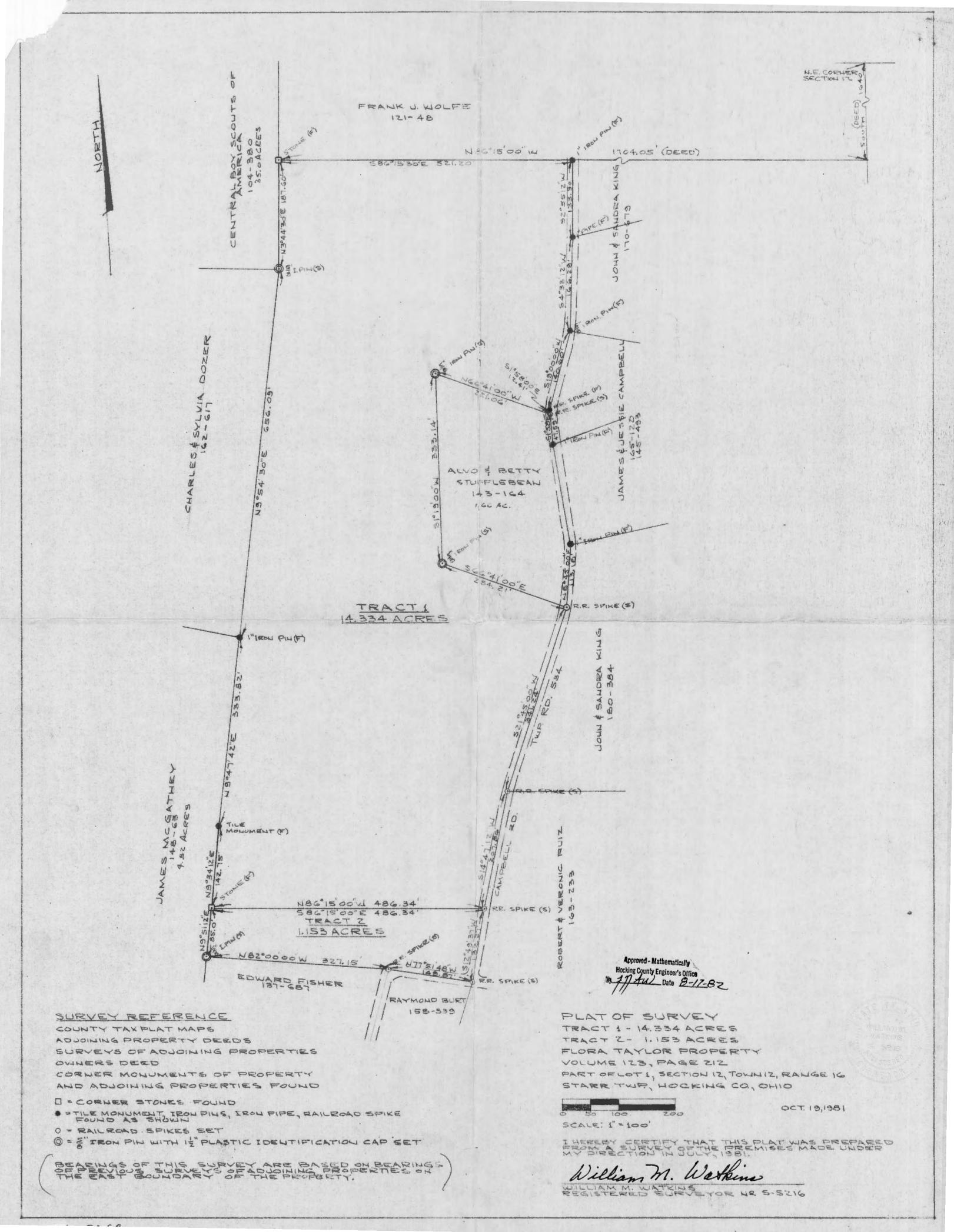
-- Page 3, 17.003 acre survey for Clarance Woods --

a 1 1/4" plastic identification cap. The above described property was surveyed by Larry P. Gerstner, Ohio Registered Surveyor No. 6344, on April 12, 1982.

Approved - Mathematically
Hocking County Engineer's Office

AURAL FA Date 4-23-82

Registered Surveyor No. 6344



# DESCRIPTION 14.334 ACRES and 1.453 ACRES FLORA TAYLOR PROPERTY

VOLUME 123, Page 212

Situated in the Township of Starr, County of Hocking, State of Ohio and being a part of Lot No. 1 in the east half of Section 12, Town 12, Range 16 more particularly described as follows:

Tract 1: Beginning at a stone found at the northwest corner of the Flora Taylor 14.33 acre tract recorded in Volume 123, Page 212 of the Hocking County Deed Records, said stone being south: 1640 feet and north 86°15'00" west 1705.05 feet, by deed, from the northeast corner of Section 12; thence south 86°15'30" east 521.20 feet to 1" iron pin found; thence south 2°55'12" west 133.90 feet to an 1" iron pipe found in the center of Starr Township Road 534 (Campbell Road); thence along the center of the Township Road the following courses:

South  $4^{\circ}33'12"$  west 166.29 feet to a 5/8" iron pin found; South  $19^{\circ}00'00"$  west 140.60 feet to a railroad spike found;

South 1°58'00" east 12.41 feet to a railroad spike set at the northeast corner of the Alvo and Betty Stufflebean 1.66 acre tract recorded in Volume 143, Page 164 of the Hocking County Deed Records, an iron pin found bearing south 1°58'00" east 47.59 feet; thence leaving the Township Road, north 66°41'00" west 221.06 feet to a 5/8" iron pin with a 1½" plastic identification cap set at the northwest corner of the Stufflebean 1.66 acre tract; thence south 1°19'00" west 333.14 feet to a 5/8" iron pin with a 1½" plastic identification cap set at the southwest corner of the Stufflebean 1.66 acre tract; thence south 66°41'00" east 234.21 feet to a railroad spike set in the center of Starr Township Road 534 (Campbell Road), the southeast corner of the Stufflebean 1.66 acre tract, a 1" iron pin found bearing north 8°45'00" east 113.18 feet; thence south 21°45'00" west along the center of the Township Road 341.24 feet to a railroad spike set; thence continuing with the center of the Township Road south 14°47'12"

west 207.86 feet to a railroad spike set; thence leaving the Township Road, north 86°15'00" west 486.34 feet to a stone found; thence north 9°34'12" east 142.75 feet to a tile monument found; thence north 9°47'42" east 333.82 feet to a 1" iron pin found at the northeast corner of the James McGathey 4.82 acre tract recorded in Volume 148, Page 63 of the Hocking County Deed Records; thence north 9°54'30" east 656.09 feet to a 5/8" iron vin with a 1½" plastic identification cap set at the southeast corner of the Central Boy Scouts of America 35.00 acre tract recorded in Volume 104, Page 380 of the Hocking County Deed Records; thence north 3°44'30" east 187.60 feet to the place of beginning and containing 14.334 acres.

Tract 2: Commencing at a stone at the northwest corner of the Flora Taylor 14.33 acre tract recorded in Volume 123. Page 212 of the Hocking County Deed Records, said stone being south 1640 and north 86°15'00" west 1704.05 feet. by deed, from the northeast corner of Section 12; thence south 3044'30" west 187.60 feet to a 5/8" iron pin with a 12" plastic identification cap; thence south 9°54'30" west 656.09 feet to a 1" iron pin found; thence south 9°47'42" west 333.82 feetto a tile monument found; thence south 9034'12" west 142.75 feet to a stone found, said stone being the place of beginning for the tract of land herein described; thence south 86°15'00" east 486.34 feet to a railroad spike set in the center of Starr Township Road 534 (Campbell Road); thence south 12049137" west along the center of the Township Road 132.27 feet to a railroad spike set; thence continuing with the center of the Township Road, north 77°51'48" west 149.87 feet to a railroad spike set; thence north  $82^{\circ}00'00''$  west 327.15 feet to a 5/8" iron pin with a  $1\frac{1}{2}$ " identification cap set; thence north 9051'12" east 85.00 feet to the place of beginning and containing 1.153 acres.

The above two described tracts are subject to all legal rights of way and easements of record.

Bearings of this survey are based on bearings of previous surveys of adjoining properties on the east boundary of the property.

This description was prepared from a survey of the premises made under my direction in July, 1981.

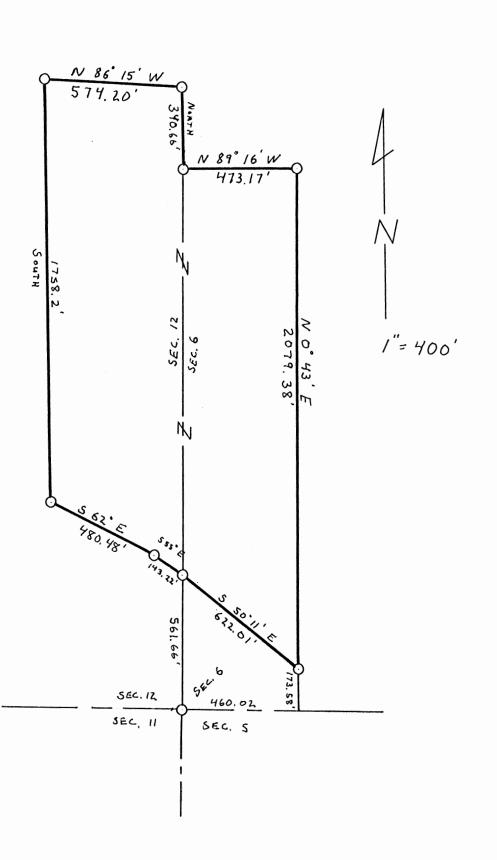
William M. Wathins
Registered Surveyor #55216

Reference: Volume 123, Page 212

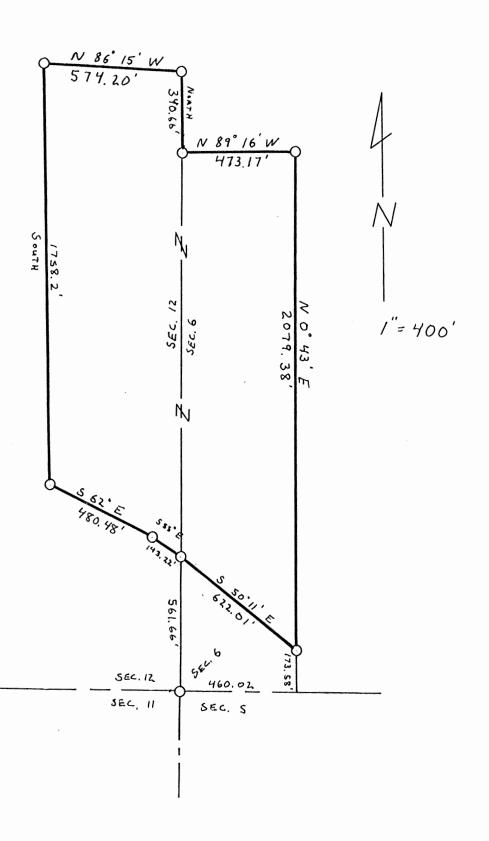
Approved - Mathematically

Booking County Engineer's Office

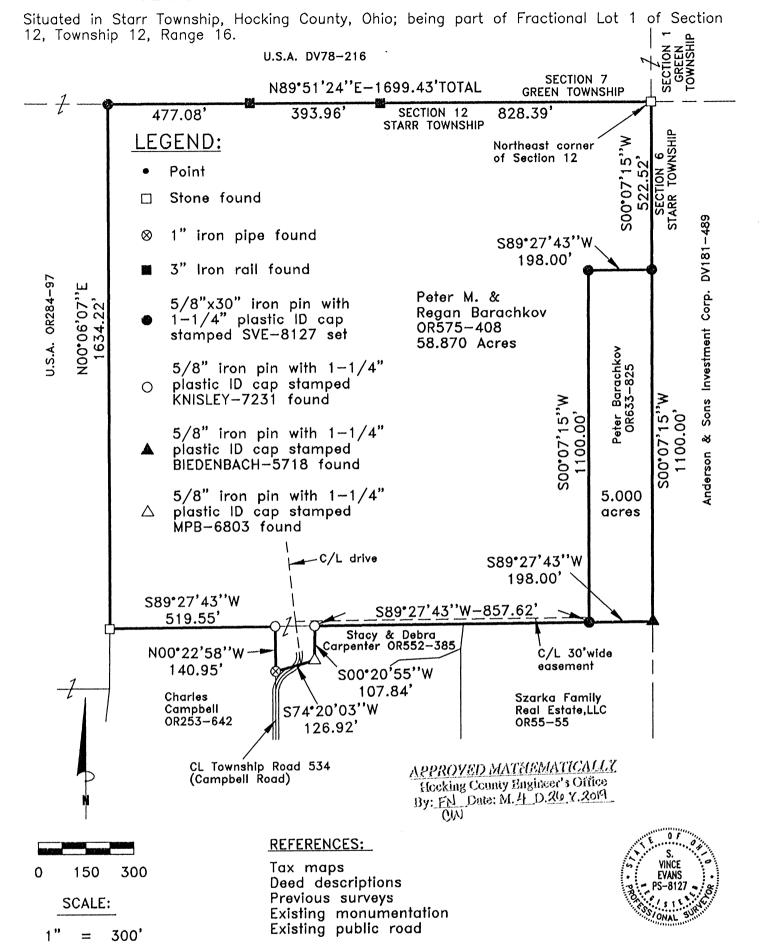
A A Awate B-17-82



45.038 Ac.



## PLAT OF A 5.000 ACRE TRACT AND A 58.870 ACRE TRACT



# REFERENCE BEARING:

The north line of Section 12 as North 89 degrees 51 minutes 24 seconds East. Bearings are based upon an assumed meridian and are to denote angles only.

# **CERTIFICATION:**

I hereby certify that an actual survey was made under my supervision of the premises shown hereon on the 5th day of April, 2019 and that the plat is a correct representation of the premises as described by said survey.

Survey by:

S. Vince Evans Surveying — S. Vince Evans P.S. 8127 64103 Woodgeard Road, Creola, Ohio 45622 Phone (740) 380-3884 FAX (740) 596-5831

# SURVEY DESCRIPTION OF A 58.870 ACRE TRACT

Situated in Starr Township, Hocking County, Ohio; being part of Fraction 1 of Section 12, Township 12, Range 16; and being more particularly described as follows:

Being all of a 60.333 acre tract as described in Volume OR575, Page 408, to Peter M. and Regan Barachkov.

Beginning at a Stone found at the Northeast corner of Section 12;

Thence with the east line of Section 12, South 00 degrees 07 minutes 15 seconds West a distance of 522.52 feet to a 5/8" iron pin set;

Thence leaving the east line of Section 12, South 89 degrees 27 minutes 43 seconds West a distance of 198.00 feet to a 5/8" iron pin set;

Thence South 00 degrees 07 minutes 15 seconds West a distance of 1100.00 feet to a 5/8" iron pin set;

Thence South 89 degrees 27 minutes 43 seconds West a distance of 857.62 feet to a 5/8" iron pin with 1-1/4" plastic ID cap stamped KNISLEY-7231 found;

Thence South 00 degrees 20 minutes 55 seconds West a distance of 107.84 feet to a 5/8" iron pin with 1-1/4" plastic ID cap stamped MPB-6803 found;

Thence South 74 degrees 20 minutes 03 seconds West a distance of 126.92 feet to a 1" iron pipe found;

Thence North 00 degrees 22 minutes 58 seconds West a distance of 140.95 feet to a 5/8" iron pin with 1-1/4" plastic ID cap stamped KNISLEY-7231 found;

Thence South 89 degrees 27 minutes 43 seconds West a distance of 519.55 feet to a Stone found;

Thence North 00 degrees 06 minutes 07 seconds East a distance of 1634.22 feet to a 5/8" iron pin set on the north line of Section 12;

Thence with the north line of Section 12, North 89 degrees 51 minutes 24 seconds East a distance of 1699.43 feet, passing 3" iron rails found at distances of 477.08 feet and 871.04 feet to the point of beginning and containing 58.870 acres, more or less, subject to any public or private easements of record.

The above 58.870 acre survey was based upon information obtained from tax maps, deed descriptions, previous surveys, existing monumentation, and an existing public road. The reference bearing for this survey is the north line of Section 12 as North 89 degrees 51 minutes 24 seconds East. Bearings are based upon an assumed meridian and are to denote angles only.

All iron pins set by this survey are 5/8" by 30" and are capped by a 1-1/4" plastic identification cap stamped "SVE-8127".

The above described property was surveyed by S. Vince Evans, Ohio Registered Surveyor No. 8127, on April 5, 2019.

S. Vince Evans, P. S. 8127

Survey by: S. Vince Evans Surveying S. Vince Evans, P. S. 8127 64103 Woodgeard Road Creola, Ohio 45622 Phone (740) 380-3884 FAX (740) 596-5831

APPROVED MATTIEMATICALLY

Flocking County Engineer's Office

By: FM Date: M. A. D. A. Y. 2019

CW

### SURVEY DESCRIPTION OF A 5.000 ACRE TRACT

Situated in Starr Township, Hocking County, Ohio; being part of Fraction 1 of Section 12, Township 12, Range 16; and being more particularly described as follows:

Being all of a 5 acre tract as described in Volume OR633, Page 825, to Peter M. Barachkov.

Commencing at a Stone found at the Northeast corner of Section 12;

Thence with the east line of Section 12, South 00 degrees 07 minutes 15 seconds West a distance of 522.52 feet to a 5/8" iron pin set and being the point of **Beginning** of the tract of land to be described;

Thence with the east line of Section 12, South 00 degrees 07 minutes 15 seconds West a distance of 1100.00 feet to a 5/8" iron pin with 1-1/4" plastic ID cap stamped BIEDENBACH-5718 found;

Thence leaving the east line of Section 12, South 89 degrees 27 minutes 43 seconds West a distance of 198.00 feet to a 5/8" iron pin set;

Thence North 00 degrees 07 minutes 15 seconds East a distance of 1100.00 feet to a 5/8" iron pin set;

Thence North 89 degrees 27 minutes 43 seconds East a distance of 198.00 feet to the point of beginning and containing 5.000 acres, more or less, subject to any public or private easements of record.

The above 5.000 acre survey was based upon information obtained from tax maps, deed descriptions, previous surveys, existing monumentation, and an existing public road. The reference bearing for this survey is the north line of Section 12 as North 89 degrees 51 minutes 24 seconds East. Bearings are based upon an assumed meridian and are to denote angles only.

All iron pins set by this survey are 5/8" by 30" and are capped by a 1-1/4" plastic identification cap stamped "SVE-8127".

The above described property was surveyed by S. Vince Evans, Ohio Registered Surveyor No. 8127, on April 5, 2019.

S. Vince Evans, P. S. 8127

Survey by: S. Vince Evans Surveying S. Vince Evans, P. S. 8127 64103 Woodgeard Road Creola, Ohio 45622 Phone (740) 380-3884

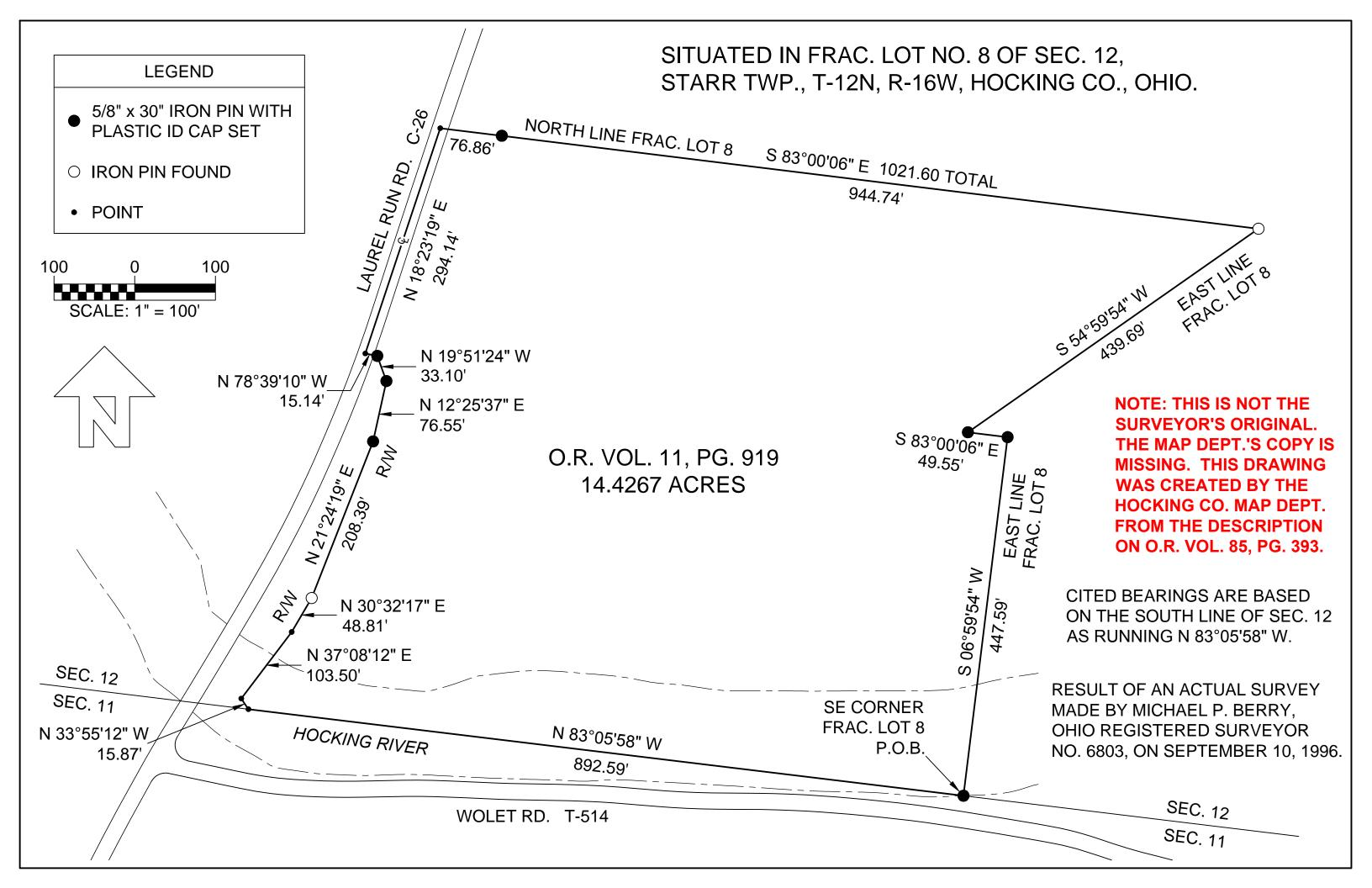
FAX (740) 596-5831

APPROYED MATHEMATICALLY

\*\*Coking County Engineer's Office

By: FN Date: M.\*\* D.20 Y.2019

ON



Being a part of the premises last transferred in Vol. 11, Pg. 919, Hocking Co. Official Records, situated in Frac. Lot No. 8 of Sec. 12, Starr Twp., T-12N, R-16W, Hocking Co., Ohio, and being more particularly described as follows:

Beginning at an iron pin set on the SE corner of said Frac. Lot No. 8;

Thence, with the south line of Sec. 12, N 83 degrees 05' 58" W a distance of 892.59 ft. to a point on the easterly right-of-way of Co. Rd. No. 26 as transferred to the Hocking Co. Commisioners in O.R. Vol. 37, Pg. 904;

Thence with said easterly right-of-way the following seven (7) courses:

- 1) N 33 degrees 55' 12" W a distance of 15.87 ft. to a point;
- 2) N 37 degrees 08' 12" E a distance of 103.50 ft. to a point;
- 3) N 30 degrees 32' 17" E a distance of 48.81 ft. to an iron pin found;
- 4) N 21 degrees 24' 19" E a distance of 208.39 ft. to an iron pin set;
- 5) N 12 degrees 25' 37" E a distance of 76.55 ft. to an iron pin set;
- 6) N 19 degrees 51' 24" W a distance of 33.10 ft. to an iron pin set;
- 7) N 78 degrees 39' 10" W a distance of 15.14 ft. to a point in the center of Co. Rd. No. 26;

Thence, with the center of said county road, N 18 degrees 23' 19" E a distance of 294.14 ft. to a point on the north line of Frac. Lot No. 8;

Thence with the north and east boundaries of said Frac. Lot No. 8 the following four (4) courses:

- 1) S 83 degrees 00' 06" E, passing an iron pin set at 76.86 ft., going a total of 1021.60 ft. to an iron pin found;
  - 2) S 54 degrees 59' 54" W a distance of 439.69 ft. to an iron pin set;
  - 3) S 83 degrees 00' 06" E a distance of 49.55 ft. to an iron pin set;
- 4) S 6 degrees 59' 54" W a distance of 447.59 ft. to the place of beginning, containing 14.4267 acres, more or less, and being subject to the right-of-way of Co. Rd. No. 26 and all valid easements.

Cited bearings are based on the south line of Sec.12 as running N 83 degrees 05' 58" W.

All iron pins described as being set are 5/8" X 30" with an attached plastic identification cap.

The above description is the result of an actual survey made by Michael P. Berry, Ohio Registered Surveyor No. 6803, on September 10, 1996.