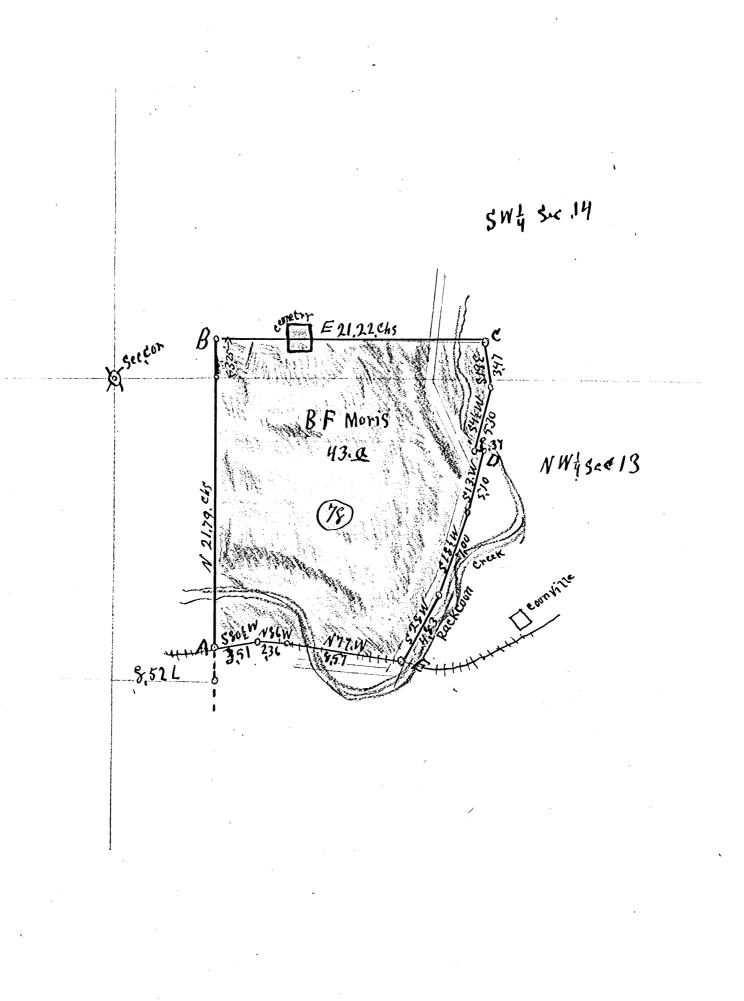


STARK (3+14

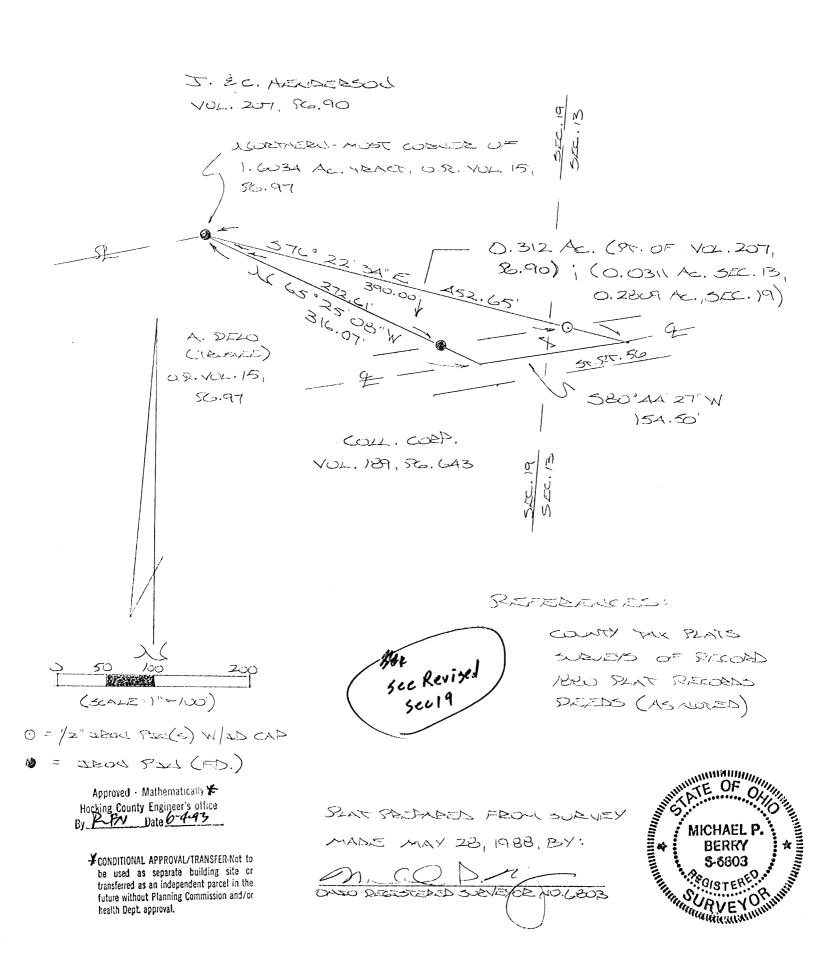


A otes to Surveys in Sec No 135 14 TP 12 RIG. Sum Ston Belging at A: in Centin of RR There to B W. oak 14 S32 W 34 kindes W. oak S' S69 E 12 links C=Elm 12" S 1.00 E 1.43 L D= Elm 24 N 18, E. 8 L Woole 40 N 23, W 30, L 18 F= centre of RR a Grc\_30. N434 & So.L Centify the foregoing to Be a true copy of Survey mod By me fm BFE Minis Jan 22, 1906 Eph Show, Surveyon FROM RECORD OF SURVEYS BOOK #1 PAGE 136+137 HOCKING COUNTY ENGINEERS OFFICE

5TARR (3+19

BESKIG A PART OF FRAC. LOT MO. 2 OF SEC. 19 AND PART OF FRAC. LOT MO. 6 OF SEC. 13, STARR TWP., T-12M, R-16W, MOCKING CO., OHJO

VORE CITED BEARENCE ARE BALLO ON A PROVIDE SUBJEY AND ARE FOR THE PETERMANNON OF ANELES ONLY.



Being a part of a tract of land last transferred in Vol. 207, Pg. 90, Hocking Co. Deed Records, situated in Frac. Lot No. 2 of Sec. 19 and in Frac. Lot No. 6 of Sec. 13, Starr Twp., T-12N, R-16W, Hocking Co., Ohio, and being more particularly described as follows:

Beginning at an iron pin found on the northern-most corner of a tract described in Official REcords Vol. 15, Pg. 97;

Thence, with a new line, S 76<sup>°</sup> 22' 34" E, passing an iron pin set at 390.00 ft., going a total distance of 452.65 ft. to a point in the center of St. Rt. 56;

Thence, with the center of said state route, S  $80^{\circ}$  44' 27" W a distance of 154.50 ft. to a point;

Thence, leaving St. Rt, 56 and with the easterly boundary of said tract described in Official Records Vol. 15, Pg, 97, N 65<sup>0</sup> 25<sup>°</sup> 08" W, passing an iron pin found at 43.46 ft., going a total distance of 316.07 ft. to the place of beginning, containing 0.0311 acre in Sec. 13 and 0.2809 acre in Sec. 19, making a total of 0.312 acre, more or less, and being subject to the right-of-way of St. Rt. 56 and all valid easements.

Cited bearings are based on a previous survey and are for the determination of angles only.

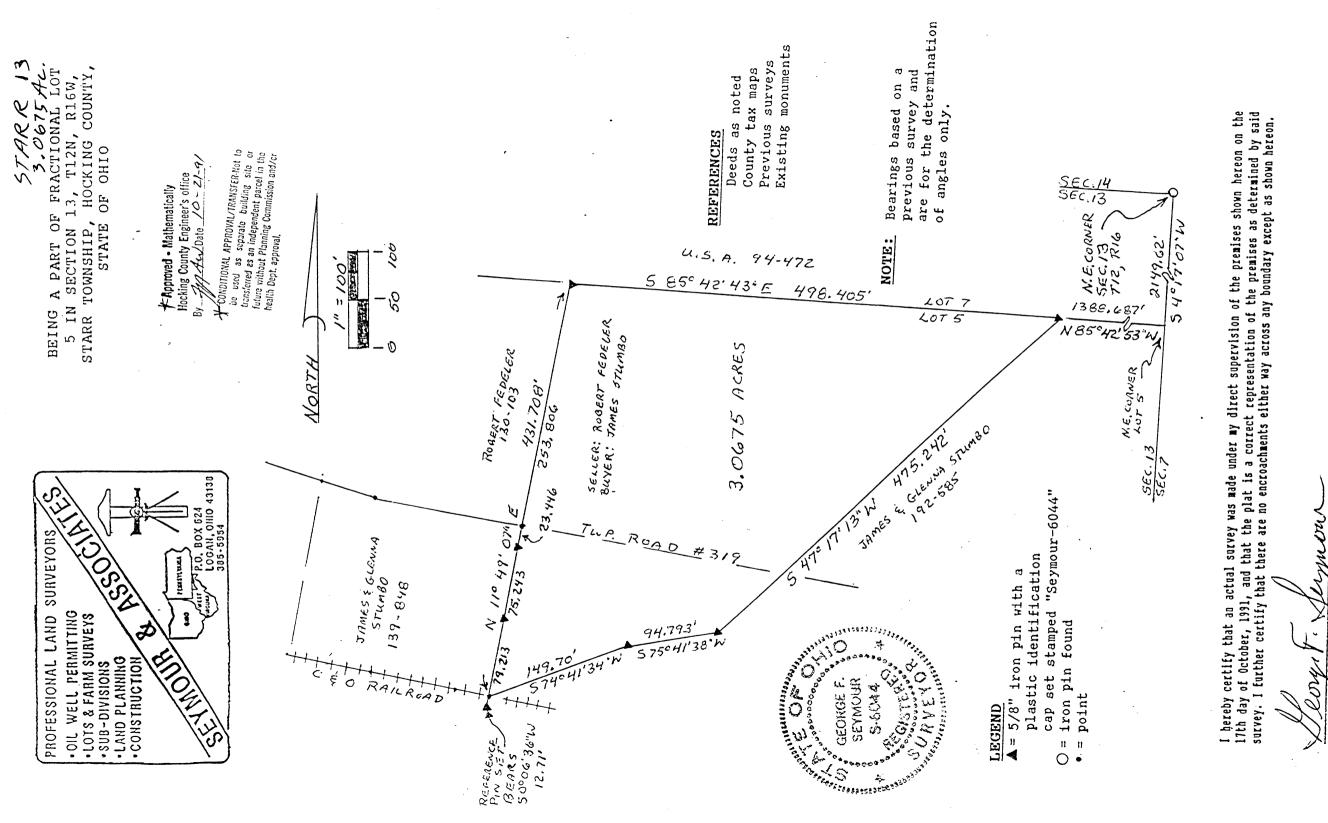
All iron pins described as being set are 1/2" X 30" with an attached plastic identification cap.

The above description is the result of an actual survey made by Michael P. Berry, Ohio Registered Surveyor NO. 6803, on May 28, 1988.

Approved - Mathematically Hocking County Engineer's office By LFN Date 6-4-93

★ CONDITIONAL APPROVAL/TRANSFER-Not to be used as separate building site or transferred as an independent parcel in the future without Planning Commission and/or health Dept. approval.

Michael P. Berry #6803



6044

PROTESSIONAL SURVEYOR NO.

#### EXHIBIT "A"

Being a part of the tract of land that is now or formerly in the name of Robert Fedeler as recorded in Deed Book 130 at page 103, Hocking County Recorder's Office, said tract being part of Fractional Lot 5 in Section 13, T12N, R16W, Starr Township, Hocking County, Ohio and more particularly described as follows:

Beginning, for reference, at an iron pin found on the northeast corner of Section 13;

Thence along the east line of said section, South 4 degrees 17 minutes 07 seconds West a distance of 2149.62 feet to a point being the northeast corner of Fractional Lot 5;

Thence leaving said section line and along the north line of Fractional Lot 5, North 85 degrees 42 minutes 53 seconds West a distance of 1388.687 feet to a 5/8" iron pin with a plastic identification cap set on the northeast corner of the grantor's 8.5 acre tract as recorded in Deed Book 130 at page 103, said corner being the principal place of beginning for the tract herein described;

Thence along the grantor's east line the following three courses:

- [1] South 47 degrees 17 minutes 13 seconds West a distance of 475.242 feet to a 5/8" iron pin with a plastic identification cap set
- [2] South 75 degrees 41 minutes 38 seconds West a distance of 94.793 feet to a 5/8" iron pin with a plastic identification cap set, and
- [3] South 74 degrees 41 minutes 34 seconds West a distance of 149.70 feet to a point being the southeast corner of a 1.0 acre tract as recorded in Deed Book 139 at page 848, said corner being referenced by a 5/8" iron pin with a plastic identification cap set which bears South 00 degree 06 minutes 36 seconds West a distance of 12.71 feet also said corner being in the center of the old C.& O. railroad right of way;

Thence along the east line of the 1.0 acre tract, North 11 degrees 49 minutes 07 seconds East, passing through 5/8" iron pins with plastic identification caps set at 79.213 feet and at 154.456 feet and crossing the center of Township Road 319 at 177.902 feet, going a total distance of 431.708 feet to a 5/8" iron pin with a plastic identification cap set on the north line of Fractional Lot 5;

Thence along said north line, South 85 degrees 42 minutes 43 seconds East a distance of 498.405 feet to the principal place of beginning, containing 3.0675 acres, more or less; and subject to the right of way of Township Road No. 319 and the right of way of the C.& O. Railroad and all easements of record.

The bearings used in the above described tract were derived from a previous survey and are for the determination of angles only.

The above described tract was surveyed by George F. Seymour, Ohio Professional Surveyor No. 6044, October 17th, 1991.

Westline originally N 8-57'E 972,26' E Originally Private Road Starr Jack son Coal Co to Carrie Jarvis Vol 95 pg 547 4.30ac Presently Twp Road measured from CC&ORR. 18 Maple 518°E 16.8' 10" Apple H25º30 N 30.4 YP COMPOSITE PLAT. LAND OWNED by 580-04'E 265,18' COONVILLE HOLINESS MISSION CHURCH AND Coonville Holiness Mission Church 1.20a. DESIRABLE SURFACE LAND Yol 110 p5 172 Routting or Surrounding Present Lands. Nota This Plats shows the Grantors Pt Lot 11, Sec 13 Starr Tup, T12 N, RIGW Hocking County Ohio. 0 conveyed land south of their south line as 210. Prepared by A.W. Seabright from Survey and Deed Record. June 27-Oct 4 1975 Scale 1=50'+ shown by the dashed line .. - 0.083a Vol99p5 224 570-15'E 205.9' dotted line ONS, Sell-Out Bearing -> N 80-09 W 169, 98' 95/547 Note: the 0.083 actract has bad closing, the location of crior cannot be determined. 580°-09'E 37.48' 7 - 4 580°-09'E 132,50' Closing was forced by changing deed course Wit, to Iron Pipe Tronfloe 70° 15'W 95.7' N190- 45 W 24 of 5# side to N 340-12-44 W 27.09' 8 Pop Trace NE4° W 18.6 Church Vol 99 pg 224 20230c N 19° 25 4 360. SW Cor Church N 48-30 F 346 534-12-44 £ 27.09 IP. NW Cor Bears N38-05 W21686 The BEGIN Point is described in Vol 95 pg 547, Desirable Parce | Surface Land 570° 15 E 95.7 Vol100pg232, and Vol 110pg 192, as follows 1-Coonville Holiness Mission Church Commencing at a stone, said stone being on the East line of Section 13 of Starr Township, Hocking County Owned by Starr Jack son Coal Co. OR N 71° 32'W 138.0' and state of Ohio, and also the northeast corner of C C.B.O. RR, Branch to Coonv. Lot 7 of soid Section; thence N84:05'W 2134. 50 ft. Mine, Presently abandoned. to a stake; thence N84-22'W 1192.8' to a point in N 71°-32'W 147.40' BEGING the center of the C&ORR, Branch to Coonville Doriginal Sellout, Starr Jackson Mine, the place of beginning of surface to be Coal Co to Carrie Jarvis 95/547-4.30 ac. OFFICE convoyod. (2) Jarvis to Sumery Dexter 430ac 100/232 (3) Dexter to Coonville Holiness Mission 10/172 1.20 ac ENGINEER'S (4) Parcel desired by Church: Het acres, 0.3278 ac more orlass. Note- Parce/(4) completly encircles the Church Tract of 0.083 ac acquired from Local #270 United Mine Workers COUNTY of Amercia by Daed Vol 99/ pg 224 All Deeds of HockingCounty, Ohio, Recorder Office, W F1/8 30312

ALBERT W. SEABRIGHT, P.E. 104 NOATH STREET LOGAN, OHIO 43138

STAR

NTY ENGINEER'S OFFICE

PARCEL OF LAND DESIRED BY COONVILLE HOLINESS MISSION CHURCH Pt. Lot 11, NW<sup>1</sup>/<sub>4</sub>, Sec. 13, Starr Twp., T12N, R16W Hocking County, Ohio

Being a parcel of land, situate Lot 11, Section 17, Starr Township, T12N, R16W, Hocking County and State of Ohio, bounded on the south by the center line of the abandoned C. & O. R. R., Branch to Coonville Mine, on the west and north by the Grantee's land and on the east by the center line of State Road Number 56, and more particularly described, in part, by reciting certain clauses given in the description for that tract of land described in Volume 95, Page 547, Hocking County Deed Record, namely: Commencing at stone on east line said Section 13, also the northeast corner Lot 7; thence North 84 degrees - 05 minutes West 2134.50 feet to a stake; thence North 84 degrees 22 minutes West 1792.80 feet to a point in the center of the C. & O. R.R. (now abandoned), for the place of beginning for the surface land herein conveyed; thence leaving said railroad and on the Grantee's east line of tract recorded in Volume 110, Page 172, said Deed Record, North 22 degrees 36 minutes East 95.70 feet to an iron pin cited in said Volume 110, Page 172 and presently witnessed by an 8-inch Poplar North 84 degrees West 18.6 feet, the southwest corner of the church North 48 degrees - 30 minutes East 54.6 feet and the iron pin at the northwest corner of the Grantee's land bears North 38 degrees - 05 minutes West 216,86 feet; thence South 80 degrees -09 minutes East (reference Volume 100, Page 232, said Deed Record) 37.48 feet to the northwest corner of a second tract of the Grantee, containing 0.083 acres, more or less, and recorded in Volume 99, Page 224, said Deed Record; thence following the five sides of said second tract but in reverse

order, excluding the 0.083 acres, more or less, from that conveyance, South 15 degrees - 45 minutes West 12.0 feet; South 34 degrees - 12 minutes - 44 seconds East 27.09 feet; South 70 degrees - 15 minutes East 95.7 feet; North 19 degrees - 25 minutes West 36.0 feet; and North 70 degrees - 15 minutes West 95.7 feet to the said northwest corner of said 0.083 acre tract; thence again with said bearing South 80 degrees - 09 minutes East 132.50 feet to a point in the center line of State Route Number 56; thence on two courses, in order, South 27 degrees - 46 minutes West 60.25 feet and South 34 degrees 38 minutes West 63.99 feet to the said center line of the abandoned railroad; thence on said center line of the abandoned railroad, North 71 degrees - 32 minutes West 147.40 feet to the place of beginning, containing 0.3278 acres, more or less, but subject to the right of way of said State Route No. 56. This description herein was prepared by Albert Seabright from survey and deed records, June 27-October 4, 1975.

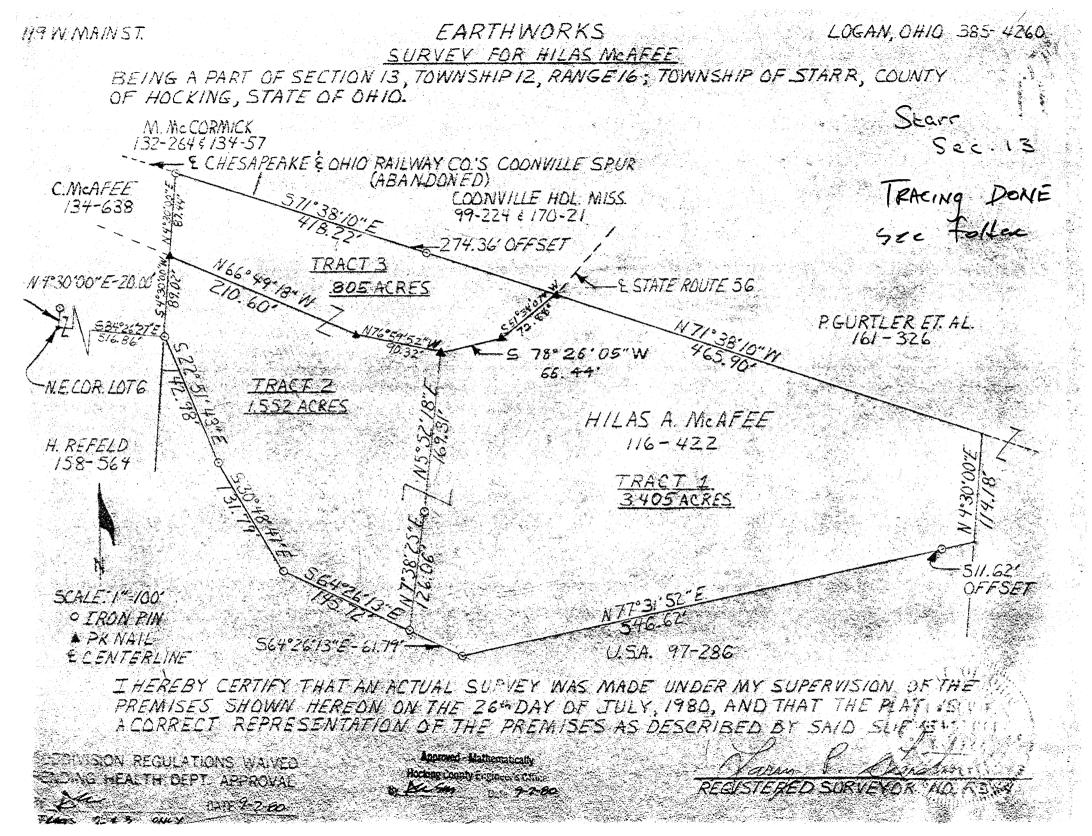
-2-

Reference Volume 95, Page 547; Volume 100, Page 232; Volume 110, Page 172; and Volume 99, Page 224.

NOTE TO ATTORNEY - No references are made for the acquisition of the coal properties and the several coal companies that have operated in the Coonville area. Note: Didn't Recieve These 3 copies Until Aug 10, 1978 But Had Been Stamps Approved Nov. 5, 1975

APFROVED ING COUNTY ENGINEER'S OFFICE

E Onginaly Private Kont Nestline crisically NO-57E 972.26 star Lack son Cool G to Carrie Jarvis Val 95 po 547 2. Scan Presently Two Road measured from & C&O R.R. 18 Topie STE 16.5' 75 Appre 125 30W 30.4 COMPOSITE PLAT LAND OWNED & 560°04'E 865.18' COONVILLE HOLINESS MISSION CHURCH DESIRABLE SURFACE LAND Caunville Holiness Mission Church 1.200. Yol 110 ps 172 Poutting or Surrounding Present Larris Ft Lot II, Sec 13 Starr Tup, TIZN, RISW Hocking County Ohio. Nota - This Plats shows the Grantors conveyed land south of their southline as Prepared by A. H. S. salaright then Survey and Dere Record Jone 27- Oct 4 1995 Seale 1250 2 shown by the doshed line . - 0.0530 46/99 pg 224 570" 15'E 205.9' dotted line · · One, Sell-Out Bearing - N 80-09 # 169.98' 95/547 Note: the 0.083 actract has bod closing, the location of error connet be determined. 580°-09237.48 3 1 580°-09'E 132.50' Closing was forced by etanging deed course Wit to bron Pipe Tran Ape HIG- 45 W 24 Ct SH side, to N 34-12-45 W 27.04 Chronich Val SI JA REA BARRA 534-12-44 HISP25 W 360. 8 Pop Tre NOG W 186 SH Cor Choras # 45 30 7 546 The Beam Pant is described in Vol 95pg 547, VI. NW Cor Bears N38-05 N21656 St 10110000232, and Vol 110,00 192, as follows 1-570-136 987 Desirable Parcel Surface Land Commencing at a stone, said stone being on the East Coonville Holmess Missico Church Converting Aron Jack and Cool Cay of line of Section 13 of Storr Township, Hockins County N 71= 32'H 138.0' and state of Ohio, and also the northeast corner of & C.B.O. R.R. Branch to Coonv BEGIN Assignces Lot ? of soid Section; thence NSA: 05 W 2134 DA. to a stake; thence MBE-22 N 17928 to a point in N 71:32'W 107.60' the center of the C&ORR Branch to Coonvalle Wonginal Sellout, Storr Jackson More the place of beginning of surface to be Cooi Co to Carris Jarvis 95/547- 430 ac. DEFUCE CONVEYED. D Jarvis to Sumery Dexter 430a. 100/232 NGREEK'S (3) Dexter to Coonville Holmess Massion 10/172 1.20 dc (4) Porcel desired by Church: Net acres, 0.3278 ac mare orders. Worm Parcel (e) completly encircles the Church Tract of 0.003 at acquired from Local 210 United Mine Workers America by Doord Vol 99/ 59 224 Deads of Hacking County Shing Recorder Office, F.1- 3000



### BARTHWORKS

119 W. Main St. Logan, Ohio 385-4260

#### DESCRIPTION OF 3.405 ACRE SURVEY FOR HILAS MCAFES

### TRACT #1

Situated in the Township of Starr, County of Hocking, and State of Ohio; being a part of Section 13, Township 12, Range 16; and being more particularly described as follows:

Commencing for reference at the Northeast Corner of Lot 6 of Section 13. Starr Township from which an iron pin bears North 4030'00" East 20.00 feet; thence South 84°26'27" East 516.86 feet to an iron pin; thence South 22°51'43" East 142.98 feet to an iron pin; thence South 30°48'47" East 131.79 feet to an iron pin; thence South 64°26'13" East 145.72 feet to an iron pin and the point of Beginning; thence continuing South 64°26'13" East 61.79 feet to an iron pin; thence North 77°31'52" East 546.62 feet to a point and passing an iron pin at 511.62 feet; thence North 4°30'00" East 114.18 feet to a point in the center of the abandoned Chesapeake and Ohio Railway Company's Coonville Spur; thence along the centerline of said Coonville Spur North 71°38'10" West 465.90 feet to a PK nail in the center of State Route 56; thence leaving said Coonville Spur and continuing along the centerline of said State Route 56 the following bearings and distances: South 51°34'07" West 72,88 feet to a PK nail and South 78°26'05" West 66.44 feet to a PK nail; thence leaving said State Route 56 South 5°52'18" West 169.31 feet to an iron pin; thence South 7°38'25" West 126.06 feet to the point of beginning, containing 3.405 acres more or less and subject to all legal highways of record.

The above described property was surveyed by Larry P. Gerstner, Ohio Registered Surveyor No. 6344, on July 26, 1980.

Approved - Mathematically Hocking County Engineer's Office By Dece Scy Date <u>9-2-80</u>

Registered Surveyor No. 6344

#### EARTHWORKS

119 W. Main St. Logan, Ohio 385-4260

### DESCRIPTION OF 1.552 ACRE SURVEY FOR HILAS MOAFEE

### TRACT #2

Situated in the Township of Starr, County of Hocking, and State of Ohio; being a part of Section 13, Township 12, Range 16; and being more particularly described as follows:

Commencing for reference at the Northeast Corner of Lot 6 of Section 13, Starr Township from which an iron pin bears North  $h^0_{,0}'00"$  East 20.00 feet; thence South  $84^0_{,26}'27"$  Bast 516.86 feet to an iron pin and the point of <u>Beginning</u>; thence South  $22^{0}51'43"$  East 142.98 feet to an iron pin; thence South  $30^{0}48'47"$  East 131.79 feet to an iron pin; thence South  $64^{0}26'13"$ Bast 145.72 feet to an iron pin; thence North  $7^{0}38'25"$  East 126.06 feet to an iron pin; thence North  $5^{0}52'18"$  East 169.31 feet to a FK nail in the center of State Route 56; thence continuing along the centerline of State Route 56 the following bearings and distances: North  $76^{0}59'52"$  West 90.32 feet to a PK nail and North  $66^{0}49'18"$  West 210.60 feet to a PK nail; thence leaving said State Route 56 South  $4^{0}30'00"$  West 89.02 feet to the point of beginning, containing 1.552 acres more or less and subject to all legal highways of record. The above described property was surveyed by Larry P. Cerstner, Ohio

Registered Surveyor No. 6344 on July 26, 1980.

au

Registered Surveyor No. 6344

Approved - Mathematically Hocking County Engineer's Office By Flor 441 Data 9-2-80

ELEDIVISION REGULATIONS WAIVED K FENDING HEALTH DEPT APPROVAL BY MAN DATE 7-2-80

#### BARTHWORKS

119 W. Main St. Logan, Ohio 385-4260

#### DESCRIPTION OF . 805 ACRE SURVEY FOR HILAS MCAFEE

#### TRACT #3

Situated in the Township of Starr, County of Hocking, and State of Ohio; being a part of Section 13, Township 12, Range 16; and being more particul æly described as follows:

Commencing for reference at the N<sup>o</sup>rtheast Corner of Lot 6 of Section 13, Starr Township from which an iron pin bears North  $4^{\circ}30'00"$  East 20.00 feet; thence South  $84^{\circ}26'27"$  East 516.86 feet to an iron pin; thence North  $4^{\circ}30'00"$ East 89.02 feet to a PK nail in the center of State Route 56 and the point of <u>Beginning</u>; thence continuing North  $4^{\circ}30'00"$  East 87.44 feet to an iron pin in the center of the abandoned Chesapeake and Ohio Railway Company's Coonville Spur; thence continuing along the centerline of said Coonville Spur South  $71^{\circ}38'10"$  East 418.22 feet to a PK nail in the center of State Route 56 and passing an iron pin at 274.36 feet; thence leaving said Coonville Spur and continuing along the centerline of said State Route 56 the following bearings and distances: South  $51^{\circ}34'07"$  West 72.88 feet to a PK nail, South  $78^{\circ}26'05"$ West 66.44 feet to a PK nail, North  $76^{\circ}59'52"$  West 90.32 feet to a PK nail and North  $66^{\circ}49'18"$  West 210.60 feet to the point of beginning, containing .805 acres more or less and subject to all legal highways of record.

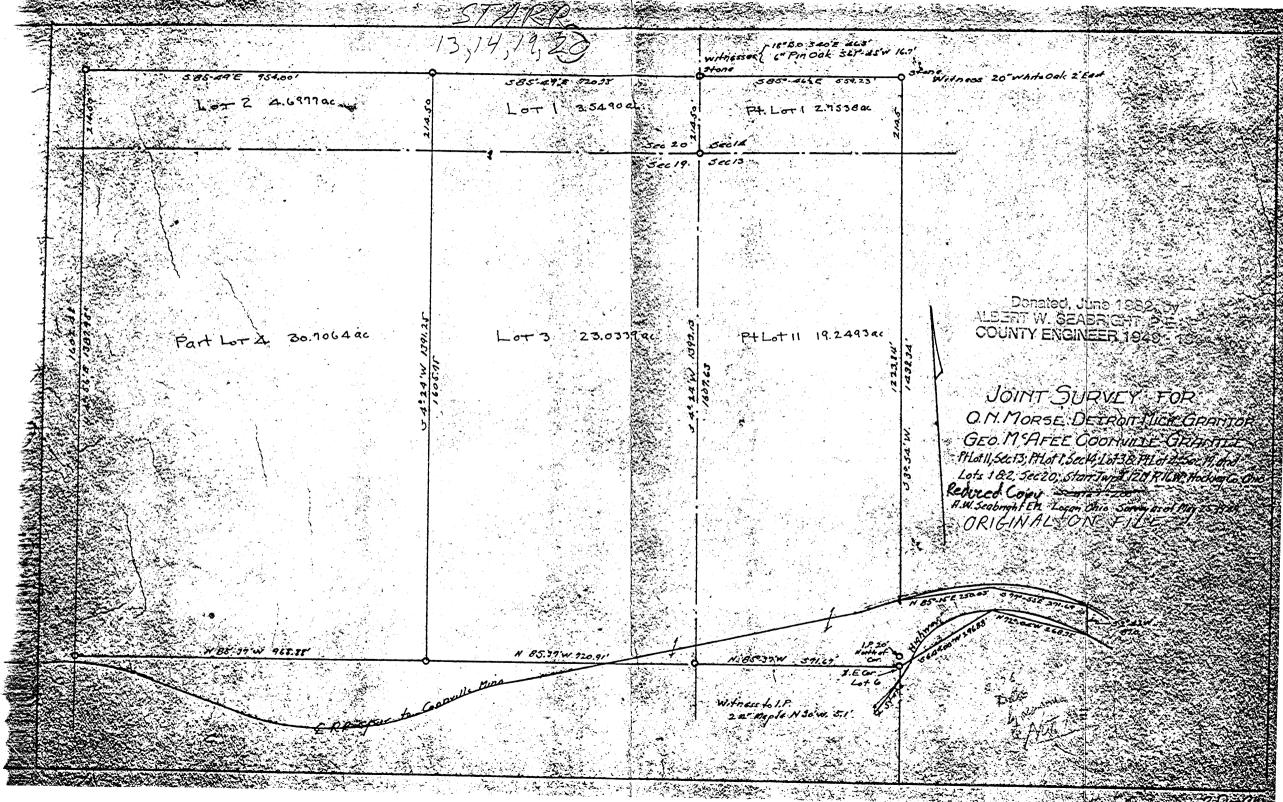
The above described property was surveyed by Larry P. Gerstner, Ohio Registered Surveyor No. 6344, on July 26, 1980.

Registered/Surveyor

Approved - Mathematically LOGAN-HOCKING COUNTY Hocking County Engineer's Office HEALTH DEPT.

APPROVED

SUDDIVISION REGULATIONS WAIVED



1314, 19 20

### OTTO N. MORSE TO GEO. MCAFER

Pt. Lot 11, Sec. 13, Pt. Lot 1, Sec. 14, Lot 3 and Pt. Lot 4, Sec. 19; and Lots 1 and 2, Sec. 20, Starr Township, Hocking County, Ohio

Being part Lot 11, in Section 13, part Lot 1, in Section 14, Lot 3 and Pt. Lot 4, Section 19, and Lots 1 and 2 in Section 20, all in Starr Township, TlaN, RIGW, Hocking County and State of Ohio, and more particularly described as: Beginning at a stone set at the Northwest corner of said Lot 1 in Section 14, an 18" Black Oak bears South 40° East 46.5 feet, and a 6" Pin Oak bears South 61° - 45' West 16.7 feets thence on the North line of said Lot 1 in Section 14, South 83°- 46}. East 559.33 feet to a stone, a 20" White Oak bears Rast 2 feet; thence South 3°- 57" West 1438.34 feet and crossing the section line at 214.5 feet, to the center line of the R.R. spur track to Coonville mine; thence with the said center line of the spur track the two following courses; North 85° - 15' Rast 250.03 feet, and South 77° - 55' East 271.69 feet; thence South 2° - 42' Weat 87.0 feet to the center line of the State Highway; thence with the center line of said State Highway, the long chord of which is North 72\* - 04' West 268.79 feet; thence diagonally scross the North half of said State Highway, South 64" - 00' West 296.88 feet to the Northeast corner of Lot 6 in said Section 13, an iron pin bears North 3" - 57' East 20 feet, said iron pin witnessed as follows: a 24" Maple bears North 30" West 5.1 feet; thence on the North Line of said Lot 6, North 85" \* 37' West 571.67 feet to the West line of said Section 13, and the Southwest corner of said Lot 11; thence continuing with said bearing North 89° - 37' West 720.91 feet to the Southwest corner of said Lot 3 in Section 19; thence again continuing with said bearing North 85" - 37' West 968.88 feet to the West line of said Lot 4; thence on the West line of said Lot 4, North 4" - 56' East 1387.98 feet to the Northwest corner of said Lot 4, and a point on the South line of said Section 20; thence continuing with said bearing North 4\* - 56' East 214.50 feet to the Northwest corner of said Lot 2 in Section 20; thence on the North line of said Lot 2, South 85° - 49' East 954.00 feet to the Northwest corner of said Lot 1 in Section 20; thence on the North line of said Lot 1 in Section 20, South 85° - 49' East 720.73 feet to the Northeast corner of said Lot 1 in Section 20, and the place of beginning, containing 2.7938 Acres in Part Lot 1 in Section 14, and 19.2493 Acres in Part Lot 11 in Section 13, and 23.0339 Acres in Lot 3 and 30.7064 Acres in Part Lot 4, both lots in Section 19, and 4.6977 Acres in Lot 2 and 3.3490 Acres in Lot 1, both lots in Section 20, and containing in all 83.9901 Acres.

Donated, June 1982, by June 1982, by June 1982, by June 1982, p.c.

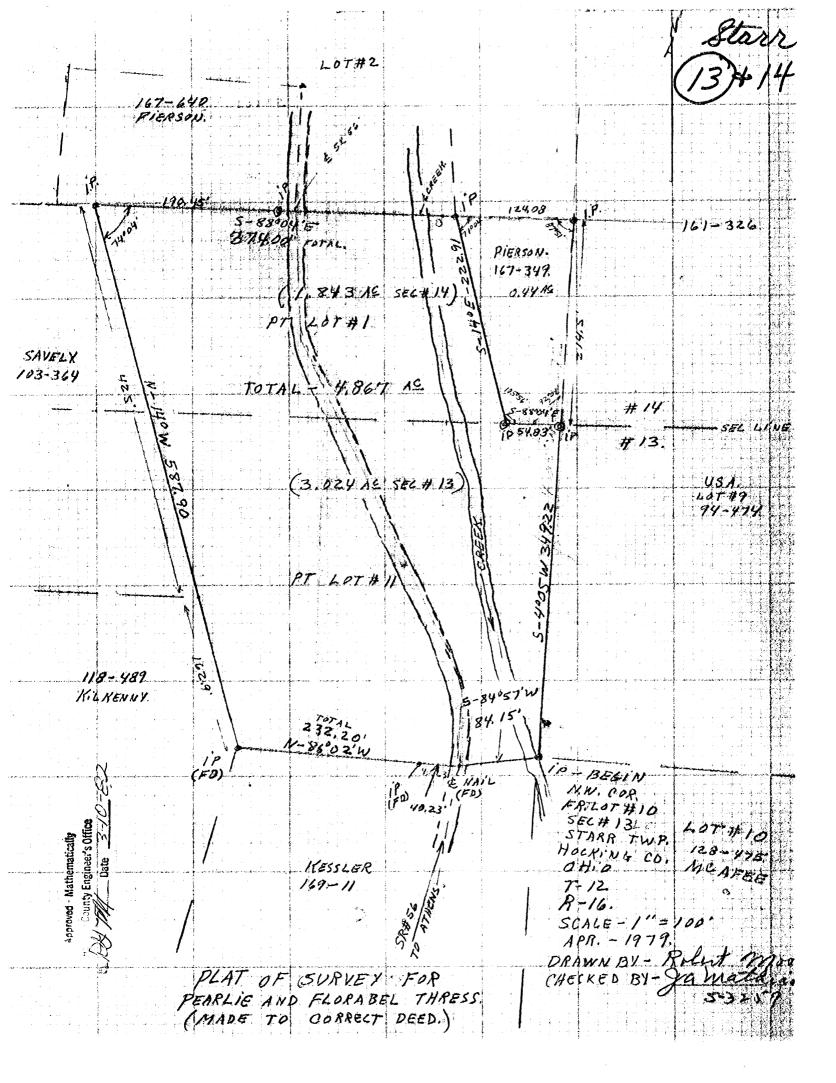
指令规则

RESIDUE B. F. MORSE LAND Section 13, Stary Twp. O. N. Morse, Admr.

Sector Bellevier

Being a part of Lot 5, Section 13, Starr Township, Hooking County, Ohio, and State of Ohio, and further described as follows: Beginning at the Northwest corner of Lot 3 in said Section 13; thence South 16.18 chains to the South Line, said Lot 5; thence. with said South line, West 29.08 chains to the East line of Lot 6 in said Section 13; thence with said East line, North 46.67 chains to the Northeast corner of said Lot 6, said corner being in the public highway; thence North 64" - 00" East 296.88 feet to the center of said public highway; thence with the center line of said public highway, South 72° - 04! East 268.75 fest to the land of Amy McAfee as recorded in Volume 63, Page 497, Hocking County Recorder's Office; thence with the lines on the South side of said land of Amy McAfee, South 23° East 314 fost; South 31° East 100 fest; South 65° East 200 fest; and North 70\* East 500 fest to the West line of Lot 7 in said Section 13; thence with said West line South 7.61 chains to the North line of the land of John Edgar and wife as recorded in Volume 64, Page 150, said Recorder's Office; thence with the Edgar lines, West .85 chains, Bouth 18.70 chains, and East 9 chains to the place of beginning, containing 101.88 Acres, more or less, excepting all right of ways of legal highways.

> Donated, June 1982, by MEERT W. SEABRIGHT, P.E. COUNTY ENGINEER 1940



Description of Survey for Pearlie and Florabel Thress. Survey made to correct Deed.

Being a part of Fractional Lot 11, Section 13, and Fractional Lot 1, Section 14, Township 12, Range 16, Starr Township, Hocking County, Ohio and described as follows; Beginning at the Northwest corner of Fractional Lot 10, Section 13, Township 12, Range 16 an iron pin; thence South 84 degrees 57 minutes West 84.15 feet to a nail in the Center of State Route 56; thence North 86 degrees 02 minutes West 232.20 feet to an iron pin; thence North 14 degrees West 587.9 feet to an iron pin; thence South 88 degrees 04 minutes East 374 feet to an iron pin; thence South 14 degrees East 222.91 feet to an iron pin; thence with the Section line between Section 13 and 14, South 88 degrees 04 minutes East 54.83 feet to an iron pin; thence South 4 degrees 05 minutes West 349.22 feet to the place of beginning containing 4.867 Acres more or less; that part in Section 13 Lot 11 3.024 Acres & that part in Section 14 Lot 1 1.843 Acres; Also being subject to all Legal Highways.

> Survey by Robert Moore. Survey Checked by J.A.Mathias S.- 003259. May 1, 1979.

Approved - Mathematically Hocking County Engineer's Office

**GEORGE F. SEYMOUR & ASSOCIATES** Phone: 614/385-6150 Engineering, Surveying & Mapping Service P.O. Box 26 **1013 West Hunter Street** Logan, Ohio 43138 N 83º 14'23" W 232.69' 0-40.23'---£ 5. R. 56 1. 46554 ACRES 90 11:37 71° 10'E 228.17 ŝ M 0 1086. NORTH = 50' = IRON PIN STONE ON EAST LINE OF SECTION 13 AT The = NAIL N.E. CORNER OF Lot #7 WEST 3622.96' Ŕ TIZN, RIGW PART OF SECTION 13, TIZN, RIGW, STARR TWP., HOCKING CO., OHIO SURVEYED by Neorge E Seymonic 3-11-74 REGISTERED SURVEYSE NO. 6044 APPROVED HOCKING COUNTY ENGINEERS OFFICE LOGAN, OHIO 43138 MAR 1 3 1974

STARR

P.O. Box 26

GEORGE F. SEYMOUR & ASSOCIATES Engineering, Surveying & Mapping Service 1013 West Hunter Street Logan, Ohio 43138

Phone: 614/385-6150

Being a part of Lot No. 11 in Section 13, T12N, R16W, Starr Township, Hocking County, Ohio and more particularly described as follows:

Beginning at an iron pin on the north line of a 3.1910 acre tract as described in a deed recorded in Volume 144 at page 89, Hocking County Recorder's Office, said pin being North 1086.03 feet and West 3622.96 feet of a stone on the east line of Section 13, T12N, R16W, at the Northeast corner of Lot No. 7; thence with the north line of said 3.1910 acre tract South 71 degrees 10 minutes East 228.17 feet to a nail in the center of S.R. 56; thence with the center of S.R. 56 North 29 degrees 00 minutes 37 seconds East 94.06 feet to a nail; thence North 90 degrees 11 minutes 37 seconds East 199.06 feet to a nail nail; thence leaving said road and with an existing fence North 83 degrees 14 minutes 23 seconds West, passing an iron pin at 40.23 feet, and going a total distance of 232.69 feet to an iron pin; thence South 15 degrees West 240.70 feet to the place of beginning, containing 1.46554 acres, more or less, subject to all legal highways.

The above described tract was surveyed by George F. Seymour, Registered Surveyor No. 6044, March 11, 1974.

ENGINEERS OFFICE LOGAN, OHIO 43138

MAR 1 3 1974

R.G.

STARR 13

**GEORGE F. SEYMOUR & ASSOCIATES** P.O. Box 26 Engineering, Surveying & Mapping Service Phone: 614/385-6150 **1013 West Hunter Street** Logan, Ohio 43138 I.P. AT S.W. CORNER OF SARUIS'S 1.5 ACRE TRACT Y 010 **S**. 1086.03. 228.11 3.1910 ACRES STONE ON EAST LINE OF SECTION 13 AT THE N.E. CORNER Lot#7 TIZN, RIGW ഗ STARR TWP. 29000 Hocking Co. 651.92 & Twp. Rd. \$ S.R. 56 1028 1"=100 0 = IRON PIN = NAIL SURVERED by Server F. Seymon 7-3-73 Registered Schwerce # 60.14 48°19'23"h approv HOCKING COUNTY

HOCKING COUNTY ENGINEERS OFFICE LOGAN, OHIO 43138 JUL 5 1973 R. G. Being a part of Lot. No. 11 in Section 13, T12N, R16W, Starr Township, Hocking County, Ohio and more particularly described as follows:

Beginning at an iron pin at the Southwest corner of a 1.5 acre tract as described in a deed recorded in Volume 124 at page 235, Hocking County Recorder's Office, said pin being North 1086.03 feet and West 3622.96 feet of a stone on the east line of Section 13, T12N, R16W, at the Northeast corner of Lot No. 7; thence with the south line of said 1.5 acre tract South 71° 10' East 228.17 feet to a point in the center of S. R. 56; thence with the center of S. R. 56 South 29° 00' 37" West 651.92 feet to a nail; thence leaving said S.R. 56 and with the center of Township Road No.  $\frac{1000}{319}$  North 48° 19' 23" West 70.37 feet to a nail; thence continuing with said Township Road No. 319 the following four courses North 10° 25' 57" East 250.84 feet to a nail North 22° 55' 03" West 147.65 feet to a nail, North 12° 09' 38" West 101.56 feet to a nail, and North 1° 55' 08" East 147.07 feet to a point; thence leaving said township road no.  $\frac{1000}{319}$  South 80° East 184.10 feet to the place of beginning containing 3.1910 acres, more or less, and subject to all legal highways.

The above described tract was surveyed by George F. Seymour, Registered Surveyor No. 6044, July 3, 1973.

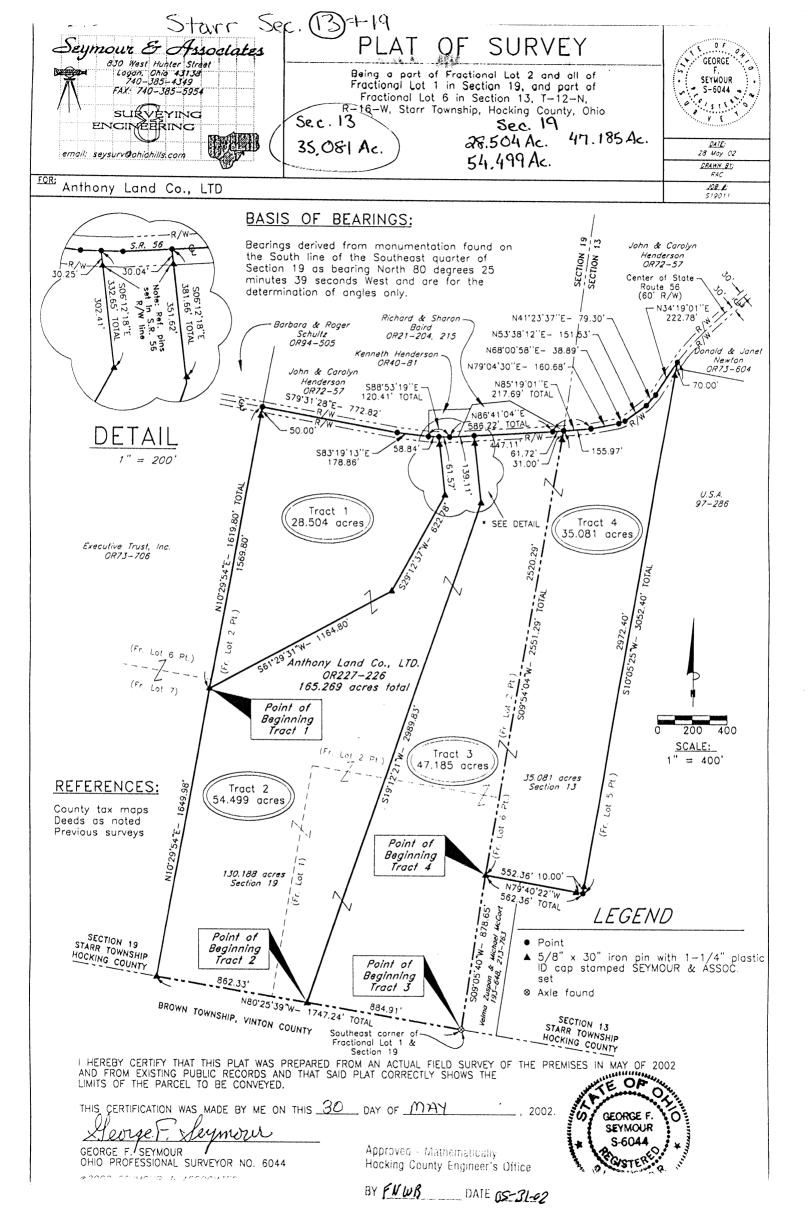
ynour longe J. Al

approved HOCKING COUNTY ENGINEERS OFFICE LOGAN, OHIO 43138

1973

JUL 5

R.G.



## EXHIBIT "A" TRACT I – 28.504 ACRES

Being a part of the tract of land that is now or formerly in the name of Anthony Land Company, Ltd., as recorded in Official Record 227 at page 226, Hocking County Recorder's Office, said tract being part of Fractional Lot 2, Section 19, T12N, R16W, Starr Township, Hocking County, State of Ohio, and being more particularly described as follows:

Beginning for reference at an axle found on the Southeast corner of Section 19, T12N, R16W;

Thence along the South line of Section 19, North 80 degrees 25 minutes 39 seconds West a distance of 1,747.24 feet to a 5/8" X 30" iron pin with a plastic identification cap set;

Thence leaving the South line of Section 19, and along the West line of Fractional Lot 2, North 10 degrees 29 minutes 54 seconds East, a distance of 1,649.98 feet to a 5/8" X 30" iron pin with a plastic identification cap set for the principle place of beginning of the tract herein described;

Thence along the West line Fractional Lot 2, North 10 degrees 29 minutes 54 seconds East, passing through a  $5/8" \times 30"$  iron pin with a plastic identification cap set at 1,569.80 feet, going a total distance of 1,619.80 feet to a point in the center of State Route 56;

Thence leaving the West line of Fractional Lot 2, and along the center of State Route 56, the following three courses:

- 1. South 79 degrees 31 minutes 28 seconds East a distance of 772.82 feet to a point;
- 2. South 83 degrees 19 minutes 13 seconds East a distance of 178.86 feet to a point, and;
- 3. South 88 degrees 53 minutes 19 seconds East a distance of 58.84 feet to a point;

Thence leaving the center of State Route 56, South 06 degrees 12 minutes 18 seconds East, passing through a  $5/8" \times 30"$  iron pin with a plastic identification cap set in the South right-of-way line of State Route 56 at 30.25 feet, going a total distance of 332.65 feet to a  $5/8" \times 30"$  iron pin with a plastic identification cap set;

Thence South 29 degrees 12 minutes 37 seconds West a distance of 622.78 feet to a 5/8" X 30" iron pin with a plastic identification cap set;

Thence South 61 degrees 29 minutes 31 seconds West a distance of 1,164.80 feet to the principle place of beginning, containing 28.504 acres, more or less, and subject to the right-of-way of State Route 56 and all easements of record.

All 5/8" X 30" iron pins with plastic identification caps set are stamped "Seymour & Associates".

The bearings used in the above described tract were derived from monumentation found on the South line of the Southeast quarter of Section 19 as bearing, North 80 degrees 25 minutes 39 seconds West and are for the determination of angles only.

The above described tract was surveyed by George F. Seymour, Ohio Professional Surveyor No. 6044, in May of 2002.

Rophiston - Le program Hocking County I spears in Arthur

FN WD 05-31-02

## EXHIBIT "A" TRACT II – 54.499 ACRES

Being a part of the tract of land that is now or formerly in the name of Anthony Land Company, Ltd., as recorded in Official Record 227 at page 226, Hocking County Recorder's Office, said tract being part of Fractional Lot 2 and a part of Fractional Lot 1, Section 19, T12N, R16W, Starr Township, Hocking County, State of Ohio, and being more particularly described as follows:

Beginning at a 5/8" X 30" iron pin with a plastic identification cap set on the South line of Section 19, T12N, R16W, from which an axle found on the Southeast corner of Section 19 bears, South 80 degrees 25 minutes 39 seconds East a distance of 884.91 feet;

Thence along the South line of Section 19, North 80 degrees 25 minutes 39 seconds West a distance of 862.33 feet to a 5/8" X 30" iron pin with a plastic identification cap set;

Thence leaving the South line of Section 19, and along the West line of Fractional Lot 2, North 10 degrees 29 minutes 54 seconds East, a distance of 1,649.98 feet to a 5/8" X 30" iron pin with a plastic identification cap set;

Thence leaving the West line Fractional Lot 2, North 61 degrees 29 minutes 31 seconds East a distance of 1,164.80 feet to a 5/8" X 30" iron pin with a plastic identification cap set;

Thence North 29 degrees 12 minutes 37 seconds East a distance of 622.78 feet to a 5/8" X 30" iron pin with a plastic identification cap set;

Thence North 06 degrees 12 minutes 18 seconds West, passing through a  $5/8" \times 30"$  iron pin with a plastic identification cap set in the South right-of-way line of State Route 56 at 302.41 feet, going a total distance of 332.65 feet to a point in the center of State Route 56;

Thence along the center of State Route 56, the following two courses:

- 1. South 88 degrees 53 minutes 19 seconds East a distance of 61.57 feet to a point, and;
- 2. North 86 degrees 41 minutes 04 seconds East a distance of 139.11 feet to a point;

Thence leaving the center of said road, South 06 degrees 12 minutes 18 seconds East, passing through a  $5/8" \times 30"$  iron pin with a plastic identification cap set in the South right-of-way line of State Route 56 at 30.04 feet, going a total distance of 381.66 feet to a  $5/8" \times 30"$  iron pin with a plastic identification cap set;

Thence South 19 degrees 12 minutes 21 seconds West a distance of 2,989.83 feet to the point of beginning containing 54.499 acres, more or less, and subject to the right-of-way of State Route 56 and all easements of record.

All 5/8" X 30" iron pins with plastic identification caps set are stamped "Seymour & Associates".

The bearings used in the above described tract were derived from monumentation found on the South line of the Southeast quarter of Section 19 as bearing, North 80 degrees 25 minutes 39 seconds West and are for the determination of angles only.

The above described tract was surveyed by George F. Seymour, Ohio Professional Surveyor No. 6044, in May of 2002.

FNWB 05-31-02

Seymour & Associates 830 W. Hunter St. Logan, Ohio 43138 (740) 385-4349

## EXHIBIT "A" TRACT III -- 47.185 ACRES

Being a part of the tract of land that is now or formerly in the name of Anthony Land Company, Ltd., as recorded in Official Record 227 at page 226, Hocking County Recorder's Office, said tract being part of Fractional Lot 2 and a part of Fractional Lot 1, Section 19, T12N, R16W, Starr Township, Hocking County, State of Ohio, and being more particularly described as follows:

Beginning at an axle found on the Southeast corner of Section 19, T12N, R16W;

Thence along the South line of Section 19, North 80 degrees 25 minutes 39 seconds West a distance of 884.91 feet to a 5/8" X 30" iron pin with a plastic identification cap set;

Thence leaving the South line of Section 19, North 19 degrees 12 minutes 21 seconds East a distance of 2,989.83 feet to a 5/8" X 30" iron pin with a plastic identification cap set;

Thence North 06 degrees 12 minutes 18 seconds West, passing through a  $5/8" \times 30"$  iron pin with a plastic identification cap set in the South right-of-way line of State Route 56 at 351.62 feet, going a total distance of 381.66 to a point in the center of State Route 56;

Thence along the center of State Route 56, the following two courses:

- 1. North 86 degrees 41 minutes 04 seconds East a distance of 447.11 feet to a point, and;
- 2. North 85 degrees 19 minutes 01 second East a distance of 61.72 feet to a point on the East line of Section 19;

Thence leaving the center of said road, and along the East line of Section 19, South 09 degrees 54 minutes 04 seconds West, passing through a  $5/8" \times 30"$  iron pin with a plastic identification cap set in the South right-of-way line of State Route 56 at 31.00 feet, going a total distance of 2,551.29 feet to a  $5/8" \times 30"$  iron pin with a plastic identification cap set;

Thence continuing along the East line of Section 19, South 09 degrees 05 minutes 40 seconds West a distance of 878.65 feet to the point of beginning containing 47.185 acres, more or less, and subject to the right-of-way of State Route 56 and all easements of record.

All 5/8" X 30" iron pins with plastic identification caps set are stamped "Seymour & Associates".

The bearings used in the above described tract were derived from monumentation found on the South line of the Southeast quarter of Section 19 as bearing, North 80 degrees 25 minutes 39 seconds West and are for the determination of angles only.

The above described tract was surveyed by George F. Seymour, Ohio Professional Surveyor No. 6044, in May of 2002.

40265 tooking C. Un FNUB

05-31-02

Seymour & Associates 830 W. Hunter St. Logan, Ohio 43138 (740) 385-4349

## EXHIBIT "A" TRACT IV – 35.081 ACRES

Being a part of the tract of land that is now or formerly in the name of Anthony Land Company, Ltd., as recorded in Official Record 227 at page 226, Hocking County Recorder's Office, said tract being part of Fractional Lot 6, Section 13, T12N, R16W, Starr Township, Hocking County, State of Ohio, and being more particularly described as follows:

Beginning at a 5/8" X 30" iron pin with a plastic identification cap set on the West line of Section 13, T12N, R16W, from which an axle found on the Southeast corner of Section 19 bears, South 09 degrees 05 minutes 40 seconds West a distance of 878.65 feet;

Thence along the West line of Section 13, North 09 degrees 54 minutes 04 seconds East, passing through a  $5/8" \times 30"$  iron pin with a plastic identification cap set in the South right-of-way line of State Route 56 at 2,520.29 feet, going a total distance of 2,551.29 feet to a point in the center of State Route 56;

Thence leaving the West line of Section 13, and along the center of State Route 56, the following six courses:

- 1. North 85 degrees 19 minutes 01 second East a distance of 155.97 feet to a point;
- 2. North 79 degrees 04 minutes 30 seconds East a distance of 160.68 feet to a point;
- 3. North 68 degrees 00 minutes 58 seconds East a distance of 38.89 feet to a point;
- 4. North 53 degrees 38 minutes 12 seconds East a distance of 151.53 feet to a point;
- 5. North 41 degrees 23 minutes 37 seconds East a distance of 79.30 feet to a point, and;
- 6. North 34 degrees 19 minutes 01 second a distance of 222.78 feet to a point;

Thence leaving the center of said road, South 10 degrees 05 minutes 25 seconds West, passing through  $5/8" \times 30"$  iron pins with a plastic identification caps set at 70.00 feet and 3,042.40 feet, going a total distance of 3,052.40 feet to a point;

Thence North 79 degrees 40 minutes 22 seconds West passing through a 5/8" X 30" iron pin with a plastic identification cap set at 10.00 feet, going a total distance of 562.36 feet to the point of beginning containing 35.081 acres, more or less, and subject to the right-of-way of State Route 56 and all easements of record.

All 5/8" X 30" iron pins with plastic identification caps set are stamped "Seymour & Associates".

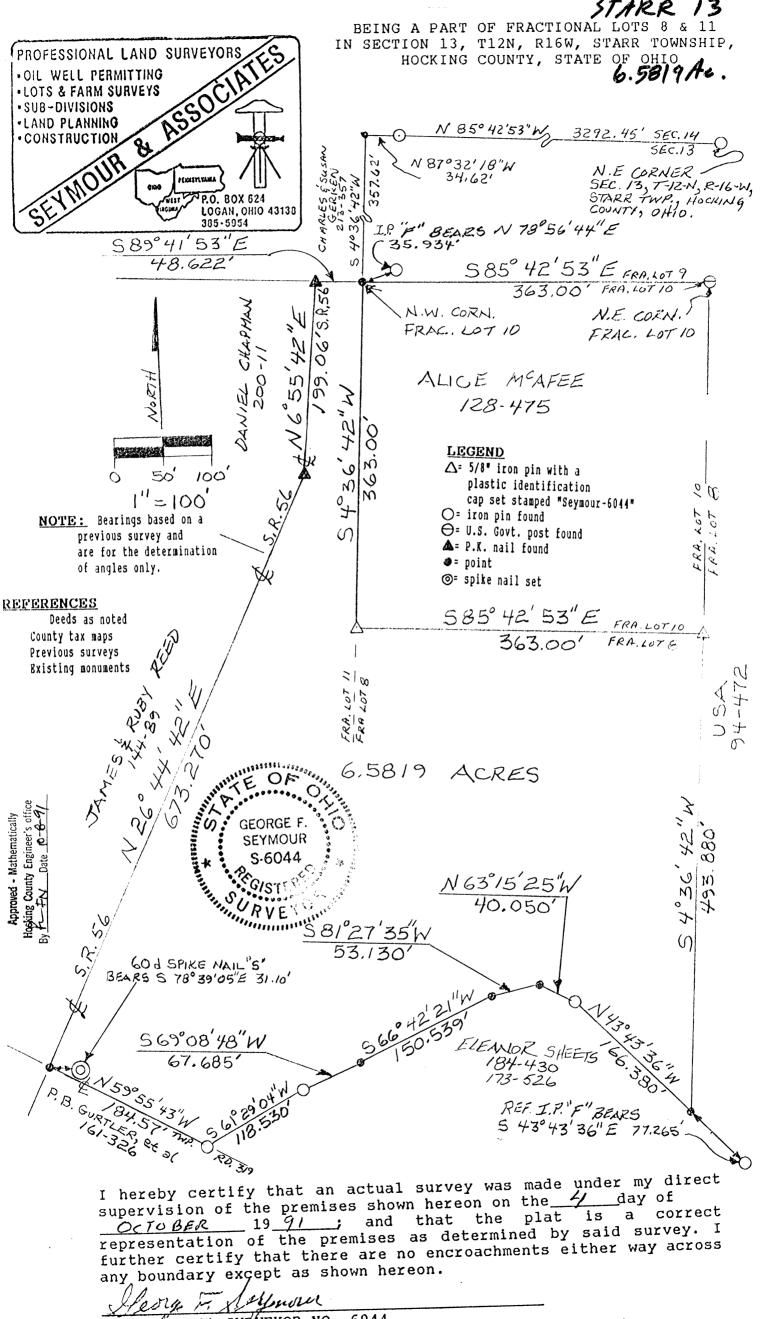
The bearings used in the above described tract were derived from monumentation found on the South line of the Southeast quarter of Section 19 as bearing, North 80 degrees 25 minutes 39 seconds West and are for the determination of angles only.

The above described tract was surveyed by George F. Seymour, Ohio Professional Surveyor No. 6044, in May of 2002.

FNWB

05-31-02

830 W. Hunter St. Logan, Ohio 43138 (740) 385-4349 830 W. Seymour & Associates



PROFESSIONAL SURVEYOR NO. 6044

#### EXHIBIT "A"

Being a part of the tract of land that is now or formerly in the name of Pauline Gurtler, et al. as recorded in Deed Book 161 at page 326, Hocking County Recorder's Office, said tract being part of Fractional Lots 8 & 11 in Section 13, T12N, R16W, Starr Township, Hocking County, Ohio and more particularly described as follows:

Beginning, for reference, at an iron pin found on the northeast corner of Section 13;

Thence along the north line of said section, North 85 degrees 42 minutes 53 seconds West a distance of 3292.45 feet to an iron pin found;

Thence continuing along said north line, North 87 degrees 32 minutes 18 seconds West a distance of 34.62 feet to a point;

Thence leaving said north line, South 4 degrees 36 minutes 42 seconds West a distance of 357.62 feet to a point being the northwest corner of Fractional Lot 10, said corner point being referenced by an iron pin found which bears North 78 degrees 56 minutes 44 seconds East a distance of 35.934 feet and said corner point also being referenced by a U.S. government post found on the northeast corner of Fractional Lot 10 which bears South 85 degrees 42 minutes 53 seconds East a distance of 363.00 feet said corner point being the principal place of beginning for the tract herein described;

Thence along the west line of Fractional Lot 10, South 4 degrees 36 minutes 42 seconds West a distance of 363.00 feet to a 5/8" iron pin with a plastic identification cap set on the southwest corner of said fractional lot;

Thence along the south line of Fractional Lot 10, South 85 degrees 42 minutes 53 seconds East a distance of 363.00 feet to a 5/8" iron pin with a plastic identification cap set on the southeast corner of said fractional lot on the east line of the grantor's property;

Thence along said east line, South 4 degrees 36 minutes 42 seconds West a distance of 493.880 feet to a point on the north line of a 3.055 acre tract as recorded in Deed Book 184 at page 430 and Deed Book 173 at page 526, said point also being referenced by an iron pin found which bears South 43 degrees 43 minutes 36 seconds East a distance of 77.265 feet;

Thence along said north line the following six courses:

- [1] North 43 degrees 43 minutes 36 seconds West a distance of 166.380 feet to an iron pin found;
- [2] North 63 degrees 15 minutes 25 seconds West a distance of 40.050 feet to a point;
- [3] South 81 degrees 27 minutes 35 seconds West a distance of 53.130 feet to a point;

### EXHIBIT "A" (cont. from page 1)

- [4] South 66 degrees 42 minutes 21 seconds West a distance of 150.539 feet to a point;
- [5] South 69 degrees 08 minutes 48 seconds West a distance of 67.685 feet to an iron pin found; and,
- [6] South 61 degrees 29 minutes 04 seconds West a distance of 118.530 feet to an iron pin found in the center of Township Road No. 319;

Thence leaving said north line, North 59 degrees 55 minutes 43 seconds West a distance of 184.57 feet to a point in the center of State Route #56, said point being referenced by a spike nail set which bears South 78 degrees 39 minutes 05 seconds East a distance of 31.10 feet;

Thence along the center of State Route #56 the following two courses:

- [1] North 26 degrees 44 minutes 42 seconds East a distance of 673.270 feet to a P.K. nail found; and,
- [2] North 6 degrees 55 minutes 42 seconds East a distance of 199.06 feet to a P.K. nail found on the grantor's north line;


Thence leaving the center of said state route and along the grantor's north line, South 89 degrees 41 minutes 53 seconds East a distance of 48.622 feet to the principal place of beginning, containing 6.5819 acres, more or less, and subject to the right of way of State Route No. 56, Township Road No. 319 and all easements of record.

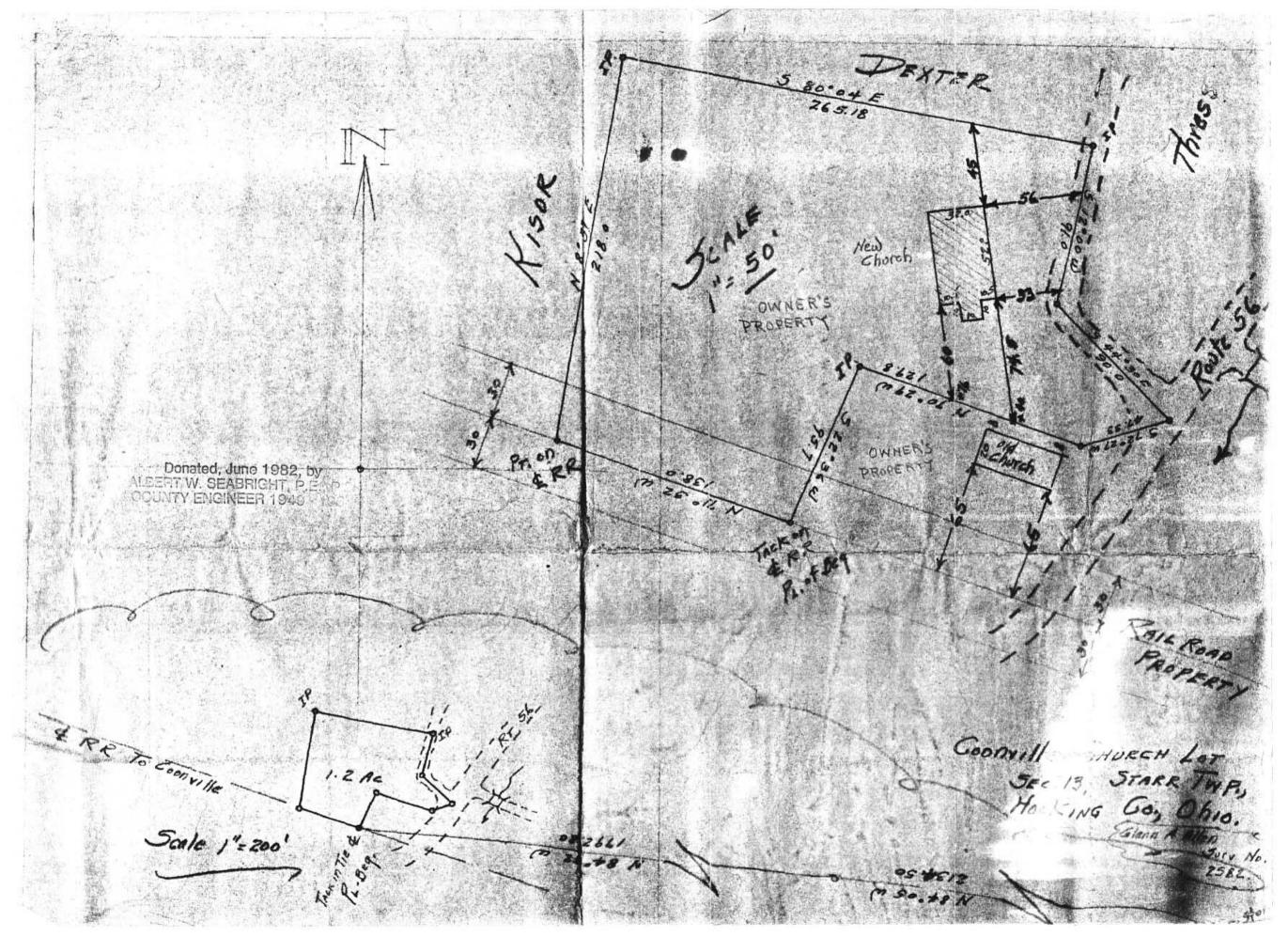
The bearings used in the above described tract were derived from a previous survey and are for the determination of angles only.

The above described tract was surveyed by George F. Seymour, Ohio Professional Surveyor No. 6044, October 4th, 1991.

Approved • Mathematically Hocking County Engineer's office By\_F-FN\_Date 10-8-91

page 2 of 2





STAR R

PARCEL OF LAND DESIRED BY COONVILLE HOLINESS MISSION CHURCH Pt. Lot 11, NW4, Sec. 13, Starr Twp., T12N, R16W Hocking County, Ohio

Being a parcel of land, situate Lot 11, Section 17, Starr Township, T12N, R16W, Hocking County and State of Ohio, bounded on the south by the center line of the abandoned C. & O. R. R., Branch to Coonville Mine, on the west and north by the Grantee's land and on the east by the center line of State Road Number 56, and more particularly described, in part, by reciting certain clauses given in the description for that tract of land described in Volume 95, Page 547, Hocking County Deed Record, namely: Commencing at stone on east line said Section 13, also the northeast corner Lot 7; thence North 84 degrees - 05 minutes West 2134.50 feet to a stake; thence North 84 degrees -22 minutes West 1792.80 feet to a point in the center of the C. & O. R.R. (now abandoned), for the place of beginning for the surface land herein conveyed; thence leaving said railroad and on the Grantee's east line of tract recorded in Volume 110, Page 172, said Deed Record, North 22 degrees -36 minutes East 95.70 feet to an iron pin cited in said Volume 110, Page 172, and presently witnessed by an 8-inch Poplar North 84 degrees West 18.6 feet, the southwest corner of the church North 48 degrees - 30 minutes East 54.6 feet and the iron pin at the northwest corner of the Grantee's land bears North 38 degrees - 05 minutes West 216.86 feet; thence South 80 degrees -09 minutes East (reference Volume 100, Page 232, said Deed Record) 37.48 feet to the northwest corner of a second tract of the Grantee, containing 0.083 acres, more or less, and recorded in Volume 99, Page 224, said Deed Record; thence following the five sides of said second tract but in any

order, excluding the 0.083 acres, more or less, from that conveyance, South 15 degrees - 45 minutes West 12.0 feet; South 34 degrees - 12 minutes - 44 seconds East 27.09 feet; South 70 degrees - 15 minutes East 95.7 feet; North 19 degrees - 25 minutes West 36.0 feet; and North 70 degrees - 15 minutes West 95.7 feet to the said northwest corner of said 0.083 acre tract; thence again with said bearing South 80 degrees - 09 minutes East 132.50 feet to a point in the center line of State Route Number 56; thence on two courses, in order, South 27 degrees - 46 minutes West 60.25 feet and South 34 degrees -38 minutes West 63.99 feet to the said center line of the abandoned railroad; thence on said center line of the abandoned railroad, North 71 degrees - 32 minutes West 147.40 feet to the place of beginning, containing 0.3278 acres, more or less, but subject to the right of way of said State Route No. 56.

This description herein was prepared by Albert Seabright from survey and deed records, June 27-October 4, 1975.

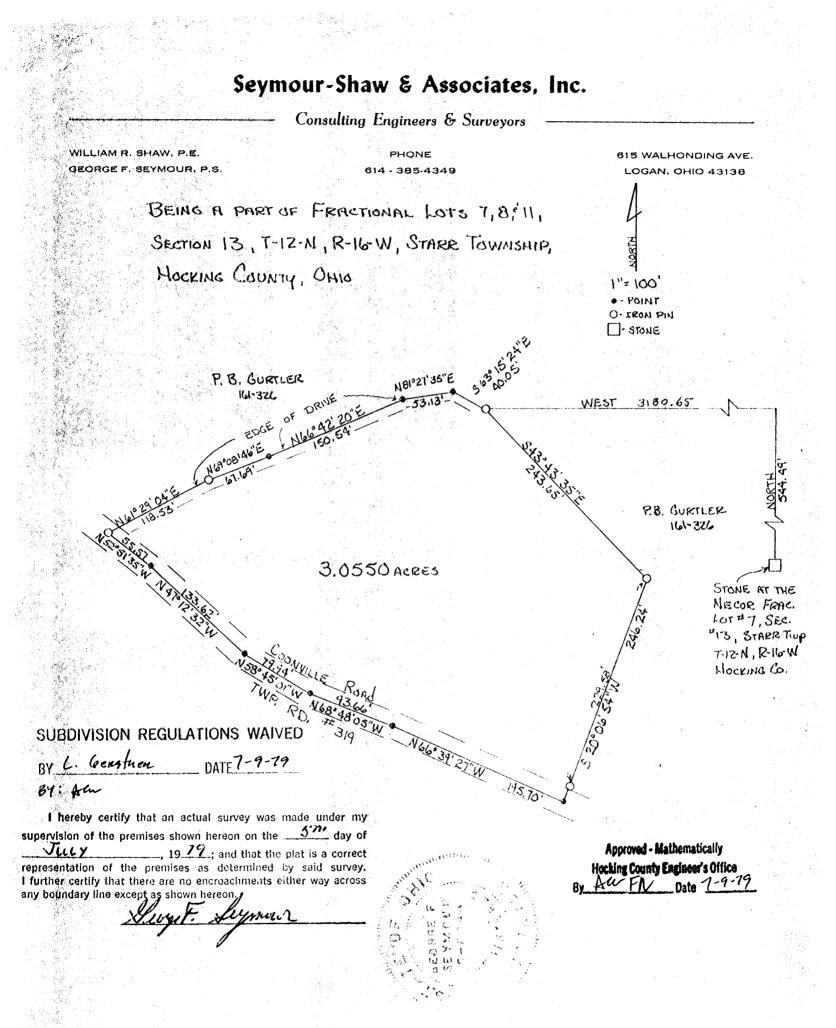
Reference Volume 95, Page 547; Volume 100, Page 232; Volume 110, Page 172; and Volume 99, Page 224.

NOTE TO ATTORNEY - No references are made for the acquisition of the coal properties and the several coal companies that have operated in the Coonville area.

> Donated, June 1982, by KLEERT W. SEABRIGHT, P.E., P COUNTY ENGINEER 1949 - 100

---2---

- 1



# Seymour-Shaw & Associates, Inc.

Consulting Engineers & Surveyors

WILLIAM R. SHAW, P.E.

PHONE 614 - 385-4349 615 WALHONDING AVE. LOGAN, OHIO 43138

Starr Sec. 13

Description of Survey for Pauline Gurtler

Being a part of Fractional Lots 7, 8 and 11 situate in Section 13, T12N, R16W, Starr Township, Hocking County, State of Ohio, and more particularly described as follows:

Beginning, for reference at the stone marking the northeast corner of Fractional Lot 7 situate in Section 13;

Thence with the east line of said section, North a distance of 544.49 feet to a point;

Thence leaving said section line, West a distance of 3180.65 feet to a 5/8" iron pin, said iron pin being the principal place of beginning of the tract herein described;

Thence South 43° 43' 35" East a distance of 243.65 feet to a 5/8" iron pin;

Thence South 20° 06' 54" West, passing through a 5/8" iron pin set at 229.58 feet, going a total distance of 246.24 feet to a point in the center of Township Road 319;

Thence with the center of said road the following five courses:

(1) North 66° 39' 27" West a distance of 195.70 feet to a point, (2) North 68° 48' 05" West a distance of 93.66 feet to a point, (3) North 58° 45' 01" West a distance of 79.94 feet to a point, (4) North 47° 12' 32" West a distance of 133.62 feet to a point, (5) North 52° 51' 35" West a distance of 55.57 feet to a 5/8" iron pin;

Thence leaving the center of Township Road 319 and with the north line of an existing driveway the following five courses:

(1) North 61° 29' 04" East a distance of 118.53 feet to a 5/8" iron pin,

(2) North 69° 08' 46" East a distance of 67.69 feet to a point,
(3) North 66° 42' 20" East a distance of 150.54 feet to a point,
(4) North 81° 27' 35" East a distance of 53.13 feet to a point,
(5) South 63° 15' 24" East a distance of 40.05 feet to the principal place of beginning, containing 3.055 acres, more or less, subject to the right of way of Township Road 319 and all easements of record.

The above described tract was surveyed by George F. Seymour, Ohio Registered Surveyor No. 6044, July 5, 1979.

Nevy F Suymour

Approved - Mathematically Hocking County Engineer's Office By Accor Fill Date 7-9-79

Ey: Am

A CONTRACTOR REQUILATIONS MADE

ш. BEING A PART OF FRAC LOT NO. 2 OF SEC. 19 AND PART OF FRAC. LOT NO. 6 OF SEC. 13, STARR TWP., 19 7.4350 Au T-124, R-KW, HOCKING CO., OHIO NOTE CITED BEARINGS WERE ARBITRARING ASSIGNED AND ARE FOR THE DETERMENTATION OF ANGLES ONLY. C.A. MCAFEE VOL. 134, 96.638 (IP(F) BEARS NE COR. FRAC. LOT NO.6 N3:58 34:E 20.00 OF SEC. 13, STARE TWP. 585° 35' 24'E FT. FROM COR.) T-12N R-16W C. EO. RATIROND 122.92 82° 24' 04 694.50 A27.38 LB2'38'09'E 66.16 LAE COR. FRAC. LOTZ 5 53°58'34"W OF SEE. 19) 35.12 1175 21 ORE 155.49 12. A369 Ac. (TOTAL) 529" AA' 27.W (PT. OF VOL. 189, PG. 643) 5m7 (5.0019 Ac., SEC. 13) 222.78 (7. 4350 Ac., SEC. 19) 15536° 49'03 W 79.30 5 549" 03" 38 W A08.38 55. 55. 19.54 151.53 3-79° 03' 12"W 563" 26 24" W 25 316.07. 08 43.41 38.8A A. ED. DELO J.W. 574'29'56 W 100 VOL. 200, 96.338 MENDERSON 160.68 SCALE - 1"= 100" VOL. 205. 580° 44' 27 W O = 1/2" JEON PINCE) W/ID CAP F6.153 2.17.69 · = JRON PIN (FD.) COLL CORP. VOL. 189, PE.643 on I ARRED DERLARE THAT THIS PLAT IS A TEUE AND REFERENCES: ACCURATE REPRESENTATION OF THE PREVISES SHOWS COUNTY TAX PLATS MEDEON AS DETERMENTED BY AN ACTUAL SURVEY 1880 PLAT RECORDS Approved - Mathematically MADE UNDER MY DIRECT SUPERVISION ON THE PATLROAD R/W PLANE ing County Engineer's office Date 07-08 28th DAY OF MAY, 1988. SURVEYS OF RECORD DEEDS (AS MODED) Pas ONSO RECISTERED SURVEYOR 10. 6803 AICHAEL BERRY

-



### DESCRIPTION OF SURVEY FOR JOHN HENDERSON

Being a part of Frac. Lot No. 2 of Sec. 19 and part of Frac. Lot No. 6 of Sec. 13, Starr Twp., T-12N, R-16W, Hocking Co., Ohio, and being more particularly described as follows:

Beginning at an iron pin set on the NE corner of said Frac. Lot No. 6 of Sec. 13, said pin being referenced by an iron pin found which bears N  $3^{\circ}$  58' 34" E a distance of 20.00 ft.;

Thence, S 3<sup>0</sup> 58' 34" W a distance of 35.12 ft. to a point in the center of St. Rt. No. 56;

Thence, with the center of said State Route the following six (6) courses:

1) S  $29^{\circ}$  44' 27" W a distance of 222.78 ft. to a point;

2) S 36<sup>0</sup> 49' 03" W a distance of 79.30 ft. to a point;

3) S 49<sup>0</sup> 03' 38" W a distance of 151.53 ft. to a point;

4) S 63<sup>0</sup> 26' 24" W a distance of 38.89 ft. to a point;

5) S 74<sup>o</sup> 29' 56" W a distance of 160.68 ft. to a point;

6) S 80<sup>o</sup> 44' 27" W a distance of 217.69 ft. to the eastern-most corner of a 2.041 acre tract described in Vol. 200, Pg. 338;

Thence, leaving said St. Rt. No. 56 and with the northerly boundary of said 2.041 acre tract the following two (2) courses:

- N 65<sup>o</sup> 25' 08" W, passing an iron pin found at 43.46 ft., going a total distance of 316.07 ft. to an iron pin found;
- S 79<sup>o</sup> 03' 12" W a distance of 408.38 ft. to an iron pin found on the west line of said Frac. Lot No. 2 of Sec. 19;

Thence, with said west line, N 5<sup>0</sup> 19' 28" E a distance of 383.44 ft. to an iron pin set on the southerly line of the C. & O. railroad right-of-way, said pin being 25.0 ft. right of centerline Sta. 39+00.91;

Thence, with a series of chords along said south R/W line the following three (3) courses:

1) N 75<sup>0</sup> 21' 09" E a distance of 155.49 ft. to an iron pin set;

2) N 82<sup>0</sup> 24' 09" E a distance of 427.38 ft. to an iron pin set;

3) N 82° 38' 09" E a distance of 66.16 ft. to an iron pin set on the north line of said Frac. Lot No. 2;

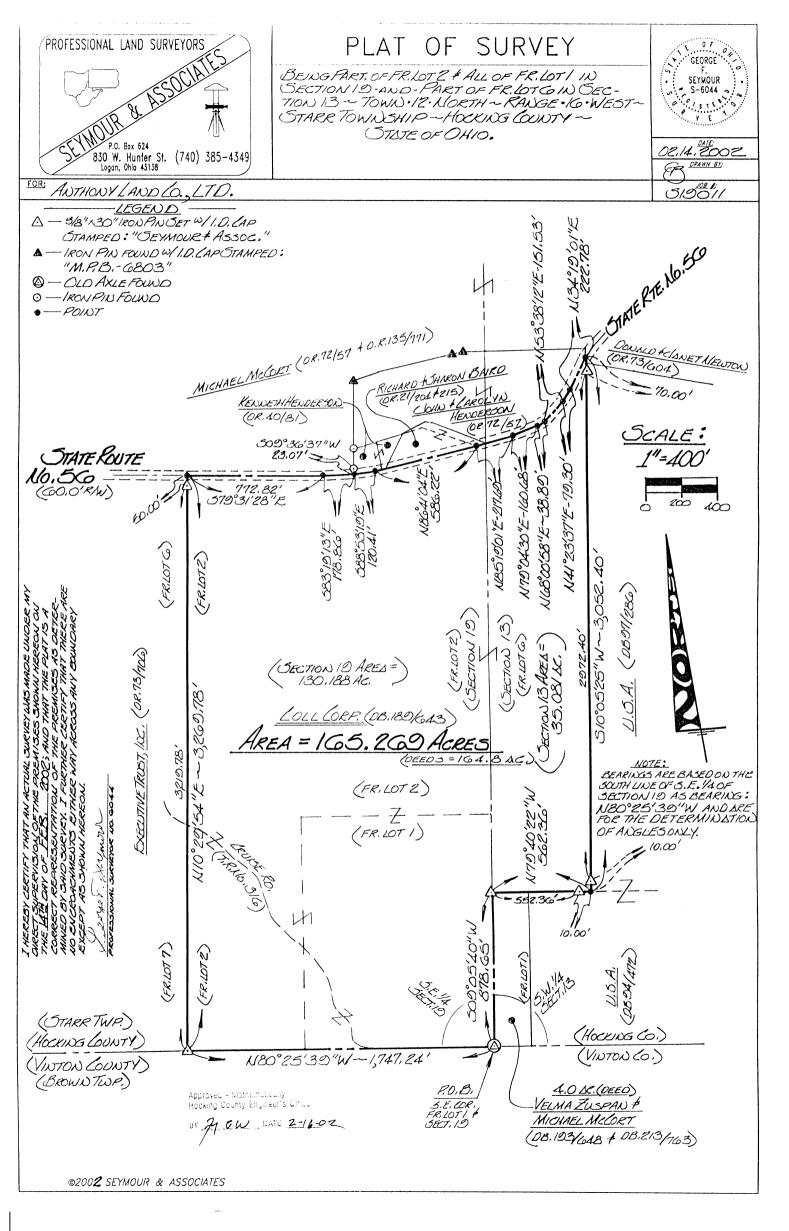
Thence, with the north lines of Frac Lots No. 2 & No. 6, S 85° 35' 24" E, passing the NE corner of Frac. Lot No. 2 at 122.92 ft., going a total distance of 694.59 ft. to the place of beginning, containing 7.4350 acres in Sec. 19 and 5.0019 acres in Sec. 13, making a total of 12.4369 acres, more or less, and being subject to the right-of-way of St. Rt. No. 56 and all valid easements. Cited bearings were arbitrarily assigned and are for the determination of angles only.

All Iron pins described as being set are  $1/2" \ge 30"$  with an attached plastic identification cap.

The above description is the result of an actual survey made by Michael P. Berry, Ohio Registered Surveyor No. 6803, on May 28, 1988.

#6803 Michael P. Berry

Approved - Mathematically Reciping County Engineer's office By \_\_\_\_\_\_ Dute 67.08



## EXHIBIT "A" 165.269 ACRE TRACT

Being all of the tract of land that is now or formerly in the name of Coll Corporation, as recorded in Deed Book 189 at page 643, Hocking County Recorder's Office, said tract being part of Fractional Lot 2, all of Fractional Lot 1 in Section 19, and part of Fractional Lot 6 in Section 13, T12N, R16W, Starr Township, Hocking County, State of Ohio, and being more particularly described as follows:

Beginning at an old axle found and taken to be the Southeast corner of Fractional Lot 1 and the Southeast corner of Section 19, T12N, R16W, and on the County line between Hocking and Vinton Counties;

Thence along the South line of Section 19, the Hocking and Vinton County line, and the Grantor's South line, North 80 degrees 25 minutes 39 seconds West a distance of 1,747.24 feet to a 5/8" X 30" iron pin with a plastic identification cap set on the Southwest corner of Fractional Lot 2;

Thence leaving the South line of Section 19, and along the West line of Fractional Lot 2, North 10 degrees 29 minutes 54 seconds East, passing through a  $5/8" \times 30"$  iron pin with a plastic identification cap set at 3,219.78 feet, going a total distance of 3,269.78 feet to a point in the center of State Route 56;

Thence along the center of State Route 56, the following ten courses:

- 1. South 79 degrees 31 minutes 28 seconds East a distance of 772.82 feet to a point;
- 2. South 83 degrees 19 minutes 13 seconds East a distance of 178.86 feet to a point from which an iron pin found bears, North 09 degrees 36 minutes 37 seconds East a distance of 23.07 feet;
- 3. South 88 degrees 53 minutes 19 seconds East a distance of 120.41 feet to a point;
- 4. North 86 degrees 41 minutes 04 seconds East a distance of 586.22 feet to a point;
- 5. North 85 degrees 19 minutes 01 second East, crossing into Section 13, going a total distance of 217.69 feet to a point;
- 6. North 79 degrees 04 minutes 30 seconds East a distance of 160.68 feet to a point;
- 7. North 68 degrees 00 minutes 58 seconds East a distance of 38.89 feet to a point;
- 8. North 53 degrees 38 minutes 12 seconds East a distance of 151.53 feet to a point;
- 9. North 41 degrees 23 minutes 37 seconds East a distance of 79.30 feet to a point, and:
- 10. North 34 degrees 19 minutes 01 second East a distance of 222.78 feet to a point;

Thence leaving the center of State Route 56, South 10 minutes 05 minutes 25 seconds West, passing through  $5/8" \times 30"$  iron pins with a plastic identification caps set at 70.00 feet and 3,042.40 feet, going a total distance of 3,052.40 feet to a point;

Thence North 79 degrees 40 minutes 22 seconds West passing through a  $5/8" \times 30"$  iron pin with a plastic identification cap set at 10.00 feet, going a total distance of 562.36 feet to a  $5/8" \times 30"$  iron pin with a plastic identification cap set on the West line of Section 13;

Thence along the West line of Section 13, South 09 degrees 05 minutes 40 seconds West a distance of 878.65 feet to the point of beginning containing 35.081 acres in Section 13 and 130.188 acres in Section 19 making a total of 165.269 acres, more or less, and subject to the right-of-way of Cruise Road, Township Road 316, State Route 56 and all easements of record.

All 5/8" X 30" iron pins with plastic identification caps set are stamped "Seymour & Associates".

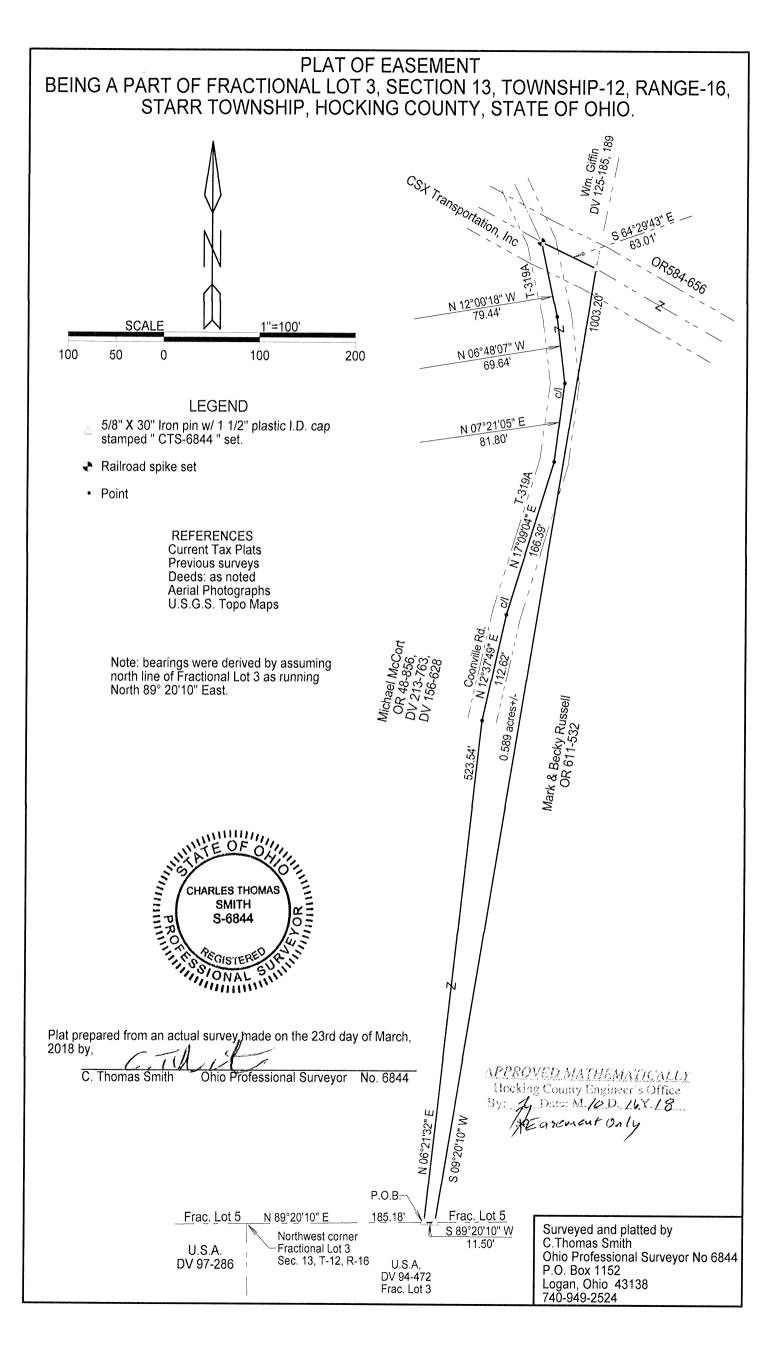
The bearings used in the above described tract were based on the South line of the Southeast quarter of Section 19 as bearing, North 80 degrees 25 minutes 39 seconds West and are for the determination of angles only.

The above described tract was surveyed by George F. Seymour, Ohio Professional Surveyor No. 6044, in February of 2002.

Approved - Mathematically Hocking County Engineer's Office

27 CW DATE 2-16-02

Seymour & Associates 830 W. Hunter St. Logan, Ohio 43138 (740) 385-4340



Description of Easement for Mark and Becky Russell

Being a part of a tract of land transferred to Michael McCort as recorded in Official Records Volume 48 at page 856 Hocking County Recorder's Office, Hocking County, Ohio, being a part of Fractional Lot 3, Section 13, Township-12, Range-16, Starr Township, Hocking County, State of Ohio and more particularly described as follows;

Beginning at a 5/8" iron pin set on the grantor's south line which bears North89° 20' 10"East, a distance of 185.18 feet from the northwest corner of said Fractional Lot 3, T- 12, R-16;

Thence leaving said south line and thru the lands of the grantor North06° 21' 32"East, a distance of 523.54 feet to a point in the centerline of Township Road 319A, Coonville Road;

Thence continuing with said centerline the following five courses;

- 1. North12° 37' 49"East, a distance of 112.62 feet to a point;
- 2. North17° 09' 04"East, a distance of 166.39 feet to a point;
- 3. North07° 21' 05"East, a distance of 81.80 feet to a point;
- 4. North06° 48' 07"West, a distance of 69.64 feet to a point;
- 5. North12° 00' 18"West, a distance of 79.44 feet to a railroad spike set being a point on the grantor's north line and the centerline of the CSX Transportation , Inc. Railroad;

Thence leaving said centerline and along the grantor's north line South64° 29' 43"East, a distance of 63.01 feet to a 5/8" iron pin set;

Thence leaving said north line and along the west line of a tract transferred to Mark and Becky Russell as recorded in Official records Volume 611 at page 532 South09° 20' 10"West, a distance of 1003.20 feet to a 5/8" iron pin set being the grantor's southeast corner and being a point on the south line of Fractional Lot 5;

Thence leaving said west line and along said south line also being the north line of a tract transferred to the United States of America as recorded in deed Volume 94 at page 472 South89° 20' 10"West, a distance of 11.50 feet to the principal point of beginning.


Bearings derived by assuming the north line of Fractional Lot 3 as running North 89 20'10" East.

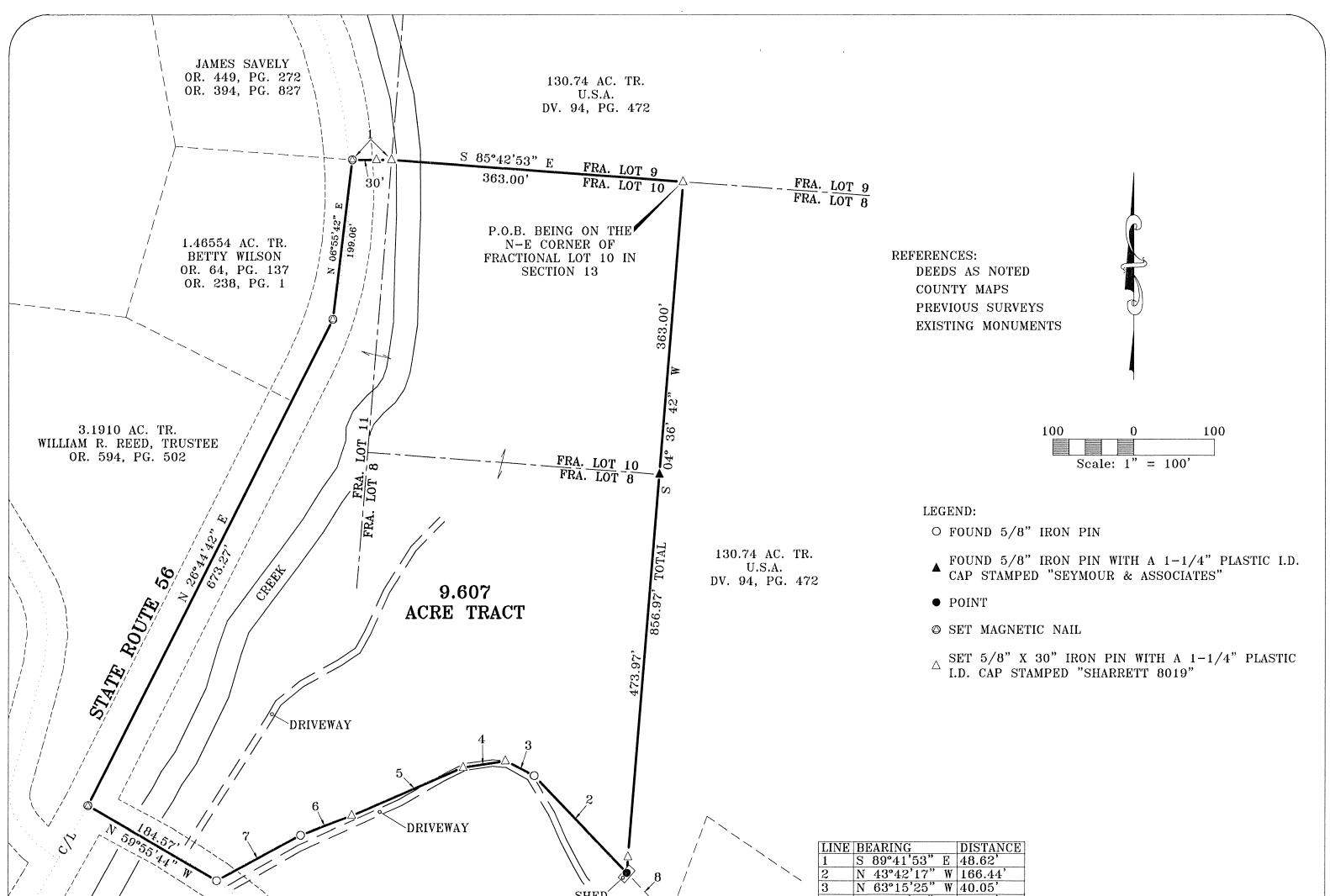
All iron pins set are 5/8" X 30" with a 1 1/4" plastic I.D. cap stamped "CTS-6844".

The above description was prepared from an actual survey completed on the 23rd day of March, 2018, by C. Thomas Smith, Ohio Professional Surveyor, No. 6844.

Ohio Professional Surveyor No. 6844

APPROVED MATHEMATICALLY Hocking County Engineer's Office Date: M 10 D. 168.18 KEAsement Only





3.055 AC. TR. SHED S 81°27'35" W 53.13' ON S 66°42'21" W 150.54' S 69°08'48" W 67.68' S 61°29'04" W 118.53' ANITA BROWN 5 Ο CORNER OR. 654, PG. 933 6 7 N 43°42'17" W 75.81' LARISSA MCMANAWAY 8 \* DENOTES TOTAL DISTANCE OR. 468, PG. 365 COONVILLE ROAD TWP. RD. 319 APPROVED MATHEMATICALLY Hosking County Engineer's Office By: CW Date: M. 6 D. 3 7 2020 NOTES: BEING A TRACT OF LAND THAT IS NOW OR FORMERLY IN THE NAME OF ROBIN KALISH AS RECORDED IN OFFICIAL RECORD 488, PAGE 612 OF THE HOCKING COUNTY RECORDER'S OFFICE. ALL SET 5/8" X 30" IRON PINS WITH A 1-1/4" PLASTIC IDENTIFICATION CAP ARE STAMPED "SHARRETT-8019". BEARINGS ARE BASED ON GPS OBSERVATIONS TAKEN ON MAY 12, 2020, UTILIZING THE ODOT CORS VRS (VIRTUAL REFERENCE I HEREBY CERTIFY THAT AN ACTUAL SURVEY WAS MADE UNDER MY DIRECT SUPERVISION OF THE PREMISES SHOWN HEREON ON THE 19th DAY OF MAY, 2020 AND THAT THE PLAT IS A CORRECT REPRESENTATION OF THE PREMISES AS DETERMINED BY SAID SURVEY. I FURTHER CERTIFY THAT THERE ARE NO ENCROACHMENTS EITHER WAY ACROSS ANY, BOUNDARY EXCEPT AS SHOWN. SYSTEM) AND ARE TO BE USED TO DENOTE ANGLES ONLY. 5-19-20 PAUL SHARRETT, P.S. 8019 DATE THIS PLAT IS NOT VALID WITHOUT BLUE INK SEAL BELOW: P.S. PS SHEET REVISIONS SURVEYING FOR: ROBIN RIDDLEBARGER • LOTS 740-775-3548 • FARMS 800-848-3548 PAUL SHARRETT PROFESSIONAL SURVEYOR 8720 ST. RT. 138 CLARKSBURG, OHIO 43115 11111111 SITUATED IN FRACTIONAL LOTS 8, 10 AND 11 • SUBDIVISIONS OF SECTION 13, T-12-N, R-16-W, STARR TOWNSHIP, HOCKING COUNTY, CONSTRUCTION STATE OF OHIO JOB DRAWN DATE P.R.S. | 5-19-20 | FILENAME: H02004

## APPROVED MATHEMATICALLY Hocking County Engineer's Office By: CW Date: M. & D. 3. Y. 2020

## EXHIBIT "A" (9.607 ACRE TRACT)

Being a tract of land that is now or formerly in the name of Robin Kalish as recorded in Official Record 488, Page 612 of the Hocking County Recorder's Office, said tract being situated in Fractional Lots 8, 10 and 11 of Section 13, T-12-N, R-16-W, Starr Township, Hocking County, State of Ohio and being more particularly described as follows:

Beginning for reference on a 5/8" iron pin with a 1-1/4" plastic identification cap set on the northeast corner of Fractional Lot 10 of Section 13, said iron pin being on the property line of a 130.74 acre tract (Deed Volume 94, Page 472);

Thence along the property line of the 130.74 acre tract, being the east line of Fractional Lot 10, South 04° 36' 42" West, passing a 5/8" iron pin with a 1-1/4" plastic identification cap found stamped "SEYMOUR & ASSOCIATES" on the southeast corner of Fractional Lot 10 at 363.00 feet, passing a 5/8" iron pin with a 1-1/4" plastic identification cap set stamped "SHARRETT 8019" at 836.97 feet, going a total distance of 856.97 feet to a point under an existing shed on the property line of a 3.055 acre tract (Official Record 654, Page 933);

Thence along the property line of the 3.055 acre tract the following six (6) courses:

- 1. North 43° 42' 17" West a distance of 166.44 feet to a 5/8" iron pin found,
- 2. North 63° 15' 25" West a distance of 40.05 feet to a 5/8" iron pin with a 1-1/4" plastic identification cap set,
- 3. South 81° 27' 35" West a distance of 53.13 feet to a 5/8" iron pin with a 1-1/4" plastic identification cap set,
- 4. South 66° 42' 21" West a distance of 150.54 feet to a 5/8" iron pin with a 1-1/4" plastic identification cap set,
- 5. South 69° 08' 48" West a distance of 67.68 feet to a 5/8" iron pin found, and;
- 6. South 61° 29' 04" West a distance of 118.53 feet to a 5/8" iron pin found in the center of Coonville Road (Township Road 319);

*Thence along the center of Coonville Road, North 59° 55' 44" West a distance of 184.57 feet to a magnetic nail set at the intersection of State Route 56 and Coonville Road;* 

Thence along the center of State Route 56 the following two (2) courses:

- 1. North 26° 44' 42" East a distance of 673.27 feet to a magnetic nail set, and;
- 2. North 06° 55' 42" East a distance of 199.06 feet to a magnetic nail set;

Thence leaving the center of State Route 56 and along the grantor's property line, South 89° 41' 53" East, passing a 5/8" iron pin with a 1-1/4" plastic identification cap set at 30.00 feet, going a total distance of 48.62 feet to a 5/8" iron pin with a 1-1/4" plastic identification cap set on the northwest corner of Fractional Lot 10 and a corner to the above mentioned 130.74 acre tract (Deed Volume 94, Page 472);

Thence along the north line of Fractional Lot 10, being the property line of the 130.74 acre tract, South 85° 42' 53" East a distance of 363.00 feet to the **place of beginning**, containing **9.607 acres** more or less and being subject to the right of way of State Route 56 and Coonville Road (Township Road 319) and all other legal easements of record.

All iron pins set being 5/8" x 30" with a 1 1/4" plastic identification cap stamped "SHARRETT 8019".

Bearings are based on GPS observations taken on May 12, 2020, utilizing the ODOT Cors VRS (Virtual Reference System) and are to be used to denote angles only.

The above described tract was surveyed by Paul R. Sharrett, Ohio Professional Surveyor No. 8019, May 19, 2020, [HO2004],

Date Paul Sharrett, P.S. 8019

