STARR ZY "E" 0 F" PLAT OF SURVEY PROFESSIONAL LAND SURVEYORS GEORGE BEING PART OF LOT 4, SEYMOUR SEC. 24, T.12, R.16, S-6044 a STARR TWP., HOCKING CO., OHIO P.O. Box 624 830 W. Hunter St. 740-385-4349 .0908 Ac. FOR: BY: E.W. H PROJ. No.: 5-24991 DATE: 4-29-99 MARY L. TRAVIS BASIS OF BEARING IS THE W. CINE OF FR. COT 4, SEC. 24 N. 15°04'17'E., AND IS TO BE USED FOR THE DETERMINATION OF ANGLES ONLY. W. LINE LOTA 1"~50' REFERENCES GEORGE + DOROTHY 5.77°15'09"E. DEEDS AS NOTED RARDAIN O.R. 96-453 PREVIOUS SURVEYS TAX PLATS Pr. LOT 4 20. 449 3.77°15'09"E. 132.0' LEGEND A - 76" I. PIN W./ PLASTIC CAP STAMPED SEYMOUR + ASSOC. · = POINT MARY TRAVIS 193-919 330. 209-258 12 8060: 15004.17" € 15005.17 BRIAN + LARISSA Mª MANAWAY OR 15 - 260 1.09 P.O.B. - S.W. COR. LOT 4 SEC. 24, T.12, R.16, STARR TWP. HOCKING, POINT. £ LIME BANK RD. CO. RO. #300 ġ Secay N.77015'09"W. 132.0' 50023 N. 71° 15'09"W. S.LINE SEC. Z4 + LOT 4 CONDITIONAL APPROVAL/ TRANSFER Not to be used as separate building site or transferred as an independent parcel in the future without Planning Commission and/or Health Department approval Approved - Mathematically PLAT PREPARED FROM SURVEY MADE 3-30.99 Hocking County Engineer's Office DATE 5-26-99 SURVEYOR # 6044 1999 Seymour & Associates

EXHIBIT "A"

Being a part of the tract of land that is now or formerly in the name of George and Dorothy Rardain as recorded in Official Record 96 at page 453, Hocking County Recorder's Office, said tract being part of Lot 4 in Section 24, T12N, R16W, Starr Township, Hocking County, State of Ohio, and being more particularly described as follows:

Beginning at a point taken to be the southwest corner of Lot 4 in Section 24, T12N, R16W;

Thence along the west line of Lot 4, North 15 degrees 04 minutes 17 seconds East passing through a 5/8" X 30" iron pin with a plastic identification cap set at 50.00 feet going a total distance of 330.00 feet to a 5/8" X 30" iron pin with a plastic identification cap set;

Thence leaving the west line of Lot 4, South 77 degrees 15 minutes 09 seconds East a distance of 12.00 feet to a point being the northwest corner of the tract of land that is now or formerly in the name of Mary L. Travis as recorded in Deed Book 193 at page 919 and Deed Book 209 at page 258;

Thence along the west line of the Mary Travis tract, South 15 degrees 04 minutes 17 seconds West a distance of 330.00 feet to a point on what is taken to be the south line of Section 24 in the right-of-way of County Road 300, Limebank Road;

Thence along the south line of Section 24 and within the right-of-way of Limebank Road, North 77 degrees 15 minutes 09 seconds West a distance of 12.00 feet to the principal point of beginning containing 0.0908 acre, more or less, and subject to the right-of-way of County Road 300 and all easements of record;

All 5/8" X 30" iron pins with plastic identification caps set are stamped "Seymour & Associates".

The bearings used in the above described tract were based on the west line of Lot 4 as bearing North 15 degrees 04 minutes 17 seconds East and are for the determination of angles only.

The above described tract was surveyed by George F. Seymour, Ohio Professional Surveyor No. 6044, in March, 1999.

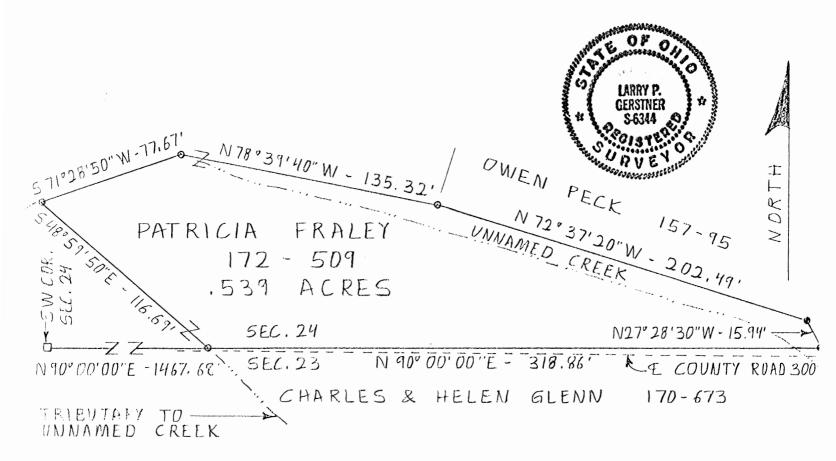
Approved - Mathematically Hocking County Engineer's 6

BY Jy Aw DATE 5-26-99

CONDITIONAL APPROVAL/ TRAMSFER Not to be used as separate building site or transferred as an independent parcel in the future without Planning Commission and/or Health Department approval PLAT OF .539 ACRE TRACT FOR BOB AND PATRICIA FRALEY

539Ac.

Situated in Starr Township, Hocking County, Ohio; being part of the Southwest quarter of Section 24, Township 12, Range 16.



\sim	~	* *	•
.~:	$(: \Lambda)$	L	• •
v	\sim	بديسه	

LEGEND:

REFERENCES:

1" = 50'

□ Stone

• 5/8" iron pin found

o 5/8" iron pin with 1¼" plastic ID cap set

Tax maps
Deed descriptions
Previous surveys
Existing monumentation

REFERENCE BEARING:

South line of Section 24 of Starr Township as North 90 degrees 00 minutes 00 seconds East.

I hereby certify that an actual survey was made under my supervision of the premises shown hereon on the 26th day of August, 1988 and that the plat is a correct representation of the premises as described by said survey.

Approved - Mathematically
Hocking County Engineer's office
By 1914 Date 8-29-88

SUBDIVISION REGULATIONS WAIVED - 5000 PENDING HEALTH DEPT. APPROVAL

DATE 8-29-88

Registered Surveyor No. 6344

Survey by:

Larry P. Gerstner - Engineering and Surveying 119 West Main St., Logan, Ohio 43138 385-4260

Situated in Starr Township, Hocking County, Ohio; being part Southwest quarter of Section 24, Township 12, Range 16; and being particularly described as follows:

Commencing for reference at a stone at the Southwest corner o f Section 24; thence with the South line of Section 24 North 90 degrees 00 minutes 00 seconds East a distance of 1467.68 feet to a 5/8" iron pin set and being the point of Beginning of the tract of land to be described; thence continuing with said South line North 90 degrees 00 minutes 00 seconds East a distance of 318.86 feet to a 5/8" iron pin found; thence leaving said South line North 27 degrees 28 minutes 30 seconds West a distance of 15.94 feet to a 5/8" iron pin found; thence North 72 degrees 37 minutes 20 seconds West a distance of 202.43 feet to a 5/8" iron pin set; thence North 78 degrees 39 minutes seconds West a distance of 135.32 feet to a 5/8" iron pin set in an unnamed creek; thence with said unnamed creek South 71 degrees 28 minutes 50 seconds West a distance of 77.87 feet to a 5/8" iron pin set; thence leaving said unnamed creeK and with a tributary to said unnamed creeK South 48 degrees 59 minutes 50 seconds East a distance of 116.69 feet to the point of beginning containing .539 acres more or less, subject to the public easement of County Road 300, Lime Bank Road, and any private easements of record.

The above .539 acre survey is intended to describe part of the remainder of a 20 acre tract of land as deeded to Patricia A. Fraley, deed reference Volume 172, Page 509, Hocking County Recorder's Office. This survey was based upon information obtained from tax maps, deed descriptions, previous surveys, and existing monumentation. The reference bearing for this survey is the South line of Section 24 of Starr Township as North 30 degrees 00 minutes 00 seconds East. All iron pins set by this survey are capped by a 1-1/4" plastic identification cap. The above described property was surveyed by Larry P. Gerstner, Ohio Registered Surveyor No. 6344, on August 26, 1988.



Approved - Mathematically

Survey by:

Larry P. Gerstner - Engineering and Surveying 119 West Main Street, Logan, Ohio 43138

Hocking County Engineer's office By 77 Aca Date 8-29-88 SUBDIVISION REGULATIONS WAIVED PENDING HEALTH DEPT. APPROVAL

DATE 8-29-88

Lang P. Venter

BEING A PART OF THE SWILL OF SEC. 2A, STARE TWIN, T-12N, R-16W, HOCKING CO., ONTO NOTE: CENED BEARTICE ARE BASED ON THE BISARTIC SYSTEM OF THE 2.4887 AC. TRACT DESCRIBED IN O.R. WL. 66, PG. AZT. 2. R. STEVENS O.R. VOL. 66, 96. AZT (IMITE). 0.0165 20. (Pr. 050 R.C., R. 247) 783° 34'42"W 55.31 N.R. STEVENS OR.66, PG. AZT SW'LY COZ. 2. C887 Ac. YRACT, D. ES. KTLKEWY VOL. 219, 96,784 0.2. VOL. CL. TG. AZT (sex=:1">20) REFERENCES: AD CENTRE LOCK OF CON COPE O COUNTY TAX PLATS 0 = 2800 PIS (FD.) discrete of prost VOL. 166, 26.655 DESTA (ASNOWED) PLAT PROPAGO FROM SUEVEY MADE JULE 2, 1997, BY: Approved - Mathematically CONDITIONAL APPROVAL/TRANSFER : उक्त रिक्ट कर्मा कर्म कर एक रिका The uped as separate building s Hocking County Engineer's office interest as an independent parce! 8, FN Date 6-3-97 Late without Planning Commission

solin Court, approval,

DESCRIPTION OF SURVEY FOR MRS. N. ROSEMARY STEVENS

Being a part of a 2.6887 Ac. tract of land last transferred in Vol. 66, Pg. 427, Hocking Co. Official Records, situated in the SW 1/4 of Sec. 24, Starr Twp., T-12N, R-16W, Hocking Co., Ohio, and being more particularly described as follows:

Beginning at an iron pin found on the southerly boundary of said 2.6887 Ac. tract, said pin being referenced by the southwesterly corner of said tract which bears S 79 degrees 02' 04" W a distance of 108.35 ft.;

Thence with part of the south lines of the 0.46 Ac. and the 0.14 Ac. tracts described as tracts 2 and 3 in Vol. 166, Pg. 655, N 79 degrees 02' 04" E a distance of 87.00 ft. to an iron pin set;

Thence S 53 degrees 15' 08" W a distance of 38.00 ft. to an iron pin found on the northeasterly corner of the tract transferred to D. & P. Kilkenny in Vol. 219, Pg. 784;

Thence, with part of the north line of said Kilkenny tract, N 83 degrees 34' 42"

Thence, with part of the north line of said Kilkenny tract, N 83 degrees 34' 42" W a distance of 55.31 ft. to the place of beginning, containing 0.0165 Ac., more or less, and being subject to all valid easements.

Cited bearings are based on the bearing system of the 2.6887 Ac. tract described in O.R. Vol. 66, Pg. 427.

All iron pins described as being set are 5/8" X 30" with an attached plastic identification cap.

The above description is the result of an actual survey made by Michael P. Berry, Ohio Registered Surveyor No. 6803, on June 2, 1997.

Approved - Mathematically
Hocking County Engineer's office
By FN Date 6-3-97

CONDITIONAL APPROVAL/TRANSFER-Not ne used as separate building site transferred as an independent parcel in the control without Planning Commission and the Post, approval.

Michael P. Berry

#6803

THIS PAGE LEFT BLANK

INTENTIONALLY

THIS PAGE LEFT BLANK

INTENTIONALLY

57AhR 24

P.O. Box 26

GEORGE F. SEYMOUR & ASSOCIATES Engineering, Surveying & Mapping Service 1013 West Hunter Street Logan, Ohio 43138

Phone: 614/385-6150

		BEING A !	DART OF FR	
	\$57.43.50.1	STARR TWP	HOCKING	CO.
1/2/°/2/°/2/°/2/°/2/°/2/°/2/°/2/°/2/°/2/	4175 Ac.	199.74		SCALE: $1^n = 30$ O = $3800 = 500$ D = $5000 = 500$
N72°0	202.497			S 5 3 4 40 m 74.42
S.W. CORNER, SEC. 24		786.54' NT	0 28°07'02'W\ 16.04 0 ;;	6,32'0 Est

Lenge F. Laymons
RESISTANCE TO STATE # 6044

P.O. Box 26

GEORGE F. SEYMOUR & ASSOCIATES Engineering, Surveying & Mapping Service 1013 West Hunter Street Logan, Ohio 43138

Phone: 614/385-6150

Beingea part of Fractional Lot 3 situated in Section 24, T12N, R16W, Starr Township, Hocking County, Ohio, and more particularly described as follows:

Beginning at an iron pin set on the south line of Section 24, TI2N R16W, in County Road 300, from which a stone at the southwest corner of said Section 24 bears West 786.54 feet;

Thence leaving said county road North 28° 07' 02" West 16.04 feet to an iron pin:

Thence North 72° 02' 50" West 202.49 feet to an iron pin; Thence North 21° 12' 04" East 111.70 feet to an iron pin: Thence South 57° 43' 50" East 199.74 feet to an iron pin: Thence South 5° 34' 40" East 74.42 feet to an iron pin in County Road 300:

Thence along said county road and the south line of Section 24 West 16.32 feet to the place of beginning, containing .4175 acre, more or less, subject to all legal highways.

The above described tract was surveyed by George F. Seymour, Registered Surveyor No. 6044, April 6, 1976.

APPROVED

HOCKING COUNTY, ENGINEER'S OFFICE

PART OF LOT LOT 3 OF THE SOUTWEST QUARTER OF SECTION 24, T-12-N, R-16-W, STARR TOWNSHIP, HOCKING COUNTY, OHIO.

£ 5.A *"328*) JEFFREY & SHERIE CONKLE Q.V.163 P. 693 N. 89°40' 31"E. .12433Ac. SCALE /"= 30" O IRON PIN CHARLES CLARK D.V. 76 P. 372 I HEREBY CERTIFY THAT AN ACTUAL SURVEY WAS MADE UNDERMYSUPERYISION OF 2 S.R. THE PREMISES SHOWN HEREON ON THE 444 DAY 4328 OF SEPTEMBER 1978; AND THAT THE PLAT IS A CORRECT REPRESENTATION OF THE PREMISES AS DETERMINED BY SAID SURVEY. NEAST 451.97' S.W. CORNER GOGGERED SURVEYOR #6014 SEC. 24 SUBDIVISION REGULATIONS WAIVED GEORGE F. SEYMOUR & ASSOCIATES P.O.B. 26 385-4349 LOGAN, OHIO SURVEY FOR: CONKLE

Description of Survey for Jeff Conkle

Being a part of Fractional Lot 3 situate in Section 24, T12N, R16W, Starr Township, Hocking County, State of Ohio, and more particularly described as follows:

Beginning, for reference, at a stone found on the southwest corner of Section 24, T12N, R16W, Starr Township;

Thence with the south line of Section 24, East a distance of 451.97 feet to a point;

Thence leaving said south line, North 7° 25' 49" West a distance of 770.13 feet to a point in the center of State Route 328, said point being the principal place of beginning of the tract herein described;

Thence with the center of State Poute 328, North 7° 25' 49" West a distance of 75.55 feet to a point;

Thence reaving the center of said road and with the south line of a tract as recorded in Deed Book 163 at page 693, Hocking County Recorder's Office, North 899 40' 31" East a distance of 144.49 feet to a 5/8" iron pin set on the southeast corner of said tract;

Thence South 60° 39' 18" West, passing through a 5/8" iron pin set at 123.19 feet, going a total distance of 154.55 feet to the principal place of beginning, containing .1243 acre, more or less, subject to all legal highways and easements of record.

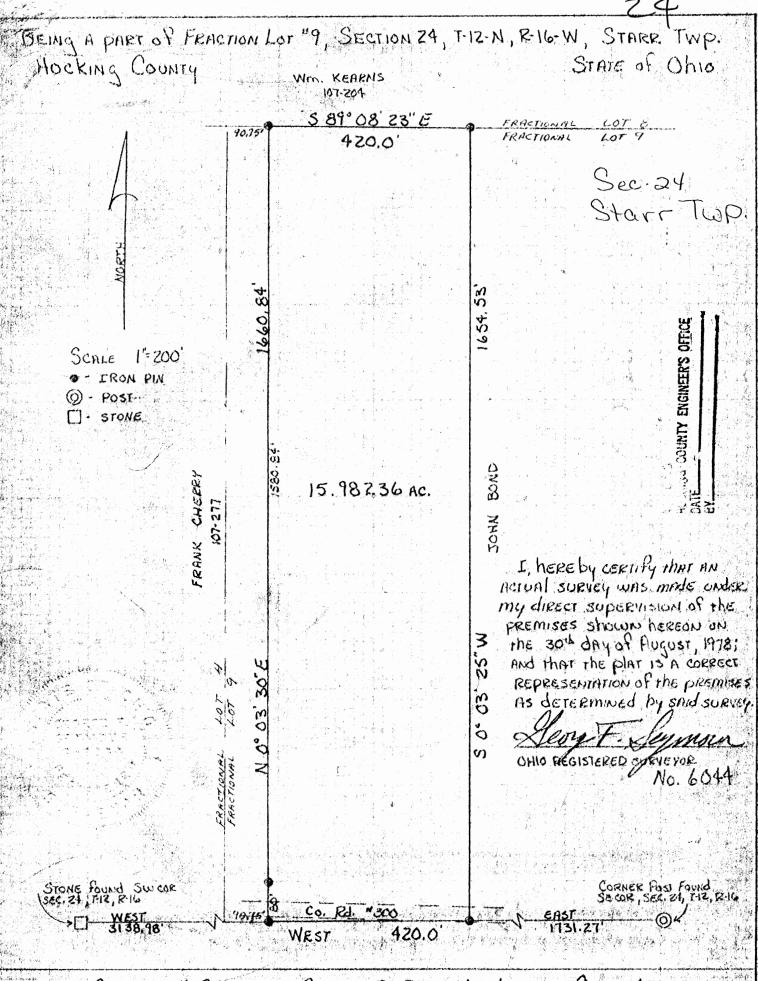
The above described tract was surveyed by George F. Seymour, Ohio Registered Surveyor No. 6044, September 4, 1978.

APPROVED HOCKING COUNTY ENGINEER'S OFFICE

ATE 9.8.78

SUBDIVISION REGULATIONS WAIVED

By S. Cleschen DATE 7-8-78



GEORGE F. SEYMOUR & ASSOC. PO. BOX 26, LOGAN, OHIO 43138

P. O. Box 26

GEORGE F. SEYMOUR & ASSOCIATES Engineering, Surveying & Mapping Service Logan, Ohio 43138

Phone: 614/385-4349

Being a part of Fractional Lot 9 situate in Section 24, T12N, R16W, Starr Township, Hocking County, State of Ohio, and more particularly described as follows:

Beginning at a 5/8" iron pin set on the south line of Section 24, T12N, R16W, from which the southwest corner of Fractional Lot 9 bears West a distance of 90.75 feet and from which a stone found on the southwest corner of Section 24 bears West a distance of 3138.98 feet;

Thence leaving the south line of Section 24, North 0° 03' 30" East, passing through a 5/8" iron pin set at 80.00 feet, going a total distance of 1660.84 feet to a 5/8" iron pin set on the north line of Fractional Lot9, from which the northwest corner of said fractional lot bears North 89° 08' 23" West a distance of 90.75 feet;

Thence with the north line of said fractional lot, South 89° 08' 23" East a distance of 420.00 feet to a 5/8" iron pin;

Thence leaving said north line, South 0° 03' 25" West a distance of 1654.53 feet to a 5/8" iron pin set on the south line of Section 24;

Thence with said south line, West a distance of 420.00 feet to the place of beginning, containing 15.9824 acres, more or less, subject to all legal highways.

The above described tract was surveyed by George F. Seymour, Ohio Registered Surveyor No. 6044, August 30, 1978.

AFTE CT. LD MCLIKING COUNTY ENGINEER'S OFFICE DATE

DATE....

& Associates 10 West Hunter Street Logon, Onio 43738 740-385-4349 FAX: 740-385-5954 830 SURVEYING

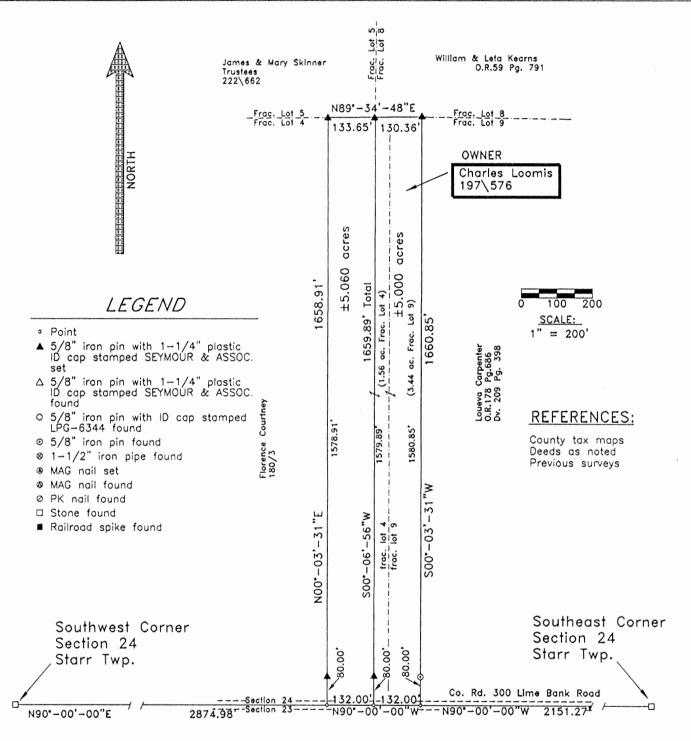
PLAT OF SURVEY

Being A Part Of Fractional Lots 4 & 9, Situated In The South Half Of Section 24, Township 12, North; Range 16, West, Starr Township, Hocking County, State Of Ohio



DATE: 2/26/02 DRAWN BY: S.B.W. <u> 108 fi</u> 524021

FOR: Charles Loomis



BASIS OF BEARINGS:

Bearings derived from monumentation found on the South line of Section 24 as bearing North 90 degrees 00 minutes 00 seconds East and are for the determination of angles only. Approved - Mathematically Hocking County Engineer's Office

BY 21 CW DATE 3-1-02

I HEREBY CERTIFY THAT THIS PLAT WAS PREPARED FROM AN ACTUAL FIELD SURVEY OF THE PREMISES IN FEBRUARY OF 2002 AND FROM EXISTING PUBLIC RECORDS AND THAT SAID PLAT CORRECTLY SHOWS THE LIMITS OF THE PARCEL TO BE CONVEYED.

THIS CERTIFICATION WAS MADE BY ME ON THIS 28 DAY OF FEBRUARY , 2002.

GEORGE F. SEYMOUR OHIO PROFESSIONAL SURVEYOR NO. 6044

©2002 SEYMOUR & ASSOCIATES

EXHIBIT "A" 5.000 ACRE TRACT

Being a part of the tract of land that is now or formerly in the name of Charles Loomis, as recorded in Deed Book 197 at page 576, Hocking County Recorder's Office, said tract being part of Fractional Lot 4 and a part of Fractional lot 9 in the South half of Section 24, T12N, R16W, Starr Township, Hocking County, State of Ohio, and being more particularly described as follows:

Beginning at a point on the South line of Section 24 within the right-of-way of Limebank Road, County Road 300, from which a stone found on the Southeast corner of Section 24 bears, North 90 degrees 00 minutes 00 seconds East a distance of 2,151.27 feet;

Thence along the South line of Section 24, North 90 degrees 00 minutes 00 seconds West a distance of 132.00 feet to a point;

Thence leaving the South line of Section 24, North 00 degrees 06 minutes 56 seconds East, passing through a 5/8" X 30" iron pin with a plastic identification cap set at 80.00 feet, going a total distance of 1,659.89 feet to a 5/8" X 30" iron pin with a plastic identification cap set on the North line of Fractional Lot 4 and the Grantor's North line;

Thence along the North line of Fractional Lot 4, North 89 degrees 34 minutes 48 seconds East a distance of 130.36 feet to a 5/8" X 30" iron pin with a plastic identification cap set on the North line of Fractional Lot 9;

Thence leaving the North line of Fractional Lot 9, and along the Grantor's East line, South 00 degrees 03 minutes 31 seconds West, passing through a 5/8" iron pin found at 1,580.85 feet, going a total distance of 1,660.85 feet to the point of beginning containing 5.000 acres, more or less, and subject to the right-of-way of County Road 300 and all easements of record.

All 5/8" X 30" iron pins with plastic identification caps set are stamped "Seymour & Associates".

The bearings used in the above described tract were based on monumentation found on the South line of Section 24 as bearing, North 90 degrees 00 minutes 00 seconds East and are for the determination of angles only.

The above described tract was surveyed by George F. Seymour, Ohio Professional Surveyor No. 6044, in February of 2002.

Hocking County Engineer's County

BY 77 CV DATE 3-102

EXHIBIT "A" 5.060 ACRE TRACT

Being a part of the tract of land that is now or formerly in the name of Charles Loomis, as recorded in Deed Book 197 at page 576, Hocking County Recorder's Office, said tract being part of Fractional Lot 4 in the South half of Section 24, T12N, R16W, Starr Township, Hocking County, State of Ohio, and being more particularly described as follows:

Beginning at a point on the South line of Section 24 within the right-of-way of Limebank Road, County Road 300, from which a stone found on the Southwest corner of Section 24 bears, North 90 degrees 00 minutes 00 seconds West a distance of 2,874.98 feet;

Thence leaving the South line of Section 24, and along the Grantor's West line, North 00 degrees 03 minutes 31 seconds East, passing through a 5/8" X 30" iron pin with a plastic identification cap set at 80.00 feet, going a total distance of 1,658.91 feet to a 5/8" X 30" iron pin with a plastic identification cap set on the North line of Fractional Lot 4;

Thence along the North line of Fractional Lot 4, and the Grantor's North line, North 89 degrees 34 minutes 48 seconds East a distance of 133.65 feet to a 5/8" X 30" iron pin with a plastic identification cap set;

Thence leaving the North line of Fractional Lot 4, South 00 degrees 06 minutes 56 seconds West, passing through a 5/8" X 30" iron pin with a plastic identification cap set at 1,579.89 feet, going a total distance of 1,659.89 feet to a point on the South line of Section 24 within the right-of-way of County Road 300;

Thence along the South line of Section 24, North 90 degrees 00 minutes 00 seconds West a distance of 132.00 feet to the point of beginning containing 5.060 acres, more or less, and subject to the right-of-way of County Road 300 and all easements of record.

All 5/8" X 30" iron pins with plastic identification caps set are stamped "Seymour & Associates".

The bearings used in the above described tract were based on monumentation found on the South line of Section 24 as bearing, North 90 degrees 00 minutes 00 seconds East and are for the determination of angles only.

The above described tract was surveyed by George F. Seymour, Ohio Professional Surveyor No. 6044, in February of 2002.

Hocking County or just - 3-1 -02

FROM RECORD

FROM RECORD

OF SURVEYS BOOK

1 PAGE 339

#

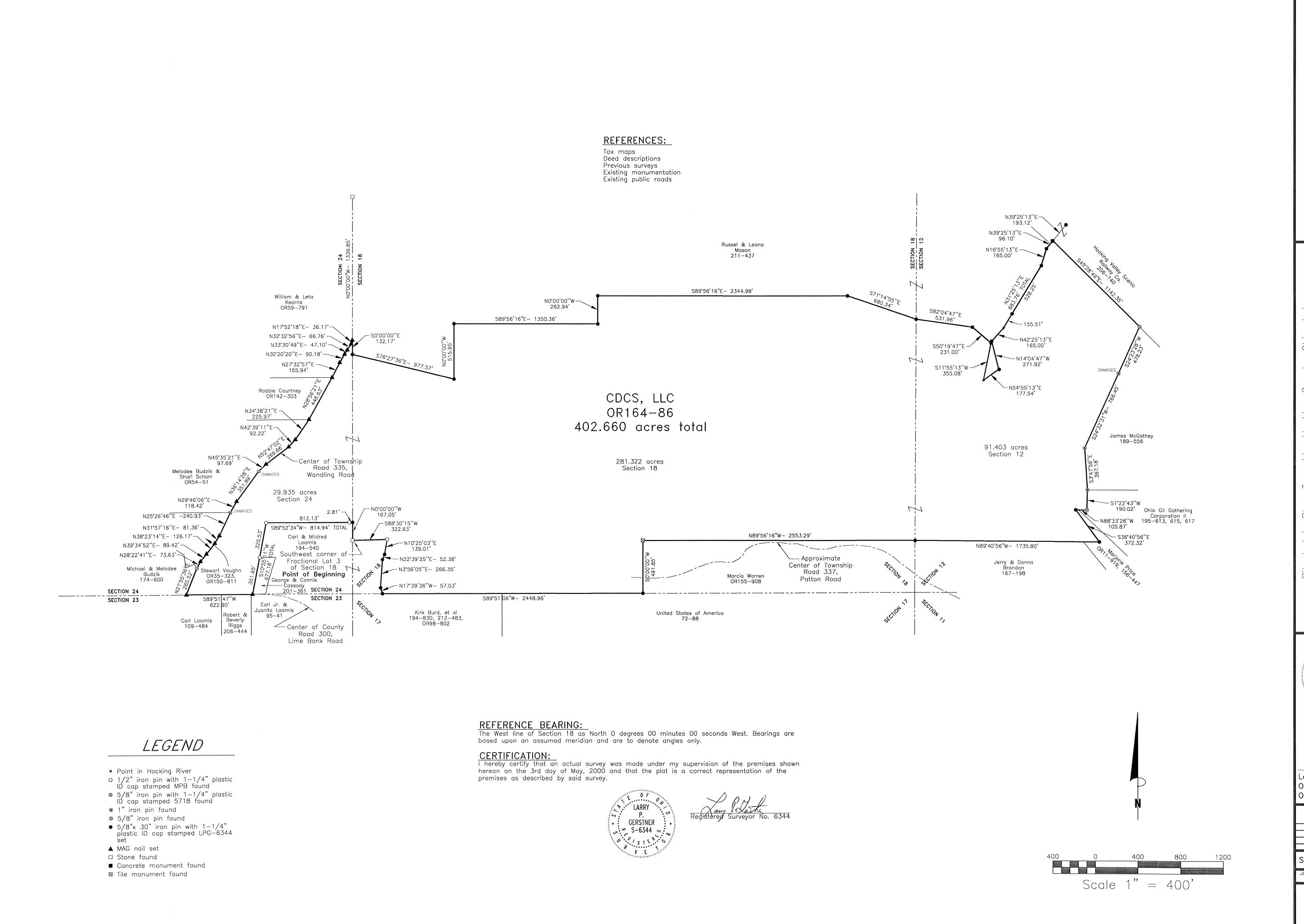
/8/6.5 18/6.5' 1683.1 1683.1 133.4° Original = 4/12 Acres 41.47 A - 1.1 A = 40.37 A encluded in Hellow line Propperty of Charles Hamlin Sec 24 T. 12. R.16 24 SCC. CON Stone SCC. CON SEC. 24. T. 12. R.16 1641

N

scale 1"= 200.

30

29 R3



Situated in Starr part of Fractional of Fractional Lots part of Fractional

LARRY P. GERSTNER S-6344

Larry P. Gerstner Ohio P.E. #3971 Ohio P.S. #6344

REVISIONS

Scale: 1" = 400
 JOB NO:
 DRAWN BY:
 DATE:

 1710
 RAC
 5-09-00

SHEET

SURVEY DESCRIPTION OF A 402.660 ACRE TRACT FOR DAN DOZER

Situated in Starr Township, Hocking County, Ohio; being part of Fractional Lots 6 and 7 of Section 12, being part of Fractional Lots 2, 3, and 4 of Section 18, and being part of Fractional Lots 8, 9, and 10 of Section 24, all of Township 12, Range 16; and being more particularly described as follows:

Beginning at stone found at the Southwest corner of Fractional Lot 3 of Section 18; thence with the West line of Section 18 North 0 degrees 00 minutes 00 seconds West a distance of 167.05 feet to a 5/8" iron pin set;

thence leaving the West line of Section 18 and going into Section 24 South 89 degrees 52 minutes 34 seconds West a distance of 814.94 feet to a ½" iron pin with 1-1/4" plastic ID cap stamped MPB found and passing a ½" iron pin with 1-1/4" plastic ID cap stamped MPB found at a distance of 2.81 feet;

thence South 10 degrees 55 minutes 11 seconds West a distance of 677.18 feet to a MAG nail set on the South line of Section 24 in the surface of County Road 300, Lime Bank Road, and passing a ½" iron pin with 1-1/4" plastic ID cap stamped MPB found at a distance of 325.53 feet;

thence with the South line of Section 24 and the surface of said County Road 300 South 89 degrees 51 minutes 47 seconds West a distance of 622.90 feet to a MAG nail set at the intersection of Township Road 335, Wandling Road;

thence leaving the South line of Section 24 and the surface of said County Road 300 and with the center of said Township Road 335 the following eighteen bearings and distances:

- 1) North 21 degrees 55 minutes 36 seconds East a distance of 265.52 feet to a 5/8" iron pin found;
- 2) North 28 degrees 22 minutes 41 seconds East a distance of 73.63 feet to a MAG nail set;
- 3) North 39 degrees 34 minutes 52 seconds East a distance of 89.42 feet to a MAG nail set;
- 4) North 38 degrees 23 minutes 14 seconds East a distance of 126.17 feet to a MAG nail set;
- 5) North 31 degrees 57 minutes 16 seconds East a distance of 81.36 feet to a MAG nail set;
- 6) North 25 degrees 26 minutes 46 seconds East a distance of 240.93 feet to a damaged 5/8" iron pin found;
 - 7) North 29 degrees 46 minutes 06 seconds East a distance of 118.42 feet to a MAG nail set;
- 8) North 36 degrees 14 minutes 28 seconds East a distance of 351.89 feet to a damaged 5/8" iron pin found;
 - 9) North 45 degrees 35 minutes 21 seconds East a distance of 97.69 feet to a MAG nail set;
 - 10) North 52 degrees 47 minutes 02 seconds East a distance of 269.66 feet to a MAG nail set;
 - 11) North 42 degrees 39 minutes 11 seconds East a distance of 92.22 feet to a MAG nail set;
 - 12) North 34 degrees 38 minutes 21 seconds East a distance of 225.97 feet to a MAG nail set;
 - 13) North 28 degrees 56 minutes 21 seconds East a distance of 448.63 feet to a MAG nail set;
 - 14) North 27 degrees 32 minutes 57 seconds East a distance of 155.94 feet to a MAG nail set;
 - 15) North 30 degrees 20 minutes 20 seconds East a distance of 90.18 feet to a MAG nail set;
 - 16) North 33 degrees 30 minutes 49 seconds East a distance of 47.10 feet to a MAG nail set;
 - 17) North 32 degrees 32 minutes 56 seconds East a distance of 66.76 feet to a MAG nail set;
- 18) North 17 degrees 52 minutes 18 seconds East a distance of 36.17 feet to a MAG nail set on the East line of Section 24, from which a stone found bears North 0 degrees 00 minutes 00 seconds West at a distance of 1336.85 feet;

thence leaving the center of said Township Road 335 and with the East line of Section 24 South 0 degrees 00 minutes 00 seconds East a distance of 132.17 feet to a 5/8" iron pin set;

thence leaving the East line of Section 24 and going back into Section 18 South 76 degrees 27 minutes 36 seconds East a distance of 977.57 feet to a 5/8" iron pin set;

thence North 0 degrees 00 minutes 00 seconds West a distance of 515.95 feet to a 5/8" iron pin set; thence South 89 degrees 56 minutes 16 seconds East a distance of 1350.36 feet to a 5/8" iron pin set; thence North 0 degrees 00 minutes 00 seconds West a distance of 262.94 feet to a 5/8" iron pin set; thence South 89 degrees 56 minutes 16 seconds East a distance of 2344.98 feet to a 5/8" iron pin set; thence South 71 degrees 14 minutes 55 seconds East a distance of 680.34 feet to a 5/8" iron pin set on the East line of Section 18;

thence going into Section 12 South 82 degrees 04 minutes 47 seconds East a distance of 531.96 feet to a 5/8" iron pin set;

thence South 50 degrees 19 minutes 47 seconds East a distance of 231.00 feet to a 5/8" iron pin set; thence South 11 degrees 5 minutes 13 seconds West a distance of 355.08 feet to a point in the Hocking River;

thence North 54 degrees 55 minutes 13 seconds East a distance of 177.54 feet to a 5/8" iron pin set; thence North 14 degrees 04 minutes 47 seconds West a distance of 271.92 feet to a 5/8" iron pin set; thence North 42 degrees 25 minutes 13 seconds East a distance of 165.00 feet to a point in the Hocking River;

thence North 31 degrees 25 minutes 13 seconds East a distance of 683.76 feet to a 5/8" iron pin set and passing a 5/8" iron pin set at a distance of 155.51 feet;

thence North 16 degrees 55 minutes 13 seconds East a distance of 165.00 feet to a 5/8" iron pin set; thence North 39 degrees 25 minutes 13 seconds East a distance of 96.10 feet to a concrete monument found on the Southwest right of way of the Hocking Valley Scenic Railroad, from which a 5/8" iron pin set bears North 39 degrees 25 minutes 13 seconds East at a distance of 193.12 feet;

thence with the Southwest right of way of the Hocking Valley Scenic Railroad South 45 degrees 28 minutes 49 seconds East a distance of 1142.35 feet to a 5/8" iron pin found;

thence leaving the Southwest right of way of the Hocking Valley Scenic Railroad South 24 degrees 23 minutes 28 seconds West a distance of 478.23 feet to a damaged 1" iron pin found;

thence South 24 degrees 32 minutes 31 seconds West a distance of 766.45 feet to a 1" iron pin found; thence South 3 degrees 47 minutes 56 seconds East a distance of 397.18 feet to a 1" iron pin found; thence South 1 degree 22 minutes 43 seconds West a distance of 190.02 feet to a 5/8" iron pin with 1-1/4" plastic ID cap stamped 5718 found;

thence North 88 degrees 33 minutes 26 seconds West a distance of 105.87 feet to a 5/8" iron pin set; thence South 36 degrees 40 minutes 56 seconds East a distance of 372.32 feet to a 5/8" iron pin set; thence North 89 degrees 40 minutes 56 seconds West a distance of 1735.80 feet to a 5/8" iron pin set on the West line of Section 12;

thence going back into Section 18 North 89 degrees 56 minutes 16 seconds West a distance of 2553.29 feet to a tile monument found;

thence South 0 degrees 00 minutes 00 seconds West, passing Township Road 337, Patton Road, a distance of 491.85 feet to a 5/8" iron pin set on the South line of Section 18;

thence with the South line of Section 18 South 89 degrees 51 minutes 06 seconds West a distance of 2448.96 feet to a 5/8" iron pin set;

thence leaving the South line of Section 18 North 17 degrees 39 minutes 36 seconds West a distance of 57.03 feet to a 5/8" iron pin set;

thence North 3 degrees 56 minutes 05 seconds East a distance of 266.35 feet to a 5/8" iron pin set; thence North 22 degrees 39 minutes 25 seconds east a distance of 52.38 feet to a 5/8" iron pin set; thence North 10 degrees 25 minutes 03 seconds East a distance of 139.01 feet to a ½" iron pin with 1-1/4" plastic ID cap stamped MPB found;

thence South 88 degrees 30 minutes 15 seconds West a distance of 322.63 feet to the point of beginning, containing 402.660 acres more or less with 91.403 acres more or less being in Section 12, 281.322 acres more or less being in Section 18, and 29.935 acres more or less being in Section 24, and subject to the public easement of said County Road 300 and said Township Roads 335 and 337 and any other public or private easements of record.

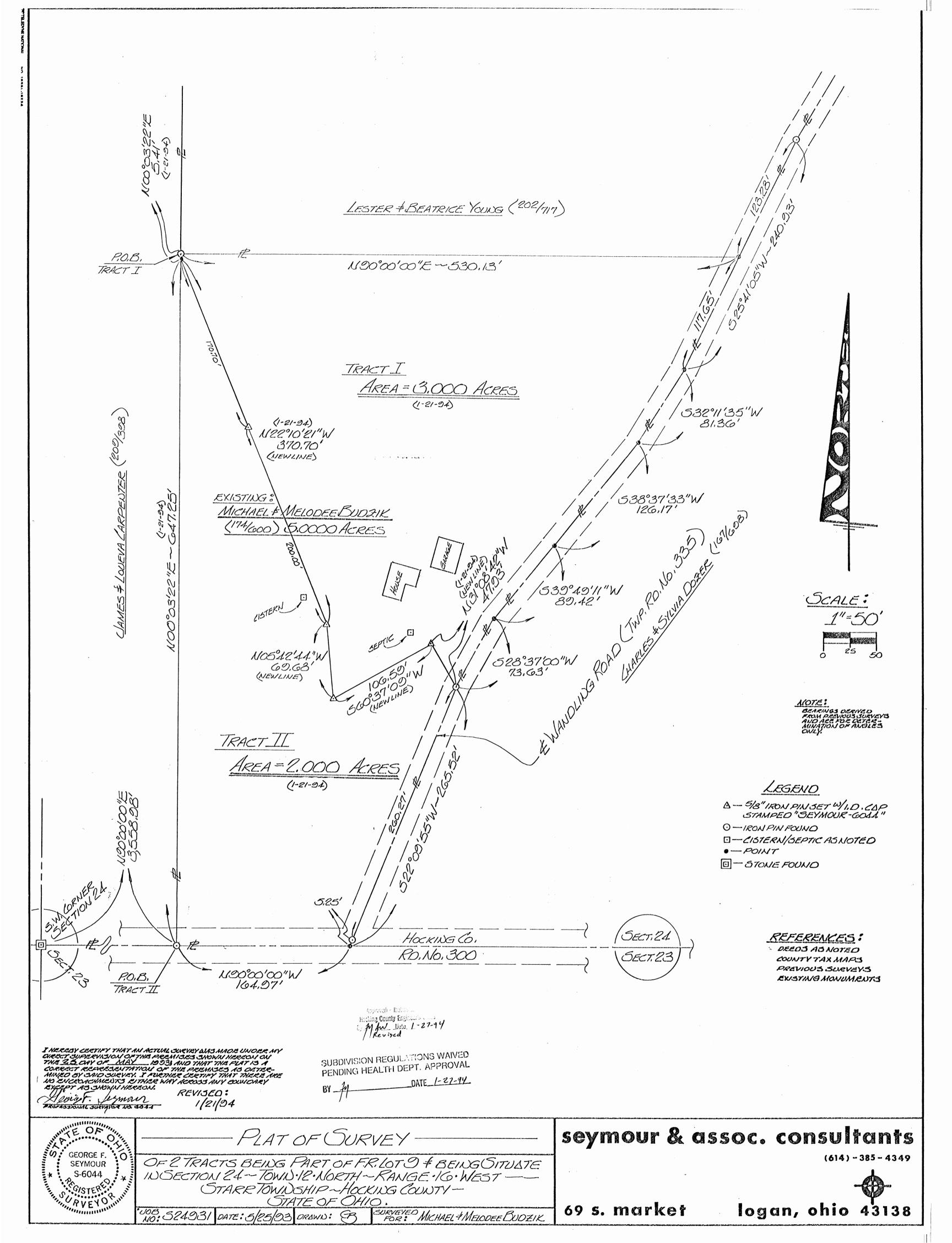
The above 402.660 acre survey is intended to describe part of the various tracts as deeded to CDCS, LLC, deed reference Volume OR164, Page 86, Hocking County Recorder's Office. This survey was based upon information obtained from tax maps, deed descriptions, previous surveys, existing monumentation, and existing public roads. The reference bearing for this survey is the West line of Section 18 as North 0 degrees 00 minutes 00 seconds West. Bearings are based upon an assumed meridian and are to denote angles only. All iron pins set by this survey are 5/8" by 30" and are capped by a 1-1/4" plastic identification cap stamped LPG-6344. The above described property was surveyed by Larry P. Gerstner, Ohio Registered Surveyor No. 6344, on May 3, 2000.

> proved - Mathematically Hocking County Engineer's Office

Auror 5-11-0 Camp Posk

Survey by:

Larry P. Gerstner - Engineering and Surveying 9 East Second Street, Suite A, Logan, Ohio 43138 385-4260



Being a part of the tract of land that is now or formerly in the name of Michael and Melodee Budzick as recorded in Deed Book 174 at page 600, Hocking County Recorder's Office, said tract being part of Fractional Lot 9 situated in Section 24, T12N, R16W, Starr Township, Hocking County, State of Ohio and being more particularly described as follows:

Beginning for reference at a stone found on the southwest corner of Section 24;

Thence along the south line of said section North 90 degrees 00 minutes 00 seconds East'a distance of 3558.98 feet to an iron pin found in County Road No. 300, on the grantor's southwest corner and the principal place of beginning for the tract herein described;

Thence leaving County Road No. 300 and said south line and along the grantor's west line, North 00 degrees 03 minutes 22 seconds East a distance of 647.25 feet to a point from which an iron pin found on the grantor's northwest corner bears North 00 degrees 03 minutes 22 seconds East a distance of 5.41 feet:

Thence leaving the grantor's west line, and with a new line through the grantor's lands the following four courses:

- [1] South 22 degrees 10 minutes 21 seconds East, passing through a 5/8" iron pin with a plastic identification cap set at 170.70 feet, going a total distance of 370.70 feet to a 5/8" iron pin with a plastic identification cap set:
- [2] South 05 degrees 42 minutes 44 seconds East a distance of 69.68 feet to a 5/8" iron pin with a plastic identification cap set;
- [3] North 60 degrees 37 minutes 09 seconds East a distance of 106.59 feet to a 5/8" iron pin with a plastic identification cap set, and;
- [4] South 31 degrees 08 minutes 42 seconds East a distance of 47.93 feet to an iron pin found in the center of Township Road No. 335 and an easterly line to the grantor;

Thence along the grantor's easterly line and the center of said road, South 22 degrees 09 minutes 55 seconds West, passing through an iron pin found at 260.27 feet, going a total distance of 265.52 feet to a point in County Road No. 300, on the grantor's south line and the south line of Section 24;

Thence along said road, the south line of Section 24 and the grantor's south line, North 90 degrees West a distance of 164.97 feet to the principal place of beginning, containing 2.000 acres, more or less, and subject to the right of way of Township Road No. 335, County Road No. 300 and all easements of record.

All 5/8" iron pins with plastic identification caps set are stamped "Seymour-6044".

The bearings used in the above described tract were derived from a previous survey and are for the determination of angles only.

1.6.

The above described tract was surveyed by George F. Seymour, Ohio Professional Surveyor No. 6044, May 25, 1993.

Approved - Mathematically
Hocking County Engineer's office
By M Aw Date 1-27-44
Away Cd

SUBDIVISION REGULATIONS WAIVED PENDING HEALTH DEPT. APPROVAL

BY _4

____DATE__/-27-94

Being a part of the tract of land that is now or formerly in the name of Michael and Melodee Budzick as recorded in Deed Book 174 at page 600, Hocking County Recorder's Office, said tract being part of Fractional Lot 9 situated in Section 24, T12N, R16W, Starr Township, Hocking County, State of Ohio and being more particularly described as follows:

Beginning for reference at a stone found on the southwest corner of Section 24;

Thence along the south line of said section North 90 degrees 00 minutes 00 seconds East a distance of 3558.98 feet to an iron pin found;

Thence leaving said south line, North 00 degrees 03 minutes 22 seconds East a distance of 652.66 feet to an iron pin found on the grantor's northwest corner and the principal place of beginning for the tract herein described:

Thence along the grantor's north line, North 90 degrees 00 minutes 00 seconds East a distance of 530.13 feet to a point being the grantor's northeast corner and in the center of Township Road No. 335, said point being referenced by an iron pin found which bears North 25 degrees 41 minutes 05 seconds East a distance of 123.28 feet;

Thence along the grantor's easterly line and the center of said road the following five courses:

- [1] South 25 degrees 41 minutes 05 seconds West a distance of 117.65 feet to a point;
- [2] South 32 degrees 11 minutes 35 seconds West a distance of 81.36 feet to a point;
- [3] South 38 degrees 37 minutes 33 seconds West a distance of 126.17 feet to a point;
- [4] South 39 degrees 49 minutes 11 seconds West a distance of 89.42 feet to a point, and;
- [5] South 28 degrees 37 minutes 00 seconds West a distance of 73.63 feet to an iron pin found;

Thence leaving the center of said road and the grantor's easterly line and with a new line through the grantor's tract the following four courses:

- [1] North 31 degrees 08 minutes 42 seconds West a distance of 47.93 feet to a 5/8" iron pin with a plastic identification cap set;
- [2] South 60 degrees 37 minutes 09 seconds West a distance of 106.59 feet to a 5/8° iron pin with a plastic identification cap set;
- [3] North 05 degrees 42 minutes 44 seconds West a distance of 69.68 feet to a 5/8° iron pin with a plastic identification cap set, and;
- [4] North 22 degrees 10 minutes 21 seconds West, passing through a 5/8" iron pin with a plastic identification cap set at 200.00 feet, going a total distance of 370.70 feet to a point on the grantor's west line;

Thence along the grantor's west line, North 00 degrees 03 minutes 22 seconds East a distance of 5.41 feet to the principal place of beginning, containing 3.000 acres, more or less, and subject to the right of way of Township Road No. 335 and all easements of record.

All 5/8" iron pins with plastic identification caps set are stamped "Seymour-6044".

The bearings used in the above described tract were derived from a previous survey and are for the determination of angles only.

The above described tract was surveyed by George F. Seymour, Ohio Professional Surveyor No. 6044, May 25, 1993.

Approved - Mathematically
Hockling County Engineer's office
By Man Date 1-27-94
Revised

SUBDIVISION REGULATIONS WAIVED PENDING HEALTH DEPT. APPROVAL

BY Jy DATE 1-27-94

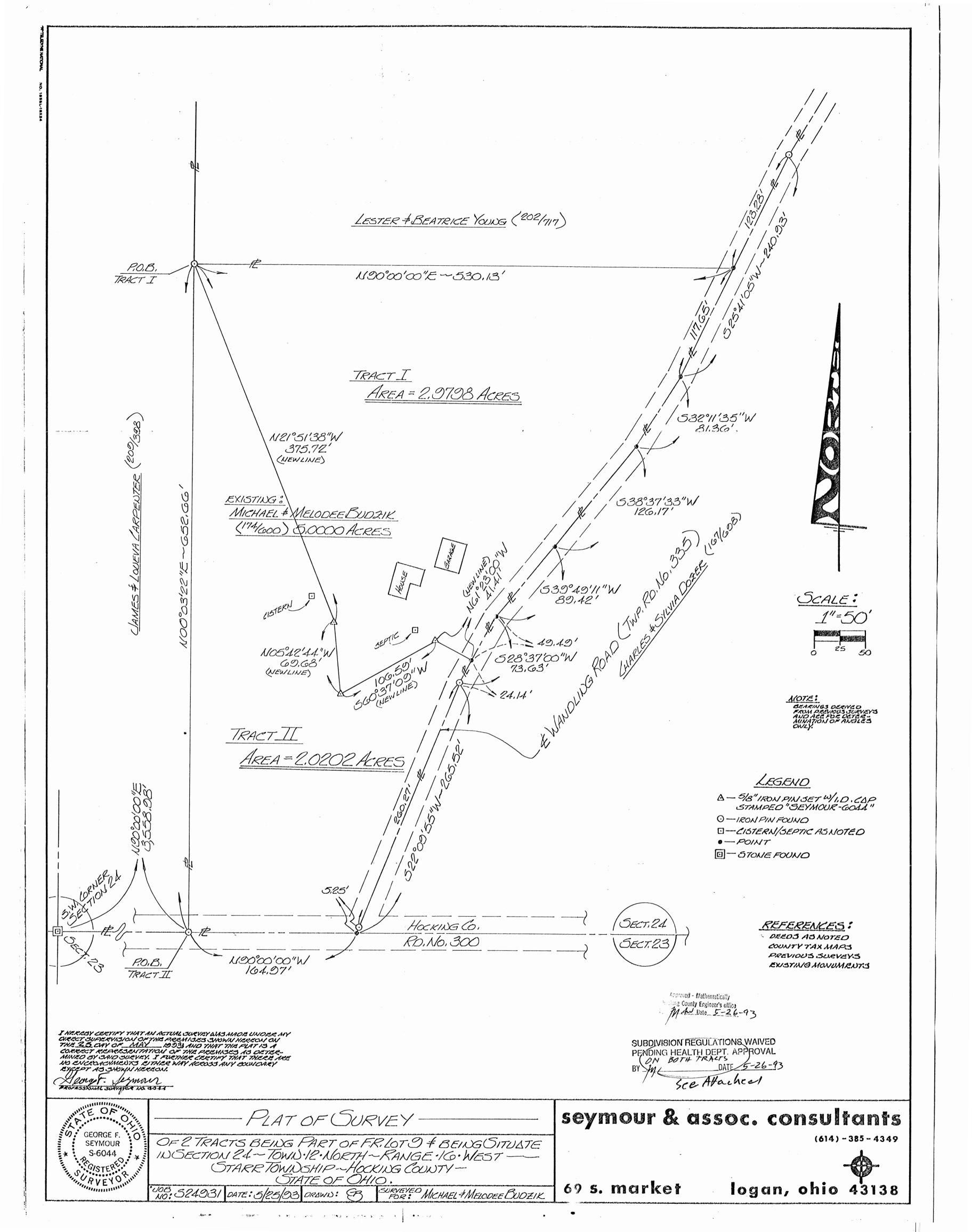


EXHIBIT "A"

Being a part of the tract of land that is now or formerly in the name of Michael and Melodee Budzick as recorded in Deed Book 174 at page 600, Hocking County Recorder's Office, said tract being part of Fractional Lot 9 situated in Section 24, T12N, R16W, Starr Township, Hocking County, State of Ohio and being more particularly described as follows:

Beginning for reference at a stone found on the southwest corner of Section 24;

Thence along the south line of said section North 90 degrees 00 minutes 00 seconds East a distance of 3558.98 feet to an iron pin found;

Thence leaving said south line, North 00 degrees 03 minutes 22 seconds East a distance of 652.66 feet to an iron pin found on the grantor's northwest corner and the principal place of beginning for the tract herein described:

Thence along the grantor's north line, North 90 degrees 00 minutes 00 seconds East a distance of 530.13 feet to a point being the grantor's northeast corner and in the center of Township Road No. 335, said point being referenced by an iron pin found which bears North 25 degrees 41 minutes 05 seconds East a distance of 123.28 feet;

Thence along the grantor's easterly line and the center of said road the following five courses:

- [1] South 25 degrees 41 minutes 05 seconds West a distance of 117.65 feet to a point;
- [2] South 32 degrees 11 minutes 35 seconds West a distance of 81.36 feet to a point;
- [3] South 38 degrees 37 minutes 33 seconds West a distance of 126.17 feet to a point;
- [4] South 39 degrees 49 minutes 11 seconds West a distance of 89.42 feet to a point, and;
- [5] South 28 degrees 37 minutes 00 seconds West a distance of 49.49 feet to a point being referenced by an iron pin found which bears South 28 degrees 37 minutes 00 seconds West a distance of 24.14 feet:

[continued on page 2]

Thence leaving the center of said road and the grantor's easterly line and with a new line through the grantor's tract the following four courses:

- [1] North 61 degrees 23 minutes 00 seconds West a distance of 41.41 feet to a 5/8" iron pin with a plastic identification cap set;
- [2] South 60 degrees 37 minutes 09 seconds West a distance of 106.59 feet to a 5/8" iron pin with a plastic identification cap set;
- [3] North 05 degrees 42 minutes 44 seconds West a distance of 69.68 feet to a 5/8" iron pin with a plastic identification cap set, and;
- [4] North 21 degrees 51 minutes 38 seconds West a distance of 375.72 feet to the principal place of beginning, containing 2.9798 acres, more or less, and subject to the right of way of Township Road No. 335 and all easements of record.

All 5/8" iron pins with plastic identification caps set are stamped "Seymour-6044".

The bearings used in the above described tract were derived from a previous survey and are for the determination of angles only.

The above described tract was surveyed by George F. Seymour, Ohio Professional Surveyor No. 6044, May 23, 1993.

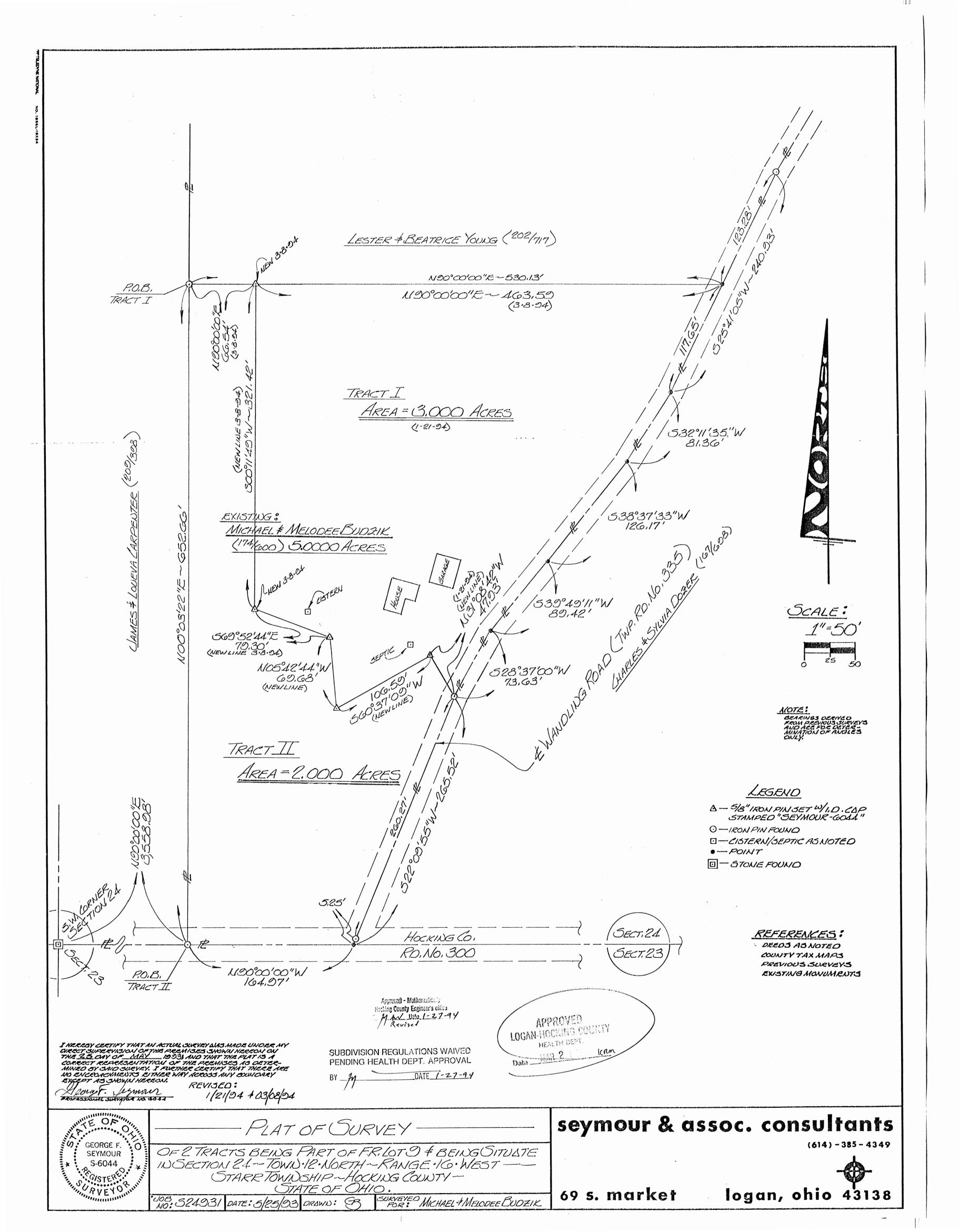
Page 2 of 2

Approved · Mathematically
Hocking County Engineer's office
By Man Date 5-26-93

SUBDIVISION REGULATIONS WAIVED PENDING HEALTH DEPT. APPROVAL

RY

DATE 5-26-93



Being a part of the tract of land that is now or formerly in the name of Michael and Melodee Budzick as recorded in Deed Book 174 at page 600, Hocking County Recorder's Office, said tract being part of Fractional Lot 9 situated in Section 24, T12N, R16W, Starr Township, Hocking County, State of Ohio and being more particularly described as follows:

Beginning for reference at a stone found on the southwest corner of Section 24;

Thence along the south line of said section North 90 degrees 00 minutes 00 seconds East a distance of 3558.98 feet to an iron pin found in County Road No. 300, on the grantor's southwest corner and the principal place of beginning for the tract herein described;

Thence leaving County Road No. 300 and said south line and along the grantor's west line, North 00 degrees 03 minutes 22 seconds East a distance of 652.66 feet to an iron pin found on the grantor's northwest corner;

Thence along the grantor's north line, North 90 degrees 00 minutes 00 seconds East a distance of 66.54 feet to a 5/8" iron pin with a plastic identification cap set;

Thence leaving the grantor's north line, and with a new line through the grantor's lands the following five courses:

[1] South 00 degrees 11 minutes 49 seconds West a distance of 321.42 feet to a 5/8" iron pin with a plastic identification cap set;

[2] South 69 degrees 52 minutes 44 seconds East a distance of 79.30 feet to a 5/8" iron pin with a plastic identification cap set;

[3] South 05 degrees 42 minutes 44 seconds East a distance of 69.68 feet to a 5/8" iron pin with a plastic identification cap set;

[4] North 60 degrees 37 minutes 09 seconds East a distance of 106.59 feet to a 5/8" iron pin with a plastic identification cap set, and;

[5] South 31 degrees 08 minutes 42 seconds East a distance of 47.93 feet to an iron pin found in the center of Township Road No. 335 and an easterly line to the grantor;

Thence along the grantor's easterly line and the center of said road, South 22 degrees 09 minutes 55 seconds West, passing through an iron pin found at 260.27 feet, going a total distance of 265.52 feet to a point in County Road No. 300, on the grantor's south line and the south line of Section 24;

Thence along said road, the south line of Section 24 and the grantor's south line, North 90 degrees West a distance of 164.97 feet to the principal place of beginning, containing 2.000 acres, more or less, and subject to the right of way of Township Road No. 335, County Road No. 300 and all easements of record.

All 5/8" iron pins with plastic identification caps set are stamped "Seymour-6044".

The bearings used in the above described tract were derived from a previous survey and are for the determination of angles only.

The above described tract was surveyed by George F. Seymour, Ohio Professional Surveyor No. 6044, May 25, 1993.

M Aw 3-8-14

EXHIBIT "A"

Being a part of the tract of land that is now or formerly in the name of Michael and Melodee Budzick as recorded in Deed Book 174 at page 600, Hocking County Recorder's Office, said tract being part of Fractional Lot 9 situated in Section 24, T12N, R16W, Starr Township, Hocking County, State of Ohio and being more particularly described as follows:

Beginning for reference at a stone found on the southwest corner of Section 24;

Thence along the south line of said section North 90 degrees 00 minutes 00 seconds East a distance of 3558.98 feet to an iron pin found;

Thence leaving said south line, North 00 degrees 03 minutes 22 seconds East a distance of 652.66 feet to an iron pin found on the grantor's northwest corner;

Thence along the grantor's north line, North 90 degrees 00 minutes 00 seconds East a distance of 66.54 feet a 5/8" iron pin with a plastic identification cap set for the principal place of beginning for the tract herein described;

Thence continuing along the grantor's north line, North 90 degrees 00 minutes 00 seconds East a distance of 463.59 feet to a point being the grantor's northeast corner and in the center of Township Road No. 335, said point being referenced by an iron pin found which bears North 25 degrees 41 minutes 05 seconds East a distance of 123.28 feet;

Thence along the grantor's easterly line and the center of said

road the following five courses:
[1] South 25 degrees 41 minutes 05 seconds West a distance of 117.65 feet to a point;

South 32 degrees 11 minutes 35 seconds West a distance of [2] 81.36 feet to a point;

South 38 degrees 37 minutes 33 seconds West a distance of [3] 126.17 feet to a point;

South 39 degrees 49 minutes 11 seconds West a distance of [4] 89.42 feet to a point, and;

South 28 degrees 37 minutes 00 seconds West a distance of [5] 73.63 feet to an iron pin found;

Thence leaving the center of said road and the grantor's easterly line and with a new line through the grantor's tract the following five courses:

North 31 degrees 08 minutes 42 seconds West a distance of [1] feet to a 5/8" iron pin with a plastic 47.93 identification cap set;

South 60 degrees 37 minutes 09 seconds West a distance of [2] 106.59 feet to a 5/8" iron pin with a plastic identification cap set;

North 05 degrees 42 minutes 44 seconds West a distance of [3] feet to a 5/8" with а plastic iron pin 69.68 identification cap set;

North 69 degrees 52 minutes 44 seconds West a distance of [4] feet to a 5/8" iron pin with a plastic identification cap set, and;

EXHIBIT "A"

[5] North 00 degrees 11 minutes 49 seconds East a distance of 321.42 feet to the principal place of beginning, containing 3.000 acres, more or less, and subject to the right of way of Township Road No. 335 and all easements of record.

All 5/8" iron pins with plastic identification caps set are stamped "Seymour-6044".


The bearings used in the above described tract were derived from a previous survey and are for the determination of angles only.

The above described tract was surveyed by George F. Seymour, Ohio Professional Surveyor No. 6044, May 25, 1993.

Jy Aw 3-8-94

SUBDIVISION REGULATIONS WAIVED
PENDING HEALTH
3-8-94

BY Jy



PLAT OF SURVEY

Being A Part Of The Northwest Quarter, Section 24, Township 12, North; Range 16, West, Starr Township, Hocking County, State Of Ohio

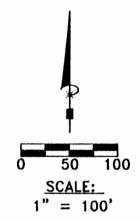


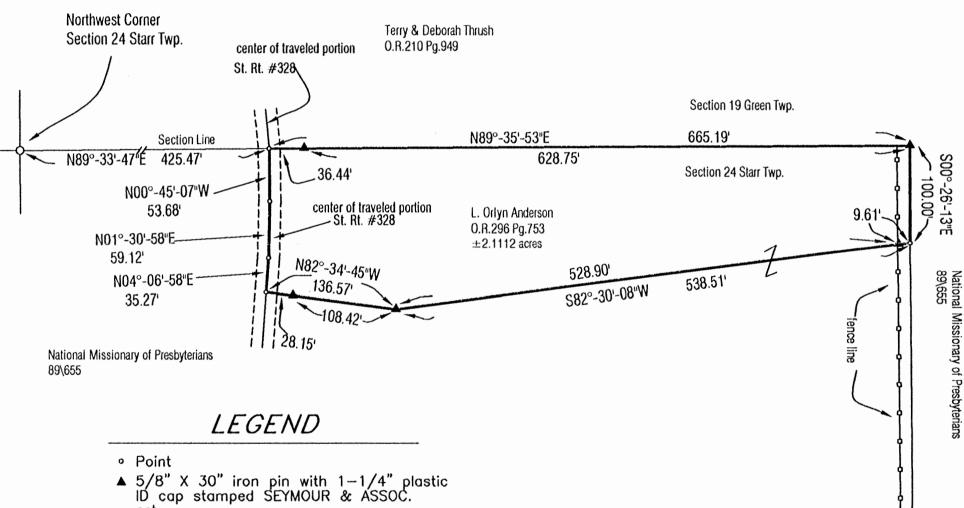
DATE 5 19 05 DRAWN BY: NO E

FOR: L. Orlyn Anderson

BASIS OF BEARINGS:

Bearings derived from monumentation found on the North line of Section 24 as bearing North 89 degrees 35 minutes 53 seconds East and are for the determination of angles only.





- set
- Δ 5/8" iron pin with 1-1/4" plastic ID cap stamped SEYMOUR & ASSOC.
- O 5/8" iron pin with plastic ID cap stamped MPB 6803 found
- ⊗ 1-1/2" iron pipe found
- MAG nail set
- MAG nail found
- Ø PK nail found
- ☐ Stone found
- Railroad spike found

REFERENCES:

County tax maps Deeds as noted Previous surveys

> Approved - Mathematically Hocking County Engineer's Office

CW DATE 5-20-05

I HEREBY CERTIFY THAT THIS PLAT WAS PREPARED FROM AN ACTUAL FIELD SURVEY OF THE PREMISES IN MAY OF 2005 AND FROM EXISTING PUBLIC RECORDS AND THAT SAID PLAT CORRECTLY SHOWS THE LIMITS OF THE PARCEL TO BE CONVEYED.

OHIO PROFESSIONAL SURVEYOR NO. 6044

©2005 SEYMOUR & ASSOCIATES

Starr Twp. Sec. 24 2.1112 Ac

EXHIBIT "A" 2.1112 ACRE TRACT

Being a part of the tract of land that is now or formerly in the name of L. Orlyn Anderson, as recorded in Official Record 296 at page 753, Hocking County Recorder's Office, said tract being part of the Northwest quarter of Section 24, T12N, R16W, Starr Township, Hocking County, State of Ohio, and being more particularly described as follows:

Beginning at the Grantor's Northwest corner at a point at the intersection of the North line of Section 24 and the center of the traveled portion of State Route 328 from which a 5/8" iron pin with a plastic identification cap stamped "MPB-6803" found on the Northwest corner of Section 24 bears South 89 degrees 33 minutes 47 seconds West a distance of 425.47 feet;

Thence leaving said road and along said section line and the Grantor's North line, North 89 degrees 35 minutes 53 seconds East, passing through a 5/8" X 30" iron pin with a 1 1/4" plastic identification cap stamped "Seymour & Associates" set at 36.44 feet, going a total distance of 665.19 feet to a 5/8" X 30" iron pin with a 1 1/4" plastic identification cap stamped "Seymour & Associates" set on the Grantor's Northeast corner;

Thence along the Grantor's East line, South 00 degrees 26 minutes 13 seconds East a distance of 100.00 feet to a point;

Thence with a new line through the Grantor's land the following two courses:

- 1. South 82 degrees 30 minutes 08 seconds West, passing through a 5/8" X 30" iron pin with a 1 1/4" plastic identification cap stamped "Seymour & Associates" set at 9.61 feet, going a total distance of 538.51 feet to a 5/8" X 30" iron pin with a 1 1/4" plastic identification cap stamped "Seymour & Associates" set and;
- 2. North 82 degrees 34 minutes 45 seconds West, passing through a 5/8" X 30" iron pin with a 1 1/4" plastic identification cap stamped "Seymour & Associates" set at 108.42 feet, going a total distance of 136.57 feet to a point in the center of the traveled portion of State Route 328;

Thence along the center of the traveled portion of said road, the following three courses:

- 1. North 04 degrees 06 minutes 58 seconds East a distance of 35.27 feet to a point;
- 2. North 01 degrees 30 minutes 58 seconds East a distance of 59.12 feet to a point and;
- 3. North 00 degree 45 minutes 07 seconds West a distance of 53.68 feet to the point of beginning containing 2.1112 acres, more or less, and subject to the rights-of-way of State Route 328 and all easements of record.

All 5/8" X 30" iron pins with 1 1/4" plastic identification caps set are stamped "Seymour & Associates".

The bearings used in the above described tract were based on monumentation found on the North line of Section 24 as bearing, North 89 degree 35 minutes 53 seconds East and are for the determination of angles only.

The above described tract was surveyed by George F. Seymour, Ohio Professional Surveyor No. 6044, in May of 2005.

GEORGE F. SEYMOUR

Approved - Mathematically Hocking County Engineer's Office

BY CW DATE 5-20-0

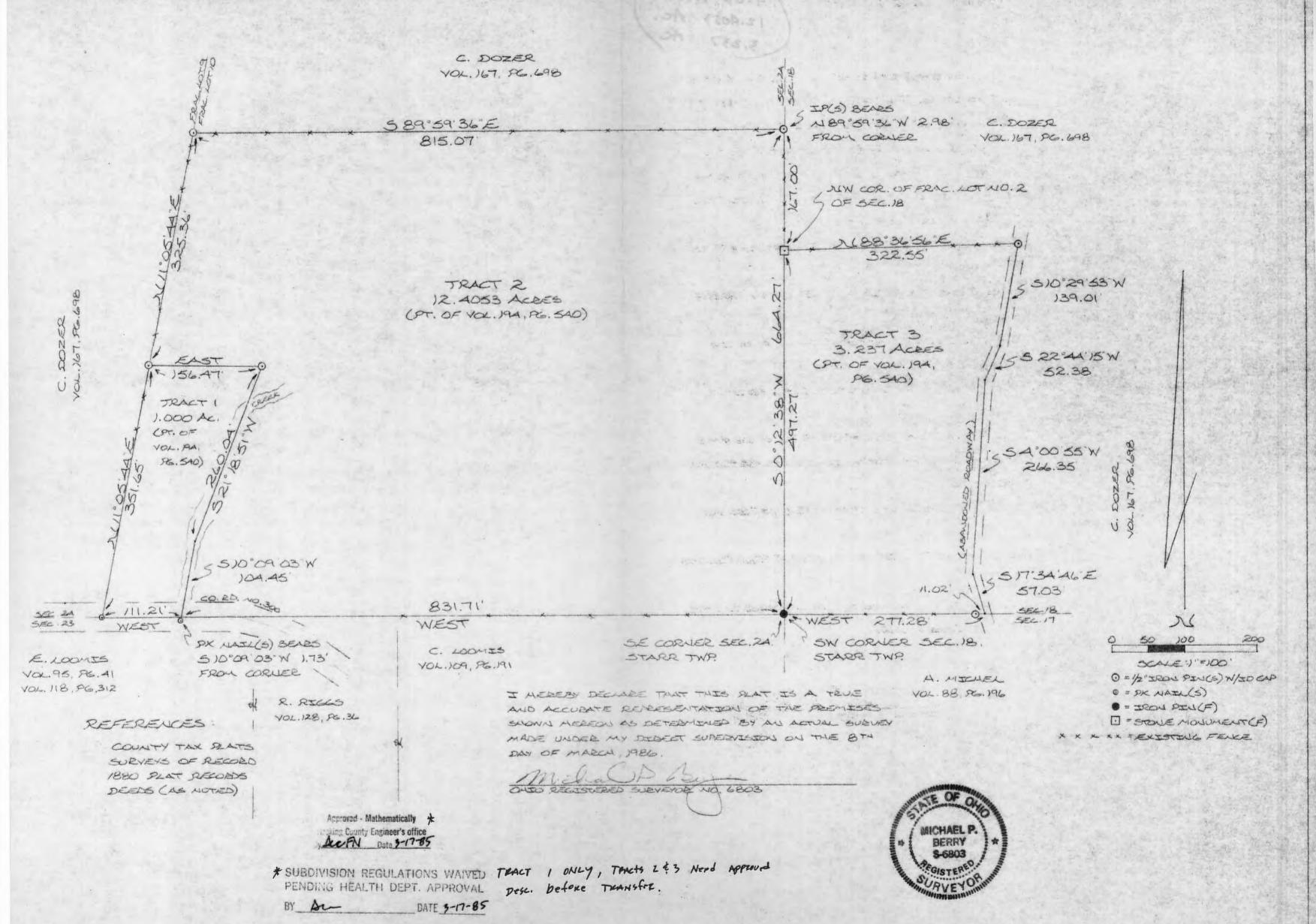
S/ONAL S

George F/Seymour, P.S. 604

May 19 05 Dated

Seymour & Asso 830 W. Hunter St. Logan, Ohio 43138 BEING A PART OF FRAC. LOT NO.10 OF SEC. 24 AND A PART OF FRAC. LOT NO.2 OF SEC. 18, STARR TWP., T-12M, R-16W, MOCKING CO., OHIO

MOTE CITED BEARINGS ARE BASED ON THE SOUTH LINE OF SEC. RA AS RUMNING DUE EAST & WEST



TRACT 1:

Being a part of a tract of land last transferred in Vol. 194, Pg. 540, Hocking County Deed Records, situated in Frac. Lot No. 10 of Sec. 24, Starr Twp., T-12N, R-16W, Hocking County, Ohio, and being more particularly described as follows:

Beginning at a point on the south line of Sec. 24 from which an iron pin found on the SE corner of said Sec. 24 bears East a distance of 831.71 ft., said beginning point also being referenced by a PK nail set in the center of Co. Rd. No. 300 (Lime Bank Rd.) which bears S 100 09' 03" W a distance of 1.73 ft.;

Thence, with said south section line, West a distance of 111.21 ft. to a PK nail set set on the SW corner of said Frac. Lot No. 10;

Thence, with the westerly line of Frac. Lot No. 10, N 110 05 44 E a distance of 351.65 ft. to an iron pin set;

Thence, leaving said westerly line, East a distance of 156.47 ft. to an iron pin set;

Thence, S 21° 18' 51" W a distance of 260.04 ft. to a point in the center of an existing creek;

Thence, with said creek, S 10° 09' 03" W a distance of 104.45 ft. to the place of beginning, containing 1.000 acres, more or less, and being subject to the right-of-way of Co. Rd. No. 300 and all valid easements.

Cited bearings are based on the south line of Sec. 24 as running due East and West.

All iron pins described as being set are $\frac{1}{2}$ " x 30" with an attached identification cap.

The above description is the result of an actual survey made by Michael P. Berry, Ohio Registered Surveyor Number 6803, on March 8, 1986.

Approved - Mathematically

Hocking County Engineer's office

APPROVED

APPRUVI

LOGAN-

Sata 11

SUBDIVISION REGULATIONS WAIVED

PENDING HEALTH DEPT. APPROVAL

BY 711

DATE<u>3-/7-8</u>6

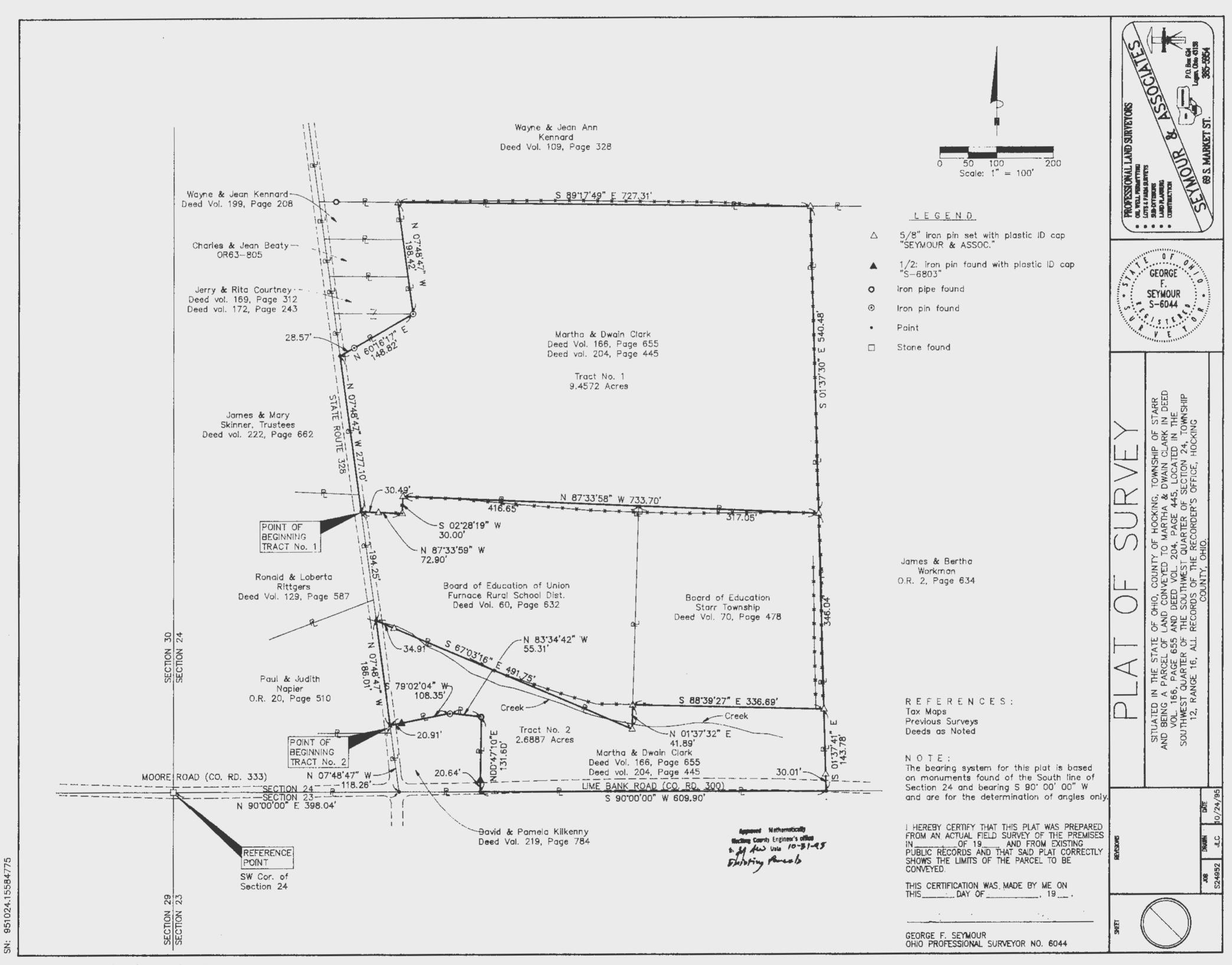


EXHIBIT "A" (Tract I)

Being a part of the tract of land that is now or formerly in the name of Martha and Dwain Clark as recorded in Deed Book 166 at page 655 and Deed Book 204 at page 445, Hocking County Recorder's Office, said tract being part of the southwest quarter of the southwest quarter of Section 24, T12N, R16W, Starr Township, Hocking County, State of Ohio and being more particularly described as follows:

Beginning, for reference, at a stone found on the southwest corner of Section 24 and within the right of way of County Road 333;

Thence along the south line of Section 24 and within the right of way of County Road 333, North 90 degrees 00 minutes 00 seconds East a distance of 398.04 feet to a point being the intersection of the center of State Route 328 and the south line of Section 24;

Thence leaving the south line of Section 24 and the right of way of County Road 333 and along the center of State Route 328, North 07 degrees 48 minutes 47 seconds West a distance of 498.52 feet to a point being the principal place of beginning for the tract herein described;

Thence continuing along the center of said road, North 07 degrees 48 minutes 47 seconds West a distance of 277.10 feet to a point being a corner to the grantor;

Thence leaving the center of said road and along a westerly line to the grantor the following two courses:

[1] North 60 degrees 16 minutes 17 seconds East, passing through an iron pin found at 28.57 feet, going a total distance of 148.82 feet to an iron pin found, and;

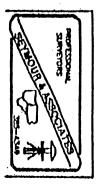
[2] North 07 degrees 48 minutes 47 seconds West a distance of 198.42 feet to a 5/8" X 30" iron pin with a plastic identification cap set on the grantor's northwesterly corner;

Thence along the grantor's north line, South 89 degrees 17 minutes 49 seconds East a distance of 727.31 feet to a 5/8" X 30" iron pin with a plastic identification cap set on the grantor's northeast corner;

Thence along the grantor's east line, South 01 degree 37 minutes 30 seconds East a distance of 540.48 feet to a 5/8" X 30" iron pin with a plastic identification cap set;

Thence North 87 degrees 33 minutes 58 seconds West a distance of 733.70 feet to a 5/8" X 30" iron pin with a plastic identification cap set;

Thence South 02 degrees 28 minutes 19 seconds West a distance of 30.00 feet to a 5/8" X 30" iron pin with a plastic identification cap set;



[continued on page 2]

Page 1 of 2

EXHIBIT "A"

Thence North 87 degrees 33 minutes 59 seconds West, passing through a 5/8" X 30" iron pin with a plastic identification cap set at 42.41 feet, going a total distance of 72.90 feet to the principal place of beginning, containing 9.4572 acres, more or less, and subject to the right of way of State Route 328 and all easements of record.

All 5/8" X 30" iron pins with plastic identification caps set are stamped "Seymour & Associates".

The bearings used in the above described tract were based on monuments found on the south line of Section 24 as bearing due East-West are for the determination of angles only.

The above described tract was surveyed by George F. Seymour, Ohio Professional Surveyor No. 6044, October 24, 1995.

Approved - Mathematically
Hocking County Engineer's office

By 39 1 Date 10-27-95

Existing Porce 1

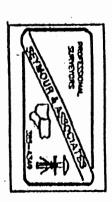


EXHIBIT "A" (Tract II)

Being a part of the tract of land that is now or formerly in the name of Martha and Dwain Clark as recorded in Deed Book 166 at page 655 and Deed Book 204 at page 445, Hocking County Recorder's Office, said tract being part of the southwest quarter of the southwest quarter of Section 24, T12N, R16W, Starr Township, Hocking County, State of Ohio and being more particularly described as follows:

Beginning, for reference, at a stone found on the southwest corner of Section 24 and within the right of way of County Road 333;

Thence along the south line of Section 24 and within the right of way of County Road 333, North 90 degrees 00 minutes 00 seconds East a distance of 398.04 feet to a point being the intersection of the center of State Route 328 and the south line of Section 24;

Thence leaving the south line of Section 24 and the right of way of County Road 333 and along the center of State Route 328, North 07 degrees 48 minutes 47 seconds West a distance of 118.26 feet to a point being the principal place of beginning for the tract herein described;

Thence continuing along the center of said road, North 07 degrees 48 minutes 47 seconds West a distance of 186.01 feet to a point;

Thence leaving the center of said road South 67 degrees 03 minutes 16 seconds East, passing through a 5/8" X 30" iron pin with a plastic identification cap set at 34.91 feet, going a total distance of 491.75 feet to a 5/8" X 30" iron pin with a plastic identification cap set;

Thence North 01 degree 37 minutes 32 seconds East a distance of 41.89 feet to a 5/8" X 30" iron pin with a plastic identification cap set;

Thence South 88 degrees 39 minutes 27 seconds East a distance of 336.69 feet to a 5/8" X 30" iron pin with a plastic identification cap set on the grantor's east line;

Thence along the grantor's east line, South 01 degree 37 minutes 41 seconds East, passing through a 5/8" X 30" iron pin with a plastic identification cap set at 113.77 feet, going a total distance of 143.78 feet to a point within the right of way of County Road 300, the grantor's southeast corner and the south line of Section 24;

Thence along the south line of Section 24, the grantor's south line and within the right of way of County Road 300, South 90 degrees 00 minutes 00 seconds West a distance of 609.90 feet to a point;

Thence leaving the south line of Section 24, the grantor's south line and the right of way of said road, North 00 degrees 47 minutes 10 seconds East, passing through a 1/2" iron pin with a plastic identification cap stamped "S-6803" found at 20.64 feet, going a total distance of 131.60 feet to an iron pipe found;



[continued on page 2]

EXHIBIT "A"

Thence North 83 degrees 34 minutes 42 seconds West a distance of 55.31 feet to an iron pin found;

Thence South 79 degrees 02 minutes 04 seconds West, passing through a 1/2" iron pin with a plastic identification cap stamped "S-6803" found at 87.44 feet, going a total distance of 108.35 feet to the principal place of beginning, containing 2.6887 acres, more or less, and subject to the right of way of State Route 328, County Road 300 and all easements of record.

All 5/8" X 30" iron pins with plastic identification caps set are stamped "Seymour & Associates".

The bearings used in the above described tract were based on monuments found on the south line of Section 24 as bearing due East-West and are for the determination of angles only.


The above described tract was surveyed by George F. Seymour, Ohio Professional Surveyor No. 6044, October 24, 1995.

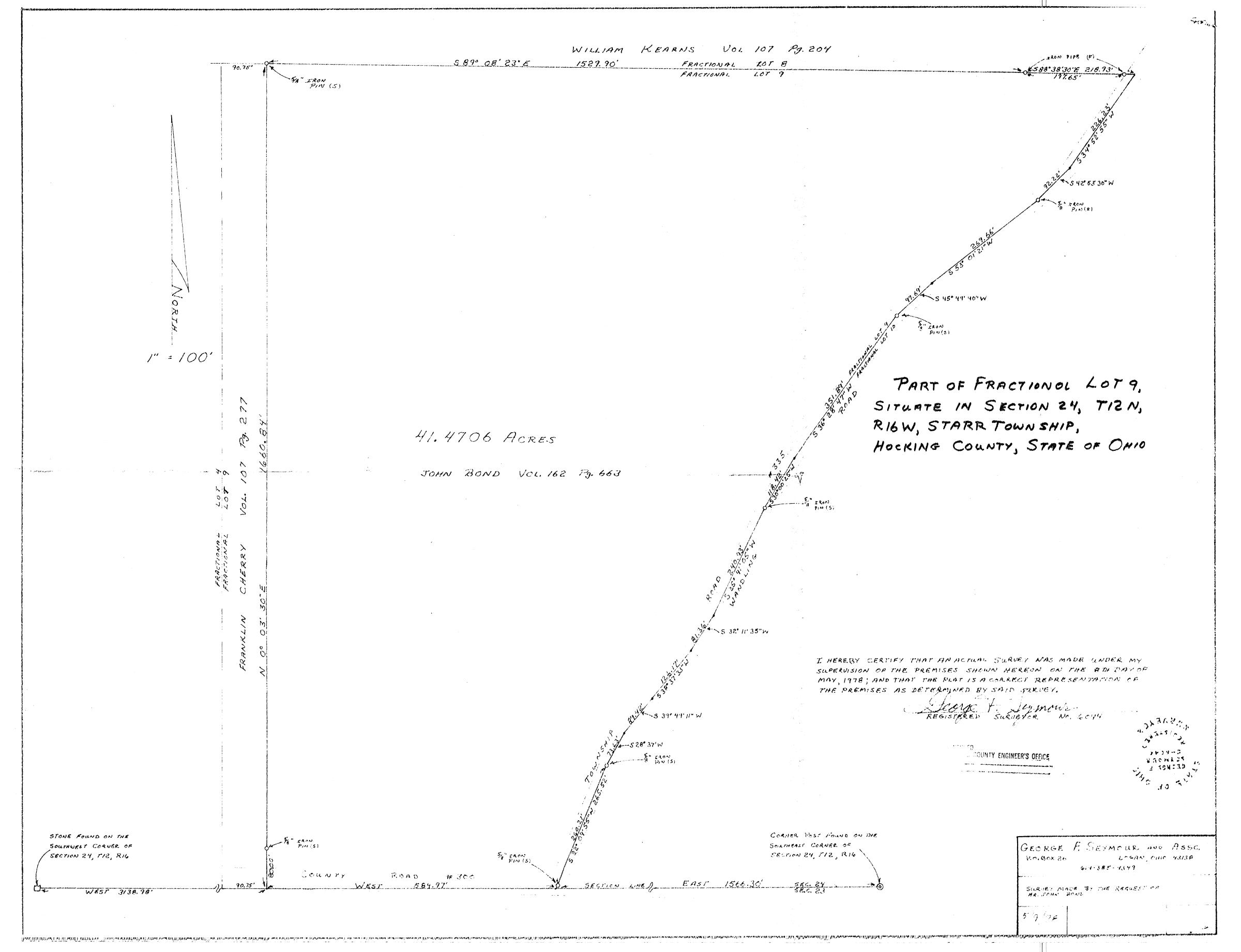
Approver Mathematically

Sunti Engineer's office

M. AwDate 10-30-95

Existing Proces





Starr Twp.

P. O. Box 26

GEORGE F. SEYMOUR & ASSOCIATES Engineering, Surveying & Mapping Service Logan, Ohio 43138

Description of Survey for John Bond

Phone: 614.385-4349

Being a part of Fractional Lot 9 situate in Section 24, Tl2N, R16W, Starr Township, Hocking County, State of Ohio, and more particularly described as follows:

Beginning at a point on the south line of Section 24, T12N, R16W, from which a post marking the southeast corner of said section bears East a distance of 1566.30 feet;

Thence with the south line of said section, West a distance of 584.97 feet to a point, from which the southwest corner of Fractional Lot 9 bears West a distance of 90.75 feet;

Thence leaving the south line of said section, North 0° 03' 30" East, passing through a 5/8" iron pin set at 80.00 feet, going a total distance of 1660.84 feet to a 5/8" iron pin set on the north line of Fractional Lot 9, from which the northwest corner of said fractional lot bears North 89° 08* 23" West a distance of 90.75 feet;

Thence with the north line of said fractional lot, South 89° 08' 23" East a distance of 1529.90 feet to an iron pipe found on the southwest corner of a 2.00 acre tract as recorded in Deed Book 107 at page 428, Hocking County Recorder's Office;

Thence with the south line of said 2.00 acre tract, South 88° 38' 30" East, passing through an iron pipe found at 197.65 feet, going a total distance of 218.93 feet to a point in the center of Township Road 335:

Thence with the center of said road the following twelve courses:

- (1) South 34° 52' 55" West a distance of 226.23 feet to a point,
- (2) South 42° 53' 30" West a distance of 92.22 feet to a 5/8" iron pin,
- (3) South 53° 01' 21" West a distance of 269.66 feet to a point,
- (4) South 45° 49' 40" West a distance of 97.69 feet to a 5/8" iron pin,
- (5) South 36° 28' 47" West a distance of 351.89 feet to a point,
- (6) South 30° 00° 25" West a distance of 118.42 feet to a 5/8" iron pin,
- (7) South 25° 41' 05" West a distance of 240.93 feet to a point,
- (8) South 32° 11' 35" West a distance of 81.36 feet to a point,

(continued)

P. O. Box 26

GEORGE F. SEYMOUR & ASSOCIATES Engineering, Surveying & Mapping Service Logan, Ohio 43138

Phone: 614/385-4349

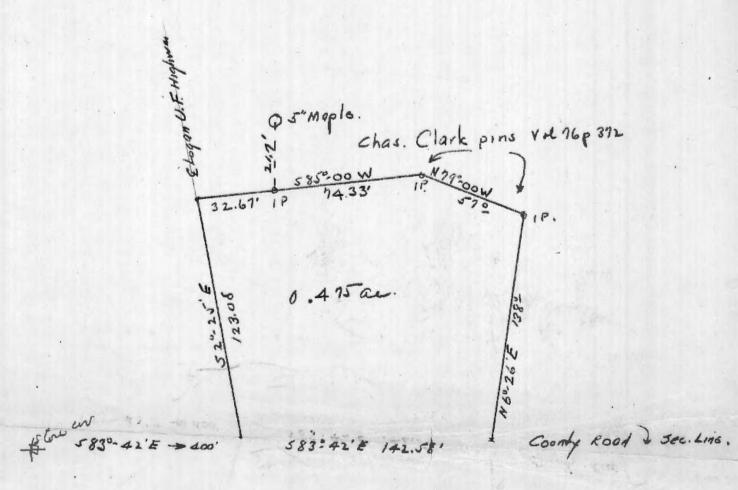
Description of Survey for John Bond

- (9) South 38° 37' 33" West a distance of 126.17 feet to a point,
- (10) South 39° 49' 11" West a distance of 89.42 feet to a point,
- (11) South 28° 37' West a distance of 73.63 feet to a 5/8" iron pin, and
- (12) South 22° 09' 55" West, passing through a 5/8" iron pin set in the junction of Township Road 335 and County Road 300 at 260.27 feet, going a total distance of 265.52 feet to the place of beginning, containing 41.4706 acres, more or less, subject to all legal highways and easements of record.

The above described tract was surveyed by George F. Seymour, Ohio Registered Surveyor No. 6044, May 8, 1978

APPROVED

HOCKING COUNTY ENGINEER'S OFFICE



Donated, June 1982, by ALBERT W. SEABRIGHT, P.E., P.C. COUNTY ENGINEER 1949 - 1964

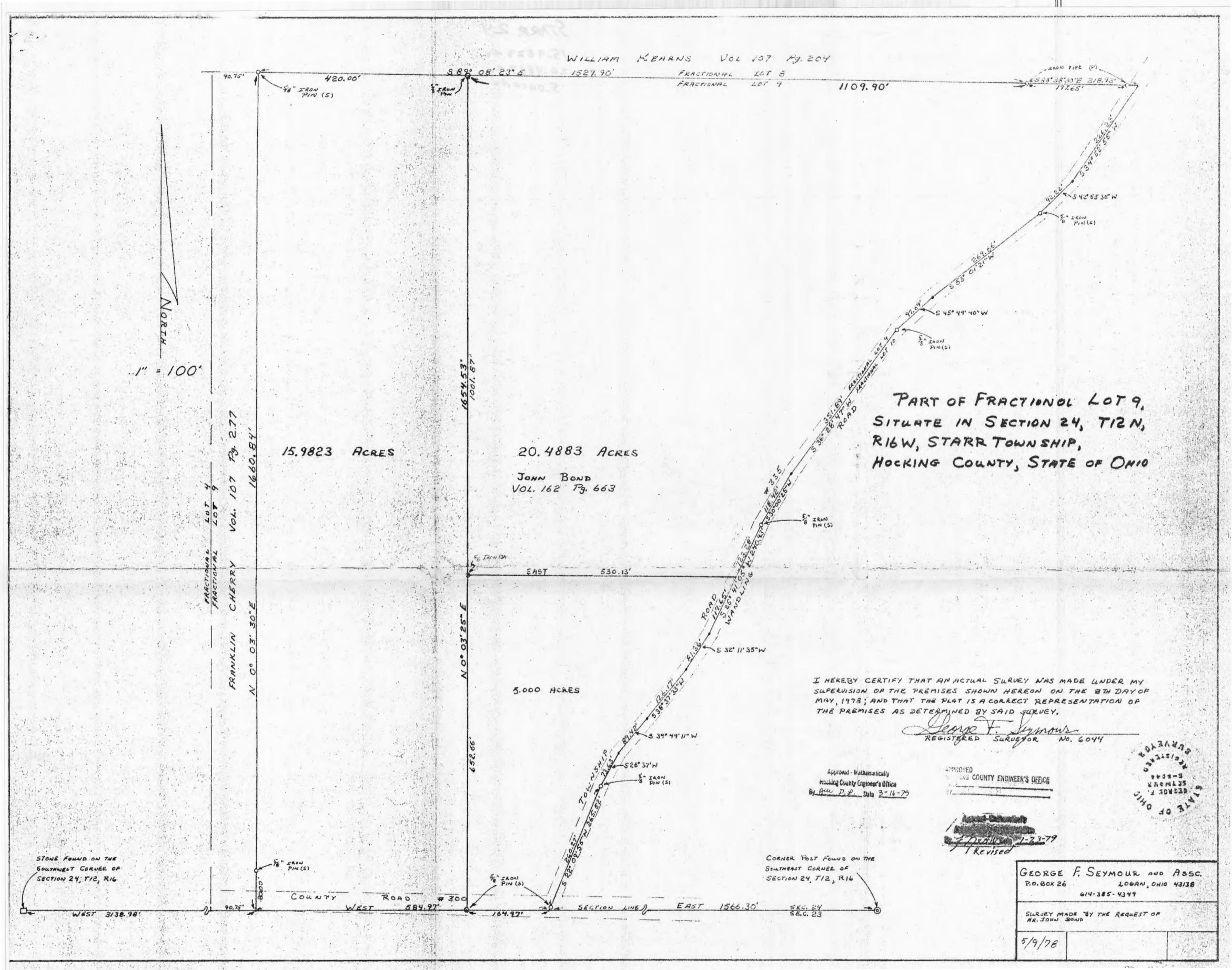
AW Sealight

Description of Chao Hamblin Sail. Solution 24 Stan Top Hocking Culy who.

Being the residue of land owned by Clas Hamblin, deceased, solute Section 24, Tourship 12 N, Range 16 M stew Tup, Hocking County, State of who more porbulally described as follows: -Beginning at and impin, a call in the deal to clark of the clark of th said deed; theme south 850-00'West 74.33 feet to an in pin, a 5" maple bears North 21.7 jut; there continuing with said bearings South 850-00'West 32,67 flat to the center of the Logan-Union France State Highway; there South 2°- 25' East 423.08 Het with the said center of the Highway to the courth line of the said section; stone at the South west concer of the said section 24 there South 83"-42 East 142,58 It with the said south line to a pointing the County Road; theme North 6°-26' East 138 get to the place of beginning withing 0.475 aucs.

AW Sealny W Jan 2101943

Wennich you will law to accept the penil description, - Sunday no stronger



GEORGE F. SEYMOUR & ASSOCIATES Engineering, Surveying & Mapping Service Logan, Ohio 43138

Phone: 614/385-4349

Description of Survey for John Bond

Being a part of Fractional Lot 9 situate in Section 24, T12N, R16W, Starr Township, Hocking County, State of Ohio, and more particularly described as follows:

Beginning at a point on the south line of Section 24, T12N, R16W, from which a post marking the southeast corner of said section bears East a distance of 1566.30 feet;

Thence with the south line of said section, West a distance of 164.97 feet to a 5/8" iron pin;

Thence leaving the south line of said section, North 0° 03' 25" East a distance of 1654.53 feet to a 5/8" iron pin set on the north line of Fractional Lot 9;

Thence with the north line of said fractional lot, South 89° 08' 23" East a distance of 1109.90 feet to an iron pipe;

Thence continuing with said north line, South 88° 38' 30" East, passing through an iron pipe found at 197.65 feet, going a total distance of 218.93 feet to a point in the center of Township Road 335;

Thence leaving the north line of said fractional lot and with the center of Township Road 335 the following twelve courses:

- (1) South 34° 52' 55" West a distance of 226.23 feet to a point,
- (2) South 42° 53' 30" West a distance of 92.22 feet to a 5/8" iron pin,
- (3) South 53° 01' 21" West a distance of 269.66 feet to a point,
- (4) South 45° 49' 40" West a distance of 97.69 feet to a 5/8" iron pin,
- (5) South 36° 28' 47" West a distance of 351.89 feet to a point,
- (6) South 30° 00' 25" West a distance of 118.42 feet to a 5/8" iron pin,
- (7) South 25° 41' 05" West a distance of 240.93 feet to a point,
- (8) South 32° 11' 35" West a distance of 81.36 feet to a point,
- (9) South 38° 37' 33" West a distance of 126.17 feet to a point,
- (10) South 39° 49' 11" West a distance of 89.42 feet to a point,
- (11) South 28° 37' West a distance of 73.63 feet to a 5/8" iron pin,
- (12) South 22° 09'55" West, passing through a 5/8" iron pin set in the junction of Township Road 335 and County Road 300 at 260.27 feet, going a total distance of 265.52 feet to the place of beginning, containing 25.4883 acres, more or less, subject to the right of ways of Township Road 335 and County Road 300 and all easements of record.

The above described tract was surveyed by George F. Seymour, Ohio Registered Surveyor No. 6044, May 8, 1978.

Approved - Mathematica: Hocking County Engineer's Office

By 11 1 1 Dat 1-23-79

Seymour-Shaw & Associates, Inc.

Consulting Engineers & Surveyors

WILLIAM R. SHAW, P.E. GEORGE F. SEYMOUR, P.S. PHONE 614 - 385-4349 615 WALHONDING AVE. LOGAN, OHIO 43138

Description of Survey for John Bond

Being a part of Fractional Lot 9 situate in Section 24, T12N, R16W, Starr Township, Hocking County, State of Ohio, and more particularly described as follows:

Beginning at a 5/8" iron pin set on the north line of Fractional Lot 9 in Section 24, Tl2N, R16W, from which the northwest corner of said fractional lot bears North 89° 08' 23" West a distance of 510.75 feet;

Thence with the north line of said fractional lot, South 89° 08' 23" East a distance of 1109.90 feet to an iron pipe;

Thence continuing with said north line, South 88° 38' 30" East, passing through an iron pipe found at 197.65 feet, going a total distance of 218.93 feet to a point in the center of Township Road 335;

Thence with the center of said road the following seven courses:

(1) South 34° 52' 55" West a distance of 226.23 feet to a point,

(2) South 42° 53' 30" West a distance of 92.22 feet to a 5/8" iron pin,

(3) South 53° 01' 21" West a distance of 269.66 feet to a point,

(4) South 45° 49' 40" West a distance of 97.69 feet to a 5/8" iron pin,

(5) South 36° 28' 47" West a distance of 351.89 feet to a point,

(6) South 30° 00' 25" West a distance of 118.42 feet to a 5/8" iron pin, and

(7) South 25° 41' 05" West a distance of 123.28 feet to a point; Thence leaving the center of said road, West a distance of 530.13 feet to a 5/8" iron pin;

Thence North 0° 03' 25" East a distance of 1001.87 feet to the place of beginning, containing 20.4883 acres, more or less, subject to the right of way of Township Road 335.

The above described tract was surveyed by George F. Seymour, Ohio Registered Surveyor No. 6044, May 8, 1978.

Hoy F. Seymour