

THIS CERTIFICATION WAS MADE BY ME ON THIS 19 DAY OF FEBRUARY, 2003.

Server - Seymour

GEORGE F. SEYMOUR
OHIO PROFESSIONAL SURVEYOR NO. 6044

©2003 SEYMOUR & ASSOCIATES

# EXHIBIT "A" 1.8573 ACRE TRACT

Being a part of the tract of land that is now or formerly in the name of Theresa and Larry Gene Nixon, as recorded in Deed Book 199 at page 72, Hocking County Recorder's Office, said tract being part of Northwest quarter of Section 30 and part of the Northeast quarter of Section 36, T12N, R16W, Starr Township, Hocking County, State of Ohio, and being more particularly described as follows:

Beginning at a 5/8" X 30" iron pin with a plastic identification cap set at the Southwest corner of Section 25, Green Township, T13N, R16W;

Thence along the South line of Section 25 (Green Township), and the North line of Section 30 (Starr Township), North 89 degrees 08 minutes 54 seconds East a distance of 150.00 feet to a 5/8" X 30" iron pin with a plastic identification cap set;

Thence leaving the North line of Section 30 (Starr Township), and the South line of Section 25 (Green Township), South 00 degrees 51 minutes 06 seconds East a distance of 150.00 feet to a 5/8" X 30" iron pin with a plastic identification cap set;

Thence South 89 degrees 08 minutes 54 seconds West, passing through the West line of Section 30 (Starr Township) at 151.33 feet and passing through a 5/8" X 30" iron pin with a plastic identification cap set at 452.84 feet, going a total distance of 492.84 feet to a point in the centerline of Nickel Plat Road, County Road 13;

Thence along the centerline of County Road 13, North 31 degrees 08 minutes 06 seconds West a distance of 91.44 feet to a point;

Thence North 37 degrees 33 minutes 11 seconds West a distance of 88.60 feet to a point on the North line of Section 36 (Starr Township) and the South line of Section 31 (Green Township);

Thence along the North line of Section 36 (Starr Township), North 89 degrees 08 minutes 54 seconds East, passing through a 5/8" X 30" iron pin with a plastic identification cap set at 40.00 feet, going a total distance of 441.90 feet to the point of beginning containing 1.8573 acres, more or less, with 1.3385 acres being in Section 36 (Starr Township) and 0.5188 acres being in Section 30 (Starr Township), and subject to the right-of-way of County Road 13 and all easements of record.

All 5/8" X 30" iron pins with plastic identification caps set are stamped "Seymour & Associates".

The bearings used in the above described tract were based on monumentation found on the South line of Section 25 (Green Township) and are for the determination of angles only.

The above described tract was surveyed by George F. Seymour, Ohio Professional Surveyor No. 6044, in February of 2003.

CONDITIONAL APPROVAL/ TRANSFER Not to be used as separate building site or transferred as an independent parcel in the future without Planning Commission and/or Health Department approval

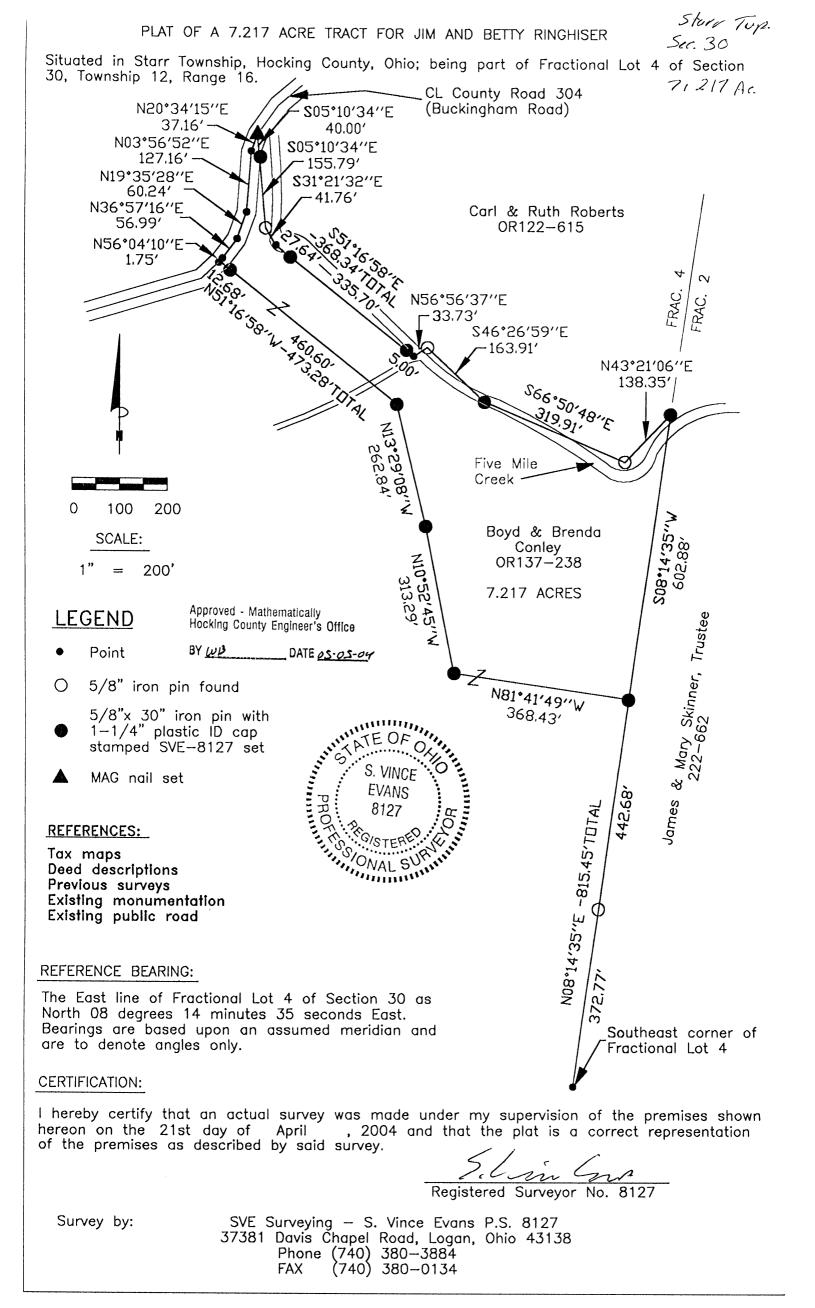
Approved - Mathematically Hocking County Engineer's Office

BY FN WD DATE 02-30-03

George F. Seymour, P.S. 6044

FEB 19 03
Date

Seymour & Associa: 830 W. Hunter St. Logan, Ohio 43138



### SURVEY DESCRIPTION OF A 7.217 ACRE TRACT FOR JIM AND BETTY RINGHISER

Situated in Starr Township, Hocking County, Ohio; being part of Fractional Lot 4 of Section 30, Township 12, Range 16; and being more particularly described as follows:

Being part of a 35.5364 acre tract as described in deed book Volume OR137, Page 238 to Boyd and Brenda Conley.

Commencing at a Point at the Southeast corner of Fractional Lot 4 of Section 30 of Starr Township;

Thence with the east line of said Fractional Lot 4, North 08 degrees 14 minutes 35 seconds East a distance of 815.45 feet to a 5/8" iron pin set, passing a 5/8" iron pin found at a distance of 372.77 feet to the point of **Beginning** of the tract of land to be described;

Thence leaving the east line of said Fractional Lot 4, North 81 degrees 41 minutes 49 seconds West a distance of 368.43 feet to a 5/8" iron pin set;

Thence North 10 degrees 52 minutes 45 seconds West a distance of 313.29 feet to a 5/8" iron pin set; Thence North 13 degrees 29 minutes 08 seconds West a distance of 262.84 feet to a 5/8" iron pin set; Thence North 51 degrees 16 minutes 58 seconds West a distance of 473.28 feet to a Point in the centerline of County Road 304 (Buckingham Road), passing a 5/8" iron pin set at a distance of 460.60 feet;

Thence with the centerline of said County Road 304 (Buckingham Road), the following bearings and distances:

- 1) North 56 degrees 04 minutes 10 seconds East a distance of 1.75 feet to a Point;
- 2) North 36 degrees 57 minutes 16 seconds East a distance of 56.99 feet to a Point;
- 3) North 19 degrees 35 minutes 28 seconds East a distance of 60.24 feet to a Point;
- 4) North 03 degrees 56 minutes 52 seconds East a distance of 127.16 feet to a Point;
- 5) North 20 degrees 34 minutes 15 seconds East a distance of 37.16 feet to a MAG nail set;

Thence leaving the centerline of said County Road 304 (Buckingham Road), South 05 degrees 10 minutes 34 seconds East a distance of 40.00 feet to a 5/8" iron pin set;

Thence South 05 degrees 10 minutes 34 seconds East a distance of 155.79 feet to a 5/8" iron pin found; Thence South 31 degrees 21 minutes 32 seconds East a distance of 41.76 feet to a Point in Five Mile Creek; Thence South 51 degrees 16 minutes 58 seconds East a distance of 368.34 feet to a point in a small stream, passing a 5/8" iron pin set at a distance of 27.64 feet and 363.34 feet;

Thence crossing said Five Mile Creek, North 56 degrees 56 minutes 37 seconds East a distance of 33.73 feet to a 5/8" iron pin found;

Thence South 46 degrees 26 minutes 59 seconds East a distance of 163.91 feet to a 5/8" iron pin set in said Five Mile Creek;

Thence South 66 degrees 50 minutes 48 seconds East a distance of 319.91 feet to a 5/8" iron pin found; Thence North 43 degrees 21 minutes 06 seconds East a distance of 138.35 feet to a 5/8" iron pin set on the east line of Fractional Lot 4;

Thence with the east line of Fractional Lot 4, South 08 degrees 14 minutes 35 seconds West a distance of 602.88 feet to the point of beginning and containing 7.217 acres, more or less, subject to the public easement of said County Road 304 (Buckingham Road) and any other public or private easements of record.

The above 7.217 acre survey was based upon information obtained from tax maps, deed descriptions, previous surveys, existing monumentation, and an existing public road. The reference bearing for this survey is the east line of Fractional Lot 4 of Section 30 as North 08 degrees 14 minutes 35 seconds East. Bearings are based upon an assumed meridian and are to denote angles only.

All iron pins set by this survey are 5/8" by 30" and are capped by a 1-1/4" plastic identification cap stamped "SVE-8127".

The above described property was surveyed by S. Vince Evans, Ohio Registered Surveyor No. 8127, on April 21, 2004.

ONAL SU

S. Vince Evans, P. S. 8127

Gilin hus

Survey by: SVE Surveying

S. Vince Evans, P. S. 8127 37381 Davis Chapel Road Logan, Ohio 43138 Phone (740) 380-3884 FAX (740) 380-0134 Approved - Mathematically Hocking County Engineer's Office BY WA DATE 05-05-04

GREEN 47

No.63 D

W. W. W. C. C. Ta

Ta ta ta

Ta ta

Toyin 1734

Starr 30

STARR 30 GREEN 24

o stone

	Woces to surveys in Sec 24. TP. 13. R. 16.
1	Sur Beying at A a Hic 24 r dia SIIW 2+2 ft // B Woak 30 rdia N32 W 122 ft 8,00k 24 N81. 8. 122 ft
	Walnut 6 55 6 81 M C Hot 20 N 410 W 41 +2 ft D Buch 24 dry S 50 2 6 65+3 ft Her 18 2 1/1/ 9.0-9
	Eth Shaw duft Surgay Much 28" 1894 H. M. Alekan SHCO 0  Begining at A a stone locus s" 1894 No Nokan SHCO 0  Course" SCHE 9-2 15 D locus 6" of his Green of the Box of the National Nat
-	Begining at A a stone locus s" want 302W 292 W vair 42W B SW Con House N1528 462ff
-	Bris Lat 1 1 t 1 1 t 1 t 1 t 1 t 1 t 1 t 1 t 1
Ŀ	Boing tant of let 4 I centify the foregoing to Re a true flat and disscription of Survey mode By me april 9.1901
	Those S. H.Co the foregoing lots Were Surgery of Bry order of anciling Boy and
	Should how Bun platted in Section 24 of Stars T.P.
	om shaw stico
	OF SURVEYS BOOK
-	#1 PAGE #24+#25
	HOCKING COUNTY ENGINEERS
1	OFFICE
A complete of the second secon	
maky and y air a beginning to the control of the co	
عندناه المستحد المستحد المستحدد الم	
را حدد الماسية المستحد المستحدد المستحد	

. .

.

# Seymour & Associates 830 West Hunter Street Logan, Ohio 43138 740-385-4349 FAX: 740-385-5954 SURVEYING EINGINERING email: seysurv@hocking.net

### PLAT OF SURVEY

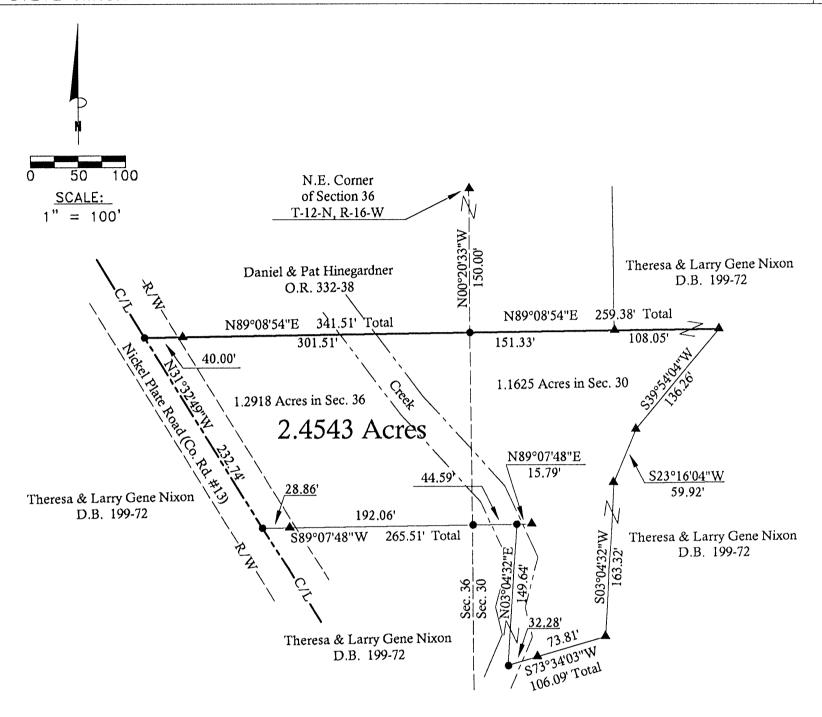
SITUATED IN THE STATE OF OHIO,
COUNTY OF HOCKING,
TOWNSHIP OF STARR
AND BEING A PART OF THE NE 1/4 OF
SECTION 36, AND A PART OF THE NW 1/4
OF SECTION 30, T-12-N, R-16-W,



DAIE: 08-05-08 DRAWN BY: GFS

> <u>J08</u> **∦:** S36081

FOR: STEVE NIXON



### LEGEND

- Point
- ▲ 5/8" x 30" iron pin with 1-1/4" plastic ID cap stamped SEYMOUR & ASSOC. set or previously set in February 2006

### BASIS OF BEARINGS:

Bearings derived from monumentation found on the East line of Section 36 as bearing North 00 degrees 20 minutes 33 seconds West and are for the determination of angles only. APPROVED MATHEMATICALLY

Hocking County Engineer's Office

By: CW Date; M. S. D. ≤ Y. ○S

### REFERENCES:

County tax maps Deeds as noted Previous surveys

I HEREBY CERTIFY THAT THIS PLAT WAS PREPARED FROM AN ACTUAL FIELD SURVEY OF THE PREMISES IN <u>AUGUST</u> OF 2008 AND FROM EXISTING PUBLIC RECORDS AND THAT SAID PLAT CORRECTLY SHOWS THE LIMITS OF THE PARCEL TO BE CONVEYED.

THIS CERTIFICATION WAS MADE BY ME ON THIS \_\_\_\_\_ DAY OF \_\_AUGUST\_, 2008.

GEORGE F. SEYMOUR

OHIO PROFESSIONAL SURVEYOR NO. 6044

©2008 SEYMOUR & ASSOCIATES



# EXHIBIT "A" 2.4543 ACRE TRACT

Being a part of the tract of land that is now or formerly in the name of Theresa and Larry Gene Nixon, as recorded in Deed Book 199 at page 72, Hocking County Recorder's Office, said tract being part of Northwest quarter of Section 30 and part of the Northeast quarter of Section 36, T12N, R16W, Starr Township, Hocking County, State of Ohio, and being more particularly described as follows:

Beginning at a point on the east line of Section 36 from which a 5/8" X 30" iron pin with a plastic identification cap set at the Northeast corner of Section 36, Starr Township, T12N, R16W bears North 00 degree 20 minutes 33 seconds West a distance of 150.00 feet;

Thence along the south line of a tract as recorded in Official Record 332 at page 38, North 89 degrees 08 minutes 54 seconds East, passing through a 5/8" iron pin set at 151.33 feet, going a total distance of 259.38 feet to a 5/8" set;

Thence South 39 degrees 54 minutes 04 seconds West a distance of 136.26 feet to a 5/8" iron pin set;

Thence South 23 degrees 16 minutes 04 seconds West a distance of 59.92 feet to a 5/8" iron pin set;

Thence South 03 degrees 04 minutes 32 seconds West a distance of 163.32 feet to a 5/8" iron pin set;'

Thence South 73 degrees 34 minutes 03 seconds West, passing through a 5/8" iron pin set at 73.81 feet, going a total distance of 106.09 feet to a point in the creek;

Thence North 03 degrees 04 minutes 32 seconds East a distance of 149.64 feet to a point in the creek from which a 5/8" iron pin set for reference bears North 89 degrees 07 minutes 48 seconds East a distance of 15.79 feet;

Thence South 89 degrees 07 minutes 48 seconds West, crossing the west line of Section 30 at 44.59 feet and passing through a 5/8" iron pin set at 236.65 feet, going a total distance of 265.51 feet to a point in the centerline of Nickel Plate Road, County Road 13;

Thence along the centerline of County Road 13, North 31 degrees 32 minutes 49 seconds West a distance of 232.74 feet to a point;

Thence leaving said road, North 89 degrees 08 minutes 54 seconds East, passing through a 5/8" iron pin set at 40.00 feet, going a total distance of 341.51 feet to the point of beginning, containing 1.2918 acres being in Section 36 (Starr Township) and 1.1625 acres being in Section 30 (Starr Township), making a total of 2.4543 acres, more or less, and subject to the right-of-way of County Road 13 and all easements of record.

All iron pins set or previously set on a survey in February 2006 are 5/8" X 30" with a 1  $\frac{1}{4}$ " plastic identification caps stamped "Seymour & Associates".

The bearings used in this tract were based on monumentation found on the East line of Section 36 (Starr Township) as bearing North 00 degree 20 minutes 33 seconds West and are for the determination of angles only.

This description was prepared from a survey by George F. Seymour, Ohio Professional Surveyor No. 6044, in August of 2008.

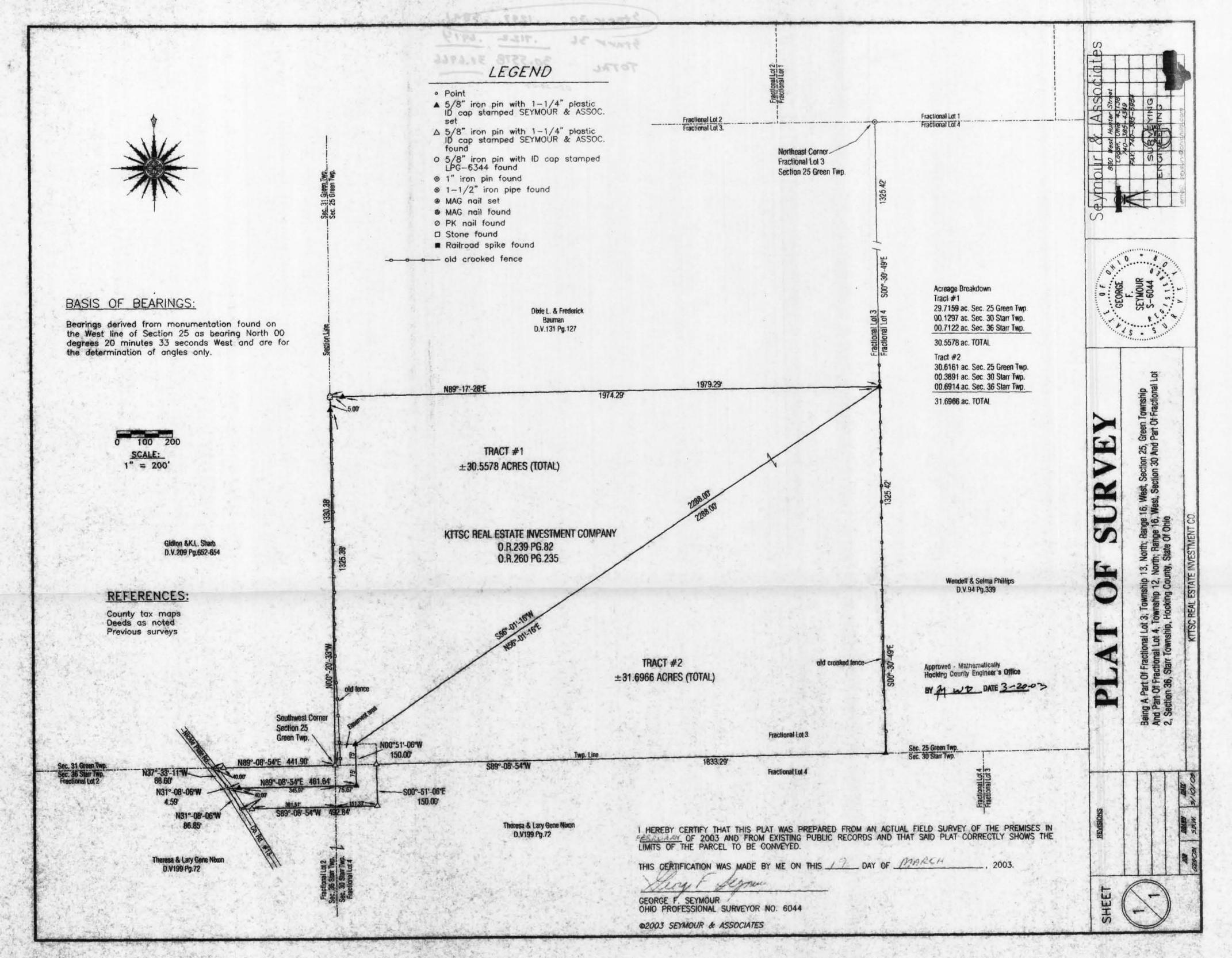
George F. Seymour, P.S. 6044

GEORGE F. SEYMOUR S-6044

SONAL SURMAN

8-05-08 Date

APPROVED MATHEMATICALLY
Hocking County Engineer's Office
By: CW Date: M. 8 D. 5 Y. 08



## EXHIBIT "A" TRACT I – 30.5578 ACRES

Being a part of the tract of land that is now or formerly in the name of KTTSC Real Estate Investment Company, as recorded in Official Record 239 at page 82 and Official Record 260 at page 235, Hocking County Recorder's Office, said tract being a part of Fractional Lot 3 in Section 25, T13N, R16W, Green Township, and part of Fractional Lot 4 in Section 30, and part of Fractional Lot 2 in Section 36, T12N, R16W, Starr Township, Hocking County, State of Ohio, and being more particularly described as follows:

Beginning for reference at a 1" iron pin found on the Northeast corner of Fractional Lot 3, Section 25 (Green Township), T13N, R16W;

Thence along the East line of Fractional Lot 3, and the West line of Fractional Lot 4, South 00 degrees 30 minutes 49 seconds East a distance of 1,325.42 feet to a 5/8" X 30" iron pin with a plastic identification cap set, said pin being the principle place of beginning of the tract herein described;

Thence leaving the East line of Fractional Lot 3, and through the Grantor's land, South 56 degrees 01 minute 16 seconds West a distance of 2,288.00 feet to a 5/8" X 30" iron pin with a plastic identification cap set;

Thence South 00 degrees 51 minutes 06 seconds East, crossing the South line of Section 25 (Green Township) and the North line of Section 30 (Starr Township) at 75.00 feet, going a total distance of 150.00 feet to a 5/8" X 30" iron pin with a plastic identification cap set;

Thence South 89 degrees 08 minutes 54 seconds West, crossing the West line of Section 30 (Starr Township) at 75.67 feet and passing through a 5/8" X 30" iron pin with a plastic identification cap set 421.64 feet, going a total distance of 461.64 feet to a point in the centerline of Nickel Plate Road (County Road 13);

Thence along the centerline of said road, North 31 degrees 08 minutes 06 seconds West a distance of 4.59 feet to a point;

Thence continuing along said road, North 37 degrees 33 minutes 11 seconds West a distance of 88.60 feet to a point on the North line of Section 36 (Starr Township) and the South line of Section 31 (Green Township);

Thence leaving said road, and along said section line, North 89 degrees 08 minutes 54 seconds East, passing through a 5/8" X 30" iron pin with a plastic identification cap stamped "Seymour & Associates" found at 40.00 feet, going a total distance of 441.90 feet to a 5/8" X 30" iron pin with a plastic identification cap stamped "Seymour & Associates" found at the Southeast corner of Section 30 (Green Township) and the Southwest corner of Section 25 (Green Township);

Thence along the West line of Section 25 (Green Township), North 00 degrees 20 minutes 33 seconds West, passing through a 5/8" X 30" iron pin with a plastic identification cap set at 1,325.38 feet, going a total distance of 1,330.38 feet to a 36" White Oak Tree at the Southwest corner of a tract in the name of Dixie L. and Frederick Bauman, recorded in Deed Book 131 at page 127;

# EXHIBIT "A" TRACT I – 30.5578 ACRES (Con't)

Thence along said tract, North 89 degrees 17 minutes 28 seconds East, passing through a 5/8" X 30" iron pin with a plastic identification cap set at 5.00 feet, going a total distance of 1,979.29 feet to the principle place of beginning containing 30.5578 acres, more or less, of which 29.7159 acres being in Section 25 (Green Township), 0.1297 acres being in Section 30 (Starr Township) and .7122 acres being in Section 36 (Starr Township), and subject to the right-of-way of County Road 13 and all easements of record.

The portion of the above described tract, which is located in Section 30 and 36 and recorded in Official Record 260 at page 235, is subject to an ingress-egress easement over the whole portion. Said easement being retained by KTTSC Real Estate Investment Company is to be used jointly by the Grantee and Grantor herein and the owner of the tract in the name of Theresa and Larry Nixon, as recorded in Deed Book 199 at page 72, their heirs and assigns, said easement area is to be used for ingress-egress to the 30.5578 acre tract and the 31.6966 acre tract;

Included with the above described tract is a common easement area to be utilized by the 30.5578 acres tract and the 31.6966 acre tract as created from this survey, said easement area being more particularly described as follows:

Beginning at a 5/8" X 30" iron pin with a plastic identification cap stamped "Seymour & Associates" found on the Southwest corner of Section 25 (Green Township);

Thence along the West line of Section 25, North 00 degrees 20 minutes 33 seconds West a distance of 75.00 feet to a point;

Thence leaving the West line of Section 25, North 89 degrees 08 minutes 54 seconds East a distance of 150.00 feet to a point;

Thence South 00 degrees 51 minutes 06 seconds East a distance of 75.00 feet to a 5/8" X 30" iron pin with a plastic identification cap stamped "Seymour & Associates" found on the South line of Section 25;

Thence along the South line of Section 25, South 89 degrees 08 minutes 54 seconds West a distance of 150.00 feet to the termination of said easement;

All 5/8" X 30" iron pins with plastic identification caps set are stamped "Seymour & Associates".

The bearings used in the above described tract were based on monumentation found on the West line of Section 25 (Green Township) as bearing North 00 degrees 20 minutes 33 seconds West and are for the determination of angles only.

The above described tract was surveyed by George F. Seymour, Ohio Professional Surveyor No. 6044, in February of 2003.

Approved - Mathematically Hocking County Engineer's Office

BY 41 WB DATE 3-20-03

3-19-03

SONAL SUR

Date

# EXHIBIT "A" TRACT II – 31.6966 ACRES

Being a part of the tract of land that is now or formerly in the name of KTTSC Real Estate Investment Company, as recorded in Official Record 239 at page 82 and Official Record 260 at page 235, Hocking County Recorder's Office, said tract being a part of Fractional Lot 3, T13N, R16W, in Section 25 in Green Township, part of Fractional Lot 4 in Section 30, and part of Fractional Lot 2 in Section 36, T12N, R16W, Starr Township, Hocking County, State of Ohio, and being more particularly described as follows:

Beginning for reference at a 1" iron pin found on the Northeast corner of Fractional Lot 3, Section 25 (Green Township), T13N, R16W;

Thence along the East line of Fractional Lot 3, South 00 degrees 30 minutes 49 seconds East a distance of 1,325.42 feet to a 5/8" X 30" iron pin with a plastic identification cap set, said pin being the principle place of beginning of the tract herein described;

Thence continuing along the East line of Fractional Lot 3, South 00 degrees 30 minutes 49 seconds East a distance of 1,325.42 feet to a 5/8" X 30" iron pin with a plastic identification cap set on the South line of Section 25 (Green Township), and the North line of Section 30 (Starr Township);

Thence along said line, South 89 degrees 08 minutes 54 seconds West a distance of 1,833.29 feet to a 5/8" X 30" iron pin with a plastic identification cap stamped "Seymour & Associates" found;

Thence leaving said line, South 00 degrees 51 minutes 06 seconds East a distance of 150.00 feet to a 5/8" X 30" iron pin with a plastic identification cap stamped "Seymour & Associates" found;

Thence South 89 degrees 08 minutes 54 seconds West, crossing the West line of Section 30 (Starr Township) and the East line of Section 36 (Starr Township) at 151.33 feet and passing through a 5/8" X 30" iron pin with a plastic identification cap stamped "Seymour & Associates" found at 452.84 feet, going a total distance of 492.84 feet to a point in the centerline of Nickel Plate Road (County Road 13);

Thence along the centerline of said road, North 31 degrees 08 minutes 06 seconds West a distance of 86.85 feet to a point;

Thence leaving the centerline of said road, North 89 degrees 08 minutes 54 seconds East, passing through a 5/8" X 30" iron pin with a plastic identification cap set at 40.00 feet, and crossing the East line of Section 36 (Starr Township) and the West line of Section 30 (Starr Township) at 385.97 feet, going a total distance of 461.64 feet to a 5/8" X 30" iron pin with a plastic identification cap set;

Thence North 00 degrees 51 minutes 06 seconds West, crossing the North line of Section 30 (Starr Township) and the South line of Section 25 (Green Township) at 75.00 feet, going a total distance of 150.00 feet to a 5/8" X 30" iron pin with a plastic identification cap set;

# EXHIBIT "A" TRACT II – 31.6966 ACRES (Con't)

Thence North 56 degrees 01 minute 16 seconds East a distance of 2,288.00 feet to the principle place of beginning containing 31.6966 acres, more or less, of which 30.6161 acres being in Section 25 (Green Township), 0.3891 acres being in Section 30 (Starr Township) and .6914 acres being in Section 36 (Starr Township) and subject to the right-of-way of County Road 13 and all easements of record.

The portion of the above described tract, which is located in Section 30 and 36 and recorded in Official Record 260 at page 235, is subject to an ingress-egress easement over the whole portion. Said easement being retained by KTTSC Real Estate Investment Company is to be used jointly by the Grantee and Grantor herein and the owner of the tract in the name of Theresa and Larry Nixon, as recorded in Deed Book 199 at page 72, their heirs and assigns, said easement area is to be used for ingress-egress to the 30.5578 acre tract and the 31.6966 acre tract;

Included with the above described tract is a common easement area to be utilized by the 30.5578 acres tract and the 31.6966 acre tract as created from this survey, said easement area being more particularly described as follows:

Beginning at a 5/8" X 30" iron pin with a plastic identification cap stamped "Seymour & Associates" found on the Southwest corner of Section 25 (Green Township);

Thence along the West line of Section 25, North 00 degrees 20 minutes 33 seconds West a distance of 75.00 feet to a point;

Thence leaving the West line of Section 25, North 89 degrees 08 minutes 54 seconds East a distance of 150.00 feet to a point;

Thence South 00 degrees 51 minutes 06 seconds East a distance of 75.00 feet to a 5/8" X 30" iron pin with a plastic identification cap stamped "Seymour & Associates" found on the South line of Section 25;

Thence along the South line of Section 25, South 89 degrees 08 minutes 54 seconds West a distance of 150.00 feet to the termination of said easement;

All 5/8" X 30" iron pins with plastic identification caps set are stamped "Seymour & Associates".

The bearings used in the above described tract were based on monumentation found on the West line of Section 25 (Green Township) as bearing North 00 degrees 20 minutes 33 seconds West and are for the determination of angles only.

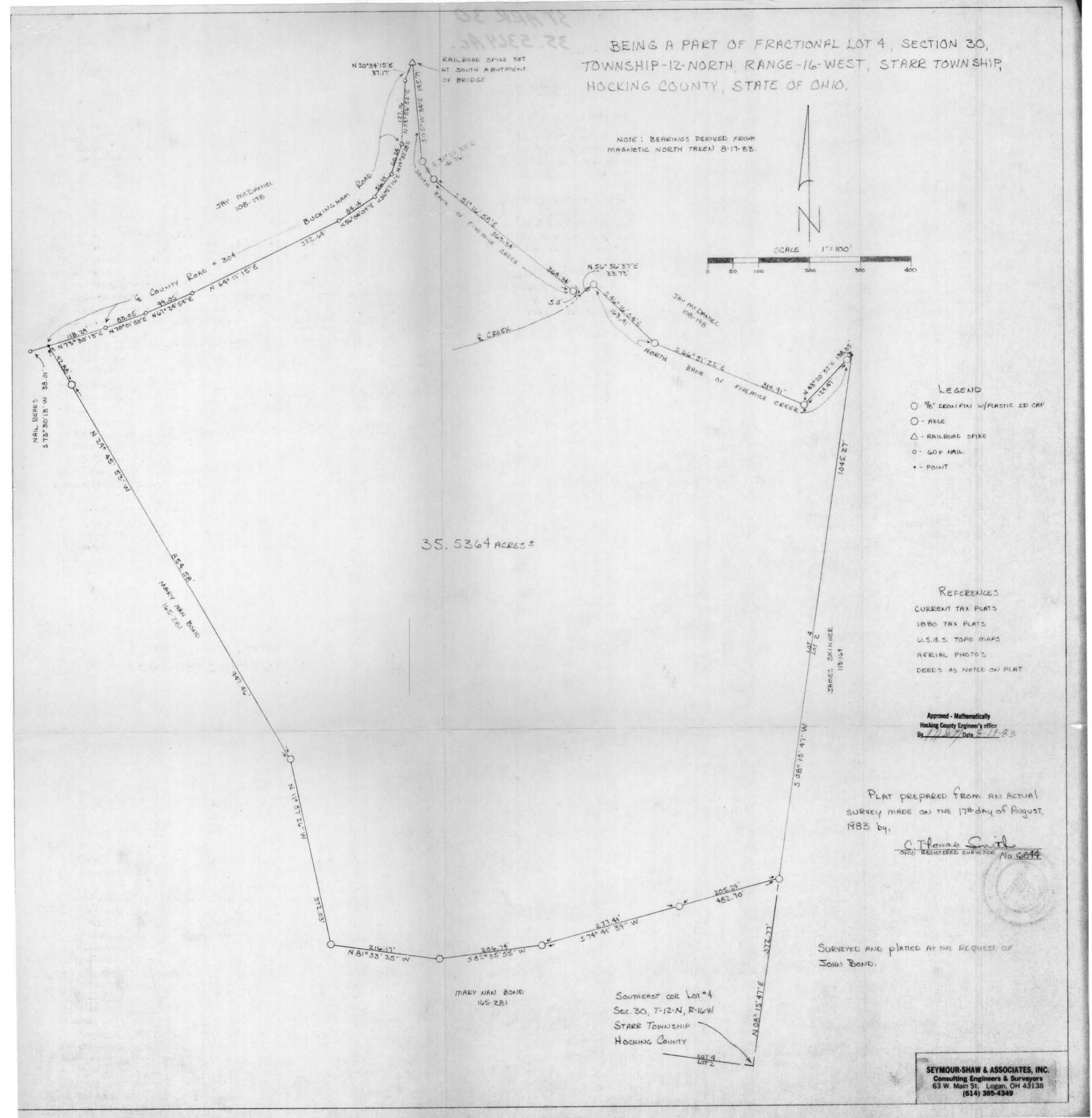
The above described tract was surveyed by George F. Seymour, Ohio Professional Surveyor No. 6044, in February of 2003.

Approved - Mathematically Hocking County Engineer's Office

BY Just DATE 3-20-03

3-19-03

Date



### Seymour-Shaw & Associates, Inc.

Consulting Engineers & Surveyors

WILLIAM R. SHAW, P.E., P.S. GEORGE F. SEYMOUR, P.S.

PHONE 614 - 385-4349 615 WALHONDING AVE. LOGAN, OHIO 43138

Description of Survey For John Bond

Being a tract of land last transferred to Mary Bond as recorded in Deed Book 165 at page 28, Hocking County Recorder's Office, said tract being a part of Fractional Lot 4 in Section 30, T12N, R16W, Starr Township, Hocking County, State of Ohio, and more particularly described as follows:

Beginning for reference at the southeast corner of Fractional Lot 4 in Section 30, T12N, R16W;

Thence with the lot line, North 8° 15' 47" East a distance of 372.77 feet to a 5/8" iron pin with I.D. cap set, said iron pin being the principal place of beginning for the tract herein described;

Thence leaving the lot line, South 74° 41' 39" West, passing a 5/8" iron pin with I.D. cap set at 205.29 feet, going a total distance of 482.70 feet to a 5/8" iron pin with I.D. cap set;

Thence South 82° 35' 55" West a distance of 206.74 feet to a 5/8" iron pin with I.D. cap set;

Thence North 81° 33' 35" West a distance of 216.17 feet to a 5/8" iron pin with I.D. cap set;

Thence North 11° 57' 26" West a distance of 372.03 feet to a 5/8" iron pin with I.D. cap set;

Thence North 29° 45' 53" West, passing an axle set at 854.58 feet, going a total distance of 947.46 feet to a point in the centerline of County Road #30%;

Thence with the centerline of said road the following nine courses:

- (1) North 73° 30' 13" East a distance of 118.29 feet to a nail set,
- (2) North 70° 01' 50" East a distance of 83.05 feet to a nail set,
- (3) North 67° 24' 54" East a distance of 99.05 feet to a nail set,
- (4) North 64° 11' 15" East a distance of 322.64 feet to a nail set,
- (5) North 56° 04' 09" East a distance of 84.14 feet to a nail set,
- (6) North 36° 57' 16" East a distance of 56.99 feet to a nail set,
- (7) North 19° 35' 28" East a distance of 60.24 feet to a nail set,
- (8) North 3° 56° 52" East a distance of 127.16 feet to a nail set, and
- (9) North 20° 34' 15" East a distance of 37.17 feet to a railroad spike set in the centerline of the south bridge abutment;

Thence with the south bank of Five Mile Creek, the following three courses:

(1) South 5° 10' 34" East a distance of 195.79 feet to a 5/8" iron pin with I.D. cap set,

### Seymour-Shaw & Associates, Inc.

Consulting Engineers & Surveyors

WILLIAM R. SHAW, P.E., P.S. GEORGE F. SEYMOUR, P.S.

PHONE 614 - 385-4349 615 WALHONDING AVE. LOGAN, OHIO 43138

Description of Survey for John Bond (cont.)

- (2) South 31° 21' 32" East a distance of 41.76 feet to a 5/8" iron pin with I.D. cap set, and
- (3) South 51° 16' 58" East, passing a 5/8" iron pin with I.D. cap set set at 363.34 feet on the west bank of a tributary to Five Mile Creek, going a total distance of 368.34 feet to the center-line of said tributary;

Thence crossing Five Mile Creek, North 56° 56' 37" East a distance of 33.73 feet to a 5/8" iron pin with I.D. cap set on the north bank of Five Mile Creek;

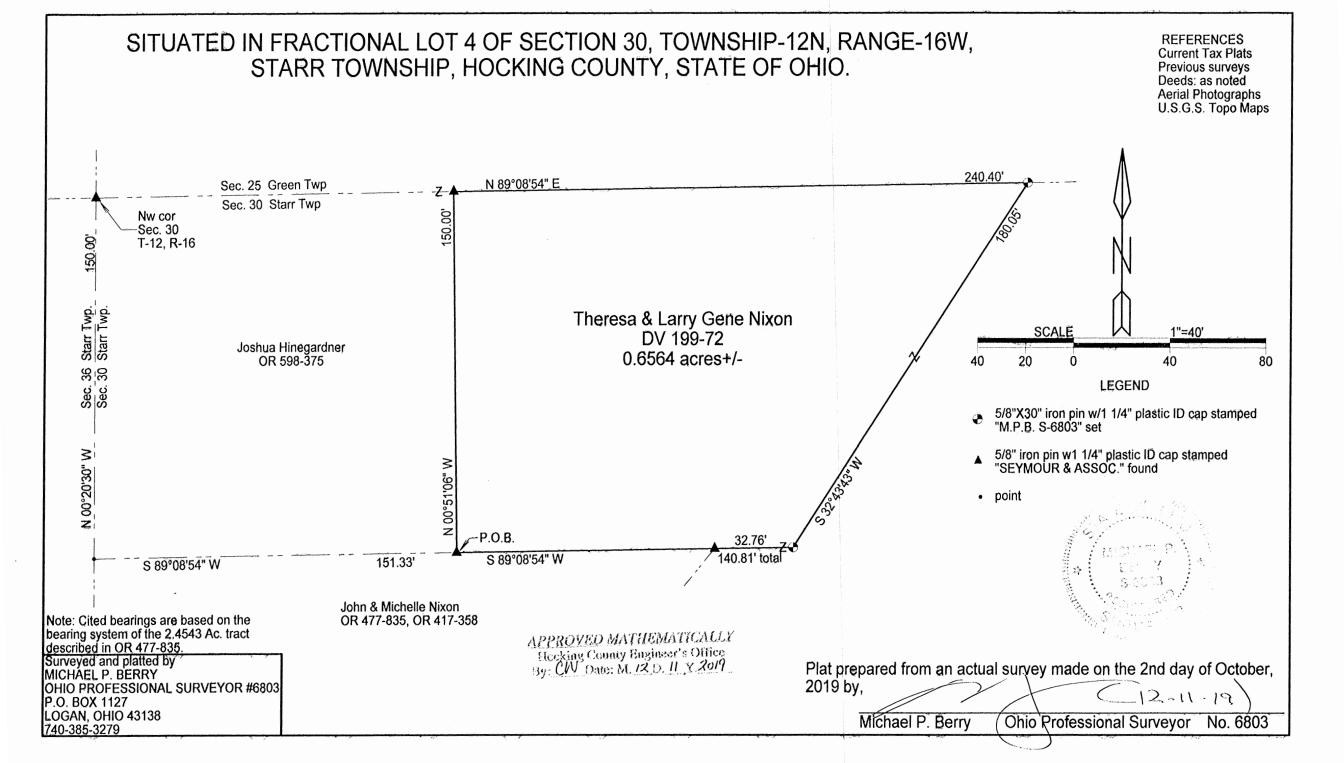
Thence with the north bank of Five Mile Creek, the following three courses:

- (1) South 46° 16. 04" East a distance of 163.91 feet to a 5/8" iron pin with I.D. cap set,
- (2) South 66° 51' 22" East a distance of 319.91 feet to a 5/8" iron pin with I.D. cap set, and
- (3) North 43° 20' 32" East, passing a 5/8" iron pin with I.D. cap set at 129.47 feet, going a total distance of 138.35 feet to a point on the east line of Fractional Lot 4;

Thence with the lot line, South 8° 15' 47" West a distance of 1045.27 feet to the principal place of beginning, containing 35.5364 acres, more or less, subject to the right of way of County Road #304 and all easements of record.

The bearings used in the above described tract were derived from magnetic north (8/17/83) and are for the determination of angles only.

Approved - Mathematically
Hocking County Engineer's office
By 11-83



### DESCRIPTION OF SURVEY FOR MR. STEVE NIXON

Being a part of a tract of land described in Vol. 199, Pg. 72, Hocking County Deed Records, situated in Frac. Lot No. 4 of Sec. 30, Starr Twp., T-12N, R-16W, Hocking County, Ohio, and more particularly described as follows:

Beginning at a Seymour pin found on the north line of the 2.4543 Ac. tract described in O.R. 417, Pg. 358 and O.R. 477, Pg. 835, from which a Seymour pin found on the NW corner of Sec. 30 bears, by previous survey, S 89 degrees 08' 54" W a distance of 151.33 ft. and N 0 degrees 20' 30" W a distance of 150.00 ft.;

Thence with part of the southerly boundary of the 31.6966 Ac. tract described in O.R. Vol. 598, Pg. 375, and O.R. Vol. 593, Pg. 851, N 0 degrees 51' 06" W a distance of 150.00 ft. to a Seymour pin found on the north line of Sec. 30;

Thence, with said north line, N 89 degrees 08' 54" E a distance of 240.40 ft. to an iron pin set;

Thence, with a new line, S 32 degrees 43' 43" W a distance of 180.05 ft. to an iron pin set; Thence S 89 degrees 08' 54" W, passing a Seymour pin found on the NE corner of said 2.4543 Ac. tract at 32.76 ft., going a total distance of 140.81 ft. to the place of beginning, containing 0.6564 Ac., more or less, and being subject to all valid easements.

Cited bearings are based on the bearing system of the 2.4543 Ac. tract described in O.R. Vol. 477, Pg. 835.

All iron pins described as being set are 5/8" X 30" with a 1 1/4" plastic I.D. cap stamped "M.P.B. S-6803".

All Seymour iron pins described as being found are 5/8" with a 1 1/4" plastic I.D. cap stamped "Seymour & Assoc.".

The above description is the result of an actual survey made by Michael P. Berry, Ohio Registered Surveyor No. 6803, on Oct. 2, 2019.

APPROVED MATHEMATICALLY
Hocking County Engineer's Office
By: CW Date: M.12 D.11 Y. 2019

MICHAEL P. BERRY S.6803

Michael P. Berry #6803