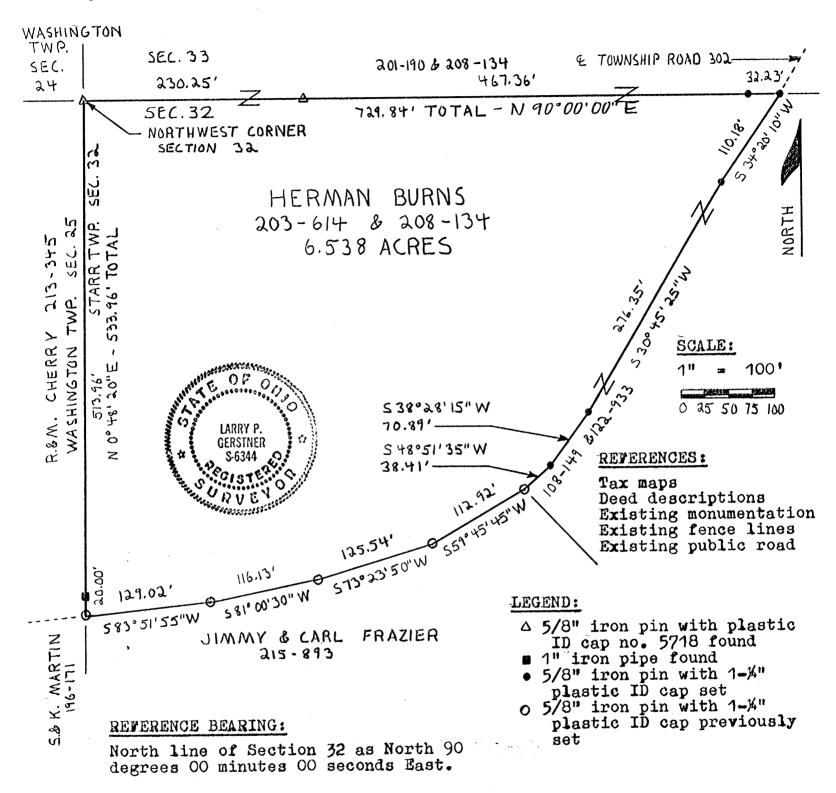
PLAT OF 6.538 ACRE TRACT FOR HERMAN BURNS STARRES

Situated in Starr Township, Hocking County, Ohio; and being part of the North-west quarter of the Northwest quarter of Section 32, Township 12, Range 16.



I hereby certify that an actual survey was made under my supervision of the premises shown hereon on the 10th day of April, 1991 and that the plat is a correct representation of the premises as described by said survey.

Approved - Mathematically
Hocking County Engineer's office
By 14 La Date 4-12-91

Registered Surveyor No. 6344

Survey by:

Larry P. Gerstner - Engineering and Surveying 119 West Main St., Logan, Ohio 43138 385-4260

# SURVEY DESCRIPTION OF 6.538 ACRE TRACT FOR HERMAN BURNS

Situated in Starr Township, Hocking County, Ohio; being part of the Northwest quarter of the Northwest quarter of Section 32, Range 16; and being more particularly described as follows:

Beginning at a 5/8" iron pin with plastic ID cap no. 5718 found at the Northwest corner of Section 32; thence with the North line of Section 32 North 90 degrees 00 minutes 00 seconds East a distance of 729.84 feet to a 5/8" iron pin set in the center of Township Road 302, Road, and passing a 5/8" iron pin with plasic ID cap No. 5718 found a distance of 230.25 feet and a 5/8" iron pin set at a distance 697.61 feet:

thence leaving the North line of Section 32 and with the center οŕ said Township Road 302 the following eight bearings and distances:

- 1) South 34 degrees 20 minutes 10 seconds West a distance of 110.18feet to a 5/8" iron pin set;
- 2) South 30 degrees 45 minutes 25 seconds West a distance of 276.35 feet to a 5/8" iron pin set;
- 3) South 38 degrees 28 minutes 15 seconds West a distance 70.89 feet to a 5/8" iron pin set;
- 4) South 48 degrees 51 minutes 35 seconds West a distance 38.41 feet to a 5/8" iron pin previously set;
- 5) South 59 degrees 45 minutes 45 seconds West a distance of 112.92feet to a 5/8" iron pin previously set;
- 6) South 73 degrees 23 minutes 50 seconds West a distance of 125.54feet to a 5/8" iron pin previously set;
- 7) South 81 degrees 00 minutes 30 seconds West a distance of 116.13 feet to a 5/8" iron pin previously set;
- 8) South 83 degrees 51 minutes 55 seconds West a distance of 129.02 feet to a 5/8" iron pin previously set on the West line of Section 32;

thence leaving the center of Township Road 302 and with the West line of Section 32 North O degrees 48 minutes 20 seconds East a distance of 533.96 feet to the point of beginning, passing a 1" OD iron pipe found at a distance of 20.00 feet, and containing 6.538 acres more or less, subject to the public easement of said Township Road 302 and any private easements of record.

The above 6.538 acre survey is intended to describe all of acre, tract of land as deeded to Herman R. Burns, deed references Volumes 203, and 208, Pages 614, and 134, Hocking County Recorder's Office. survey was based upon information obtained from tax descriptions, previous surveys, existing monumentation, existing fence The reference bearing lines, and an existing public road. survey is the North line of Section 32 as North 90 degrees 00 minutes seconds East. All iron pins set by this survey or previously capped by a 1-1/4" plastic identification cap. The above described Jpei J344, OF OF O property was gurveyed by Larry P. Gerstner, Ohio Registered Surveyor No. 6344, on April 10, 1991. Lang P. Verother

Approved - Mathematically Hocking County Engineer's office By # Accoate 4-12

OF ON

LENGTH OF THE STATE OF THE STAT

Survey by:

Larry P. Gerstner - Engineering and Surveying 119 West Main Street, Logan, Ohio 43138

Situated in Starr Township, Hocking County, Ohio; and being part of the North-west quarter of the Northwest quarter and part of the Northeast quarter of the

)"W - 533.96" VASHINGTON	E 0"E 129.02	Survey by: Larry P. Gerstner - Enganner 119 West Main St., Loganner Approved - Mathematically Hocking County Engineer's office By 11 CO Date 2-18  Seath Seath And	I hereby certify that an actual a my supervision of the premises she 26th day of September, 1990 and to correct representation of the preby said survey.  Regis	REFERENCE BEARING: North line of Section 32 as North OO minutes OO seconds East.	Tax maps Deed descriptions Previous surveys Existing monumentation Existing fence lines Existing public road	△ 5/8" iron pin with plastic ID o o iron pipe found • 5/8" iron pin with 1-%" plastic	Northwest quarter both of Section
2 TWP. ROAD 3	HERMAN F 108-149 2 24.000	in an in	shown hereon on the did that the plat is a copremises as described gestered Surveyor No. 6344	1 90 degrees	SOALE:  1" = 200'  250 100 150 200	oap no. 5718 found c ID cap set	32, Yownship 12, Range
66' TOTAL 2, TROWERI	BURNS 122-933 ACRE		N 90° 00' 00" 1		TOTAL 3.72'	<u></u>	16. 50°43'20" W
DGE RD.	N 0°38′30″E -12.23′	N 90° 00' 0	00"W - 2380.00'		USA 95-	-233	

# SURVEY DESCRIPTION OF 24.000 ACRE TRACT FOR HERMAN BURNS

Situated in Starr Township, Hocking County, Ohio; being part of the Northwest quarter of the Northwest quarter and part of the Northeast quarter of the Northwest quarter both of Section 32, Township 12, Range 16; and being more particularly described as follows:

Commencing for reference at a 5/8" iron pin with plastic ID cap 5718 found at the Northwest corner of Section 32; thence with the West line of Section 32 South 0 degrees 48 minutes 20 seconds West a distance of 533.96 feet to a 5/8" iron pin set in the center of Township Road\* 302. Trowbridge Road, passing a 1" OD iron pipe found at a distance of 513.96 feet, and being the point of Beginning of the tract of land to be described;

thence leaving the West line of Section 32 and with the said Township Road 302 the following four bearings and distances:

1) North 83 degrees 51 minutes 55 seconds East a distance of feet to a 5/8" iron pin set;

2) North 81 degrees 00 minutes 30 seconds East a distance of feet to a 5/8" iron pin set;

3) North 73 degrees 23 minutes 50 seconds East a distance of feet to a 5/8" iron pin set;

4) North 59 degrees 45 minutes 45 seconds East a distance of feet to a 5/8" iron pin set;

thence leaving the center of said Township Road 302 South 40 degrees 25 minutes 15 seconds East a distance of 863.66 feet to a 5/8" set and passing a 5/8" iron pin set at a distance of 16.62 feet;

thence North 90 degrees 00 minutes 00 seconds East a distance 1351.46 feet to a 5/8" iron pin set and passing a 5/8" iron pin set at distance of 297.74 feet;

thence South 0 degrees 43 minutes 20 seconds West a distance 250.00 feet to a 5/8" iron pin set;

thence North 90 degrees 00 minutes 00 seconds West a distance 2380.00 feet to a 5/8" iron pin set on the West line of Section 32;

thence with the West line of Section 32 North 0 degrees 38 minutes 30 seconds East a distance of 12.23 feet to a 3/4" OD iron pipe with damaged ID cap found;

thence continuing with the West line of Section 32 North 0 48 minutes 20 seconds East a distance of 770.66 feet to the point of beginning, passing a 3/4" OD iron pipe found at a distance of 756.39feet, and containing 24.000 acres more or less, subject to the public easement of said Township Road 302 and any private easements of record.

The above 24.000 acre survey is intended to describe part of the various tracts of land as deeded to Herman R. Burns, deed references Volumes 108 and 122, Pages 149 and 933, Hocking County Recorder's Office. This survey was based upon information obtained from tax maps, deed descriptions, previous surveys, existing monumentation, existing fence lines, and an existing public road. The reference bearing for this survey is the North line of Section 32 as North 90 degrees 00 minutes 00 seconds East. All iron pins set by this survey are capped by a 1-1/4" plastic identification cap. The above described property was surveyed by Larry P. Gerstner, Ohio Registered Surveyor No. 6344, on September 1990.

Approved - Mathematically Hocking County Engineer's office By TH CO Date 9-28-90

LARRY P

GERSTNER

NVEV CONTRACTOR

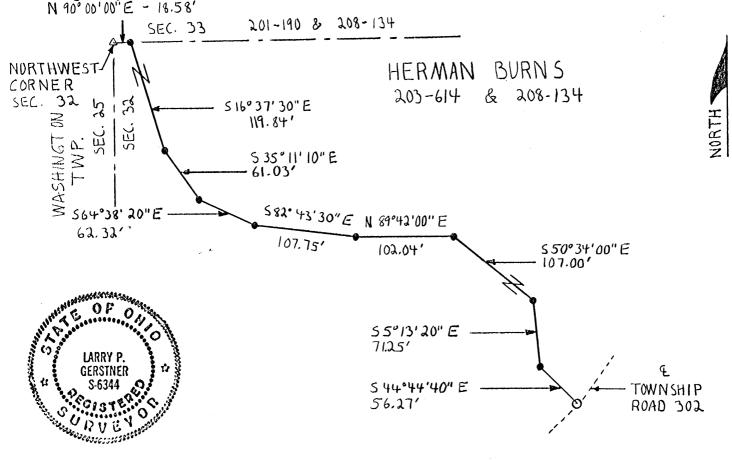
Survey by:

Larry P. Gerstner - Engineering and Surveying 119 West Main Street, Logan, Ohio 43138

PLAT OF 687.50 FOOT LONG EASEMENT OF INGRESS AND EGRESS FOR HERMAN BURNS

Situated in Starr Township, Hocking County, Ohio; being a centerline description of a 30 foot wide by 687.50 foot long easement of ingress and egress; and being part of the Northwest quarter of the Northwest quarter of Section 32, Township 12, Range 16.

N 90'00'00"E - 18.58'



#### SCALE:

1" = 1001

0 25 50 75 100

#### LEGEND:

- △ 5/8" iron pin with plastic ID cap no. 5718 found
- 5/8" iron pin with plastic ID cap set
- o 5/8" iron pin with plastic ID cap previously set

#### REFERENCES:

Tax maps
Deed descriptions
Existing monumentation
Existing fence lines
Existing public road
Previous surveys

# REFERENCE BEARING:

North line of Section 32 as North 90 degrees 00 minutes 00 seconds East.

I hereby certify that an actual survey was made under my supervision of the premises shown hereon on the 3rd day of May, 1991 and that the plat is a correct representation of the premises as described by said survey.

Registered Surveyor No. 6344

Survey by: Larry P. Gerstner - Engineering and Surveying 119 West Main St., Logan, Ohio 43138 385-4260

Approved - Mathematically———
Hocking County Engineer's office
By Co Date 5-9-91

# CENTERLINE SURVEY DESCRIPTION OF 687.50 FOOT LONG

Situated in Starr Township, Hocking County, Ohio; being a centerline description of a 30 foot wide by 687.50 foot long easement of ingress and egress; being part of the Northwest quarter of the Northwest quarter of Section 32. Township 12, Range 16; and being more particularly described as follows:

Commencing for reference at a 5/8" iron pin with plastic ID cap no. 5718 found at the Northwest corner of Section 32; thence with the North line of Section 32 North 90 degrees 00 minutes 00 seconds East a distance of 18.58 feet to a 5/8" iron pin set and being the point of Beginning of the centerline easement to be described:

thence leaving the North line of Section 32 South 16 degrees 37 minutes 30 seconds East a distance of 119.84 feet to a 5/8" iron bin set; thence South 35 degrees 11 minutes 10 seconds East a distance of 61.03 feet to a 5/8" iron bin set;

thence South 64 degrees 38 minutes 20 seconds East a distance of 62.32 feet to a 5/8" iron pin set;

thence South 82 degrees 43 minutes 30 seconds East a distance of 107.75 feet to a 5/8" iron pin set;

thence North 89 degrees 42 minutes 00 seconds East a distance of 102.04 feet to a 5/8" iron pin set;

thence South 50 degrees 34 minutes 00 seconds East a distance of 107.00 feet to a 5/8" iron pin set;

thence South 5 degrees 13 minutes 20 seconds East a distance of 71.25 feet to a 5/8" iron pin set;

thence South 44 degrees 44 minutes 40 seconds. East a distance of 56.27 feet to a 5/8" iron pin previously set in the center of Fownship Road 302. Trowbridge Road, and being the end of a 30 foot wide by 687.50 foot long easement of ingress and egress, subject to the public easement of said Township Road 302 and any other private easements of record.

The above 687.50 foot centerline survey is intended to describe an easement through a 7 acre tract of land as deeded to Herman R. Burns, deed references Volumes 203, and 208, Pages 614, and 134, Hocking County Recorder's Office. This survey was based upon information obtained from tax maps, deed descriptions, previous surveys, existing monumentation. existing fence lines, and an existing public road. The reference bearing for this survey is the North line of Section 32 as North 90 degrees 00 minutes 00 seconds East. All iron pins set by this survey or previously set are capped by a 1-1/4" plastic identification cap. The above described property was surveyed by Larry P. Gerstner, Ohio Registered Surveyor No. 6344, on May 3, 1991.

Approved - Mathematically
Hocking County Engineer's office
By 26 Date 5 9 9

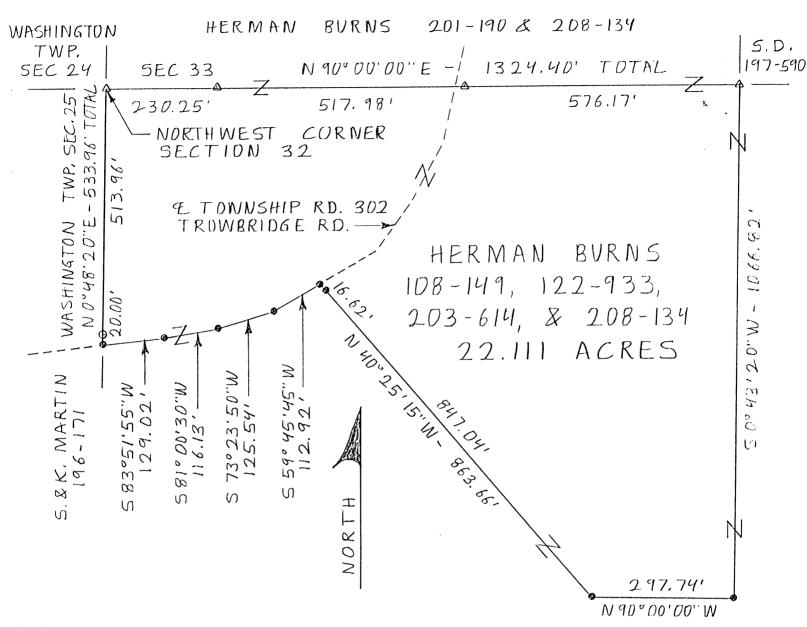
Survey by:

Larry P. Gerstner - Engineering and Surveying 119 West Main Street, Logan. Ohio 43138 385-4260



155.9. 22.111Ac.

Situated in Starr Township, Hocking County, Ohio; and being part of the Northwest quarter of the Northwest quarter of Section 32, Township 12, Range 16.



#### SCALE:

1" = 200 ' 0 50 100 150 200

### REFERENCES:

Tax maps
Deed descriptions
Previous surveys
Existing monumentation
Existing fence lines
Existing public road

# LEGEND:

△ 5/8" iron pin with plastic ID cap no. 5718 found

o 1" iron pipe found

• 5/8" iron pin with 1-4" plastic ID cap set

# REFERENCE BEARING:

North line of Section 32 as North 90 degrees 00 minutes 00 seconds East.

#Approved • Mathematically
Hocking County Engineer's office
By ACC Date 9-28-90

On 33.969 Ac. Tract

I hereby certify that an actual survey was made under my supervision of the premises shown hereon on the 26th day of September, 1990 and that the plat is a correct representation of the premises as described by said survey.

Registered Surveyor No. 6344

OF

Survey by:

Larry P. Gerstner - Engineering and Surveying 119 West Main St., Logan, Ohio 43138 385-4260

Situated in Starr Township, Hocking County, Ohio; being part of Northwest quarter of the Northwest quarter of Section 32, Township

Range 16; and being more particularly described as follows:

Beginning at a 5/8" iron pin with plastic ID cap no. 5718 found at the Northwest corner of Section 32; thence with the North line of Section 32 North 90 degrees 00 minutes 00 seconds East a distance of 1324.40 feet to a 5/8" iron pin with plastic ID cap no. 5718 found and passing 5/8" iron pins with plasic ID cap No. 5718 found at distances of 230.25 feet iron pins with plasic ID cap No. 5718 found at distances of and 748.23 feet;

thence leaving the North line of Section 32 South 0 degrees 43 minutes 20 seconds West a distance of 1066.82 feet to a 5/8" iron pin

thence North 90 degrees 00 minutes 00 seconds West a distance

297.74 feet to a 5/8" iron pin set;

thence North 40 degrees 25 minutes 15 seconds West a distance of 863.66 feet to a 5/8" iron pin set in the center of Township Road 302, Trowbridge Road, and passing a 5/8" iron pin set at a distance of 847.04 feet;

thence with the center of said Township Road 302 the following four bearings and distances:

 $1\overset{-}{)}$  South 59 degrees 45 minutes 45 seconds West a distance of feet, to a 5/8" iron pin set; 112.92

2) South 73 degrees 23 minutes 50 seconds West a distance of 125.54 feet to a 5/8" iron pin set;

3) South 81 degrees 00 minutes 30 seconds West a distance of 116.13feet to a 5/8" iron pin set;

4) South 83 degrees 51 minutes 55 seconds West a distance of 129.02

feet to a 5/8" iron pin set on the West line of Section 32;

thence leaving the center of Township Road 302 and with the West line of Section 32 North 0 degrees 48 minutes 20 seconds East a distance of 533.96 feet to the point of beginning, passing a 1"  $\mbox{OD}$  iron pipe found at a distance of 20.00 feet, and containing 22.111 acres more or less, subject to the public easement of said Township Road 302 and any private easements of record.

The above 22.111 acre survey is intended to describe part of the various tracts of land as deeded to Herman R. Burns, deed references Volumes 108, 122, 203, and 208, Pages 149, 933, 614, and 134, Hocking County Recorder's Office. This survey was based upon information obtained from tax maps, deed descriptions, previous surveys, existing monumentation, existing fence lines, and an existing public road. The reference bearing for this survey is the North line of Section 32 as North 90 degrees 00 minutes 00 seconds East. All iron pins set by this survey are capped by a 1-1/4" plastic identification cap. The above described property was surveyed by Larry P. Gerstner, Ohio Registered Surveyor No. 6344, on September 26, 1990. Hang P. Versker

\* Approved - Mathematically

E 04/0

GERSTNER

S-6344

Hocking County Engineer's office

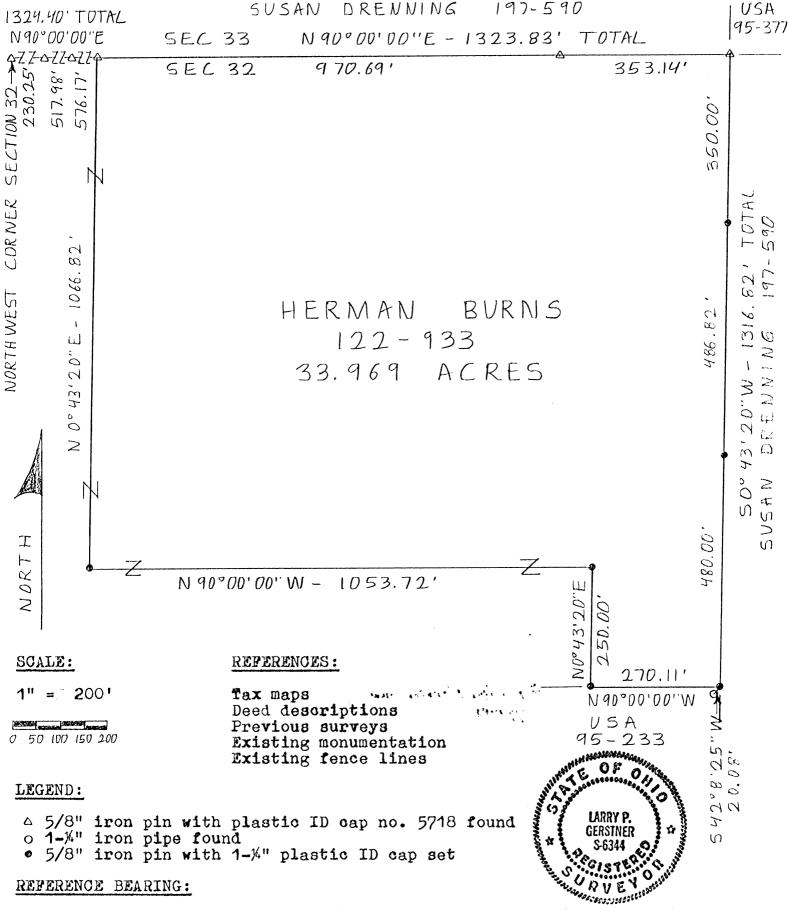
By MCO Date 9-28-90

Hending Planning Comm. Approvalou 33.9694c. Tract

Survey by:

Larry P. Gerstner - Engineering and Surveying 119 West Main Street, Logan, Ohio 43138 385-4260

Situated in Starr Township, Hocking County, Ohio; and being part of the Northeast quarter of the Northwest quarter of Section 32, Township 12, Range 16.



North line of Section 32 as North 90 degrees 00 minutes 00 seconds East.

I hereby certify that an actual survey was made under my supervision of the premises shown hereon on the 26th day of September, 1990 and that the plat is a correct representation of the premises as described by said survey.

Registered Surveyor No. 6344

Survey by:

Larry P. Gerstner - Engineering And Surveying 119 West Main St., Logan, Ohio 43138 385-4260

Situated in Starr Township, Hocking County, Ohio; being part of the Northeast quarter of the Northwest quarter of Section 32. Township 12, Range 16; and being more particularly described as follows:

Commencing for reference at a 5/8" iron pin with plastic ID cap no. 5718 found at the Northwest corner of Section 32; thence with the North line of Section 32 North 90 degrees 00 minutes 00 seconds East a distance of 1324.40 feet to a 5/8" iron pin with plastic ID cap no. 5718 found, passing 5/8" iron pins with plasic ID cap No. 5718 found at distances of 230.25 feet and 748.23 feet, and being the point of Beginning of the tract of land to be described;

thence continuing with the North line of Section 32 North 90 degrees 00 minutes 00 seconds East a distance of 1323.83 feet to a 5/8" iron pin with plastic ID cap no. 5718 found and passing a 5/8" iron pin with plastic ID cap no. 5718 found at a distance of 970.69 feet;

thence leaving the North line of Section 32 South 0 degrees 43 minutes 20 seconds West a distance of 1316.82 feet to a 5/8" iron pin set, passing 5/8" iron pins set at distances of 350.00 feet and 836.82 feet, and from which a 1-1/4" iron pipe found bears South 42 degrees 08 minutes 25 seconds West at a distance of 20.08 feet;

thence North 90 degrees 00 minutes 00 seconds. West a distance of 270.11 feet to a 5/8" iron pin set;

thence North 0 degrees 43 minutes 20 seconds East a distance of 250.00 feet to a 5/8" iron pin set;

thence North 90 degrees 00 minutes 00 seconds West a distance of 1053.72 feet to a 5/8" iron pin set;

thence North 0 degrees 43 minutes 20 seconds East a distance of 1066.82 feet to the point of beginning, containing 33.969 acres more or less, subject to any public and private easements of record.

The above 33.969 acre survey is intended to describe part of the various tracts of land as deeded to Herman R. Burns, deed reference Volume 122. Page 933, Hocking County Recorder's Office. This survey was based upon information obtained from tax maps, deed descriptions, previous surveys, existing monumentation, and existing fence lines. The reference bearing for this survey is the North line of Section 32 as North 90 degrees 00 minutes 00 seconds East. All iron pins set by this survey are capped by a 1-1/4" plastic identification cap. The above described property was surveyed by Larry P. Gerstner, Ohio Registered Surveyor No. 6344, on September 26, 1990.

LARRY P.
GERSTNER
S-6344
O
17 V C

#Approved - Mathematically
Hocking County Engineer's office
By 71, CU Date 7-28-70
# Panding Manning Comm

Approval

Survey by:

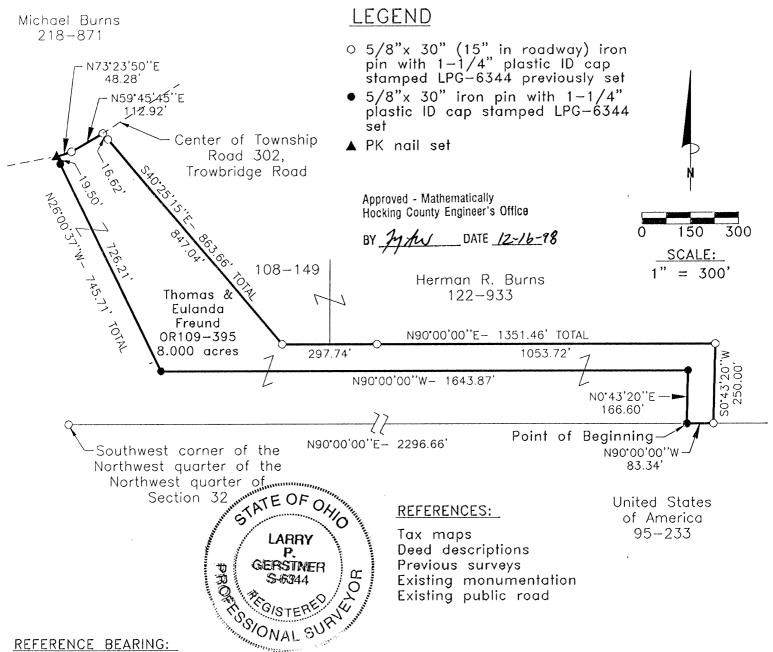
Larry P. Gerstner - Engineering and Surveying 119 West Main Street, Logan, Ohio 43138 385-4260

Heralite Charity inner proces

any

# PLAT OF AN 8.000 ACRE TRACT FOR THOMAS AND EULANDA FREUND 8.00 Ac -

Situated in Starr Township, Hocking County, Ohio; being part of the Northwest quarter and part of the Northeast quarter of the Northwest quarter, both of Section 32, Township 12, Range 16.



The North line of Section 32 as North 90 degrees 00 minutes 00 seconds East. Bearings are based upon an assumed meridian and are to denote angles only.

#### CERTIFICATION:

I hereby certify that an actual survey was made under my supervision of the premises shown hereon on the 11th day of December, 1998 and that the plat is a correct representation of the premises as described by said survey.

Registered Surveyor No. 6344

Survey by:

Larry P. Gerstner — Engineering and Surveying 9 East Second Street, Suite A, Logan, Ohio 43138 (740) 385—4260

#### SURVEY DESCRIPTION OF AN 8.000 ACRE TRACT

#### FOR THOMAS AND EULANDA FREUND

Situated in Starr Township, Hocking County, Ohio; being part of the Northwest quarter of the Northwest quarter and part of the Northwest quarter, both of Section 32, Township 12, Range 16; and being more particularly described as follows:

Commencing for reference at a 5/8" iron pin previously set at the Southwest corner of the Northwest quarter of the Northwest quarter of Section 32; thence North 90 degrees 00 minutes 00 seconds East a distance of 2296.66 feet to a 5/8" iron pin set and being the point of **Beginning** of the tract of land to be described;

thence North 0 degrees 43 minutes 20 seconds East a distance of 166.60 feet to a 5/8" iron pin set; thence North 90 degrees 00 minutes 00 seconds West a distance of 1643.87 feet to a 5/8" iron pin set;

thence North 26 degrees 00 minutes 37 seconds West a distance of 745.71 feet to a PK nail set in the center of Township Road 302, Trowbridge Road, and passing a 5/8" iron pin set at a distance of 726.21 feet;

thence with the center of said Township Road 302 the following two bearings and distances:

- 1) North 73 degrees 23 minutes 50 seconds East a distance of 48.28 feet to a 5/8" iron pin previously set;
- 2) North 59 degrees 45 minutes 45 seconds East a distance of 112.92 feet to a 5/8" iron pin previously set;

thence leaving the center of said Township Road 302 South 40 degrees 25 minutes 15 seconds East a distance of 863.66 feet to a 5/8" iron pin previously set and passing a 5/8" iron pin previously set at a distance of 16.62 feet;

thence North 90 degrees 00 minutes 00 seconds East a distance of 1351.46 feet to a 5/8" iron pin previously set and passing a 5/8" iron pin previously set at a distance of 297.74 feet;

thence South 0 degrees 43 minutes 20 seconds West a distance of 250.00 feet to a 5/8" iron pin previously set;

thence North 90 degrees 00 minutes 00 seconds West a distance of 83.34 feet to the point of beginning, containing 8.000 acres more or less, and subject to the public easement of said Township Road 302 and any other public or private easements of record.

The above 8.000 acre survey is intended to describe part of the 24.000 acre surveyed tract as deeded to Thomas and Eulanda Freund, deed reference Volume OR109, Page 395, Hocking County Recorder's Office. This survey was based upon information obtained from tax maps, deed descriptions, previous surveys, existing monumentation, and an existing public road. The reference bearing for this survey is the the North line of Section 32 as North 90 degrees 00 minutes 00 seconds East. Bearings are based upon an assumed meridian and are to denote angles only. All iron pins set by this survey or previously set are 5/8" by 30" and are capped by a 1-1/4" plastic identification cap stamped LPG-6344. The above described property was surveyed by Larry P. Gerstner, Ohio Registered Surveyor No. 16344; on December 11, 1998.

Approved - Mathematically Hocking County Engineer's Office

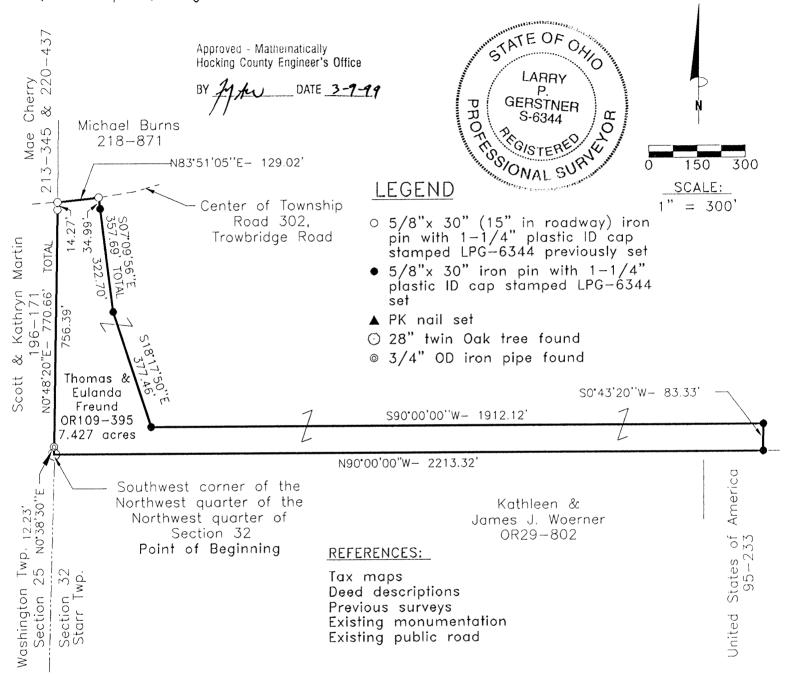
BY My DATE 12-16-98

Survey by:

Larry P. Gerstner - Engineering and Surveying 9 East Second Street, Suite A, Logan, Ohio 43138 385-426

# PLAT OF A 7.427 ACRE TRACT FOR THOMAS AND EULANDA FREUND 7.427 Ac.

Situated in Starr Township, Hocking County, Ohio; being part of the Northwest quarter and part of the Northwest quarter and part of the Northwest quarter, both of Section 32, Township 12, Range 16.



#### REFERENCE BEARING:

The North line of Section 32 as North 90 degrees 00 minutes 00 seconds East. Bearings are based upon an assumed meridian and are to denote angles only.

#### CERTIFICATION:

I hereby certify that an actual survey was made under my supervision of the premises shown hereon on the 2nd day of March, 1999 and that the plat is a correct representation of the premises as described by said survey.

Registered Surveyor No. 6344

Survey by:

Larry P. Gerstner — Engineering and Surveying 9 East Second Street, Suite A, Logan, Ohio 43138 (740) 385-4260

#### SURVEY DESCRIPTION OF A 7.427 ACRE TRACT

#### FOR THOMAS AND EULANDA FREUND

Situated in Starr Township, Hocking County, Ohio; being part of the Northwest quarter of the Northwest quarter and part of the Northeast quarter of the Northwest quarter, both of Section 32, Township 12, Range 16; and being more particularly described as follows:

**Beginning** at a 28" twin oak tree found at the Southwest corner of the Northwest quarter of the Northwest quarter of Section 32;

thence with the West line of Section 32 North 0 degrees 38 minutes 30 seconds East a distance of 12.23 feet to a 3/4" OD iron pipe found

thence continuing with the West line of Section 32 North 0 degrees 48 minutes 20 seconds East a distance of 770.66 feet to a 5/8" iron pin previously set in the center of Township Road 302, Trowbridge Road, and passing a 5/8" iron pin previously set at a distance of 756.39 feet;

thence with the center of said Township Road 302 North 83 degrees 51 minutes 05 seconds East a distance of 129.02 feet to a 5/8" iron pin previously set;

thence leaving the center of said Township Road 302 South 7 degrees 09 minutes 56 seconds East a distance of 357.69 feet to a 5/8" iron pin set and passing a 5/8" iron pin set at a distance of 34.99 feet; thence South 18 degrees 17 minutes 50 seconds East a distance of 377.46 feet to a 5/8" iron pin set; thence South 90 degrees 00 minutes 00 seconds East a distance of 1912.12 feet to a 5/8" iron pin set;

thence South 0 degrees 43 minutes 20 seconds West a distance of 83.33 feet to a 5/8" iron pin set; thence North 90 degrees 00 minutes 00 seconds West a distance of 2213.32 feet to the point of beginning, containing 7.427 acres more or less, and subject to the public easement of said Township Road 302 and any other public or private easements of record.

The above 7.427 acre survey is intended to describe part of the 24.000 acre surveyed tract as deeded to Thomas and Eulanda Freund, deed reference Volume OR109, Page 395, Hocking County Recorder's Office. This survey was based upon information obtained from tax maps, deed descriptions, previous surveys, existing monumentation, and an existing public road. The reference bearing for this survey is the the North line of Section 32 as North 90 degrees 00 minutes 00 seconds East. Bearings are based upon an assumed meridian and are to denote angles only. All iron pins set by this survey or previously set are 5/8" by 30" and are capped by a 1-1/4" plastic identification cap stamped LPG-6344. The above described property was surveyed by Larry P. Gerstner, Ohio Registered Surveyor No. 6344, on March 2, 1999.

Approved - Mathematically Hocking County Engineer's Office

BY My DATE 3-9-99


Survey by:

Larry P. Gerstner - Engineering and Surveying
9 East Second Street, Suite A, Logan, Ohio 43138 385-4260

# STARR 32 8.512 Ac.

PLAT OF AN 8.572 ACRE TRACT FOR THOMAS AND EULANDA FREUND

Situated in Starr Township, Hocking County, Ohio; being part of the Northwest quarter and part of the Northeast quarter of the Northwest quarter, both of Section 32, Township 12, Range 16.



#### REFERENCE BEARING:

The North line of Section 32 as North 90 degrees 00 minutes 00 seconds East. Bearings are based upon an assumed meridian and are to denote angles only.

#### CERTIFICATION:

I hereby certify that an actual survey was made under my supervision of the premises shown hereon on the 2nd day of March, 1999 and that the plat is a correct representation of the premises as described by said survey.

Registered Surveyor No. 6344

Survey by:

Larry P. Gerstner — Engineering and Surveying \*9 East Second Street, Suite A, Logan, Ohio 43138 (740) 385—4260

#### SURVEY DESCRIPTION OF AN 8.572 ACRE TRACT

## FOR THOMAS AND EULANDA FREUND

Situated in Starr Township, Hocking County, Ohio; being part of the Northwest quarter of the Northwest quarter and part of the Northeast quarter of the Northwest quarter, both of Section 32, Township 12, Range 16; and being more particularly described as follows:

Commencing for reference at a 28" twin oak tree found at the Southwest corner of the Northwest quarter of the Northwest quarter of Section 32; thence North 90 degrees 00 minutes 00 seconds East a distance of 2213.32 feet to a 5/8" iron pin set and being the point of **Beginning** of the tract of land to be described;

thence North 0 degrees 43 minutes 20 seconds East a distance of 83.33 feet to a 5/8" iron pin set; thence North 90 degrees 00 minutes 00 seconds West a distance of 1912.12 feet to a 5/8" iron pin

thence North 18 degrees 17 minutes 50 seconds West a distance of 377.46 feet to a 5/8" iron pin set;

thence North 7 degrees 09 minutes 56 seconds West a distance of 357.69 feet to a PK nail set in the center of Township Road 302, Trowbridge Road, and passing a 5/8" iron pin set at a distance of 322.70 feet;

thence with the center of said Township Road 302 the following two bearings and distances:

- 1) North 81 degrees 00 minutes 30 seconds East a distance of 116.13 feet to a 5/8" iron pin previously set;
- 2) North 73 degrees 23 minutes 50 seconds East a distance of 77.26 feet to a PK nail previously set;

thence leaving the center of said Township Road 302 South 26 degrees 00 minutes 37 seconds East a distance of 745.71 feet to a 5/8" iron pin previously set and passing a 5/8" iron pin previously set at a distance of 19.50 feet;

thence South 90 degrees 00 minutes 00 seconds East a distance of 1643.87 feet to a 5/8" iron pin previously set;

thence South 0 degrees 43 minutes 20 seconds West a distance of 166.66 feet to a 5/8" iron pin previously set;

thence North 90 degrees 00 minutes 00 seconds West a distance of 83.34 feet to the point of beginning, containing 8.572 acres more or less, and subject to the public easement of said Township Road 302 and any other public or private easements of record.

The above 8.572 acre survey is intended to describe part of the 24.000 acre surveyed tract as deeded to Thomas and Eulanda Freund, deed reference Volume OR109, Page 395, Hocking County Recorder's Office. This survey was based upon information obtained from tax maps, deed descriptions, previous surveys, existing monumentation, and an existing public road. The reference bearing for this survey is the the North line of Section 32 as North 90 degrees 00 minutes 00 seconds East. Bearings are based upon an assumed meridian and are to denote angles only. All iron pins set by this survey or previously set are 5/8" by 30" and are capped by a 1-1/4" plastic identification cap stamped LPG-6344. The above described property was surveyed by Larry P. Gerstner, Ohio Registered Surveyor No. 6344, on March 2, 1999.

Approved - Mathematically Hocking County Engineer's Office

set;

BY M fu DATE 3-9-99

Survey by:

Larry P. Gerstner - Engineering and Surveying 9 East Second Street, Suite A, Logan, Ohio 43138 38

DEXE THE NUMBER OF THE NUEL OF DEE. 32, T-124, RHGW. AND PART OF THE E/2 OF THE DWA OF DEE. DD, STARR THE T-124, 9-KN, MORKER 60, , ONED MERICA OFFICE **○兄よりないの よくりろくしょう** O.R. VOL. 36, R. 785 369°05 10 15 1330.19" 62 A972 ACD COT OF OR VOL. 38. CECALE 1 - 200 3 96,785) OF TO YOU SHOW THE BOTH OF THE · · was Pau Cras) @ = some There ( -- ) SEFERENCES COUNTY TAX GLACO りというとりの ひりゅうのうという ופטים היות מפין - U. - A. VOL. 95 96.317 SCAR OF THE ME OF THE SWA OF SE 33 X (28 25 03 E 1323.74 1323 50 1295.23 W SAIN BBC LEW COR. OF THE NULL OF ひそのかのりずらんだら THE WELL OF DEEL BE THEW. SO, SHALL OF SE 2-KW A0. 3023 A0-3 A R. B. B. WOL 122, 02,933 ( PT. 00 02 VOL. 32) R. 78-) ( Show Pare ( F) 15045 585 55 % W (5.28 A From cot.) 588° 35 50'W 1323.74 U. 5. A. VOL. 95 76.288 から とりとり りょう りょうない とりい Acomorati - Ultimeratoria Humong Compay Paginger's Disch 2502, 357: AS LOB CATE CATEGOR

#### **DESCRIPTION OF 40.5028 AC. TRACT**

Being a part of the tracts of land last transferred in Vol. 38, Pg. 785, Hocking Co. Official Records, and being the NW 1/4 of the NE 1/4 of Sec. 32, Starr Twp., T-12N, R-16W, Hocking Co., Ohio, and being more particularly described as follows:

Beginning at an iron pin found on the NW corner of the NW 1/4 of the NE 1/4; Thence with the boundaries of said quarter-quarter section the following four (4) courses:

- 1) N 88 degrees 25' 03" E, passing an iron pin set at 1295.23 ft., going a total distance of 1323.74 ft. to a point;
- 2) S 0 degrees 34' 20" E, passing an iron pin set at 1319.76 ft., going a total distance of 1334.62 ft. to an iron pin set;
- 3) S 88 degrees 33' 30" W a distance of 1323.74 ft. to a point, said point being referenced by an iron pipe found which bears S 88 degrees 33' 30" W a distance of 13.28 ft.;
- 4) N 0 degrees 34' 12" W, passing an iron pin found at 14.86 ft., going a total distance of 1331.37 ft. to the place of beginning, containing 40.5028 acres, more or less, and being subject to all valid easements.

Cited bearings are based on the north line of the E 1/2 of the SW 1/4 of Sec. 33 as running N 89 degrees 24' 05" E.

All iron pins described as being set are 5/8" X 30" with an attached plastic identification cap.

The above description is the result of an actual survey made by Michael P. Berry, Ohio Registered Surveyor No. 6803, on January 31, 2002.

Michael P. Berry

#6803

Approved - Mathematically Hocking County Engineer's Office

BY WB DATE 02-06-02

#### **DESCRIPTION OF 62.4972 AC. TRACT**

Being a part of the tracts of land last transferred in Vol. 38, Pg. 785, Hocking Co. Official Records, situated in the E 1/2 of the SW 1/4 of Sec. 33, Starr Twp., T-12N, R-16W, Hocking Co., Ohio, and being more particularly described as follows:

Beginning at an iron pin found on the SW corner of the E 1/2 of the SW 1/4;

Thence, with the west line of said E 1/2 and partially within the right-of-way of Twp. Rd. No. 302, N 0 degrees 15' 39" W, passing an iron pin set at 828.41 ft., going a total distance of 2077.83 ft. to an iron pin set;

Thence, with a new line, S 89 degrees 05' 10" E a distance of 1330.19 ft. to an iron pin set on the east line of said E 1/2 of the SW 1/4;

Thence, with said east line, S 0 degrees 04' 24" E a distance of 2026.48 ft. to an iron pin found on the SE corner of said E 1/2;

Thence, with the south line of Sec. 33, S 88 degrees 41' 45" W a distance of 1323.50 ft. to the place of beginning, containing 62.4972 acres, more or less, and being subject to the right-of-way of Twp. Rd. No. 302 and all valid easements.

Cited bearings are based on the north line of the E 1/2 of the SW 1/4 of Sec. 33 as running N 89 degrees 24' 05" E.

All iron pins described as being set are 5/8" X 30" with an attached plastic identification cap.

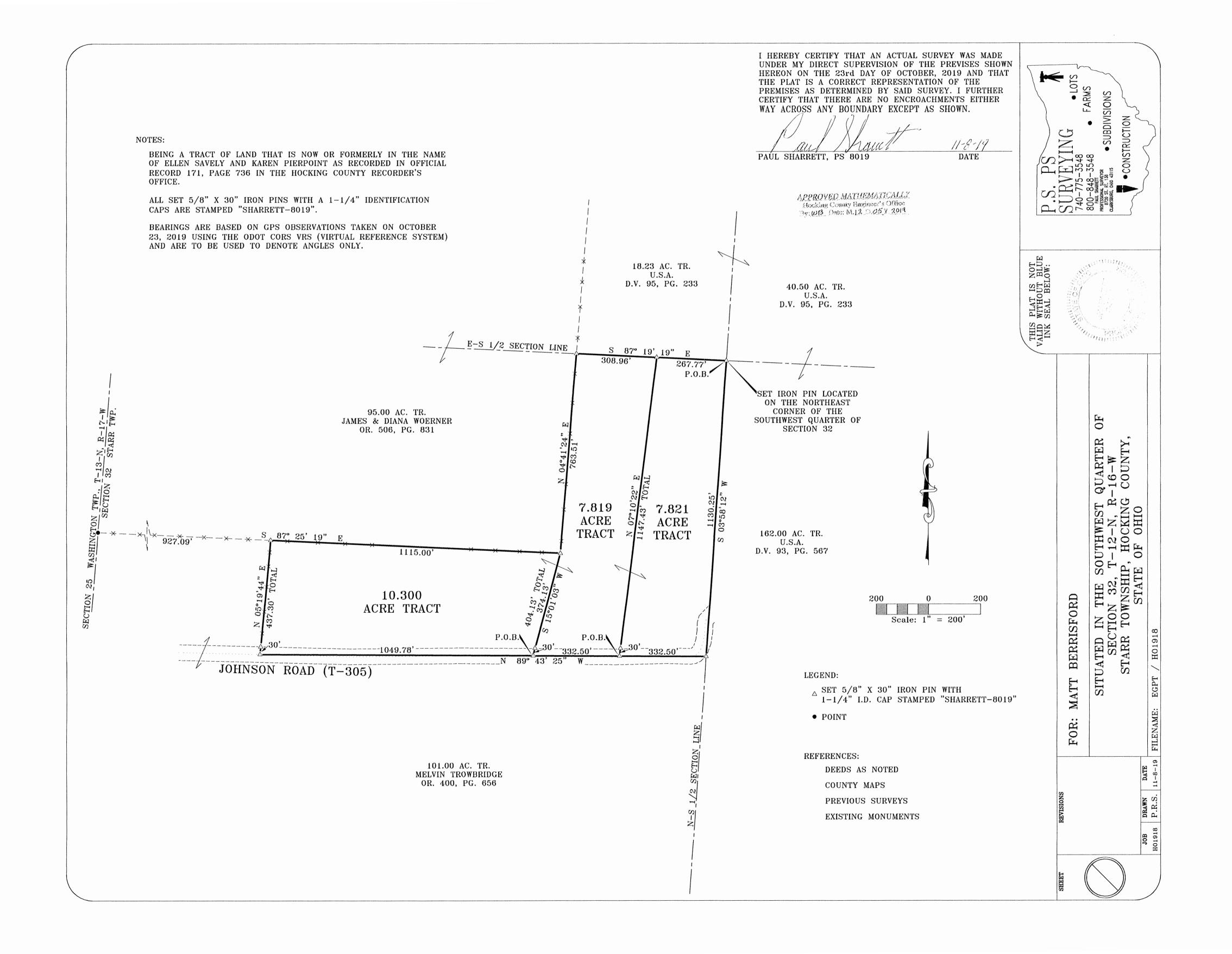
The above description is the result of an actual survey made by Michael P. Berry, Ohio Registered Surveyor No. 6803, on January 31, 2002.

Michael P. Berry

Approved - Mathematically Hocking County Engineer's Office

#6803

BY WB DATE 02-06-02



# EXHIBIT "A" (7.819 ACRE TRACT)

Being a part of a tract of land that is now or formerly in the name of Ellen Savely and Karen Pierpoint as recorded in Official Record 171, Page 736 of the Hocking County Recorder's Office, said tract being situated in the southwest quarter of Section 32, T-12-N, R-16-W, Starr Township, Hocking County, State of Ohio and being more particularly described as follows:

**Beginning** for reference on a set 5/8" iron pin with a 1-1/4" plastic identification cap stamped "SHARRETT-8019" on the northeast corner of the southwest quarter of Section 32:

Thence along the east line of the southwest quarter of Section 32, South 03° 58' 12" West a distance of 1130.25 feet to a 5/8" iron pin with 1-1/4" plastic identification cap set stamped "SHARRETT-8019" on the northeast corner of a 101.00 acre tract (Official Record 400, Page 656);

Thence leaving the east line of the southwest quarter of Section 32 and along the property line of the 101.00 acre tract, North 89° 43' 25" West a distance of 332.50 feet to a 5/8" iron pin with 1-1/4" plastic identification cap set stamped "SHARRETT-8019" in the center of Johnson Road (Township Road 305) said iron pin being the **principal place of beginning** of the tract herein described;

Thence continuing along the property line of the 101.00 acre tract, being along the center of Johnson Road, North 89° 43' 25" West a distance of 332.50 feet to a 5/8" iron pin with a 1-1/4" plastic identification cap set stamped "SHARRETT-8019";

Thence leaving the north line of the 101.00 acre tract, Johnson Road and with a line through the grantor's property, North 15° 01' 03" East, passing a 5/8" iron pin with a 1-1/4" plastic identification cap set stamped "SHARRETT-8019" at 30.00 feet, going a total distance of 404.13 feet to a 5/8" iron pin with a 1-1/4" plastic identification cap set stamped "SHARRETT-8019" on the southeast corner of a 95.00 acre tract (Official Record 506, Page 831);

Thence along the property line of the 95.00 acre tract, North 04° 41′ 24″ East a distance of 763.51 feet to a 5/8″ iron pin with a 1-1/4″ plastic identification cap set stamped "SHARRETT-8019" on the north line of the southwest quarter of Section 32;

Thence along the north line of the southwest quarter of Section 32, South 87 °19' 19" East a distance of 308.96 feet to a 5/8" iron pin with a 1-1/4" plastic identification cap set stamped "SHARRETT-8019';

Thence leaving the north line of the southwest quart of Section 32 and with a line through the grantor's property, South 07° 10' 22" West, passing a 5/8" iron pin with a 1-1/4" plastic identification cap set stamped "SHARRETT-8019" at 1117.43 feet, going a total distance of 1147.43 feet to the **principal place of beginning**, containing **7.819 acres** more or less and being subject to the right of way of Johnson Road (Township Road 305) and all other legal easements of record.

All iron pins set being 5/8" x 30" with a 1-1/4" plastic identification cap stamped "SHARRETT-8019."

Bearings are based on GPS observations taken on October 23, 2019 using the ODOT Cors Virtual Reference System (VRS) and are to be used to denote angles only.

The above described tract was surveyed by Paul R. Sharrett, Ohio Professional Surveyor No. 8019, November 8, 2019 [HO1918].

Paul Sharrett, PS 8019

Date

APPROVED MATHEMATICALLY
Hocking County Engineer's Office
By: WB Date: M. 12 D. 054 2012

# EXHIBIT "A" (7.821 ACRE TRACT)

Being a part of a tract of land that is now or formerly in the name of Ellen Savely and Karen Pierpoint as recorded in Official Record 171, Page 736 of the Hocking County Recorder's Office, said tract being situated in the southwest quarter of Section 32, T-12-N, R-16-W, Starr Township, Hocking County, State of Ohio and being more particularly described as follows:

**Beginning** on a set 5/8" iron pin with a 1-1/4" plastic identification cap stamped "SHARRETT-8019" on the northeast corner of the southwest quarter of Section 32;

Thence along the east line of the southwest quarter of Section 32, South 03° 58' 12" West a distance of 1130.25 feet to a 5/8" iron pin with 1-1/4" plastic identification cap set stamped "SHARRETT-8019" on the northeast corner of a 101.00 acre tract (Official Record 400, Page 656);

Thence leaving the east line of the southwest quarter of Section 32 and along the property line of the 101.00 acre tract, North 89° 43' 25" West a distance of 332.50 feet to a 5/8" iron pin with 1-1/4" plastic identification cap set stamped "SHARRETT-8019" in the center of Johnson Road (Township Road 305);

Thence leaving the north line of the 101.00 acre tract, Johnson Road, and with a line through the grantor's property, North 07° 10' 22" East, passing a 5/8" iron pin with a 1-1/4" plastic identification cap set stamped "SHARRETT-8019" at 30.00 feet, going a total distance of 1147.43 feet to a 5/8" iron pin with 1-1/4" plastic identification cap set stamped "SHARRETT-8019" on the north line of the southwest quarter of Section 32;

Thence along the north line of the southwest quarter of Section 32, South 87° 19' 19" East a distance of 267.77 feet to the **point of beginning**, containing **7.821 acres** more or less and being subject to the right of way of Johnson Road (Township Road 305) and all other legal easements of record.

All iron pins set being 5/8" x 30" with a 1-1/4" plastic identification cap stamped "SHARRETT-8019."

All bearings based on GPS observations taken on October 23, 2019 using the ODOT Cors Virtual Reference System (VRS) and are to be used to denote angles only.

The above described tract was surveyed by Paul R. Sharrett, Ohio Professional Surveyor No. 8019, November 8, 2019 [HO1918].

Paul Sharrett, PS 8019

Date

APPROVED MATHEMATICALLY

Hocking County Engineer's Office

By: WB Date: M.12 D.05 \( \) .2019

# EXHIBIT "A" (10.300 ACRE TRACT)

Being part of a tract of land that is now or formerly in the name of Ellen Savely and Karen Pierpoint as recorded in Official Record 171, Page 736 of the Hocking County Recorder's Office, said tract being situated in the southwest quarter of Section 32, T-12-N, R-16-W, Starr Township, Hocking County, State of Ohio and being more particularly described as follows:

Beginning for reference on a set 5/8" iron pin with a 1-1/4" plastic identification cap set stamped "SHARRETT 8019" on the northeast corner of the southwest quarter of Section 32:

Thence along the east line of the southwest quarter of Section 32, South 03° 58' 12" West a distance of 1130.25 feet to a 5/8" iron pin with a 1-1/4" plastic identification cap set stamped "SHARRETT 8019" on the northeast corner of a 101.00 acre tract (Official Record 400, Page 656);

Thence leaving the east line of the southwest quarter of Section 32 and along the property line of the 101.00 acre tract, North 89° 43′ 25″ West, passing a 5/8″ iron pin with a 1-1/4″ plastic identification cap set stamped "SHARRETT 8019" at 332.50 feet, going a total distance of 665.00 feet to a 5/8″ iron pin with a 1-1/4″ plastic identification cap set stamped "SHARRETT 8019" in the center of Johnson Road (Township Road 305), said iron pin being the **principal place of beginning** of the tract herein described;

Thence continuing along the property line of the 101.00 acre tract, being along the center of Johnson Road, North 89° 43′ 25″ West a distance of 1049.78 feet to a 5/8″ iron pin with a 1-1/4″ plastic identification cap set stamped "SHARRETT 8019";

Thence leaving the center of Johnson Road and continuing along the property line of the 101.00 acre tract, North 05° 19' 44" East, passing a 5/8" iron pin with a 1-1/4" plastic identification cap set stamped "SHARRETT 8019" at 30.00 feet, going a total distance of 437.30 feet to a 5/8" iron pin with a 1-1/4" plastic identification cap set stamped "SHARRETT 8019" on the property line of a 95.00 acre tract (Official Record 506, Page 831);

Thence along the property line of the 95.00 acre tract, South 87° 25' 19" East a distance of 1115.00 feet to a 5/8" iron pin with a 1-1/4" plastic identification cap set stamped "SHARRETT 8019";

Thence with a line through the grantor's property, South 15° 01' 03" West, passing a 5/8" iron pin with a 1-1/4" plastic identification cap set stamped "SHARRETT 8019" at 374.13 feet, going a total distance of 404.13 feet to the **principal place of beginning**, containing **10.300 acres** more or less and being subject to the right of way of Johnson Road (Township Road 305) and all other legal easements of record.

Bearings are based on GPS observations taken on October 23, 2019 using the ODOT Cors Virtual Reference System (VRS) and are to be used to denote angles only.

All iron pins set being 5/8" x 30" with 1-1/4" plastic identification cap stamped "Sharrett-8019".

The above described tract was surveyed by Paul R. Sharrett, Ohio Professional Surveyor No. 8019, November 8, 2019, [HO1918].

Paul Sharrett, PS 8019

7

Date