WARD

RECEIVE	D COUNTY, OHIO
RECORD_LATCZVOL_	PAGE 1032

	DQ . 7100.98 (A.A.73)	
CORDER - HOCKING COUNTY LOGAN, OHIO 43138	CERTIFIED LAND CORNER RESTORA	ATION
State of Ohio County of Hocking	ss.	
I found evidence of the	mmon Section corner of the corner of this corner:	f FR 3, S3, S8, S2 , Ohio River Survey, as described
	ent and accessories and subsequent restorati to have been established by John M	
	Levi Davis survey of township 13 raring trees: 10 inch White Oak N32 ⁰ inks.	
a stone. Established foll	urveyor Singleton found this corner lowing bearing trees: 16 inch Tulip t S72 ⁰ E 32.7 feet, 3 inch Oak N88 ⁰ W	Poplar S34 ^O W
and a 24 inch Tu¦ip Popla 1937 Forest Service surve	found: 'X'. Also, found 10 inch Walnut (do ar S34°W 45.5 feet. These are bearing ey. Also found metal sign on a Hick er verified by examining aerial pho	ng trees from the ory west 21 feet
et 2 inch x 48 inch iron djacent to and 0.6 feet	accessories I established to perpetuate the or n pipe filled with concrete with a l south of 'X' on stone. Established	brass cap on top
Set 2 inch x 48 inch iron djacent to and 0.6 feet crees:	n pipe filled with concrete with a besouth of 'X' on stone. Established	brass cap on top
Set 2 inch x 48 inch ironadjacent to and 0.6 feet crees: Hickory 7 inch Nulip Poplar 24 inch	pipe filled with concrete with a l	brass cap on top following bearing
Set 2 inch x 48 inch iron didjacent to and 0.6 feet crees: Iickory 7 inch Nulip Poplar 24 inch Shite Oak 14 inch Nulip Rearing trees are blazed	n pipe filled with concrete with a leadth of 'X' on stone. Established 862°E 10.4 feet 834°W 45.5 feet 828°W 39.8 feet	brass cap on top following bearing Brass Cap Reads W. C.
Set 2 inch x 48 inch iron dijacent to and 0.6 feet crees: Sickory 7 inch Nulip Poplar 24 inch Shite Oak 14 inch Nulip Rock State St	n pipe filled with concrete with a leadth of 'X' on stone. Established 862°E 10.4 feet 834°W 45.5 feet 828°W 39.8 feet	Brass Cap Reads W. C. TI3N HISW FR3 S3 S8 S2 0.6 ft. North 1974 S6010
Set 2 inch x 48 inch iron adjacent to and 0.6 feet crees: Sickory 7 inch Nulip Poplar 24 inch Shite Oak 14 inch Nulip Rearing trees are blazed ttached.	n pipe filled with concrete with a leadth of 'X' on stone. Established 862°E 10.4 feet 834°W 45.5 feet 828°W 39.8 feet and have signs	Brass Cap Reads W. C. TI3N RISW FR3 S3 S8 S2 0.6 ft. North 1974 S6010
djacent to and 0.6 feet rees: ickory 7 inch Nulip Poplar 24 inch Shite Oak 14 inch Nulip Rearing trees are blazed ttached.	n pipe filled with concrete with a lead that south of 'X' on stone. Established 162°E 10.4 feet 134°W 45.5 feet 128°W 39.8 feet and have signs Resident witnesses	Brass Cap Reads W. C. TI3N RLSW FR3 S3 S8 S2 0.6 ft. North 1974 S6010 Ohio, this day of
Set 2 inch x 48 inch iron adjacent to and 0.6 feet crees: Sickory 7 inch Nulip Poplar 24 inch Shite Oak 14 inch Nulip Rearing trees are blazed ttached.	n pipe filled with concrete with a resouth of 'X' on stone. Established 162°E 10.4 feet 134°W 45.5 feet 128°W 39.8 feet and have signs Resident witnesses	Brass Cap Reads W. C. TI3N RISW FR3 S3 S8 S2 0.6 ft. North 1974 S6010 Ohio, this day of
Set 2 inch x 48 inch iron dijacent to and 0.6 feet rees: Sickory 7 inch Nulip Poplar 24 inch Shite Oak 14 inch Nulip Rearing trees are blazed attached.	n pipe filled with concrete with a south of 'X' on stone. Established 162°E 10.4 feet 134°W 45.5 feet 128°W 39.8 feet and have signs Resident witnesses	Brass Cap Reads W. C. TI3N RISW FR3 S3 S8 S2 0.6 ft. North 1974 S6010 Ohio, this day of Title Registered Surveyor
et 2 inch x 48 inch iron djacent to and 0.6 feet rees: lickory 7 inch Nulip Poplar 24 inch Shite Oak 14 inch Nulip Rearing trees are blazed ttached.	Resident witnesses	Brass Cap Reads W. C. TI3N RISW FR3 S3 S8 S2 0.6 ft. North 1974 S6010 Ohio, this day of Title Registered Surveyor eyor, or other duly authorized official)
et 2 inch x 48 inch iron djacent to and 0.6 feet rees: ickory 7 inch Nulip Poplar 24 inch Shite Oak 14 inch Nulip Rearing trees are blazed ttached. FR 3 S 3	Resident witnesses	Brass Cap Reads W. C. T13N R15W FR3 S3 S8 S2 0.6 ft. North 1974 S6010 Ohio, this day of Title Registered Surveyor eyor, or other duly authorized official) County of
et 2 inch x 48 inch iron djacent to and 0.6 feet rees: ickory 7 inch Nulip Poplar 24 inch Shite Oak 14 inch Nulip Rearing trees are blazed ttached.	Resident witnesses Dated at (County Surveyor, Registered Land Surveyors Registration No. S6010 Office of day of day of	Brass Cap Reads W. C. TI3N RISW FR3 S3 S8 S2 0.6 ft. North 1974 S6010 Ohio, this
Set 2 inch x 48 inch iron adjacent to and 0.6 feet crees: Sickory 7 inch Nulip Poplar 24 inch Shite Oak 14 inch Nulip Rulp Strees are blazed attached.	Resident witnesses	Brass Cap Reads W. C. TI3N RI5W FR3 S3 S8 S2 0.6 ft. North 1974 S6010 Ohio, this day of Title Registered Surveyor eyor, or other duly authorized official)

THE SUNDAY CREEK COAL COMPANY COLUMBUS, OHIO

SECTIONS 3 AND 4
WARD TMP HOCKING CO.

Donated, June 1982, by ALBERT W. SEABRIGHT, P.E., P.C. COUNTY ENGINEER 1949 - 1964

N

N.E CORNER SEC. 4 LIME STONE CORNER in a heap of boulders Opening Mine #7 HOCKING COUNT ATHEMS N.E. CORNER SEC. 3 "IRON PIDE STONE GARAGE 584045 £-19.0 TMP 30"POPLAR

CAR AXLE
IRON PIH
VISIBLE FROM STONE

VISIBLE FROM STONE

VISIBLE FROM STONE

LIMESTONE
CORNER 89.45

VISIBLE FROM 1410.2-

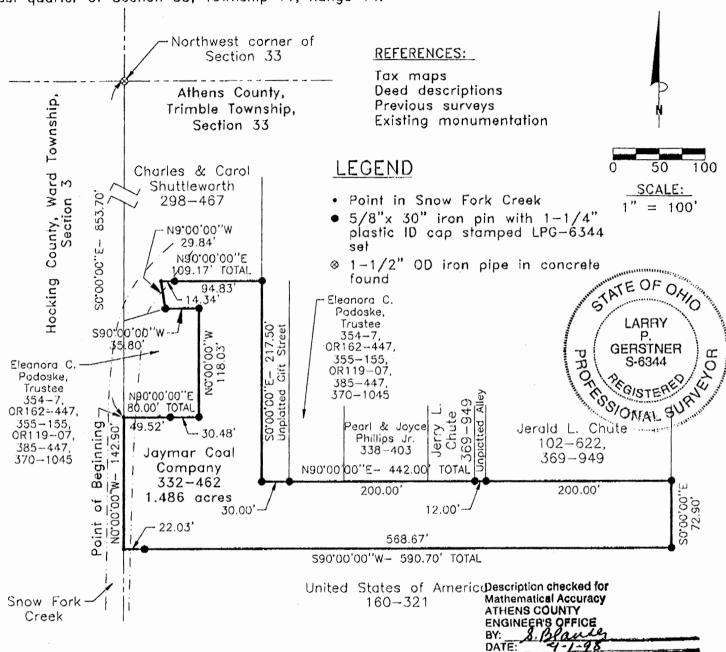
S.E. CORNER SEC. 3

60^{EL}RAIL SET IN CONCRETE AFTER SOME ONE DESTROYED THE STONE CORNER.

0 MAPLE 5 12°30'E - 44.0 File In ward 3

PLAT OF A 1.486 ACRE TRACT FOR JIM EDWARDS (Athers C.

Situated in Trimble Township, Athens County, Ohio; being part of the North half of the Northwest guarter of Section 33, Township 11, Range 14.



REFERENCE BEARING:

The West line of Section 33 as South 0 degrees 00 minutes 00 seconds East. Bearings are based upon an assumed meridian and are to denote angles only.

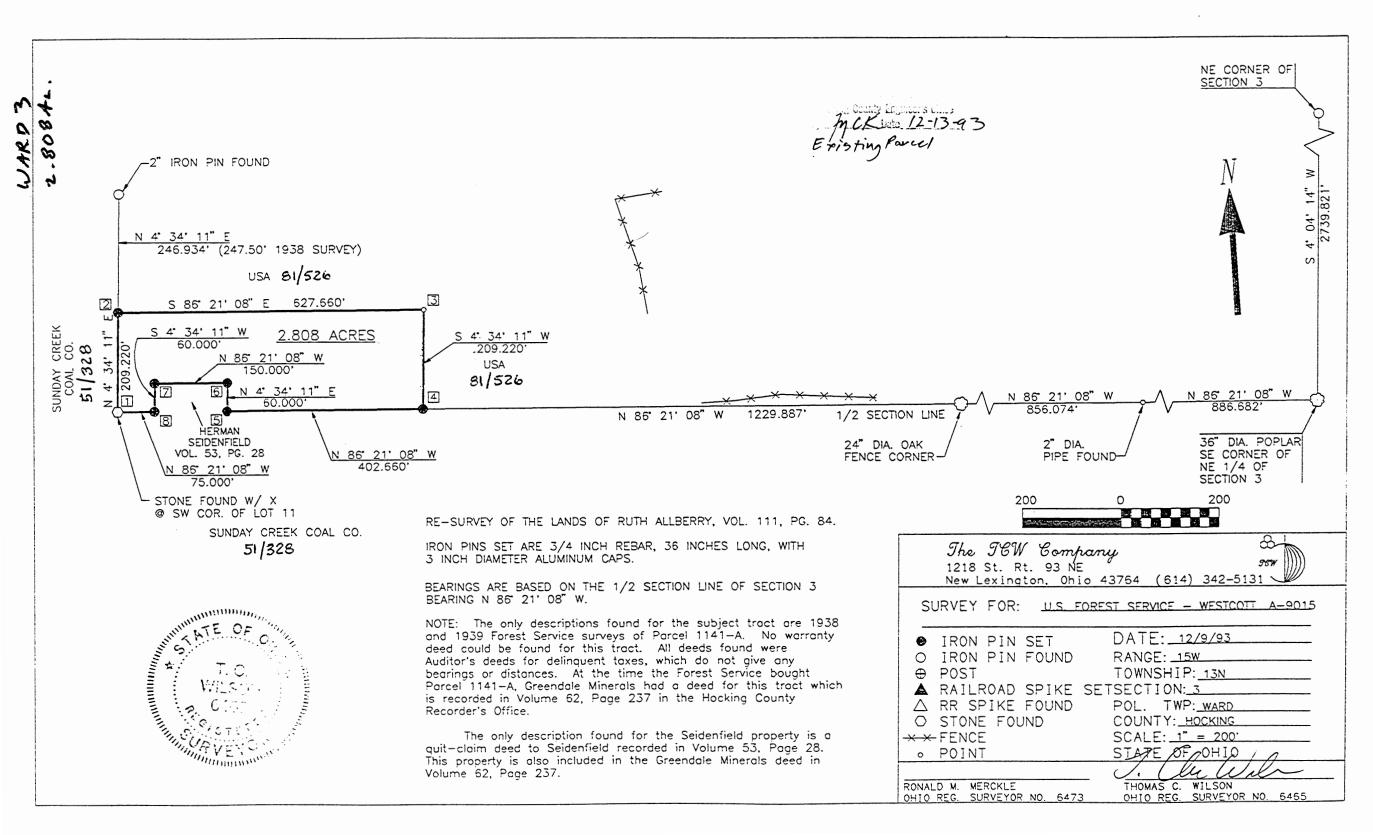
CERTIFICATION:

I hereby certify that an actual survey was made under my supervision of the premises shown hereon on the 30th day of March, 1998 and that the plat is a correct representation of the premises as described by said survey.

Registered Surveyor No.

Survey by:

Larry P. Gerstner - Engineering and Surveying 9 East Second Street, Suite A, Logan, Ohio 43138 (740) 385-4260



DEED DESCRIPTION

TOWNSHIP 13 NORTH, RANGE 15 WEST, OHIO RIVER SURVEY WARD TOWNSHIP, HOCKING COUNTY, OHIO

SECTION 3, PARTS OF LEVI DAVIS LOTS 10 AND 11:

Being a part of Lots 10 and 11 in the North half of Section 3, Township 13 North, Range 15 West, Ward Township, Hocking County, Ohio and being a re-survey of the lands of Ruth Allberry, Volume 111, Page 84, and being more particularly described as follows:

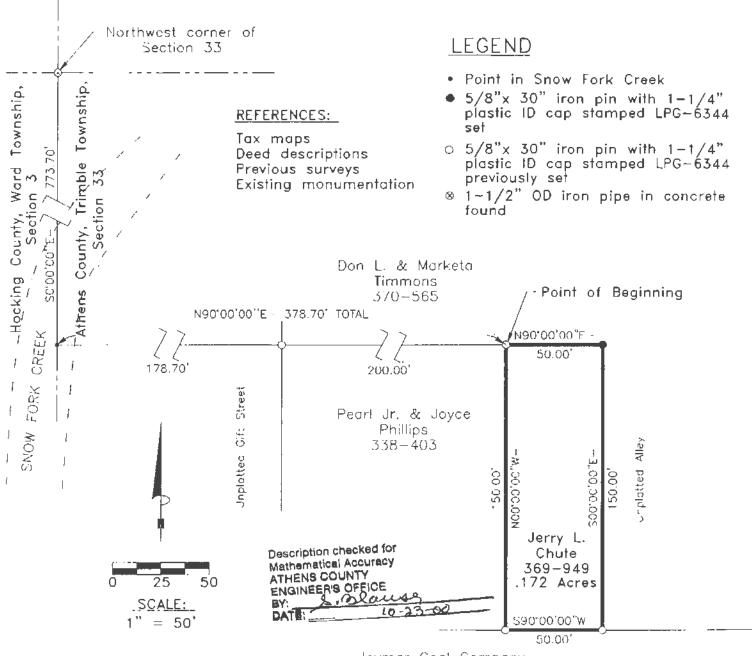
Beginning at a stone found at the Southwest Corner of Lot 11; thence N 04°34'11" E, 209.220 feet along the West line of Lot 11, to an iron pin set; thence S 86°21'08" E 627.660 feet to an unmonumented point; thence S 04°34'11" W, 209.220 feet to an iron pin set; thence N 86°21'08" W, 402.660 feet along the Mid-section line of Section 3, to an iron pin set; thence N 04°34'11" E, 60.000 feet to an iron pin set; thence N 86°21'08" W, 150.000 feet to an iron pin set; thence S 04°34'11" W, 60.000 feet to an iron pin set; thence N 86°21'08" W, 75.000 feet along the Mid-section line of Section 3 to the place of beginning. The tract as surveyed contains 2.808 acres, more or less.

Bearings in the above description are based on the Mid-section line of Section 3 bearing N 86°21'08" W, as surveyed by Forest Service contract in 1983. Iron Pins set are 3/4 inch rebar, 36 inches long with 3" diameter aluminum caps. This description was prepared by T.Chris Wilson, Ohio Professional Surveyor No. 6465, dated December 9, 1993.

PRIOR REFERENCE: Hocking County Deed Volume 111, Page 84. Hocking County Tax Parcel No. 23-000019-0000 for 2.79 acres.

Approved - Mathematically Hocking County Engineer's office

MCK Note 12-13-93 Existing Proces Situated in Trimble Township, Athens County, Ohio; being part of the North half of the North-west quarter of Section 33, Township 11, Range 14.



REFERENCE BEARING:

Jaymar Coal Company 332-462

The West line of Section 33 as South 0 degrees 00 minutes 00 seconds East. Bearings are based upon an assumed meridian and are to denote angles only.

CERTIFICATION:

I hereby certify that an actual survey was made under my supervision of the premises shown hereon on the 10th day of October, 2000 and that the plat is a correct representation of the premises as described by said survey.

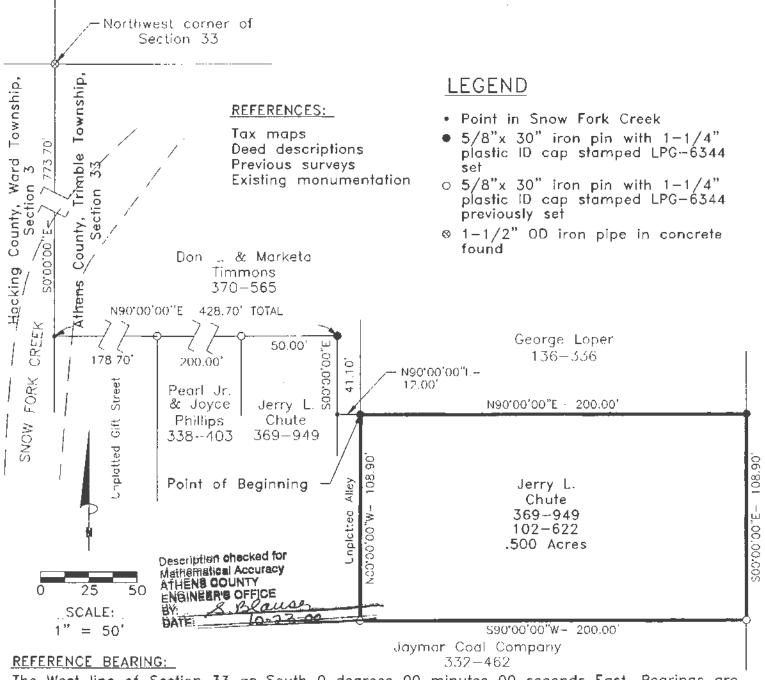
Registered Surveyor No. 6344

Survey by:

Larry P. Gerstner — Engineering and Surveying 9 East Second Street, Suite A, Logan, Ohio 43138 (740) 385—4260

000099

Situated in Trimble Township, Athens County, Ohio; being part of the North half of the North—west quarter of Section 33, Township 11, Range 14.



The West line of Section 33 as South 0 degrees 00 minutes 00 seconds East. Bearings are based upon an assumed meridian and are to denote angles only.

CERTIFICATION:

thereby certify that an actual survey was made under my supervision of the premises shown hereon on the 10th day of October, 2000 and that the plat is a correct representation of the premises as described by said survey.

Registered Surveyor No. 6344

Survey by:

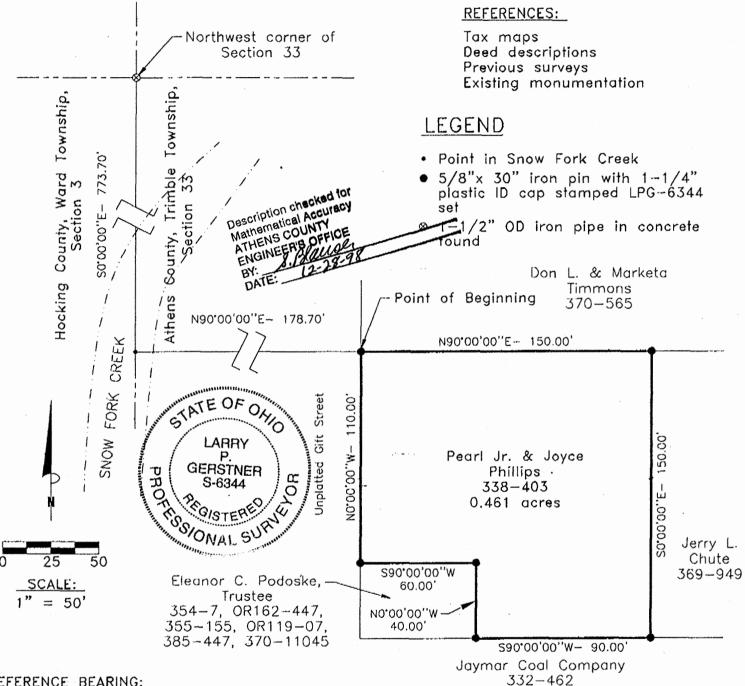
Larry P. Gerstner — Engineering and Surveying 9 East Second Street, Suite A, Logan, Ohio 43138 (740) 385-4260

000102

PLAT OF A 0.461 ACRE TRACT FOR JERRY CHUTE

Athens County .431 Ac.

Situated in Trimble Township, Athens County, Ohio; being part of the North half of the Northwest quarter of Section 33, Township 11, Range 14.



REFERENCE BEARING:

The West line of Section 33 as South 0 degrees 00 minutes 00 seconds East. Bearings are based upon an assumed meridian and are to denote angles only. Printed From Arhans County Web 3ite 2013

CERTIFICATION:

I hereby certify that an actual survey was made under my supervision of the premises shown hereon on the 16th day of December, 1998 and that the plat is a correct representation of the premises as described by said survey.

Surveyor No. 6344

Survey by:

Larry P. Gerstner - Engineering and Surveying 9 East Second Street, Suite A, Logan, Ohio 43138 (740) 385-4260

UNITED STATES DEPARTMENT OF AGRICULTURE- FOREST SERVICE

UNITED STATE	ED DEFART	MENT OF A	ICITICOL I O	T.L. POINCE	11 111111	
HOCKING VALLEY	Land district.	Mag. dedin. 2	0-00'W		60.88	acres
REENDALE MINERALS CO.	PT SEC 3		D 15 W-C	RS	4	l os = 1 mile
FINDALE WINLARD CO.	7 I. SEC. O	HOCKING COL	UNTY	NICL.		A DOUBLE OF THE PARTY OF THE PA
		PARCEL #.	59	5 4		
				X 7		
TRUE				13.N-R15.W		
N		anima maintaina		7/3,1 1/1 N		
MAG	<u> </u>	POINT OF BEGI				
N				N21º30'W		
	IRON PIN	N86° 30'V			SECTION C	ORNER
		The second name of the second na	No.	86°30'W 4 3	4	2 2503
**************************************		30.61 CA	4	24.05 Ch 3 TRO	M P H	
		N 83				
		202	1.6-7	MAZ	30 IV - 2.05 CA	1
		586° 30'E				
	IRON PIN	23.60 Ch		000000000000000000000000000000000000000	-8.26 Ch	
					-10.71.Ch	
				N3°-30 E	8.56 CH	
	: : :					

9 3 3	****	: : : :				
9	CHECKEL) MATHMATIC	ALLY AND			
	FN	ON FILE 4-26-2	2019			
	FN					
0.521.000.0000.2000.00000000000000000000						
	210,111,00000	6 6		************		
			°,			
5	see on see on see on one	de enciocacia entre con		ATT : 2 2 2 2 2 2 2 2 2 2 2 2 2 2 2 2 2 2	A.C. O.T. A.C.	201
Field work by M.E. ATHERT	ON	Jate 1-2-36		Platted by	AE.ATHERTO	J/Y