BEING A PART OF THE NEW OF SEC. 5, WARD TUD. T-134, Q-15W. MOCKING CO. OHIO vord 550.5 5,9101 MOTE: CITY BENIEVES ARE SHOWD ON HE BEARING SYSTEM OF HE 78.42 ME. YOUT DESCRIBED IN VOL. PI, RS. 772. X683°26 AOE 2688°26'AO'E 1820.20 L(12° 19' A3'E. ILE COE. S.EC. 5. 69.71 WAZD TUP. 入くて3339元7 REFERENCES: 74.13 COURTY THE PLATS 40°25 12"W = SURVEYED OF PEROPO 65.66 DEEDS (NO NOTED) 5.9101 ACRES 612°05 06W 7 (SA. OF VOL. 180, TE. ASP) L. KSEFFEE (19 AZ 33 W 7 W. 180, R. 189, VOL. 176. PB.604, VOL. 153. 83.12 (SCALE: 1"=20) 76.487 AND CEY (E) WEST COCKE COCKE OF = 0 ● = 7500 627 (ED.) Approved - Mathematically Hocking County Engineer's Office 26 19°57 20"W 7 BY 1 WB DATE 10-12-01 268.42 JA 10 PLAT GERMES FROM SERVEY MICHAEL F L. KITTE MADE WELL 18, 2001, BY: 1.180, 8.489, VI 178, 8. 5083.01/ SOCIALE CENTERED OANO 4. VOL. 153, 86, 487

DESCRIPTION OF SURVEY FOR MR. LEON KIEFFER

Being a part of a tract of land last transferred in Vol. 180, Pg. 489, Hocking Co. Deed Records, situated in the NE 1/4 of Sec. 5, Ward Twp., T-13N, R-15W, Hocking Co., Ohio, and being more particularly described as follows:

Beginning at an iron pin set on the north line of Sec. 5, said pin being referenced by the NE corner of said section which bears N 88 degrees 26' 40" E a distance of 1820.20 ft.;

Thence leaving said section line and with new lines the following two (2) courses:

- 1) S 30 degrees 19' 40" E a distance of 456.29 ft. to an iron pin set;
- 2) S 64 degrees 34' 10" W, passing an iron pin set at 511.79 ft., going a total distance of 536.97 ft. to a point in the center of Twp. Rd. No. 21;

Thence with the center of said Twp. road the following six (6) courses:

- 1) N 19 degrees 57' 20" W a distance of 268.42 ft. to a point;
- 2) N 19 degrees 42' 33" W a distance of 88.12 ft. to a point;
- 3) N 12 degrees 05' 06" W a distance of 73.53 ft. to a point;
- 4) N 0 degrees 25' 12" W a distance of 65.66 ft. to a point;
- 5) N 7 degrees 13' 39" E a distance of 74.13 ft. to a point;
- 6) N 12 degrees 19' 43" E a distance of 69.71 ft. to an iron pin found on the north line of Sec. 5;

Thence, with said north line, N 88 degrees 26' 40" E a distance of 367.67 ft. to the place of beginning, containing 5.9101 acres, more or less, and being subject to the right-of-way of Twp. Rd. No. 21 and all valid easements.

Cited bearings are based on the bearing system of the 78.152 Ac. tract described in Vol. 191, Pg. 772.

All iron pins described as being set are 5/8" X 30" with an attached plastic identification cap.

The above description is the result of an actual survey made by Michael P. Berry, Ohio Registered Surveyor No. 6803, on April 18, 2001.

Approved - Mathematically Hocking County Engineer's Office

BY MB DATE 10-1201

Michael P. Berry

DESCRIPTION OF SURVEY FOR MR. LEON KIEFFER

Being a part of a tract of land last transferred in Vol. 180, Pg. 489, Hocking Co. Deed Records, situated in the NE 1/4 of Sec. 5, Ward Twp., T-13N, R-15W, Hocking Co., Ohio, and being more particularly described as follows:

Beginning at an iron pin set on the north line of Sec. 5, said pin being referenced by the NE corner of said section which bears N 88 degrees 26' 40" E a distance of 1820.20 ft.;

Thence leaving said section line and with new lines the following two (2) courses:

- 1) \$ 30 degrees 19' 40" E a distance of 456.29 ft. to an iron pin set;
- 2) S 64 degrees 34' 10" W, passing an iron pin set at 511.79 ft., going a total distance of 536.97 ft. to a point in the center of Twp. Rd. No. 21;

Thence with the center of said Twp. road the following six (6) courses:

- 1) N 19 degrees 57' 20" W a distance of 268.42 ft. to a point;
- 2) N 19 degrees 42' 33" W a distance of 88.12 ft. to a point;
- 3) N 12 degrees 05' 06" W a distance of 73.53 ft. to a point;
- 4) N 0 degrees 25' 12" W a distance of 65.66 ft. to a point;
- 5) N 7 degrees 13' 39" E a distance of 74.13 ft. to a point;
- 6) N 12 degrees 19' 43" E a distance of 69.71 ft. to an iron pin found on the north line of Sec. 5;

Thence, with said north line, N 88 degrees 26' 40" E a distance of 367.67 ft. to the place of beginning, containing 5.9101 acres, more or less, and being subject to the right-of-way of Twp. Rd. No. 21 and all valid easements.

Cited bearings are based on the bearing system of the 78.152 Ac. tract described in Vol. 191,Pg. 772.

All iron pins described as being set are 5/8" X 30" with an attached plastic identification cap.

The above description is the result of an actual survey made by Michael P. Berry, Ohio Registered Surveyor No. 6803, on April 18, 2001.

Approved - Mathematically Hocking County Engineer's Office

BY MB DATE 10-1201

Michael P. Berry

(46002

WARD 5

PROFESSIONAL LAND SURVEYORS PLAT OF SURVEY GEORGE SITUATE IN THE NORTHEAST **SEYMOUR** QUARTER OF SECTION 5. S-6044 TI3N, RISW. WARD TOWNSHIP. DATE: 8-17-99 P.O. Box 624 HOCKING COUNTY 830 W. Hunter St. 614-385-4349 BY: GFS OH10 Logan, Ohio 43138 PROJ. NO.: WO5.99/ KIEFFER BEARINGS PERIUED FROM MONUMENTATION FOUND ON THE NOATH LINE OF SECTION 5 AS BEARING N 88°26'40"E AND ARE FOR THE DETERMINATION OF ANGLES ONLY. 1" =50' 25 50 REFERENCES DEEDS PS NOTED TAX MAPS PREVIOUS SURVEYS LEON KIEFFER 180-489 178-604 165.202 153-487 373.92' NOBº 26'40"E - 1 588° 20 40° W A 5EC 5 351.01 8.0.9 NW COR HE1/4 જુ SEC. 5, 7-13, R-15 315 2.7646 ACRES = LEON KIEFFER BY QUIET TITLE 178-604 LEON KIEFFER HOCKING COUNTY COURT OF COMMON 180-489 PLEAS 178-604 165-202 CASE # OOC 14141 153-487 - N84003.53.M 370.85 14.43 390,28 **♥** CONDITIONAL APPROVÀL/ TRANSFER Not to be used as LEON KIEFFER 180-489 178-604 separate building site or A = IRON PIN FOUND transferred as an independent D=5/6"x30" I.PM W/PLASTIC I.D. CAP STAMPED "SEYMOUR & ASSOC." SET parcel in the future without Planning Commission and/or 165-202 153-487 Health Department approval · = POINT PLAT PREPARED FROM SURVEY MADE MAY 15 1999 by Borth takets
Approved - Mathematically &
Hocking County Engineer's Office SURVEYOR NO. GOYY BY AFN DATE 817-99 REVISED 6-25-01 74955

5405

Ò

1

EXHIBIT "A" 2.7646 ACRE TRACT

Being part of the tract of land that is now or formerly in the name of Leon Kieffer as recorded in Deed Book 153 page 487, Deed Book 165 page 202, Deed Book 178 at page 604 and Deed Book 180 at page 489, Hocking County Recorder's Office, and a part of the tract that was acquired by Quiet Title action in the Hocking County Court of Common Pleas, Case #00CIV141, said tract being part of the Northeast quarter of Section 5, T13N, R15W, Ward Township, Hocking County, State of Ohio, and being more particularly described as follows:

Beginning at a 5/8" X 30" iron pin with a plastic identification cap set on the Northwest corner of the Northeast quarter of Section 5, T13N, R15W;

Thence along the North line of Section 5, North 88 degrees 26 minutes 40 seconds East a distance of 373.92 feet to an iron pin found in the center of Salem Road, Township Road 21;

Thence along the centerline of Township Road 21, the following six courses:

- 1. South 12 degrees 19 minutes 43 seconds West a distance of 69.71 feet to a point;
- 2. South 07 degrees 13 minutes 39 seconds West a distance of 74.13 feet to a point;
- 3. South 00 degrees 25 minutes 12 seconds East a distance of 65.66 feet to a point;
- 4. South 12 degrees 05 minutes 06 seconds East a distance of 73.53 feet to a point;
- 5. South 19 degrees 17 minutes 36 seconds East a distance of 58.28 feet to a point, and;
- 6. South 20 degrees 31 minutes 16 seconds East a distance of 30.92 feet to a point;

Thence leaving the center of said road, North 84 degrees 03 minutes 23 seconds West, passing through a 5/8" X 30" iron pin with a plastic identification cap set at 19.43 feet going a total distance of 390.28 feet to a 5/8" X 30" iron pin with a plastic identification cap set on the West line of the Northeast quarter of Section 5;

Thence along the West line of the Northeast quarter, North 01 degree 20 minutes 54 seconds West a distance of 312.68 feet to the point of beginning containing 2.7646 acres, more or less, and subject to all easements of record.

The above described tract is to be held in continuous and contiguous ownership with the 82.00 acres, situated in the East half of the Northwest quarter of Section 5, T13N, R15W.

All 5/8" X 30" iron pins with plastic identification caps set are stamped "Seymour & Associates".

The bearings used in the above described tract were based on monumentation found on the North line of Section 5 as bearing, North 88 degrees 26 minutes 40 seconds East and are for the determination of angles only.

The above described tract was surveyed by George F. Seymour, Ohio Professional Surveyor No. 6044, in May 15, 1999.

Approved - Mathematically Hocking County Engineer's Office

BY 77 5.5 DATE 6-25-01

Seymour & Associate 830 W. Hunter St. Logan, Ohio 43138 (740) 385—4349

.I.P. MINE CAR AXLE 5 88°44'E 1326.50 5 /° 30' W 87.05- V.A-30°26' " ROUNO I.P. B.5 W & MW4 SECTION S. WARD TWR COUNTY OHIO. 26 78.40 " ROUND I.P. 8.5. I.P. MINE CAR AXLE 5.W.COR. 5W4 NW4 S.E. COR. OF SW 4 OF NW 4 I" ROUND I. P. B.S. 5 88°44'E 721: V.A. 9°39' -I.P.- MINE CAR AXLE

5 1°29'W

1" ROUND I.P.85)

PLAT OF SURVEY FROFESSIONAL LAND SURVEYORS **GEORGE** SITUATE IN THE NORTHEAST SEYMOUR QUARTER OF SECTION 5 TIBN, RISW, WARD TOWNSHIP. DATE: 8-17-99 P.O. Box 624 HOCKING COUNTY 830 W. Hunter St. 614-385-4349 OH10 BY: GFS Logan, Ohio 43138 KIEFFER PROJ NO . LEON WO5.991 1" =50 BEARINGS PERIUED FROM MONUMENTATION FOUND ON THE NORTH LINE OF SECTION 5 AS BEARING N 88°26'YO"E AND ARE FOR THE DETERMINATION OF BNGLES ONLY. 25 REFERENCES DEEDS AS NOTED TAX MAPS PREVIOUS SURVEYS LEON KIEFFER 180-489 17 178-604 165.202 153-487 SEC 6 N 88° 26'40"E 08° 26' 40"E - 1 588° 20:40° W A 270.39' 103.53 SEC 5 351.01 P.O.B. NW COR HE14 જુ SEC. 5, 7-13, R-15 1.661 ACRES C FO RAILROAD 292 TRACT II 64-125 138-604 34.. 20 0.316 Ac. TRACT I 88.78' N 84°03'23"W N84003'23'W 108,241 N 84003' Z3"W 193.26 Y CONDITIONAL APPROVAL/ TRANSFER Not to be used as LEON KIEFFER 180-489 178-604 165-407 separate building site or transferred as an independent A = IRON PIN FOUND Δ=5/8"x30" I.PM W/PLASTIC I.D. CAP STAMPED "SEYMOUR & ASSOC." SET parcel in the future without Planning Commission and/or 153-487 Health Department approval · = POINT PLAT PREPARED FROM SUNUEY MADE MAY 15 1999 BY Borth tracts
Approved - Mathematically +
Hocking County Engineer's Office SURVEYOR NO. GOYY BY MFN DATE 8 17-99

1.661Ac · .318 Ac ·

EXHIBIT "A"

TRACT I:

Being part of the tract of land that is now or formerly in the name of Leon Kieffer as recorded in Deed Book 153 page 487, Deed Book 165 page 202, Deed Book 178 at page 604 and Deed Book 180 at page 489, Hocking County Recorder's Office, said tract being part of the northeast quarter of Section 5, T-13-N, R-15-W, Ward Township, Hocking County, State of Ohio, and being more particularly described as follows:

Beginning at a 5/8" X 30" iron pin with a plastic identification cap set on the northwest corner of the northeast quarter of Section 5, T-13-N, R-15-W from which an iron pin found bears, South 88 degrees 26 minutes 40 seconds West a distance of 351.01 feet;

Thence along the west property line of the C & O Railroad as recorded in Deed Book 64 at page 125, South 16 degrees 33 minutes 20 seconds East a distance of 335.70 feet to a point;

Thence leaving said west property line, and with a new line, North 84 degrees 03 minutes 23 seconds West a distance of 88.78 feet to a 5/8" X 30" iron pin with a plastic identification cap set on the west line of the northeast quarter of Section 5;

Thence along the west line of the northeast quarter, North 01 degrees 20 minutes 54 seconds West a distance of 312.68 feet to the point of beginning containing 0.316 acres, more or less, and subject to all easements of record.

The above described tract is to be held in continuous ownership with the 82.00 acres situated in the east half of the northwest quarter of Section 5, T-13-N, R-15-W.

All 5/8" X 30" iron pins with plastic identification caps set are stamped "Seymour & Associates".

The bearings used in the above described tract were based on monumentation found on the north line of Section 5 as bearing North 88 degrees 26 minutes 40 seconds East and are for the determination of angles only.

The above described tract was surveyed by George F. Seymour, Ohio Professional Surveyor No. 6044, in May 15, 1999.

Approved - Mathematically *
Hocking County Engineer's Office
BY 4-FN DATE 8-17-99

*CONDITIONAL APPROVAL/
TRANSFER Not to be used as separate building site or transferred as an independent parcel in the future without Planning Commission and/or Health Department approval



EXHIBIT "A"

TRACT II:

Being part of the tract of land that is now or formerly in the name of Leon Kieffer as recorded in Deed Book 153 page 487, Deed Book 165 page 202, Deed Book 178 at page 604 and Deed Book 180 at page 489, Hocking County Recorder's Office, said tract being part of the northeast quarter of Section 5, T-13-N, R-15-W, Ward Township, Hocking County, State of Ohio, and being more particularly described as follows:

Beginning at a point on the north line of Section 5 from which a 5/8" X 30" iron pin with a plastic identification cap set on the northwest corner of the northeast quarter of Section 5 bears, South 88 degrees 26 minutes 40 seconds West a distance of 103.53 feet;

Thence along the north line of Section 5, North 88 degrees 26 minutes 40 seconds East a distance of 270.39 feet to an iron pin found in the center of Salem Road, Township Road 21;

Thence leaving the north line of Section 5, and along the centerline of Township Road 21, the following six courses:

- 1. South 12 degrees 19 minutes 43 seconds West a distance of 69.71 feet to a point;
- 2. South 07 degrees 13 minutes 39 seconds West a distance of 74.13 feet to a point;
- 3. South 00 degrees 25 minutes 12 seconds East a distance of 65.66 feet to a point;
- 4. South 12 degrees 05 minutes 06 seconds East a distance of 73.53 feet to a point;
- 5. South 19 degrees 17 minutes 36 seconds East a distance of 58.28 feet to a point, and;
- 6. South 20 degrees 31 minutes 16 seconds East a distance of 30.92 feet to a point;

Thence leaving the center of said road, North 84 degrees 03 minutes 23 seconds West, passing through a 5/8" X 30" iron pin with a plastic identification cap set at 19.43 feet going a total distance of 193.26 feet to a point on the east property line of the C & O Railroad as recorded in Deed Book 64 at page 125;

Thence along the east property line of the C & O Railroad, North 16 degrees 33 minutes 20 seconds West a distance of 350.33 feet to the point of beginning containing 1.661 acres, more or less, and subject to the right-of-way of Township Road 21 and all easements of record.

The above described tract is to be held in continuous ownership with the previously described 0.316 acre tract.

All 5/8" X 30" iron pins with plastic identification caps set are stamped "Seymour & Associates".

The bearings used in the above described tract were based on monumentation found on the north line of Section 5 as bearing, North 88 degrees 26 minutes 40 seconds East and are for the determination of angles only.

The above described tract was surveyed by George F. Seymour, Ohio Professional Surveyor No. 6044, in May 15, 1999.

Approved - Mathematically **
Hocking County Engineer's Office

BY 1 FN DATE 8-17-99

*CONDITIONAL APPROVAL/
TRANSFER Not to be used as separate building site or transferred as an independent parcel in the future without Planning Commission and/or Health Department approval



EXHIBIT "A"

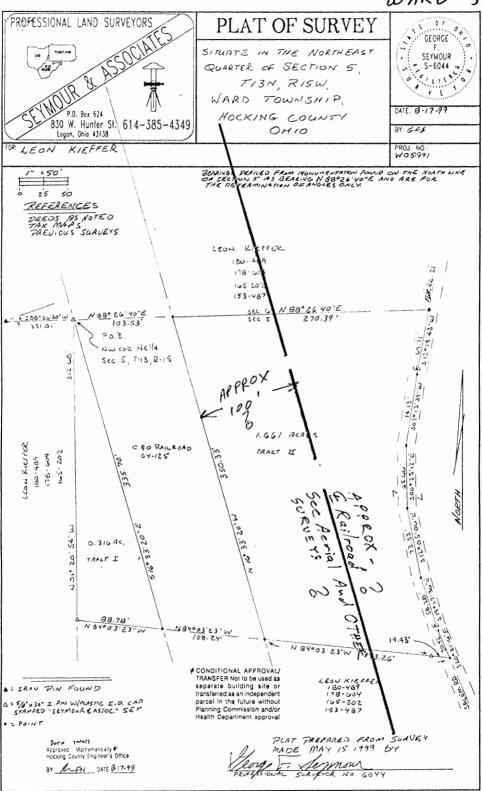
TRACT III:

Being part of the tract of land that is now or formerly in the name of Leon Kieffer as recorded in Deed Book 165 page 202, Deed Book 178 at page 604 and Deed Book 180 at page 489, Hocking County Recorder's Office, said tract being part of the northwest quarter of Section 5, T-13-N, R-15-W, Ward Township, Hocking County, State of Ohio, and being more particularly described as follows:

Being the east one half of the northwest quarter of Section 5, T-13-N, R-15-W, and containing 82.00 acres, more or less.

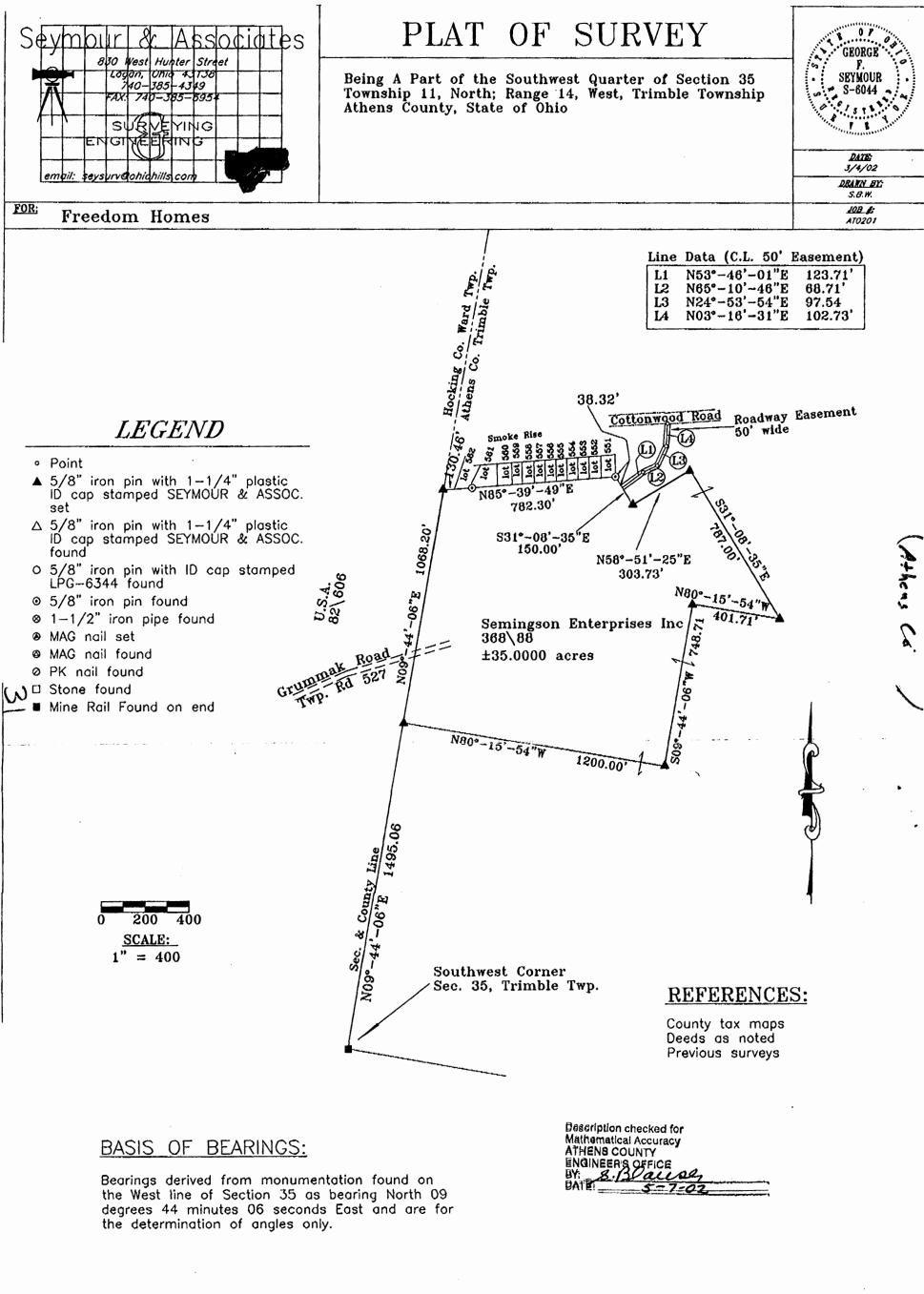
This tract is to be held in continuous ownership with the 0.316 acre tract and the 1.661 acre tract as previously described.





1.661Ac.

.316 Ac.



I HEREBY CERTIFY THAT THIS PLAT WAS PREPARED FROM AN ACTUAL FIELD SURVEY OF THE PREMISES IN EBRUARY OF 2002 AND FROM EXISTING PUBLIC RECORDS AND THAT SAID PLAT CORRECTLY SHOWS THE LIMITS OF THE PARCEL TO BE CONVEYED.

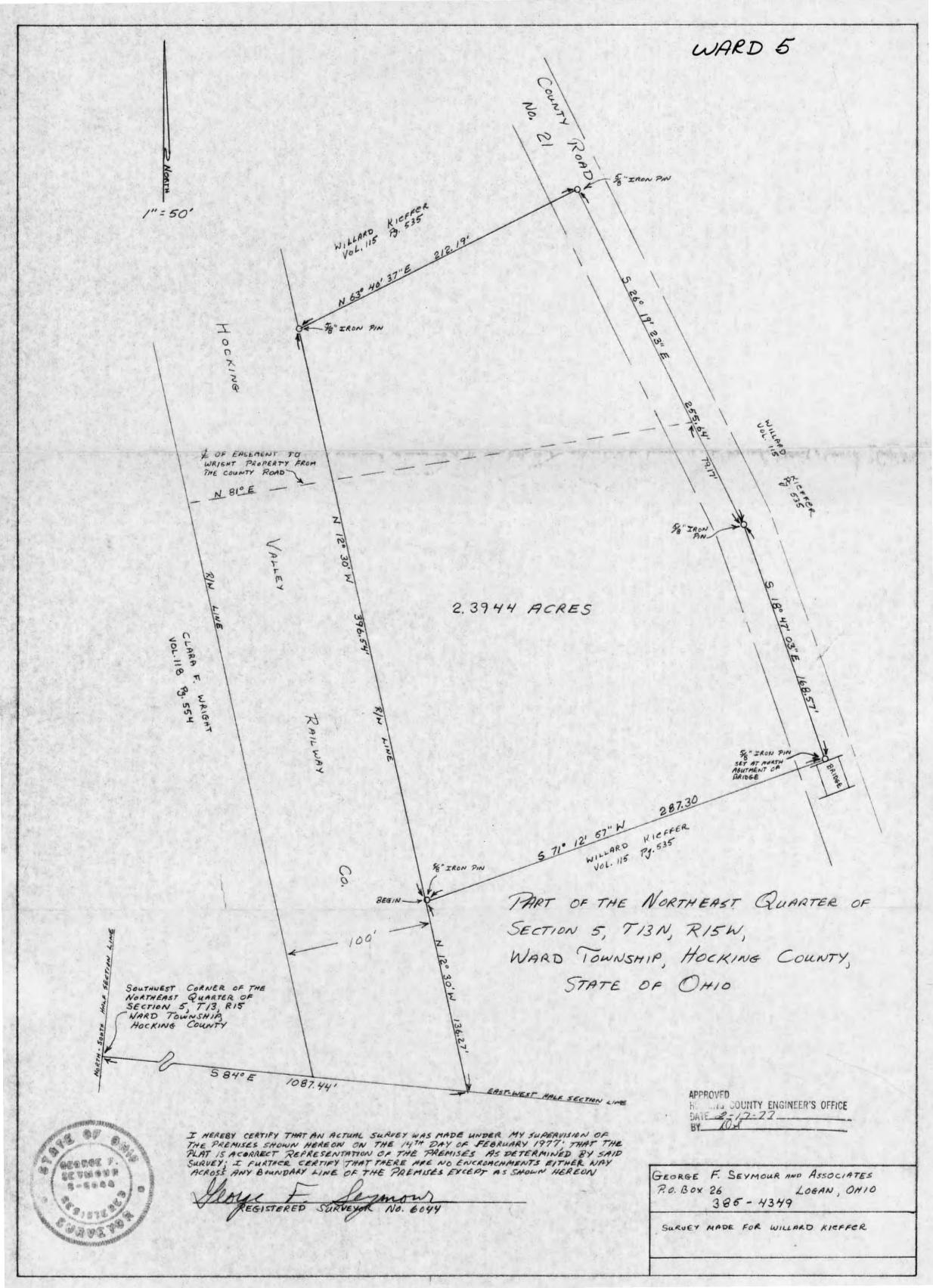
THIS CERTIFICATION WAS MADE BY ME ON THIS _______, DAY OF _______, 2002.

ψ (γ

GEORGE FA SEYMOUR

OHIO PROFESSIONAL SURVEYOR NO. 6044

©2002 SEYMOUR & ASSOCIATES



LEGEND

* RAILROAD SPIKE SET

Ø MINE RAIL FOUND

OI.P.F. IRON PIN FOUND

⊚p.f. *IRON PIPE FOUND* ⊛axle *AXLE FOUND*

STONE FOUND

TREE

STUMP
 YELLOW OR ORANGE
 CARSONITE MARKER SET

• M.N.S. MAG NAIL SET

• 2-3/4" D. x 30" L. ALUMINUM ROD SET WITH A 3-1/4" ALUMINUM CAP STAMPED CANTER SURVEYING S 7226

●1.P.S. ¾ " x 30" IRON PIN SET WITH A 3-¼" ALUMINUM CAP STAMPED CANTER SURVEYING S 7226

×----- FENCE
----- SECTION LINE
----- LOT LINE
----- COUNTY LINE

6801 SR 56 ATHENS, OHIO 45701 740-592-5706

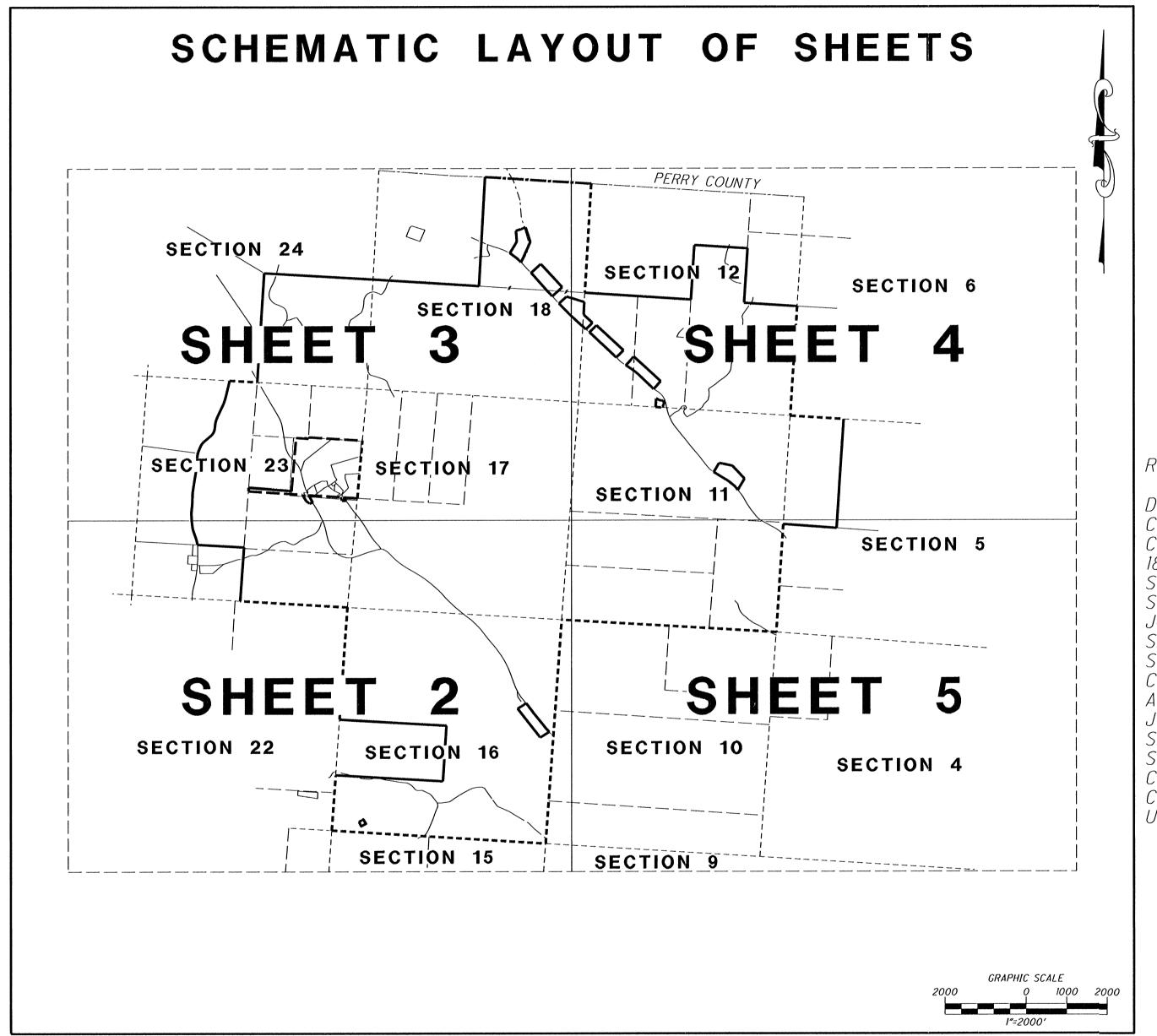


3331.878 ACRE BOUNDARY SURVEY FOR THE OHIO DEPARTMENT OF TRANSPORTATION

SITUATE IN THE STATE OF OHIO, HOCKING COUNTY,
WARD TOWNSHIP, SECTIONS 5, 11, 12, 16, 17, 18, 23 & 24, T13N, R15W
BEING THE SAME AS DEED TRACT 4, 9, 10, 13, 14, 15, 19 AND PART OF 18
CONVEYED TO THE SUNDAY CREEK COAL COMPANY RECORDED IN D.B. 51, PG. 328 OF
THE HOCKING COUNTY RECORDER'S OFFICE

BEARINGS ARE NAD 83(CORS)
OHIO STATE PLANE, SOUTH ZONE, GRID
BASED ON GPS OBSERVATIONS.
REFERENCE NGS CORS STATION OHHO
HAVING A LATITUDE OF 39°32′07.27648″ N
AND LONGITUDE OF 82°26′37.87659″ W
REFERENCE THE WEST LINE OF SECTION
16 AS BEING NO4°03′00″E.

PROJECT COMBINED SCALE FACTOR: 0.99990140
ALL DISTANCES ARE GROUND. TO OBTAIN GRID
DISTANCES MULTIPLY EACH DISTANCE BY 0.99990140



TOTAL 3331.878 ACRES

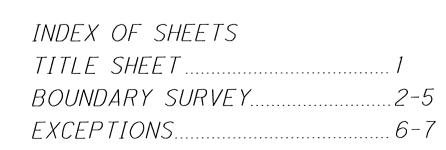
80.837 AC. IN SECTION 5 641.768 AC. IN SECTION 11 353.172 AC. IN SECTION 12 582.099 AC. IN SECTION 16 651.219 AC. IN SECTION 17 469.735 AC. IN SECTION 18 385.565 AC. IN SECTION 23 167.483 AC. IN SECTION 24


REFERENCES

DEEDS AS NOTED
COUNTY TAX MAPS
COUNTY GIS
1880's PLATS
SURVEY BY:
SURVEYS DONATED BY ALBERT W. SEABRIGHT (SECTION 5)
JOHN M. BRANNER 3 PARCELS DATED APRIL 2009 (SECTION 6)
SEYMOUR & ASSOCIATES 83.668 AC. DATED MARCH 2000 (SECTION 16)
SURVEY DONATED BY ALBERT W. SEABRIGHT (SECTION 18)

SURVEY DONATED BY ALBERT W. SEABRIGHT (SECTION 18)
CERTIFIED LAND CORNER RESTORATION (SECTION 18)
A.O.G. SURVEYING, 3 PARCELS DATED DECEMBER 2007 (SECTION 23)
JOSEPH C. ROMAN 144.60 AC. DATED APRIL & MAY 2005 (SECTION 23)
SEYMOUR & ASSOCIATES, 2 PARCELS DATED JANUARY 2006 (SECTION 23)
SEYMOUR & ASSOCIATES 39.9819 AC. DATED MARCH 2006 (SECTION 23)
CERTIFIED LAND CORNER RESTORATION (SECTION 23)

CERTIFIED LAND CORNER RESTORATION (SECTION 24)
U.S. FOREST SERVICE SURVEY (HOCKING & PERRY COUNTY LINE)







SURVEYED FEBRUARY 2012 TO JULY 2012 UNDER THE DIRECTION OF ROBERT C. CANTER, P.S. 7226. SUBJECT TO ALL LEGAL EASEMENTS, LEASES AND RIGHTS OF WAY.

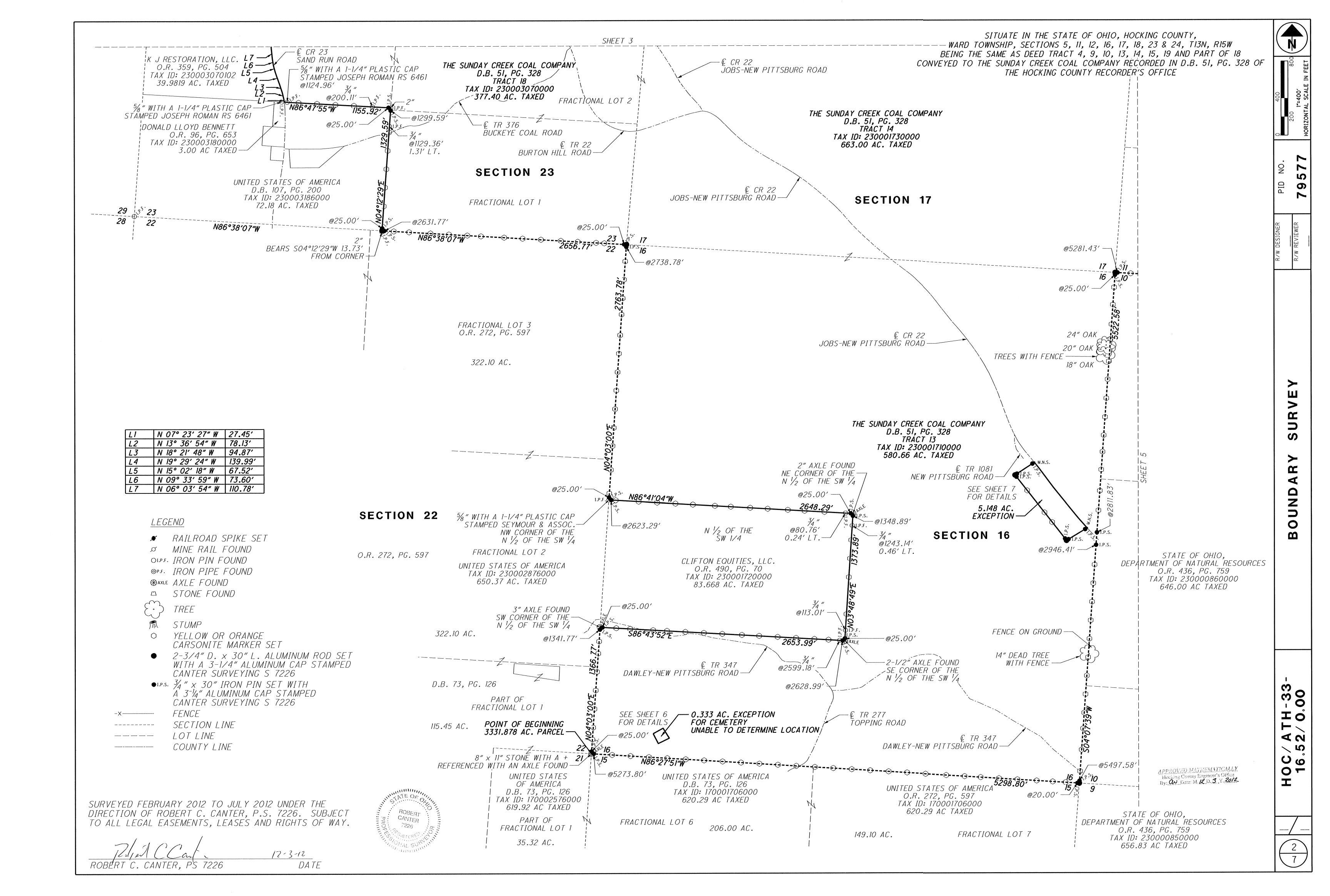
ROBERT C. CANTER, PS 7226

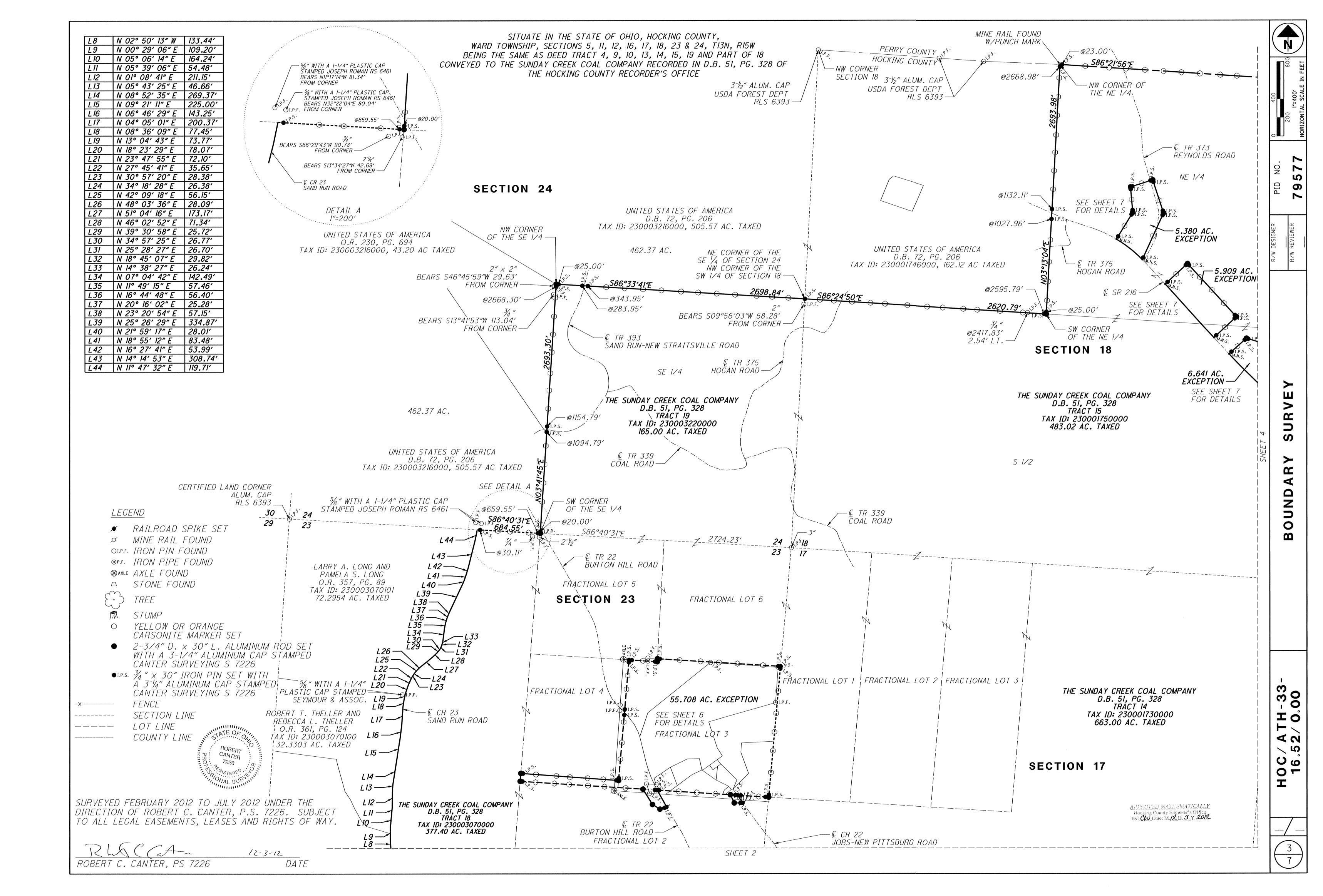
DATE

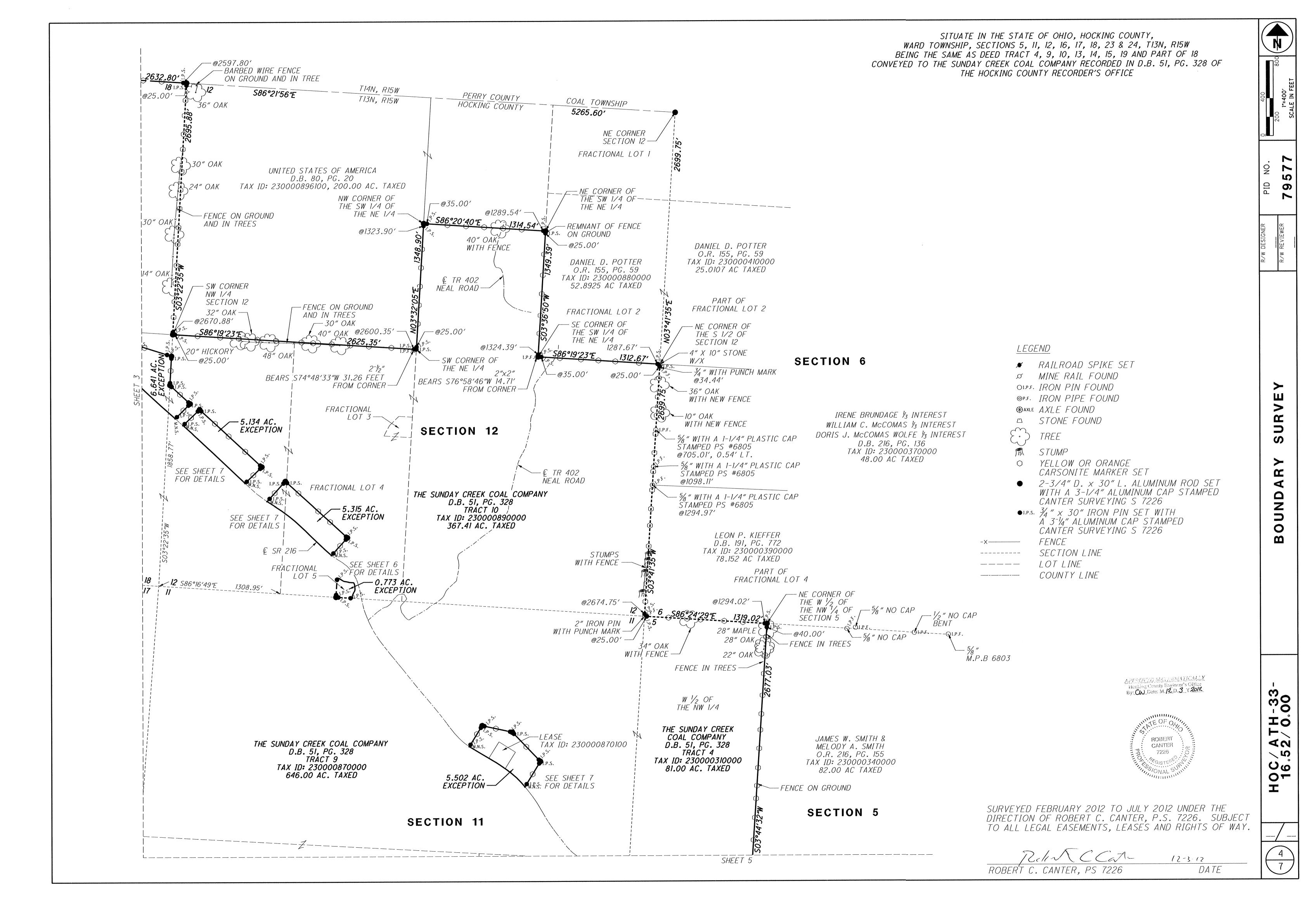
12016 TITLE.DGN

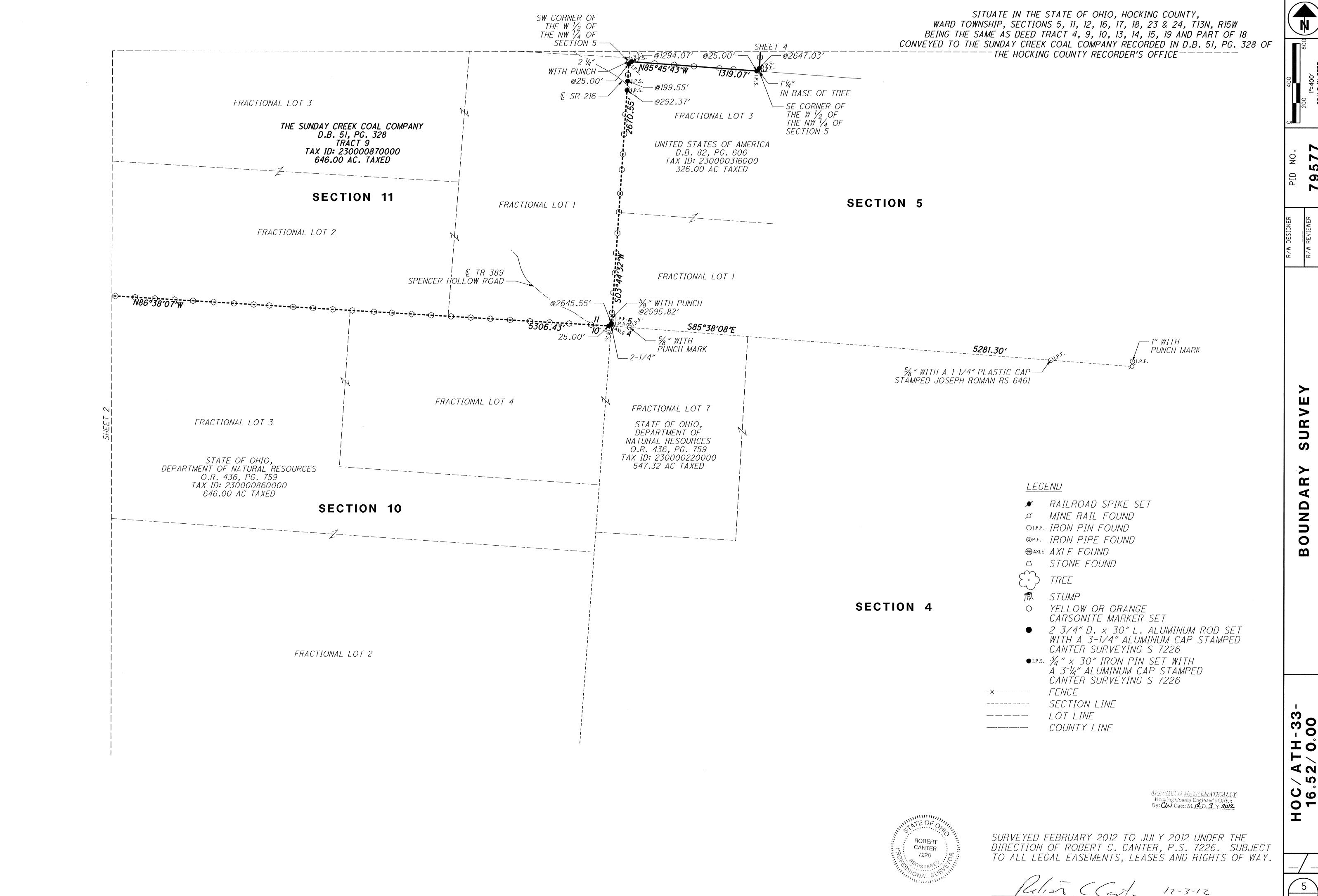
OC/ATH-33-16.52/0.00

1









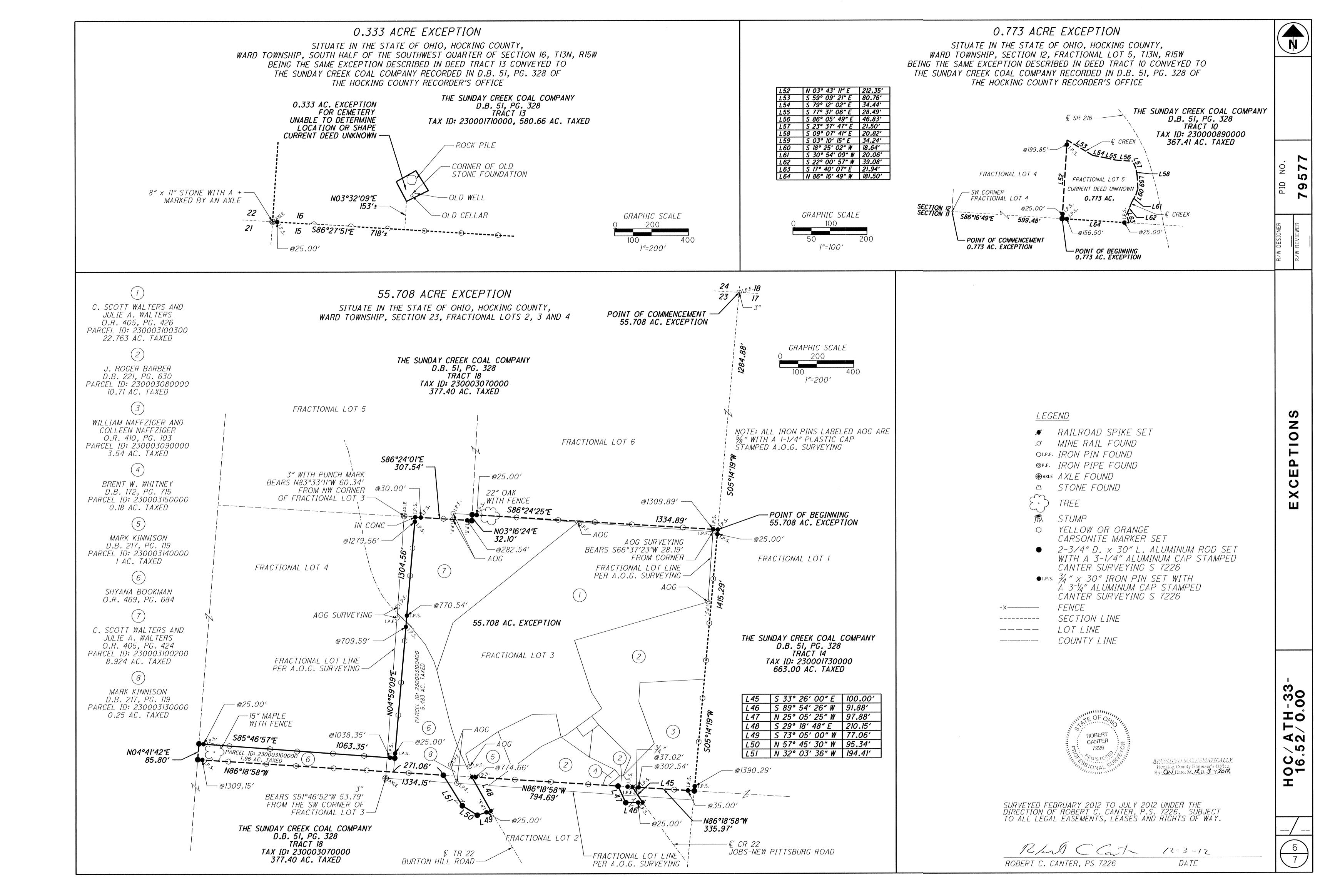
5

 α $\mathbf{\omega}$

Ιö́ AN U G

DATE

ROBERT C. CANTER, PS 7226






Exhibit A

Situate in the State of Ohio, Hocking County, Ward Township, Sections 5, 11, 12, 16, 17, 18, 23 and 24, T13N, R15W and being the same as deed tract 4, 9, 10, 13, 14, 15, 19 and part of 18 conveyed to The Sunday Creek Coal Company recorded in D.B. 51, Pg. 328 of the Hocking County Recorder's office and being more particularly described as follows:

Beginning at an 8" x 11" stone found marked with a + referenced by an axle found at the corner common to Sections 15, 16, 21 and 22 being the grantor's southwest corner of deed tract 13, the northwest corner of a 206.00 acre parcel conveyed to the United States of America recorded in D.B. 73, Pg. 126, the northeast corner of a 35.32 acre parcel conveyed to the United States of America recorded in D.B. 73, Pg. 126 and the southeast corner of a 115.45 acre parcel conveyed to conveyed to the United States of America recorded in D.B. 73, Pg. 126;

Thence from the **Point of Beginning** N 04° 03' 00" E 1366.77 feet along the west line of Section 16, the grantor's west line, the east line of said 115.45 acre parcel and the east line of a 322.10 acre parcel conveyed to the United States of America recorded in O.R. 272, Pg. 597 passing an iron pin set at 25.00 feet and at 1341.77 feet to a 3" axle found at the southwest corner of the north half of the southwest quarter and the southwest corner of an 83.668 acre parcel conveyed to Clifton Equities, LLC recorded in O.R. 490, Pg. 70;

Thence S 86° 43′ 52″ E 2653.99 feet along the south line of said 83.668 acre parcel passing an iron pin set at 25.00 feet, a ¾" iron pin found at 2599.18 feet and an iron pin set at 2628.99 feet to a 2-1/2" axle found at the southeast corner of the north half of the southwest quarter and the southeast corner of said 83.668 acre parcel;

Thence N 03° 48' 49" E 1373.89 feet along the east line of said 83.668 acre parcel passing an iron pin set at 25.00 feet, a ¾" iron pin found at 113.01 feet, a ¾" iron pin found at 1243.14 feet, 0.46 feet left of the line and an iron pin set at 1348.89 feet to a 2" axle found at the northeast corner of the north half of the southwest quarter and the northeast corner of said 83.668 acre parcel;

Thence N 86° 41' 04" W 2648.29 feet along the north line of said 83.668 acre parcel passing an iron pin set at 25.00 feet, a ¾" iron pin found at 80.76 feet, 0.24 feet left of the line and an iron pin set at 2623.29 feet to a 5/8" iron pin found with a 1-1/4" plastic cap stamped Seymour & Assoc. at the northwest corner of the north half of the southwest quarter and the northwest corner of said 83.668 acre parcel and a point on the east line of said 322.10 acre parcel;

Thence N 04° 03' 00" E 2763.78 feet along the grantor's west line, the west line of Section 16, the east line of Section 22 and the east line of said 322.10 acre parcel passing an iron pin set at 25.00 feet and at 2738.78 feet to an aluminum monument set at the corner common to Sections 16, 17, 22 and 23 and the northeast corner of said 322.10 acre parcel, the northwest corner of the grantor's deed tract 13, the southwest corner of the grantor's deed tract 14 and the southeast corner of the grantor's deed tract 18;

Thence N 86° 38' 07" W 2656.77 feet along the south line of Section 23 passing an iron pin set at 25.00 feet and at 2631.77 feet to an aluminum monument set at the southeast corner of a 72.18 acre parcel conveyed to the United States of America recorded in D.B. 107, Pg. 200, the north line of said 322.10 acre parcel and the southwest corner of the grantor's deed tract 18;

Thence N 04° 12′ 29" E 1329.59 feet along the east line of said 72.18 acre parcel passing an iron pin set at 25.00 feet, a ¾" iron pin found at 1129.36 feet, 1.31 feet left of the line and an iron pin set at 1299.59 feet to a 2" iron pin found at the northeast corner of said 72.18 acre parcel;

Thence N 86° 47′ 55″ W 1155.92 feet along the north line of said 72.18 acre parcel passing an iron pin set at 25.00 feet, a ¾" iron pin found at 200.11 feet and a 5/8" iron pin found with a 1-1/4" plastic cap stamped Joseph Roman RS 6461 at 1124.96 feet to a point in the center of C.R. 23 (Sand Run Road);

Thence along the center of C.R. 23 (Sand Run Road) the following forty-four courses;

- 1. N 07° 23' 27" W 27.45 feet to a point;
- 2. N 13° 36′ 54″ W 78.13 feet to a point;
- 3. N 18° 21' 48" W 94.87 feet to a point;
- 4. N 19° 29' 24" W 139.99 feet to a point;
- 5. N 15° 02' 18" W 67.52 feet to a point;
- 6. N 09° 33′ 59" W 73.60 feet to a point;
- 7. N 06° 03' 54" W 110.78 feet to a point;

- 8. N 02° 50′ 13″ W 133.44 feet to a point;
- 9. N 00° 29' 06" E 109.20 feet to a point;
- 10. N 05° 06' 14" E 164.24 feet to a point;
- 11. N 05° 39' 06" E 54.48 feet to a point;
- 12. N 01° 08' 41" E 211.15 feet to a point;
- 13. N 05° 43' 25" E 46.66 feet to a point;
- 14. N 08° 52' 35" E 269.37 feet to a point;
- 15. N 09° 21' 11" E 225.00 feet to a point;
- 16. N 06° 46' 29" E 143.25 feet to a point;
- 17. N 04° 05' 01" E 200.37 feet to a point;
- 18. N 08° 36′ 09" E 77.45 feet to a point;
- 19. N 13° 04' 43" E 73.77 feet to a point;
- 20. N 18° 23' 29" E 78.07 feet to a point;
- 21. N 23° 47′ 55" E 72.10 feet to a point;
- 22. N 27° 45' 41" E 35.65 feet to a point;
- 23. N 30° 57′ 20" E 28.38 feet to a point;
- 24. N 34° 18' 28" E 26.38 feet to a point;
- 25. N 42° 09' 18" E 56.15 feet to a point;
- 26. N 48° 03' 36" E 28.09 feet to a point;
- 27. N 51° 04' 16" E 173.17 feet to a point;
- 28. N 46° 02' 52" E 71.34 feet to a point;
- 29. N 39° 30′ 58" E 25.72 feet to a point;
- 30. N 34° 57' 25" E 26.77 feet to a point;

- 31. N 25° 28' 27" E 26.70 feet to a point;
- 32. N 18° 45' 07" E 29.82 feet to a point;
- 33. N 14° 38' 27" E 26.24 feet to a point;
- 34. N 07° 04' 42" E 142.49 feet to a point;
- 35. N 11° 49′ 15" E 57.46 feet to a point;
- 36. N 16° 44′ 48" E 56.40 feet to a point;
- 37. N 20° 16′ 02" E 25.28 feet to a point;
- 38. N 23° 20' 54" E 57.15 feet to a point;
- 39. N 25° 26' 29" E 334.87 feet to a point;
- 40. N 21° 59' 17" E 28.01 feet to a point;
- 41. N 18° 55' 12" E 83.48 feet to a point;
- 42. N 16° 27' 41" E 53.99 feet to a point;
- 43. N 14° 14′ 53" E 308.74 feet to a point;
- 44. N 11° 47′ 32″ E 119.71 feet to a point on the north line of Section 23, the south line of Section 24, the south line of a 462.37 acre parcel conveyed to the United States of America recorded in D.B. 72, Pg. 206 and the northeast corner of a 72.2954 acre parcel conveyed to Larry A. Long and Pamela S. Long recorded in O.R. 357, Pg. 89;

Thence S 86° 40′ 31″ E 684.55 feet along the north line of Section 23, the south line of Section 24 and the south line of said 462.37 acre parcel passing an iron pin set at 30.11 feet and at 659.55 feet to an aluminum monument set at the southwest corner of the southeast quarter, the southeast corner of said 462.37 acre parcel and the southwest corner of the grantor's deed tract 19;

Thence N 03° 41' 45" E 2693.30 feet along the east line of said 462.37 acre parcel and the east line of a 43.20 acre parcel conveyed to the United States of America recorded in O.R. 230, Pg. 694 passing an iron pin set at 20.00 feet, at 1094.79 feet, at 1154.79 feet and at 2668.30 feet to a an aluminum monument set at the northwest corner of the southeast quarter, the northwest corner of the grantor's deed tract 19 and the northeast corner of said 43.20 acre parcel;

Thence S 86° 33' 41" E 2698.84 feet along the north line of the grantor's deed tract 19 and the south line of said 462.37 acre parcel passing an iron pin set at 25.00 feet, 283.95 feet and 343.95 feet to an iron pin set at the northeast corner of the southeast quarter of Section 24, the grantor's northeast corner of deed tract 19, the grantor's northwest corner of deed tract 15, the southwest corner of a 162.12 acre parcel conveyed to the United States of America recorded in D.B. 72, Pg. 206 and the southeast corner of said 462.37 acre parcel;

Thence S 86° 24' 50" E 2620.79 feet along the grantor's north line of deed tract 15 and the south line of said 162.12 acre parcel passing a ¾" iron pin found at 2417.83 feet, 2.54 feet left of the line, and an iron pin set at 2595.79 feet to an aluminum monument set at the southwest corner of the northeast quarter and the southeast corner of said 162.12 acre parcel;

Thence N 03° 13' 04" E 2693.98 feet along the east line of said 162.12 acre parcel passing an iron pin set at 25.00 feet, 1027.96 feet, 1132.11 feet and at 2668.98 feet to a mine rail found with a punch mark at the northwest corner of the northeast quarter of Section 18, the northeast corner of said 162.12 acre parcel, the grantor's northwest corner of deed tract 15 and a point on the Hocking County Line;

Thence S 86° 21' 56" E 2632.80 feet along the north line of Section 18 being the north line of Hocking County passing an iron pin set at 23.00 feet and at 2597.80 feet to an aluminum monument set at the northeast corner of Section 18, the grantor's northeast corner of deed tract 15 and the northwest corner of a 200.00 acre parcel conveyed to the United States of America recorded in D.B. 80, Pg. 20;

Thence S 03° 22' 35" W 2695.88 feet along the east line of Section 18, the west line of Section 12, the east line of the grantor's deed tract 15 and the west line of said 200.00 acre parcel passing an iron pin set at 25.00 feet and at 2670.88 feet to an aluminum monument set at the southwest corner of the northwest corner of Section 12, the southwest corner of said 200.00 acre parcel and the northwest corner of the grantor's deed tract 10;

Thence S 86° 19' 23" E 2625.35 feet along the south line of said 200.00 acre parcel passing an iron pin set at 25.00 feet and at 2600.35 feet to an iron pin set at the southwest corner of the northeast quarter of Section 12 and the southeast corner of said 200.00 acre parcel;

Thence N 03° 32′ 05″ E 1348.90 feet along the east line of said 200.00 acre parcel passing an iron pin set at 25.00 feet and at 1323.90 feet to an aluminum monument set at the northwest corner of the southwest quarter of the northeast quarter of Section 12 and a point on the east line of said 200.00 acre parcel;

Thence S 86° 20′ 40″ E 1314.54 feet along the north line of the southwest quarter of the northeast quarter of Section 12 passing an iron pin set at 35.00 feet and at 1289.54 feet to an aluminum monument set at the northeast corner of the southwest quarter of the

northeast quarter of Section 12 and a point on the west line of a 52.8925 acre parcel conveyed to Daniel D. Potter recorded in O.R. 155, Pg. 59;

Thence S 03° 36' 50" W 1349.39 feet along the west line of said 52.8925 acre parcel passing an iron pin set at 25.00 feet and at 1324.39 feet to an aluminum monument set at the southeast corner of the southwest quarter of the northeast quarter of Section 12, the southwest corner of Fractional Lot 2 and the southwest corner of said 52.8925 acre parcel;

Thence S 86° 19' 23" E 1312.67 feet along the south line of Fractional Lot 2, the north line of the south half of Section 12 and the south line of said 52.8925 acre parcel passing an iron pin set at 35.00 feet and at 1287.67 feet to a 4" x 10" stone found with an x at the northeast corner of the south half of Section 12, the southeast corner of said 52.8925 acre parcel, the southwest corner of a 25.0107 acre parcel conveyed to Daniel D. Potter recorded in O.R. 155, Pg. 59 and the northwest corner of a 48.00 acre parcel conveyed to Irene Brundage 1/3 interest, William C. McComas 1/3 interest, Doris J. McComas Wolfe 1/3 interest recorded in D.B. 216, pg. 136;

Thence S 03° 41' 35" W 2699.75 feet along the east line of Section 12 and the west line of said 48.00 acre parcel and the west line of a 78.152 arce parcel conveyed to Leon Kieffer recorded in D.B. 191, Pg. 772 passing an iron pin set at 25.00 feet, a ¾" iron pin found with a punch mark at 34.44 feet, a 5/8" iron pin found with a 1-1/4" plastic cap stamped PS 6805 found at 705.01 feet 0.54 feet left of the line, a 5/8" iron pin found with a 1-1/4" plastic cap stamped PS 6805 found at 1098.11 feet, a 5/8" iron pin found with a 1-1/4" plastic cap stamped PS 6805 found at 1294.97 feet and an iron pin set at 2674.75 feet to a 2" iron pin found with a punch mark at the corner common to Section 5, 6, 11 and 12, the southwest corner of said 78.152 acre parcel, the southeast corner of the grantor's deed tract 10 and the northwest corner of the grantor's deed tract 4;

Thence S 86° 24' 29" E 1319.02 feet along the north line of Section 5, the south line of said 78.152 acre parcel and the north line of the grantor's deed tract 4 passing an iron pin set at 25.00 feet and at 1294.02 feet to an aluminum monument set at the northeast corner of the west half of the northwest quarter of Section 5, the grantor's northeast corner of deed tract 4, the northwest corner of an 82 acre parcel conveyed to James W. Smith & Melody A. Smith recorded in O.R. 216, Pg. 155 and a point on the south line of said 78.152 acre parcel;

Thence S 03° 44' 32" W 2677.03 feet along the east line of the west half of the northwest quarter of Section 5, the grantor's east line of deed tract 4 and the west line of said 82 acre parcel passing an iron pin set at 40.00 feet and at 2647.03 feet to a 1-1/4" iron pin found in the base of a tree at the southeast corner of the west half of the northwest quarter of Section 5, the southwest corner of said 82 acre parcel, the southeast corner of the grantor's deed tract 4 and a point on the north line of a 326.00 acre parcel conveyed to the United States of America recorded in D.B. 82, Pg. 606;

Thence N 85° 45' 43" W 1319.07 feet along the south line of the west half of the northwest quarter of Section 5, the grantor's south line of deed tract 4 and the north line of said 326.00 acre parcel passing an iron pin set at 25.00 feet and at 1294.07 feet to a 2-1/4" iron pin found with a punch mark at the southwest corner of the west half of the northwest quarter of Section 5, the southwest corner of the grantor's deed tract 4 and the northwest corner of said 326.00 acre parcel;

Thence S 03° 44' 32" W 2670.55 feet along the east line of Section 11 the grantor's east line of deed tract 9 and the west line of said 326.00 acre parcel passing an iron pin set at 25.00 feet, at 199.55 feet and at 292.37 feet, a 5/8" iron pin found with a punch mark at 2595.82 feet and an iron pin set at 2645.55 feet to a 2-1/4" axle found at the corner common to Section 4, 5, 10 and 11, the grantor's southeast corner of deed tract 9, the southwest corner of said 326.00 acre parcel, the northwest corner of a 547.32 acre parcel conveyed to the State of Ohio, Department of Natural Resources recorded in O.R. 436, Pg. 759 and the northeast corner of a 646.00 acre parcel conveyed to the State of Ohio, Department of Natural Resources recorded in O.R. 436, Pg. 759;

Thence N 86° 38' 07" W 5306.43 feet along the north line of Section 10, the south line of Section 11, the South line of the grantor's deed tract 9 and the north line of said 646.00 acre parcel passing an iron pin set at 25.00 feet and at 5281.43 feet to an aluminum monument set at the corner common to Sections 10, 11, 16 and 17, the southwest corner of the grantor's deed tract 9, the northeast corner of the grantor's deed tract 13, the southeast corner of the grantor's deed tract 14 and the northwest corner of said 646.00 acre parcel;

Thence S 04° 07' 39" W 5522.58 feet along the west line of Section 10, the east line of Section 16, the grantor's east line of deed tract 13 and the west line of said 646.00 acre parcel passing an iron pin set at 25.00 feet, at 2811.83 feet, at 2946.41 feet and at 5497.58 feet to an aluminum monument set at the corner common to Sections 9, 10, 15 and 16, the southeast corner of the grantor's deed tract 13, the southwest corner of said 646.00 acre parcel, the northwest corner of a 656.83 acre parcel conveyed to the State of Ohio, Department of Natural Resources recorded in O.R. 436, Pg. 759 and the northeast corner of a 149.10 acre parcel conveyed to the United States of America recorded in O.R. 272, Pg. 597;

Thence N 86° 27′ 51″ W 5298.80 feet along the north line of Section 15, the south line of Section 16, the south line of the grantor's deed tract 13 and the north line of said 149.10 acre parcel and the north line of a 206.00 acre parcel conveyed to the United States of America recorded in D.B. 73, Pg. 126 passing an iron pin set at 20.00 feet and at 5273.80 feet to the **Point of Beginning**.

The above described contains 3427.721 acres more or less.

Excepting 55.708 acres described below.

Situate in the State of Ohio, Hocking County, Ward Township, Section 23, Fractional Lots 2, 3 and 4 T13N, R15W and being more particularly described as follows:

Commencing at a 3" iron pin found at the corner common to Sections 17, 18, 23 and 24, and the northeast corner of Fractional Lot 6, thence S 05° 14' 19" W 1284.88 feet along the east line of Section 23 and the east line of Fractional Lot 6 to an iron pin set at the northeast corner of Fractional Lot 3 and the northeast corner of a 22.763 acre parcel conveyed to C. Scott Walters and Julie A. Walters recorded in O.R. 405, Pg. 426, said iron pin set being the **Point of Beginning** for the parcel herein described;

Thence from the **Point of Beginning** S 05° 14′ 19″ W 1415.29 feet along the east line of Fractional Lot 3 passing an iron pin set at 25.00 feet and at 1390.29 feet to an aluminum monument set at the southeast corner of Fractional Lot 3, the northeast corner of Fractional Lot 2 and the southeast corner of a 3.54 acre parcel conveyed to William Naffziger and Colleen Naffziger recorded in O.R. 410, Pg. 103;

Thence N 86° 18′ 58″ W 335.97 feet along the south line of Fractional Lot 3, the north line of Fractional Lot 2 and the south line of said 3.54 acre parcel passing an iron pin set at 35.00 feet and at 302.54 feet to a railroad spike set in the center of County Road 22 (Jobs-New Pittsburg Road);

Thence S 33° 26′ 00" E 100.00 feet along a new division line and along the center of County Road 22 (Jobs-New Pittsburg Road) passing a ¾" iron pin found at 37.02 feet to a railroad spike set;

Thence S 89° 54' 26" W 91.88 feet along a new division line to an aluminum monument set passing an iron pin set at 25.00 feet;

Thence N 25° 05' 25" W 97.88 feet along a new division line to an aluminum monument set on the north line of Fractional Lot 2 and the south line of fractional Lot 3;

Thence N 86° 18' 58" W 794.69 feet along the south line of Fractional Lot 3 and the north line of Fractional Lot 2 passing an iron pin set at 774.66 feet to a railroad spike set in the center of Township Road 22 (Burton Hill Road);

Thence S 29° 18' 48" E 210.15 feet along a new division line and the center of Township Road 22 (Burton Hill Road) to a railroad spike set;

Thence S 73° 05′ 00″ W 77.06 feet along a new division line to an aluminum monument set passing an iron pin set at 25.00 feet;

Thence N 57° 45′ 30″ W 95.34 feet along a new division line to an aluminum monument set;

Thence N 32° 03' 36" W 194.41 feet along a new division line to an aluminum monument set on the North Line of Fractional Lot 2 and the south line of Fractional Lot 3;

Thence N 86° 18' 58" W 1334.15 feet along the north line of Fractional Lot 2 and the south line of Fractional Lot 3 passing the southwest corner of Fractional Lot 3 and the southeast corner of Fractional Lot 4 at 271.06 feet and an iron pin set at 1309.15 feet to an aluminum monument set at the southwest corner of Fractional Lot 4 and the southwest corner of a 1.96 acre parcel conveyed to Shyana Bookman recorded in O.R. 469, Pg. 684;

Thence N 04° 41′ 42″ E 85.80 feet along the west line of Fractional Lot 4 and the west line of said 1.96 acre parcel to an aluminum monument set at the northwest corner of said 1.96 acre parcel;

Thence S 85° 46′ 57″ E 1063.35 feet along the north line of said 1.96 acre parcel passing an iron pin set at 25.00 feet and at 1038.35 feet to an aluminum monument set at the northeast corner of said 1.96 acre parcel, a point on the east line of Fractional Lot 4, a point on the west line of Fractional Lot 3 and the west line of a 5.483 acre parcel conveyed to Shyana K. Bookman recorded in O.R. 469, Pg. 684;

Thence N 04° 59' 09" E 1304.56 feet along the east line of Fractional Lot 4 and the west line of Fractional Lot 3 passing an iron pin set at 25.00 feet, at 709.59 feet, at 770.54 feet and at 1279.56 feet to an iron pin set at the northeast corner of Fractional Lot 4, the northwest corner of Fractional Lot 3, the south line of Fractional Lot 5 and the northwest corner of an 8.924 acre parcel conveyed to C. Scott Walters and Julie A. Walters recorded in O.R. 405, Pg. 424;

Thence S 86° 24' 01" E 307.54 feet along the north line of Fractional Lot 3, the south line of Fractional Lot 5 and the north line of said 8.924 acre parcel passing an iron pin set at 30.00 feet and at 282.54 feet to an aluminum monument set at the southeast corner of Fractional Lot 5;

Thence N 03° 16' 24" E 32.10 feet along the east line of Fractional Lot 5 to an aluminum monument set at the southwest corner of Fractional Lot 6;

Thence S 86° 24' 25" E 1334.89 feet along the south line of Fractional Lot 6 and the north line of Fractional Lot 3 passing an iron pin set at 25.00 feet and at 1309.89 feet to the **Point of Beginning**.

The above described contains 55.708 acres more or less.

Excepting 0.773 acres described below.

Situate in the State of Ohio, Hocking County, Ward Township, Section 12, Fractional Lot 5, T13N, R15W and being the same exception described in the deed tract

10 conveyed to The Sunday Creek Coal Company recorded in D.B. 51, Pg. 328 of the Hocking County Recorder's office and being more particularly described as follows:

Commencing at the southwest corner of Fractional Lot 4, thence S 86° 16' 49" E 599.48 feet along the south line of Fractional Lot 4 to an aluminum monument set, said aluminum monument set being the **Point of Beginning** for the parcel herein described;

Thence N 03° 43′ 11″ E 212.35 feet passing an iron pin set at 25.00 feet and at 199.85 feet to a point in the center of the creek;

Thence along the center of the creek the following eleven courses;

- 1. S 59° 09' 21" E 80.76 feet to a point;
- 2. S 79° 12' 02" E 34.44 feet to a point;
- 3. S 77° 31' 06" E 28.49 feet to a point;
- 4. S 86° 05' 49" E 46.83 feet to a point;
- 5. S 23° 37' 47" E 21.50 feet to a point;
- 6. S 09° 07' 41" E 20.82 feet to a point;
- 7. S 03° 10′ 15″ E 34.24 feet to a point;
- 8. S 18° 25' 02" W 18.64 feet to a point;
- 9. S 30° 54' 09" W 20.06 feet to a point;
- 10. S 22° 00′ 57″ W 39.08 feet to a point;
- 11. S 17° 40′ 07" E 21.94 feet to a point on the south line of Section 12;

Thence N 86° 16' 49" W 181.50 feet along the south line of Section 12 passing an iron pin set at 25.00 feet and at 156.50 feet to the **Point of Beginning.**

The above described contains 0.773 acres more or less. Current deed unknown. No Auditor's Permanent Parcel Number.

Excepting 0.333 acres described below.

Situate in the State of Ohio, Hocking County, Ward Township, south half of the southwest quarter of Section 16, T13N, R15W and being the same exception described in the deed tract 13 conveyed to The Sunday Creek Coal Company recorded in D.B. 51, Pg.

328 of the Hocking County Recorder's office. Current deed unknown. No Auditor's Permanent Parcel Number.

Excepting 5.148 acres described below.

Situate in the State of Ohio, Hocking County, Ward Township, east half of Section 16, T13N, R15W and being part of deed tract 13 conveyed to The Sunday Creek Coal Company recorded in D.B. 51, Pg. 328 of the Hocking County Recorder's office and being more particularly described as follows:

Commencing at an aluminum monument set at the northeast corner of Section 16, thence S 04° 07' 39" W 2869.41 feet along the east line of Section 16 to a point in the center of County Road 22 (Jobs-New Pittsburg Road) passing an iron pin set at 25.00 feet and at 2811.83 feet, thence N 44° 10' 51" W 146.33 feet along the center of Jobs-New Pittsburg Road to a mag nail set, said mag nail set being the **Point of Beginning** for the parcel herein described;

Thence from the **Point of Beginning** across the grantor the following three courses;

- 1. S 59° 12′ 52" W 260.78 feet across the grantor to an aluminum monument set passing an iron pin set at 25.00 feet and at 235.78 feet;
- 2. N 38° 19' 08" W 900.01 feet to an aluminum monument set passing an iron pin set at 25.00 feet and at 875.00 feet;
- 3. N 57° 14' 53" E 250.00 feet to a mag nail set in the center of Jobs-New Pittsburg Road passing an iron pin set at 25.00 feet and at 225.00 feet;

Thence along the center of Jobs-New Pittsburg Road the following seven courses;

- 1. S 38° 57' 20" E 77.88 feet to a point;
- 2. S 37° 10′ 49″ E 50.24 feet to a point;
- 3. S 36° 58' 16" E 199.47 feet to a point;
- 4. S 38° 17' 15" E 50.82 feet to a point;
- 5. S 39° 07' 46" E 352.79 feet to a point;
- 6. S 39° 58' 25" E 51.33 feet to a point;
- 7. S 41° 56′ 52″ E 127.80 feet to the **Point of Beginning**.

The above described contains 5.148 acres more or less and is contained in Auditor's Permanent Parcel Number 230001710000 which presently shows 580.66 acres.

Excepting 5.380 acres described below.

Situate in the State of Ohio, Hocking County, Ward Township, northeast quarter of Section 18, T13N, R15W and being part of deed tract 15 conveyed to The Sunday Creek Coal Company recorded in D.B. 51, Pg. 328 of the Hocking County Recorder's office and being more particularly described as follows:

Commencing at a mine rail found with a punch mark at the northwest corner of the northeast quarter of Section 18, thence S 03° 13' 04" W 1275.16 feet along the west line of the northeast quarter of Section 18 to a point, thence S 86° 46' 56" E 835.40 feet across the grantor to an aluminum monument set, said aluminum monument set being the **Point of Beginning** for the parcel herein described;

Thence from the **Point of Beginning** across the grantor the following three courses;

- 1. N 72° 19' 57" E 251.90 feet to a an aluminum monument set passing an iron pin set at 20.00 feet and at 226.90 feet;
- 2. S 18° 09' 04" E 376.03 feet to a an aluminum monument set passing an iron pin set at 25.00 feet and at 351.03 feet;
- 3. S 24° 37′ 59" W 552.45 feet to a mag nail set in the center of SR 216 passing an iron pin set at 25.00 feet and at 527.45 feet;

Thence along the center of SR 216 the following five courses;

- 1. N 45° 04' 27" W 59.99 feet to a point;
- 2. N 48° 33' 46" W 89.41 feet to a point;
- 3. N 52° 26′ 18″ W 90.44 feet to a point;
- 4. N 55° 23' 35" W 59.86 feet to a point;
- 5. N 58° 05' 06" W 58.09 feet to a mag nail set;

Thence N 31° 38′ 41″ E 337.84 feet across the grantor to an aluminum monument set passing an iron pin set at 35.00 feet and at 312.84 feet;

Thence N 05° 04' 55" W 275.14 feet across the grantor to the **Point of Beginning** passing an iron pin set at 25.00 feet and at 250.14 feet.

The above described contains 5.380 acres more or less and is contained in Auditor's Permanent Parcel Number 230001750000 which presently shows 483.02 acres.

Excepting 5.909 acres described below.

Situate in the State of Ohio, Hocking County, Ward Township, northeast and southeast quarter of Section 18, T13N, R15W and being part of deed tract 15 conveyed to The Sunday Creek Coal Company recorded in D.B. 51, Pg. 328 of the Hocking County Recorder's office and being more particularly described as follows:

Commencing at an aluminum monument set at the southeast corner of the northeast quarter of Section 18, thence N 86° 19' 23" W 667.11 feet along the south line of the northeast quarter of Section 18 to a point, said point being the **Point of Beginning** for the parcel herein described;

Thence from the **Point of Beginning** S 47° 26′ 45″ W 190.80 feet across the grantor to a mag nail set in the center of SR 216 passing an iron pin set at 155.80 feet;

Thence along the center of SR 216 the following four courses;

- 1. N 42° 22′ 54″ W 68.05 feet to a point;
- 2. N 43° 40′ 06" W 98.34 feet to a point;
- 3. N 42° 03' 19" W 566.83 feet to a point:
- 4. N 44° 28′ 53″ W 46.83 feet to a mag nail set;

Thence across the grantor the following three courses;

- 1. N 47° 26′ 39" E 328.93 feet to an aluminum monument set passing an iron pin set at 35.00 feet and at 303.94 feet;
- 2. S 42° 33' 15" E 780.00 feet to an aluminum monument set passing an iron pin set at 25.00 feet and at 755.00 feet;
- 3. S 47° 26′ 45″ W 139.79 feet to the **Point of Beginning** passing an iron pin set at 25.00 feet.

The above described contains 5.909 acres more or less and is contained in Auditor's Permanent Parcel Number 230001750000 which presently shows 483.02 acres.

Excepting 6.641 acres described below.

Situate in the State of Ohio, Hocking County, Ward Township, southwest quarter of Section 12, southeast quarter of Section 18, T13N, R15W and being part of deed tract

10 and 15 conveyed to The Sunday Creek Coal Company recorded in D.B. 51, Pg. 328 of the Hocking County Recorder's office and being more particularly described as follows:

Commencing at an aluminum monument set at the northeast corner of the southeast quarter of Section 18, thence S 03° 22' 35" W 232.79 feet along the west line of Section 12 to an aluminum monument set, said aluminum monument set being the **Point of Beginning** for the parcel herein described;

Thence from the **Point of Beginning** S 03° 22' 35" W 311.00 feet along the west line of Section 12 to an aluminum monument set passing an iron pin set at 25.00 feet and at 286.00 feet;

Thence S 47° 14′ 06" E 294.56 feet across the grantor to an aluminum monument set passing an iron pin set at 25.00 feet and at 269.56 feet;

Thence S 45° 14′ 23″ W 225.01 feet across the grantor to a mag nail set in the center of SR 216 passing an iron pin set at 25.00 feet and at 200.00 feet;

Thence along the center of SR 216 the following seven courses;

- 1. N 48° 20′ 28" W 122.64 feet to a point passing the west line of Section 12 at 98.72 feet;
- 2. N 48° 43′ 31″ W 83.29 feet to a point;
- 3. N 47° 24′ 25″ W 230.75 feet to a point;
- 4. N 45° 36′ 17″ W 56.43 feet to a point;
- 5. N 45° 28' 14" W 236.98 feet to a point;
- 6. N 44° 04' 48" W 116.92 feet to a point;
- 7. N 43° 15' 41" W 76.42 feet to a mag nail set;

Thence N 48° 09' 55" E 253.04 feet across the grantor to an aluminum monument set passing an iron pin set at 35.00 feet and at 228.04 feet;

Thence S 72° 37' 19" E 461.44 feet across the grantor to the **Point of Beginning** passing an iron pin set at 20.00 feet and at 411.44 feet.

The above described contains 6.641 acres more or less (1.021 acres in Section 12 from Auditor's Permanent Parcel Number 230000890000 which presently shows 367.41 acres and 5.620 acres in Section 18 from Auditor's Permanent Parcel Number 230001750000 which presently shows 483.02 acres).

Excepting 5.134 acres described below.

Situate in the State of Ohio, Hocking County, Ward Township, southwest quarter of Section 12, T13N, R15W and being part of deed tract 10 conveyed to The Sunday Creek Coal Company recorded in D.B. 51, Pg. 328 of the Hocking County Recorder's office and being more particularly described as follows:

Commencing at an aluminum monument set at the northwest corner of the southwest quarter of Section 12, thence S 03° 22' 35" W 837.12 feet along the west line of Section 12 to a point in the center of SR 216, thence S 48° 20' 28" E 98.72 feet along the center of SR 216 to a point, thence S 48° 12' 03" E 111.20 feet along the center of SR 216 to a mag nail set, said mag nail set being the **Point of Beginning** for the parcel herein described;

Thence from the **Point of Beginning** across the grantor the following three courses;

- 1. N 46° 22' 56" E 246.90 feet to an aluminum monument set passing an iron pin set at 25.00 feet and at 221.90 feet;
- 2. S 47° 19' 23" E 908.00 feet to an aluminum monument set passing an iron pin set at 25.00 feet and at 883.00 feet;
- 3. S 46° 22′ 56" W 250.19 feet to a mag nail set in the center of SR 216 passing an iron pin set at 25.00 feet and at 225.19 feet;

Thence along the center of SR 216 the following five courses;

- 1. N 46° 44′ 46″ W 477.13 feet to a point;
- 2. N 48° 11′ 58" W 46.94 feet to a point;
- 3. N 47° 06' 38" W 217.84 feet to a point;
- 4. N 46° 54' 31" W 44.22 feet to a point;
- 5. N 48° 13′ 56″ W 121.72 feet to the **Point of Beginning**.

The above described contains 5.134 acres more or less and is contained in Auditor's Permanent Parcel Number 230000890000 which presently shows 367.41 acres.

Excepting 5.315 acres described below.

Situate in the State of Ohio, Hocking County, Ward Township, southwest quarter of Section 12, Fractional Lot 4, T13N, R15W and being part of deed tract 10 conveyed to

The Sunday Creek Coal Company recorded in D.B. 51, Pg. 328 of the Hocking County Recorder's office and being more particularly described as follows:

Commencing at the southwest corner of Fractional Lot 4, thence N 03° 27' 20" E 861.04 feet along the west line of Fractional Lot 4 to a point in the center of SR 216, said point being the **Point of Beginning** for the parcel herein described;

Thence from the **Point of Beginning** along the center of SR 216 the following three courses;

- 1. N 53° 22' 32" W 38.06 feet to a point;
- 2. N 56° 29′ 37″ W 114.76 feet to a point;
- 3. N 57° 07′ 10" W 76.24 feet to a mag nail set;

Thence across the grantor the following three courses;

- 1. N 42° 20′ 46″ E 291.36 feet to an aluminum monument set passing an iron pin set at 40.00 feet and at 261.36 feet;
- 2. S 47° 39′ 11″ E 900.00 feet to an aluminum monument set passing an iron pin set at 25.00 feet and at 880.00 feet;
- 3. S 42° 20′ 45″ W 255.00 feet to a mag nail set in the center of SR 216 passing an iron pin set at 25.00 feet and at 225.00 feet;

Thence along the center of SR 216 the following six courses;

- 1. N 48° 28' 19" W 87.71 feet to a point;
- 2. N 46° 30′ 09" W 195.86 feet to a point;
- 3. N 45° 13' 09" W 100.06 feet to a point;
- 4. N 47° 30′ 44″ W 154.13 feet to a point;
- 5. N 50° 46′ 04" W 85.84 feet to a point;
- 6. N 53° 22' 32" W 50.45 feet to the **Point of Beginning**.

The above described contains 5.315 acres more or less and is contained in Auditor's Permanent Parcel Number 230000890000 which presently shows 367.41 acres.

Excepting 5.502 acres described below.

Situate in the State of Ohio, Hocking County, Ward Township, north half of Section 11, T13N, R15W and being part of deed tract 9 conveyed to The Sunday Creek Coal Company recorded in D.B. 51, Pg. 328 of the Hocking County Recorder's office and being more particularly described as follows:

Commencing at a 2" iron pin found with a punch mark at the northeast corner of Section 11, thence S 03° 44' 32" W 1618.91 feet along the east line of Section 11 to a point, thence N 86° 15' 28" W 1021.85 feet across the grantor to an aluminum monument set, said aluminum monument set being the **Point of Beginning** for the parcel herein described:

Thence from the **Point of Beginning** S 31° 36′ 08″ W 318.62 feet across the grantor to a mag nail set in the center of SR 216 passing an iron pin set a 25.00 feet and at 283.62 feet;

Thence along the center of SR 216 the following nine courses;

- 1. N 40° 41' 15" W 53.06 feet to a point;
- 2. N 43° 59' 59" W 78.64 feet to a point;
- 3. N 49° 18′ 36″ W 79.99 feet to a point;
- 4. N 52° 59' 43" W 53.06 feet to a point;
- 5. N 55° 23' 01" W 80.85 feet to a point;
- 6. N 56° 54' 02" W 52.07 feet to a point;
- 7. N 59° 12' 46" W 236.98 feet to a point;
- 8. N 58° 40' 47" W 78.14 feet to a point;
- 9. N 57° 32' 38" W 29.33 feet to a mag nail set;

Thence N 31° 36′ 00" E 262.90 feet across the grantor to an aluminum monument set passing an iron pin set at 25.00 feet and at 237.90 feet;

Thence S 77° 50′ 10″ E 332.72 feet across the grantor to an aluminum monument set passing an iron pin set at 25.00 feet and at 307.72 feet;

Thence S 43° 42' 32" E 436.25 feet across the grantor to the **Point of Beginning** passing an iron pin set at 25.00 feet and at 411.25 feet;

The above described contains 5.502 acres more or less and is contained in Auditor's Permanent Parcel Number 230000870000 which presently shows 646.00 acres

and all of Auditor's Permanent Parcel Number 230000870100 which presently is for buildings on leased property.

The above described contains 3331.878 acres more or less after exceptions and is contained in Auditor's Permanent Parcel Number 230001710000 which presently shows 580.66 acres (582.099 ac. surveyed) in Section 16, 230001730000 which presently shows 663.00 acres (651.219 ac. surveyed) in Section 17, 230003070000 which presently shows 377.40 acres (385.565 ac. surveyed) in Section 23, 230003220000 which presently shows 165.00 acres (167.483 ac. surveyed) in Section 24, 230001750000 which presently shows 483.02 acres (469.735 ac. surveyed) in Section 18, 230000890000 which presently shows 367.41 acres (353.172 ac. surveyed) in Section 12, 230000870000 which presently shows 646.00 acres (641.768 ac. surveyed) in Section 11 and 230000310000 which presently shows 81.00 acres (80.837 ac. surveyed) in Section 5.

Subject to all legal easements, leases and rights of way.

All iron pins set are 3/4"D x 30"L rebar with a 3-1/4" aluminum cap stamped Canter Surveying S 7226 referenced with a carsonite marker.

All aluminum monuments set are 2-3/4"D x 30"L with a 3-1/4" aluminum cap stamped Canter Surveying S 7226 referenced with a carsonite marker.

This description was prepared under the direction and supervision of Robert C. Canter, Registered Surveyor No. 7226 and is based on a field survey made by Canter Surveying/GPS Services, Inc., completed July 2012.

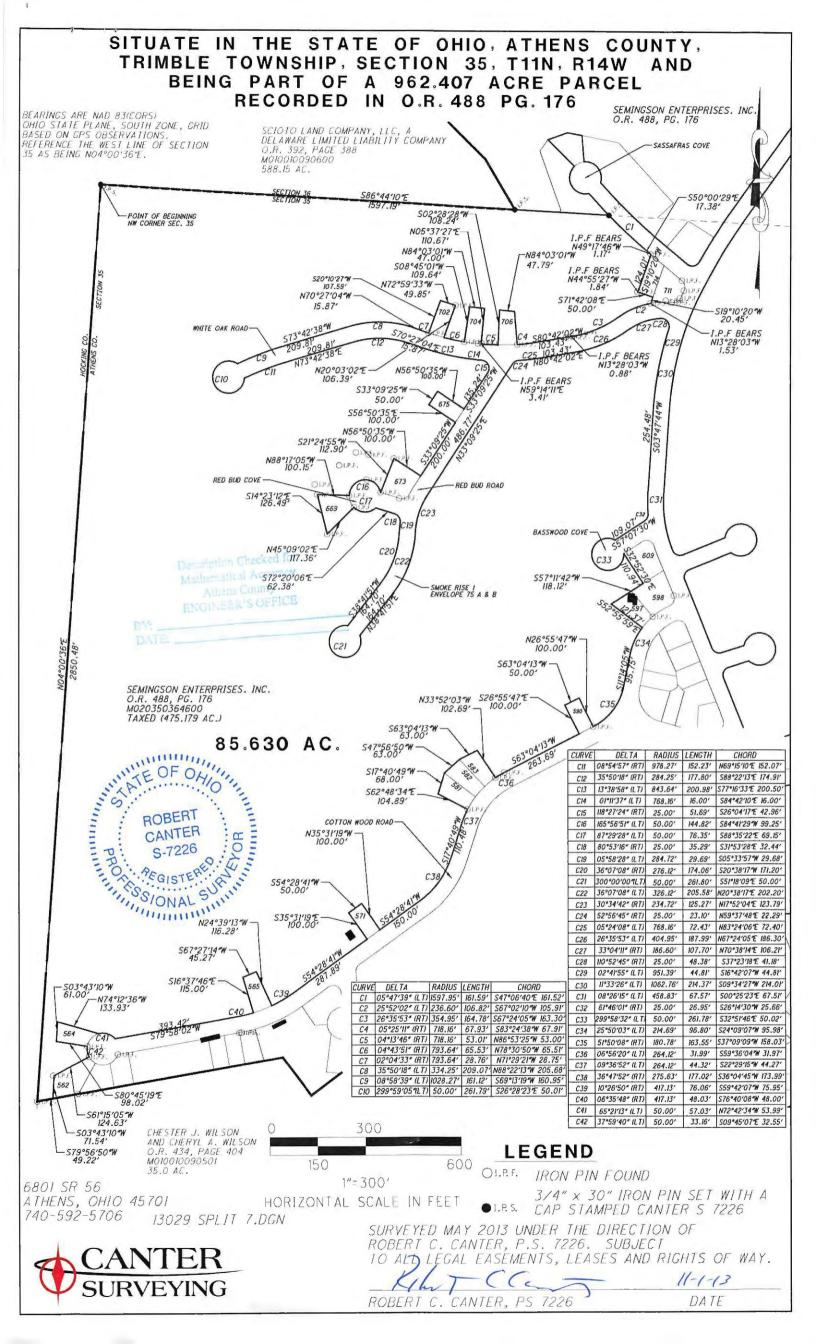
Prior Instrument Reference: D.B. 51, Pg. 328 of the Hocking County Recorder's Office.

Bearings are NAD 83(CORS), Ohio State Plane, South Zone Grid. Based on GPS observations. Reference NGS CORS station OHHO having a Latitude of 39° 32' 07.27648" N and a Longitude of 82° 26' 37.87659" W. Reference the west line of Section 16 as being N 04° 03' 00" E.

CANTER

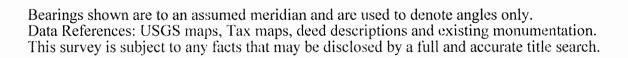
Robert C. Canter, P.S. 7226

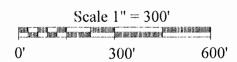
APPROVED MATASSMATICALLI Hocking County Engineer's Office By: CW Date: M.12 D.3 Y.2012 Date

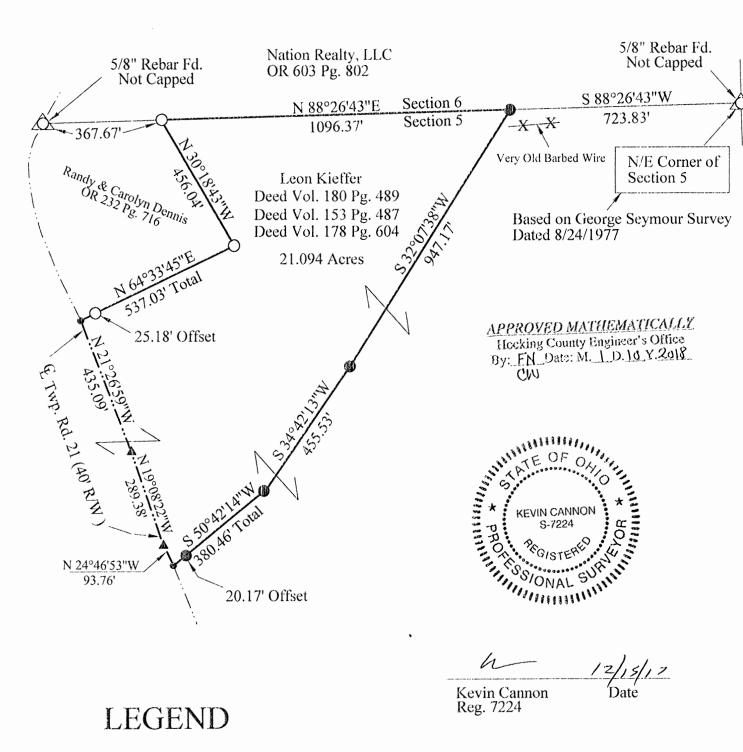


KEVIN CANNON SURVEYING

7945 Twp. Rd. 114 NE New Lexington, Ohio 43764 (740) 342-2835







Iron Pin Set 5/8" Sucker Rod 30" Long With 1.25" Plastic Id Stamped KCS # 7224

- O 5/8" Iron Pin Found, 1.25" Plastic Id Stamped Michael Berry # 6803
- ▲ Mag. Nail Set

XX Fence

△ 5/8" Rebar Fd. Not Capped

Point

Survey for: Leon Kieffer

State: Ohio County: Hocking Township: Ward T-13, R-15 Section: 5

City or Village: N/A

KEVIN CANNON SURVEYING 7945 TWP. RD. 114 NE **NEW LEXINGTON, OHIO 43764**

Situated in the State of Ohio, County of Hocking, Township of Ward, T-13, R-15, being a part of Leon Kieffer Deed Vol. 180 Pg. 489, Deed Vol. 153 Pg. 487 & Deed Vol. 178 Pg. 604 being a part of Section 5, and more particularly described as follows:

Beginning at a 5/8" iron pin found, (not capped) at the Northeast Corner of Section 5 (based on a George Seymour survey dated 8/24/1977; thence along the North Line of Section 5 South 88 Degrees 26 Minutes 43 Seconds West 723.83 feet to a 5/8" sucker rod 30" long, with a 1.25" Plastic ID cap, stamped KCS # 7224 and the place of beginning;

Thence South 32 Degrees 07 Minutes 38 Seconds West 947.17 feet to a 5/8" sucker rod 30" long, with a 1.25" Plastic ID cap, stamped KCS # 7224;

Thence South 34 Degrees 42 Minutes 13 Seconds West 455.53 feet to a 5/8" sucker rod 30" long, with a 1.25" Plastic ID cap, stamped KCS # 7224;

Thence South 50 Degrees 42 Minutes 14 Seconds West 380.46 feet to a point in the centerline of Twp. Rd. 21, passing a 5/8" sucker rod 30" long, with a 1.25" Plastic ID cap, stamped KCS # 7224 at 360.29 feet;

Thence along said centerline North 24 Degrees 46 Minutes 53 Seconds West 93.76 feet to a mag. nail set;

Thence along said centerline North 19 Degrees 08 Minutes 22 Seconds West 289.38 feet to a mag. nail set;

Thence along said centerline North 21 Degrees 26 Minutes 59 Seconds West 435.09 feet to a point;

Thence leaving said centerline North 64 Degrees 33 Minutes 45 Seconds East 537.03 feet to a 5/8" iron pin found with a 1.25" Plastic ID cap stamped Michael Berry # 6803, passing a 5/8" iron pin found with a 1.25" Plastic ID cap stamped Michael Berry # 6803 at 25.18 feet;

Thence North 30 Degrees 18 Minutes 43 Seconds West 456.04 feet to a 5/8" iron pin found with a 1.25" Plastic ID cap stamped Michael Berry # 6803 on the North Line of Section 5:

Thence along the North Line of Section 5 North 88 Degrees 26 Minutes 43 Seconds East 1096.37 feet to the place of beginning, containing 21.094 acres, more or less, subject to all legal highways and easements by Kevin Cannon PS 7224 December 14, 2017.

Subject to Twp. Rd. 21 (40') R/W.

Iron pins set are 5/8 inch sucker rod 30" long, with 1.25" plastic ID capped KCS 7224.

Bearings are based on the North Line of Section 5 as being North 88 Degrees 26 Minutes 43 Seconds East.

KEVIN CANNON

KEVIN CANNON REG. NO. 7224

APPROVED MATHEMATICALLY Hocking County Engineer's Office By: FN Date: M. 1 D. 10 Y. 2018