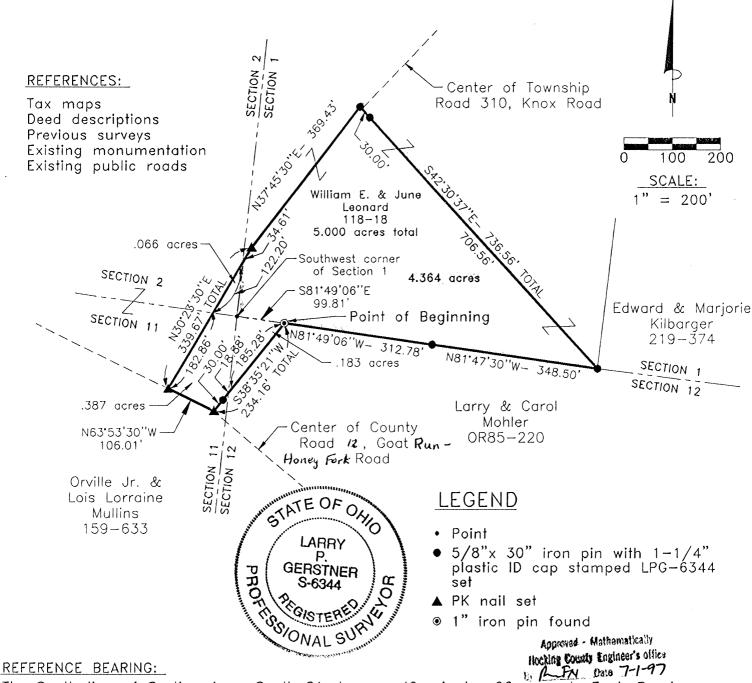
WASHINGTO

PLAT OF A 5.000 ACRE TRACT FOR SANDY LEONARD

Situated in Washington Township, Hocking County, Ohio; being part of Lot <u>Fat Section 1, part</u> of Lot 7 of Section 2, part of Lot 1 of Section 11, and part of the Northwest quarter of the taf Section 1, part Northwest quarter of Section 12, all of Township 13, Range 17.



The South line of Section 1 as South 81 degrees 49 minutes 06 seconds East. Bearings are based upon an assumed meridian and are to denote angles only.

CERTIFICATION:

I hereby certify that an actual survey was made under my supervision of the premises shown hereon on the 27th day of June, 1997 and that the plat is a correct representation of the premises as described by said survey.

Survey by:

Larry P. Gerstner - Engineering and Surveying 9 East Second Street, Suite A, Logan, Ohio 43138 (614) 385-4260

SURVEY DESCRIPTION OF A 5.000 ACRE TRACT FOR SANDY LEONARD

Situated in Washington Township, Hocking County, Ohio; being part of Lot 1 of Section 1, part of Lot 7 of Section 2, part of Lot 1 of Section 11, and part of the Northwest quarter of the Northwest quarter of Section 12, all of Township 13, Range 17; and being more particularly described as follows:

Commencing for reference at a point at the Southwest corner of Section 1; thence with the South line of section 1 South 81 degrees 49 minutes 06 seconds East a distance of 99.81 feet to a 1" iron pin found and being the point of Beginning of the tract of land to be described;

thence leaving the South line of Section 1 and going into Section 12 South 38 degrees 35 minutes 21 seconds West a distance of 234.16 feet to a PK nail set in County Road 12, Goat Run-Horey Fork Read passing interestinal 1 at a distance of 185.28 feet and passing a 5/8" iron pin set at a distance of 204.16 feet;

thence with said County Road 12 North 63 degrees 53 minutes 30 seconds West a distance of 106.01 feet to a PK nail set at the intersection with Township Road 310, Knox Road;

thence leaving said County Road 12 and with said Township Road 310 the following two bearings and distances:

- 1) North 30 degrees 23 minutes 30 seconds East a distance of 339.67 feet to a PK nail set, passing into Section 2 at a distance of 182.86 feet and passing back into Section 1 at a distance of 305.06 feet;
- 2) North 37 degrees 45 minutes 30 seconds East a distance of 369.43 feet to a 5/8" iron pin set off of the roadway;

thence leaving said Township Road 310 South 42 degrees 30 minutes 37 seconds East a distance of 736.56 feet to a 5/8" iron pin set on the South line of Section 1 and passing a 5/8" iron pin set at a distance of 30.00 feet;

thence with the South line of Section 1 the following two bearings and distances:

- 1) North 81 degrees 47 minutes 30 seconds West a distance of 348.50 feet to a 5/8" iron pin set;
- 2) North 81 degrees 49 minutes 06 seconds West a distance of 312.78 feet to the point of beginning, containing 5.000 acres more or less with 4.364 acres being in Section 1, .066 acres being in Section 2, .387 acres being in Section 11, and .183 acres being in Section 12, and subject to the public easements of said County Road 12 and said Township Road 310 and any other public or private easements of record.

The above 5.000 acre survey is intended to describe part of the 13.9652 acre surveyed tract as deeded to William E. And June Leonard, deed reference Volume 118, Page 18, Hocking County Recorder's Office. This survey was based upon information obtained from tax maps, deed descriptions, previous surveys, existing monumentation, and existing public roads. The reference bearing for this survey is the South line of Section 1 as South 81 degrees 49 minutes 06 seconds East. Bearings are based upon an assumed meridian and are to denote angles only. All iron pins set by this survey are 5/8" by 30" and are capped by a 1-1/4" plastic identification cap stamped LPG-6344. The above described property was surveyed by Larry P. Gerstner, Ohio Registered Surveyor No. 6344, on June 27, 1997.

> Approved - Mathematically Hocking County Engineer's office 18 LFX Date 7-1-97

STATE OF ONE

LARRY

GERSTNER

Larry P. Gerstner - Engineering and Surveying 9 East Second Street, Suite A, Logan, Ohio 43138

Survey by:

NOTHING WILLIAMS AND AND MUDICAL AND TOWN OF THE TOWN PART OF THE TRUE Situated in Washington Township, Hocking County, Ohio; being part of the East half of the Southwest quarter of Section 1, Township 13, Range 17. APPROVED LOGAN-HOCKING COUNTY E CALICO RIDGE ROAD (TOWNSHIP ROAD 38) DAMAGED Date S83.38, 20"W ARNOLD R. EMMA A. CHANDLER 162 - 454 N39°18'50"W 1.844 ACRES AN 2.04.10"E NORTHWEST CORNER 5.084 ACRE TRACT E KNOX ROAD (TOWNSHIP ROAD 310) SCALE: LEGEND: REFERENCES: 1001 • 5/8" iron pin with 1%" Tax maps plastic ID cap set 0 1" OD iron pipe found Deed descriptions Previous surveys 50 IDA A Railroad spike found Existing monumentation Existing public road REFERENCE BEARING: A March 1977 59.817 acre survey by registered surveyor no. 6200. I hereby certify that an actual survey was made under my supervision of the premises shown hereon on the 4th day of March, 1992 and that the plat is a correct representation of the premises as described by said survey. Approved - Mathematically Hocking County Engineer's office By 77 AwDate 3-697 Registere Surveyor No. 6344 Survey by: Larry P. Gerstner - Engineering and Surveying 119 West Main St., Logan, Ohio 43138 SUBDIVISION REGULATIONS WAIVED PENDING HEALTH DEPT. APPROVAL

DATE 3-6-92

Situated in Washington Township, Hocking County, Ohio; part of the East half of the Southwest quarter of Section Township 13, Range 17; and being more particularly described follows:

Commencing for reference at a 1" OD iron pipe found at Northwest corner of a 5.084 acre current deed reference Volume 219, Page 374, as surveyed in March 1977 by registered surveyor no. 6200; thence North 2 degrees 09 minutes 10 seconds East a distance of 179.70 feet to a 5/8" iron pin set and passing a 5/8" iron pin set at a distance of 119.07 feet; thence South 83 degrees minutes 50 seconds West a distance of 101.44 feet to a 5/8" iron pin set; thence South 68 degrees 57 minutes 20 seconds West a distance of 90.25 feet to a 5/8" iron pin set and being the point of Beginning of the tract of land to be described;

West thence continuing South 68 degrees 57 minutes 20 seconds a distance of 392.71 feet to a 5/8" iron pin set in Township 310, Knox Road, and passing a 5/8" iron pin set at a distance 362.71 feet;

thence with said Township Road 310 the following two bearings and distances:

1) North 38 degrees 33 minutes 50 seconds West a distance

197.10 feet to a railroad spike found;

2) North 39 degrees 18 minutes 50 seconds West a distance 2.90 feet to a 5/8" iron pin set from which a damaged railroad spike found in the intersection of said Township Road 310 and Township Road 38, Calico Ridge Road, bears North 39 degrees 18 minutes 50 seconds West at a distance of 388.25 feet;

thence leaving said Township Road 310 North 68 degrees minutes 20 seconds East a distance of 449.62 feet to a 5/8" iron pin set and passing a 5/8" iron pin set at a distance of feet;

thence South 22 degrees 02 minutes 40 seconds East a distance of 190.74 feet to the point of beginning containing 1.844 acres more or less, subject to the public easement of said Township Road

310 and any private easements of record.

The above 1.844 acre survey is intended to describe part of a surveyed 59.817 acre tract as deeded to Arnold R. and Emma A. Chandler deed reference Volume 162, Page 454, Hocking County Recorder's Office. This survey was based upon information obtained from tax maps, deed descriptions, previous surveys, existing monumentation, and an existing public road. The reference bearing for this survey is a March 1977 59.817 acre survey by registered surveyor no. 6200. All iron pins set by this survey are capped by a 1-1/4" plastic identification cap. The above described property was surveyed by Larry P. Gerstner, Ohio Registered Surveyor No. 6344, on March 4, 1992.

6344,

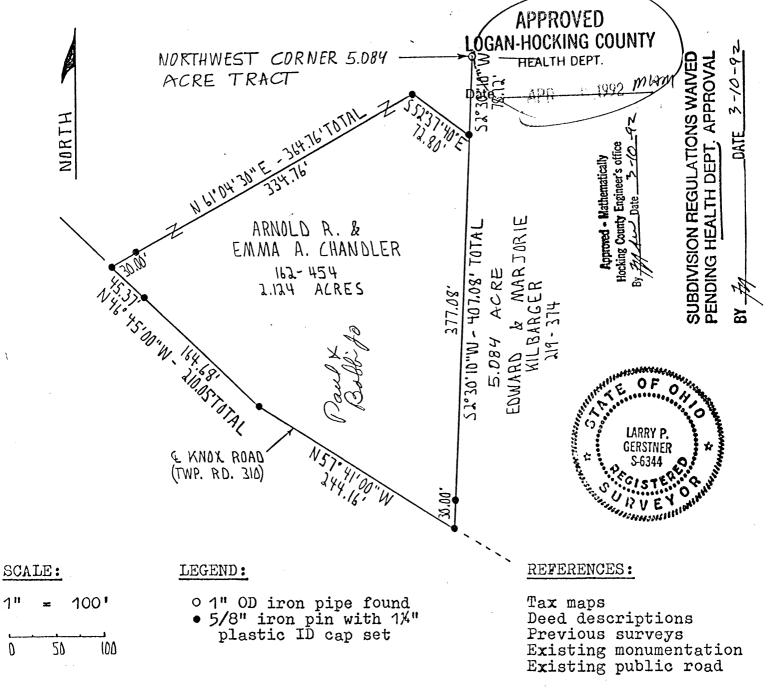
Approved - Mathematically Hocking County Engineer's office

By Mfw Date 3-6-93 Pending Health Patter PLAT Approval Survey by:

Larry P. Gerstner - Engineering and Surveying 119 West Main Street. Logan, Ohio 60138 -

PLAT OF 2.124 ACRE TRACT FOR ARNOLD AND EMMA CHANDLER

Situated in Washington Township, Hocking County, Ohio; being part of the East half of the Southwest quarter of Section 1, Township 13, Range 17.



REFERENCE BEARING:

A March 1977 59.817 acre survey by registered surveyor no. 6200.

I hereby certify that an actual survey was made under my supervision of the premises shown hereon on the 9th day of March, 1992 and that the plat is a correct representation of the premises as described by said survey,

> No. Registered Surveyor

Survey by:

Larry P. Gerstner - Engineering and Surveying 119 West Main St., Logan, Ohio 43138

Situated in Washington Township, Hocking County, Ohio; being part of the East half of the Southwest quarter of Section Township 13, Range 17; and being more particularly described

Commencing for reference at a 1" OD iron pipe found at Northwest corner of a 5.084 acre current deed reference Volume 219, Page 374, as surveyed in March 1977 by registered surveyor 6200;

thence South 2 degrees 30 minutes 10 seconds West a distance of 78.12 feet to a 5/8" iron pin set and being the point Beginning of the tract of land to be described;

thence continuing South 2 degrees 30 minutes 10 seconds West a distance of 407.08 feet to a 5/8" iron pin set in Township Road 310, Knox Road, and passing a 5/8" iron pin set at a distance 377.08 feet;

thence with said Township Road 310 the following two bearings and distances:

- 1) North 57 degrees 41 minutes 00 seconds West a distance οf 244.16 feet to a 5/8" iron pin set;
- 2) North 46 degrees 45 minutes 00 seconds West a distance 210.05 feet to a 5/8" iron pin set and passing a 5/8" iron pin set at a distance of 164.68 feet;

thence leaving said Township Road 310 North 61 degrees minutes 30 seconds East a distance of 364.76 feet to a 5/8" pin set and passing a 5/8" iron pin set at a distance of

thence South 52 degrees 37 minutes 40 seconds East a distance of 72.80 feet to the point of beginning containing 2.124 acres more or less, subject to the public easement of said Township Road 310 and any private easements of record.

The above 2.124 acre survey is intended to describe part of surveyed 59.817 acre tract as deeded to Arnold R. and Emma Chandler deed reference Volume 162, Page 454, Hocking County Recorder's Office. This survey was based upon information obtained from tax maps, deed descriptions, previous surveys, monumentation, and an existing public road. The reference bearing for this survey is a March 1977 59.817 acre survey by registered surveyor no. 6200. All iron pins set by this survey are capped by a 1-1/4" plastic identification cap. The above described property was surveyed by Larry P. Gerstner, Ohio Registered Surveyor No. LAPP" 6344, on March 9, 1992.

Survey by:

Larry P. Gerstner - Engineering and Surveying 119 West Main Street, Logan, Ohio 43138

Approved - Mathematically Hocking County Engineer's office By 31 442 Dale 3-10-92

The State of the S

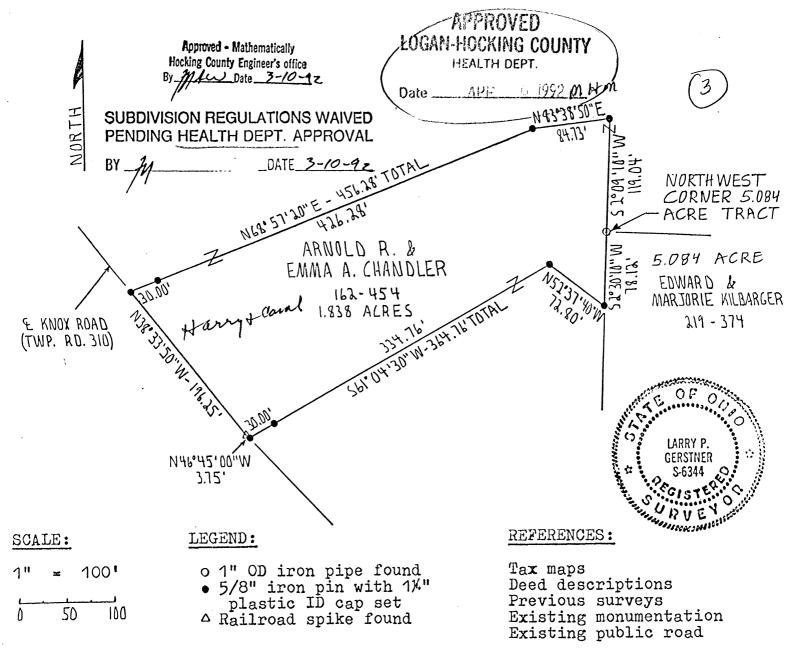
SUBDIVISION REGULATIONS WAIVED PENDING HEALTH DEPT. APPROVAL

Jany P. Venter

BY 11 SEE PLATE 3-10-92

PLAT OF 1.838 ACRE TRACT FOR ARNOLD AND EMMA CHANDLER 1.838 Ac.

Situated in Washington Township, Hocking County, Ohio; being part of the East half of the Southwest quarter of Section 1, Township 13, Range 17.



REFERENCE BEARING:

A March 1977 59.817 acre survey by registered surveyor No. 6200.

I hereby certify that an actual survey was made under my supervision of the premises shown hereon on the 9th day of March, 1992 and that the plat is a correct representation of the premises as described by said survey.

Registered Surveyor No. 6344

Survey by:

Larry P. Gerstner - Engineering and Surveying 119 West Main St., Logan, Ohio 43138 385-4260

Situated in Washington Township, Hocking County, Ohio; being part of the East half of the Southwest quarter of Section 1, Township 13, Range 17; and being more particularly described follows:

Beginning at a 1" OD iron pipe found at the Northwest corner of a 5.084 acre current deed reference Volume 219, Page 374. surveyed in March 1977 by registered surveyor no. 6200;

thence South 2 degrees 30 minutes 10 seconds West a distance of 78.12 feet to a 5/8" iron pin set;

thence North 52 degrees 37 minutes 40 seconds West a distance of 72.80 feet to a 5/8" iron pin set;

thence South 61 degrees 04 minutes 30 seconds West a distance of 364.76 feet to a 5/8" iron pin set in Township Road 310, Knox Road, and passing a 5/8" iron pin set at a distance of 334.76 feet;

thence with said Township Road 310 the following two bearings and distances:

- 1) North 46 degrees 45 minutes 00 seconds West a distance 3.75 feet to a railroad spike found;
- 2) North 38 degrees 33 minutes 50 seconds West distance 196.25 feet to a 5/8" iron pin set;

thence leaving said Township Road 310 North 68 degrees minutes 20 seconds East a distance of 456.28 feet to a 5/8" iron pin set and passing a 5/8" iron pin set at a distance of feet;

thence North 83 degrees 38 minutes 50 seconds East a of 84.73 feet to a 5/8" iron pin set;

thence South 2 degrees 09 minutes 10 seconds West a distance of 119.04 feet to a the point of beginning containing 1.838 acres more or less, subject to the public easement of said Township Road 310 and any private easements of record.

The above 1.838 acre survey is intended to describe part of a surveyed 59.817 acre tract as deeded to Arnold R. and Emma Chandler deed reference Volume 162, Page 454, Hocking Recorder's Office. This survey was based upon information obtained from tax maps, deed descriptions, previous surveys, monumentation, and an existing public road. The reference bearing for this survey is a March 1977 59.817 acre survey by registered surveyor no. 6200. All iron pins set by this survey are a 1-1/4" plastic identification cap. The above described property was surveyed by Larry P. Gerstner, Ohio Registered Surveyor No. 6344, on March 9, 1992. Constant of the Constant of th

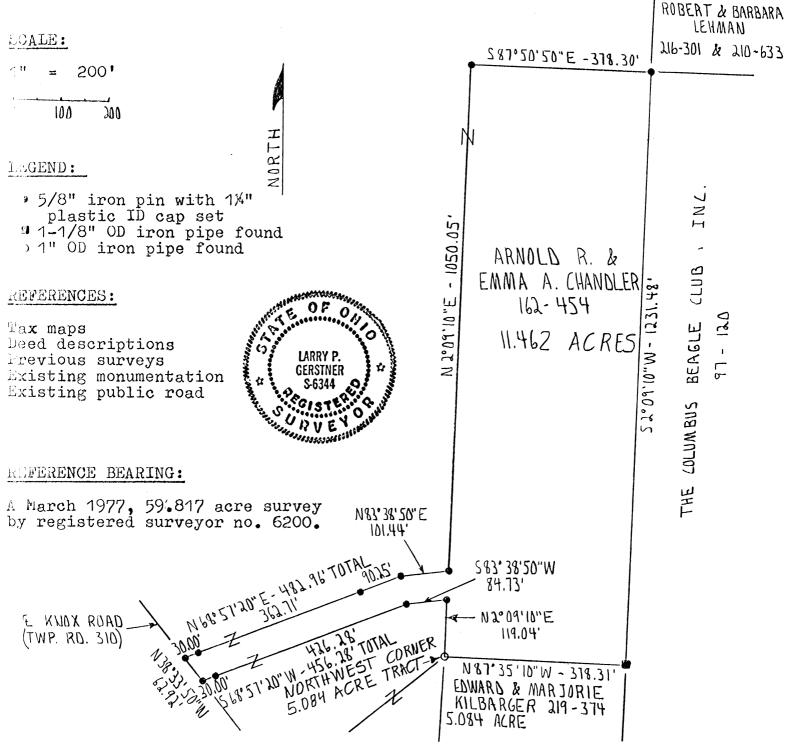
Survey by:

Larry P. Gerstner - Engineering and Surveying 119 West Main Street, Logan, Ohio 43138 385-4 385-4260

> -Approved - Mathematically Hocking County Engineer's office By 71/ fee Date 3-10-42

SUBDIVISION REGULATIONS WAIVED PENDING HEALTH DEPT. APPROVAL PLAT OF 11.462 ACRE TRACT FOR ARNOLD AND EMMA CHANDLER

Situated in Washington Township, Hocking County, Ohio; being part of the East half of the Southwest quarter of Section 1, Township 13, Range 17.



I hereby certify that an actual survey was made under my supervision of the premises shown hereon on the 4th day of March, 1992 and that the plat is a correct representation of the premises as described by said survey.

Approved - Mathematically
Hocking County Engineer's office
By Mac Date 3-6-97

Registered Surveyor No. 6344

Survey by:

Larry P. Gerstner - Engineering and Surveying 119 West Main St., Logan, Ohio 43138 385-4260

Situated in Washington Township, Hocking County, Ohio; being part of the East half of the Southwest quarter of Section Township 13, Range 17; and being more particularly described follows:

Beginning at a 1" OD iron pipe found at the Northwest corner of a 5.084 acre current deed reference Volume 219, Page 374, as surveyed in March 1977 by registered surveyor no. 6200;

thence North 2 degrees 09 minutes 10 seconds East a distance 119.04 feet to a 5/8" iron pin set;

thence South 83 degrees 38 minutes 50 seconds West a distance of 84.73 feet to a 5/8" iron pin set;

thence South 68 degrees 57 minutes 20 seconds West a distance of 456.28 feet to a 5/8" iron pin set in Township Road 310, Knox Road, and passing a 5/8" iron pin set at a distance of 426.28 feet;

thence with said Township Road 310 North 38 degrees 33 minutes 50 seconds West a distance of 62.92 feet to a 5/8" iron pin set;

thence leaving said Township Road 310 North 68 degrees minutes 20 seconds East a distance of 482.96 feet to a 5/8" iron set and passing 5/8" iron pins set at distances of \$30.00 feet 392.71 feet;

thence North 83 degrees 38 minutes 50 seconds East a distance of 101.44 feet to a 5/8" iron pin set;

thence North 2 degrees 09 minutes 10 seconds East a distance 1050.05 feet to a 5/8" iron pin set;

thence South 87 degrees 50 minutes 50 seconds East a distance of 378.30 feet to a 5/8" iron pin set;

thence South 2 degrees 09 minutes 10 seconds West a distance 1231.48 feet to a 1-1/8" OD iron pipe found;

thence North 87 degrees 35 minutes 10 seconds West a distance of 378.31 feet to the point of beginning containing 11.462 acres more or less, subject to the public easement of said Township Road 310 and any private easements of record.

The above 11.462 acre survey is intended to describe part of a surveyed 59.817 acre tract as deeded to Arnold R. and Emma A. Chandler deed reference Volume 162, Page 454, Hocking County Recorder's Office. This survey was based upon information obtained from tax maps, deed descriptions, previous surveys, monumentation, and an existing public road. The reference bearing for this survey is a March 1977 59.817 acre survey by registered surveyor no. 6200. All iron pins set by this survey are capped by 1-1/4" plastic identification cap. The above described property was surveyed by Larry P. Gerstner, Ohio Registered Surveyor No. 6344, LARPV March 4, 1992.

Approved - Mathematically Hocking County Engineer's office By MAW Date 3-6-92

TO VEY OF THE PROPERTY OF THE

Survey by:

Larry P. Gerstner - Engineering and Surveying 119 West Main Street, Logan, Ohio 43138

WASHINGTON (1)2,11 PLAT OF A 5.000 ACRE TRACT FOR JAMES AND CLARICE LEONARD TOT. 5.00 AC Situated in Washington Township, Hocking County, Ohio; being part of Lot 1 of Section 1, part of Lot 7 of Section 2, and part of Lot 1 of Section 11, all of Township 13, Range 17. STATE OF ON 03 LEGEND LARRY • Point GERSTNER 5/8"x 30" iron pin with 1-1/4" plastic ID cap stamped LPG-6344 α OTTO SOME SURIE 0 5/8" iron pin with aluminum cap found △ PK nail set 💢 14" diameter oak tree Approved - Mathematically Hocking County Engineer's office REFERENCES: M AW was 3-698 Tax maps Deed descriptions Previous surveys Existing monumentation 1284-817 Existing public road William E. and June Leonard 118-18 5.000 acres total 4.616 acres 100 1523.19.46. SCALE: = 100'SECTION 2 7 N81°49′43′′W- 283.23′ SECTION 11 Hanvey and Debra Miller acres -Southeast Corner of Section 2 Point of BEGINNING 214-00 Center of County Road 12 Goat Run - Honey Fork Road

REFERENCE BEARING: The South line of Section 2 as North 81 degrees 49 minutes 41 seconds West. Bearings are based upon an assumed meridian and are to denote angles only.

CERTIFICATION:

I hereby certify that an actual survey was made under my supervision of the premises shown hereon on the 4th day of March, 1998 and that the plat is a correct representation of the premises as described by said survey.

any Surveyor No. 6344 Registered

Survey by:

Larry P. Gerstner - Engineering and Surveying 9 East Second Street, Suite A, Logan, Ohio 43138 (740) 385-4260

SURVEY DESCRIPTION OF A 5.000 ACRE TRACT FOR JAMES AND CLARICE LEONARD

Situated in Washington Township, Hocking County, Ohio; being part of Lot 1 of Section 1, part of Lot 7 of Section 2, and part of Lot 1 of Section 11, all of Township 13, Range 17; and being more particularly described as follows:

Commencing for reference at a point at the Southeast corner of Section 2; thence with the South line of Section 2 North 81 degrees 49 minutes 41 seconds West a distance of 283.23 feet to a point and being the point of **Beginning** of the tract of land to be described;

thence leaving the South line of Section 2 and going into Section 11 South 27 degrees 19 minutes 46 seconds West a distance of 105.73 feet to a PK nail set in the center of County Road 12, Goat Run - Honey Fork Road, and passing a 5/8" iron pin set at a distance of 86.71 feet;

thence with the center of said County Road 12 North 56 degrees 26 minutes 00 seconds West a distance of 283.74 feet to a PK nail set and passing back into Section 2 at a distance of 232.89 feet;

thence leaving the center of said County Road 12 North 23 degrees 54 minutes 00 seconds East a distance of 113.60 feet to a 5/8" iron pin set and passing a 5/8" iron pin set at a distance of 30.00 feet;

thence North 17 degrees 52 minutes 30 seconds East a distance of 124.55 feet to a 5/8" iron pin set; thence North 42 degrees 13 minutes 36 seconds East a distance of 280.87 feet to a 5/8" iron pin set; thence North 56 degrees 56 minutes 00 seconds East a distance of 185.99 feet to a 5/8" iron pin set; thence North 35 degrees 36 minutes 15 seconds East a distance of 124.33 feet to a 14" diameter

thence North 29 degrees 08 minutes 47 seconds East a distance of 101.57 feet to a 5/8" iron pin set; thence North 39 degrees 25 minutes 32 seconds East a distance of 115.92 feet to a 5/8" iron pin set; thence North 53 degrees 21 minutes 30 seconds East a distance of 51.91 feet to a 5/8" iron pin set, passing into Section 1 at a distance of 50.51 feet, and from which a 5/8" iron pin with aluminum cap found bears North 34 degrees 47 minutes 32 seconds West at a distance of 2.80 feet;

thence South 34 degrees 47 minutes 32 seconds East a distance of 72.29 feet to a 5/8" iron pin set; thence South 26 degrees 26 minutes 21 seconds West a distance of 845.92 feet to a 5/8" iron pin set and passing back into Section 2 at a distance of 138.51 feet;

thence South 27 degrees 19 minutes 46 seconds West a distance of 99.41 feet to the point of beginning, containing 5.000 acres more or less with .103 acres more or less being in Section 1, 4.616 acres more or less being in Section 2, and .281 acres more or less being in Section 11, and subject to the public easement of said County Road 12 and any other public or private easements of record.

The above 5.000 acre survey is intended to describe part of the 15.8543 acre surveyed tract as deeded to William E. And June Leonard, deed reference Volume 118, Page 18, Hocking County Recorder's Office. This survey was based upon information obtained from tax maps, deed descriptions, previous surveys, existing monumentation, and an existing public road. The reference bearing for this survey is the South line of Section 2 as North 81 degrees 49 minutes 41 seconds West. Bearings are based upon an assumed meridian and are to denote angles only. All iron pins set by this survey are 5/8" by 30" and are capped by a 1-1/4" plastic identification cap stamped LPG-6344. The above described property was surveyed by Larry P. Gerstner, Ohio Registered Surveyor No. 6344, on March 4, 1998.

Approved - Mathematically Hocking County Engineer's office 44% Data 3-6-98

Survey by:

Larry P. Gerstner - Engineering and Surveying 9 East Second Street, Suite A, Logan, Ohio 43138 3

7119 % 20

0410

NECor North Jee Zins WENW4 5.50/ 5001 Washingonhy Howard Miller 501100+ 12" Hickory N698 11 d N760.50'-01E 512.12 14" mickey 511:30 W 3516 Residue Parcal P+ WI HN1/4 Sec 1 Washinger Twp Retained by MosteRy Scribner 11 12-40-20W 414.13 8,2962 ac ± N 36°-25-35"W 246.45 6 Blazed 12" Water Buch Cor NITO CHARLES TEO'S Witness to IPS 14" Hickory 581° 50'W 10.85" Residue Parcel Retained by Mis Lowy Scribnin P+W=NW4 Sec1, 7/3/ 18/7W Washington Ing Hocking Co Ohi Surgey DW Seabright Lugan bhio Dur 6-12 1970 Skatch Not to Scale

Washington

Residue Parcel
Retained by Mrs. Scribner
Pt. W2NW4, Sec. 1, T13N, R17W
Washington Twp., Hocking County, Ohio

Being a part of the tract of land recorded in Volume 113, Page 135, Hocking County Deed Record, and situate in West half Northwest quarter, Section 1, Tl3N, R17W, Washington Township, Hocking County, and State of Ohio, and further described as: Commencing at the iron pin set on the East line of said West half Northwest quarter, from which a 12-inch Hickory bears North 69 degrees East 11.4 feet and a 14-inch Hickory bears South 11 degrees -30 minutes West 36.8 feet; South 6 degrees - 22 minutes - 06 seconds West 1380.74 feet from the northeast corner of said West half of the Northwest quarter; thence from said iron pin commencing point and on the said east line of said West half of the Northwest quarter, South 7 degrees - 11 minutes -08 seconds West 665.50 feet to a 12-inch Water Birch tree, growing at the Southwest corner of the North half of the Southeast Quarter of the Northwest Quarter of said Section 1 (as fenced 1970) and from which tree an iron pin witness bears South 6 degrees - 16 minutes West 4.12 feet, which pin in turn is witnessed by an 8-inch Sassafras bearing South 30 degrees East 7 feet; thence leaving said East line, South 73 degrees - 12 minutes - 51 seconds West 376.94 feet to the center line of Calico Ridge Road, and passing an iron pin at 350.42 feet, which pin is witnessed by a 14-inch Hickory South 81 degrees - 50 minutes West 10.85 feet and a 16-inch Hickory South 58 degrees - 50 minutes West 7.52 feet; thence on the said center line of

Calico Ridge Road three courses - North 6 degrees - 16 minutes - 04 seconds
West 7.23 feet; North 36 degrees - 25 minutes - 35 seconds West 246.45 feet;
and North 12 degrees - 40 minutes - 20 seconds West 414.13 feet; thence
leaving said center line, North 76 degrees - 49 minutes - 07 seconds East
188.37 feet to an iron pin and passing an iron pin at 28.37 feet; thence
North 76 degrees - 50 minutes - 01 seconds East 512.12 feet to the place
of beginning, containing 8.2962 acres, more or less, but subject to the rights
of said Calico Ridge Road.

This description has been prepared by Albert Seabright from survey made August 6-12, 1970.

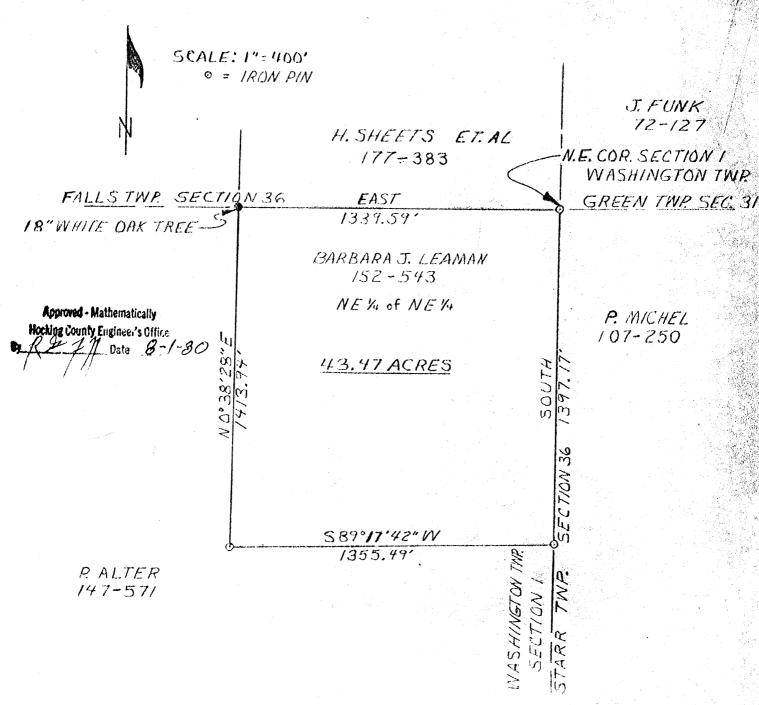
Approved - Mathematically
Hocking County Engineer's Office

By R.C. Date H-10-79

SURVEY FOR BARBARA LEAMAN

Wash. Sec.

BEING THE NORTHEAST QUARTER OF THE NORTHEAST QUARTER OF SECTION I, TOWNSHIP IS, RANGE IT; TOWNSHIP OF WASHINGTON, COUNTY OF HOCKING, STATE OF OHIO.



I HEREBY CERTIFY THAT AN ACTUAL SURVEY WAS MADE UNDER MY SURERVISION OF THE PREMISES SHOWN HEREON ON THE 30 th DAY OF JULY 1980 AND THAT THE PLAT IS A CORRECT REPRESENTATION OF THE PREMISES AS DESCRIBED BY SAID SURVEY.

REGISTARED SURVEYOR NO 6349

EAR'THWORKS

119 W. Main St. Logan, Ohio 385-4260

DESCRIPTION OF 43.47 ACFE SURVEY FOR BARBAPA LEAMAN

Situated in the Township of Washington, County of Hocking, and State of Ohio; being the Northeast Quarter of the Northeast Quarter of Section 1, Township 13, Range 17; and being more particularly described as follows:

Beginning at an iron pin at the Northeast corner of Section 1 of Washington Township; thence South 1397.17 feet to an iron pin: thence South 89°17'42" West 1355.49 feet to an iron pin: thence North 0°38'28" East 1413.94 feet to an 18" white oak tree: thence East 1339.59 feet to the point of beginning, containing 43.47 acres more or less.

The above described property was surveyed by Larry P. Gerstner, Ohio Registered Surveyor No. 6344 on July 30, 1980.

Approved - Mathematically

Hocking County Engineer's Office

Date 9-1-80

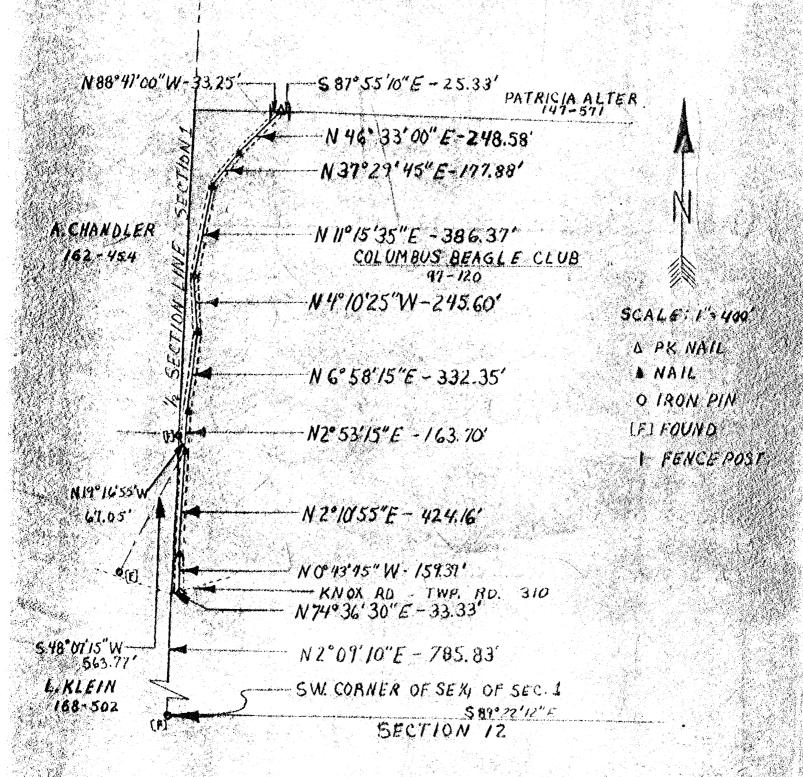
Registered Surveyor No. 6344

19 W MAIN ST. EARTHWORKS

WASH I LOGAN, OHIO 385 1260

SURVEY OF EASEMENT FOR GALL LARKIN AND BARBARA LEADAN

BEING A PART OF THE SOUTHEAST IN OF SECTION 1. TOWNSHIP 13, RANGE 17, WASHINGTON TWP, HOCKING CO, OHIO.



THEREBY CERTIFY THAT AN ACTUAL SURVEY WAS MADE THISER MY SUPERVISION OF THE PREMISES SHOWN HEREON ON THE 25" DAY OF TUNE. 1980, AND THAT THE PLAT IS A CORRECT REPRESENTATION OF THE PREMISES AS DESCRIBED BY SAID SURVEY.

119 W. Main St. Logan, Ohio 385-4260

DESCRIPTION OF EASEMENT FOR GAIL LARKIN AND BARBARA LEAMAN

Situated in the Township of Washington, County of Hocking, and State of Ohio; being Ideated in the southeast Quarter of Section 1, Township 13, Range 17: and being a 30 foot wide easement for ingress and egress lying 15 foot on either aide of the following centerline description.

Commending for reference at an iron pin at the Southwest Corner of the Southeast Quarter of Section 1: thence North 2009'10" East 785.83 ft. along the north-south & section line of Section 1 to its intersection with the centerline of Township Rd. 310, Knox Rd.; thence along the centerline of Knox Rd. North 74036:30 East 33.33 ft. to a PK nail at the intersection of an existing private road running northerly and being the Point of Beginning for the following 30 foot wide centerline easement description; thence North 0043'45" West 159.39 ft. to a hail; thence North 2010'55" East 424.16 ft. to a nail from which iron pins bear South 48°07'15" West 563.77 ft. and North 19°16'55" West 67.05 ft.; thence North 2953 15" East 163.70 ft. to a nail; thence North 6058'15" East 332.35 ft. to a nail; thence North 4010'25" West 245.60 ft. to a nail; thence North 11015'35" East 386.37 ft. to a nail; thence North 37°29'45" East 177.88 ft. to a nail; thence North 46933'00" East 248,58 ft. to a PK nail and the northern boundary line of the Southeast Quarter of Section 1 and the end of the proposed 30 foot wide easement from which fenceposts bear South 87055'10" East 25.33 ft. and North 88041'00" West 33.25 ft.

The above described easement was surveyed by Larry P. Gerstner, Ohio Registered Surveyor No. 6344, on June 26, 1980.

Jarry P. Sterrtier



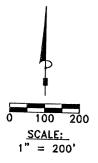
PLAT OF SURVEY

Being A Part Of The West Half Of Section 1, Township 13, North: Range 17, West Of The Congress Lands East Of The Scioto River, Washington Township, Hocking County, State Of Ohio



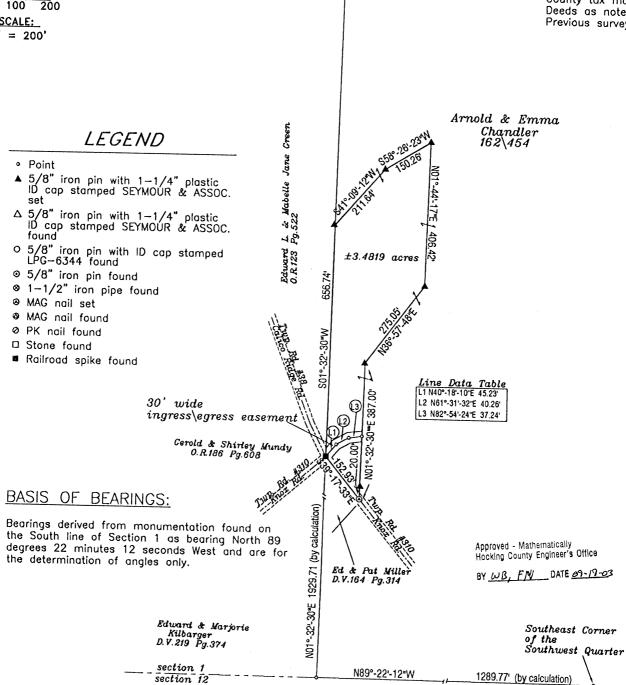
DATE 8/19/03 DRAWN BY: 108 E 101031

FOR: Joe Chandler



REFERENCES:

County tax maps Deeds as noted Previous surveys



I HEREBY CERTIFY THAT THIS PLAT WAS PREPARED FROM AN ACTUAL FIELD SURVEY OF THE PREMISES IN AND FROM EXISTING PUBLIC RECORDS AND THAT SAID PLAT CORRECTLY SHOWS THE LIMITS OF THE PARCEL TO BE CONVEYED.

THIS CERTIFICATION WAS MADE BY ME ON THIS ______ DAY OF SEPTEMBER______, 2003.

7 GEORGE F. SEYMOUR OHIO PROFESSIONAL SURVEYOR NO. 6044 \$2003 SEYMOUR & ASSOCIATES

men

EXHIBIT "A" 3.4819 ACRE TRACT

Being a part of the tract of land that is now or formerly in the name of Arnold and Emma Chandler, as recorded in Deed Book 162 at page 454, Hocking County Recorder's Office, said tract being part of the West half of Section 1, T13N, R17W, Washington Township, Hocking County, State of Ohio, and being more particularly described as follows:

Beginning for reference at the Southeast corner of the Southwest quarter of Section 1, T13N, R17W;

Thence along the South line of Section 1 (calculated by a survey performed by John Ahlers in 1977), North 89 degrees 22 minutes 12 seconds West a distance of 1,289.77 feet to a point;

Thence leaving the South line of Section 1, and (by calculations from said survey), North 01 degree 32 minutes 30 seconds East a distance of 1,929.71 feet to a Railroad Spike found in the intersection of Knox Road (Township Road 310) and Calico Ridge Road (Township Road 38), said Railroad Spike being the principle place of beginning of the tract herein described;

Thence along the centerline of Knox Road (Township Road 310), South 39 degrees 17 minutes 33 seconds East a distance of 152.93 feet to a Mag nail set;

Thence leaving the center of said road, North 01 degree 32 minutes 30 seconds East, passing through a 5/8" X 30" iron pin with a plastic identification cap set at 20.00 feet, going a total distance of 387.00 feet to a 5/8" X 30" iron pin with a plastic identification cap set;

Thence North 36 degrees 57 minutes 48 seconds East a distance of 275.05 feet to a 5/8" X 30" iron pin with a plastic identification cap set;

Thence North 01 degree 44 minutes 17 seconds East a distance of 406.42 feet to a 5/8" X 30" iron pin with a plastic identification cap set;

Thence South 58 degrees 26 minutes 23 seconds West a distance of 150.26 feet to a 5/8" X 30" iron pin with a plastic identification cap set;

Thence South 41 degrees 09 minutes 12 seconds West a distance of 211.64 feet to a 5/8" X 30" iron pin with a plastic identification cap set on the Grantor's West line and the West line of the East half of the Southwest quarter of Section 1;

Thence along the West line of the East half, South 01 degree 32 minutes 30 seconds West a distance of 656.74 feet to the principle place of beginning containing 3.4819 acres, more or less, and subject to the right-of-ways of Knox Road (Township Road 310), Calico Ridge Road (Township Road 38) and all easements of record.

The above described tract is subject to a 30.00 foot wide, ingress-egress easement being retained by the Grantór herein, his heirs and assigns, the centerline being more particularly described as follows:

Beginning at a Railroad Spike found in the centerline of Calico Ridge Road (Township Road 38) and Knox Road (Township Road 310) and the Southwest corner of the above described 3.4819 acre tract;

EXHIBIT "A" 3.4819 ACRE TRACT (Con't)

Thence along the centerline of the 30.00 foot wide, ingress-egress easement, the following three courses:

- 1. North 40 degrees 18 minutes 10 seconds East a distance of 45.23 feet to a point;
- 2. North 61 degrees 31 minutes 32 seconds East a distance of 40.26 feet to a point, and;
- 3. North 82 degrees 54 minutes 24 seconds East a distance of 37.24 feet to a point on the East line of the above described 3.4819 acre tract and the termination of said easement.

All 5/8" X 30" iron pins with plastic identification caps set are stamped "Seymour & Associates".

The bearings used in the above described tract were based on monumentation found on the South line of Section 1 as bearing, North 89 degrees 22 minutes 12 seconds West and are for the determination of angles only.

The above described tract was surveyed by George F. Seymour, Ohio Professional Surveyor No. 6044, in August of 2003.

George F. Seymour, P.S. 6044

Sep. + 18 03
Date

Approved - Mathematically Hocking County Engineer's Office

BY 21 18. DATE 9-19-03



WA to I.P 10" Maple N 50° E 8.2' Post 10'WO. 557-10W 32' North Line Lot 2 8" Anock 5625828' 5-36-54 500.57 16 Pest 1342.59 Distance botween Post & I.P. Enlarge I Ser Convenience NECor 1.01-2 12 Seel. Washing ton Tup. Hecking County Ohio Part Lot 2 40.1893act Donated, June 1982, by TW SEABRIGHT, P.E. NTY ENGINEER 1949 - 100 N 33°. 23. 45"W 131.70' N63°. 26'-30"W 20132' N51°.16'-30"W 251.11 SUNGJEd by M.W. Saabrisht N13°. 48-45'W A66.07' Losan Ohio Oct 28-Nov 26 1969 576° 49'W 188.37 105/160 12"Hickory N69°E 11,4' 14"Hickory 5110.30"W 36.8" spiles 28,37 - E. Calico Ridge Read

HOWARD MILLER Part of Loc 2, Section 1, Washington Township East of Calico Ridge Road (A part of the West & NW4, Sec. 1)

Being a part of Lot 2, Section 1, Washington Township, T12N, R17W, Hocking County and State of Ohio, and further described as beginning at the iron pin set at the northeast corner of said Lot 2, a 10-inch White Oak bears South 57 degrees - 10 minutes West 22 feet and an 8-inch Pin Oak bears South 6 degrees - 25 minutes East 28 feet; thence on the east line of said Lot 2, South 6 degrees -22 minutes - 06 seconds West 1380,74 feet to an iron pin, a 12-inch Hickory bears North 69 degrees East 11.4 feet and a 14-inch Hickory bears South 11 degrees - 30 minutes West 36.8 feet; thence leaving said east line of Lot 2, South 76 degrees - 50 minutes - 01 seconds West 512.12 feet to an iron pin; thence South 76 degrees - 49 minutes West 188.37 feet to a spike driven in the center line of Calico Ridge Road and passing an iron pin at 160.00 feet; thence on the said center line of Calico Ridge Road five courses: North 13 degrees - 48 minutes -45 seconds West 466.07 feet to a point; thence North 51 degrees - 16 minuces - 30 seconds West 251.11 feet to a point; North 63 degrees -26 minutes - 30 seconds West 201.32 feet; North 33 degrees - 23 minutes - 45 seconds West 131.70 feet; and North 2 degrees - 00 minutes East 390.7% feet to a second spike driven in said center line; thence

2 - Howard Miller

leaving said Calico Ridge Road North 5 degrees - 38 minutes - 54 seconds East 498.77 feet to an iron pin, a 10-inch Maple bears

North 50 degrees East 8.2 feet; thence continuing with said bearing

North 5 degrees - 38 minutes - 54 seconds East 1.80 feet to a post

set on the north line of said Lot 2; thence on the said north line

of Lot 2, South 82 degrees - 52 minutes - 45 seconds East 1342.59

feet to the place of beginning, containing 40.1893 acres, more or


less, but subject to the right of said Calico Ridge Road.

The description for the tract of land herein conveyed was prepared by Albert Seabright from survey made October 28-November 26, 1969.

NE Cor WENWY Seci SWCOPNESE'LANWIL Blazed Birch Tree 8" Sassafras 530'E" 26,52 56º16-01'E 142.46 31945 50'E 319.08 W/1/ NN/4 Donated, June 1982, by ALBERT W. SEABRIGHT, P.B. COUNTY ENGINEER 1949 - . ERW'IA JECLING 2,20act Jellout Mrs LeRoy Serbner Lot 2 Pt WENN' & BPLOTE JECK 515.01E Washing ton Try TIBN RITW 426.67 Hocking County b, AN Seabaght Aug 6-12 1900 skotch - Notto scale 5140162 172.68' 5120-24 E 6.35 Interscetion & Calico Ridge Road and East Line Lot 2 64.85

Blazed Buch Tree Cor The swoor Ni Eth NW 4 with ir. E'sassafras 53006 11 56º16'01E 102.46 Part Lot 2 5001 Washington Tw Sollout 6.6540 Act 51045 50 E Mrs LoRey Scribner 317.081 Pt Lot 2 See 1 - TI3HRINN Washington Trup theking County O. V 3.7573709 6-12/970 59959'-34"E skokh noth seals. 196.131 Donated, June 1982, by ALBERT W. SEABRIGHT, P.E., P.C. COUNTY ENGINEER 51501E 426.67 3 14º 16'E 172.60 63.36 512° 24 € 64.85 > V

NEGU IP 56:22:06W A BERT W. SEABRIGHT, P.E. 1380.74 LOGAN, OHIO 43138 W= NW 4 105.50 513°12'.51"W 276.94 Blazed Birch Trec Cor The swcor N'25E'h NW'4 350.42 .26.52 East RWast Quarter Sec Line 1221 North of South 56216 with 11. 8"Sassafras 5300 91 560/610/8 Point of Parcel Described Sollout 51º 45-50"E Mrs LoRoy Scribner 319.081 Pt Lot 2 Sool - TI3HRINN Washington Two Hockens Coonly O. by AW Scabinsht 60-15-46"5 0) Dug 6-12 1970 59º57'-34"E skatch not to sealo. 196.131 Donated, June 1982, by ALBERT W. SEABRIGHT, P.E., P. COUNTY ENGINEER 1949 - 100 515-01E426.67 5 12-16'E 172,68 3.35 5/2°-24'E' 64.85



Revised

Mrs. LeRoy Scribner GOUNTY I

Donated, June 1982, by ALBERT W. SEABRIGHT, P.E. D COUNTY ENGINEER 1949

Pt. W's NW's and Pt. Lot 2, Sec. 1, Tl3N, R17W, Washington Twp. Hocking County, Ohio

Being the south end of the tract of land recorded in Volume 113, Page 135, Hocking County Deed Record, and situate in West half of Northwest Quarter and in Lot 2, Section 1, T13N, R17W, Washington Township, Hocking County and State of Ohio, and further described as: Commencing at the blazed Water Birth Tree growing on the East line of said West half of the Northwest Quarter and at the southwest corner of the North half of the Southeast Quarter of the Northwest Quarter of said Section 1 (as fenced 1970); thence South 73 degrees - 12 minutes - 51 seconds West 376.94 feet to a point in the center line of Calico Ridge Road and passing an iron pin at 350.42 feet, a 14-inch Hickory bears South 81 degrees - 50 minutes West 10.85 feet and a 16-inch Hickory bears South 58 degrees - 50 minutes West 7.52 feet; thence following on the said center line of Calico Ridge Road, South 6 degrees -16 minutes - 04 seconds East 142.46 feet; thence South 1 degree - 45 minutes -50 seconds East 319.08 feet; thence South 9 degrees - 57 minutes - 34 seconds East 196.13 feet; thence South 15 degrees - 01 minutes East 426.67 feet; thence South 14 degrees - 16 minutes East 172.68 feet; thence South 12 degrees - 24 minutes East 64.85 feet to the point of intersection with said East line of Lot 2; thence on said East line of Lot 2 North 6 degrees - 15 minutes - 46 seconds East 724.14 feet to the Northeast corner of said Lot 2; thence continuing on the East line of said West half of the Northwest Ouarter.

North 6 degrees - 15 minutes - 46 seconds East 689.70 feet to the place of beginning, (in all North 6 degrees - 15 minutes - 46 seconds East 1413.84 feet), and passing an iron pin at 63.35 feet and a second iron pin at 1409.72 feet from which second iron pin an 8-inch Sassafras tree bears South 30 degrees East 7 feet, containing 6.6540 acres, more or less, there being 4.454 acres, more or less, in said West half of the Northwest Quarter, and 2.20 acres, more or less, in said Lot 2, but subject to the rights of said Calico Ridge Road.

This description has been prepared by Albert Seabright from survey made August 6-12, 1970.

Revised

Mrs. LeRoy Scribner
South End of Tract

Donated, June 1982, by
ALEERT W. SEABRIGHT, P.E., D.
CCUNTY ENGINEER 1949 - 102

Pt. Wi NWi and Pt. Lot 2, Sec. 1, T13N, R17W, Washington Twp. Hocking County, Ohio

Being the south end of the tract of land recorded in Volume 113, Page 135, Hocking County Deed Record, and situate in West half of Northwest Quarter and in Lot 2, Section 1, T13N, R17W, Washington Township, Hocking County and State of Ohio, and further described as: Commencing at the blazed Water Birth Tree growing on the East line of said West half of the Northwest Quarter and at the southwest corner of the North half of the Southeast Quarter of the Northwest Quarter of said Section 1 (as fenced 1970); thence South 73 degrees - 12 minutes - 51 seconds West 376.94 feet to a point in the center line of Calico Ridge Road and passing an iron pin at 350.42 feet, a 14-inch Hickory bears South 81 degrees - 50 minutes West 10.85 feet and a 16-inch Hickory bears South 58 degrees - 50 minutes West 7.52 feet; thence following on the said center line of Calico Ridge Road, South 6 degrees -16 minutes - 04 seconds East 142.46 feet; thence South 1 degree - 45 minutes -50 seconds East 319.08 feet; thence South 9 degrees - 57 minutes - 34 seconds East 196.13 feet; thence South 15 degrees - 01 minutes East 426.67 feet; thence South 14 degrees - 16 minutes East 172.68 feet; thence South 12 degrees - 24 minutes East 64.85 feet to the point of intersection with said East line of Lot 2; thence on said East line of Lot 2 North 6 degrees - 15 minutes - 46 seconds East 724.14 feet to the Northeast corner of said Lot 2; thence continuing on the East line of said West half of the Northwest Ouarter.

Mrs. LeRoy Scribner
South End of Tract
Pt. Lot 2, Sec. 1, T13N, R17W, Washington Twp.
Hocking County, Ohio

Being the south end of the tract of land recorded in Volume 113, Page 135, Hocking County Deed Record, and situate in Lot 2, Section 1, T13N, R17W, Washington Township, Hocking County and State of Ohio, and further described as: Commencing at the blazed Water Birch Tree growing on the East line of said bot 2 and at the southwest corner of the North half of the Southeast Quarter of the Northwest Quarter of said Section 1 (as fenced 1970); thence South 73 degrees - 12 minutes - 51 seconds West 376.94 feet to a point in the center line of Calico Ridge Road and passing an iron pin at 350.42 feet; a 14-inch Hickory bears South 81 degrees - 50 minutes West 10.85 feet and a 16-inch Hickory bears South 58 degrees - 50 minutes West 7.52 feet; thence following on the said center line of Calico Ridge Road, South 6 degrees - 16 minutes - 04 seconds East 142.46 feet; thence South 1 degree - 45 minutes - 50 seconds East 319.08 feet; thence South 9 degrees - 57 minutes - 34 seconds East 196.13 feet; thence South 15 degrees - 01 minutes East 426.67 feet; thence South 14 degrees - 16 minutes East 172.68 feet; thence South 12 degrees - 24 minutes East 64.85 feet to the point of intersection with said East line of Lot 2; thence on said East line North 6 degrees - 15 minutes - 46 seconds East 124.14 It to the North East Corner of said Lot 2; Thence centerius on the East line of second West half of the north West Quarters North 6 degrees 4.5 minute.

West half of the north West Quarters North 6 degrees 4.5 minute.

South 1 degree - 45 minutes - 50 seconds East 319.08 feet; thence South 9 degrees - 57 minutes - 34 seconds East 196.13 feet; thence South 15 degrees - 01 minutes East 426.67 feet; thence South 14 degrees - 16 minutes East 172.68 feet; thence South 12 degrees - 24 minutes East 64.85 feet to the point of intersection with said East line of Lot 2; thence on said East line of let?

North 6 degrees - 15 minutes - 46 seconds East 124.14 It to the North East Corner of said Lot 2; there continuing on the East line of said.

West half of the Anth West Quarter & North 6 degrees Insminite.

46 secredo East 689. 70 ft to the place of beginning.

Cin all North Gelegrees- 15 minute- 46 seconds East 1413.84 and passing an iron pin at 63.35 feet and a second iron pin at

1409.72 feet from which second iron pin an 8-inch Sassafras tree bears South

30 degrees East 7 feet, containing 6.6540 acres, more or less, New being 4.454 aus mount les in said What half of the nuth West Quarter, and 2.20 aus more or less in said Lot 2, but

July to the rights of said Calico Ridge Road.

This description has been prepared by Albert Seabright from survey made August 6, 1970.

Mrs. LeRoy Scribner
South End of Tract
Pt. Lot 2, Sec. 1, T13N, R17W, Washington Twp.
Hocking County, Ohio

Being the south end of the tract of land recorded in Volume 113, Page 135, Hocking County Deed Record, and situate in Lot 2, Section 1, Tl3N, R17W, Washington Township, Hocking County and State of Ohio, and further described as: Commencing at the blazed Water Birch Tree growing on the East line of said Lot 2 and at the southwest corner of the North half of the Southeast Quarter of the Northwest Quarter of said Section 1 (as fenced 1970); thence South 73 degrees - 12 minutes - 51 seconds West 376.94 feet to a point in the center line of Calico Ridge Road and passing an iron pin at 350.42 feet; all deduch Hickory bears South 81 degrees - 50 minutes West 10.85 feet and a 16-inch Hickory bears South 58 degrees - 50 minutes West 7.52 feet; thence following on the said center line of Calico Ridge Road, South 6 degrees - 16 minutes - 04 seconds East 142.46 feet; thence South 1 degree - 45 minutes - 50 seconds East 319.08 feet; thence South 9 degrees - 57 minutes - 34 seconds East 196.13 feet; thence South 15 degrees - 01 minutes East 426.67 feet; thence South 14 degrees - 16 minutes East 172.68 feet; thence South 12 degrees - 24 minutes East 64.85 feet to the point of intersection with said East line of Lot 2; thence on said East line North 6 degrees - 15 minutes - 46 seconds East 1413.84 feet to the place of beginning and passing an iron pin at 63.35 feet and a second iron pin at 1409.72 feet from which second iron pin an 8-inch Sassafras tree bears South

Donated, June 1982, by ALBERT W. SEABRIGHT, P.E., P COLUMN ENGINEER 1949 - 18. 30 degrees East 7 feet, containing 6.6540 acres, more or less, but subject to the rights of said Calico Ridge Road.

This description has been prepared by Albert Seabright from survey made August 6, 1970.

Mrs. Le Roy Serelner South End of Tract. Pt Lot 2 See1 T13-RITW Washington Top. Horly Cent Being the south end of the track of land sended in Val 1/3 pg 135 Hoffing Centy Deed Read ad setucte in Lat 2 Section 1, tup 13 N Raye 17W Washington Turphy and Hocking County and State of Olive and Juste described as! Commencing of the blazed Berch Tree growing on the East lie of said Lat 2 and at the Conthwest corner of the North half of the South East Quarter of the North West Quater of said Statem 1 (as fenced 1970) there Senth 930- 12'-51" West 376-94 to a point in the center line of Calcaro Calcaro Redge Roal and passing and rin pin at 350.42 ft there Jolling on the Said center line of Calies Ridge Road, 5 6°-16'-04 E 142, 46 At the South 1º 45-50 Eat 319.08 pt cline South 90-57'- 34" Fast 196,13 ft; There Suth 15-01 Bart 426.67 ft The 514-16 Eat 172.68 It there Such 12°- 24' Bart 64.85 11 5 1000 to the point of intersection with said East live of + 2; There on kaid Earthie North 6-15-46 1413.84 pt to place of beging and passing an rin pin at 63.35 Had a Vseed Kingin lot 1409.72. It for which seemed impin an 8 mil sassasfus tue bear 5308 If culaing 6.6540 aus more a les but oubjet to the rights of said Calus Rege Road. This descrition has been proposed by aller feat for sury made Civert 6 1970

ALBERT W. SEABRIGHT, P.E.

104 NORTH STREET

LOGAN, OHIO 43138

Residue Parcel

Retained by Mrs. Scribner

PtoLot , Sec. 1, T13N, R17W

Washington Twp., Hocking County, Ohio

Being a part of the tract of land recorded in Volume 113, Page 135, Hocking County Deed Record, and situate in Lot 2, Section 1, T13N, R17W, Washington Township, Hocking County, and State of Ohio, and further described Westhalf North West Rule Commencing at the iron pin set on the East line of said Lot 2, from which a 12-inch Hickory bears North 69 degrees East 11.4 feet and a 14-inch Hickory bears South 11 degrees - 30 minutes West 36.8 feet; South 6 degrees - 22 minutes - 06 seconds West 1380.74 feet from the northeast corner of said Weithalf of the North War Quarter Lot 25 thence from said iron pin commencing point and on the said east line with all the With With Cust.
of said bot 2, VSouth 7 degrees - 11 minutes - 08 seconds West 665.50 feet to a 12-inch Water Birch tree, growing at the Southwest corner of the North half of the Southeast Quarter of the Northwest Quarter of said Section 1 (as fenced 1970) and from which tree an iron pin witness bears South 6 degrees -16 minutes West 4.12 feet, which pin in turn is witnessed by an 8-inch Sassafras bearing South 30 degrees East 7 feet; thence leaving said East line, South 73 degrees - 12 minutes - 51 seconds West 376.94 feet to the center line of Calico Ridge Road, and passing an iron pin at 350.42 feet, which pin is witnessed by a 14-inch Hickory South 81 degrees - 50 minutes West 10.85 feet and a 16-inch Hickory South 58 degrees - 50 minutes West 7.52 feet; thence on the said center line of Calico Ridge Road three courses -- North 6 degrees -

16 minutes - 04 seconds West 7.23 feet; North 36 degrees - 25 minutes - 35 seconds West 246.45 feet; and North 12 degrees - 40 minutes - 20 seconds West 414.13 feet; thence leaving said center line, North 76 degrees - 49 minutes - 07 seconds East 188.37 feet to an iron pin and passing an iron pin at 28.37 feet; thence North 76 degrees - 50 minutes - 01 seconds East 512.12 feet to the place of beginning, containing 8.2962 acres, more or less, but subject to the rights of said Calico Ridge Road.

This description has been prepared by Albert Seabright from survey made August 6--12, 1970.

Revised

Residue Parcel Retained by Mrs. Scribner Pt. W2NW4, Sec. 1, T13N, R17W Washington Twp., Hocking County, Ohio

Being a part of the tract of land recorded in Volume 113, Page 135, Hocking County Deed Record, and situate in West half Northwest quarter, Section 1, T13N, R17W, Washington Township, Hocking County, and State of Ohio, and further described as: Commencing at the iron pin set on the East line of said West half Northwest quarter, from which a 12-inch Hickory bears North 69 degrees East 11.4 feet and a 14-inch Hickory bears South 11 degrees -30 minutes West 36.8 feet; South 6 degrees - 22 minutes - 06 seconds West 1380.74 feet from the northeast corner of said West half of the Northwest quarter; thence from said iron pin commencing point and on the said east line of said West half of the Northwest quarter, South 7 degrees - 11 minutes -08 seconds West 665.50 feet to a 12-inch Water Birch tree, growing at the Southwest corner of the North half of the Southeast Quarter of the Northwest Quarter of said Section 1 (as fenced 1970) and from which tree an iron pin witness bears South 6 degrees - 16 minutes West 4.12 feet, which pin in turn is witnessed by an 8-inch Sassafras bearing South 30 degrees East 7 feet; thence leaving said East line, South 73 degrees - 12 minutes - 51 seconds West 376.94 feet to the center line of Calico Ridge Road, and passing an iron pin at 350.42 feet, which pin is witnessed by a 14-inch Hickory South 81 degrees - 50 minutes West 10.85 feet and a 16-inch Hickory South 58 degrees - 50 minutes West 7.52 feet; thence on the said center line of

Calico Ridge Road three courses - North 6 degrees - 16 minutes - 04 seconds
West 7.23 feet; North 36 degrees - 25 minutes - 35 seconds West 246.45 feet;
and North 12 degrees - 40 minutes - 20 seconds West 414.13 feet; thence
leaving said center line, North 76 degrees - 49 minutes - 07 seconds East
188.37 feet to an iron pin and passing an iron pin at 28.37 feet; thence
North 76 degrees - 50 minutes - 01 seconds East 512.12 feet to the place
of beginning, containing 8.2962 acres, more or less, but subject to the rights
of said Calico Ridge Road.

This description has been pepared by Albert Seabright from survey made August 6-12, 1970.

See Revised

Residue Parcel
Retained by Mrs. Scribner
Pt. Lot 2, Sec. 1, T13N, R17W
Washington Twp., Hocking County, Ohio

Being a part of the tract of land recorded in Volume 113, Page 135, Hocking County Deed Record, and situate in Lot 2, Section 1, T13N, R17W, Washington Township, Hocking County, and State of Ohio, and further described Commencing at the iron pin set on the East line of said Lot 2, from which a 12-inch Hickory bears North 69 degrees East 11.4 feet and a 14-inch Hickory bears South 11 degrees - 30 minutes West 36.8 feet; South 6 degrees - 22 minutes - 06 seconds West 1380.74 feet from the northeast corner of said Lot 2; thence from said iron pin commencing point and on the said east line of said Lot 2, South 7 degrees - 11 minutes - 08 seconds West 665.50 feet to a 12-inch Water Birch tree, growing at the Southwest corner of the North half of the Southeast Quarter of the Northwest Quarter of said Section 1 (as fenced 1970) and from which tree an iron pin witness bears South 6 degrees -16 minutes West 4.12 feet, which pin in turn is witnessed by an 8-inch Sassafras bearing South 30 degrees East 7 feet; thence leaving said East line, South 73 degrees - 12 minutes - 51 seconds West 376.94 feet to the center line of Calico Ridge Road, and passing an iron pin at 350.42 feet, which pin is witnessed by a 14-inch Hickory South 81 degrees - 50 minutes West 10.85 feet and a 16-inch Hickory South 58 degrees - 50 minutes West 7.52 feet; thence on the said center line of Calico Ridge Road three courses -- North 6 degrees -

16 minutes - 04 seconds West 7.23 feet; North 36 degrees - 25 minutes - 35 seconds West 246.45 feet; and North 12 degrees - 40 minutes - 20 seconds West 414.13 feet; thence leaving said center line, North 76 degrees - 49 minutes - 07 seconds East 188.37 feet to an iron pin and passing an iron pin at 28.37 feet; thence North 76 degrees - 50 minutes - 01 seconds East 512.12 feet to the place of beginning, containing 8.2962 acres, more or less, but subject to the rights of said Calico Ridge Road.

This description has been prepared by Albert Seabright from survey made August 6-12, 1970.

Retained by Mrs Souther Photos Dell TISN RITW Workington Tup, Horking City ohis

Being a part of the teat of land recorded and Val N3 pg 135 thorning Crity Deed Record and saturate in late Section 1, T13N, R17W, W ashington tomotop and butter described as I Commencing at the runging pet on the Eart line of said Lutz, from which all mid breken beaut N69° E 11.4 for a 14 mid brisher. how is 11°-30' N 36.8° Earth 6°-22'-06" West Hickory bears 5 11°-30'W 36.8; South 6°-22'-06"West 1380, 74 fr. the north east come of said Lot 2, There from said non prin commencing point all on the said east live of said Lot 2, South 7º11-08" West at the Sixt Son Evilhwest corner of the muth half of the South East Quarter of the Much West and fun which tree on an ins few bears Surf 6-16West 4.12 of which più mi turn is witnesed by on 8 "Sassaffear bearing 5 30° E 7 ft; the leavy send Earthe South 73°-12'-51" West 376.5 4 1/ to the center line of Calico Redge Road ad passing on ningin at 350.42 frontment while più in witnessel La 14 inch Hecking 581-50'W 10.85 ft al a 16" Hicking SO 58-50'W 7.52 ft Theme on the center line of Calife Rod the Courses N°6-16'-04" West 7.23 My North 36°-25'-35" West 246,45/1, and North 12°-40'-20" West 414.13 H! there OVBR

leaving sand center line, North 76-49'07 E 188.37 It to a sin pin al passing on in pin at 28.37 ff thme North 16° 50'-01" E 512.12 It & the place of beging containing 8.2962 are more on his but subject & the rights of said Caleio Ridge Road.

This description has been prepared by albert dealight for some and a company of the second subject of the second seco Calif Rye Road Logen ohn Route \$3 For Serve + Two survey, plats ad desentions Sad Care tracks of fact Loty Section / Warfun Forphy Tomships any 6-12 1920 4/5/950

ALBERT W. SEABRIGHT, P.E. LOGAN, OHIO 43138 N63°-29'-48 E 55.47 18 35,30 12"Walnut 531°-15'W 48' Approved - Mathematically Cluster of Elms Hocking County Engineer's Office West 5' DATE 363. PtLot1 Sec1 Conad 2017 Acreage Parcel 2 10/18/18 PtLot1 secl 13.32.92ac Ptlot1 Sec2 0.0656 Ptlot/ Sec11 0.3872 P+NW48W4 SEC12 0.1832 Total Acres Parco/2-13,9652ac SEC 2 SEC1 P.+Lot 1 W.W. Mades to 18 Ch. N20°E 8. 10. 11-12. 14-11. 0. 5 47200 W 11,50' CFISHER 88/196 West 8.1 chain Lot1 481°-49'-06'W312.78 (534.6) N 81° 47' 30'W 348.50 50600 10" Twin Maple 528 W 15.45 8"Rock Oak NYOW 26.00 10"PSnut N14° £ 40.40" Twin Wateroak 2018 22.65 10" Rock Oak 1159 W29.9 JECZ bears Twin 12" Rock Oak 580°W 29.60 1"Walnut 571:15'E 3.4" N 43° 25'E 207.28' 12"Wh. Oak N 38° E 41.65 and Nit to Begin pin 16" Walnut N 132 A5'3665' Note Iron Pins witnessed by 10"Twin Maple and 4" Walnut are set tope East Line School Lot as cited SEC12 JEC 11 in Leonard Dead Vol 118 pg 18. Actual location-40147 indeterminate.

ALBERT W. SEABRIGHT, P.E. LOGAN, OHIO 43138 N63°-29'-48 E 55.47 18 35,30 Enst. ins price I was not be and in the second of the seco 12" Walnut 534°.45W 48 Donated, June 1982, by Cluster of Elms ALBERT W. SEABRIGHT, P.E., West 5' COUNTY ENGINEER 1940 consa Vol 118/18 PtLot1 sec/ William 13.32.92ac Ptloth Sec 2 0.0656 Lot1 Sec11 0.3872 P+NW/aHW/4 SEC12 0.1832 Total Asres Parce/2-13,965200 SEC 5EC1 PtLot II 2.34.61 Note 18 Common to Sec 1-2-11-12 wit 18 Ch. N20'E 8.10 1-2-11-12 W.W. Marks to CFISHER 88/196 West 8.1 chain -49'-06'W312.78 (534.6) N.81°. 47'30'W 348.50 5E Cov. O"TWIN Maple 528 WISLAST O"THIN WaterOak NSGO ASE 2265 Rock Oak NYOW 26.00 10"PS nut NIA . # 40.40. 100.0) 10"Rock Oak N59°W29.9 CZ bears 13:25'E 207.28 "Walnut 571:15'E 3.4" Twin 12" Rock Oak 580°N 19,60 2" Wh. Oak 1138° E 41.65 t-to Begin pin "Walnut N132 do 361.51 Note tron Pins witnessed by 10"Twin Maple and 4" Walnut are set tope East Line School Lot as cital SEC 12. 5EC 11 In Legandre Desd Vol 118 pg 18. Actual locationin determinate.

WILLIAM LEONARD Vol. 118, Pg. 18
Clarified Description Parcel #2
Section 1, 2, 11, 12-Washington Twp.
Hocking County, Ohio

Being the second parcel of land described in Volume 118, Page 18, Hocking County Deed Record, situate Pt. Lot 1, Section 1, Pt. Lot 7, Section 2, Pt. Lot 1, Section 11, and NW NW Sec. 12, all Washington Township, Tl3N, Rl7W, Hocking County and State of Ohio, and more fully described as beginning at an iron pin at the intersection of Goat Run County Road and Knox Trustee Road (on the hill road) in said Pt. Lot 1, Section 11, a 16inch Walnut tree bears North 13 degrees - 45 minutes West 36.65 feet and the iron pin set at the common corner for said Sections 1, 2, 11, 12, from which an 18-inch Wild Cherry tree bears North 20 degrees East 8.10 feet and a 14inch White Oak tree bears South 47 degrees West 11.50 feet; thence on the center line of said Knox Road North 30 degrees - 23 minutes - 30 seconds East 339.67 feet to a spike and passing into said Pt. Lot 7, Section 2, at 182.86 feet and, in turn, passing into said Pt. Lot 1, Section 1, at 305.06 feet; thence continuing on said center line North 37 degrees - 45 minutes - 30 seconds East 468.40 feet to a spike; North 37 degrees - 20 minutes - 09 seconds East 892.21 feet to a spike North 63 degrees - 29 minutes - 48 seconds East 55.47 feet to a point; thence leaving said center line South 6 degrees - 28 minutes - 04 seconds West 1363.77 feet on the Geo. Marks west line as cited in said Volume 118, Page 18, to an iron pin set as the southwest corner of said Geo. Marks land in said Lot 1, an 8-inch Rock Oak bears North 70 degrees West 26 feet and a 10-inch Pignut bears North 14 degrees East 40.4 feet, and

the southeast corner of said Lot 1 bears South 81 degrees - 47 minutes - 30 seconds East 534.6 feet as cited in Volume 88, Page 116 (W.W.Marks to Calvin Fisher) and passing on the line South 6 degrees - 28 minutes - 04 seconds West at 35.30 feet an Iron pin from which a 12-inch Walnut bears South 34 degrees -45 minutes West 48 feet a cluster of Elms bear West 5 feet; thence westward on the north line of said Section 12, and Geo. Marks' line as cited in said Volume 118, Page 18, North 81 degrees - 47 minutes - 30 seconds West 348.50 feet to an iron pin, a 10-inch Rock Oak bears North 59 degrees West 29.9 feet and a twin 12-inch Rock Oak bears South 80 degrees West 29.60 feet; thence North 81 degrees - 49 minutes - 06 seconds West 312.78 feet to an iron pin, a 10-inch twin Maple bears South 28 degrees West 15.45 feet and a 10-inch twin Water Oak bears North 56 degrees - 45 minutes East 22.65 feet, and the northwest corner, said Section 12, bears North 81 degrees - 49 minutes - 66 seconds West 99.81 feet, said iron pin is set as the probable northeast corner of the now disappeared fence line of the school lot cited in said deed, Volume 118, Page 18; thence South 38 degrees - 35 minutes - 21 seconds West 234.16 feet to a point in the center line of said Goat Run Road, passing into said Lot 1, Section 11, at 185.28 feet, and passing an iron pin at 191.51 feet, from which pin a 4-inch Walnut bears South 71 degrees - 15 minutes East 3.4 feet and a 12-inch White Oak bears North 38 degrees East 41.65 feet; thence on said center line of the Goat Run Road North 63 degrees - 53 minutes - 30 seconds West 106.01 feet to the place of beginning, containing 13.9652 acres,

more or less: there being in Pt. Lot 1, Section 1 - 13.3292 acres; in Pt. Lot 2, Section 2 - 0.0656 acres; in Pt. Lot 1, Section 11 - 0.3872 acres; and in the northwest quarter of the northwest quarter - 0.1832 acres, each acreage subdivision - more or less.

The above description was prepared from survey July 30-September 17, 1970, by Albert Seabright.

William Leonard Vol 118 pg 18 3 Clarified Descrition Parcel \$1.50 See 1-2- & 11 Washington Type 3.1 Hocking County Ohis Being the furt cel of lend desceled in Vol 118 pg 18 Hocking Comt Dead Record, setuate Pt Lot I Section Pt 19th Section 2 and Pt Lot / Section 11, all Washington Tourshy TION, RITW Hocking Courty and State of The all more fully desubed as beginning at an un por son the inthecelin of of good Run County Road in said it lot is ection ", nox (or the hill wad) Theo Thustee Road !
a 16 inch Walnut ties bears North 13.45 West 36.65 ft and the run pen set at the common corner for soil Section 12 and said Sections 1, 2, & 11, 9 bear North 43°-25 Eart 201.28 It, from which common corner, an 18 met Wild Clerry true bears N 20° 5 8.10 f ad a 14 in White Oak. The center line of said Knop Road North 30°-23-30 Ent 339.67 It to a spike and passing into said Seitin 2 at 182,86 ft and and 305:06/1 There continuing on said leester line North 37- 45-30 " Ent 468,40/1 to a spike North 37°-20'-09" Bast 892,21/ to a spike North 63° 29'-48" East 116.06 ft to a point al North 65°-38 East 21,79 ph a point! thence leaving send centre line North 72°- 47'- 44 West 90.8/ It to the center line of an abandonal word? There is the sersaid onto like of the abardined wad the fullwing 15 courses, Solth 86°- 10'-30" West 88.92 North 18°-30' & 16, 98 ft and a 16 inth Ash tree beaus South 68° 5at 7.81 ft There South 12°-36' West 60,27 ft There South 47°-38' West 80.84 ft three South 52°-33'-56" West 150.75 ft Three South 67°-02' West 136.75 ft three

arduater of Elms bear West off the westwood on the month his of said destrict, and Seo Marks his as atel in sail Val 118 pg 18, North 81°-47'-30" West 348.50 ft & on mingin, a 10 met Roch Oak bear N 59° West 29,9 f and a twin 12 med Roch Oak bears 5°80 west 29.60 st thence North 81°-49'-06 West 312.78 st to an im pin a 10 mil twin Neple bears 5°28 West 15.48 st and a 10 inch twon Water Oak bears North 56° 45' East 22.65, and the month work come, said Section 12 bears North 810. 49'-06" West 99.87 11, part work last corner of the now desappeared fine die of the school bt eited in said deed vol 118 pg 18, There Suith 38-35-21" West 234.16 ft to a point in the sea center line of said Coat Ren Road, and passely into send Let 1 Section 11, at 185. 28 ft, and passely on un pin at 191, 51 ft You while pina a 4 met Walnut beaus South 71-15 East 3.41 and a 12 met WhiteDak bears North 38 East 41.65 1/1 There on said certaine of the foat Ken Road

North 63° 53'-30" West 106. of It to The place of beging, conductoritaining 13,9652 and I more a Olin: there being impostot 1 Section 1,-13.3292 acus, in ph Lot 2 Section 2 -6.0656 acus, in pt Lot 1 Sen 11 - 0.3872 acry al in the northwarquarter of the suthwest quarter 0.1832 acres, part aneage subdirsin-more or less, The above descrition was prepared for serry July 20- Sept 17 1970 by albert Scalingth

White state of the ALBERT W. SEABRIGHT, 139225:32 1/1/592 N65°38E 21,79 29208-4711 101.57 N63°29'-48'E 116.06 535 36-15"W124.33 Hotely strains barce works with a sold and a sold a Acreage Parcs/*/
Pflot 1 5001-7,8192 20 556:56 11 185.99 Ptlot 1 500 2-7.0252 about xive East Line of Parcel Ptlot1 Sec11-1,0099 Tot Parcal *1 1-30"2/124.55 341213236112087 Aband on ed K. 1, 6 Sough PHLott 523°54W 113.60 Jec 2 Plat of Parcel 1- Vol 118 pg 18 G Melvin Eriffin etox William Leonard elox Sec 1822 Washindon Thep Hockens Corty O. Actually sec 1-2&11 SEC2 Sorvey by AWSeabright JS6p +17 1970 N31: 49'-11W seale 1'= 200' 477.85 PHLot 1 SEC11 Colm mon to WIT 10 3 50 CON 2-1-11-12. 18" W. Cherry N 20:00/28,10 50,46 14 White Oak 5 47200 W 11.50 566.378 12611 Bears N 13º 45'W 36.65 16"Wa/. SEC 11 SECIZ BEGIN SE Cor Sec 2 Bears Approved - Mathematically N 43° 25' & 207.28 Hocking County Engineer's Office DATE

White Holder of the Ash 36.00.00 The Key State of Bi 39°25'32" "15.92" N 65°334 N63.19-48E 35° 36 - 15" W 124.33 Note the West Line of Parcelland Washington to the East Line of Parcelland the East Li PtLot1 Sec1 Acreage Parcel *1 PHLOT 1 SEC/-7,8192 PHLOTA SEC 2-1.0252 P+ Lot 1 Sec 11-1.0099 Road, No knot koad. Tot Parcel 1 Trip Road. 3412 13 28 M 20 87 4 Abandon od PtLot#1 523-54W 113.60 Plat of Parcel 1-16/118 Melvin Eriffin etux William Leonard e Sec 1 & 2 Washinston Thip Hocking Co Actually sec 1-2011 SEC 2 Survey by DW Seatinght SEPT17 1970 E. 20 10 20 20 N 81: 49' 41 W Seale 1" 200' 1. Sec. Cor Common to 1-12 Wifto Sec Cor-2-1-11-12 18"W. Charry N 20:00'E 8,10 Allot 1 Sec11 14 White Oik 5 47:00 W 11.50 5 66° 37 8 126 A 16"Wal Bears N 13º 25'W 3665 SECII SECIZ BEGIN God/ Run Pon. SECON Sic 2 Bears N 43° 25'8 207.28 Donated, June 1982, by ALBERT W. SEABRIGHT, P.E., P.C COUNTY ENGINEER 1949 - 1934

WILLIAM LEONARD Vol. 118, Pg. 18 Clarified Description Parcel #1 Sec. 1, 2, & 11, Washington Twp. Hocking County, Ohio

Being the first parcel of land described in Vol. 118, Page 18, Hocking County Deed Record, situate Pt. Lot 1, Section 1, Pt. Lot 7, Section 2 and Pt. Lot 1, Section 11, all Washington Township, T13N, R17W, Hocking County and State of Chio, and more fully described as beginning at an iron pin at the intersection of Goat Run County Road and Knox (or the hill road) Trustee Road, in said Pt. Lot 1, Section 11, a 16-inch Walnut tree bears North 13 degrees -45 minutes West 36.65 feet and the iron pin set at the common corner for Section 12 and said Sections 1, 2 and 11, bears North 43 degrees - 25 minutes East 207,28 feet, from which common corner, an 18-inch Wild Cherry tree bears North 20 degrees East 8.10 feet and a 14-inch White Oak tree bears South 47 degrees West 11.50 feet; thence on the center line of said Knox Road North 30 degrees - 23 minutes - 30 seconds East 339.67 feet to a spike and passing into said Lot 7, Section 2, at 182.86 feet and passing into said Lot 1, Section 1, at 305.06 feet; thence continuing on said center line North 37 degrees - 45 minutes - 30 seconds East 468.40 feet to a spike, North 37 degrees - 20 minutes - 09 seconds East 892.21 feet to a spike, North 63 degrees - 29 minutes - 48 seconds East 116.06 feet to a point and North 65 degrees - 38 minutes East 21.79 feet to a point; thence leaving said center line North 72 degrees - 47 minutes - 44 seconds West 90.81 feet to the center line of an abandoned road; thence on the said center line of the abandoned road the following fifteen courses, South 86 degrees - 10 minutes -30 seconds West 88.92 feet to an iron pin, an 8-inch Maple tree bears North

78 degrees - 30 minutes East 16.98 feet and a 16-inch Ash tree bears South 68 degrees East 9.81 feet; thence South 72 degrees - 36 minutes West 60.27 feet; thence South 47 degrees - 38 minutes West 80.84 feet; thence South 57 degrees - 33 minutes - 56 seconds West 150.75 feet; thence South 67 degrees -02 minutes West 136.75 feet; thence South 66 degrees - 40 minutes - 12 seconds West 192,97 feet; thence South 66 degrees - 35 minutes - 07 seconds West 145.50 feet; thence South 53 degrees - 21 minutes - 30 seconds West 81.38 feet and passing from said Lot 1, Section 1, into said Lot 7, Section 2, at 30.97 feet; thence South 39 degrees - 25 minutes - 32 seconds West 115.92 feet; thence South 29 degrees - 08 minutes - 47 seconds West 101.57 feet; thence South 35 degrees - 36 minutes - 15 seconds West 124.33 feet; thence South 56 degrees - 56 minutes West 185.99 feet; thence South 42 degrees - 13 minutes - 36 seconds West 280.87 feet; thence South 17 degrees -52 minutes - 30 seconds West 124.55 feet; thence South 23 degrees - 54 minutes West 113.60 feet to an iron pin in the center line of said Goat Run Road; thence leaving said abandoned road and on the said center line of Goat Run Road South 56 degrees - 26 minutes East 368.23 feet to a spike and passing from said Lot 7, Section 2, into said Lot 1, Section 11, at 50.85 feet; thence South 66 degrees - 37 minutes East 126.41 feet to theplace of beginning, containing 15.8543 acres, more or less: there being in part Lot 1, Section 1 - 7.8192 acres; in part Lot 7, Section 1 - 7.0752 acres; and in part Lot 1, Section 11 - 1.0099 acres, each acreage subdivision - more or less.

The description above was prepared from survey July 30-September 17, 1970, by Albert Seabright.

William Leonard Vol 118 pg 16 Clariful Desception Parcel # 2 Section 1-4-11-12 Wart Try. Being The sound parulof land described in and NW 4 NW g Cee 12 18 Plocking Court Deall Record, partiate Sall Washit Toushy, 719 N, RITW, Hocking County and Status Ohlo and more fully described as beginn at and impirat the intersection of goat Run County Road and Knox Truster Road (or the hill road) in said pt Lot 1, Section 11, a 16 mets Walnut tree bears hath 13° 45' West 36,65 It and the un pin out at the common corner for said Sections 1-2-11-12, for which an 18 mich Wild Chung the bears North 20° East 8,10 fr and a 14 met White Wart tree bears South 47° West 11.50 M Hence on the center line of said Know Roal North 30:23'30'Est 339,67 1/ to a spike and passing into said Pt Loty Section 2 at 182.86 ft and in turn, passing its said Pt Lot/Selis! at 305,00 prothem contuming on earl center line North 37.45-30 East 468.40 1/ to a sprike! North 37°- 20'-09'East 892.21/ ba gjuhe North 63° 29'-48" Cart 55.47 / ta point of; thene leaving sand certa line South 6° 28'-04" West 1363,77 1/ 1 Som un pin on the on the Scothacks west this as atel misal Val 118 pg 18 to an in gin set as
this corner of of said Ses narbs land in said Lot 1, an 8" Roch oak bears worth 70 West 26, too and a 10" Pignet bears North 140 5 40,4 1, althe south east corn of send lot 1 bears South 81°-47'-30'Eart 53 4.6 ft as cited in Val 88 pg 116 (WW Marks to Calven Fisher) al om un pin fum which a 12 inch Walnut bear \$34° 45'W 48ft

Senth 66-40-12" West 192,97 / There South 66:35-07" West 145, 50 ft; the South 53°-21-30" West 81,38 ft and passing for said Lot / Section I no Lot 1 Section 2 at 30.97() Jf Sinh 39°-25-32" West 115.92 ft Thue Suith 290-08'-47" West 101.57 ff the Suth 350-36'-15" West 124.30 pt; thene Sith 56°-56 West 185,99 ft there Suth 42°-13'-36" West 280.87 Mil The Suth 17°.52'-30" West to an un pin in the center line of send fout for Rul; there leaving said abarduel load and on the said certifine of Goat Ren Road Seth 56°-26' East 368.23 At & a spile and passing for said Lot of Section 2 South 66-37 Cast 126.41 At the place of begin Centeury 15.8543 rus more or lesso : Skue / ben) in part Slot / Section 1- 7.8/92ac; in part Lot 7 Section 10-7.0752 ac ad in part lot / Lectur 11- 1.0099ac, each acceage subdivision-more or lan. The descritor about descritor was present Jun sury, July 30- Sept 17 18 20, by albut kalenght, Mr. William Levrand Loga ohn Rual Deluy Mirate 3 For Same: Survey, Plats, ad Descritions Clarify two penels your deal Vol 118-pg 18, July 30- Sept 17 1970 \$22100

ssociates 830 West Hunter Street Logan, Ohio 43138 740-385-4349 FAX: 740-385-5954 TENTHG ENGIME ERING

PLAT OF SURVEY

Being A Part Of The West Half Of Section 1, Township 13, North: Range 17, West Of The Congress Lands East Of The Scioto River, Washington Township, Hocking County. State Of Ohio



DATE: 3/15/06 DRAWN BY: S.B.W. JOB #:

Approved - Mathematically Hocking County Engineer's Office

BY WIB

DATE 03-24-2006

Joe Chandler

GEORGE F. SEYMOUR

OHIO PROFESSIONAL SURVEYOR NO. 6044

©2006 SEYMOUR & ASSOCIATES

V01031B **REFERENCES:** Robert Leaman O.R.18 Pg.237 216-301 County tax maps 210-633 Deeds as noted \$88°-27'-47"E Previous surveys 947.72 \$88°-27'-47"E 377.81' Arnold & Emma Tract #2 Chandler±6.0166 acres 162\454 SCALE: Robert Leaman 8 1" = 200'O.R.18 Pg.237 216-301 691 Tract #1 210-633 ±23.4687 acres 378,15 Columbus Beagle Club N87°-55'-13"W 97-120 N01°-32'-30"E Danny & Naomi Chandler 222-342 LEGEND 524.70 Point \$72°-32'-08"W ▲ 5/8" x 30" iron pin with 1-1/4" plastic ID cap stamped SEYMOUR & ASSOC. Δ 5/8" X 30"iron pin with 1-1/4" plastic ID cap stamped SEYMOUR & ASSOC. Line Data Table L1 N40°-18'-10"E 45.23' L2 N61°-31'-32"E 40.26' L3 N82°-54'-24"E 37.24' O 5/8" iron pin with 1 1/4"ID cap stamped LPG-6344 found ⊙ 5/8" iron pin found 30' wide Brice & Lisa Frasure ingress\egress easement \otimes 1-1/2" iron pipe found O.R.232 Pg.284 MAG nail set center of traveled portion Axle found Ø PK nail found □ Stone found ■ Railroad spike found BASIS OF BEARINGS: N01°-32'-30"E 1929.71 (by Bearings derived from monumentation found on the South line of Section 1 as bearing North 89 degrees 22 minutes 12 seconds West and are for the determination of angles only. Edward & Marjorie Southeast Corner Kilbarger D.V.219 Pg.374 of the Southwest Quarter section 1 N89°-22'-12"W 1289.77' (by calculation) section 12 HEREBY CERTIFY THAT THIS PLAT WAS PREPARED FROM AN ACTUAL FIELD SURVEY OF THE PREMISES IN February OF 2006 AND FROM EXISTING PUBLIC RECORDS AND THAT SAID PLAT CORRECTLY SHOWS THE LIMITS OF THE PARCEL TO BE CONVEYED. THIS CERTIFICATION WAS MADE BY ME ON THIS 2.2. DAY OF MARCH. , 2006.

830 W. Hunter St. Logan, Ohio 43138 Seymour ዖ Associates

EXHIBIT "A" 6.0166 ACRE TRACT

Being a part of the tract of land that is now or formerly in the name of Arnold and Emma Chandler, as recorded in Deed Book 162 at page 454, Hocking County Recorder's Office, said tract being part of the West half of Section 1, T13N, R17W, of The Congress Lands East of The Scioto River, Washington Township, Hocking County, State of Ohio, and being more particularly described as follows:

Beginning for reference at a point being the Southeast corner of the Southwest quarter of Section 1, T13N, R17W;

Thence along the South line of Section 1 (calculated by a survey performed by John Ahlers in 1977), North 89 degrees 22 minutes 12 seconds West a distance of 1,289.77 feet to a point;

Thence leaving the South line of Section 1, and (by calculations from said survey), North 01 degree 32 minutes 30 seconds East a distance of 1,929.71 feet to a Railroad Spike found in the intersection of Knox Road (Township Road 310), Calico Ridge Road (Township Road 38) and a corner to the grantor's land;

Thence along the Grantor's West line, North 01 degree 32 minutes 30 seconds East a distance of 1,493.74 feet to an Axle found on the Grantor's Northwest corner;

Thence along the Grantor's North line, South 88 degrees 27 minutes 47 seconds East a distance of 947.72 feet to a 5/8" X 30" iron pin with a 1 1/4" plastic identification cap stamped "Seymour & Associates" set for the principle place of beginning of the tract herein described;

Thence continuing along the Grantor's North line, South 88 degrees 27 minutes 47 seconds East a distance of 377.81 feet to a stone found on the Grantor's Northeast corner;

Thence along the Grantor's East line, South 02 degrees 03 minutes 01 second West a distance of 695.17 feet to a 5/8" iron pin with a plastic identification cap stamped "LPG-6344" found on the Northeast corner of a tract of land in the name of Danny & Naomi Chandler, as recorded in Deed Book 222 at page 342;

Thence along the North line of said tract, North 87 degrees 55 minutes 13 seconds West a distance of 378.15 feet to a 5/8" iron pin with a plastic identification cap stamped "LPG-6344" found on the Northwest corner of said tract;

Thence with a new line through the Grantor's land, North 02 degrees 04 minutes 47 seconds East a distance of 691.60 feet to the principle place of beginning containing 6.0166 acres, more or less, and subject to all easements of record.

The above described tract is to be held in continuous and contiguous ownership with the 11.46 acre tract in the name of Danny & Naomi Chandler, as recorded in Deed Book 222 at page 342. All 5/8" X 30" iron pins with plastic identification caps set are stamped "Seymour & Associates".

The bearings used in the above described tract were based on monumentation found on the South line of Section 1 as bearing, North 89 degrees 22 minutes 12 seconds West and are for the determination of angles only.

The above described tract was surveyed by George F. Seymour, Ohio Professional Surveyor No.

6044, in February of 2006.

George F. Seymour, P.S. 6044

3-22-06

Approved - Mathematically Hocking County Engineer's Office

EY WB DATE 03-24-2006

Seymour & Associates 830 W. Hunter St. Logan, Ohio 43138

EXHIBIT "A" 23.4687 ACRE TRACT

Being a part of the tract of land that is now or formerly in the name of Arnold and Emma Chandler, as recorded in Deed Book 162 at page 454, Hocking County Recorder's Office, said tract being part of the West half of Section 1, T13N, R17W, of The Congress Lands East of The Scioto River, Washington Township, Hocking County, State of Ohio, and being more particularly described as follows:

Beginning for reference at a point being the Southeast corner of the Southwest quarter of Section 1, T13N, R17W;

Thence along the South line of Section 1 (calculated by a survey performed by John Ahlers in 1977), North 89 degrees 22 minutes 12 seconds West a distance of 1,289.77 feet to a point;

Thence leaving the South line of Section 1, and (by calculations from said survey), North 01 degree 32 minutes 30 seconds East a distance of 1,929.71 feet to a Railroad Spike found in the intersection of Knox Road (Township Road 310), Calico Ridge Road (Township Road 38) and a corner to the grantor's land for the principle place of beginning of the tract herein described;

Thence leaving the center of said roads, and along the Grantor's West line, North 01 degree 32 minutes 30 seconds East a distance of 1,493.74 feet to an Axle found on the Grantor's Northwest corner;

Thence along the Grantor's North line, South 88 degrees 27 minutes 47 seconds East a distance of 947.72 feet to a 5/8" X 30" iron pin with a 1 1/4" plastic identification cap stamped "Seymour & Associates" set;

Thence leaving the Grantor's North line, South 02 degrees 04 minutes 47 seconds West a distance of 691.60 feet to a 5/8" iron pin with a plastic identification cap stamped "LPG-6344" found on the Northwest corner of a tract in the name of Danny & Naomi Chandler, as recorded in Deed Book 222 at page 342;

Thence with new line through the Grantor's land, the following three courses:

- 1. South 45 degrees 19 minutes 35 seconds West a distance of 498.77 feet a 5/8" X 30" iron pin with a 1 1/4" plastic identification cap stamped "Seymour & Associates" set;
- 2. South 72 degrees 32 minutes 08 seconds West a distance of 524.70 feet a 5/8" X 30" iron pin with a 1 1/4" plastic identification cap stamped "Seymour & Associates" set, and;
- 3. South 01 degree 32 minutes 30 seconds West, passing through a 5/8" X 30" iron pin with a 1 1/4" plastic identification cap stamped "Seymour & Associates" set at 367.00 feet, going a total distance of 387.00 feet to a MAG nail set in the center of the traveled portion of Knox Road (Township Road 310);

Thence along the center of the traveled portion of said road, North 39 degrees 17 minutes 33 seconds West a distance of 152.93 feet to the principle place of beginning containing 23.4687 acres, more or less, and subject to the rights-of-way of Knox Road (Township Road 310), Calico Ridge Road (Township Road 38) and all easements of record.

The above described tract is subject to a 30.00 foot wide, ingress-egress easement being retained by the Grantor herein, his heirs and assigns, the centerline being more particularly described as follows:

Beginning at a Railroad Spike found in the centerline of Calico Ridge Road (Township Road 38), Knox Road (Township Road 310) and the Southwest corner of the above described 23.4687 acre tract;

EXHIBIT "A" 23.4687 ACRE TRACT (Con't)

Thence along the centerline of the 30.00 foot wide, ingress-egress easement, the following three courses:

- 1. North 40 degrees 18 minutes 10 seconds East a distance of 45.23 feet to a point;
- 2. North 61 degrees 31 minutes 32 seconds East a distance of 40.26 feet to a point, and;
- 3. North 82 degrees 54 minutes 24 seconds East a distance of 37.24 feet to a point on the East line of the above described 23.4687 acre tract and the termination of said easement.

All 5/8" X 30" iron pins with plastic identification caps set are stamped "Seymour & Associates".

The bearings used in the above described tract were based on monumentation found on the South line of Section 1 as bearing, North 89 degrees 22 minutes 12 seconds West and are for the determination of angles only.

The above described tract was surveyed by George F. Seymour, Ohio Professional Surveyor No. 6044, in February of 2006.

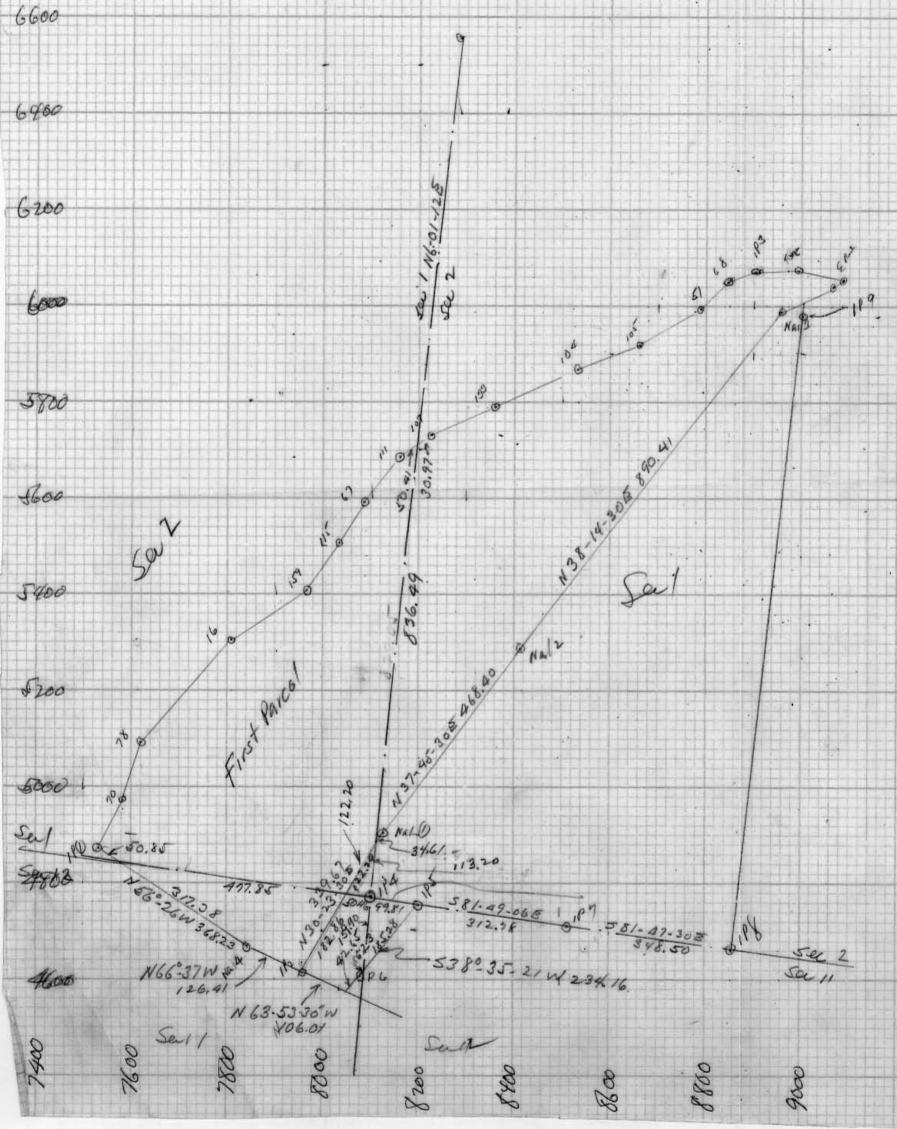
Approved - Mathematically Hocking County Engineer's Office

EY WB DATE 03-24-20%

George F. Seymour, P.S. 6044

SEYMOUR S-6044

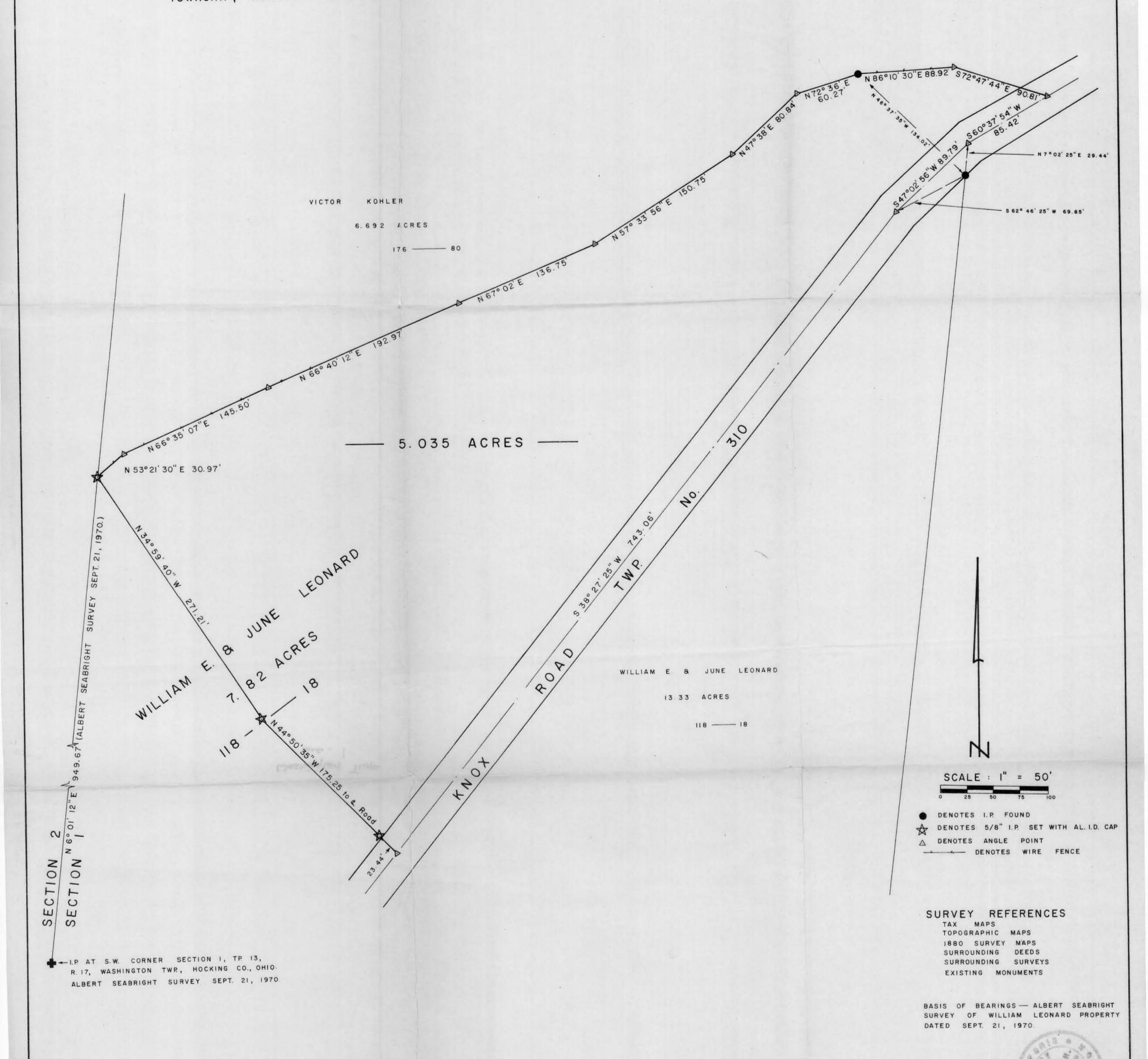
Date



PLAT OF SURVEY

FOR

WILLIAM E. & JUNE LEONARD TO DELINEATE A 5.035 ACRE TRACT OUT OF THEIR 7.82 ACRE TRACT (D.B. 118 P. 18) SITUATED IN THE SOUTH WEST QUARTER OF SECTION 1, TWP 13, RANGE 17, WASHINGTON TOWNSHIP, HOCKING COUNTY, OHIO.



I HEREBY CERTIFY THAT THIS PLAT CONFORMS TO A SURVEY MADE BY ME AND BOB MOORE IN MARCH 1981, AND THAT WE HAVE FOUND THE LINES & MARKED THEM AS SHOWN HEREON.

DATED : MARCH II, 1981.

BY HENRY N JONES, JR. REGISTERED SURVEYOR No. 4027.

Being 5.035 acres of land out of a 7.82 acres track transferred to William E. & June Leonard as shown of record in Deed Book 118 page 18 situated in the south west Quarter of Section 1, Twp. 13, Range 17, Washington Twp, Hocking County, Ohio and more particularly described as Beginning for a point of reference of on iron pin found at the Southwest corner of Section 1, tp. 13, R. 17, Washington Two, Hocking County, Chio; Thence N 6° 01' 12"E with and along the section line between Section 1 & Section 2 for a distance of 949.67 Frue place of beginning of this description, the property line between the Granter and Victor Rohler (DB. 176 p. 80), the following nine bearings and distances -N 53° 21' 30'E 30.97 feet; *as surveyed by Albert Seabight N 66 35 07" E 145.50 " in september 1970 and shown on N 66 40 12" E 192.97 " plat thereof on record in the N 67° 02 E 136.75 . Hocking Co Engineers office, N 57° 33' 56" E 150.75" N 47° 38 E 80.84 .. N 72° 36 E 60.27 . to do

Iron pin found; Thence N 86° 10' 30" E 88.92 ..

5 72° 47' 44° E. 90.81 " to a

point in the center of Knox Road, Two No. 310,;

Thence 5 60° 37' 54" W with and along the center of
Knox Road for a distance of 85.42 feet to a point; this

last said point is witnessed by an iron pin found 5.7° 02'
25" W at a distance of 29.44 feet;

Thence 5 47° 12' 56" W with and along the center of

Iron pin found; Thence 14 86 10 20 a 88.72 5 72° 47' 44° E. 90.81 " to a point in the center of Knox Koad, Two No 310,; Thence 5 60° 37' 54" W with and along the center of Knox Koad for a distance of 85.42 feet to a point; this Must said point is witnessed by an iron pin found 5 7° 02' 25" W of a distance of 29.44 feet; Thence 3 47° 02' 56" W with and along the center of Knox Road for a distance of 89.79 feet to a point, 538°27'25W Thence Continuing with and along the center of Knox Koad for a distance of 743.06 feet to a point; Thence N 44° 50' 35" W for a distance of 175.25 test to a 5/8 inch won pin set with an aluminum identification cap; Passing a 5/8 inch iron pin set with an aluminum identification cap on line at 23.44 teet; Thence N 34° 59' 40" W for a distance of 271.21 test to the won pin at the true place of beginning of this description, Containing 5.035 acres, more or less of land Subject to Highway easements and any other easements of record.

This description prepared by Henry N. Jones, Jr., Reg. Surveyor No 4027, from a survey of the premises made in March 1981.

The basis of bearings used in this description is based on bearings of lines shown on plat of Survey of the William E. & June Leonard property made by Albert Seabright, duted September 1970.

Approved - Mathematically Hocking County Engineer's Office

Hocking County Engineer's Office

By Low Date 3-//-8/

- P.A. Alter V. 117 P. 571 old Axle Fd. Space & Fence Con N88°27'47"W 1525.53" WOODED AREA old Tence T) Stone Fd 1/2 set! 18, G.M. &T. A. CUTTY V.159-P.449 AREA = 59.817 ACRES Scale ~ | " = 200" 5hed H.L. Armstrong V.103-P.184 V99°14'46'W 39139 Miller 184Ac. ob Fence 7N353131"W456.95" G.N. Thomas E.A. Vol. 160-P.147 PARCEL 3 346°45'01"E 213.80 AREA = 5.084 AC. 557°10'56"£ 214.16" 195 30.00° 560°09'46'£ 320.02' G.N. Thomas Et.Al. V160-P. 147 575°25'56"E 100.27" PARCEL 2 W.E. Leonard V. 118-P.18-AREA = 54.733 | ACRES 53.9 49 Acres WOODED AREAD - WOODED AREAS 1855.58 N89°22°12"W 1320'\$ / FIELD TIE Sold Fence 12 APPROVED HOCKING COUNTY ENGINEER'S OFFICE I do hereby certify that this is a true and accurate survey made by me in the field in March of 1977 and that it correctly represents all evidence as found. John Pahlers P.S. = 6200 SITE INVESTIGATION & RE-SURVEY ACEM ROSS AHLERS S-6200 fihn R ahler 1200 G.M. & T.A. CUrry VOL. 159-P. 449 & G.N. Thomas E. Al. V. 160 P. 147

E1/2 or S.W. QTR. AND SYZOF S.E. 1/4 OF N. W. QTR. AND Pt. LOT 1

SEC. I, T-13, R-17, CONGRESSLANDS, WASH. TWP, HOCKING CO., OHIO

an R. Ahlers P.S.



1-614-866-3404 Home: 866-9079

WAGH.

April 5, 1977

Description of a 119.634 Acre Tract of land for G.M. Curry and G.N. Thomas et. al. as Surveyed by Ahlers Surveying

Situated in Section 1, Town 13, Range 17, Congress Lands East of the Scioto; Washington Twp., Hocking Co., State of Ohio; and being the E of the S.W. Qtr. of Section 1, and the South of the S.E. of the N.W. Qtr. of Section 1, and part of Lot No. 1 of Section 1: and being more particularly described as follows:

PARCEL NO. 1

Beginning at an iron pin (axle) found in the N.W. corner of the South of the S.E. of the N.W. Qtr. of Section 1, said point being the Edward L. Green's N.E. corner (Vol.131, P.219) and G.M.&T.A. Curry's N.W. corner (Vol.159, P.442);

thence, 1880 27 47 W along the old fence and Curry's North line 1325.53

feet to a stone found at the fence corner and Curry's N.E. corner;

thence, S 02°09'10"W aong Curry's East line and an old fence line passing an old fence at the ½ Section line at 650.0 feet as tied in the field, a total of 1926.93 feet to an iron pin set in the Curry's East line and the West line of the Columbus Beagle Club Inc. and being the N.E. corner of Parcel.#3:

corner of Parcel.#3; thence, N 87 50 50 W along said North line 381.18 feet to an iron

pin set in the N.W. corner of Parcel #3;

thence, S 02°09'10"W, parallel to the East line of the S.W. Qtr. Section passing an iron pin set at 454.70 feet, a total of 484.70 feet to a spike set in the centerline of Twp. Rd. 310 and the S.W. corner of Parcel #3;

thence, N 57°40'56"W, along said line and Curry's South line 244.16

feet to a spike set;

thence, N46°45'01"W, continuing along said line 213.80 feet to a

spike set:

thence, N 38°31'31"W, continuing along said line 456.95 feet to a

spike set;

thence, N 39°14'16"W, continuing along said line 391.39 feet to a spike set in the West line of the E 2 of the S.W. 4 of section 1, and Curry's West line, said point being also the North point of the land of A.P. Miller (Vol.109, P.90) and the South point of the land of E.L. Green (Vol.131, P.219) and being in the East line of the land of H.L. & M. Armstrong (Vol.108, P.184), said point also being in the west side of the traveled road at the intersection of Twp. Rd. 310 and Twp. Rd. 38;

thence, N 01°32'30"E, along the West line of said E 2 and the East line

of the said E.L. Green 1493.36 feet to the place of beginning.

Containing 59.817 Acres and being ONE HALF of the land conveyed to Ruby Helber by Vol. 149, P.224 fo the Hocking Co. Recorder's Record of Deeds.

Ann R. Ahlers P.S.

4/80 Refugee Rd., Suite 110

Columbus, Ohio 43227

2/38 Manager Sp.



1-614-866-3494 Home: 866-9079

April 5, 1977

PARCEL NO. 2

Commencing at an iron pin (axle) found in the N.W. corner of the South of the S.E. of the N.W. Qtr. of Section 1, being the N.E. corner of E.L. Green's land (Vol.131, P.219) and the N.W. corner of the land of G.M. & T.A. Curry (Vol.159, P.149):

land of G.M. & T.A. Curry (Vol.159, P.1449);
thence, S 01 32 30 W, along the old fence and Curry's west line a 'distance of 1493.36 feet to a spike on said line, said point also being the North point of the land of A.P. Miller (Vol.109, P.90) and the south point of the land of E.L. Green (Vol. 131, P.219) and being in the East line of the land of H.L. & M. Armstrong (Vol. 108, P. 184) said point also being in the west side of the traveled road at the intersection of Twp. Rd. 310 and Twp. Rd. 38 and being the REAL PLACE OF BEGINNING of the herein described Parcel # 2 being the northern most point of the land of G.N. Thomas et.al,;

thence, S 39°14'46"E, along the centerline of Twp. Rd. 310 and the south line of Parcel #1 391.39 feet to a spike set;

thence, S 38°31'31"E, continuing along said line 456.95 feet to a spike set;

thence, S 46°45'01"E, continuing along said line 213.80 feet to a spike set:

thence, S 57°40'56"E, continuing along said line 244.16 feet to a spike set in said centerline and the S.W. corner of Parcel #3;

thence, S 60°09'46"E, continuing along said centerline and the South line of Parcel #3 320.02 feet to a spike set;

thence, S 75°25'56"E, continuing along said centerline and the South line of Parcel #3, 100.27 feet to an iron pin set in the centerline of said Twp. Rd. and the south line of Parcel #3 at the intersection with East line of said Qtr. Section, and the West line of the Columbus Beagle Club Inc.;

thence, S 02°09'10"W, along the East line of said Qtr. Sec. and said West line and the said East line of Thomas's land 785.83 feet along the old fence to an iron pin set in the South line of Section 1, and being the S.E. corner of the land of G.N. Thomas et. al.;

thence, N 89°22'12"W, along the South line of Section 1 as evidenced by the old fence and tree line, passing a fence to the south at 1322 feet as tied in the field, a total of 1855.58 feet to an iron pin set in the said South Section line and the West line of that part of Lot No. 1 as deeded to Ruby Helber in Vol. 149, Pg. 224, of the Hocking Co. Recorder's Record of Deeds and being the S.W. corner of the lands of G.N. Thomas et. al.;

thence, N 02 42'11"E, along said West line, the old fence and the East line of the land W.E.Leonard (Vol. 118 P.18), crossing the existing Twp. Rd., 1426.44 feet to an iron pin set in the centerof the old Twp Rd. as evidenced by an old fence and the old road bed and as called for in the said deed to Ruby Helber;

thence, N 87°09'00"E, along said old road bed and crossing the existing Twp. Rd. 310, 538.41 feet to an iron pin set at the intersection of said old road and the West line of the E½ of the S.W. Qtr. of Sec. 1, and being the S.E. corner of the lands of A.P. Miller (Vol. 109, P.90);

thence, N O1 32'30"E, along said West line and the center of the old road bed 436.35 feet to the place of beginning.

Containing 54,733 Acres which together with Parcel 3 equals ONE HALF the land conveyed to Ruby Helber in Vol 149, P. 224 of the Hocking Co. Recorders record of Deeds.



1-614-866-3404 Home: 366-9079

April 5, 1977

PARCEL NO. 3

Beginning at the iron pin set in the East line of the S.W. Qtr. of Sec. One, and the centerline of Twp. Rd. 310, said point being the N.E. corner of Parcel #2 of G.N. Thomas et.al.; thence,,N 75°25'56"W, along said centerline and the North line of

Parcel #2 100.27 feet to a spike set; thence, N 60 09 46 W, continuing along said line 320.02 feet to a spike set in said line and being the South point of Parcel # 1 and the S.W.

corner of Parcel # 3; thence, N 02009'10"E, parallel to the East line of said Qtr. Section passing an iron pin at 30.00 feet, a total of 484.70 feet to an iron pin

set at eh N.W. corner of Parcel # 3;

thence, S 87°50'50"E, along the North line of said parcel 381.18 feet to an iron pin set in the East line of said S.W. Qtr. Section;

thence, S 02009'10"W, along said East line and the West line of the Columbus Beagle Club Inc. (V.97, P. 120), 655.09 feet to the place of beginning.

Containing 5.084 Acres, which together with Parcel # 2 equals ONE HALF the land conveyed to Ruby Helber in Vol. 149, Pg. 244 of the Hocking Co. Recorder's record of Deeds.

This description is based on an actual field survey done by AHLERS SURVEYING in March of 1977, the plat of which is on file in the Hocking Co. Engineers Office, and all pins as called were placed on March 31,1977 as I do hereby certify. JOHN R. AHLERS P.S. # 6200



Know till Men by these Mresents

MICHAEL W. THOMAS and GARY N. THOMAS,

Washington 1

of Pickaway

County, State of Ohio, for valuable consideration paid, grant

with general warranty covenants, to

ED MILLER and PAT MILLER,

whose tax mailing address is

Box 131, Logan, Ohio

43138

the following real property: Situated in Section 1, Township 13, Range 17, Congress Lands East of the Scioto; Washington Township, Hocking County, State of Ohio; and being in the East 1/2 of the S. W. Quarter of Section 1, and the South 1/2 of the S. E. 1/4 of the N. W. Quarter of Section 1, and part of Lot No. 1 of Section 1 and being more particularly described as follows:

Beginning at an iron pin (axle) found in the N. W. corner of the S. 1/2 of the S. E. 1/4 of the N. W. Quarter of Section 1, being the N. E. corner of E. L. Green's land (Vol. 131, Page 219) and the N. W. corner of the land of G. M. and T.A. Curry (Vol. 159 Pg. 449); Thence, S. 01° 30" W, along the old fence and Curry's west line a distance of 1493.36 feet to a spike on said line, said point also being the North point of the land of A. P. Miller (Vol. 109 Page 90) and the South point of the land of E. L. Green (Vol. 131 Page 219) and being in the East line of the land of E. L. Green (Vol. 131 Pg. 219) and being in the East line of the land of H. L. and M. Armstrong (Vol. 108 Page 184) said point also being in the West side of the travelled road at the intersection of Twp. Rd. 310 and Twp. Rd. 38 and being the REAL PLACE OF BEGINNING of the herein described Tract being the Northern most point of the land of G. N. Thomas et al.; Thence, S. 39° 14' 46" E., along the center-line of Twp. Rd. 310 239.89 feet to a spike set; Thence, leaving said road S. 33° 08' 33" W, passing an iron pin set at 20.00 feet, 299.07 feet to an iron pin at the intersection of an old road bed and the west line of the E. 1/2 of the S. W. Qtr. of Sec. 1 and being the S. E. corner of the lands of A. P. Miller (Vol. 109 page 90); thence, N. 01° 32' 30" E, along said West line and the center of the old road bed 436.35 feet to the place of beginning.

Containing 0.784 acres more or less. Subject to all legal easements and rights-of-way of record.

This description is based on a survey done in the field by Ahlers Surveying in June 1977. Registered No. S-6200

Grantees herein assume and agree to pay taxes and assessments, if any, coming due in December 1977, and thereafter,

DEJUG A PART OF FRA. LOT NO. 2 OF SEE. I, WASHINGTON TWP., T-134 R-17W, HOCKING EQ., OHTO NEW COR SEE. ! WILD WEILL XL5"38 46 E TTEPA 53°11'17'W 245.51 LLL°24 55 E-6. LADEN 284.29 53"33" 23 W VOL. 156, Ro. 274 65.37 VOL. 197, Pc. 112 5510835% 73.07 5 515"/1 as 25 CADSOSCES 57.61 (Europe = 538° 10-95 53.00 5 363"17 52% 177.0R 5558° 34 54 E 79.60 5 348' 3L 50 E 23.53 532"10 34E (SENAT 11-200) 80 OR 0 = 96 ×30 stons own (5) w/ 25 cm 0 - 0 K. MALL (3) TOACT A < 5 13° 36 -49 E ● = = = C=5.) 5.0003 Ac. (AC. OF OR. 159 20.25 230.62 163° 57' 58' W REFERENCED. 513° 54 A9 E 606.21 128.67 COUNTY TAX OLATO dence to double 1880 PLAT DESCRIPTION TRACT 13" 45 10 ALATE (Pr. 0= 0 R. VOL. 19) (destan en) compo 96.265) 204.03 6.000 Ac. 39.11. 2 15 312°3525E 1683°57 50 W 735.12 XX 5512°3525E * see Perd 6-15-01 40.90 TRUCT O Conditiona) 6.000 Ac. Transfer 5 20" OBASE COT OF DE VOL BELLAVIE OF PRICE PATED 83.90 96,265) 532°07 552 53.72 -45.41 1683° 54 14 W 5 538° 46 24 Eq 923,97 36.05 5538 ALZAE TRACT D 1 524° 22 01 E 9.000 Ac. 500 09 20 E Z 41 CPT. OF OC. JOL. 199. 39.82 65.38 W 30 M 01 8 EM 56.265) N334000F 64.24 41018.76 5 5 3" 22 20 W 1682° 23 32 W 22.00 3 1760.57 5 30° 12 24 W 1021.53 87.09 38.27 5 50° 12 26 W · TRACT E 131.40 10.000 Ac. 370 PA" TE 83.92 CPT. OF OR. YOU. 159 < 512°27 56 E Par Bus) 123:35 250001 AC W 49.42 4 5 13 59 23 E 114.77 1136,90 5 5 13° 59 23 E TRACE A W O 10.000 Ac. (PT. OF OR NO. 19 PG. 265) 5516 16 SKE 2276. 50 OI W 225.76 17.00 4 5 13°57 29 E TRICE 6 104.19 8,000 Ac. 5 39° 16 49 5 CPT. OF OR, VOL. ISA. 102.94 (Ca. 245) TOACT A 556°1536 W 1298.34 9.000 Ac. 100.77 A. E. E. CANDOLE くって のう くっと 1時 17.00 VOL. 162, 92, 454 PG. 265) 5 531 00 16 W 163.38 15 540° 0 54 W 10369 567 OS 13 W W PO ONE CO 29.96 1 70 4 550 55 49 W poroved - Mathematically Hocking County Engineer's Office 82.27 5 573" 26 00 W Y RFN DATE 123099 A 134.20 V. KARLER Vac. 176, 80 BLAK PREDADED FROM SALEY ANDE DEE. 7 TO DEE. K. APR. BY: EOGY CON SORUSE CENTROLISCE CENTO

TRACT "A"

Being a part of a tract of land last transferred in Vol. 159, Pg. 265, Hocking Co. Official Records, situated in Frac. Lot No. 2 of Sec. 1, Washington Twp., T-13N, R-17W, Hocking Co., Ohio, and being more particularly described as follows:

Beginning at a P.K. nail set at the intersection of the west line of said Sec. 1 with the centerline of Twp. Rd. No. 38, said nail being referenced by the NW corner of Sec. 1 which bears N 5 degrees 38' 46" E a distance of 498.77 ft.;

Thence with the center of said Twp. Rd. 38 the following twelve (12) courses:

- 1) S 3 degrees 11' 17" W a distance of 245.51 ft. to a point;
- 2) S 3 degrees 33' 23" W a distance of 65.37 ft. to a point;
- 3) S 1 degree 08' 35" E a distance of 73.07 ft. to a point;
- 4) S 15 degrees 11' 06" E a distance of 57.61 ft. to a point;
- 5) S 38 degrees 10' 49" E a distance of 53.07 ft. to a point;
- 6) S 54 degrees 31' 27" E a distance of 49.47 ft. to a point;
- 7) S 63 degrees 17' 52" E a distance of 177.09 ft. to a point;
- 8) S 62 degrees 58' 23" E a distance of 48.97 ft. to a point;
- 9) S 58 degrees 34' 54" E a distance of 79.64 ft. to a point;
- 10) S 48 degrees 36' 50" E a distance of 83.53 ft. to a point;
- 11) S 32 degrees 10' 34" E a distance of 80.09 ft. to a point;
- 12) S 13 degrees 36' 49" E a distance of 230.62 ft. to a point;

Thence, leaving Twp. Rd. 38 and with a new line, N 83 degrees 37' 58" W, passing an iron pin set at 20.23 ft., going a total distance of 606.21 ft. to an iron pin set on the west line of Sec. 1;

Thence with said west line the following three (3) courses:

- 1) N 6 degrees 22' 40" E a distance of 206.98 ft. to an iron pin found;
- 2) N 5 degrees 56' 15" E a distance of 446.93 ft. to an iron pin found;
- 3) N 6 degrees 26' 55" E a distance of 284.29 ft. to the place of beginning, containing 5.0003 acres, more or less, and being subject to the right-of-way of Twp. Rd. 38 and all valid easements.

Cited bearings were arbitrarily assigned and are for the determination of angles only.

All iron pins described as being set are 5/8" X 30" with an attached plastic identification cap.

The above description is the result of an actual survey made by Michael P. Berry, Ohio Registered Surveyor No. 6803, from December 7 to December 16, 1999.

Approved - Mathematically Hocking County Engineer's Office

BY KUFN DATE 123099

Michael P. Berry

TRACT "B"

Being a part of a tract of land last transferred in Vol. 159, Pg. 265, Hocking Co. Official Records, situated in Frac. Lot No. 2 of Sec. 1, Washington Twp., T-13N, R-17W, Hocking Co., Ohio, and being more particularly described as follows:

Beginning at an iron pin set on the west line of Sec. 1, said pin being referenced by the NW corner of said section which bears the following four (4) courses:

- 1) N 6 degrees 22' 40" E a distance of 206.98 ft. to an iron pin found;
- 2) N 5 degrees 56' 15" E a distance of 446.93 ft. to an iron pin found;
- 3) N 6 degrees 26' 55" E a distance of 284.29 ft. to a P.K. nail set in the center of Twp. Rd. 38;
 - 4) N 5 degrees 38' 46" E a distance of 498.77 ft. to said NW section corner; Thence, leaving the west line of Sec. 1, S 83 degrees 37' 58" E, passing an iron

pin set at 585.98 ft., going a total distance of 606.21 ft. to a point in the center of Twp. Rd. 38;

Thence with the center of said Twp. road the following three (3) courses:

- 1) S 13 degrees 36' 49" E a distance of 128.67 ft. to a point;
- 2) S 10 degrees 41' 47" E a distance of 206.03 ft. to a point;
- 3) S 12 degrees 35' 25" E a distance of 75.14 ft. to a point;

Thence, leaving Twp. Rd. 38 and with a new line, N 83 degrees 37' 56" W, passing an iron pin set at 39.11 ft., going a total distance of 735.12 ft. to an iron pin set on the west line of Sec. 1;

Thence, with said west line, N 6 degrees 22' 40" E a distance of 388.95 ft. to the place of beginning, containing 6.000 acres, more or less, and being subject to the right-of-way of Twp. Rd. 38 and all valid easements.

Cited bearings were arbitrarily assigned and are for the determination of angles

All iron pins described as being set are 5/8" X 30" with an attached plastic identification cap.

The above description is the result of an actual survey made by Michael P. Berry, Ohio Registered Surveyor No. 6803, from December 7 to December 16, 1999.

Approved - Mathematically Hocking County Engineer's Office

BY R-FN DATE 12-2949

Michael P. Berry

TRACT "C"

Being a part of a tract of land last transferred in Vol. 159, Pg. 265, Hocking Co. Official Records, situated in Frac. Lot No. 2 of Sec. 1, Washington Twp., T-13N, R-17W, Hocking Co., Ohio, and being more particularly described as follows:

Beginning at an iron pin set on the west line of Sec. 1, said pin being referenced by the NW corner of said section which bears the following four (4) courses:

- 1) N 6 degrees 22' 40" E a distance of 595.93 ft. to an iron pin found;
- 2) N 5 degrees 56' 15" E a distance of 446.93 ft. to an iron pin found;
- 3) N 6 degrees 26' 55" E a distance of 284.29 ft. to a P.K. nail set in the center of Twp. Rd. 38;
 - 4) N 5 degrees 38' 46" E a distance of 498.77 ft. to said NW section corner;

Thence, leaving the west line of Sec. 1 and with a new line, S 83 degrees 37' 56" E, passing an iron pin set at 696.01 ft., going a total distance of 735.12 ft. to a point in the center of Twp. Rd. 38;

Thence with the center of said Twp. road the following five (5) courses:

- 1) S 12 degrees 35' 25" E a distance of 140.90 ft. to a point;
- 2) S 20 degrees 08' 43" E a distance of 83.90 ft. to a point;
- 3) S 32 degrees 07' 55" E a distance of 65.41 ft. to a point;
- 4) S 40 degrees 38' 03" E a distance of 53.72 ft. to a point;
- 5) S 38 degrees 46' 24" E a distance of 36.05 ft. to a point;

Thence, leaving Twp. Rd. 38 and with a new line, N 83 degrees 54' 14" W, passing an iron pin set at 41.62 ft., going a total distance of 923.97 ft. to an iron pin set on the west line of Sec. 1;

Thence, with said west line, N 6 degrees 22' 40" E a distance of 325.96 ft. to the place of beginning, containing 6.000 acres, more or less, and being subject to the right-of-way of Twp. Rd. 38 and all valid easements.

Cited bearings were arbitrarily assigned and are for the determination of angles only.

All iron pins described as being set are 5/8" X 30" with an attached plastic identification cap.

The above description is the result of an actual survey made by Michael P. Berry, Ohio Registered Surveyor No. 6803, from December 7 to December 16, 1999.

Approved - Mathematically Hocking County Engineer's Office

PY LIFN DATE 12-3099

Michael P. Berry

TRACT "D"

Being a part of a tract of land last transferred in Vol. 159, Pg. 265, Hocking Co. Official Records, situated in Frac. Lot No. 2 of Sec. 1, Washington Twp., T-13N, R-17W, Hocking Co., Ohio, and being more particularly described as follows:

Beginning at an iron pin set on the west line of Sec. 1, said pin being referenced by the NW corner of said section which bears the following four (4) courses:

- 1) N 6 degrees 22' 40" E a distance of 921.89 ft. to an iron pin found;
- 2) N 5 degrees 56' 15" E a distance of 446.93 ft. to an iron pin found;
- 3) N 6 degrees 26' 55" E a distance of 284.29 ft. to a P.K. nail set in the center of Twp. Rd. 38;
 - 4) N 5 degrees 38' 46" E a distance of 498.77 ft. to said NW section corner;

Thence, leaving the west line of Sec. 1 and with a new line, S 83 degrees 54' 14" E, passing an iron pin set at 882.35 ft., going a total distance of 923.97 ft. to a point in the center of Twp. Rd. 38;

Thence with the center of said Twp. road the following six (6) courses:

- 1) S 38 degrees 46' 24" E a distance of 47.22 ft. to a point;
- 2) S 24 degrees 22' 01" E a distance of 65.38 ft. to a point;
- 3) S 10 degrees 09' 22" E a distance of 39.82 ft. to a point;
- 4) S 1 degree 14' 08" W a distance of 64.24 ft. to a point;
- 5) S 3 degrees 22' 20" W a distance of 176.17 ft. to a point;
- 6) S 0 degrees 12' 26" W a distance of 38.27 ft. to a point;

Thence, leaving Twp. Rd. 38 and with a new line, N 82 degrees 23' 32" W, passing iron pins set at 22.00 ft. and 1018.76 ft., going a total distance of 1021.53 ft. to a point set on the west line of Sec. 1;

Thence, with said west line, N 6 degrees 22' 40" E a distance of 379.16 ft. to the place of beginning, containing 9.000 acres, more or less, and being subject to the right-of-way of Twp. Rd. 38 and all valid easements.

Cited bearings were arbitrarily assigned and are for the determination of angles only.

All iron pins described as being set are 5/8" X 30" with an attached plastic identification cap.

The above description is the result of an actual survey made by Michael P. Berry, Ohio Registered Surveyor No. 6803, from December 7 to December 16, 1999.

approved - Mathematically Hocking County Engineer's Office

Y L FN DATE 12-30-91

Michael P. Berry

TRACT "E"

Being a part of a tract of land last transferred in Vol. 159, Pg. 265, Hocking Co. Official Records, situated in Frac. Lot No. 2 of Sec. 1, Washington Twp., T-13N, R-17W, Hocking Co., Ohio, and being more particularly described as follows:

Beginning at a point on the west line of Sec. 1, said pin being referenced by the NW corner of said section which bears the following four (4) courses:

- 1) N 6 degrees 22' 40" E a distance of 1301.05 ft. to an iron pin found;
- 2) N 5 degrees 56' 15" E a distance of 446.93 ft. to an iron pin found;
- 3) N 6 degrees 26' 55" E a distance of 284.29 ft. to a P.K. nail set in the center of Twp. Rd. 38;
 - 4) N 5 degrees 38' 46" E a distance of 498.77 ft. to said NW section corner;

Thence, leaving the west line of Sec. 1 and with a new line, S 82 degrees 23' 32" E, passing iron pins set at 2.77 ft. and 999.53 ft., going a total distance of 1021.53 ft. to a point in the center of Twp Rd. 38;

Thence with the center of said Twp. road the following four (4) courses:

- 1) S 0 degrees 12' 26" W a distance of 131.40 ft. to a point;
- 2) S 7 degrees 49' 05" E a distance of 83.92 ft. to a point;
- 3) S 12 degrees 27' 56" E a distance of 123.35 ft. to a point;
- 4) S 13 degrees 59' 23" E a distance of 114.77 ft. to a point;

Thence, leaving Twp. Rd. 38 and with a new line, N 80 degrees 01' 46" W, passing an iron pin set at 49.42 ft., going a total distance of 1136.90 ft. to an iron pin set on the west line of Sec. 1;

Thence with said west line the following two (2) courses:

- 1) N 6 degrees 09' 52" E a distance of 299.92 ft. to an iron pin found;
- 2) N 6 degrees 22' 40" E a distance of 87.09 ft. to the place of beginning, containing 10.000 acres, more or less, and being subject to the right-of-way of Twp. Rd. 38 and all valid easements.

Cited bearings were arbitrarily assigned and are for the determination of angles only.

All iron pins described as being set are 5/8" X 30" with an attached plastic identification cap.

The above description is the result of an actual survey made by Michael P. Berry, Ohio Registered Surveyor No. 6803, from December 7 to December 16, 1999.

Approved - Mathematically Hocking County Engineer's Office

Y hen DATE 12-30-99

Michael P. Berry

TRACT "F"

Being a part of a tract of land last transferred in Vol. 159, Pg. 265, Hocking Co. Official Records, situated in Frac. Lot No. 2 of Sec. 1, Washington Twp., T-13N, R-17W, Hocking Co., Ohio, and being more particularly described as follows:

Beginning, for reference, at an iron pin set on the NW corner of the 6.6942 Ac. tract described in Vol. 176, Pg. 80;

Thence with the west line of Sec. 1 the following Two (2) courses:

- 1) N 4 degrees 56' 03" E a distance of 10.00 ft. to an iron pin found;
- 2) N6 degrees 09' 52" E a distance of 486.17 ft. to an iron pin set, said pin being the principal place of beginning for the tract herein described;

Thence, continuing with said west section line, N 6 degrees 09' 52" E a distance of 324.11 ft. to an iron pin set;

Thence, with a new line, S 80 degrees 01' 46" E, passing an iron pin set at 1087.48 ft., going a total distance of 1136.90 ft. to a point in the center of Twp. Rd. 38;

Thence with the center of said Twp. road the following three (3) courses:

- 1) S 13 degrees 59' 23" E a distance of 48.88 ft. to a point;
- 2) S 16 degrees 16' 54" E a distance of 285.76 ft. to a point;
- 3) S 13 degrees 57' 29" E a distance of 104.19 ft. to a point;

Thence, leaving Twp. Rd 38 and with a new line, N 76 degrees 50' 01" W, passing an iron pin set at 17.00 ft., going a total distance of 1305.93 ft. to the principal place of beginning, containing 10.000 acres, more or less, and being subject to the right-of-way of Twp. Rd. 38 and all valid easements.

Cited bearings were arbitrarily assigned and are for the determination of angles only.

All iron pins described as being set are 5/8" X 30" with an attached plastic identification cap.

The above description is the result of an actual survey made by Michael P. Berry, Ohio Registered Surveyor No. 6803, from December 7 to December 16, 1999.

Michael P. Berry

#6803

орргоved - Mathematically Hocking County Engineer's Office

Y CUFN DATE 12-30-99

TRACT "G"

Being a part of a tract of land last transferred in Vol. 159, Pg. 265, Hocking Co. Official Records, situated in Frac. Lot No. 2 of Sec. 1, Washington Twp., T-13N, R-17W, Hocking Co., Ohio, and being more particularly described as follows:

Beginning, for reference, at an iron pin set on the NW corner of the 6.6942 Ac. tract described in Vol. 176, Pg. 80;

Thence with the west line of Sec. 1 the following two (2) courses:

- 1) N 4 degrees 56' 03" E a distance of 10.00 ft. to an iron pin found;
- 2) N 6 degrees 09' 52" E a distance of 312.10 ft. to an iron pin set, said pin being the principal place of beginning for the tract herein described;

Thence, continuing with said west section line, N 6 degrees 09' 52" E a distance of 174.07 ft. to an iron pin set;

Thence, with a new line, S 76 degrees 50' 01" E, passing an iron pin set at 1288.93 ft., going a total distance of 1305.93 ft. to a point in the center of Twp. Rd. 38;

Thence, with the center of said Twp. road, S 9 degrees 16' 49" E a distance of 102.94 ft. to a point on the east line of Frac. Lot No. 2;

Thence, with said east line and within the right-of-way of Twp. Rd. 38, S 6 degrees 15' 38" W a distance of 100.77 ft. to a point in the center of Twp. Rd. 38;

Thence, with the center of said Twp. road, S 31 degrees 00' 16" W a distance of 163.38 ft. to a point;

Thence, leaving Twp. Rd. 38 and with a new line, N 68 degrees 57' 24" W, passing an iron pin set at 17.00 ft., going a total distance of 1298.34 ft. to the principal place of beginning, containing 8.000 acres, more or less, and being subject to the right-of-way of Twp. Rd. 38 and all valid easements.

Cited bearings were arbitrarily assigned and are for the determination of angles only.

All iron pins described as being set are 5/8" X 30" with an attached plastic identification cap.

The above description is the result of an actual survey made by Michael P. Berry, Ohio Registered Surveyor No. 6803, from December 7 to December 16, 1999.

Approved - Mathematically Hocking County Engineer's Office

BY hand DATE 12-29.99

Michael P. Berry

TRACT "H"

Being a part of a tract of land last transferred in Vol. 159, Pg. 265, Hocking Co. Official Records, situated in Frac. Lot No. 2 of Sec. 1, Washington Twp., T-13N, R-17W, Hocking Co., Ohio, and being more particularly described as follows:

Beginning at an iron pin set on the NW corner of the 6.6942 Ac. tract described in Vol. 176, Pg. 80;

Thence with the west line of Sec. 1 the following two (2) courses:

- 1) N 4 degrees 56' 03" E a distance of 10.00 ft. to an iron pin found,
- 2) N 6 degrees 09' 52" E a distance of 312.10 ft. to an iron pin set;

Thence, with a new line, S 68 degrees 57' 24" E, passing an iron pin set at 1281.34 ft., going a total distance of 1298.34 ft. to a point in the center of Twp. Rd. 38;

Thence with the center of said Twp. road the following five (5) courses:

- 1) S 40 degrees 06' 34" W a distance of 103.69 ft. to a point;
- 2) S 50 degrees 01' 59" W a distance of 70.66 ft. to a point;
- 3) S 58 degrees 53' 49" W a distance of 82.27 ft. to a point;
- 4) S 67 degrees 05' 13" W a distance of 80.96 ft. to a point;
- 5) S 73 degrees 26' 00" W a distance of 134.20 ft. to a point;

Thence, leaving Twp. Rd. 38 and with the north boundary of the previously cited 6.6942 Ac. tract the following five (5) courses:

- 1) N 56 degrees 57' 13" W a distance of 44.08 ft. to an iron pin set;
- 2) N 79 degrees 45' 05" W a distance of 84.27 ft. to an iron pin set;
- 3) N 59 degrees 43' 54" W a distance of 177.13 ft. to an iron pin set;
- 4) N 68 degrees 06' 21" W a distance of 343.77 ft. to an iron pin set;
- 5) N 64 degrees 02' 42" W a distance of 288.83 ft. to the place of beginning, containing 9.060 acres, more or less, and being subject to the right-of-way of Twp. Rd. 38 and all valid easements.

Cited bearings were arbitrarily assigned and are for the determination of angles only.

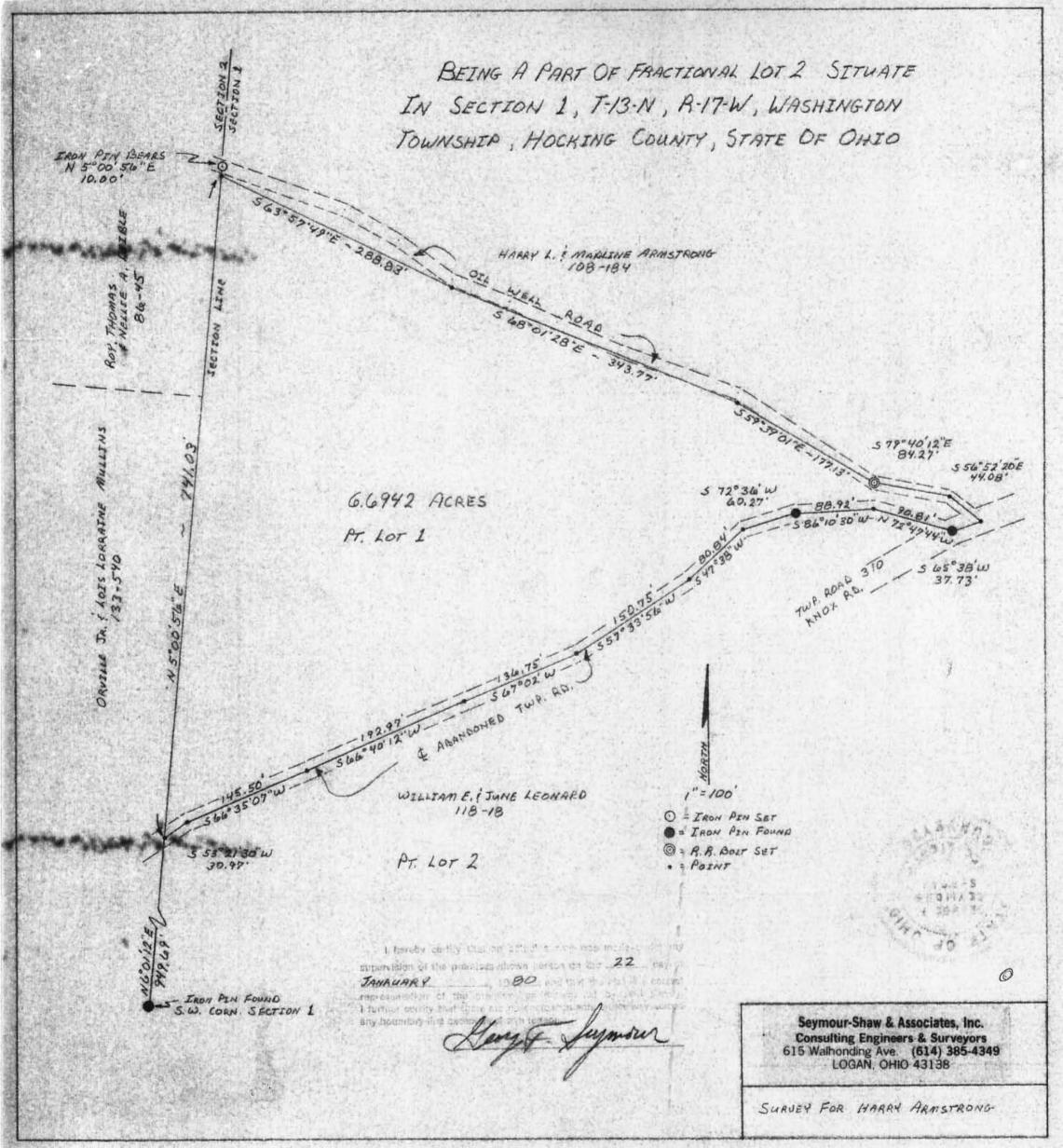
All iron pins described as being set are 5/8" X 30" with an attached plastic identification cap.

The above description is the result of an actual survey made by Michael P. Berry, Ohio Registered Surveyor No. 6803, from December 7 to December 16, 1999.

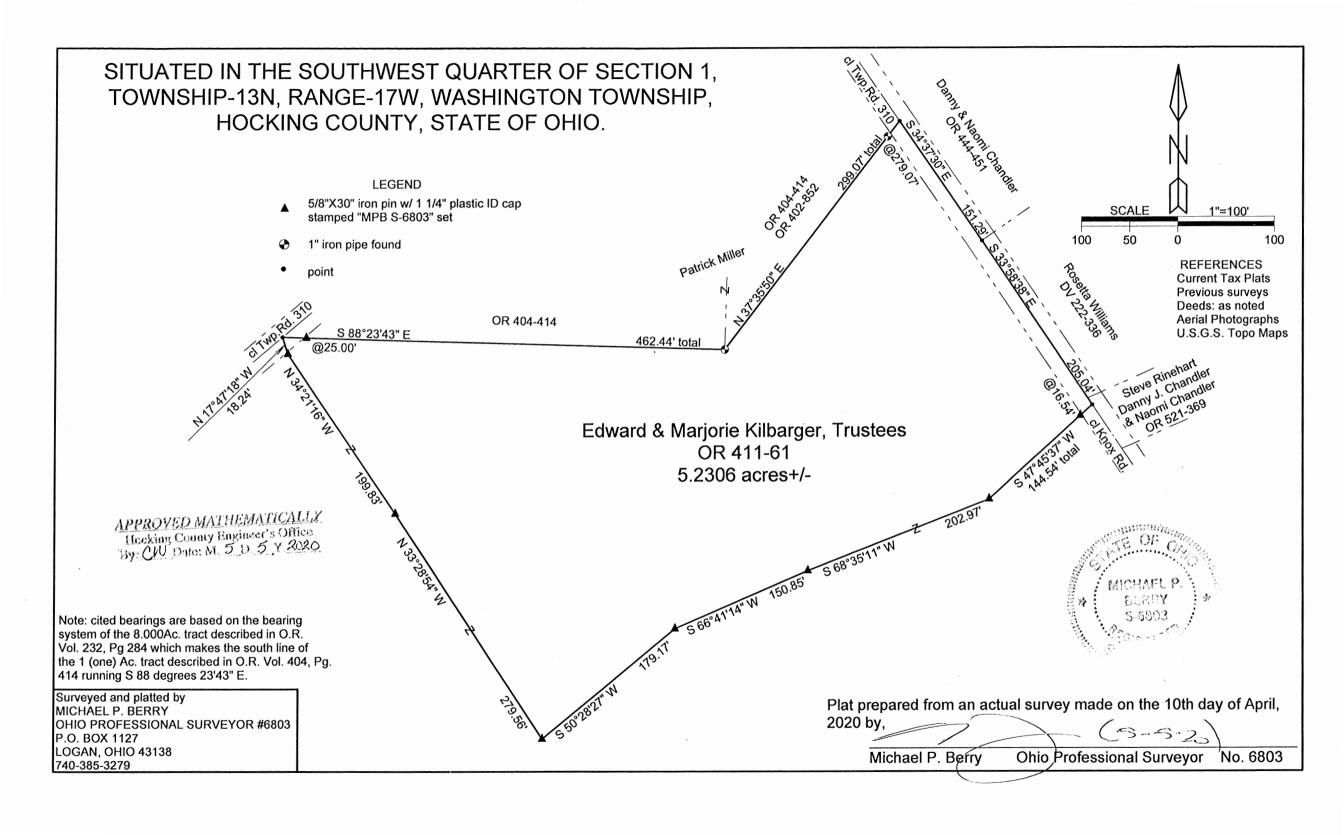
approved - Mathematically Hocking County Engineer's Office

MFN DATE 12-3099

Michael P. Berry



Washington Seymour-Shaw & Associates, Inc. Consulting Engineers & Surveyors WILLIAM R. SHAW, P.E. PHONE 615 WALHONDING AVE. GEORGE F. SEYMOUR, P.S. 614 - 385-4349 LOGAN, OHIO 43138 Description of Survey for Harry Armstrong Being a part of Fractional Lot 2 situate in Section 1, T13N, F17W, Washington Township, Hocking County, State of Ohio, and more particularly described as follows: Beginning at a point in the center of an abandoned township road on the west line of Section 1, T13N, F17W, from which an iron pin found on the southwest corner of said section bears South 6° 01' 12" West a distance of 949.69 Feet; Thence leaving the center of the abandoned township road and with the west line of said section, North 5° 00' 56" East a distance of 741.03 feet to a point said point being referenced by a 5/8" iron pin which bears North 5° 00' 56" East a distance of 10.00 feet; Thence leaving said section line, South 63° 57' 49" East a distance of 288.83 feet to a point; Thence South 68° 01' 28" East a distance of 343.77 feet to a point; Thence South 59° 39' 01" East a distance of 177.13 feet to a railroad bolt set: Thence South 79° 40' 12" East a distance of 84.27 feet to a point: Thence South 56° 52' 20" East a distance of 44.08 feet to a point in the center of Township Foad 310; Thence with the center of Township Toad 310, South 65° 38' West a distance of 37.73 feet to an iron pin found; Thence leaving the center of Township Load 310 and with the center of the abandoned township road the following nine courses: (1) North 72° 47' 44" West a distance of 90.81 Feet to a point, (2) South 86° 10' 30" West a distance of 88.92 feet to an iron pin found; (3) South 72° 36' West a distance of 60.27 feet to a point, (4) South 47° 38' west a distance of 80.84 feet to a point, (5) South 57° 33' 56" West a distance of 150.75 feet to a point, (6) South 67° 02' West a distance of 135.75 feet to a point, (7) South 66° 40' 12" West a distance of 192.97 feet to a point, (8) South 66° 35' 07" West a distance of 145.50 feet to a point, (9) South 53° 21' 30" West a distance of 30.97 Feet to the place of becinning, containing f.6942 acres, more or less, subject to the right of way of Township Foad 310 and all easements of record. The above described tract was surveyed by Leorge F. Seymour, Ohio Registered Surveyor No. 6044, January Leone 7 Approved - Mathematically Hocking County Engineer's Office Dr. Dw 75 Data 2-1-50



DESCRIPTION OF SURVEY FOR PATRICK MILLER

Being a part of the 53.949 Ac. tract described in Vol. 411, Pg. 61, Hocking County Official Records, situated in the SW ¼ of Sec. 1, Washington Twp., T-13N, R-17W, Hocking County, Ohio, and being more particularly described as follows:

Beginning at a point in the center of Twp. Rd. 310 (Knox Rd.), said point being the easternmost corner of the 0.784 Ac. tract described in O.R. Vol. 404, Pg. 414, and O.R. vol. 402, Pg. 852;

Thence with the centerline of said Twp. road the following two (2) courses:

- 1) S 34 degrees 37' 30" E a distance of 151.29 ft. to a point;
- 2) S 33 degrees 58' 38" E a distance of 205.04 ft. to a point;

Thence leaving Twp. Rd. 310 and with new lines the following seven (7) courses:

- 1) S 47 degrees 45' 37" W, passing an iron pin set at 16.54 ft., going a total distance of 144.54 ft. to an iron pin set;
- 2) S 68 degrees 35' 11" W, a distance of 202.97 ft. to an iron pin set;
- 3) S 66 degrees 41' 14" W, a distance of 150.85 ft. to an iron pin set;
- 4) S 50 degrees 28' 27" W, a distance of 179.17 ft. to an iron pin set;
- 5) N 33 degrees 28' 54" W, a distance of 279.56 ft. to an iron pin set;
- 6) N 34 degrees 21' 16" W, a distance of 199.83 ft. to an iron pin set;
- 7) N 17 degrees 47' 18" W, a distance of 18.24 ft. to a point in the center of said Twp. Rd. 310, said point being the western-most corner of the nominal 1 Ac. tract described in O.R. Vol. 404, Pg. 414;

Thence leaving Twp. Rd. 310 and with the south line of said 1 Ac. tract, S 88 degrees 23' 43" E, passing an iron pin set at 25.00 ft., going a total distance of 462.44 ft. to a 1" iron pipe found on the southern-most corner of said 0.784 Ac. tract described in O.R. Vol.404, Pg.414;

Thence, with easterly line of said tract, N 37 degrees 35' 50" E, passing 1" iron pipe found at 279.07 ft., going a total distance of 299.07 ft. to the place of beginning, containing 5.2306 acres, more or less, and being subject to the right-of-way of Twp. Rd. 310 and all valid easements.

Cited bearings are based on the bearing system of the 8.000 Ac. tract described in O.R. Vol. 232, Pg. 284, which makes the south line of the 1 Ac. tract described in O.R. Vol. 404, pg. 414, running S 88 degrees 23' 43" E.

All iron pins described as being set are 5/8" X 30" with a 1 $\frac{1}{4}$ " plastic I.D. cap stamped "M.P.B. S-6803".

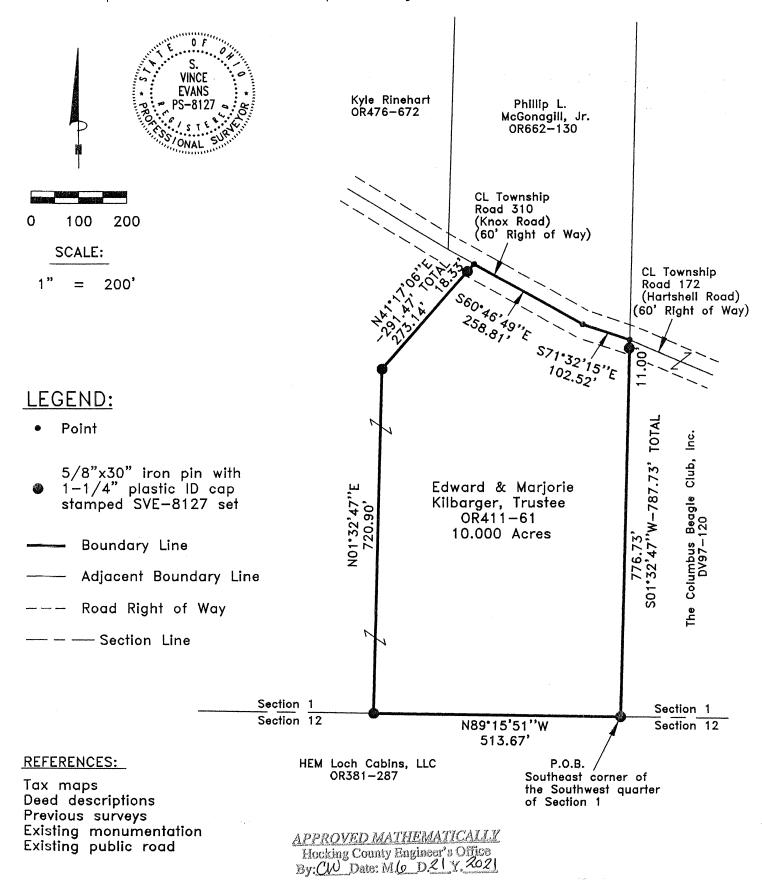
The above description is the result of an actual survey made by Michael P. Berry, Ohio Registered Surveyor No. 6803, on April 10, 2020.

APPROVED MATHEMATICALLY
Hocking County Engineer's Office
By. CW Date: M. 5 D. 5 Y 2020

Michael P. Berry

PLAT OF A 10.000 ACRE TRACT

Situated in Washington Township, Hocking County, Ohio; being part of the east half of the Southwest quarter of Section 1, Township 13, Range 17.



REFERENCE BEARING:

The south line of Section 1 as North 89 degrees 15 minutes 51 seconds West. Bearings are based upon an assumed meridian and are to denote angles only.

CERTIFICATION:

I hereby certify that an actual survey was made under my supervision of the premises shown hereon on the 14th day of June, 2021 and that the plat is a correct representation of the premises as described by said survey.

Registered Surveyor No. 8127

Survey by:

S. Vince Evans Surveying — S. Vince Evans P.S. 8127 64103 Woodgeard Road, Creola, Ohio 45622 Phone (740) 380—3884 FAX (740) 596—5831

SURVEY DESCRIPTION OF A 10.000 ACRE TRACT

Situated in Washington Township, Hocking County, Ohio; being part of the east half of the Southwest quarter of Section 1, Township 13, Range 17; and being more particularly described as follows:

Being part of a tract as described in Volume OR411, Page 61 to Edward and Marjorie Kilbarger, Trustee.

Beginning at a 5/8" iron pin set at the Southeast corner of the Southwest quarter of Section 1;

Thence with the south line of Section 1, North 89 degrees 15 minutes 51 seconds West a distance of 513.67 feet to a 5/8" iron pin set;

Thence North 01 degrees 32 minutes 47 seconds East a distance of 720.90 feet to a 5/8" iron pin set;

Thence North 41 degrees 17 minutes 06 seconds East a distance of 291.47 feet to a Point in the centerline of Township Road 310 (Knox Road)(60' Right of Way), passing a 5/8" iron pin set at a distance of 273.14 feet;

Thence with the centerline of Township Road 310 (Knox Road), South 60 degrees 46 minutes 49 seconds East a distance of 258.81 feet to a Point;

Thence with the centerline of Township Road 310 (Knox Road), South 71 degrees 32 minutes 15 seconds East a distance of 102.52 feet to a Point on the east line of the Southwest quarter of Section 1;

Thence with the east line of the Southwest quarter of Section 1, South 01 degrees 32 minutes 47 seconds West a distance of 787.73 feet, passing a 5/8" iron pin set at a distance of 11.00 feet, to the point of beginning and containing 10.000 acres, more or less, subject to any public or private easements of record.

The above 10.000 acre survey was based upon information obtained from tax maps, deed descriptions, previous surveys, existing monumentation, and an existing public road. The reference bearing for this survey is the south line of Section 1 as North 89 degrees 15 minutes 51 seconds West. Bearings are based upon an assumed meridian and are to denote angles only.

All iron pins set by this survey are 5/8" by 30" and are capped by a 1-1/4" plastic identification cap stamped "SVE-8127".

The above described property was surveyed by S. Vince Evans, Ohio Registered Surveyor No. 8127, on June 14, 2021.

S. Vince Evans, P. S. 8127

Survey by: S. Vince Evans Surveying S. Vince Evans, P. S. 8127 64103 Woodgeard Road Creola, Ohio 45622 Phone (740) 380-3884

FAX (740) 596-5831

APPROVED MATHEMATICALLY
Hocking County Engineer's Office
By: CW Date: M.Q. D.21 Y.2021