

DESCRIPTION OF SURVEY FOR COATNEY-STOUFFER VENTURES, LLC.

TRACT "A":

Being a part of the tract of land described in Vol. 407, Pg. 502, Hocking Co. Official Records, situated in the NW ¼ of Sec. 6, Washington Twp., T-13N, R-17W, and in part of the NE ¼ of Sec. 25, Laurel Twp., T-12N, R-18W, Hocking Co. Ohio, and being more particularly described as follows:

Beginning at 5/8" iron pin found on the SE corner of said NE ¼ of Sec. 25;

Thence, with the south line of said NE ¹/₄, N 79 degrees 33' 04" W, passing a 5/8" iron pin found at 139.19 ft., going a total distance of 164.91 ft. to a point in the center of Twp. Rd. 59 (Krinn-Unger-Keck Rd.);

Thence with previously surveyed lines along the approximate centerline of Twp. Rd. 59 the following two courses:

- 1) N 42 degrees 52' 07" E a distance of 273.27 ft. to a point;
- 2) N 57 degrees 32' 11" E, passing a point on the west line of Sec. 6 at 27.67 ft., going a total distance of 138.40 ft. to a point;

Thence, leaving Twp. Rd. 59 and with a new line, S 35 degrees 43' 40" E, passing an iron pin set at 17.31 ft., going a total distance of 454.64 ft. to a 5/8" iron pin found with a 1 ¹/₄" plastic I.D. cap stamped "S-4027", said pin being the SE corner of the 4.4243 Ac. tract of which this survey is a part;

Thence, with the south line of said 4.4243 Ac. tract, N 80 degrees 57' 34" W a distance of 411.09 ft. to the place of beginning, containing 0.4943 acre in Sec. 25, Laurel Twp. and 1.7537 acres in Sec. 6, Washington Twp., making a total of 2.2480 acres, more or less, and being subject to the right-of-way of Twp. Rd. 59 and all valid easements.

Cited bearings are based on the bearing system of the 8.000 Ac. tract described in O.R. Vol. 185, Pg. 54.

All iron pins described as being set are 5/8" X 30" with a 1 ¹/₄" plastic I.D. cap stamped "M.P.B. S-6803".

The above description is the result of an actual survey made by Michael P. Berry, Ohio Registered Surveyor No. 6803, on July 9, 2009.

APPROVED MATHEMATICALLY Hocking County Engineer's Office By: ω Date: M 07 D. 22 Y. 2009.

7-22-021 Michael P. Berry #6803

DESCRIPTION OF SURVEY FOR COATNEY-STOUFFER VENTURES, LLC.

TRACT "B":

Being a part of the 4.4243 Ac. tract described in O.R. Vol. 407, Pg. 502, Hocking Co. Official Records, situated in the NW ¼ of Sec. 6, Washington Twp., T-13N, R-17W, Hocking Co., Ohio, and being more particularly described as follows:

Beginning at a 5/8" iron pin with a 1 ¹/₄" plastic I.D. cap stamped "S-4027" found on the SE corner of said 4.4243 Ac. tract;

Thence, with a new line, N 35 degrees 43' 40" W, passing an iron pins set at 437.33 ft., going a total distance of 454.64 ft. to a point in the center of Twp. Rd. 59 (Krinn-Unger-Keck Rd.);

Thence with the centerline of said Twp. road the following three (3) courses:

1) N 57 degrees 32' 11" E a distance of 16.89 ft. to a point;

2) N 62 degrees 12' 04" E a distance of 199.51 ft. to a point;

3) N 64 degrees 25' 30" E a distance of 200.79 ft. to a point;

Thence leaving Twp. Rd. 59 and with the east line of said 4.4243 Ac. tract, S 10 degrees 47' 46" W, passing a 5/8" iron pin found at 17.95 ft., going a total distance of 567.92 ft. to the place of beginning, containing 2.1763 acres, more or less, and being subject to all valid easements.

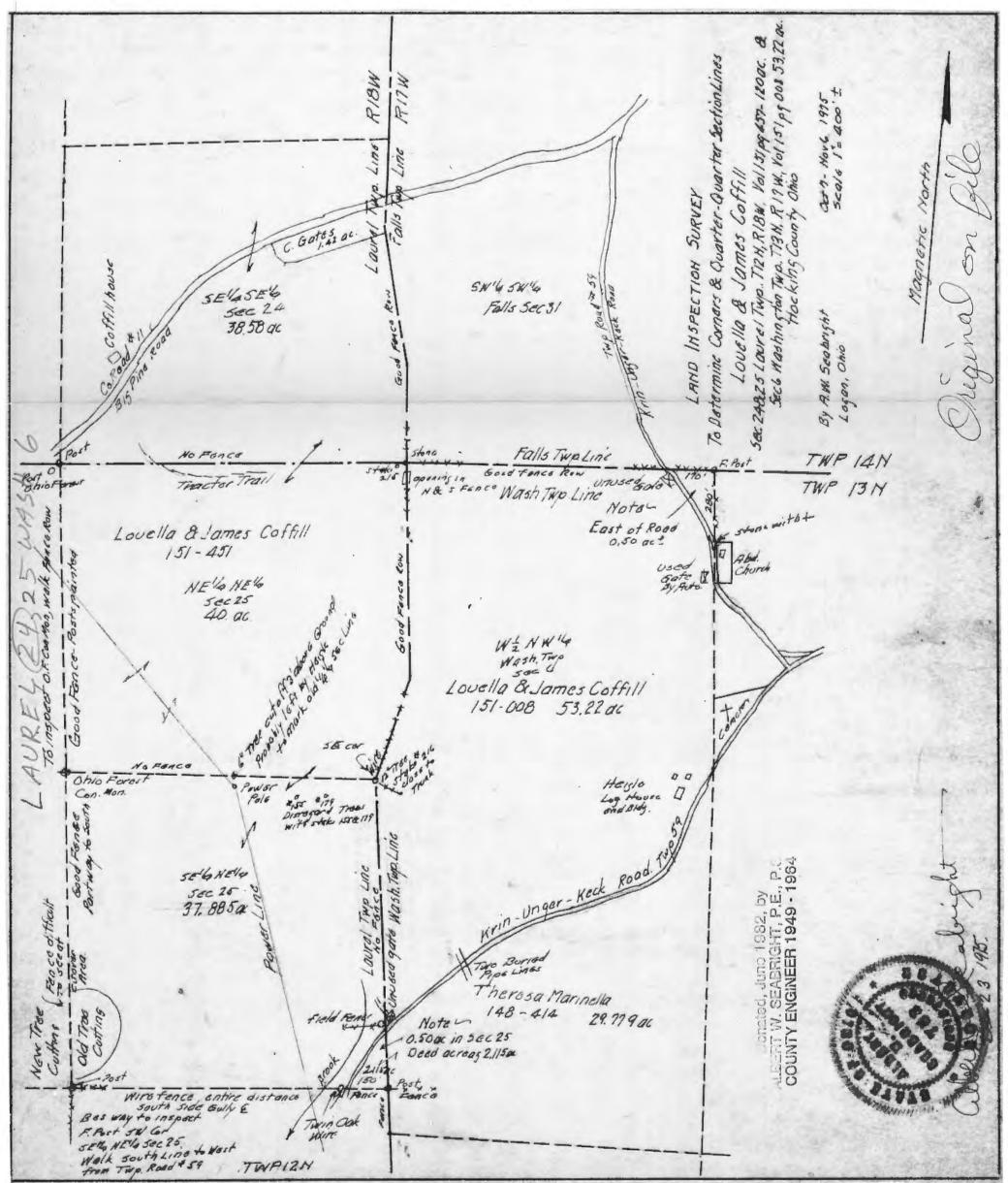
Cited bearings are based on the bearing system of the 8.000 Ac. tract described in O.R. Vol. 185, Pg. 54.

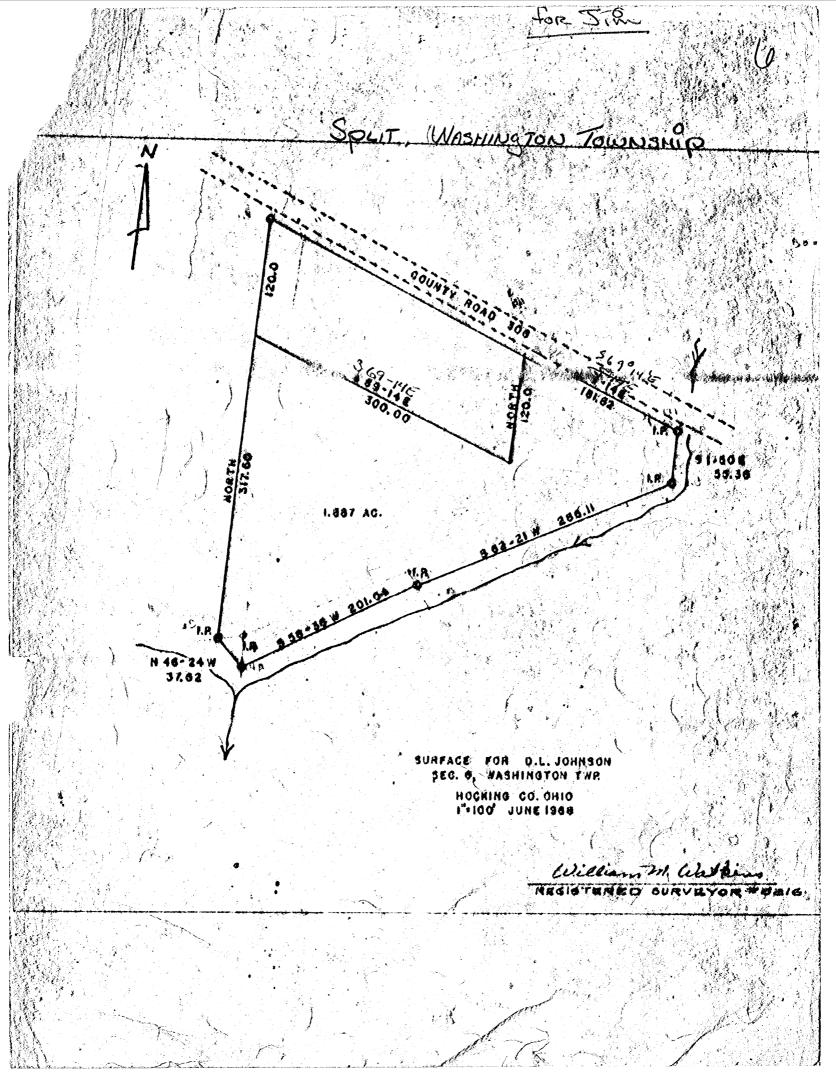
All iron pins described as being set are 5/8" X 30" with a 1 ¹/₄" plastic I.D. cap stamped "M.P.B. S-6803".

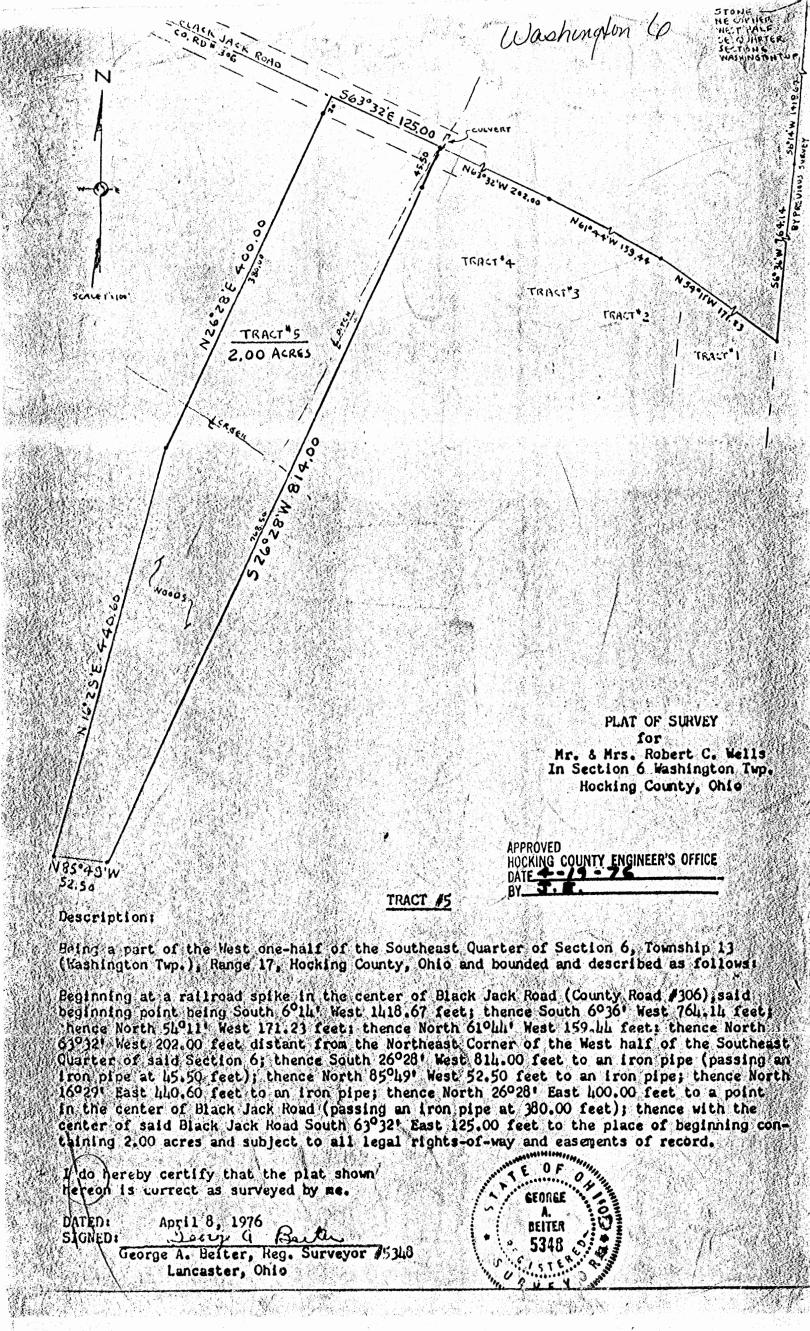
The above description is the result of an actual survey made by Michael P. Berry, Ohio Registered Surveyor No. 6803, on July 9, 2009.

APPROVED MATHEMATICALLY Hocking County Engineer's Office By: WB Date: M Q7 D. 22 Y. 2009.

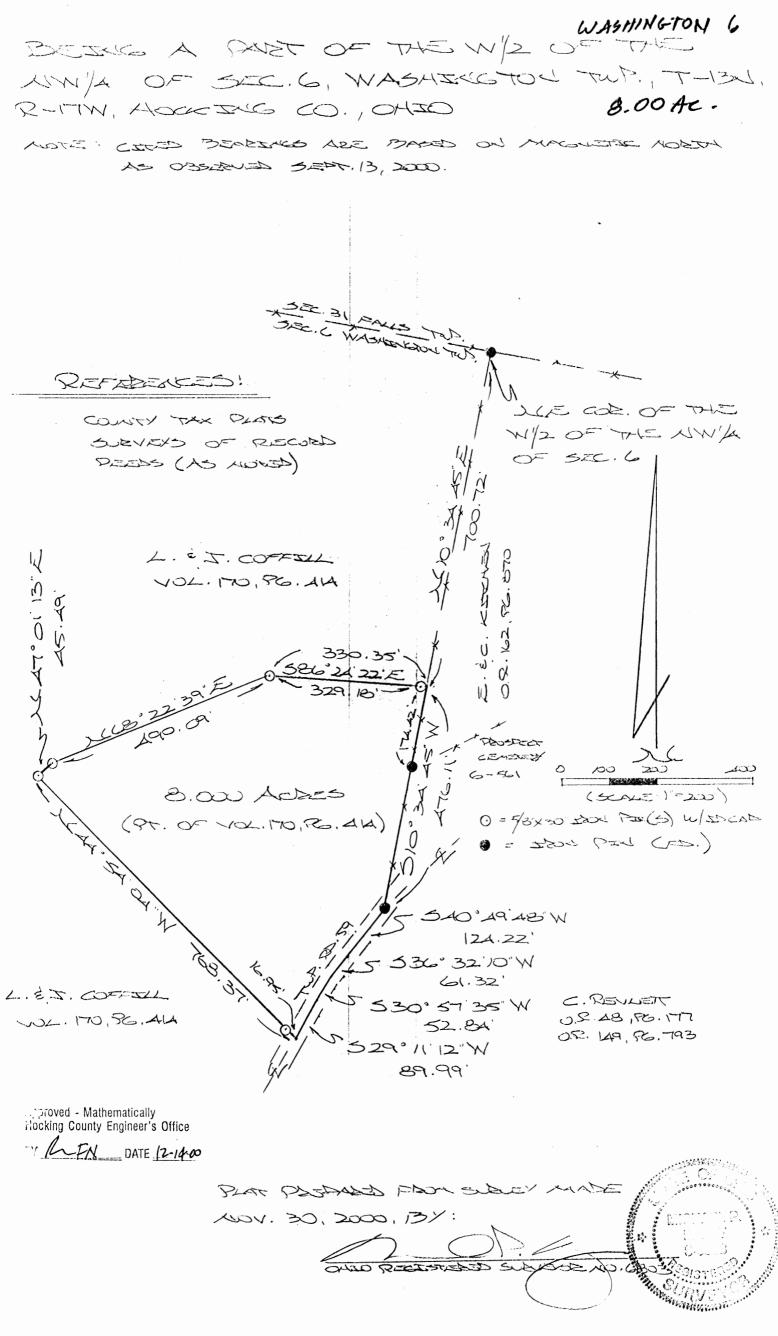
190,22,091 Michael P. Berry #6803







S.A. ... Startes



DESCRIPTION OF SURVEY FOR MR. & MRS. JAMES COFFILL

Being a part of a tract of land described in Vol. 170, Pg. 414, Hocking Co. Deed Records, situated in the W 1/2 of the NW 1/4 of Sec. 6, Washington Twp., T-13N, R-17W, Hocking Co., Ohio, and being more particularly described as follows:

Beginning at a point on the east line of the W 1/2 of the NW 1/4 from which an iron pin found on the NE corner of said W 1/2 bears N 10 degrees 34' 45" E a distance of 700.72 ft.;

Thence, continuing with said east line, S 10 degrees 34' 45" W, passing an iron pin found at 174.42 ft., going a total distance of 476.11 ft. to an iron pin found in the center of Twp. Rd. No. 59;

Thence with the center of said Twp. road the following four (4) courses:

1) S 40 degrees 49' 48" W a distance of 124.22 ft. to a point;

2) S 36 degrees 32' 10" W a distance of 61.32 ft. to a point;

3) S 30 degrees 57' 35" W a distance of 52.84 ft. to a point;

4) S 29 degrees 11' 12" W a distance of 89.99 ft. to a point;

Thence leaving Twp. Rd. 59 and with new lines the following four (4) courses:

1) N 44 degrees 54' 04" W, passing an iron pin set at 16.95 ft., going a total distance of 768.37 ft. to an iron pin set;

2) N 47 degrees 01' 13" E a distance of 45.49 ft. to an iron pin set;

3) N 68 degrees 22' 39" E a distance of 490.09 ft. to an iron pin set;

4) S 86 degrees 24' 22" E, passing an iron pin set at 329.18 ft., going a total distance of 330.35 ft. to the place of beginning, containing 8.000 acres, more or less, and being subject to the right-of-way of Twp. Rd. No. 59 and all valid easements.

Cited bearings are based on magnetic North as observed September 13, 2000.

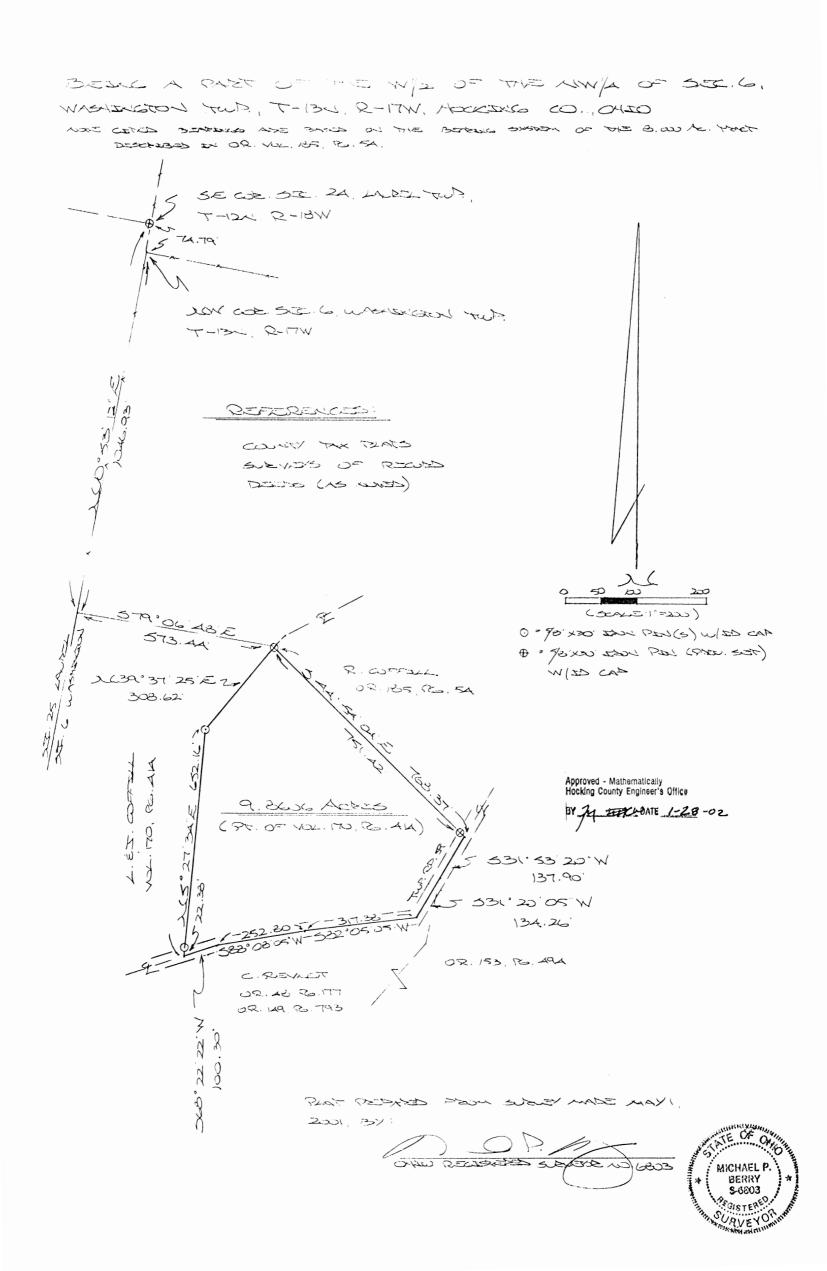
All iron pins described as being set are 5/8" X 30" with an attached plastic identification cap.

The above description is the result of an actual survey made by Michael P. Berry, Ohio Registered Surveyor No. 6803, on November 30, 2000.

oved - Mainematically locking County Engineer's Office MFN DATE 12-140

Michael P. Berry **∉6803**

Washington Sec. G 7.8606 AC



DESCRIPTION OF 9.8606 AC. TRACT

Being a part of the tract of land last transferred in Vol. 170, Pg. 414, Hocking Co. Deed Records, situated in the W 1/2 of the NW 1/4 of Sec. 6, Washington Twp., T-13N, R-17W, Hocking Co., Ohio, and being more particularly described as follows:

Beginning, for reference, at a point on the NW corner of said Sec. 6, said point being referenced by an iron pin previously set on the SE corner of Sec. 24, Laurel Twp., bears N 10 degrees 53' 12" E a distance of 74.79 ft.;

Thence, with said west section line, S 10 degrees 53' 12" W a distance of 1046.93 ft. to a point;

Thence S 79 degrees 06' 48" E a distance of 573.44 ft. to an iron pin previously set on the northwesterly corner of the 8.000 Ac. tract described in O.R. Vol. 185, Pg. 54, said pin being the principal place of beginning for the tract herein described;

Thence, with the westerly line of said 8.000 Ac. tract, S 44 degrees 54' 04" E, passing an iron pin previously set at 751.42 ft., going a total distance of 768.37 ft. to a point in the center of Twp. Rd. No. 59;

Thence with the approximate centerline of said Twp. road and along the northerly lines of tracts described in O.R. Vol. 153, Pg. 494 and O.R. Vol. 149, Pg. 793, the following five (5) courses:

1) S 31 degrees 53' 20" W a distance of 137.90 ft. to a point;

2) S 31 degrees 20' 05" W a distance of 134.26 ft. to a point;

3) S 82 degrees 05' 05" W a distance of 317.38 ft. to a point;

4) S 83 degrees 08' 05" W a distance of 252.80 ft. to a point;

5) S 68 degrees 22' 22" W a distance 100.30 ft. to a point;

Thence leaving Twp. Rd. No. 59 and with new lines the following two (2) courses:

1) N 5 degrees 27' 34" E, passing an iron pin set at 22.38 ft., going a total distance of 652.16 ft. to an iron pin set;

2) N 39 degrees 37' 25" E a distance of 308.62 ft. to the principal place of beginning, containing 9.8606 acres, more or less, and being subject to the right-of-way of Twp. Rd. No. 59 and all valid easements.

Cited bearings are based on the bearing system of the 8.000 Ac. tract described in O.R. Vol. 185, Pg. 54.

All iron pins described as being set or previously set are 5/8" X 30" with an attached plastic identification cap.

The above description is the result of an actual survey made by Michael P. Berry, Ohio Registered Surveyor No. 6803, on May 1, 2001.

Approved - Mathematically Hocking County Engineer's Office

(u DATE 1-29-02

Michael P. Berry #6803

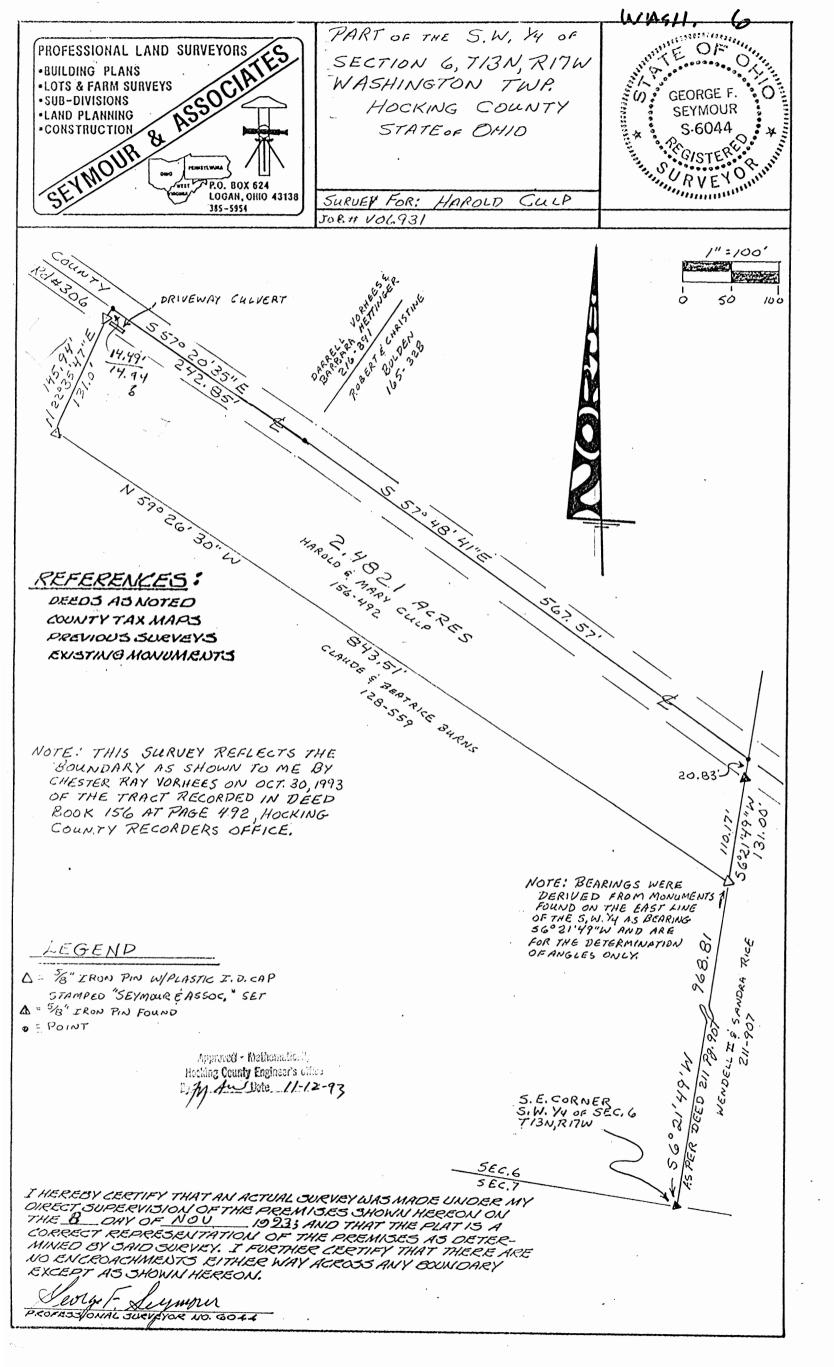


EXHIBIT "A"

Being all of the tract of land that is now or formerly in the name of Harold and Mary Culp as recorded in Deed Book 156 at page 492, Hocking County Recorder's Office, said tract being part of the southwest quarter of Section 6, T13N, R17W, Washington Township, Hocking County, State of Ohio and being more particularly described as follows:

Beginning at a 5/8" iron pin with a plastic identification cap set on the most southerly corner of the 2 acre tract recorded in Deed Book 156 at page 492 and on the east line of the southwest quarter of Section 6 from which a 5/8" iron pin found on the southeast corner of the southwest quarter of said section bears, South 06 degrees 21 minutes 49 seconds West a distance of 968.81 feet as per Deed Book 211 at page 907;

Thence leaving the east line of the southwest quarter and along the southwesterly line of the 2 acre tract, North 59 degrees 26 minutes 30 seconds West a distance of 843.51 feet to a 5/8" iron pin with a plastic identification cap set on the most westerly corner of said 2 acre tract;

Thence along the northwesterly line of said 2 acre tract, North 22 degrees 35 minutes 47 seconds East, passing through a 5/8" iron pin with a plastic identification cap set near the west end of a driveway culvert at 131.00 feet, going a total distance of 145.94 feet to a point being the most northerly corner of said 2 acre tract and in the center of County Road No. 306;

Thence along the center of said road and the northeasterly line of said 2 acre tract the following two courses:

- South 57 degrees 20 minutes 35 seconds East a distance of 242.85 feet to a point, and;
- [2] South 57 degrees 48 minutes 41 seconds East a distance of 567.57 feet to a point being the northeasterly corner of said 2 acre tract and on the east line of the southwest quarter of Section 6;

Thence along the east line of said 2 acre tract and the east line of the southwest quarter, South 06 degrees 21 minutes 49 seconds West, passing through a 5/8" iron pin found at 20.83 feet, going a total distance of 131.00 feet to the place of beginning, containing 2.4821 acres, more or less, and subject to the right of way of County Road No. 306 and all easements of record.

All 5/8" iron pins with plastic identification caps set are stamped "Seymour & Associates".

The bearings used in the above described tract were derived from monuments found on the east line of the southwest quarter as bearing South 06 degrees 21 minutes 49 seconds West and are for the determination of angles only.

This survey reflects the original tract intended to be conveyed and attested to by the original grantor, Chester Ray Vorhees on October 30, 1993 and recorded in Deed Book 156 at page 492, Hocking County Recorder's Office.

The above described tract was surveyed by George F. Seymour, Ohio Professional Surveyor No. 6044, November 8, 1993.

Approved + Nathematically Hocking County Engineer's Clics MAW Outer 11-12-9-3

WASHINGTON 6 2-0339AL; BRIGG A PART OF THE E/2 OF THE SW/A OF SEC. G. WASHERIGTON TWP., T-13U, R-17W, ADOKSIG CO 0-130

MORE: CERED BEARINGS ARE BASED ON THE EAST LIVE OF THE SW/A OF SEC. 6 AS BANKERS 56° ZI'A9"W.

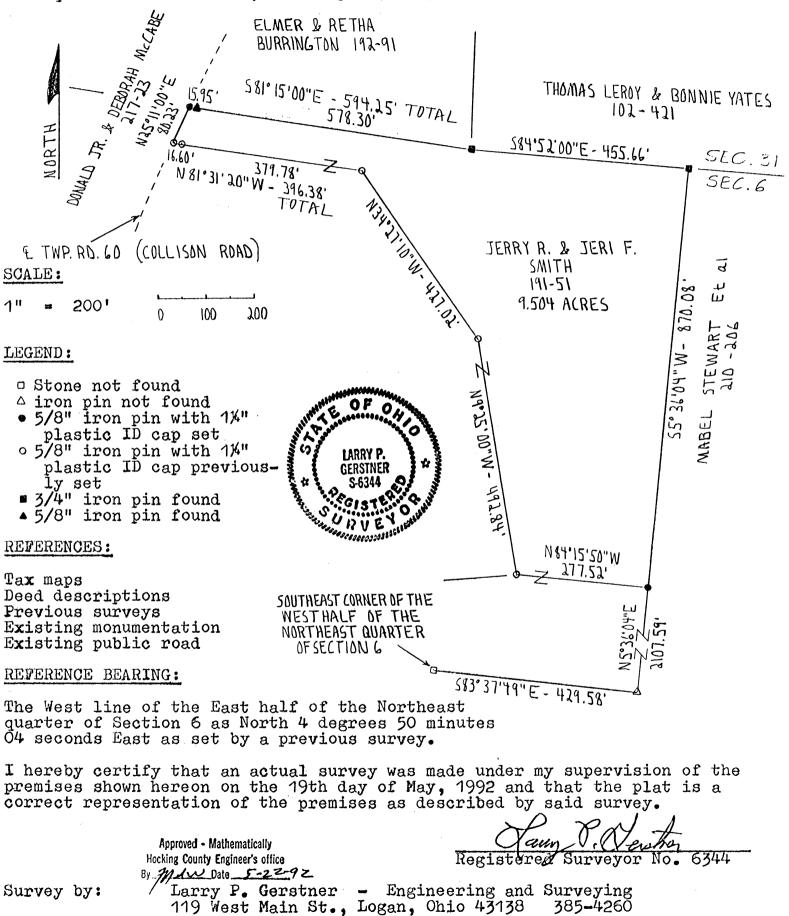
D. YUSIVEES & B. MERICER VOL. 216, 56. 291 and of ×... No リント 3/ 5.8.5 DS (streak, Lacobard DA (... 13. None of the state of th AR SE REC. BOLDEN MM Val. 165, 56. 328 AJATXO ろうてしていている (2.0339 x , 5 , 5 , 6 , 1) ALC X SZ AN ION W Y. E'-7. H g CUXA 20. 402 TATIN Rep. K. Stall Ĵ. 2083 C. EB. BUEUS Š VOL. 128, 96,559 ñ S (JP(F) BEAKS N65" 59' 19"E 50 100 200 0.15 FT. FEDRI COR.) (SCALE: 1"=100) () = /2" DEON PEN (S) W/ ID CAD • - 3200 PEN (FD.) REFERENCES: Approved - Mathematically - On ky CONTY TX PLATS Hocking County Engineer's office By C. F.N. Liste 8-1-9 4 SLEVERS OF RECORD X Must HAVE A PROPER DECINNIAG Point + Description Prior To Transfer. DEEDS (AS MOTED) TE OF PLAT SESPARED FROM SURJEY MICHAEL P MODE JULY B, 1994, BY: Ī≯ BERRY S-6803 90 ろし URVEY P ONTO RECOSTATED SURVEYOR NO 6803

PLAT OF 9.504 ACRE TRACT FOR BRENT SMITH

WASHINGTON 6

9.50 4AL

Situated in Washington Township, Hocking County, Ohio; being part of the Northeast quarter of Section 6, Township 13, Range 17.



SURVEY DESCRIPTION OF 9.504 ACRE TRACT FOR BRENT SMITH

Situated in Washington Township, Hocking County, Ohio; being part of the Northeast quarter of Section 6, Township 13, Range 17; and being more particularly described as follows:

Commencing for reference at a stone not found at the Southeast corner of the West half of the Northeast quarter of Section 6; thence South 83 degrees 37 minutes 49 seconds East a distance of 429.58 feet to an iron pin not found; thence North 5 degrees 36 minutes 04 seconds East a distance of 2107.59 feet to a 5/8" iron pin set and being the point of Beginning of the tract of land to be described;

thence North 84 degrees 15 minutes 50 seconds West a distance of 277.52 feet to a 5/8" iron pin previously set;

thence North 9 degrees 25 minutes 00 seconds West a distance of 492.84 feet to a 5/8" iron pin previously set;

thence North 34 degrees 27 minutes 10 seconds West a distance of 427.02 feet to a 5/8" iron pin previously set;

thence North 81 degrees 31 minutes 20 seconds West a distance of 396.38 feet to a 5/8" iron pin previously set in the center of Township Road 60, Collison Road, and passing a 5/8" iron pin previously set at a distance of 379.78 feet;

thence with the center of said Township Road 60 North 25 degrees 11 minutes 00 seconds East a distance of 80.23 feet to a 5/8" iron pin set on the North line of Section 6;

thence leaving the center of said Township Road 60 and with the North line of Section 6 South 81 degrees 15 minutes 00 seconds East a distance of 594.25 feet to a 3/4" iron pin found and passing a 5/8" iron pin found at a distance of 15.95 feet;

thence continuing with the North line of Section 6 South 84 degrees 52 minutes 00 seconds East a distance of 455.66 feet to a 3/4" iron pin found;

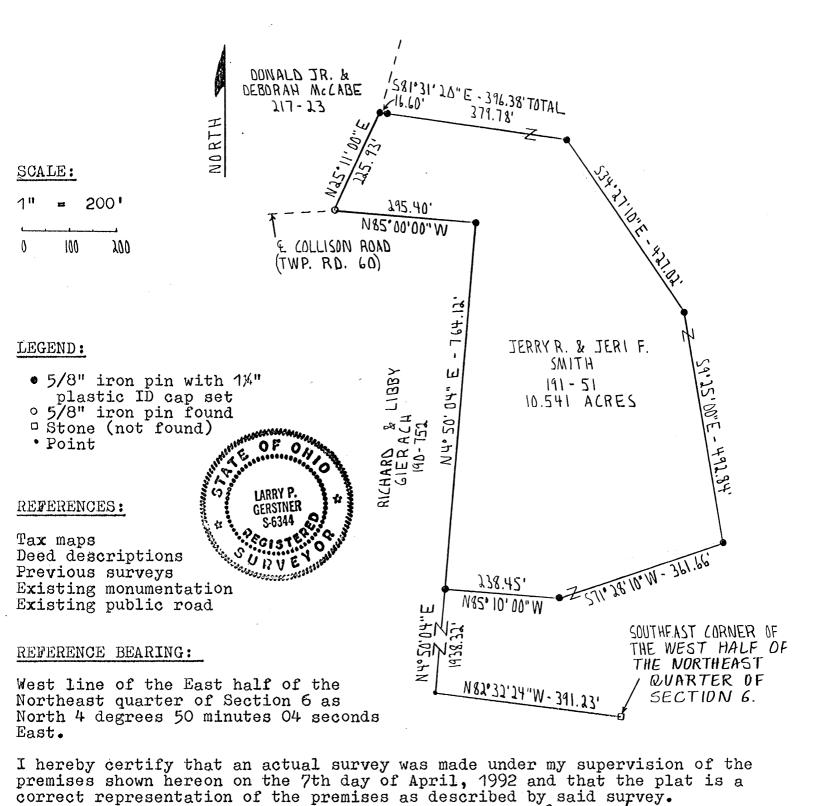
thence leaving the North line of Section 6 South 5 degrees 36 minutes 04 seconds West a distance of 870.08 feet to the point of beginning containing 9.504 acres more or less, subject to the public easement of said Township Road 60 and any private easements of record.

The above 9.504 acre survey is intended to describe part of a 58.909 acre tract as deeded to Jerry R. and Jeri F. Smith, deed reference Volume 191, Page 51, Hocking County Recorder's Office. This survey was based upon information obtained from tax maps, deed descriptions, previous surveys, existing monumentation, and an existing public road. The reference bearing for this survey is the West line of the East half of the Northeast quarter of Section 6 as North 4 degrees 50 minutes 04 seconds East as set by a previous survey. All iron pins set by this survey or previously set are capped by a 1-1/4" plastic identification cap. The above described property was surveyed by Larry P. Gerstner, Ohio Registered Surveyor No. 6344, on May 19, 1992.

ANT Constant Constant 18 ARRY P

Yany Approved - Mathematically Hocking County Engineer's office By 1 AW Date 5-22-92

Larry P. Gerstner - Engineering and Surveying 119 West Main Street, Logan, Ohio 43138 385-4260 PLAT OF 10.541 ACRE TRACT FOR JERRY AND JERI SMITH *IO.541 ACRE TRACT FOR JERRY AND JERI SMITH IO.541 AL.* Situated in Washington Township, Hocking County, Ohio; being part of the Northeast guarter of Section 6, Township 13, Range 17.



Approved - Mathematically Hocking County Engineer's office By R. C. Date A-10-92

Registered Surveyor No. 6344

Survey by:

Larry P. Gerstner - Engineering and Surveying 119 West Main St., Logan, Ohio 43138 385-4260

SURVEY DESCRIPTION OF 10.541 ACRE TRACT FOR JERRY AND JERI SMITH

Situated in Washington Township, Hocking County, Ohio; being part of the Northeast quarter of Section 6, Township 13, Range 17; and being more particularly described as follows:

Commencing for reference at a stone not found at the Southeast corner of the West half of the Northeast guarter of Section 6; thence North 82 degrees 32 minutes 24 seconds West a distance of 391.23 feet to a point; thence North 4 degrees 50 minutes 04 seconds East a distance of 1938.32 feet to a 5/8" iron pin set and being the point of Beginning of the tract of land to be described;

thence continuing North 4 degrees 50 minutes 04 seconds East a distance of 764.12 feet to a 5/8" iron pin set;

thence North 85 degrees 00 minutes 00 seconds West a distance of 295.40 feet to a 5/8" iron pin found;

thence with the center of Township Road 60. Collison Road, North 25 degrees 11 minutes 00 seconds East a distance of 225.93 feet to a 5/8" iron pin set;

thence leaving the center of said Township Road 60 South 81 degrees 31 minutes 20 seconds East a distance of 396.38 feet to a 5/8" iron pin set and passing a 5/8" iron pin set at a distance of 16.60 feet;

thence South 34 degrees 27 minutes 10 seconds East a distance of 427.02 feet to a 5/8" iron pin set;

thence South 9 degrees 25 minutes 00 seconds East a distance of 492.84 feet to a 5/8" iron pin set;

thence South 71 degrees 28 minutes 10 seconds West a distance of 361.66 feet to a 5/8" iron pin set;

thence North 85 degrees 10 minutes 00 seconds West a distance of 238.45 feet to the point of beginning containing 10.541 acres more or less, subject to the public easement of said Township Road 60 and any private easements of record.

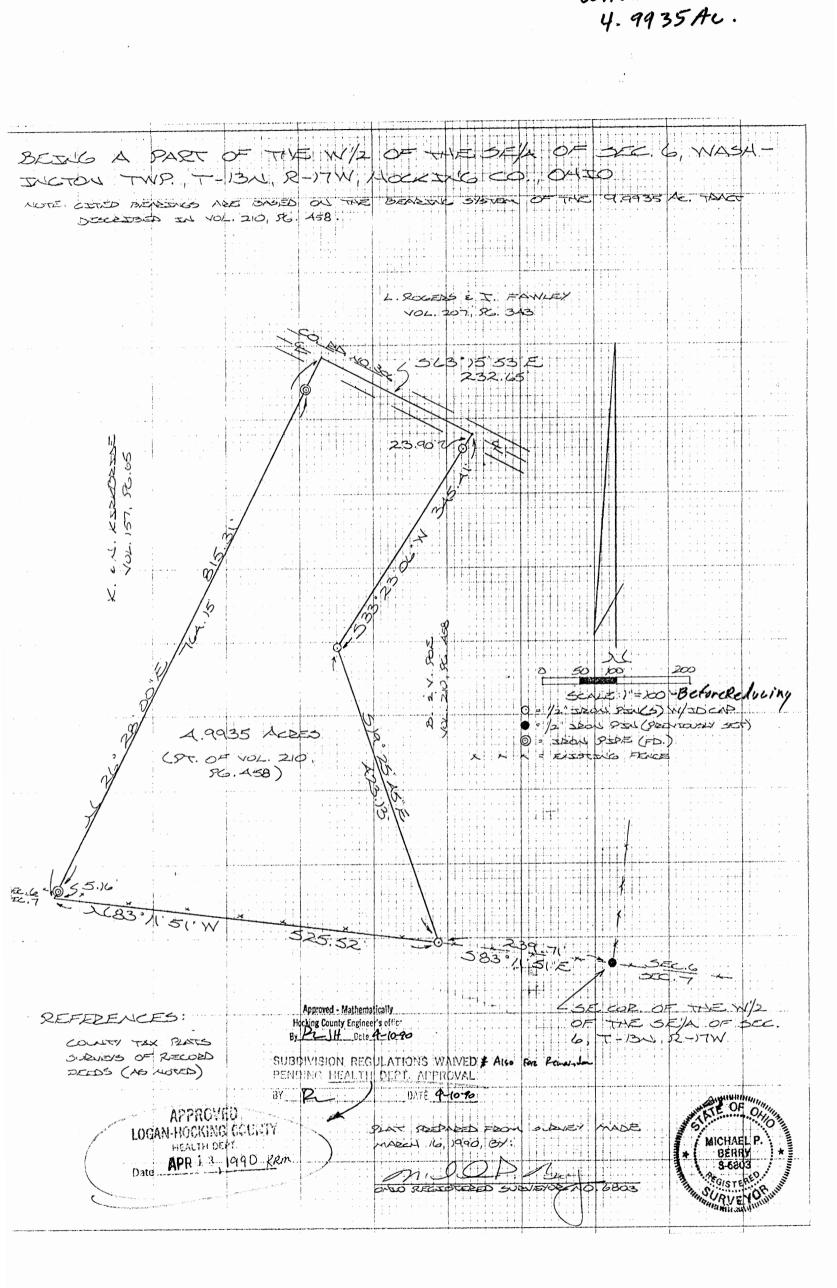
The above 10.541 acre survey is intended to describe part of a 58.909 acre tract as deeded to Jerry R. and Jeri F. Smith, deed reference Volume 191, Page 51, Hocking County Recorder's Office. This survey was based upon information obtained from tax maps. deed descriptions, previous surveys, existing monumentation, and an existing public road. The reference bearing for this survey is the West line of the East half of the Northeast quarter of Section 6 as North 4 degrees 50 minutes 04 seconds East as set by a previous survey. All iron pins set by this survey are capped by a 1-1/4'' plastic identification cap. The above described property was surveyed by Larry P. Gerstner, Ohio Registered Surveyor No. 6344, on April 7, 1992.

A Cost LARRY P. GERSTNER VE Statistic

Approved - Mathematically Hocking County Engineer's office By Pilo Date 4-1092

Jany Pri

Survey by: Larry P. Gerstner - Engineering and Surveying 119 West Main Street, Logan, Ohio 43138 385-4260



WASHINGTON 6

DESCRIPTION OF SURVEY FOR MR. CLIFFORD DIXON

Being a part of a tract of land last transferred in Vol. 210, Pg. 458, Hocking Co. Deed Records, situated in the W¹₂ of the SE¹₄ of Sec. 6, Washington Twp., T-13N, R-17W, Hocking Co., Ohio, and being more particularly described as follows:

Beginning at an iron pin set on the south line of said Sec. 6, said pin being referenced by an iron pin set on the SE corner of said W_2^1 of the SE¹, which bears S 83⁰ 11' 51" E a distance of 239.71 ft.;

Thence, with said south section line, N 83° 11' 51" W a distance of 525.52 ft. to a point;

Thence, leaving said section line and with the east line of a 2.00 acre tract described in Vol. 157, Pg. 65, N 26° 28' 00" E, passing iron pipes found at 5.16 ft. and 769.31 ft., going a total distance of 815.31 ft. to a point in the center of < \circ . Rd. No. 306;

Thence, with the center of said twp, road, S 63° 15' 53" E a distance of 232.65 ft. to a point;

Thence, leaving Twp Rd. 306 and with a new line, S 33° 23' 06" W, passing an iron pin set at 23.90 ft., going a total distance of 345.41 ft. to an iron pin set;

Thence S 19° 25' 45" E a distance of 423.13 ft. to the place of beginning, containing 4.9935 acres, more or less, and being subject to the right-of-way of \subset O. Rd. No. 306 and all valid easements.

Cited bearings are based on the bearing system of the 9.9935 acre tract described in Vol. 210, Pg. 458.

All iron pins described as being set are $1/2" \ge 30"$ with an attached plastic identification cap.

The above description is the result of an actual survey made by Michael P. Berry, Ohio Registered Surveyor No. 6803, on March 16, 1990.

Miller Berr #6803

Approved - Mathematically Hocking County Engineer's office By PL J H ______Dato 4-10-70

SUBDIVISION REGULATIONS WAIVED * Also For pominda PENDING HEALTH DEPT. APPROVAL DATE 4-10-90

BEINC A PART OF THE W/2 OF THE SE/A OF SEC. 6. WASHINGTON TWP, T-13N, R-MW, HOCKING CO, OHIO DE ANGLES ONL ERSES FAMILEY X. E.B. MARCUN VOL 207, 86. 343 VOL. 203, R. 334 -9/ 543°15'53'E 281.28 1+769.32 559°56'00'E 123.70" 554.07 04 E 126.39 # 27.82 9.9935 Acres (PT. 0= VOL)30, PG. 84) 0 50 700 scheet too Reduced Lopy SI O = 1/2" JEON PIN (3) W/JO CAT @ = IRON PIPE (FD.) 32 x = EXISTING FENCE REFERENCES 0 COUNTY TAX PLATS SURVEYS OF RECORD DEEDS (AS NOTED) 9 × 10-5 + 5.16 9935 2(83°/1'51"W E OF 765.23 MICHAEL P. SEC.C SERRY Approved - Mathematically S-6803 Hocking County Engineer's office By CLC Date 4-21-89 SE COR. OF THE W/2 OF PLAT DEPAZED FRONC SUBVEY HADE GISTER THE SELA OF SEC. 6. APETL 12, 1989, BY: URVEY! T-1311, R-17W M. Q. Q. P M. +/ ONSO RECISTERED SULVEYOR N. LOOS

DESCRIPTION OF SURVEY FOR MR. ROBERT WELLS

Being a part of a tract of land last transferred in Vol. 130, Pg. 84, Hocking Co. Deed Records, situated in the W¹/₂ of the SE¹/₄ of Sec. 6, Washington Twp., T-13N, R-17W, Hocking Co., Ohio, and being more particularly described as follows:

Beginning at an iron pin set on the SE corner of said W_2^1 of the SE¹₄ of Sec. 6;

Thence, with the south line of said section, N 83⁰ 11' 51" W a distance of 765.23 ft. to a point;

Thence, with the easterly line of a 2.00 acre tract described in Vol. 157, Pg. 65, N 26° 28' 00" E, passing iron pipes found at 5.16 ft. and 769.32 ft., going a total distance of 815.31 ft. to a point in the center of Co. Rd. No. 306 (Blackjack Rd);

Thence with the center of said county road the following three (3) courses:

1) S 63⁰ 15' 53" E a distance of 281.28 ft. to a point;

2) S 59⁰ 56' 00" E a distance of 123.70 ft. to a point;

3) S 54[°] 07' 04" E a distance of 126.39 ft. to a point on the east line of said W_2^1 of the SE¹₄;

Thence, with said east line, S 6^o 33' 45" W, passing an iron pipe found at 27.82 ft., going a total distance of 561.59 ft. to the place of beginning, containing 9.9935 acres, more or less, and being subject to the right-of-way of Co. Rd. No. 306 and all yalid easements.

Cited bearings are based on a previous survey and are for the determination of angles only.

All iron pins described as being set are 1/2" X 30" with an attached plastic identification cap.

The above description is the result of an actual survey made by Michael P. Berry, Ohio Registered Surveyor No. 6803, on April 12, 1989.

Michael P. Berry 16803

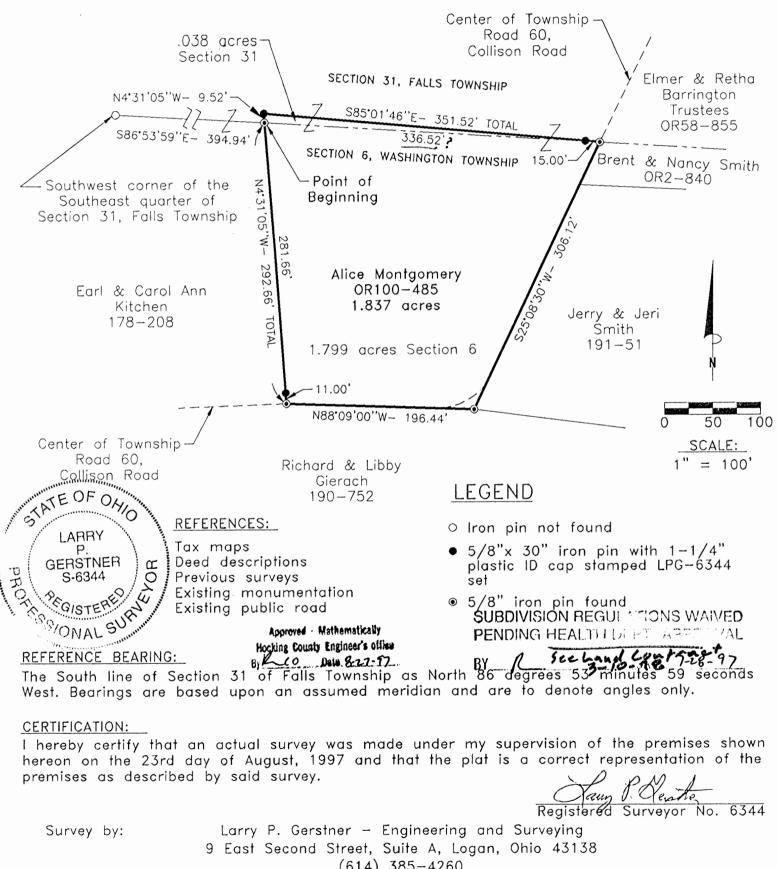
Approved - Mathematically Hocking County Engineer's office by ECK Date 4-0-69

FALLS

31

PLAT OF A 1.837 ACRE TRACT FOR ALICE MONTGOMERY WASHINGTON

-837A 07 Situated in Falls and Washington Townships, Hocking County, Ohio; being part of the Southwest guarter of the Southeast guarter of Section 31 Falls Township, Township 14, Range 17, and being part of the Northeast quarter of Section 6, Washington Township, Township 13, Range 17.



(614) 385-4260

SURVEY DESCRIPTION OF A 1.837 ACRE TRACT FOR ALICE MONTGOMERY

Situated in Falls and Washington Townships, Hocking County, Ohio; being part of the Southwest quarter of the Southeast quarter of Section 31 of Falls Township, Township 14, Range 17, and being part of the Northeast quarter of Section 6, Washington Township, Township 13, Range 17; and being more particularly described as follows:

Commencing for reference at an iron pin not found at the Southwest corner of the Southeast quarter of Section 31, Falls Township; thence with the South line of said Section 31 South 86 degrees 53 minutes 59 seconds East a distance of 394.94 feet to a 5/8" iron pin found and being the point of **Beginning** of the tract of land to be described;

thence leaving the South line of said Section 31 and going into said Section 31 North 4 degrees 31 minutes 05 seconds West a distance of 9.52 feet to a 5/8" iron pin set;

thence South 85 degrees 01 minutes 46 seconds East a distance of 351.52 feet to a 5/8" iron pin found on the South line of said Section 31 in the center of Township Road 60, Collison Road; and passing a 5/8" iron pin set at a distance of 336.52 feet;

thence going into Section 6 of Washington Township and with the center of said Township Road 60 the following two bearings and distances:

1) South 25 degrees 08 minutes 30 seconds West a distance of 306.12 feet to a 5/8" iron pin found off the pavement of said Township Road;

2) North 88 degrees 09 minutes 00 seconds West a distance of 196.44 feet to a 5/8" iron pin found;

thence leaving the center of said Township Road 60 North 4 degrees 31 minutes 05 seconds West a distance of 292.66 feet to the point of beginning, passing a 5/8" iron pin set at a distance of 11.00 feet, containing 1.837 acres more or less, with .038 acres more or less being in Section 31 Falls Township and 1.799 acres more or less being in Section 6 Washington Township; and subject to the public easement of said Township Road 60 and any other public or private easements of record.

The above 1.837 acre survey is intended to describe part of the 17.318 acre surveyed tract as deeded to Alice Montgomery, deed reference Volume OR100, Page 485, Hocking County Recorder's Office. This survey was based upon information obtained from tax maps, deed descriptions, previous surveys, existing monumentation, and an existing public road. The reference bearing for this survey is part of the South line of Section 31 of Falls Township as North 86 degrees 53 minutes 59 seconds West. Bearings are based upon an assumed meridian and are to denote angles only. All iron pins set by this survey are 5/8" by 30" and are capped by a 1-1/4" plastic identification cap stamped LPG-6344. The above described property was surveyed by Larry P. Gerstner, Ohio Registered Surveyor No. 6344, on August 23, 1997.



Approved - Mathematically Hocking County Engineer's office B: (-CO) Date (8-27-97)

any P. Deater

7

3-10-18

Survey by: Larry P. Gerstner - Engineering and Surveying 9 East Second Street, Suite A, Logan, Ohio 43138 385-4260

Washington Sec. 6 1.640 AC PLAT OF A 1.640 ACRE TRACT FOR LARRY DICKEN Situated in Washington Township, Hocking County, Ohio; being part of the East half of the East half of the Southeast guarter of Section 6, Township 13, Range 17. STATE OF OH ាល់ដំណើរណ៍សារដ្ឋ Applin LARRY Hocking County Engineer's Official D GERSTNER MWB WALE 11-29-01 ЗÓ С \$-6344 Beatrice Burns 0 Existing Tract OR179-401, OR165-73 & OR132-79/ Center of Township Road 509 Pattor Road 62-331 Saving S79·04'33"E- 322.93' Center of 100 50 State Route 664 TOTAL SCALE: Vickie 1" = 100' ઝ 141.94'/ M 16.45' Laura Hicks 102-15. pup 61 - 711.640 Acres 5'26"W-25.49 John OR i N90'00'00"W- 874.86' Section 5 Section 6 448.96' <u>)</u>-N90'00'00"W- 481.51' TOTAL Section 8 Section 7 Suzan Dennev 32.55' OR172-826 Southeast corner Terry and Debra Trimmer of Section 6 192-225 Point of Beginning LEGEND ઝ 483 Sr. & Mahr 0 5/8" iron pin found REFERENCES: William Betty ● 5/8"x 30" iron pin with 1-1/4" Tax maps OR31 plastic ID cap stamped LPG-6344 Deed descriptions set Previous surveys Existing monumentation ▲ MAG nail set Existing public roads © 5/8" iron pin with 1−1/4" plastic ID cap stamped MPB found REFERENCE BEARING:

South line of Section 6 as North 90 degrees 00 minutes 00 seconds West. Bearings are based upon an assumed meridian and are to denote angles only.

CERTIFICATION:

I hereby certify that an actual survey was made under my supervision of the premises shown hereon on the 23rd day of November, 2001 and that the plat is a correct representation of the premises as described by said survey.

any

Surveyor No. 6344 Registered

Survey by:

Larry P. Gerstner - Engineering and Surveying 9 East Second Street, Suite A, Logan, Ohio 43138 (740) 385-4260

SURVEY DESCRIPTION OF A 1.640 ACRE TRACT FOR LARRY DICKEN

Situated in Washington Township, Hocking County, Ohio; being part of the East half of the East half of the Southeast quarter of Section 6, Township 13, Range 17; and being more particularly described as follows:

Beginning at a 5/8" iron pin found at the Southeast corner of Section 6; thence with the South line of Section 6 North 90 degrees 00 minutes 00 seconds West a distance of 481.51 feet to a MAG nail set in the center of State Route 664, passing a 5/8" iron pin set at a distance of 448.96 feet, and from which a $\frac{1}{2}$ " iron pin with 1-1/4" plastic ID cap stamped MPB found bears North 90 degrees 00 minutes 00 seconds West at a distance of 874.86 feet;

thence leaving the South line of Section 6 and with the center of State Route 664 North 39 degrees 05 minutes 51 seconds East a distance of 261.75 feet to a MAG nail set at the intersection of Township Road 509, Pattor Road;

thence leaving the center of State Route 664 and with the center of said Township Road 509 South 79 degrees 04 minutes 33 seconds East a distance of 322.93 feet to a MAG nail set on the East line of Section 6;

thence leaving the center of said Township Road 509 and with the East line of Section 6 South 0 degrees 15 minutes 26 seconds West a distance of 141.94 feet to the point of beginning, passing a 5/8" iron pin set at a distance of 16.45 feet, containing 1.640 acres more or less, and subject to the public easements of State Route 664 and said Township Road 509, and any other public or private easements of record.

The above 1.640 acre survey is intended to describe all of the 1.0 acre tract as deeded to Laura Hicks, deed reference Volume 61, Page 71, Hocking County Recorder's Office. This survey was based upon information obtained from tax maps, deed descriptions, previous surveys, existing monumentation, and existing public roads. The reference bearing for this survey is the South line of Section 6 as North 90 degrees 00 minutes 00 seconds West. Bearings are based upon an assumed meridian and are to denote angles only. All iron pins set by this survey are 5/8" by 30" and are capped by a 1-1/4" plastic identification cap stamped LPG-6344. The above described property was surveyed by Larry P. Gerstner, Ohio Registered Surveyor No. 6344, on November 23, 2001.

Approved - Mathematically Hocking County Engineer's Officer

Existing Tract

Lang P. Lester



Survey by: Larry P. Gerstner - Engineering and Surveying 9 East Second Street, Suite A, Logan, Ohio 43138 740-385-4260

Washing ton Sec. 6 1.441 Ac. PLAT OF A 1.441 ACRE TRACT FOR LARRY DICKEN Situated in Washington Township, Hocking County, Ohio; being part of the East half of the East half of the Southeast quarter of Section 6, Township 13, Range 17. STATE OF OXIO LARRY \square GERSTNER כד PRO S-6344 Beatrice Burns 12-6-01 OR179-401, OR165-73 & OR132-79 Center of Center of Township Road 509, State Route 664 Pattor Road S79·04'33"E- 263.29. $\overline{\omega}$ 30. Laura Hicks 61-71 TOTAL ≥ 26" 1.441 Acres -Southeast corner 44 15', 25**'**, of Section 6 122. S0. 53. N90'00'00"W- 874.86' 390.35' Section 6 Section 5 Section 8 Section N90'00'00"W- 422.90' TOTAL 32.55 Suzan Denney Point of Beginning -OR172-826 N90'00'00'W Terry and Debra Trimmer 58.61 192-225 LEGEND ○ 5/8" iron pin found ● 5/8"x 30" iron pin with 1-1/4" REFERENCES: plastic ID cap stamped LPG-6344 set Tax maps Deed descriptions ▲ MAG nail set Previous surveys \odot 5/8" iron pin with 1-1/4" plastic Existing monumentation SCALE: ID cap stamped MPB found Existing public roads

1" = 100'

REFERENCE BEARING:

South line of Section 6 as North 90 degrees 00 minutes 00 seconds West. Bearings are based upon an assumed meridian and are to denote angles only.

CERTIFICATION:

I hereby certify that an actual survey was made under my supervision of the premises shown hereon on the 4th day of December, 2001 and that the plat is a correct representation of the premises as described by said survey.

Registered No. 6344 Surveyor

Survey by:

Larry P. Gerstner — Engineering and Surveying 9 East Second Street, Suite A, Logan, Ohio 43138 (740) 385-4260

SURVEY DESCRIPTION OF A 1.441 ACRE TRACT FOR LARRY DICKEN

Situated in Washington Township, Hocking County, Ohio; being part of the East half of the East half of the Southeast quarter of Section 6, Township 13, Range 17; and being more particularly described as follows:

Commencing for reference at a 5/8" iron pin found at the Southeast corner of Section 6; thence with the South line of Section 6 North 90 degrees 00 minutes 00 seconds West a distance of 58.61 feet to a 5/8" iron pin set and being the point of **Beginning** of the tract of land to be described;

thence continuing with the South line of Section 6 North 90 degrees 00 minutes 00 seconds West a distance of 422.90 feet to a MAG nail set in the center of State Route 664, passing a 5/8" iron pin set at a distance of 390.35 feet, and from which a $\frac{1}{2}"$ iron pin with 1-1/4" plastic ID cap stamped MPB found bears North 90 degrees 00 minutes 00 seconds West at a distance of 874.86 feet;

thence leaving the South line of Section 6 and with the center of State Route 664 North 39 degrees 05 minutes 51 seconds East a distance of 261.75 feet to a MAG nail set at the intersection of Township Road 509, Pattor Road;

thence leaving the center of State Route 664 and with the center of said Township Road 509 South 79 degrees 04 minutes 33 seconds East a distance of 263.29 feet to a MAG nail set;

thence leaving the center of said Township Road 509 South 0 degrees 15 minutes 26 seconds West a distance of 153.25 feet to the point of beginning, passing a 5/8" iron pin set at a distance of 30.81 feet, containing 1.441 acres more or less, and subject to the public easements of State Route 664 and said Township Road 509, and any other public or private easements of record.

The above 1.441 acre survey is intended to describe part of the 1.0 acre tract as deeded to Laura Hicks, deed reference Volume 61, Page 71, Hocking County Recorder's Office. This survey was based upon information obtained from tax maps, deed descriptions, previous surveys, existing monumentation, and existing public roads. The reference bearing for this survey is the South line of Section 6 as North 90 degrees 00 minutes 00 seconds West. Bearings are based upon an assumed meridian and are to denote angles only. All iron pins set by this survey are 5/8" by 30" and are capped by a 1-1/4" plastic identification cap stamped LPG-6344. The above described property was surveyed by Larry P. Gerstner, Ohio Registered Surveyor No. 6344, on December 4, 2001.

Hocking County La sacris Chies pproved - Karakain B 12-6-01

Long P. Dester

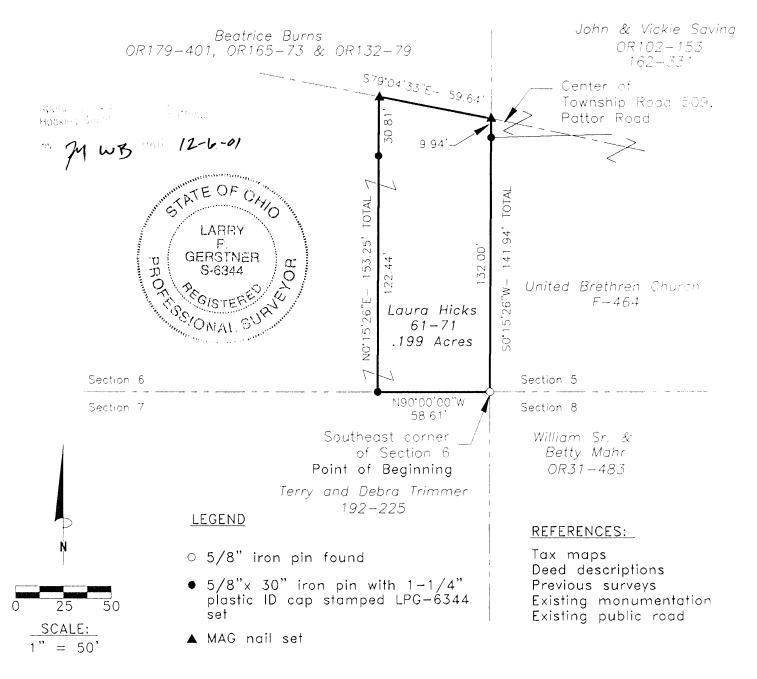


Survey by: Larry P. Gerstner - Engineering and Surveying 9 East Second Street, Suite A, Logan, Ohio 43138 740-385-4260

Washington Sec. L 1199 Ac.

PLAT OF A .199 ACRE TRACT FOR LARRY DICKEN

Situated in Washington Township, Hocking County, Ohio; being part of the East half of the East half of the Southeast quarter of Section 6, Township 13, Range 17.



REFERENCE BEARING:

South line of Section 6 as North 90 degrees 00 minutes 00 seconds West. Bearings are based upon an assumed meridian and are to denote angles only.

CERTIFICATION:

I hereby certify that an actual survey was made under my supervision of the premises shown hereon on the 4th day of December, 2001 and that the plat is a correct representation of the premises as described by said survey.

Registered Surveyor No. 6344

Survey by:

Larry P. Gerstner — Engineering and Surveying 9 East Second Street, Suite A, Logan, Ohio 43138 (740) 385-4260

SURVEY DESCRIPTION OF A .199 ACRE TRACT FOR LARRY DICKEN

Situated in Washington Township, Hocking County, Ohio; being part of the East half of the East half of the Southeast quarter of Section 6, Township 13, Range 17; and being more particularly described as follows:

Beginning at a 5/8" iron pin found at the Southeast corner of Section 6; thence with the South line of Section 6 North 90 degrees 00 minutes 00 seconds West a distance of 58.61 feet to a 5/8" iron pin set;

thence leaving the South line of Section 6 North 0 degrees 15 minutes 26 seconds East a distance of 153.25 feet to a MAG nail set in the center Township Road 509, Pattor Road, and passing a 5/8" iron pin set at a distance of 122.44 feet;

thence with the center of said Township Road 509 South 79 degrees 04 minutes 33 seconds East a distance of 59.64 feet to a MAG nail set on the East line of Section 6;

thence leaving the center of said Township Road 509 and with the East line of Section 6 South 0 degrees 15 minutes 26 seconds West a distance of 141.94 feet to the point of beginning, passing a 5/8" iron pin set at a distance of 9.94 feet, containing .199 acres more or less, and subject to the public easement of said Township Road 509 and any other public or private easements of record.

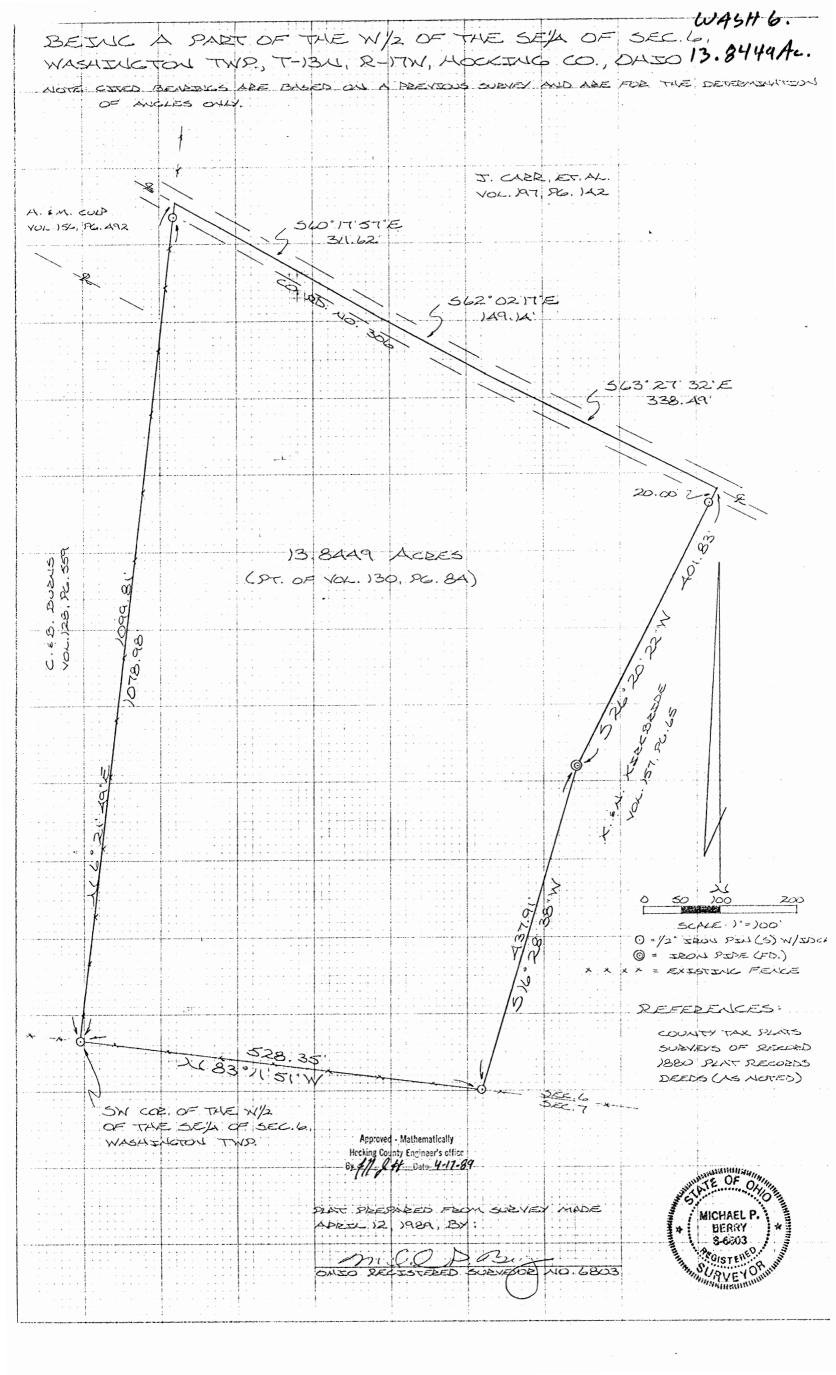
The above .199 acre survey is intended to describe part of the 1.0 acre tract as deeded to Laura Hicks, deed reference Volume 61, Page 71, Hocking County Recorder's Office. This survey was based upon information obtained from tax maps, deed descriptions, previous surveys, existing monumentation, and an existing public road. The reference bearing for this survey is the South line of Section 6 as North 90 degrees 00 minutes 00 seconds West. Bearings are based upon an assumed meridian and are to denote angles only. All iron pins set by this survey are 5/8" by 30" and are capped by a 1-1/4" plastic identification cap stamped LPG-6344. The above described property was surveyed by Larry P. Gerstner, Ohio Registered Surveyor No. 6344, on December 4, 2001.

12-6-01

Xany Plante



Survey by: Larry P. Gerstner - Engineering and Surveying 9 East Second Street, Suite A, Logan, Ohio 43138 740-385-4260



DESCRIPTION OF SURVEY FOR MR. ROBERT WELLS

Being a part of a tract of land last transferred in Vol. 130, Pg. 84, Hocking Co. Deed Records, situated in the W¹₂ of the SE¹₄ of Sec. 6, Washington Twp., T-13N, R-17W, Hocking Co., Ohio, and being more particularly described as follows:

Beginning at an iron pin set at the base of an old corner post found on the SW corner of said W_2^1 of the SE¹₄;

Thence, with the west line of said W_2 , N 6^o 21' 49" E, passing an iron pin set at 1078.98 ft., going a total distance of 1099.81 ft. to a point in the center of Co. Rd. No. 306 (Blackjack Rd.);

Thence with the center of said county road the following three (3) courses: 1) S 60° 17' 57" E a distance of 311.62 ft. to a point;

2) S 62⁰ 02' 17" E a distance of 149.14 ft. to a point;

3) S 63° 27' 32" E a distance of 338.49 ft. to a point;

Thence leaving said road and with the westerly boundary of a 2.00 acre tract described in Vol. 157, Pg. 65, the following two (2) courses:

- S 26^o 20' 22" W, passing an iron pin set at 20.00 ft., going a total distance of 401.83 ft. to an iron pipe found;
- 2) S 16^o 28' 38" W a distance of 437.91 ft. to an iron pin set on the south line of said Sec. 6;

Thence, with said south line, N 83⁰ 11' 51" W a distance of 528.35 ft. to the place of beginning, containing 13.8449 acres, more or less, and being subject to the right-of-way of Co. Rd. No. 306 and all valid easements.

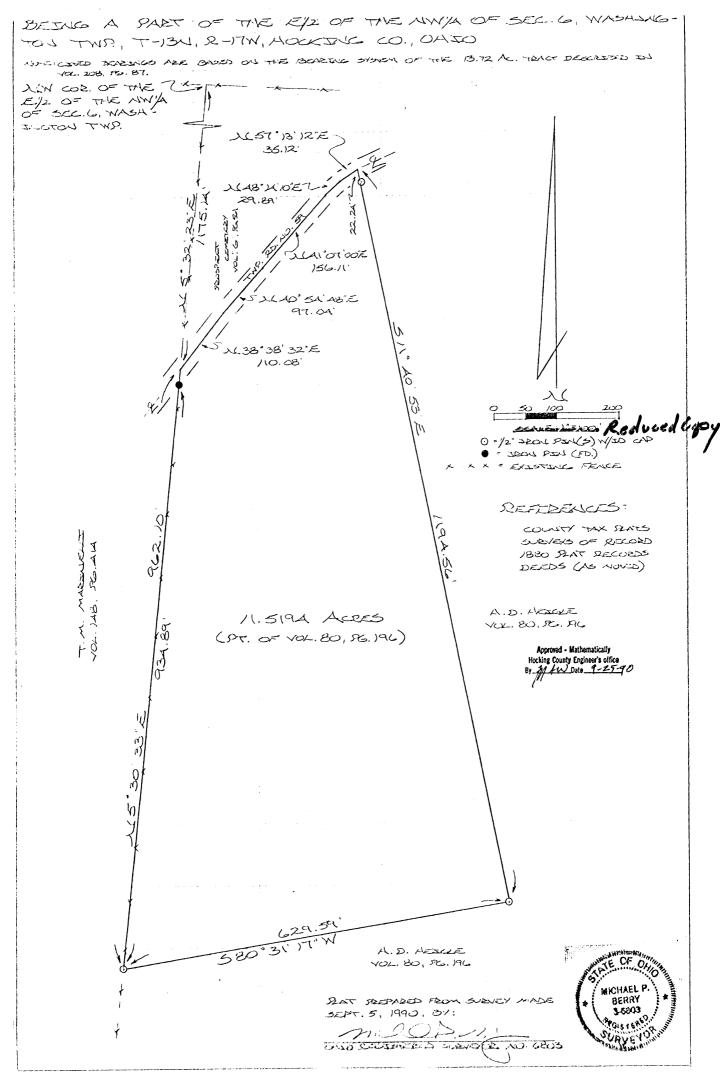
Cited bearings are based on a previous survey and are for the determination of angles only.

All iron pins described as being set are 1/2" X 30" with an attached plastic identification cap.

The above description is the result of an actual survey made by Michael P. Berry, Ohio Registered Surveyor No. 6803, on April 12, 1989.

Approved - Mathematically Hocking County Engineer's office By_<u>++++</u>Date_<u>++-17-89</u>

. به ۱



DESCRIPTION OF SURVEY FOR MR. JIM SHANNON

Being a part of a tract of land last transferred in Vol. 80, Pg. 196, Hocking Co. Deed Records, situated in the E½ of the NW¼ of Sec. 6, Washington Twp., T-13N, R-17W, Hocking Co., Ohio, and being more particularly described as follows:

Beginning at the intersection of the centerline of Twp. Rd. No. 59 with the west line of said E_{2}^{l} of the NW¹₄, said point being referenced by the NW corner of the E_{2}^{l} of the NW¹₄ which bears N 5[°] 32' 23" E a distance of 1175.14 ft.;

Thence with the center of Twp. Rd. No. 59 the following five (5) courses:

1) N 38° 38' 32" E a distance of 110.08 ft. to a point;

2) N 40° 54' 48" E a distance of 97.04 ft. to a point;

3) N 41° 07' 00" E a distance of 156.11 ft. to a point;

4) N 48^o 14' 10" E a distance of 29.89 ft. to a point;

5) N 57^o 13' 12" E a distance of 35.12 ft. to a point;

Thence, leaving said road and with a new line, S 11^o 40' 53" E, passing an iron pin set at 22.24 ft., going a total distance of 1194.56 ft. to an iron pin set;

Thence S 80^o 31' 17" W a distance of 629.59 ft. to an iron pin set on the west line of said $E_{2}^{l_{2}}$ of the NW¹₄;

Thence, with said west line, N 5^o 30' 33" E, passing an iron pin found at 934.89 ft., going a total distance of 962.10 ft. to the place of beginning, containing 11.5194 acres, more or less, and being subject to the right-of-way of Twp. Rd. No. 59 and all valid easements.

Cited bearings are based on the bearing system of the 13.72 acre tract described in Vol. 208, Pg. 87.

All iron pins described as being set are $1/2" \ge 30"$ with an attached plastic identification cap.

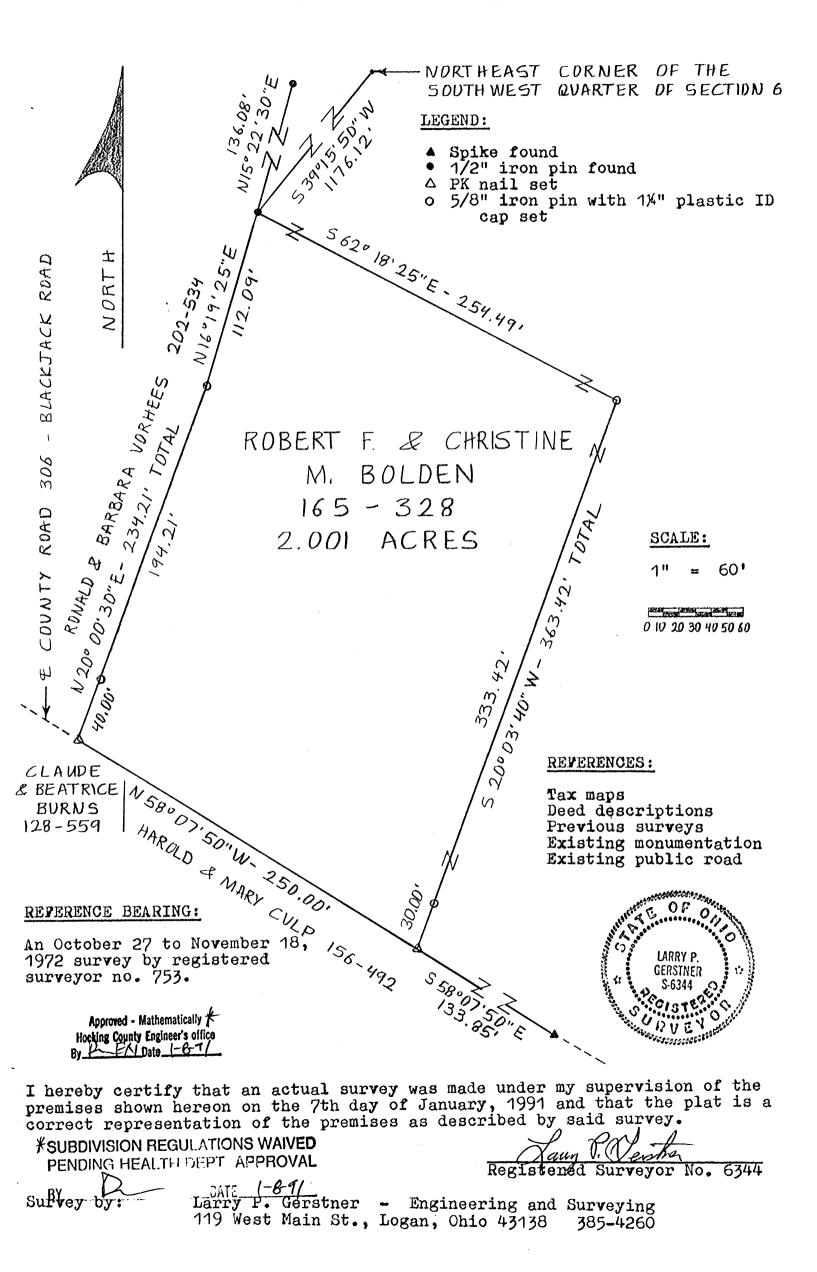
The above description is the result of an actual survey made by Michael P. Berry, Ohio Registered Surveyor No. 6803, on Sept. 5, 1990.

Approved - Mathematically Hocking County Engineer's office By Ante Date_

Michael P. Berry

PLAT OF 2.001 ACRE TRACT FOR ROBERT BOLDEN 2.001AL.

Situated in Washington Township, Hocking County, Ohio; and being part of the East half of the Southwest quarter of Section 6, Township 13, Range 17.



SURVEY DESCRIPTION OF 2.001 ACRE TRACT FOR ROBERT BOLDEN

Situated in Washington Township, Hocking County, Ohio; being part of the East half of the Southwest quarter of Section 6, Township 13, Range 17; and being more particularly described as follows:

Commencing for reference at the Northeast corner of the Southwest quarter of Section 6; thence South 39 degrees 15 minutes 50 seconds West a distance of 1176.12 feet to a 1/2" iron pin found, from which a 1/2" iron pin found bears North 15 degrees 22 minutes 30 seconds East at a distance of 136.08 feet, and being the point of Beginning of the tract of land to be described;

thence South 62 degrees 18 minutes 25 seconds East a distance of 254.49 feet to a 5/8" iron pin set;

thence South 20 degrees 03 minutes 40 seconds West a distance of 363.42 feet to a PK nail set in the center of County Road 306, Blackjack Road, passing a 5/8" iron pin set at a distance of 333.42 feet, and from which a spike found in the center of said County Road 306 bears South 58 degrees 07 minutes 50 seconds East at a distance of 133.85 feet;

thence with the center of said County Road 306 North 58 degrees 07 minutes 50 seconds West a distance of 250.00 feet to a PK nail set;

thence North 20 degrees 00 minutes 30 seconds East a distance of 234.21 feet to a 5/8" iron pin set and passing a 5/8" iron pin set at a distance of 40.00 feet;

thence North 16 degrees 19 minutes 25 seconds East a distance of 112.09 feet to the point of beginning containing 2.001 acres more or less, subject to the public easement of said County Road 306 and any private easements of record. The above 2.001 acre survey is intended to describe part of a

The above 2.001 acre survey is intended to describe part of a 22.0552 acre tract as deeded to Robert F. and Christine M. Bolden, deed reference Volume 165, Page 328, Hocking County Recorder's Office. This survey was based upon information obtained from tax maps, deed descriptions, previous surveys, existing monumentation, and an existing public road. The reference bearing for this survey is an October 27 to November 18, 1972 survey by registered surveyor no. 753. All iron pins set by this survey are capped by a 1-1/4'' plastic identification cap. The above described property was surveyed by Larry P. Gerstner, Ohio Registered Surveyor No. 6344, on January 7, 1991.



Jany P. Ventre

Approved - Mathematically 4 Hocking County Engineer's office By PL-FN_Date _____

Survey by: Larry P. Gerstner - Engineering and Surveying 119 West Main Street, Logan, Ohio 43138 385-4260

VISTA SURVEYING SERVICES, INC. Professional Land Surveyors 20525 Buena Vista Road Tele. (614) 969-4101 Rockbridge, Ohio 43149 PLAT OF SURVEY SITUATED IN THE STATE OF OHIO, COUNTY OF HOCKING, TOWNSHIP OF WASHINGTON AND BEING BEING A PART OF AN 81.81 ACRE PARCEL OF LAND LOCATED IN THE EAST HALF OF THE NORTHWEST QUARTER OF SECTION 6, TOWNSHIP 13, RANGE 17 AS CONVEYED TO HAROLD D. HEIGLE IN DEED VOLUME 80, PAGE 196, ALL RECORDS OF THE RECORDER'S OFFICE, HOCKING COUNTY, OHIO. FALLS TOWNSHIP SECTION 31 1 840 02' 52" ¢ 692.13 " WALNUT 8 WASHINGTON TOWNSHIP SECTION C POINT OF BEGINNING N.W. COR. OF E. 1/2 OF N.W. 1/4 SEC. 6, T-13, R-17 V17º500 1.00 NNO Nae 13.715 ACRES LOUELLA & JAMES R. DEED 102.170, PL. 414 ó 375. 4 ć 5 ŝ ζ N 21° 13' 34° W 0) RO ROAD LL ISON M 1 5 HAROLD D. HEIGLE DEED YOL. 80, PG. 19% Approved - Mathematically Hocking County Engineer's child p20 By Parck Date 7-1-68 CE LEGEND IRON PIN 0 SET FOUND TRON PIN 0 I hereby certify that this plat was prepared from an act-ual field survey of the premises in August of 1988 and The bearing system for this plat is based on Plat of Survey by J.A. Mathias for Earl Kitchen dated July, 1980 on file at the Office of the Hocking County Engineer, from existing public records and that said plat correctly Logan, Ohio. shows the limits of the parcel to be conveyed. TE OF OH All from Pins set are 3/4 inch diameter iron pipe with plastic identification caps unless otherwise noted. JEARY BEFORE REDUCTION ٤. h. Cusull. CASSELL IM S-6378 2 A CONTRACTOR **152 X 162** 100 200 6 A V E Jecry L. Cassell, Registered Surveyor No. 6378 SCALE: 1"=100

3367

DESCRIPTION OF A 13.715 ACRE PARCEL OF LAND

Situated in the State of Ohio, County of Hocking, Township of Washington, and being a part of an 81.81 acre parcel of land located in the east half of the northwest quarter of Section 6, Township 13, Range 17 as conveyed to Harold D, Heigle (hereinafter refered to as "Grantor") in Deed Volume 80, Page 196, all records of the Recorder's Office, Hocking County, Ohio and being more particularly described as follows:

<u>BEGINNING</u> at an iron pin set, said iron pin being on the north line of Washington Township and Section 6, the northwest corner of the east half of the northwest quarter of Section 6, the northeasterly property corner of a 53.22 acre parcel of land as conveyed to Louella and James R. Coffill in Deed Volume 170, Page 414 and the Grantor's northwesterly property corner;

Thence S 84° 02' 52" E along the Grantor's northerly property line and the north line of Washington Township and Section 6 a distance of 692.13 feet to an 8 inch Walnut tree, said Walnut tree being the northwesterly property corner of a 5.44 acre parcel of land as conveyed to Earl and Carol Ann Kitchen in Deed Volume 133, Page 47 and the Grantor's northeasterly property corner;

Thence S 17° 50' 05 " E along the Grantor's easterly property line and the westerly property line of the afforementioned Kitchen parcel a distance of 570.39 feet to a point (passing an iron pin found at 1.00 feet and an iron pin set at 551.39 feet), said point being a corner of the Grantor, the southwesterly property corner of the afforementioned Kitchen parcel and in Collison Road (Township Road 60);

Thence S 71° 17' 29" W through the Grantor's lands and with the aforementioned Collison Road a distance of 681.04 feet to an iron pin set, said iron pin being a corner of the Grantor, the eastern most property corner of a 1.5 acre parcel of land as conveyed to Prospect Cemetery in Deed Volume "G", Page 561 and at the junction of Collison Road and Krinn-Unger-Keck Road (Township Road 59);

Thence N 21° 13' 34" W along a property line of the Grantor and the easterly property line of the afforementioned Prospect Cemetery parcel a distance of 39.18 feet to an iron pin set, said iron pin being a corner of the Grantor and the northern most property corner of the afforementioned Prospect Cemetery parcel;

Thence S 75° 30' 37" W along a property line of the Grantor and the northerly property line of the afforementioned Prospect Cemetery parcel a distance of 297.54 feet to an iron pin set, said iron pin being a corner of the Grantor, the northwesterly property corner of the afforementioned Prospect Cemetery parcel and on the easterly property line of the afforementioned Coffill parcel;

Thence N 5° 31' 19" E along the Grantor's westerly property line, the easterly property line of the afforementioned Coffill parcel and the west line of the east half of the northwest quarter of Section 6 a distance of 875.19 feet to the point of beginning, containing 13.715 acres, more or less, and subject to all legal easements and rights of way of record.

The bearing system for this description is based on a Plat of Survey by J.A. Mathias for Earl Kitchen dated July 1980 on file at the Office of the Hocking County Engineer, Logan, Ohio.

All iron pins set are 3/4 inch diameter pipe with plastic identification caps unless stated otherwise.

This description was prepared on Aug. 31, 1988 by Jerry L. Cassell, Registered Surveyor No. 6378 for Vista Surveying Services, Inc. and is based on an actual field survey and existing public records.

> Approved - Mathematically Hocking County Engineer's office By Park Date 9-1-68

30" W.O. Tree is growing at NE for Swild Sech BEGIN 581° 33-13E 524.91 1.P wit. to ler bears É 510- 54 WI 13.15 115,12 NECOS 112 15 wit by 12" Araple 569-35E 316 19.65 5414 sec6 Pt E'3 5W "4 3006 22.055200 -Ray V gorners Plat of Some carlier detil N 53°.09-05 11 24.34' 12 3 5" Pine 536E 17.2." 1.1 135 19 235 1Protocos topat 1682. Part of East 11 South West Quarter N 53 69W 13.83' Sac 6 22.0552Act X Washington Township, 13N. Min N20-53-56E 216.16' 3 A Approx. Gente 1": 200' 300 1Pe wit 6 Bull Pine 521 - 30 W 9,3' by A.W. Seabrist bet 24- Nor 18 1972 5 - N 150.31- 23 E 135.95 b - wit & BullPine 55'E 13.5' 2-11 16°. 10-41E 112.27 5" But Pine (blaged) 2_N20°-01-29"E 234.21' 1 Vin N 5000 - 56 M - 60, 66 . wit Donated, June 1982, by SELOI UBERT W. SEABRIGHT, P.E., P. France 2 Story House Webs of the station COUNTY ENGINEER 1949 - 100 N 10 50'E 89.94' WIT S'ADE NITE 266 8 Pile H 52° 45E 30.3' - 33.11

WATCH

Description to correct deed Vol. 135/235 Ray Voorhees, Pt. E SW4, Sec. 6 Washington Twp., Hocking County, Ohio

Being a part of the East half of the Southwest Quarter of Section 6, Washington Township, T13N, R17W, Hocking County and State of Ohio, and further described as beginning at the northeast corner of said Southwest Quarter, marked by a 30-inch White Oak and witnessed by an iron pin which bears South 1 degree - 34 minutes West 13.75 feet, which iron pin is in turn witnessed by a 12-inch Maple South 69 degrees - 35 minutes East 37.6 feet; thence on the east line of said quarter section, South 5 degrees - 36 minutes - 48 seconds West 1682.73 feet to its intersection with the center line of Black Jack Road and passing an iron pin at 1649.62 feet from which an 8-inch Pine bears North 17 degrees East 26.6 feet and a second 8-inch Pine bears North 52 degrees - 45 minutes East 30.3 feet; thence on said center line North 56 degrees -59 minutes - 10 seconds West 445.84 feet to a spike; thence North 58 degrees - 08 minutes - 26 seconds West 383.66 feet to a second spike, the southeast corner of a two-story frame house bears North 1 degree - 50 minutes East 89.94 feet; thence leaving said road North 20 degrees - 01 minutes - 29 seconds East 234.21 feet to a blazed 5-inch Bull Pine; thence North 16 degrees - 10 minutes - 41 seconds East 112.27 feet to an iron pin, an 8-inch Bull Pine bears South 5 degrees East 13.5 feet; thence North 15 degrees - 31 minutes - 23


seconds East 135.90 feet to an iron pin, a 6-inch Bull Pine bears South 21 degrees - 30 minutes West 9.3 feet; thence North 20 degrees -53 minutes - 56 seconds East 276.16 feet to an iron pin, a 5-inch Pine bears South 36 degrees East 17.2 feet; thence North 53 degrees - 09 minutes - 09 seconds West 88.34 feet to a paint in the center line of a small creek, an iron pin witness bears North 53 degrees - 09 minutes West 13.83 feet; thence from said point in the creek and with the generalized direction of said creek, North 17 degrees - 32 minutes -21 seconds East 562.63 feet to a point in said creek; thence leaving said creek South 81 degrees - 33 minutes - 43 seconds East 524.77 feet to the place of beginning and passing an iron pin at 49.65 feet, from which pin an 8-inch Walnut bears South 85 degrees East 2.75 feet, containing 22.0552 acres, more or less, but subject to the rights of said Black Jack Road.

The description for the tract of land herein conveyed was prepared by Albert Seabright grom survey made by him October 27-November 18, 1972.

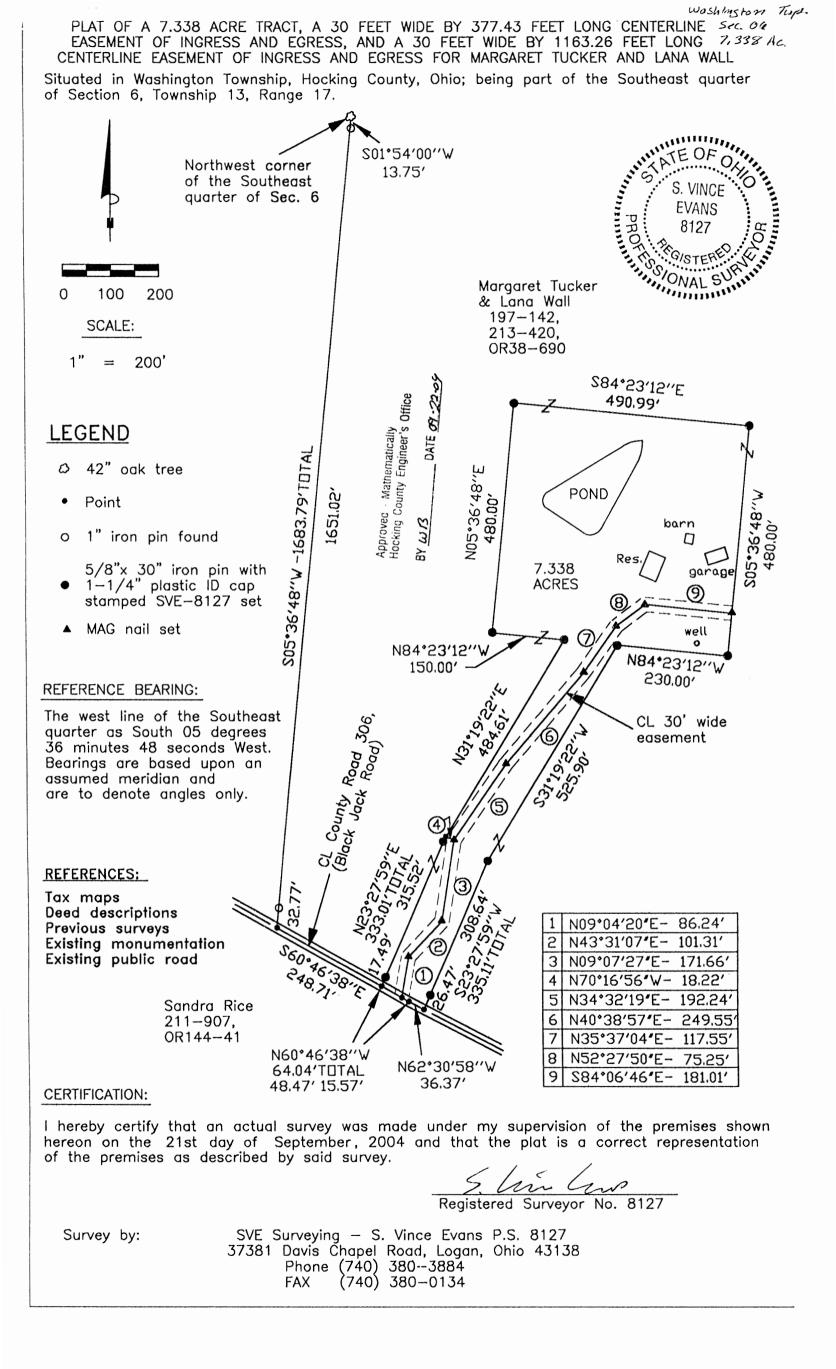
~2~

the power power on said ouch. Hum beary such cuch North 53°-09'-09" White 88.34 It & a pound a spiril Price hieron 536° & 19,2 W. Llum 1583 North 200- 53'- 56" Earl 216.16 1/ 16 an win pure 11. 01 Aberry Bull Price Decau 5 21" 30 W 9,3 M 3 Alterie It to an win pun an 8 will Build Pur beau 5 50 8 13,0 MM aprile the senth with course of a due atom North 16°10'-111' Ent 112.27 Lean North 20° 01'-29" Eart 23421 AP do a Deared North 20° 01'-29" Eart 23421 AP do a them Nursh 5-8-08-26 "Wint 383,66 MI 101 and White we with the control with ian P marked by a 30 with dean Suth 1° 34' With 13.94 Being a pourted it could be the bud of the Ray Voor hees, 1948 12 wind and Description & Correct Oosle Vol 101/231

South 81°-33'-43" Eait 524.7711 to the place of beginning and passing an run per at. 49:64 pt; and 8 mil Walnt beau 5585° 8 2.25 pt; cutterny 22.0552 aus more a les Intanly it to the rights of said Black Juch Road. Mr Ray Voorhees Rendel Delany Parto 2 box 279 Logar OAs Far Sorveie', Survey Plat and dracytin of 22, 055200 that pt Bth Swight Section 6 Washington Tangahap Caresenary for deed dragter Vol 135 rg 235 Dead Rand, as y Oct 257 - MW18 1972 9157. 50



		< /				
1P 59-0422		4	Joh con		5	2 2 2 2 2 2 2 2 2 2 2 2 2 2 2 2 2 2 2 2
1 R 207-58- R 27-58'		N	n ser an	W 10 353.81/	9562.86 5	the production of the state of
537-0212 W	120.54 - 798 20 120.54 - 602392	26	,22/	12.611	10	5 5 2
7 R267-32 - R 87-32 -	(K) 48		н 24 н. 23 л. 1 к 1 к 1 н	10 257. 59	9480.25	N 5 9.1 8.1
N 55-251/2 W	401, 31 823372	228.08		3 30, 92		3 163
Spie 0 177-15 L 2-45-	384.34, 849632	202,67/		326,55-	9159.33 0 2 2 2	14 10
N 58 -10'2 W p.Z_R254-35- R74-35		202,617		10 688, 34	5832, 78 2 C 2 2 2 2 2 2 2 2 2 2 2 2 2 2 2 2 2	11.
N 16-24 25	204. 99 (282.48	196,64/	57,91/	un de la companya de La companya de la comp	2 8 9 6	
21 R181-421 R1-42			43 , , , , , , , , , , , , , , , , , , ,	10884,98	8890.69 51 00 81	
N10-0625	13156 (950 472)	125,04/	40,891		31, 29	
93 R199-431 L2-17	135 59 (96210)		36, 98-	11 010.02	8931.58 0 0	2
NIS-UAZE 52 R184-55- RA-55	130,107 (962-10 -	130.45/	5, 5, 78, 78 • • • • • • • • • • • • • • • • • • •	ין איז איז איז איז איז איז איז איז איז איז	8968, 86	
N 20 - 44 12 E	219.22 93519 3541512	205.01/	77, 1.4	11 140, 47	5460, 46	
75 K 135-581 L 44-02				11345, 48	9046,20 28	18 8
N23-172 W	135.93, 918512	12% 85		53, 75-	50	< 7 0
70 R219-051 R 39-05			n bener in de state de la constate d	11 470, 33	8992.40 3 10 W UN	A H
N 15-47'2 E 79 R259-261 R 78-26	543,92 27186	533.06	150,59-	12 003 39	9143.04 222	
584-4625	228,49, 995843	20	227, 64		222	a al
4 R173-20- L 6-10				11 982. 57	9370.68 150	6
N 54-0325	292,40 99982	4.811	292.36	ີ່ 2. ເດັນ ທີ່ເວັດແລະ ເຊິ່ງ 	without in the country with accountry of the	An in the second se
95 R244.56 R 64.070 5 26-00", E	75-75-906243		657 32,02	11 9 87, 38	9663.04	~
10- R195-432- R15-432	42275	60,	667 52,02	11918, 73	9695 06 18 32	7. 4
	69, 31 983 75	68	8.20/ 12.37/			70-2
5 10-17 E 3 WHS. R 201-36- R 21-36		50, 61 253.	89 928.40 1	183.83,11850.531	9707.43 * 3 Willy.	n an
5 11-19 W						7.9.
1 un			• • • • • • • • • • • • • • • • • • •			-D2 C
						77
1P R 188-20 R 8-29	/ 375				25	93
10° WO. NI-48W 13.75				11932.64	9692.52	
		3				



SURVEY DESCRIPTION OF A 30 FEET WIDE BY 377.43 FEET LONG CENTERLINE EASEMENT OF INGRESS AND EGRESS FOR MARGARET TUCKER AND LANA WALL

Situated in Washington Township, Hocking County, Ohio; being part of the Southeast quarter of Section 6, Township 13, Range 17, and being more particularly described as follows:

Being part of a 45.81 acre tract as described in deed book Volume OR38, Page 690 to Margaret Tucker and Lana Wall.

Commencing at a 42" oak tree at the Northwest corner of the Southeast quarter of Section 6, from which a 1" iron pin found bears South 01 degrees 54 minutes 00 seconds West a distance of 13.75 feet; Thence with the west line of the Southeast quarter, South 05 degrees 36 minutes 48 seconds West a distance of 1683.79 feet to a Point in the centerline of County Road 306 (Black Jack Road), passing a 1" iron pin found at a distance of 1651.02 feet;

Thence with the centerline of said County Road 306 (Black Jack Road), South 60 degrees 46 minutes 38 seconds East a distance of 297.18 feet to a Point and being the point of **Beginning** of the 30 feet wide centerline easement of ingress and egress to be described;

Thence leaving the centerline of said County Road 306 (Black Jack Road) and with the centerline of said easement, North 09 degrees 04 minutes 20 seconds East a distance of 86.24 feet to a MAG nail set;

Thence with the centerline of said easement, North 43 degrees 31 minutes 07 seconds East a distance of 101.31 feet to a MAG nail set;

Thence with the centerline of said easement, North 09 degrees 07 minutes 27 seconds East a distance of 171.66 feet to a MAG nail set;

Thence with the centerline of said easement, North 70 degrees 16 minutes 56 seconds West a distance of 18.22 feet to a Point and being the end of the 30 feet wide centerline easement of ingress and egress, subject to the public easement of said County Road 306 (Black Jack Road) and any other public or private easements of record.

The above centerline easement was based upon information obtained from tax maps, deed descriptions, previous surveys, existing monumentation, an existing public road. The reference bearing for this survey is the west line of the Southeast quarter as South 05 degrees 36 minutes 48 seconds West. Bearings are based upon an assumed meridian and are to denote angles only.

All iron pins set by this survey are 5/8" X 30" and are capped by a 1-1/4" plastic identification cap stamped "SVE - 8127".

The above described property was surveyed by S. Vince Evans, Ohio Registered Surveyor No. 8127, on September 21, 2004.

Vin and

S. Vince Evans, P. S. 8127

Survey by: SVE Surveying S. Vince Evans, P. S. 8127 37381 Davis Chapel Road Logan, Ohio 43138 Phone (740) 380-3884 FAX (740) 380-0134

> Approved - Mathematically Hocking County Engineer's Office

BY (1) DATE 09-22-04



SURVEY DESCRIPTION OF A 30 FEET WIDE BY 1163.26 FEET LONG CENTERLINE EASEMENT OF INGRESS AND EGRESS FOR MARGARET TUCKER AND LANA WALL

Situated in Washington Township, Hocking County, Ohio; being part of the Southeast quarter of Section 6, Township 13, Range 17, and being more particularly described as follows:

Being part of a 45.81 acre tract as described in deed book Volume OR38, Page 690 to Margaret Tucker and Lana Wall.

Commencing at a 42" oak tree at the Northwest corner of the Southeast quarter of Section 6, from which a 1" iron pin found bears South 01 degrees 54 minutes 00 seconds West a distance of 13.75 feet; Thence with the west line of the Southeast quarter, South 05 degrees 36 minutes 48 seconds West a distance of 1683.79 feet to a Point in the centerline of County Road 306 (Black Jack Road), passing a 1" iron pin found at a distance of 1651.02 feet;

Thence with the centerline of said County Road 306 (Black Jack Road), South 60 degrees 46 minutes 38 seconds East a distance of 297.18 feet to a Point and being the point of **Beginning** of the 30 feet wide centerline easement of ingress and egress to be described;

Thence leaving the centerline of said County Road 306 (Black Jack Road) and with the centerline of said easement, North 09 degrees 04 minutes 20 seconds East a distance of 86.24 feet to a MAG nail set;

Thence with the centerline of said easement, the following bearings and distances:

1) North 43 degrees 31 minutes 07 seconds East a distance of 101.31 feet to a MAG nail set;

2) North 09 degrees 07 minutes 27 seconds East a distance of 171.66 feet to a MAG nail set;

3) North 34 degrees 32 minutes 19 seconds East a distance of 192.24 feet to a MAG nail set;

4) North 40 degrees 38 minutes 57 seconds East a distance of 249.55 feet to a MAG nail set;

5) North 35 degrees 37 minutes 04 seconds East a distance of 117.55 feet to a MAG nail set;

6) North 52 degrees 27 minutes 50 seconds East a distance of 75.25 feet to a MAG nail set;

7) South 84 degrees 06 minutes 46 seconds East a distance of 181.01 feet to a MAG nail set and being the end of the 30 feet wide centerline easement of ingress and egress, subject to the public easement of said County Road 306 (Black Jack Road) and any other public or private easements of record.

The above centerline easement was based upon information obtained from tax maps, deed descriptions, previous surveys, existing monumentation, an existing public road. The reference bearing for this survey is the west line of the Southeast quarter as South 05 degrees 36 minutes 48 seconds West. Bearings are based upon an assumed meridian and are to denote angles only.

All iron pins set by this survey are 5/8" X 30" and are capped by a 1-1/4" plastic identification cap stamped "SVE - 8127".

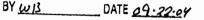
The above described property was surveyed by S. Vince Evans, Ohio Registered Surveyor No. 8127, on September 21, 2004.

-2

S. Vince Evans, P. S. 8127

Survey by: SVE Surveying S. Vince Evans, P. S. 8127 37381 Davis Chapel Road Logan, Ohio 43138 Phone (740) 380-3884 FAX (740) 380-0134

> Approved - Mathematically Hocking County Engineer's Office





SURVEY DESCRIPTION OF A 7.338 ACRE TRACT FOR MARGARET TUCKER AND LANA WALL

Situated in Washington Township, Hocking County, Ohio; being part of the Southeast quarter of Section 6, Township 13, Range 17, and being more particularly described as follows:

Being part of a 45.81 acre tract as described in deed book Volume OR38, Page 690 to Margaret Tucker and Lana Wall.

Commencing at a 42" oak tree at the Northwest corner of the Southeast quarter of Section 6, from which a 1" iron pin found bears South 01 degrees 54 minutes 00 seconds West a distance of 13.75 feet;

Thence with the west line of the Southeast quarter, South 05 degrees 36 minutes 48 seconds West a distance of 1683.79 feet to a Point in the centerline of County Road 306 (Black Jack Road), passing a 1" iron pin found at a distance of 1651.02 feet;

Thence with the centerline of said County Road 306 (Black Jack Road), South 60 degrees 46 minutes 38 seconds East a distance of 248.71 feet to a Point and being the point of **Beginning** of the tract of land to be described;

Thence leaving the centerline of said County Road 306 (Black Jack Road), North 23 degrees 27 minutes 59 seconds East a distance of 333.01 feet to a 5/8" iron pin set, passing a 5/8" iron pin set at a distance of 17.49 feet;

Thence North 31 degrees 19 minutes 22 seconds East a distance of 484.61 feet to a 5/8" iron pin set; Thence North 84 degrees 23 minutes 12 seconds West a distance of 150.00 feet to a 5/8" iron pin set; Thence North 05 degrees 36 minutes 48 seconds East a distance of 480.00 feet to a 5/8" iron pin set; Thence South 84 degrees 23 minutes 12 seconds East a distance of 490.99 feet to a 5/8" iron pin set; Thence South 05 degrees 36 minutes 48 seconds West a distance of 480.00 feet to a 5/8" iron pin set; Thence South 05 degrees 36 minutes 48 seconds West a distance of 480.00 feet to a 5/8" iron pin set; Thence North 84 degrees 23 minutes 12 seconds West a distance of 230.00 feet to a 5/8" iron pin set; Thence North 84 degrees 23 minutes 12 seconds West a distance of 525.90 feet to a 5/8" iron pin set; Thence South 31 degrees 19 minutes 59 seconds West a distance of 335.11 feet to a 5/8" iron pin set; Thence South 23 degrees 27 minutes 59 seconds West a distance of 335.11 feet to a Point in the centerline of said County Road 306 (Black Jack Road), passing a 5/8" iron pin set at a distance of 308.64 feet; Thence with the centerline of said County Road 306 (Black Jack Road), North 62 degrees 30 minutes 58 seconds West a distance of 36.37 feet to a Point;

Thence with the centerline of said County Road 306 (Black Jack Road), North 60 degrees 46 minutes 38 seconds West a distance of 64.04 feet to the point of beginning and containing 7.338 acres, more or less, subject to the public easement of said County Road 306 (Black Jack Road) and any other public or private easements of record.

The above 7.338 acre tract was based upon information obtained from tax maps, deed descriptions, previous surveys, existing monumentation, an existing public road. The reference bearing for this survey is the west line of the Southeast quarter as South 05 degrees 36 minutes 48 seconds West. Bearings are based upon an assumed meridian and are to denote angles only.

All iron pins set by this survey are 5/8" X 30" and are capped by a 1-1/4" plastic identification cap stamped "SVE - 8127".

The above described property was surveyed by S. Vince Evans, Ohio Registered Surveyor No. 8127, on September 21, 2004.

m

S. Vince Evans, P. S. 8127

Survey by: SVE Surveying S. Vince Evans, P. S. 8127 37381 Davis Chapel Road Logan, Ohio 43138 Phone (740) 380-3884 FAX (740) 380-0134

> Approved - Mathematically Hocking County Engineer's Office

BY WIS DATE 09-22-04



WASHINGTON 6 6.8504A4. ASSOCIATES SITUATEIN THE WEST HALF 10 × 10 PROFESSIONAL LAND SURVEYORS GEORGE OF THE SOUTHWEST QUARTER BUILDING PLANS OF SECTION 6, T/3N, RITW **•LOTS & FARM SURVEYS** WASHINGTON TOWNSHIP, GEORGE F. SUB-DIVISIONS SEYMOUR HOCKING COUNTY •LAND PLANNING S-6044 CONSTRUCTION -55 OHIO Į. શ SEYMOUR GISTEPE S URVE 9231 4 P.O. BOX 624 LOGAN, OHIO 43138 SURVEY FOR: SEFF COTTRILL 385-5954 V06951A \$100 "B" EXHIBIT REFERENCES: 50 1 oc DEEDS AS NOTED County X TAX MADS KLINE PRENDUS SULVEYS Poro #300 208-291 HAALES 700 It size 28, BERCHURCH 06"E 56 R Y3 18.0'_ N36°57'38"W × 6.8504 ALRES YS8.00' VOHUSON イン 121-408 SINAKIES 294.ES CLARICE . 208 15'WIDE INGRESS-EGRESS NORTH BANK OF EASEMENT く RESERVED by 20 CREEK - N48 42'11"E CHARLES KLINE 5 m FROM THE CENTER 1 10 Ś OF THE COUNTY RD TO THE NORTH BANK OF CREEK ĝ N72052'20'h 5 N 81°28'16"W N37º18'48'W LEGEND D= 56 x 30" I.AN W/PLASTIC I.D. CAP STAMPED "SEYNOUR GASSE," SET 551023'W -81.85 = POINT = STONE FOUND 3 NOTE; BEARINGS DERIVED FROM MONUMENTS FOUND ON Ś THE EAST LINE OF THE WEST HALF OF THE SOUTHWEST QUARTER 49 8°46' OF SEC. 6 AS BEANING 58°46'53"W AND ARE FOR THE 8 S.E. COR. OF PETERMINATION OF ANGLES ONLY 25 W. YA OF THE S.W. Y4 OF SEC. 6 5 Approved Mathematically SEC.6 SEC.7 ounty Engineer's office Date 9-25-95 714 PLAT PREPARED FROM SULVEY MADE UNDER MY SUPERVISION 9-4-95 BY engy Symour PROFESSIONAL KULVEYOR NO. 6044

Being a part of the tract of land that is now or formerly in the name of Charles Kline as recorded in Deed Book 208 at page 291, Hocking County Recorder's Office, said tract being part of the west half of the southwest quarter in Section 6, T13N, R17W, Washington Township, Hocking County, State of Ohio and being more particularly described as follows:

a 5/8" pin with a 30" plastic Х iron Beginning at identification cap set on the grantor's east line, the east line of the west half of the southwest guarter and the north bank of a creek from which a stone found on the southeast corner of the west half of the southwest quarter of Section 6 bears South 08 degrees 46 minutes 53 seconds West a distance of 1229.49 feet;

Thence leaving the grantor's east line and the east line of the west half of the southwest quarter and with a new line along

- identification cap set;
- North 70 degrees 24 minutes 47 seconds West a distance of 135.74 feet to a 5/8" X 30" iron pin with a plastic [2] identification cap set;
- South 51 degrees 23 minutes West a distance of 92.96 feet [3] to a 5/8" X 30" iron pin with a plastic identification cap set;
- North 37 degrees 18 minutes 48 seconds West a distance of [4] 94.10 feet to a 5/8" X 30" iron pin with a plastic identification cap set;
- North 72 degrees 52 minutes 20 seconds West a distance of [5] 95.71 feet to a 5/8" X 30" iron pin with a plastic identification cap set;
- North 60 degrees 58 minutes 30 seconds West a distance of 168.00 feet to a 5/8" X 30" iron pin with a plastic [6] identification cap set;
- North 48 degrees 42 minutes 11 seconds East a distance of [7] 90.10 feet to a 5/8" X 30" iron pin with a plastic identification cap set;
- North 07 degrees 47 minutes 05 seconds West a distance of [8]
- 140.32 feet to a $5/8" \times 30"$ iron pin with a plastic identification cap set, and; North 36 degrees 57 minutes 38 seconds West a distance of 102.13 feet to a $5/8" \times 30"$ iron pin with a plastic [9] identification cap set;

Thence leaving the north bank of the creek and continuing with a new line through the grantor's land, North 54 degrees 56 minutes 06 seconds East, passing through a 5/8" X 30" iron pin with a plastic identification cap set at 334.98 feet, going a total distance of 350.29 feet to a point in the center of County Road No. 306;

Thence continuing with a new line along the center of said road the following two courses: [1] South 59 degrees 45 minutes 11 seconds East a distance of

- 190.91 feet to a point, and;
- South 60 degrees 41 minutes 14 seconds East a distance of [2] 238.40 feet to a point on the east line to the grantor and the east line of the west half of the southwest quarter;

[continued on page 2]

Page 1 of 2



Thence leaving the center of said road and along the easterly line to the grantor and the east line of the west half of the southwest quarter, South 08 degrees 46 minutes 53 seconds West, passing through a $5/8" \times 30"$ iron pin with a plastic identification cap set at 18.00 feet, going a total distance of 458.00 feet to the place of beginning, containing 6.8504 acres, more or less, and subject to the right of way of County Road No. 306 and all easements of record.

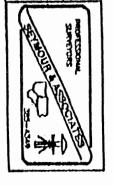
A 15.0 foot wide ingress-egress easement is being reserved along the easterly line of the above described tract as shown on Exhibit "B" attached and made a part hereof.

All 5/8" X 30" iron pins with plastic identification caps set are stamped "Seymour & Associates".

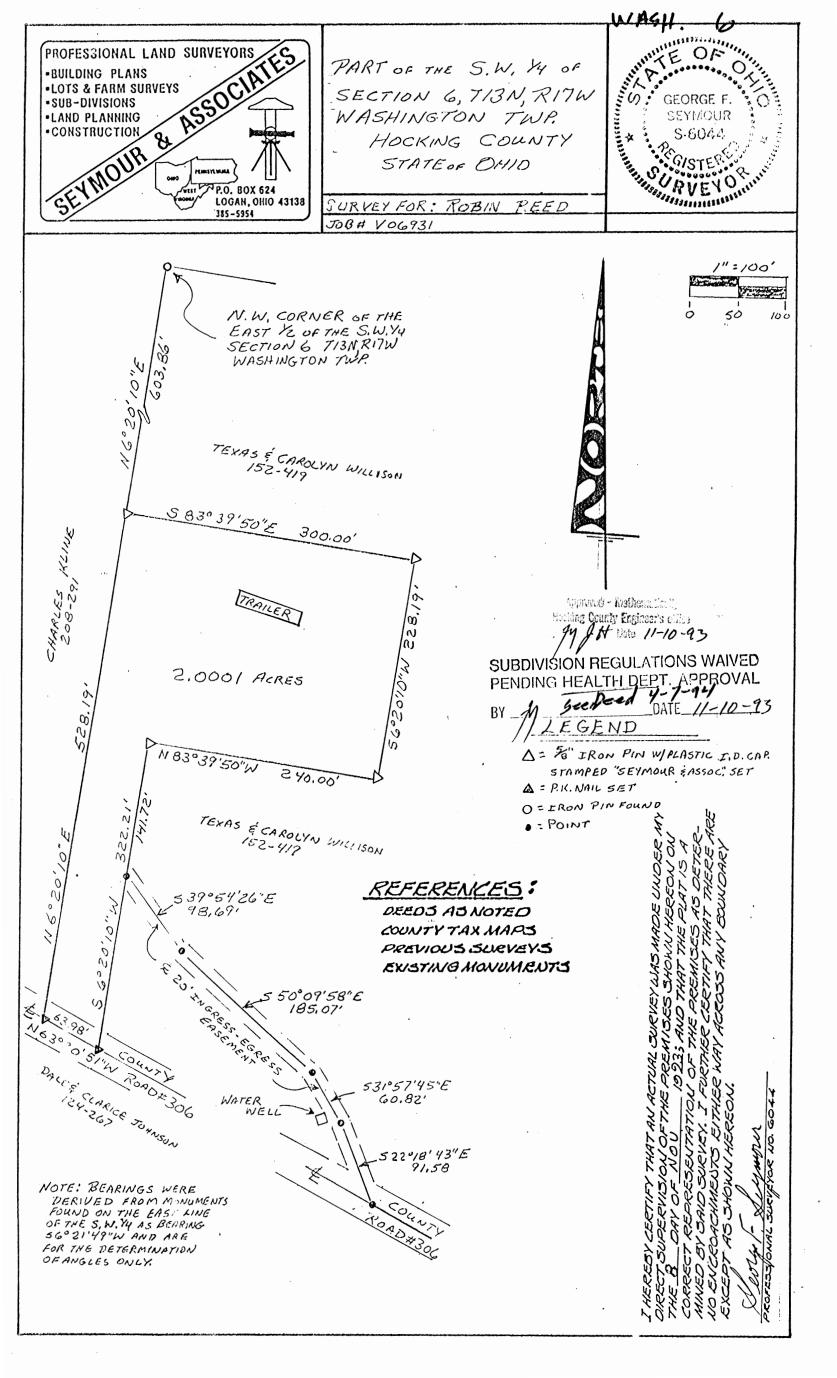
The bearings used in the above described tract were based on monuments found on the east line of the west half of the southwest quarter of Section 6 as bearing South 08 degrees 46 minutes 53 seconds West and are for the determination of angles only.

The above described tract was surveyed by George F. Seymour, Ohio Professional Surveyor No. 6044, September 4, 1995.

> Approved Mathematically Hocking County Engineer's office Date 9-25-95



Page 2 of 2



Being a part of the tract of land that is now or formerly in the name of Texas and Carolyn Willison as recorded in Deed Book 152 at page 419, Hocking County Recorder's Office, said tract being part of the southwest quarter of Section 6, T13N, R17W, Washington Township, Hocking County, State of Ohio and being more particularly described as follows:

Beginning at a 5/8" iron pin with a plastic identification cap set on the grantor's west line and the west line of the east half of the southwest quarter of Section 6 from which an iron pin found on the northwest corner of the east half of the southwest quarter of said section bears, North 06 degrees 20 minutes 10 seconds East a distance of 603.86 feet;

Thence leaving the west line of the east half of the southwest quarter and the grantor's west line and with a new line through the grantor's land the following four courses:

- [1] South 83 degrees 39 minutes 50 seconds East a distance of 300.00 feet to a 5/8" iron pin with a plastic identification cap set;
- [2] South 06 degrees 20 minutes 10 seconds West a distance of 228.19 feet to a 5/8" iron pin with a plastic identification cap set;
- [3] North 83 degrees 39 minutes 50 seconds West a distance of 240.00 feet to a 5/8" iron pin with a plastic identification cap set, and;
- [4] South 06 degrees 20 minutes 10 seconds West a distance of 322.21 feet to a P.K. nail set in the center of County Road No. 306 and on the grantor's south line;

Thence along the center of said road and the grantor's south line, North 63 degrees 20 minutes 51 seconds West a distance of 63.98 feet to a P.K. nail set on the grantor's southwest corner and on the west line of the east half of the southwest quarter;

Thence leaving the center of said road and along the grantor's west line and the west line of the east half of the southwest quarter, North 06 degrees 20 minutes 10 seconds East a distance of 528.19 feet to the place of beginning, containing 2.0001 acres, more or less, and subject to the right of way of County Road No. 306 and all easements of record.

Also included with the above described tract is a 20.0 foot wide easement for ingress and egress and being more particularly described as follows:

Beginning at a point on an easterly line of the above described tract from which a P.K. nail set on a southeast corner of said tract bears, South 06 degrees 20 minutes 10 seconds West a distance of 180.49 feet;

Thence leaving the line of the above described tract and along the center of said easement the following four courses:

 South 39 degrees 54 minutes 26 seconds East a distance of 98.69 feet to a point;

[continued on page 2]

- [2] South 50 degrees 09 minutes 58 seconds East a distance of 185.07 feet to a point;
- [3] South 31 degrees 57 minutes 45 seconds East a distance of 60.82 feet to a point, and;
- [4] South 22 degrees 18 minutes 43 seconds East a distance of 91.58 feet to a point in the center of County Road No. 306.

All 5/8" iron pins with plastic identification caps set are stamped "Seymour & Associates".

The bearings used in the above described tract were derived from monuments found on the east line of the southwest quarter as bearing South 06 degrees 21 minutes 49 seconds West and are for the determination of angles only.

The above described tract was surveyed by George F. Seymour, Ohio Professional Surveyor No. 6044, November 8, 1993.

Reptorald - Material moding County Engineer's cilica M-f. H. Dato 11-10-93

SUBDIVISION REGULATIONS WAIVED PENDING HEALTH DEPT. APPROVAL

BY ______ DATE _____ DATE _____ J-10-93 SEE DEED 4-7-94

1 Marsh stone NECO W2. 5E'4 500 C Wash. Twp. Sellout 4.19Yout Mrs O.E Norris Grantor Pt W12 SE's Section 6 TI3H: RITH Washington Twp Hocking County Chio 9-15E 151.11 1,0 16/2100' Sorvey by A.M.Beabisht 10" Ash 1178-15 826,30 Los an Ohio Mar 1322, 1913 N JE IV ****) うい PHW2 SEA 5006. 11/2 00 MIS DE Norris Granter 10 2111 4.1980 ac = as in いいちょう rence 05 J9212"E 764.14 ID IA" Pine M. 91-96.95 LM. 3º 48'E 58.39' Spike × E Black Sack Donated, June 1982, by LEERT W. SEABRIGHT, P.E., P.(COUNTY ENGINEER 1949 - 190 10

MRS. O. E. NORRIS Sellout 4.1980 Ac. Pt. W¹/₂ SE¹/₄ Sec. 6, Washington Twp. Hocking County, Ohio

Being a part of the West half of the Southeast Quarter of Section 6, Washington Tonship, T13N, R17W, Hocking County and State of Ohio, lying along the east line of said half Quarter and abutting the center line of Black Jack Road on the South and more particularly described as commencing at the marked stone set at the northeast corner of said West half of the Southeast quarter; thence South 6 degrees - 19 minutes - 17 seconds West 1418.67 feet along said east line of the half quarter to an iron pin set in the fence line for the place of beginning for the tract of land herein conveyed; thence continuing along said east line of the half quarter, South 6 degrees - 36 minutes - 16 seconds West 764.14 feet to the said center line of Black Jack Road and passing an iron pin at 735.43 feet, also set in the said fence row; thence on said center line of Black Jack Road the following two courses, in order ----North 54 degrees - 11 minutes West 171.23 feet to a spike, and North 61 degrees - 44 minutes West 159.44 feet to a spike; thence leaving said center line of the road, North 8 degrees - 48 minutes East 58.39 feet to an iron pin, a 14-inch Pine bears South 70 degrees East 11 feet; thence North 8 degrees - 59 minutes - 12 seconds East 335.27 feet to an iron pin; thence North 36 degrees - 12 minutes East 263.88 feet to a point and passing an iron pin at 256.20 feet from which pin a 10-inch Ash bears North 78 degrees - 15 minutes East 26.30 feet;

thence South 82 degrees - 59 minutes - 45 seconds East 151.14 feet to the place of beginning, containing 4.1980 acres, more or less, subject to the right of way of said Black Jack Road.

The description for this tract of land conveyed was prepared by Albert Seabright from survey made by him March 13-27, 1973.

-2-

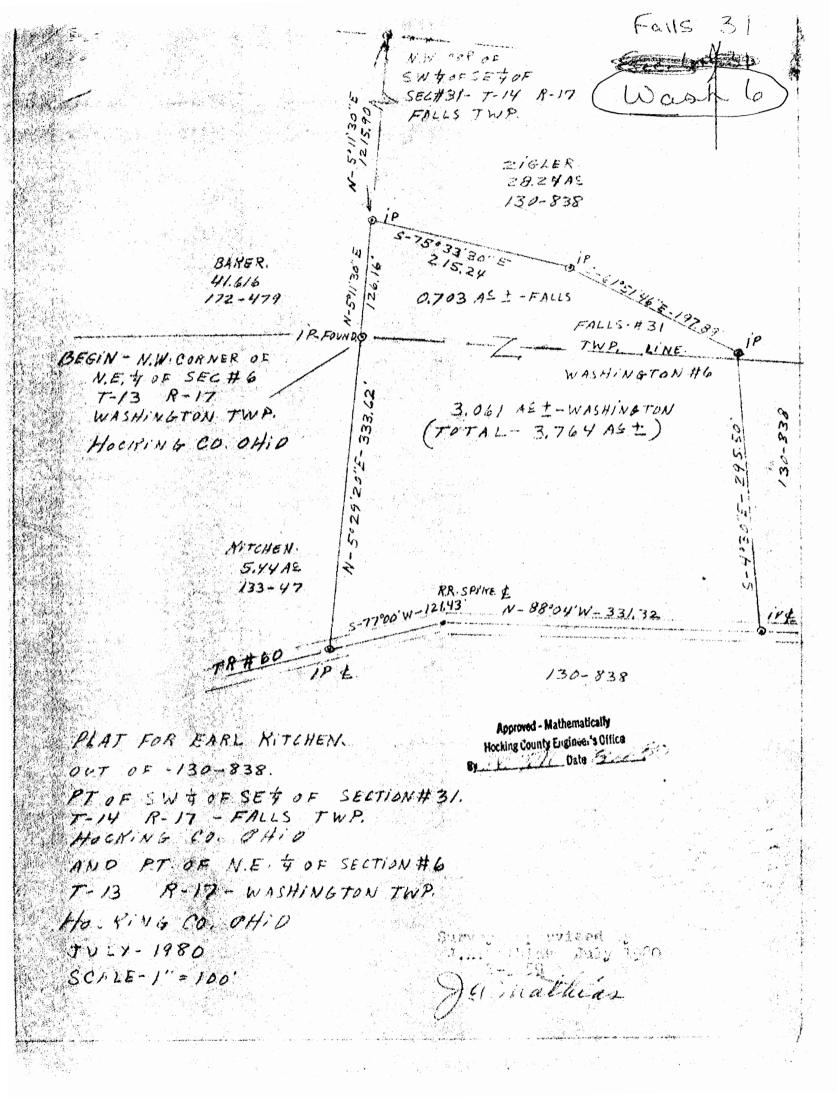
Mrs. OE houris Sellout 4.1980 ac. It Wiz SE'G Seul Wash for Typ. Hozh (ty "ch Being a part of the West half of the South East Chrants of Section & Washington Tomskys T 13N' RITW, Noching County al Shale of Ohn Lying along the east line of said half Charter al ability the center line of Black Jack Road a the South al more particularly described as comment at the marked stome set at the north east come of said Wenthalf of the South East Quarter, there South &- 19- 17" West 1418.67 f aling said east line of the half quarter to any non prin set conveyed; in the fine line of the plant begining for the tweet of land hunder of the half quarter, South 6°-36'- 16" Wart 764 14 ft to the said cute lie of Blach Jach Road and passing an non pin at 13643 ft, and see the set in the said fence now? there on paid citer lie of Black Jack Road the following two Courses North 54-11 West 171. 23 At to a spike, and North 61°- 49' Went 159.44 to a propine' Thrue leaving said centro line of the road, North 8°. 48 East 58.39 Atom in pri. a 14 meh Pire beaus South 70° East 11. ft; Thue North 8-59-12" East 335. 27 At its om in pring theme North 36-12' East 263.88 At to a point al passing on rins pin at 256 20 of from which is 10 mil Ash bean North 78° 15 Bart 26 30 / there Series 82° 59- 45 East 151.14 It to the place of beging, cutany 4. 1980 acus more a less subject to the right of way of send Black Jack Rovid. Over

IP The description for this teat of laid enoyed was prepared by albert Seabings from sering make by him Mach 13-27 1973

Mrs O. C. norris Logen Ohio Rund Dilwing on Black Jech Road, For perine, Sung Plant al Dacuptar 4.1980 tract, part W's. SB & Sec & Washyton Tup Hochy Conty May 13-27 1873 A be conveyed to The Kingpep of Columbre \$188.75

мана Мала

· · ·



DESCRIPTION FOR EARL KITCHEN IN CECTION 31, FALLS TOWNSHIP, AND SECTION 6, WASHINGTON TO LUTIP.

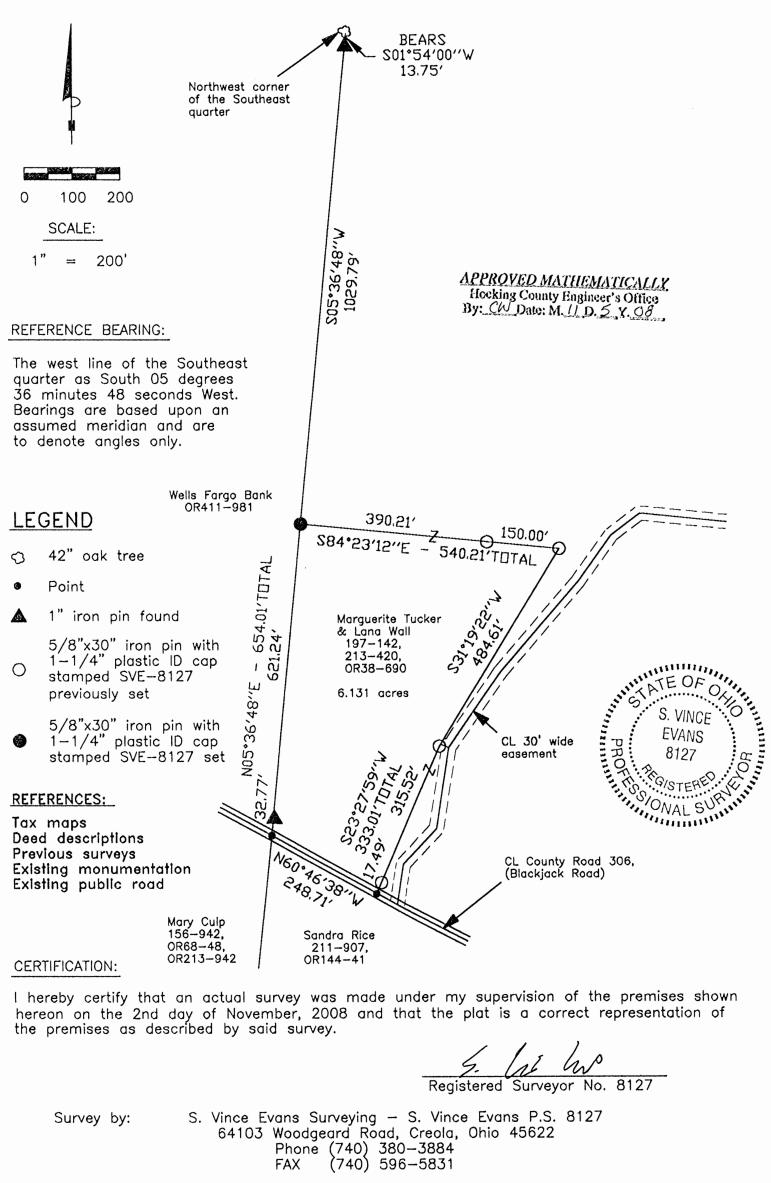
Being a part of Section 31, Township 14, R nge 17, Falls Township and Section 6, Township 13, Runge 17, Washington Township, Hocking County, Ohio and described as follows: Beginning at the Northwest Corner of the Northe t 2 of Saction 6, Township 13, Range 17, Washington Township, Hocking County, Ohio an iron pin; thence North 5 degrees 11 minutes 30 seconds East 126.16 feet to an iron pin; thence South 75 degrees 33 minutes 30 seconds East 215.24 feet to an iron pin; thence South 61 degrees 51 minutes 46 seconds East 197.89 feet to an iron pin; thence South 4 degrees 30 minutes East 295.50 feet to an iron pin in the Center of Mashington Township Road #60; thence with the Center of said Road #60 North 88 degrees 04 minutes Test 331.32 feet to a Reilrond Spike; thence South 77 degrees 00 minutes West 121.43 feat to an iron pin; thence leaving said Road #60, North 5 degrees 29 minutes 20 seconds East, 333.62 feet to the place of beginning, containing 0.703 acro in Section 31, Falls Township, and 3.061 Acres in Section 6, Washington Township, Hocking County Ohio and being Subject to lagel Youd Right-of-Way.

Survey Supervised by Jan Mathias

And the Lounty Enginee's Office Approved - Mathematically

Washington Twp. Sec. 6/6.131 Ac.

Situated in Washington Township, Hocking County, Ohio; being part of the Southeast quarter of Section 6, Township 13, Range 17.



SURVEY DESCRIPTION OF A 6.131 ACRE TRACT FOR LANA WALL

Situated in Washington Township, Hocking County, Ohio; being part of the Southeast quarter of Section 6, Township 13, Range 17, and being more particularly described as follows:

Being part of a 45.81101 acre tract as described in deed book Volume OR38, Page 690, Volume 213, Page 420, and Volume 197, Page 142, to Marguerite Tucker and Lana Wall.

Commencing at a 42" oak tree at the Northwest corner of the Southeast quarter, from which a 1" iron pin found bears South 01 degrees 54 minutes 00 seconds West a distance of 13.75 feet;

Thence with the west line of the Southeast quarter, South 05 degrees 36 minutes 48 seconds West a distance of 1029.79 feet to a 5/8" iron pin set and being the point of Beginning of the tract of land to be described;

Thence leaving the west line of the Southeast quarter, South 84 degrees 23 minutes 12 seconds East a distance of 540.21 feet to a 5/8" iron pin previously set, passing a 5/8" iron pin previously set at a distance of 390.21 feet;

Thence South 31 degrees 19 minutes 22 seconds West a distance of 484.61 feet to a 5/8" iron pin previously set;

Thence South 23 degrees 27 minutes 59 seconds West a distance of 333.01 feet to a Point in the centerline of County Road 306 (Blackjack Road), passing a 5/8" iron pin previously set at a distance of 315.52 feet;

Thence with the centerline of said County Road 306 (Blackjack Road), North 60 degrees 46 minutes 38 seconds West a distance of 248.71 feet to a Point on the west line of the Southeast quarter;

Thence leaving the centerline of said County Road 306 (Blackjack Road), North 05 degrees 36 minutes 48 seconds East a distance of 654.01 feet, passing a 1" iron pin found at a distance of 32.77 feet, to the point of beginning and containing 6.131 acres, more or less, subject to the public easement of said County Road 306 (Blackjack Road) and any other public or private easements of record.

The above 6.131 acre tract was based upon information obtained from tax maps, deed descriptions, previous surveys, existing monumentation, an existing public road. The reference bearing for this survey is the west line of the Southeast quarter as South 05 degrees 36 minutes 48 seconds West. Bearings are based upon an assumed meridian and are to denote angles only.

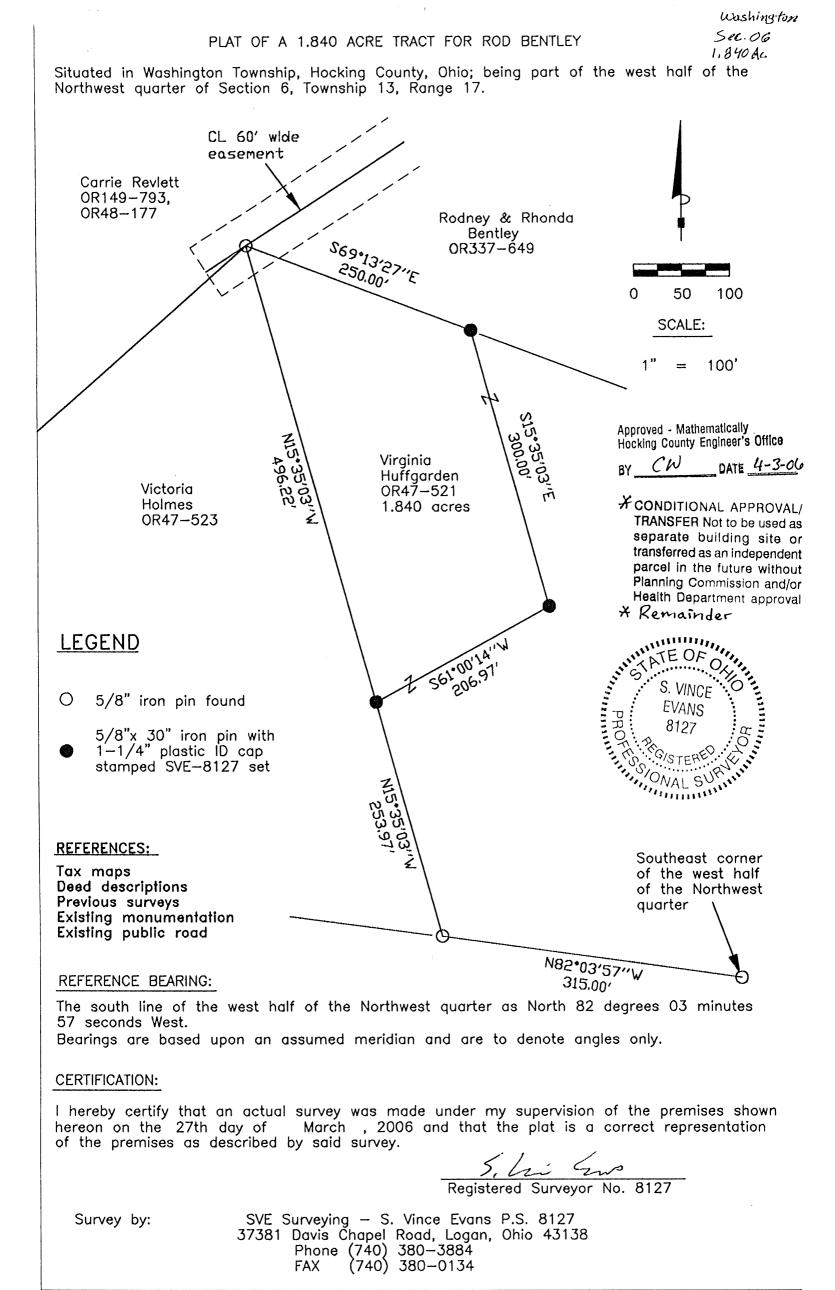
All iron pins set or previously set by this survey are 5/8" X 30" and are capped by a 1-1/4" plastic identification cap stamped "SVE - 8127".

The above described property was surveyed by S. Vince Evans, Ohio Registered Surveyor No. 8127, on November 2, 2008.

5. Vince Evans, P. S. 8127

Survey by: S. Vince Evans Surveying S. Vince Evans, P. S. 8127 64103 Woodgeard Road Creola, Ohio 45622 Phone (740) 380-3884 FAX (740) 596-5831

11111111 E OF PROT IN O, (LEEBSCICER' APPROYED MATHEMATICALLY VINCE Hocking County Engineer's Office EVANS By: CW Date: M. 11 D. 5 Y. 08 8127 SIONAL *********



SURVEY DESCRIPTION OF A 1.840 ACRE TRACT FOR ROD BENTLEY

Situated in Washington Township, Hocking County, Ohio; being part of the west half of the Northwest quarter of Section 6, Township 13, Range 17; and being more particularly described as follows:

Being part of a 6.218 acre tract as described in deed book Volume OR47, Page 521, to Virginia Huffgarden.

Commencing at a 5/8" iron pin found at the Southeast corner of the west half of the Northwest quarter; Thence with the south line of the west half of the Northwest quarter, North 82 degrees 03 minutes 57 seconds West a distance of 315.00 feet to a 5/8" iron pin found;

Thence leaving the south line of the west half of the Northwest quarter, North 15 degrees 35 minutes 03 seconds West a distance of 253.97 feet to a 5/8" iron pin set, and being the point of Beginning of the tract of land to be described;

Thence North 15 degrees 35 minutes 03 seconds West a distance of 496.22 feet to a 5/8" iron pin found;

Thence South 69 degrees 13 minutes 27 seconds East a distance of 250.00 feet to a 5/8" iron pin set;

Thence South 15 degrees 35 minutes 03 seconds East a distance of 300.00 feet to a 5/8" iron pin set;

Thence South 61 degrees 00 minutes 14 seconds West a distance of 206.97 feet to the point of beginning and containing 1.840 acres, more or less, subject to any public or private easements of record.

The above 1.840 acre survey was based upon information obtained from tax maps, deed descriptions, previous surveys, existing monumentation, and an existing public road. The reference bearing for this survey is the south line of the west half of the Northwest quarter as North 82 degrees 03 minutes 57 seconds West. Bearings are based upon an assumed meridian and are to denote angles only.

All iron pins set by this survey are 5/8" by 30" and are capped by a 1-1/4" plastic identification cap stamped "SVE-8127".

The above described property was surveyed by S. Vince Evans, Ohio Registered Surveyor No. 8127, on March 27, 2006.

5. 6 20 S. Vince Evans, P. S. 8127

Survey by: SVE Surveying S. Vince Evans, P. S. 8127 37381 Davis Chapel Road Logan, Ohio 43138 Phone (740) 380-3884 FAX (740) 380-0134



Approved - Mathematically Hocking County Engineer's Office DATE 4-3-06 CW BY

CONDITIONAL APPROVAL/ TRANSFER Not to be used as separate building site or transferred as an independent parcel in the future without Planning Commission and/or Health Department approval

* Remainder

NR393-226

SURVEY DESCRIPTION OF A 1.840 ACRE TRACT FOR ROD BENTLEY

Situated in Washington Township, Hocking County, Ohio; being part of the west half of the Northwest quarter of Section 6, Township 13, Range 17; and being more particularly described as follows:

Being part of a 6.218 acre tract as described in deed book Volume OR47, Page 521, to Virginia Huffgarden.

Commencing at a 5/8" iron pin found at the Southeast corner of the west half of the Northwest quarter; Thence with the south line of the west half of the Northwest quarter, North 82 degrees 03 minutes 57 seconds West a distance of 315.00 feet to a 5/8" iron pin found;

Thence leaving the south line of the west half of the Northwest quarter, North 15 degrees 35 minutes 03 seconds West a distance of 253.97 feet to a 5/8" iron pin set, and being the point of Beginning of the tract of land to be described;

Thence North 15 degrees 35 minutes 03 seconds West a distance of 496.22 feet to a 5/8" iron pin found;

Thence South 69 degrees 13 minutes 27 seconds East a distance of 250.00 feet to a 5/8" iron pin set;

Thence South 15 degrees 35 minutes 03 seconds East a distance of 300.00 feet to a 5/8" iron pin set;

Thence South 61 degrees 00 minutes 14 seconds West a distance of 206.97 feet to the point of beginning and containing 1.840 acres, more or less, subject to any public or private easements of record.

The above 1.840 acre survey was based upon information obtained from tax maps, deed descriptions, previous surveys, existing monumentation, and an existing public road. The reference bearing for this survey is the south line of the west half of the Northwest quarter as North 82 degrees 03 minutes 57 seconds West. Bearings are based upon an assumed meridian and are to denote angles only.

All iron pins set by this survey are 5/8" by 30" and are capped by a 1-1/4" plastic identification cap stamped "SVE-8127".

The above described property was surveyed by S. Vince Evans, Ohio Registered Surveyor No. 8127, on March 27, 2006.

Vince Evans, P. S. 8127

Survey by: SVE Surveying S. Vince Evans, P. S. 8127 37381 Davis Chapel Road Logan, Ohio 43138 Phone (740) 380-3884 FAX (740) 380-0134



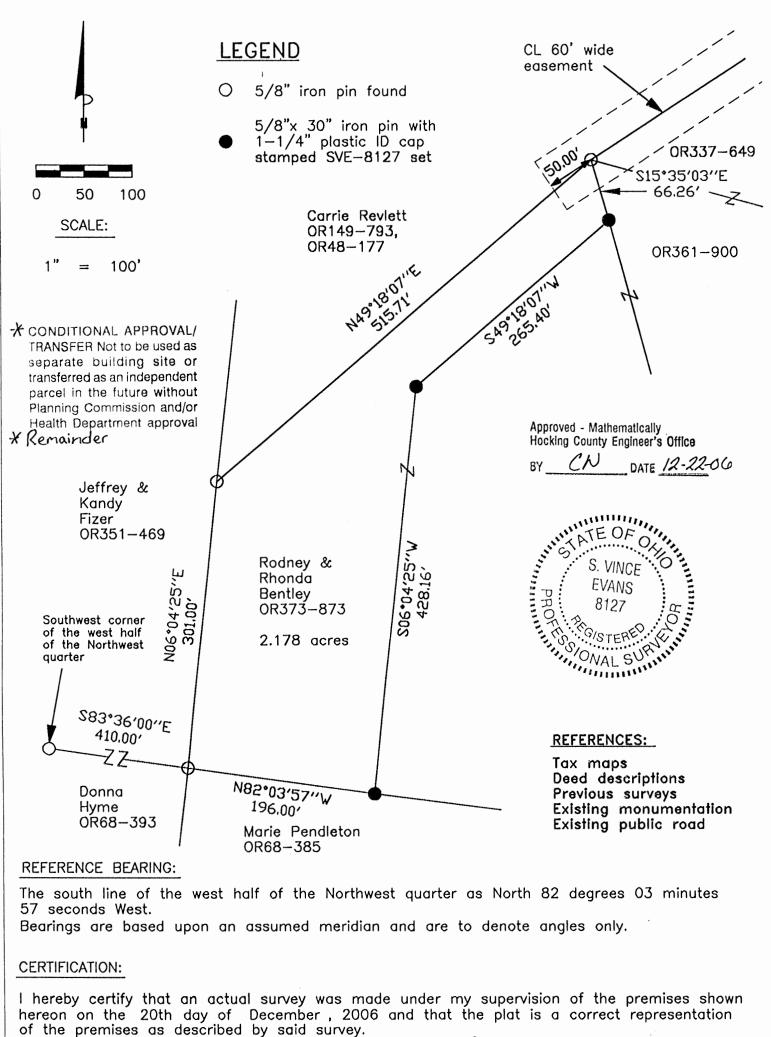
Approved - Mathematically Hocking County Engineer's Office CW DATE 4-3-06 *CONDITIONAL APPROVAL/ TRANSFER Not to be used as separate building site or transferred as an independent parcel in the future without Planning Commission and/or Health Department approval * Remainder

HOCKING COUNTY HEALTH DIST Subdivision degulations waived C = R = dDATE * comment - The 1.84 ac. split was "poroved per the 3/27/06 meeting of Hocking Co. Planning Commission. The verninder of the Original parent tract becomes a conditional tract and can only be transferred to an abutist indowner



Washington Twp. Sec. 2, 178 Ac. Sec. 06

Situated in Washington Township, Hocking County, Ohio; being part of the west half of the Northwest quarter of Section 6, Township 13, Range 17.



S. Min Curs Registered Surveyor No. 8127

Survey by:

SVE Surveying — S. Vince Evans P.S. 8127 37381 Davis Chapel Road, Logan, Ohio 43138 Phone (740) 380—3884 FAX (740) 380—0134

SURVEY DESCRIPTION OF A 2.178 ACRE TRACT FOR ROD BENTLEY

Situated in Washington Township, Hocking County, Ohio; being part of the west half of the Northwest quarter of Section 6, Township 13, Range 17; and being more particularly described as follows:

Being part of a 6.198 acre tract as described in deed book Volume OR373, Page 873, to Rodney and Rhonda Bentley.

Commencing at a 5/8" iron pin found at the Southwest corner of the west half of the Northwest quarter; Thence with the south line of the west half of the Northwest quarter, South 83 degrees 36 minutes 00 seconds East a distance of 410.00 feet to a 5/8" iron pin found, and being the point of Beginning of the tract of land to be described;

Thence leaving the south line of the west half of the Northwest quarter, North 06 degrees 04 minutes 25 seconds East a distance of 301.00 feet to a 5/8" iron pin found;

Thence North 49 degrees 18 minutes 07 seconds East a distance of 515.71 feet to a 5/8" iron pin found;

Thence South 15 degrees 35 minutes 03 seconds East a distance of 66.26 feet to a 5/8" iron pin set;

Thence South 49 degrees 18 minutes 07 seconds West a distance of 265.40 feet to a 5/8" iron pin set;

Thence South 06 degrees 04 minutes 25 seconds West a distance of 428.16 feet to a 5/8" iron pin set on the south line of the west half of the Northwest quarter;

Thence with the south line of the west half of the Northwest quarter, North 82 degrees 03 minutes 57 seconds West a distance of 196.00 feet to the point of beginning and containing 2.178 acres, more or less, subject to any public or private easements of record.

The above 2.178 acre survey was based upon information obtained from tax maps, deed descriptions, previous surveys, existing monumentation, and an existing public road. The reference bearing for this survey is the south line of the west half of the Northwest quarter as North 82 degrees 03 minutes 57 seconds West. Bearings are based upon an assumed meridian and are to denote angles only.

All iron pins set by this survey are 5/8" by 30" and are capped by a 1-1/4" plastic identification cap stamped "SVE-8127".

The above described property was surveyed by S. Vince Evans, Ohio Registered Surveyor No. 8127, on December 20, 2006.

<u>5. (25)</u> S. Vince Evans, P. S. 8127

Survey by: SVE Surveying S. Vince Evans, P. S. 8127 37381 Davis Chapel Road Logan, Ohio 43138 Phone (740) 380-3884 FAX (740) 380-0134

> CONDITIONAL APPROVAL/ TRANSFER Not to be used as separate building site or transferred as an independent parcel in the future without Planning Commission and/or Health Department approval

* Remainder



Approved - Mathematically Hocking County Engineer's Office DATE 12-22-06 CN

Situated in Washington Township, Hocking County, Ohio; being part of the west half of the Northwest quarter of Section 6, Township 13, Range 17; and being more particularly described as follows:

Being part of a 6.198 acre tract as described in deed book Volume OR373, Page 873, to Rodney and Rhonda Bentley.

Commencing at a 5/8" iron pin found at the Southwest corner of the west half of the Northwest quarter; Thence with the south line of the west half of the Northwest quarter, South 83 degrees 36 minutes 00 seconds East a distance of 410.00 feet to a 5/8" iron pin found, and being the point of **Beginning** of the tract of land to be described;

Thence leaving the south line of the west half of the Northwest quarter, North 06 degrees 04 minutes 25 seconds East a distance of 301.00 feet to a 5/8" iron pin found;

Thence North 49 degrees 18 minutes 07 seconds East a distance of 515.71 feet to a 5/8" iron pin found;

Thence South 15 degrees 35 minutes 03 seconds East a distance of 66.26 feet to a 5/8" iron pin set;

Thence South 49 degrees 18 minutes 07 seconds West a distance of 265.40 feet to a 5/8" iron pin set;

Thence South 06 degrees 04 minutes 25 seconds West a distance of 428.16 feet to a 5/8" iron pin set on the south line of the west half of the Northwest quarter;

Thence with the south line of the west half of the Northwest quarter, North 82 degrees 03 minutes 57 seconds West a distance of 196.00 feet to the point of beginning and containing 2.178 acres, more or less, subject to any public or private easements of record.


The above 2.178 acre survey was based upon information obtained from tax maps, deed descriptions, previous surveys, existing monumentation, and an existing public road. The reference bearing for this survey is the south line of the west half of the Northwest quarter as North 82 degrees 03 minutes 57 seconds West. Bearings are based upon an assumed meridian and are to denote angles only.

All iron pins set by this survey are 5/8" by 30" and are capped by a 1-1/4" plastic identification cap stamped "SVE-8127".

The above described property was surveyed by S. Vince Evans, Ohio Registered Surveyor No. 8127, on December 20, 2006.

5. Cario Cario S. Vince Evans, P. S. 8127

Survey by: SVE Surveying S. Vince Evans, P. S. 8127 37381 Davis Chapel Road Logan, Ohio 43138 Phone (740) 380-3884 FAX (740) 380-0134



APPROVED HOCKING COUNTY HEALTH DIST 0/15/07

Approved - Mathematically Hocking County Engineer's Office BY <u>CM</u> DATE <u>12-22-06</u>

SUBDIVISION DEGULATIONS WAIVED BY $\underline{R+}$ DATE $\underline{b-1B-07}$ (*) NOTE - The 2.178 ac. split was approved Per the Nov. 27, 2006 Planning Commission. The remainder of this split is a conditional troot and can only be transferred to an abutting landowner.

BEING A PART OF THE RE/2 OF THE NW/2 OF SEC. 6, WASHINGTON TUP, T-13M, R-17W, HOOKING CO., OHIO

NOTE: CERED BENERICE ADE PARE ON HE BENERICE SKARA OF THE B.000 AC. HEART DESCRIPTED IN OR. VOL. 185, 76.54.

671.27. 29.00 28. W LLW COZ. OF THE E/2 HADDEN DE OF THE NIN A OF 552.31) SEC.6 Tup.) C.EC. PSZEZ m 02.290, 8.24 h б Q (BILEN EXTERS. E) 22 File Litte Z てよう ą CG 30.0 WIDE EASE) ф B (LEND EPEC 9) ANA 89.46055 IJ 231.99 õ. 5.000 Acts 1 ō. NN N F 60 25 (RT. 0-0.R. 250, S. .55) Q 152:2 Ŋ 580.5 5 \mathcal{V} Ŋ . H 369.21 A W 123.85 () Ð Ā XX. HOSCLES 1011 Ś 092.250, 35, 55 EAST & CONTRACT 322°06'07 E 62.10' B 54.57 505 154.59

REFERENCES: COULT TAX SLATS SEVERS OF RELAD DEEDE (AS MORED)

 ∞ (SCALIE !! "=200) 0 = 75 xx 200 David u/1/4" PLASTER ID COD DAVID "MPBS-1803" @ = 1" stor PSPS(=) W/2" PLATTER OD. CAP STANDED "VISED 5-6376"

Approved - Mathematically Hocking County Engineer's Office

BY WB DATE 02-13-2006

11 37 PLAT PLANED PROM SLAND MED.I. 2002, RY: HORSEL P. 2-13-00 ED DEVICE AU. 6803 ASTEREES CALO

6.25.22

DESCRIPTION OF SURVEY FOR MR. BRIAN SAMPSON

Being a part of the tract of land transferred to Mae Heigle in Vol. 250, Pg. 55, Hocking Co. Official Records, situated in the E $\frac{1}{2}$ of the NW $\frac{1}{4}$ of Sec. 6, Washington Twp., T-13N, R-17W, Hocking Co., Ohio, and being more particularly described as follows:

Beginning at a point in the center of Twp. Rd. No. 60 from which an iron pipe found on the NW corner of the E $\frac{1}{2}$ of the NW $\frac{1}{4}$ bears N 10 degrees 59' 32" E, a distance of 636.80 ft. and N 79 degrees 00' 28" W a distance of 671.27 ft.;

Thence, with the centerline of said Twp. road, N 76 degrees 19' 53" E a distance of 186.22 ft. to a point;

Thence leaving Twp, Rd. No. 60 and with new lines the following six (6) courses:

- 1) S 9 degrees 18' 12" E, passing an iron pin set at 8.15 ft., going a total distance of 185.86 ft. to an iron pins set;
- 2) S 89 degrees 46' 05" E a distance of 231.99 ft. to an iron pin set;
- 3) S 4 degrees 20' 44" W a distance of 397.10 ft. to an iron pin set;
- 4) S 80 degrees 56' 25" W a distance of 304.38 ft. to an iron pin set;
- 5) S 69 degrees 21' 14" W a distance of 123.85 ft. to an iron pin set;
- 6) N 0 degrees 19' 37" E, passing an iron pin set at 597.91 ft., going a total distance of 627.91 ft. to the place of beginning, containing 5.000 acres, more or less, and being subject to the right-of-way of Twp. Rd. No. 60 and all valid easements.

Cited bearings are based on the bearing system of the 8.000 Ac. tract described in O.R. Vol. 185, Pg. 54.

All iron pins described as being set are 5/8" X 30" with a 1 ¹/₄" plastic I.D. cap stamped "M.P.B. S-6803".

All iron pipes described as being found are 1" diameter with a ³/₄" plastic I.D. cap stamped "Vista S-6378".

The above description is the result of an actual survey made by Michael P. Berry, Ohio Registered Surveyor No. 6803, on Feb. 1, 2006.

Approved - Mathematically Hocking County Engineer's Office

BY [113_____ DATE 02-13-2008

Michael P. Berry #6803



DESCRIPTION OF EASEMENT CENTERLINE

Being a non-exclusive 30.0 ft. wide easement for the purpose of ingress and egress across part of the tract described in O.R. Vol. 250, Pg. 55, situated in the E $\frac{1}{2}$ of the NW $\frac{1}{4}$ of Sec. 6, Washington Twp., T-13N, R-17W, Hocking Co., Ohio.

The centerline of said easement is described as follows:

Beginning at a point in the center of Twp. Rd. No. 60 from which the intersection of the centerline of said Twp. Rd. No. 60 with the east line of the E $\frac{1}{2}$ of the NW $\frac{1}{4}$ bears N 76 degrees 22' 36" E a distance of 423.78 ft.;

Thence with said easement centerline the following two (2) courses:

- 1) S 22 degrees 06' 07" E a distance of 62.10 ft. to a point;
 - S 4 degrees 57' 50" E a distance of 154.59 ft. to a point of termination from which an iron pin set bears N 89 degrees 46' 05" W a distance of 120.47 ft.

Cited bearings are based on the bearing system of the 8.000 Ac. tract described in O.R. Vol. 185, Pg. 54.

All iron pins described as being set are 5/8" X 30" with a 1 ¹/₄" plastic I.D. cap stamped "M.P.B. S-6803".

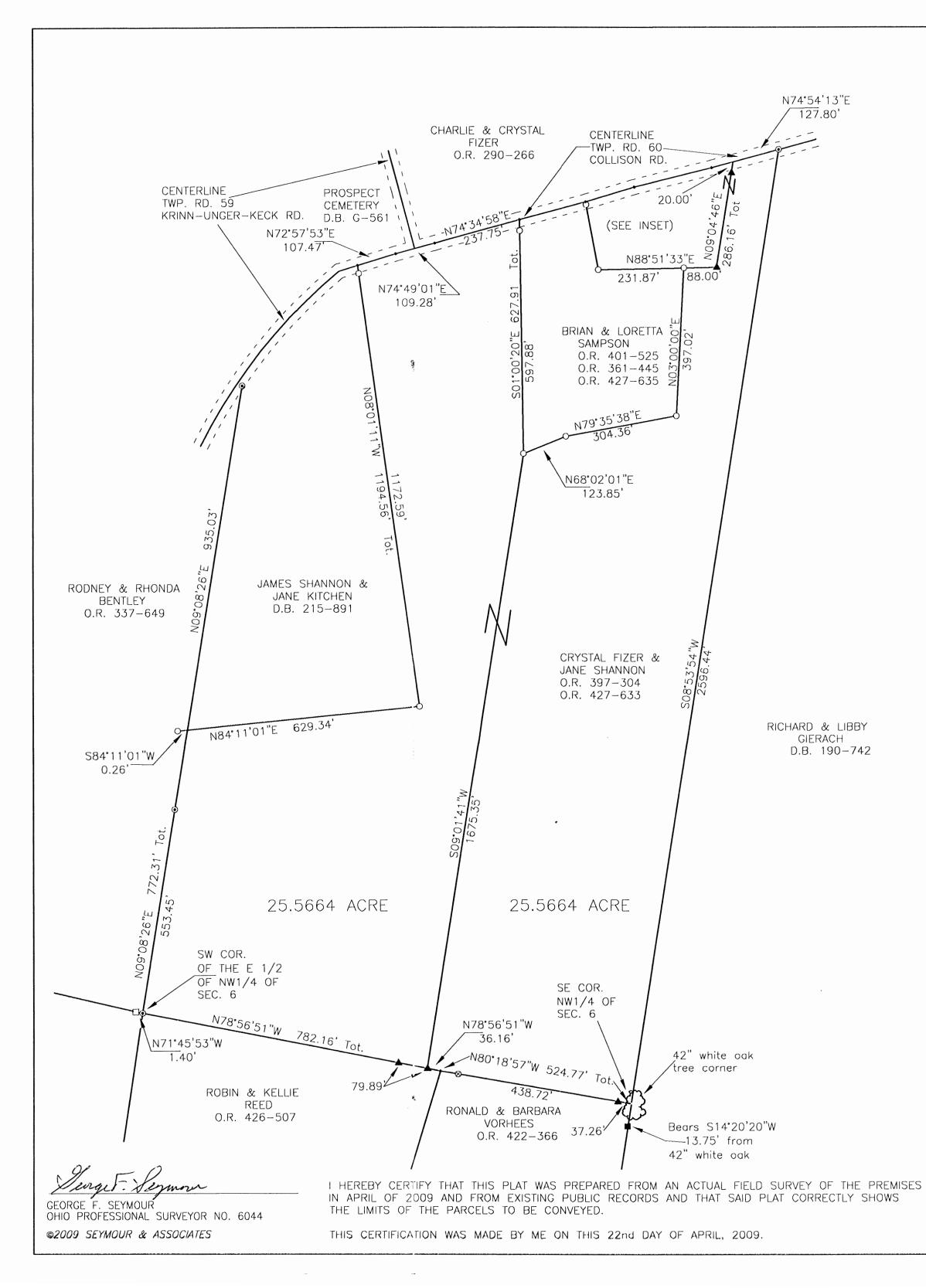
The above description is the result of an actual survey made by Michael P. Berry, Ohio Registered Surveyor No. 6803, on Feb. 1, 2006.

Approved - Mathematically Hocking County Engineer's Office

BY WB DATE 02-13-2000

2-13-06 #6803 Michael P. Berry





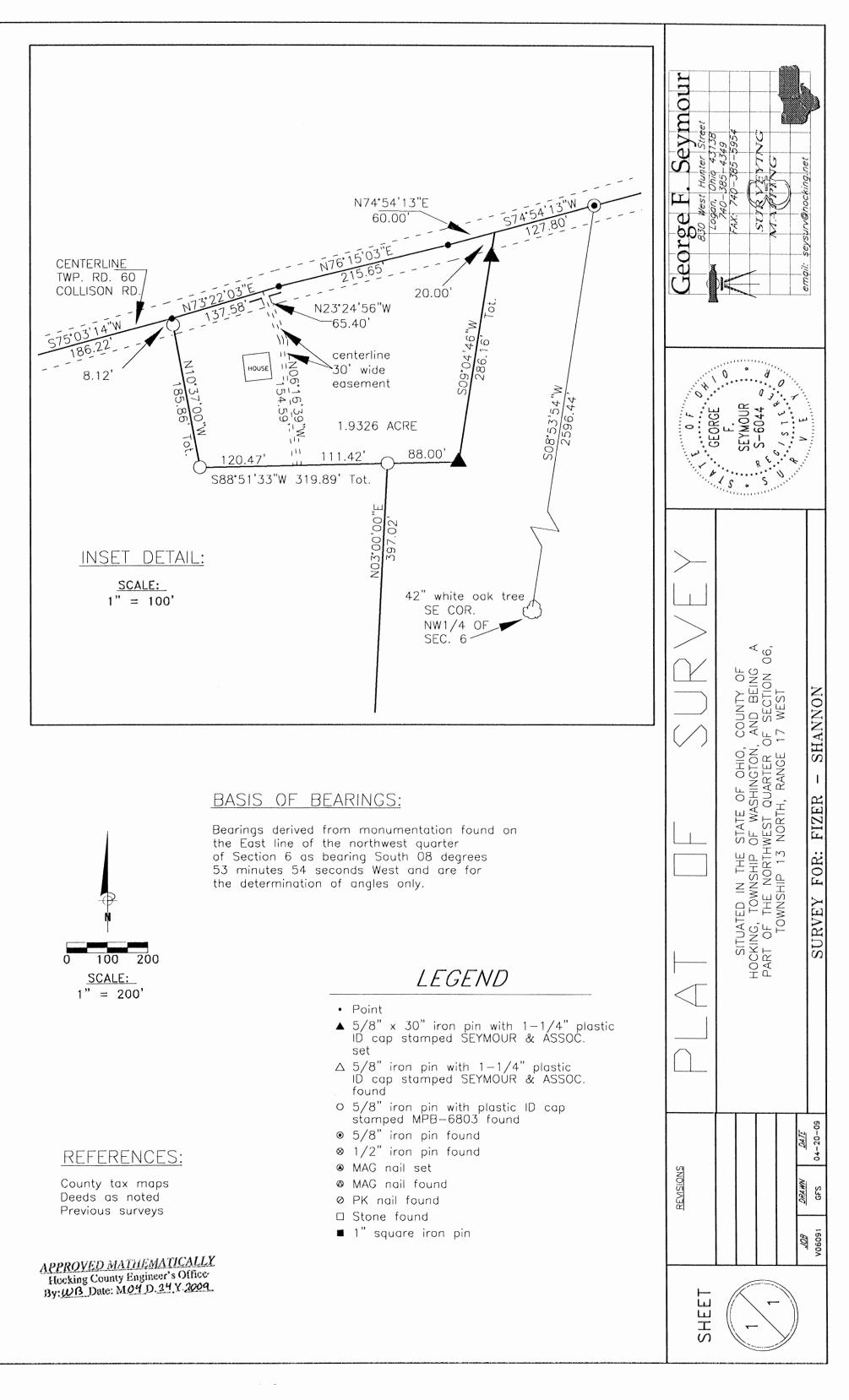


EXHIBIT "A" **1.9326 ACRES**

Being a part of a tract of land that is now or formerly in the name of Crystal Fizer and Jane Shannon as recorded in Official Record 397 at page 304 and Official Record 427 at page 633, Hocking County Recorder's Office, said tract being a part of the Northwest quarter of Section 6, T13N, R17W, Washington Township, Hocking County, State of Ohio, and being more particularly described as follows:

Beginning, for reference, at a 42 inch white oak tree on what is taken to be the southeast corner of the northwest quarter of Section 6 from which a 1" square iron pin found bears South 14 degrees 20 minutes 20 seconds West a distance of 13.75 feet;

Thence along the east line of the northwest quarter, North 08 degrees 53 minutes 54 seconds East a distance of 2596.44 feet to a 5/8" iron pin found in the center of Township Road #60 (Collison Road);

Thence South 74 degrees 54 minutes 13 seconds West a distance of 127.80 feet to a point in the center of said road and the principal point of beginning of the tract herein described;

Thence leaving said road, South 09 degrees 04 minute 46 seconds West, passing through a 5/8" iron pin set at 20.00 feet, going a total distance of 286.16 feet to a 5/8" iron pin set;

Thence South 88 degrees 51 minutes 33 seconds West, passing through a 5/8" iron pin with a 1-1/4" plastic identification cap stamped ""MPB 6803" found at 88.00 feet going a total distance of 319.89 feet to a 5/8" iron pin with a 1-1/4" plastic identification cap stamped ""MPB 6803" found;

Thence North 10 degrees 37 minute 00 seconds West, passing through a 5/8" iron pin with a 1-1/4" plastic identification cap stamped ""MPB 6803" found at 177.74 feet, going a total distance of 185.86 feet to a point in the center of Collison Road

Thence along the center of said road the following three courses:

- 1. North 73 degrees 22 minutes 03 seconds East a distance of 137.58 feet to a point,
- 2. North 76 degrees 15 minutes 03 seconds East a distance of 215.65 feet to a point, and
- 3. North 74 degrees 54 minutes 13 seconds East a distance of 60.00 feet to the principal point of beginning, containing 1.9326 acres, more or less, subject to the right of way of Collison and all easements of record to this tract and most particularly a 30 foot wide ingress-egress easement more particularly described as follows.

Beginning in the center of said easement on the south line of the 1.9326 acre tract from which the southwest corner of said tract bears South 88 degrees 51 minutes 33 seconds West a distance of 120.47 feet;

Thenc along the center of said easement, North 06 degrees 16 minutes 39 seconds West a distance of 154.59 feet to a point,

Thence continuing along the center, North 23 degrees 24 minutes 56 seconds West a distance of 65.40 feet to a point in the center of Collison Road and the termination of said easement.

All iron pins set are 5/8" X 30" iron pins with 1 1/4" plastic identification caps are stamped "Seymour & Associates".

The bearings used in this survey were based on monumentation found on the East line of the Northwest quarter of Section 6 as bearing, South 08 degrees 53 minutes 54 seconds West and are for the determination of angles only.

This description was prepared from a survey by George F. Seymour, Ohio Professional Surveyor in the second se No. 6044, in April of 2009. XŸ

mannin

5 - Degnuru GEORGE F. ne George F. Seymour, P.S. 6044 SEYMOUR S/ONAL SURVICE

4-22-09 Date

APPROVED MATHEMATICALLY Hocking County Engineer's Office By: WB Date: M. 04 D. 24 Y. 2009

EXHIBIT "A" 25.5664 ACRES

Being a part of a tract of land that is now or formerly in the name of Crystal Fizer and Jane Shannon as recorded in Official Record 397 at page 304 and Official Record 427 at page 633, Hocking County Recorder's Office, said tract being a part of the Northwest quarter of Section 6, T13N, R17W, Washington Township, Hocking County, State of Ohio, and being more particularly described as follows:

Beginning at a 5/8' iron pin found on what is taken to be the southwest corner of the east half of the northwest quarter of Section 6 from which a stone found bears North 71 degrees 45 minutes 53 seconds West a distance of 1.40 feet;

Thence along the west line of the east half, North 09 degrees 08 minutes 26 seconds East, passing through a 5/8" iron pin found at 553.45 feet, going a total distance of 772.31 feet to a point from which a 5/8" iron pin with a 1-1/4" plastic identification cap stamped ""MPB 6803" found bears South 84 degrees 11 minutes 01 seconds West a distance of 0.26 feet and from which a 5/8" iron pin found bears North 09 degrees 08 minutes 26 second East a distance of 935.03;

Thence leaving said west line North 84 degrees 11 minutes 01 seconds East a distance of 629.34 feet to a 5/8" iron pin with a 1-1/4" plastic identification cap stamped ""MPB 6803" found;

Thence North 08 degrees 01 minute 11 seconds West, passing through a 5/8" iron pin with a 1-1/4" plastic identification cap stamped ""MPB 6803" found at 1172.59 feet, going a total distance of 1194.56 feet to a point in the center of Township Road #59 (Krinn-Unger-Keck Road);

Thence along the center of said road North 72 degrees 57 minutes 53 seconds East a distance of 107.47 feet to a point;

Thence North 74 degrees 49 minutes 01 second East a distance of 109.28 feet to a point in the center of Township Road #60 (Collison Road);

Thence North 74 degrees 34 minutes 58 seconds East a distance of 237.75 feet to a point in Township Road #60;

Thence leaving said road South 01 degree 00 minutes 20 seconds East, passing through a 5/8" iron pin with a 1-1/4" plastic identification cap stamped ""MPB 6803" found at 30.03 feet, going a total distance of 627.91 feet to a 5/8" iron pin with a 1-1/4" plastic identification cap stamped ""MPB 6803" found;

Thence South 09 degrees 01 minutes 41 seconds West a distance of 1675.35 feet to a 5/8" iron pin set on the south line of the northwest quarter;

Thence along said south line North 78 degrees 56 minutes 51 seconds West, passing through a 5/8" iron pin set at 79.89 feet, going a total distance of 782.16 feet to the point of beginning, containing 25.5664 acres, more or less, subject to the right of way of Township Road #60 and Township Road #59 and all easements of record to this tract.

All iron pins set are 5/8" X 30" iron pins with 1 1/4" plastic identification caps are stamped "Seymour & Associates".

The bearings used in this survey were based on monumentation found on the East line of the Northwest quarter of Section 6 as bearing, South 08 degrees 53 minutes 54 seconds West and are for the determination of angles only.

This description was prepared from a survey by George F. Seymour, Ohio Professional Surveyor No. 6044, in April of 2009.

George & Seymonr P.S. 6944 y Hocking County Engineer's Office By: WB Date: M.O.4 D. 24 Y. 2009

Co 4-22-09 GEORGE F. TYMOUR Date

Seymour & Associates 830 W. Hunter St. Logan, Ohio 43138

EXHIBIT "A" 25.5664 ACRES

Being a part of a tract of land that is now or formerly in the name of Crystal Fizer and Jane Shannon as recorded in Official Record 397 at page 304, Official Record 427 at page 633, Hocking County Recorder's Office, said tract being a part of the Northwest quarter of Section 6, T13N, R17W, Washington Township, Hocking County, State of Ohio, and being more particularly described as follows:

Beginning at a 42 inch white oak tree on what is taken to be the southeast corner of the northwest guarter of Section 6 from which a 1" square iron pin found bears South 14 degrees 20 minutes 20 seconds West a distance of 13.75 feet;

Thence along the south line of the northwest quarter, North 80 degrees 18 minutes 57 seconds West, passing through a 5/8" iron pin set at 37.26 feet and passing through a 1/2" iron pin found at 475.98 feet, going a total distance of 524.77 feet to a point;

Thence North 78 degrees 56 minutes 51 seconds West a distance of 36.16 feet to a 5/8" iron pin set;

Thence leaving said south line North 09 degrees 01 minute 41 seconds East a distance of 1675.35 feet to a 1-1/4" plastic identification cap stamped ""MPB 6803" found;

Thence North 68 degrees 02 minutes 01 seconds East a distance of 123.85 feet to a 5/8" iron pin with a 1-1/4" plastic identification cap stamped "MPB 6803" found;

Thence North 79 degrees 35 minute 38 seconds East a distance of 304.36 feet to a 5/8" iron pin with a 1-1/4" plastic identification cap stamped ""MPB 6803" found;

Thence North 03 degrees 00 minutes 00 seconds East a distance of 397.02 to a 5/8" iron pin with a 1-1/4" plastic identification cap stamped ""MPB 6803" found;

Thence North 88 degrees 51 minutes 33 seconds East a distance of 88.00 feet to 5/8" iron pin set;

Thence North 09 degrees 04 minutes 46 seconds East, passing through a 5/8" iron pin set at 266.16 feet, going a total distance of 286.16 feet to a point in the center of Township Road #60 (Collison Road);

Thence along the center of said road North 74 degrees 54 minutes 13 seconds East a distance of 127.80 feet to a 5/8" iron pin found on the east line of the northwest quarter;

Thence along said east line, South 08 degrees 53minutes 54 seconds West a distance of 2596.44 feet to the point of beginning, containing 25.5664 acres, more or less, subject to the right of way of Township Road #60 and all easements of record to this tract.

All iron pins set are 5/8" X 30" iron pins with 1 1/4" plastic identification caps are stamped "Seymour & Associates".

The bearings used in this survey were based on monumentation found on the East line of the Northwest quarter of Section 6 as bearing, South 08 degrees 53 minutes 54 seconds West and are for the determination of angles only.

This description was prepared from a survey by George F. Seymour, Ohio Professional Surveyor No. 6044, in April of 2009.

George F. Seymour, P.S. 6044

APPROVED MATHEMATICALLY Hocking County Engineer's Office By: WB Date: M.04D.24Y 2009

Co 4-22-01 次 GEORGE F. SEYMOUR P WAL

Date

830 W. Hunter St Seymour Logan, Ohio 43138 ጵ Associ lates

BETKE A PART OF THE NW/A OF SEL G, WASHERETON TUP, T-1321, R-17W, AND SAET OF THE NEXA OF SE 25, LAUDEL TUD, T-12XI, R-18W, MOCKETIC CO., OMIO ADD B ZHT TO METORE WITHER SHA LO CEAR EXA EXALSALA CITES EJOUR. TRACT DESCRETE IN OR. VOL. 185, Ro. 54. REFERENCES COUNTY TAX PLATS R. ER. RESS SCHERE OF REUDE O.R. 32A, R. KA DEEDS (AS NOVED) CONDITIONAL APPROVAL/ TRANSFER Not to be used as separate building site or L(A 25 30E transferred as an independent 200.79 parcel in the future without Planning Commission and/or Health Department approval # Tract "B" LG2 12 DAE Ļ STARP POINTE PODERTIES 199.51 1 14C. OR. 317 PS. 118 LIST BZILE 155.29 EPT FFT 88 TRACT A: A. AZAZ ACASS G LLA2 52.07 E \leq (PT. OF O.R. VOL. 2002, PS. 100) ¢ A 273.21 0 0 0 0 (3.930 Ac., 556.6) X $\left(\right)$ L L SURVEY BULLES ELEXADEDE tom. HC. A.33 04. 164.91. 50 .00 222 411.09 SE COR, OF THE (- con= 11 = 200) 1 E/2 OF 200, 25 · = 5/3 ton Sar (-Earl) LASS TUP. € = 78 xxx xxx (2) w/1/4" TRACT B A. KIZE REASTER ID CAP STANDED " 5-1027" O.R. 244 , 86. A22 7711 ACRES 2. 0 - 5/2' 2000 Par (00) 4/1/4" (PT. 0= 0.R. VOL. 402, R. 100) PLADITE ID CAP STANDED · 5VE-8127 0 = 93: 3200 Parcos) w/1/4" LL 78. 5310"W PLANER US CAD STANDED " 2NG - 6344 1 K. KENDE EXI. MECHT 09. 392, 56. 303 NUS, AAS --> SW COR OF THE NIWA 2 OF SE. C. WASHENGTON TWP. Q. Kelo L'ANS ----D. AYME M DENTELON 09.63,96,393 O.R. 63, R. 385 n 1 J Approved - Mathematically Hocking County Engineer's Office Į, BY WB DATE 01-24-08 CETE OF OF 93 ноСр. Ganny 9-6003 015 (11) Име (Обра PLAT READED FROM SEVEN TALE 111 JAN. 21, 2009, PX -12 n de la Section de la Companya de l Companya de la Company Reference de la Companya de la Compa -24-22 40,6803 OND RESTREAD INVOL

DESCRIPTION OF SURVEY FOR BENTLEY BUILDERS

TRACT "A":

Being a part of the tracts of land described in Vol. 402, Pg. 100, Hocking Co. Official Records, situated in the NW ¼ of Sec. 6, Washington Twp., T-13N, R-17W, and in part of the NE ¼ of Sec. 25, Laurel Twp., T-12N, R-18W, Hocking Co., Ohio, and being more particularly described as follows:

Beginning at an iron pin found on the SE corner of said NE ¼ of Sec. 25;

Thence, with the south line of said NE ¹/₄, N 79 degrees 33' 04" W, passing a 5/8" iron pin set at 139.19 ft., going a total distance of 164.91 ft. to a point in the center of Twp. Rd. 59 (Krinn-Unger-Keck Rd.);

Thence with previously surveyed lines along the approximate centerline of Twp. Rd. 59 the following four (4) courses:

- 1) N 42 degrees 52' 07" E a distance of 273.27 ft. to a point;
- 2) N 57 degrees 32' 11" E, passing a point on the west line of Sec. 6 at 27.67 ft., going a total distance of 155.29 ft. to a point;
- 3) N 62 degrees 12' 04" E a distance of 199.51 ft. to a point;
- 4) N 64 degrees 25' 30" E a distance of 200.79 ft. to a point;

Thence, leaving Twp. Rd. 59 and with the west line of the 6.205 Ac. tract described in O.R. Vol. 149, Pg. 793, S 10 degrees 47' 46" W, passing a 5/8" iron pin found at 17.95 ft., going a total distance of 567.92 ft. to a 5/8" iron pin found with a 1 ¹/₄" plastic I.D. cap stamped "S-4027";

Thence, with a new line, N 80 degrees 57' 34" W a distance of 411.09 ft. to the place of beginning, containing 3.930 acres in Sec. 6 and 0.4943 acres in Sec. 25, making a total of 4.4243 acres, more or less, and being subject to the right-of-way of Twp. Rd. 59 and all valid easements.

Cited bearings are based on the bearing system of the 8.000 Ac. tract described in O.R. Vol. 185, Pg. 54.

The above description is the result of an actual survey made by Michael P. Berry, Ohio Registered Surveyor No. 6803, on Jan. 21, 2008.

Approved - Mathematically Hocking County Engineer's Office

EY WB DATE <u>01-24-08</u>

Michael P. Berry #6803 OF 19,000 EL V. 6ECBY 9-09**0**3 ... OIT, ET

DESCRIPTION OF SURVEY FOR BENTLEY BUILDERS

ТRACT "B":

Being a part of the tracts of land described in Vol. 402, Pg. 100, Hocking Co. Official Records, situated in the NW ¼ of Sec. 6, Washington Twp., T-13N, R-17W, Hocking Co., Ohio, and being more particularly described as follows:

Beginning at a 5/8" iron pin found on the SW corner of the NW ¼ of Sec. 6;

Thence, with the west line of Sec. 6, N 10 degrees 32' 00" E, passing a 5/8" iron pin found with a 1 ¹/₄" plastic I.D. cap stamped "S.V.E.-8127" at 186.65 ft., going a total distance of 286.65 ft. to a 5/8" iron pin found on the NE corner of the 3.8705 Ac. tract described in O.R. Vol. 244, Pg. 422;

Thence, with a new line, S 80 degrees 57' 34" E a distance of 411.09 ft. to a 5/8" iron pin with a 1 ¹/₄" plastic I.D. cap stamped "S-4027" found on the westerly boundary of the 2.178 Ac. tract described in O.R. Vol. 392, Pg. 303;

Thence, with said west boundary, S 10 degrees 43' 11" W a distance of 301.52 ft. to a 5/8" iron pin with a 1 $\frac{1}{4}$ " plastic I.D. cap stamped "L.P.G. – 6344" found on the south line of the NW $\frac{1}{4}$ of Sec. 6;

Thence, with said south line, N 78 degrees 53' 10" W, passing a 5/8" iron pin found at 264.97 ft., going a total distance of 409.99 ft. to the place of beginning, containing 2.7711 acres, more or less, and being subject to all valid easements.

Cited bearings are based on the bearing system of the 8.000 Ac. tract described in O.R. Vol. 185, Pg. 54.

The above description is the result of an actual survey made by Michael P. Berry, Ohio Registered Surveyor No. 6803, on Jan. 21, 2008.

Approved Mathematically Hocking County Engineer's Office

EY WB DATE 01-24-08

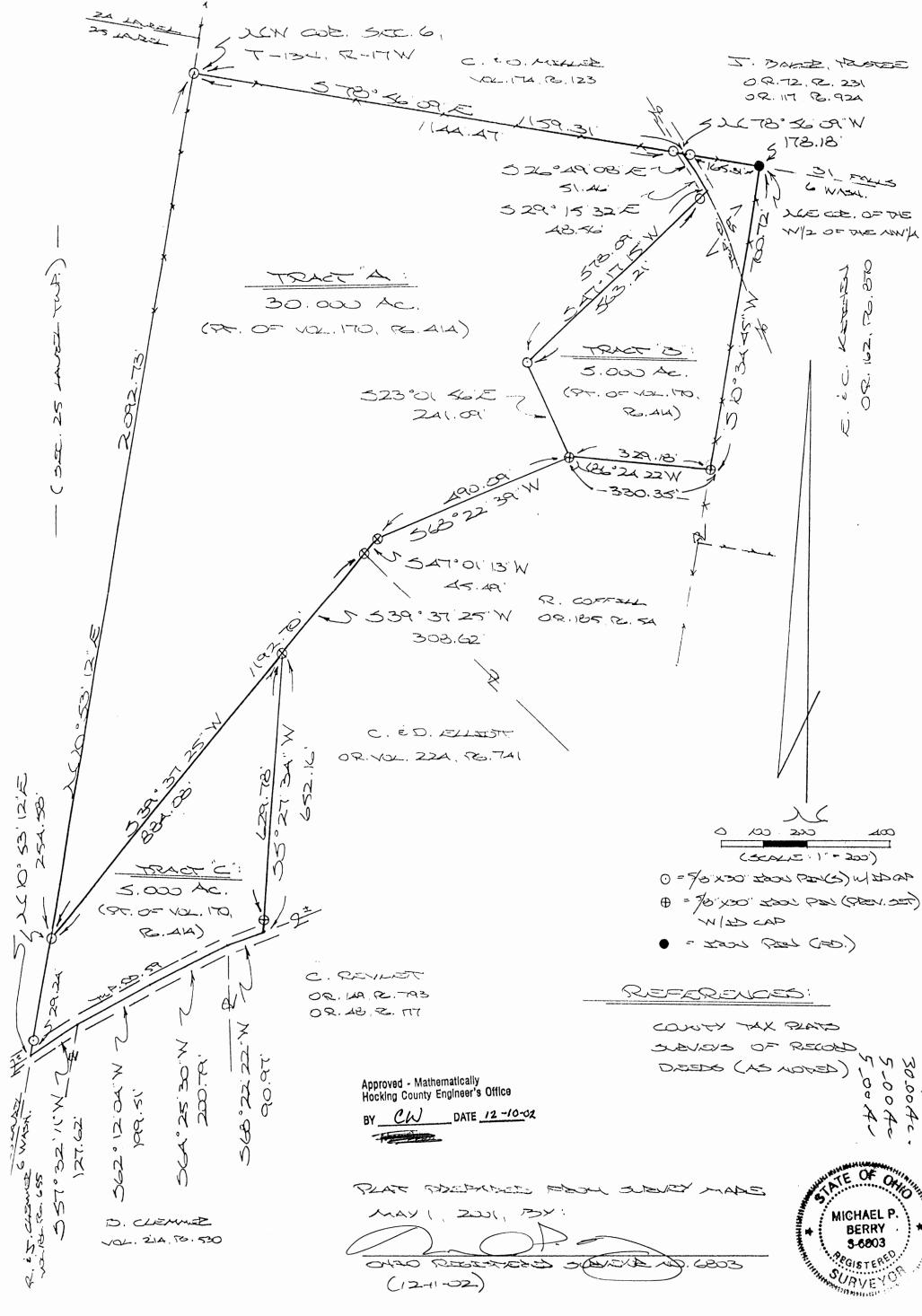
CONDITION M. APPROVAL/ TRANSFER Not to be used as separate building site or transferred as an independent parcel in the future without Planning Commission and/or Health Department approval

 $\overline{}$

Michael P. Berry #6803

BREITIG A SWEL OF THE W/2 OF THE NW/A OF SEC. G. WASHENGTON TUP, T-13N, E-17N, Maximum 60., OHTO

NOTE CEVED BEARERIES AND BASES ON THE BEARER NOT THE BIOD A. YOUT DESCRIPTION IN OR. VOL. 185, RS. 54.



D

DESCRIPTION OF 30.000 AC. TRACT

TRACT "A":

Being a part of the tract of land last transferred in Vol. 170, Pg. 414, Hocking Co. Deed Records, situated in the W 1/2 of the NW 1/4 of Sec. 6, Washington Twp., T-13N, R-17W, Hocking Co., Ohio, and being more particularly described as follows:

Beginning at an iron pin set on the NW corner of Sec. 6;

Thence, with the north line of said section, S 78 degrees 56' 09" E, passing an iron pin set at 1144.47 ft., going a total distance of 1159.31 ft. to a point in the center of Twp. Rd. No. 59; Thence with the centerline of said Twp. road the following two (2) courses:

1) S 26 degrees 49' 08" E a distance of 51.46 ft. to a point;

2) S 29 degrees 15' 32" E a distance of 48.56 ft. to a point;

Thence with the new lines the following two (2) courses:

1) S 47 degrees 17' 15" W, passing an iron pin set at 14.88 ft., going a total distance of 578.09 ft. to an iron pin set;

2) S 23 degrees 01' 56" E a distance of 241.09 ft. to an iron pin previously set; Thence with the northerly boundary of the 8.000 Ac. tract described in O. R. Vol. 185, Pg. 54 the following two (2) courses:

1) S 68 degrees 22' 39" W a distance of 490.09 ft. to an iron pin previously set;

2) S 47 degrees 01' 13" W a distance of 45.49 ft. to an iron pin previously set on the northern-most corner of the 9.8606 Ac. tract described in O. R. Vol. 224, Pg. 741;

Thence, with the northerly line of said 9.8606 Ac. tract and an extension thereof, S 39 degrees 37' 25" W, passing an iron pin previously set at 308.62 ft., going a total distance of 1192.70 ft. to an iron pin set on the west line of Sec. 6;

Thence, with said west line, N 10 degrees 53' 12" E a distance of 2092.73 ft. to the place of beginning, containing 30.000 acres, more or less, and being subject to the right-of-way of Twp. Rd. No. 59 and all valid easements.

Cited bearings are based on the bearing system of 8.000 Ac. tract described in O. R. Vol. 185, Pg. 54.

All iron pins described as being set or previously set are $5/8" \times 30"$ with an attached plastic identification cap.

The above description is the result of an actual survey made by Michael P. Berry, Ohio Registered Surveyor No. 6803, on May 1, 2001.

Approved - Mathematically Hocking County Engineer's Office

BY CN DATE 12-10-02

Michael P. Berry #6803 (12-11-02.)

DESCRIPTION OF 5.000 AC. TRACT

TRACT "B":

Being a part of the tract of land last transferred in Vol. 170, Pg. 414, Hocking Co. Deed Records, situated in the W 1/2 of the NW 1/4 of Sec. 6, Washington Twp., T-13N, R-17W, Hocking Co., Ohio, and being more particularly described as follows:

Beginning at an iron pin found on the NE corner of said W 1/2 of the NW 1/4;

Thence, with the east line of said W 1/2, S 10 degrees 34' 45" W a distance of 700.72 ft. to a point, said point being the NE corner of the 8.000 Ac. tract described in O. R. Vol. 185, Pg. 54;

Thence, with part of the north boundary of said 8.000 Ac. tract, N 86 degrees 24' 22" W, passing an iron pin previously set at 1.17 ft., going a total distance of 330.35 ft. to an iron pin previously set;

Thence with new lines the following two (2) courses:

1) N 23 degrees 01' 56" W a distance of 241.09 ft. to an iron pin set;

2) N 47 degrees 17' 15" E, passing an iron pin set at 563.21 ft., going a total distance of 578.09 ft. to a point in the center of Twp. Rd. 59;

Thence with the centerline of said Twp. road the following two (2) courses:

1) N 29 degrees 15' 32" W a distance of 48.56 ft. to a point;

2) N 26 degrees 49' 08" W a distance of 51.46 ft. to a point to a point on the north line of Sec. 6;

Thence, with said north line, S 78 degrees 56' 09" E, passing an iron pin set at 12.87 ft., going a total distance of 178.18 ft. to the place of beginning containing 5.000 acres, more or less, and being subject to the right-or-way of Twp. Rd. No. 59 and all valid easements.

Cited bearings are based on the bearing system of 8.000 Ac. tract described in O. R. Vol 185, Pg. 54.

All iron pins described as being set or previously set are $5/8" \times 30"$ with an attached plastic identification cap.

The above description is the result of an actual survey made by Michael P. Berry, Ohio Registered Surveyor No. 6803, on May1, 2001.

Approved - Mathematically Hocking County Engineer's Office

BY CN DATE 12-10-02

Michael P. Berry #6803 C12-11-02

DESCRIPTION OF 5.000 AC. TRACT

TRACT "C":

Being a part of the tract of land last transferred in Vol. 170, Pg. 414, Hocking Co. Deed Records, situated in the W 1/2 of the NW 1/4 Sec. 6, Washington Twp., T-13N, R-17 W, Hocking Co., and being more particularly described as follows:

Beginning at an iron pin set on the west line of Sec. 6 from which an iron pin set on the NW corner of said section bears N 10 degrees 53' 12" E a distance of 2092.73 ft.;

Thence, with a new line, N 39 degrees 37' 25" E a distance of 884.08 ft. to an iron pin previously set on the northwesterly corner of the 9.8606 Ac. tract described in O. R. Vol. 224, Pg. 741;

Thence, with the west line of said 9.8606 Ac. tract, S 5 degrees 27' 34" W, passing an iron pin previously set at 629.78 ft., going a total distance of 652.16 ft. to a point in the center of Twp. Rd. No. 59;

Thence with the previously established centerline of said Twp. road the following four (4) courses:

1) S 68 degrees 22' 22" W a distance of 90.97 ft. to a point;

2) S 64 degrees 25' 30" W a distance of 200.79 ft. to a point;

3) S 62 degrees 12' 04" W a distance of 199.51 ft. to a point;

4) S 57 degrees 32' 11" W a distance of 127.62 ft. to a point on the west line of Sec. 6; Thence, with said west line, N 10 degrees 53' 12" E, passing an iron pin set at 29.24 ft.,

going a total distance of 254.58 ft. to the place of beginning, containing 5.000 acres, more or less, and being subject to the right-of-way of Twp. Rd. No. 59 and all valid easements.

Cited bearings are based on the bearing system of the 8.000 Ac. tract described in O. R, Vol. 185, Pg. 54.

All iron pins described as being set or previously set are 5/8" X 30" with an attached plastic identification cap.

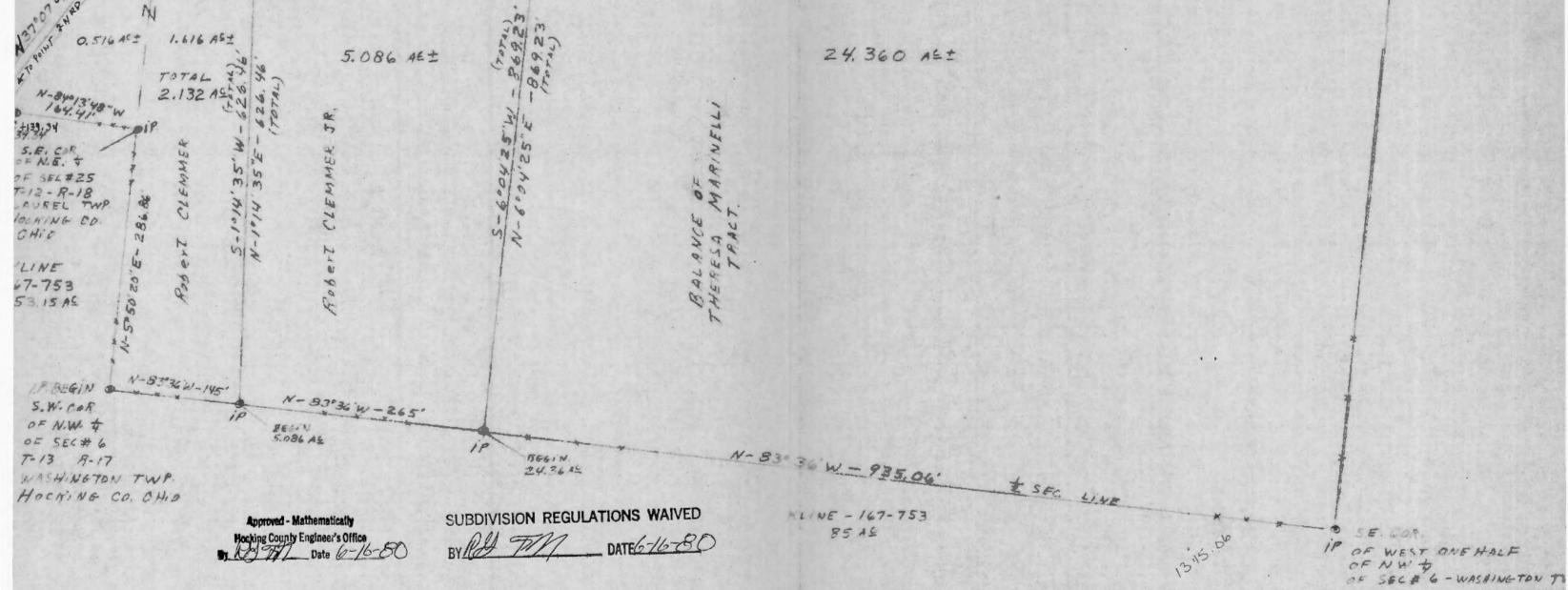
The above description is the result of an actual survey made by Michael P. Berry, Ohio Registered Surveyor No. 6803, on May 1, 2001.

Approved - Mathematically Hocking County Engineer's Office

BY_CW___DATE_12-10-02

Michael P. Berry (12-(1-2-2))#6803

26.02 PLAT OF 24.360 AL, 5.086 AL AND 2.132 AS TRACTS TOTAL - 31. 578 AS (31.742 AS DEED) THERE ARINELLI. - 148-414. BEING PT. OF THE N.W. & OF SECHG- 1 8-17 WASHINGTON TWP HOCKING CO. CHIO AND PT. OF THE N.E. 4 OF SEL# 25 - T R-18 LAUREL TWP - HOCKING CO. OHID 12 Soo you Have Here I. JUNE-1980 SCALE - 1"= 100' Survey Superiod by, J.a. Mathias 5-325 June 1980 N-77.23'E-317.38 R.R. SPIKE 8 -6'E-252.80' N-63042'E-191.59 N- 59043E-200.79 SAIFE 10 ×85138 COFFILL 170-414 53.22 AS NAILE N-57°30' HEIGLE 30-196 IN-SUNZE 83,56A2 R.S. SUITE & 1.8. 503:65 155.29 T.R.# 59 FFILL 51-451 79.83 AS 437 007 E 27 11.02



DESCRIPTION FOR REMAINING PART OF THERESNA MARINELLI PROPERTY.

Being a part of the Northwest 4, of Section 6, Township 13, Range 17, Washington Township, Hocking County, Ohio and described as follows: From the Southwest Corner of the Northwest 1 of Section 6, Township 13, Range 17, Washington, Township, Hocking County, Ohio, South 83 degrees 36 minutes West 410 feet to an iron pin the place of beginning; thence North 6 degrees 04 minutes 25 seconds East 869.23 feet to a Railroad spike in the center of Township Road # 50 ?? thenee passing an iron pin at 851.28 feat; thence with the center of said Township Road #505" the following courses; North 63 degrees 42 minutes Mast 191.59 feet to a nail; thence North 78 decrees 26 minutes East 252,80 feat to a nail; thence North 77 degrees 23 minutes East 317.38 feet to a Railroad Spike; thence North 26 degrees 38 minutes East 443.67 feet to an iron pin; thence North 35 degrees 14 minutes Sast 198 156.58 feet to an iron pin, thence leaving Township Road South 6 degrees 05 minutes 20 seconds West 1707.60 feet to the Southeast Corner of the West 1 of the Northwest 1 of said Section 6, passing an iron pin at 26,02 feet; thence with the 1 Section line, North 83 degrees 36 minutes West 935.06 feet to the place of beginning containing 24.36 Acres more or less and being subject to the Township Road # 59 Right-of-Way.

> Survey Supervised by J.A.Mathias S3259. June 1980.

Approved - Mathematically County Engineer's Office

DESCRIPTION FOR ROBERT CLEMMER JR.

Being a part of the Northwest 1 of Section 6. Township 13, Range 17, Washington Township, Hocking County, Ohio and described as follows: From the Southwest corner of the Northwest 1 of Section 6, Township 13, Range 17, Washington Township, Hocking County, Ohio, with the South line of said # Section, South 83 degrees 36 minutes East 145 feet to an iron pin the place of beginning; thence North 1 degree 14 minutes. 35 seconds East 626.46 feet to a Railroad spike in the center of Township Road #6057 passing an iron pin at 603.65 feet; thence with the center of of said Road #59 7 North 57 degrees 30 minutes East 199.60 feet to a nail; thence North 59 degrees 43 minutes East 200.79 feet to a Railroad spike; thence leaving Road #1057South 6 degrees 04 minutes 25 seconds West 869.23 feet to an iron pin in the South line of Northwest $\frac{1}{4}$ of said Section 6, passing an iron pin at 17.95 feet: thence North 83 degrees 36 minutes West 265 feet to the place of beginning containing 5.086 Acres more or less and being subject to Township Road # 357 Right-of-Way.

Survey Supervised by

Approved - Mathematically

locking County Engineer's Office

J.A.Mathias S-3259

June 1980.

DESCRIPTION FOR ROBERT CLEMEER.

Being a part of the Northwest 2 of Section 6, Township 13, Range 17, Washington Township, Hocking County, Ohio and a small part of the Northeast 2 of Section 25, Township 12, Range 18 Laurel Township, Hocking County, Ohio and described as follows: From the Southwest corner of the Northwest ± of Section 6, Township 13, Range 17 Washington Township, Hocking County, Chio, North 5 degrees 50 minutes 20 seconds ### East 286.86 fect to an iron pin at the Southeast corner of the Northeast 2 of section 25 Township 12, Range 18, Laurel Township, Hocking County, Chio; thence leaving Washington Township entering laurel Township. North 84 degrees 13 minutes 48 seconds West 164.41 feet to a Railroad Spike in the center of Laurel Township Road #59, passing an iron pin at 139.34 feet; thence with the center of said Township Road #59 North 37 degrees 07 minutes East 274.02 feet to a neil, thence North 54 degrees 42 minutes East 155,29 feet to a Railroad Spike in the center of Washington Township Road #60,79leaving Laurel Township; thence leaving Road #559 South 1 degree 14 minutes 35 seconds West 626.46 feet to an iron pin; in the South line of Northwest 2 of Section 6 Township 13 Range 17, passing an iron pin at 22.81 feet; thence with said line North 83 degrees 36 minutes West 145 feet to the place of beginning containing 2.132 Acres more or less and having 0.516 Acre in Laurel Township and 1.616 Acre in Washington Township, and being subject to Township Roads Right-of-Way.

Approved - Mathematically exing County Engineer's Office Survey Supervised by

1 Date 67680 J.A. Mathias S-3259

A. Wathing

____ DATE<u>6-16-80</u>

SUBDIVISION REGULATIONS WAIVED

#6 WASH 5 81°- 466 - 59"E 796.10' 30" White Oak EBIW 1/4 Sec. Line Center Sec6 I.P. Witto 14.0 IP Wit to 30" W.O. 1.P. 51º 54 W 13.75' wit to I.P. Wit to IP 12" Maple 569-35E 37.6 12" Hickory 581º 30'W 32.5' 8" naple Crooked 5 5º 20'E 20.2' 5 42 Sec. Part 5.E. 14 5006 Washington Twp. 310:08:02" W 1916. 26 70 & Road Abutting both 14 Sec. Line and 200 1632.73 North of Black Jack Road Co. Road No 306 30,003 act 1969 3.90:75 Jagnetic Nom POBERT WELLS Copy of Plat Furnished O.E. Noms Sept 23 1969 Prepared Mar. 16 1973. Survey for O E Norris 63 PI SE " Sec 6 Washington Tap. 9 Hocking County Ohio 33.11 by AW. Seabright E Black Jack Road Co. #306 Wit. to IP 18612 10 10 10 10 10 18612 10 33 10 10 10 19 533.96 Sept 18-22 1969 8 Pine NITE 26.6. 8'Pine N 52° 45' # 30.3' 1. P. NG4º 42W 158.42 , 35,68 As of 3001 23, 1969 File 3D-257

ALIXAT & ALIXADIANT, 2.8 114' UNITE DALAN MANY, ANY 19114

o. R. NOARIS to Robert C. Wells REA 884 Sec. 5. Waardogton Twp.

Being a part of the Southeast Quarter of Section 6, TI3N, R17W, locking County and State of Onic, and further described as follows: Commencing at the center of said Section 6, a 30-litch white Cak stands at this point and is witnessed by an iron pin south I degree - 54 minutes west 13.75 feets which iron pin in turn is vitnessed by a 12inch Maple South 69 degrees - 35 minutes East 17:6 fast; thands from the said denter of sention 6, and on the east and west quarter section line, south 81 degrees - 46 minutes - 59 seconds fast 796.10 feat to an from pin withesand by a 12-inch Hickory South 84 degrees + 30 minutes Mast 32.5 (sat, and an 8-inch Maple (ovocked) South 5 degrees 20 minutes East 20.2 Fast, thence leaving said east and west line south 10 degrees + 08 minutes + 04 seconds West 1916.46 feet to a point in the center line of Black Jack County Road No. 306, and passing an iron platat 1870.78 fasts then so said center line two courses - first, North 64 degrees - 42 minutes west 158.42 feet to a point, then, North Of degrees - 20 minutes - 18 seconds West 517.96 fast to the interasction of said venter line and the north and south quarter section line: thence on said north and south quarter section line North 5 degrees 38 minutes - 48 seconds says 1682.73 feet to the place of beginning, containing 30.001 acres, more or less, but subject to the rights of said County Road No. 306.

The deadription for the track of land herein conveyed was prepared from aurvey by Albert Beabright September 8-32, 1969.

WASH 30" White Oak ~ 5 81°+ 46° - 59"E 796.10' 6 EBIW 1/4 Sec, Line · Center Sec6 I.P. Witto W.O Wit to 30" W.O. 1.P. 51º 54 W 13.75' wit to I.P. 12" Maple 569-35E 37.6' Wit to IP 12" HICKORY 58Aº 30'W 32,5' 8" Naple Crooked 5 5º 20'E 20.2' Part 5.E. 14 5006 Washington Twp. 1916,46.70 & Road 485 Abutting both 1/4 sec. Line and N5° 36-48°E 1682.73 North of Black Jack Road Co. Road No 306 30,003 act Magnetic North 1969 3/2°08,02"W ROBERT WELLS Copy of Plat furnished O.E. Noms Donated, June 1982, by ALSERT W. SEABRIGHT, P.E., P Sept 23 1969 COUNTY ENGINEER 1949 - 190 Prepared Mar. 16 1973. Survey for O E Norris Pt SE 1/4 Sec 6 Washington top. 9 Hocking County Ohio 33.11 Wit. to IP E BIACK JACK POAD Co. #306 by AW. Scabright 8"Pine NITE 26.6" 58pt 18-22 1964 8"Pine N52°-45' # 30.3" N 64ª 42 W 158.42 1. P. Marchille As of 3ept 23, 196 File 30-257

Not Numberso 56' 9 I.P. NE Cor * 117 0 77-10" * 774 0 155 *777 87: 2" "FOB 0 13'- 11" 5-8" 0" Aas 4- 10" 0 # 203 Narth 66- 81 0 *33 41-102" 0 + 172 0-9" 0 #723 * 732 0 4- 4" 0 11 For O.E Norris Sect Washington Twp 0'_2" OFFSET DISTANCE DISTANCE * 173 01-11" EAST SURVEY LINE TO EAST PROPERTY LINE signed AWSEABRIGHT. Sept 231969 Prepared for Robert Wells 10 E Bead March 16 1913 ky (il Nach 161973 Filo 31-258

30" White Oak 581°-16-59 E 1/1 Pritto Center seel 196.10 W.O. 1/4 Sectino Nit 1030" WO. 1.P. 51254W 13.75 wit to this 11? 12" Maple Sigo 35 E 376 witto IP. 12"Hickory 5841.30'W 32,5 8" Maple krockel) 155°-20'F 20.2' Part SELA Seclo 500 14 Washington Twp. abutting buth "4 Sections 602.73 みっ and North of Black Jack Co. Road # 306 30.003 ac ± Survey for O. LE Norris Pt JE 4 SEC 6 Hashington Tup Rosel R 4 Hocking County Ohio 1P. 233.11 by A.W Seabrisht Rlach Oct Poling Co. # 306 Wit to IP. 8" Pipe # 17°E 26.6 '36pt 8-22 1969 8" Pine 1 52° . 45E 30.3 10.70 -231

O. E. NORRIS Pt. SE4 Sec. 6, Washington Twp.

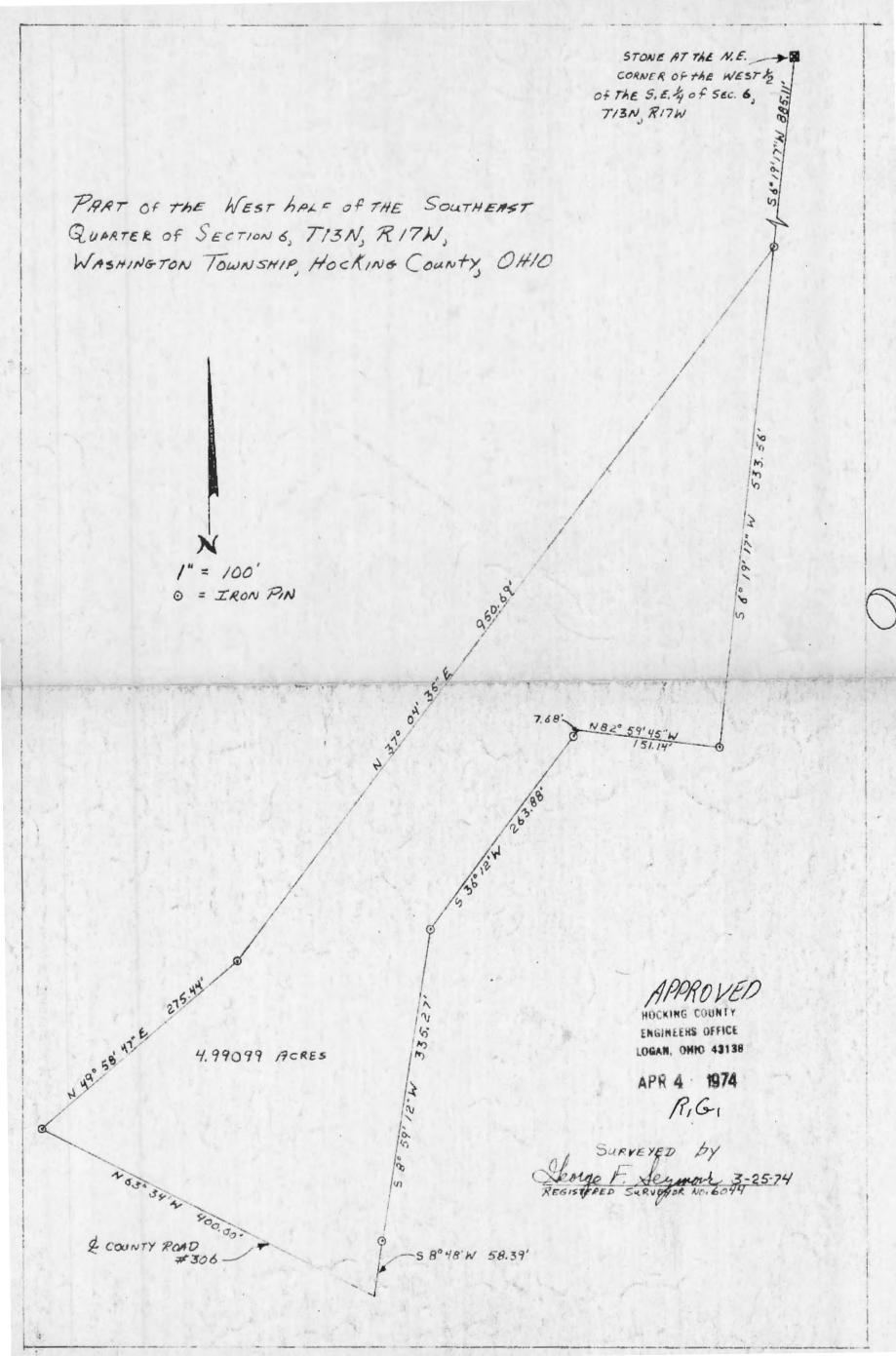
Being a part of the Southeast Quarter of Section 6, T13N, R17W, Hocking County and State of Ohio, and further described as follows: Commencing at the center of said Section 6, a 30-inch White Oak stands at this point and is witnessed by an iron pin South 1 degree - 54 minutes West 13.75 feet, which iron pin in turn is witnessed by a 12inch Maple South 69 degrees - 35 minutes East 37.6 feet; thence from the said center of Section 6, and on the east and west quarter section line, South 81 degrees - 46 minutes - 59 seconds East 796.10 feet to an iron pin witnessed by a 12-inch Hickory South 84 degrees - 30 minutes West 32.5 feet, and an 8-inch Maple (crooked) South 5 degrees -20 minutes East 20.2 feet; thence leaving said east and west line South 10 degrees - 08 minutes - 04 seconds West 1916.46 feet to a point in the center line of Black Jack County Road No. 306, and passing an iron pin at 1870.78 feet; thence on said center line two courses - first, North 64 degrees - 42 minutes West 158.42 feet to a point, then, North 61 degrees - 20 minutes - 38 seconds West 537.96 feet to the intersection of said center line and the north and south quarter section line; thence on said north and south quarter section line North 5 degrees -36 minutes - 48 seconds East 1682.73 feet to the place of beginning, containing 30.003 acres, more or less, but subject to the rights of said County Road No. 306.

The description for the tract of land herein conveyed was prepared from survey by Albert Seabright September 8-22, 1969.

• • •

O. A. Morris P) 5151/2 See 6 Washington The Being a part of the South East Quales of Seitin 60, TI3N, OR 17W, Hocking Couty II State of Ohis and quitles described as fillows, Commenting at the centre of paid dectainty 6, a 30 met White Oaks stated at this point and is witnessed by and rimpin SI- 54 W 13.75 At which in pin in turfy is witnessed by a 12 in Reyle S 69°-35 8 37.6 15 there petithes and lenter of Section 6, al ow The east ad west quarter rection the Scoutth 81°- 46'-59" East 196, 10 feet to and nour pin witnessed by a 12 med Hierony 584°-30" W 3205 It and an Smith Maple (crosted) 55°-V20'8 20,21/ There leaving read east ad west line South 10°-08' 04 What 1916. 16 11 to a point in the center live of Blackrocks County Road Jus 306, and passing and win fin at-1810. 78 M There on said center two courses pist - North 64°-42' West 158, 22 At the point then 61°-20'-38" West 537. 26 At to the interrection of said cutio live and this most and emith quarter parties Noith line; Thenes an said month and south quarter section live Noith 5°-36'-48" Sait 1682, 73 pt to the place of beging, cintaining 30,003 acus more or les Abut Soubjet to the rights of said County Road no 306. Whi description for the track of hard was prepared from survey by albert Spaber M Sigt 8-22 1969 OVBD

IP. NE CN 561 \$ 11,7 10% * 774 0 227 93 50 Y Q 66 \$23 10% 0 772 1 25° າ 🕫 4722 0 4'-4" SECG Wash Twp Ý 0 10 17 ź ET DISTANCE # 173 0/41 East Survey Lino to East Prop. Lino alle Sept 23 1969 P ς,



wash (

Phone: 614/385-6150

P.O. Box 26

GEORGE F. SEYMOUR & ASSOCIATES Engineering, Surveying & Mapping Service 1013 West Hunter Street Logan, Ohio 43138

Being a part of the West half of the Southeast Quarter of Section No. 6, T13N, R17W, Washington Township, Hocking County, Ohio, and more particularly described as follows:

Beginning at an iron pin on the east line the West half of the Southeast Quarter of Section No. 6, T13N, R17W, from which a stone at the Northeast corner of said West half bears North 6 degrees 19 minutes 17 seconds East 885.11 feet; thence with the east line of said West half South 6 degrees 19 minutes 17 seconds West 533.56 feet to an iron pin; thence leaving said east line North 82 degrees 59 minutes 45 seconds West 151.14 feet to a point; thence South 36 degrees 12 minutes West, passing an iron pin at 7.68 feet, going a total distance of 263.88 feet to an iron pin; thence South 8 degrees 59 minutes 12 seconds West 335.27 feet to an iron pin; thence South 8 degrees 48 minutes West 58.39 feet to a spike in the center of County Road # 306; thence with the center of said road North 63 degrees 34 minutes West 400.00 feet to an iron pin; thence leaving said road North 49 degrees 58 minutes 47 seconds East 275.44 feet to an iron pin; thence North 37 degrees 04 minutes 35 seconds East 950.69 feet to the place of beginning, containing 4.99099 acres, more or less, subject to all legal highways.

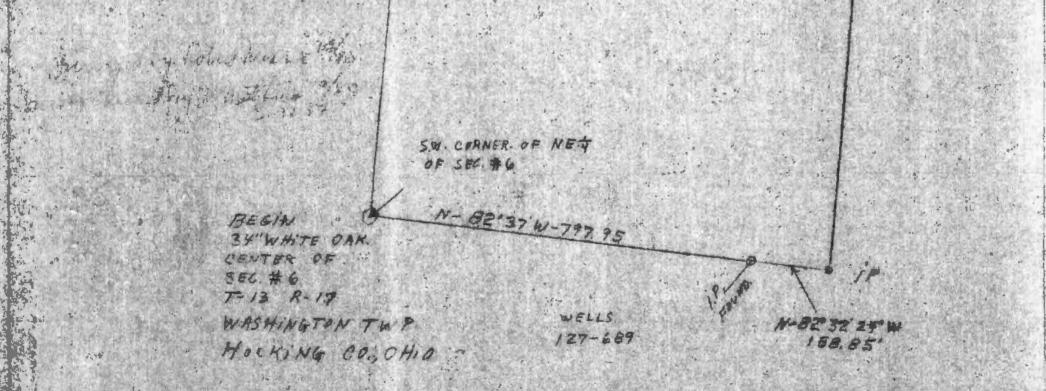
The above described tract was surveyed by George F. Seymour, Registered Surveyor No. 6044, March 25, 1974.

George F. Sey sion

APPROVED HOCKING COUNTY ENGINEERS OFFICE LOGAN, OHIO 43138

APR 4 1974 R.C.

KITCHEN. 178-308 1. 2 m IP FOUND 5-88'04'E iP 5-88'09E 5-8500'E 295.40 196.43 ERD F.3 58.004 AST HEIGLE 80-196 PLAT FOR DON ZEIGLER. 4" 50'04"W - 2702.4 PT. OF NE. 4 OF SEC. #6, WASHINGTON THP. HOCKING CO. OHID SCALE - 1" = 200' OLT- 1980 ZEIGLER. 130-838 10 42 2596. * A Real Property and at. 3.4E,E/ + 1493,53 1. P. P. N-50 corned - Mathematically 14.4 m $\hat{\theta}_{\rm T}$ unty Engineer's Office Date 10-30-

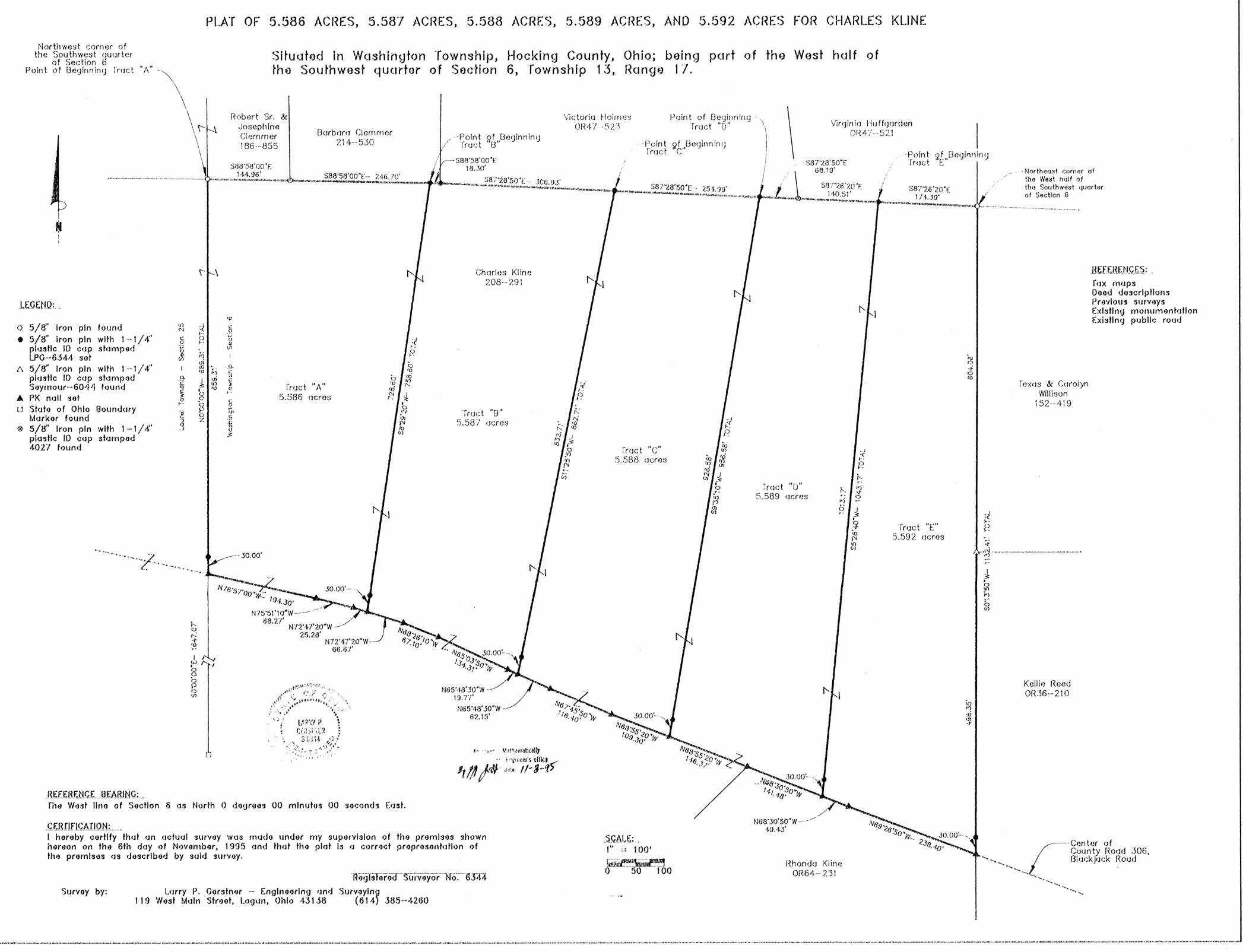


DEFORTATION OF 58.004 ACRES FOR DON ZEIGLER.

Being a part of the Northeast ½ of Section 6, Township 13 Range 17, Washington Township, Hocking County, Ohio and described as follows: Beginning at the Southwest corner of the Northeast ½ of Section 6, Township 13, Range 17, Washington, Township, Hocking County, Chio 34" White Oak Tree, thence North with the 2 Section line, 2596.42 feat to an iron pin in the center of Township Road 60; thence with the center of Township Road 60 the following courses; North 77 degrees 00 minutes East 121.43 feat to a Railroad Spike; thence South 88 degrees 04 minutes East 331.32 feat to an iron pin; thence South 88 degrees 09 minutes East 196.43 feat to an iron pin; thence leaving said Road #60 South 85 degrees 00 minutes East 295.40 feat to an iron pin; thence South 4 degrees 50 minutes O4 seconds West 2702.44 feat to an iron pin; passing an iron pin at 1493.53 feat; thence North 82 degrees 32 minutes 24 seconds West 158.85 feat to an iron pin; thence North 82 degrees 37 minutes West 797.95 feat to the place of beginning containing 58.004 Acres more or less and being subject to Legal Road Right-of-Way.

WASHINGTON

10/80 Surveyed by Robert Moore J. Mathias S-3259 Survey Checked by 10/80 Approved - Mathematically focking County Engineer's Offica 1 All Date 10-30-80



Situated in Washington Township, Hocking County, Ohio; being part of the West half of the Southwest quarter of Section 6, Township 13, Range 17; and being more particularly described as follows:

Beginning at a 5/8" iron pin found at the Northwest corner of the Southwest quarter of Section 6; thence leaving the West line of Section 6 South 88 degrees 58 minutes 00 seconds East a distance of 144.96 feet to a 5/8" iron pin found;

thence continuing South 88 degrees 58 minutes 00 seconds East a
distance of 246.70 feet to a 5/8" iron pin set;
 thence South 8 degrees 29 minutes 20 seconds West a distance of
758.60 feet to a PK nail set in the center of County Road 306, Blackjack
Road, and passing a 5/8" iron pin set at a distance of 728.60 feet;
 thence with the center of county Road 206 the fellowing thence

thence with the center of said County Road 306 the following three bearings and distances:

1) North 72 degrees 47 minutes 20 seconds West a distance of 25.28 feet to a PK nail set;

2) North 75 degrees 51 minutes 10 seconds West a distance of 68.27 feet to a PK nail set;

3) North 76 degrees 57 minutes 00 seconds West a distance of 194.30 feet to a PK nail set, on the West line of Section 6 from which a concrete State of Ohio Boundary Marker found on the West line of Section 6 bears South 0 degrees 00 minutes 00 seconds East at a distance of 1647.07 feet;

thence leaving the center of said County Road 306 and with the West line of Section 6 North 0 degrees 00 minutes 00 seconds East a distance of 689.31 feet to the point of beginning, passing a 5/8" iron pin set at a distance of 30.00 feet, and containing 5.586 acres more or less, subject to the public easement of said County Road 306 and any private easements of record.

The above 5.586 acre survey is intended to describe part of the 85 acre tract as deeded to Charles Kline, deed reference Volume 208, Page 291, Hocking County Recorder's Office. This survey was based upon information obtained from tax maps, deed descriptions, previous surveys, existing monumentation, and an existing public road. The reference bearing for this survey is the West line of Section 6 as North 0 degrees 00 minutes 00 seconds East. All iron pins set by this survey are capped by a 1-1/4" plastic identification cap stamped LPG-6344. The above described property was surveyed by Larry P. Gerstner, Ohio Registered Surveyor No. 6344, on November 6, 1995.



Approved Mathematicati Hocking County Engine By Fu & H War 11-8-95

Jamp P. Veste

Situated in Washington Township, Hocking County, Ohio; being part of the West half of the Southwest quarter of Section 6, Township 13, Range 17; and being more particularly described as follows:

Commencing for reference at a 5/8" iron pin found at the Northwest corner of the Southwest quarter of Section 6; thence leaving the West line of Section 6 South 88 degrees 58 minutes 00 seconds East a distance of 391.66 feet to a 5/8" iron pin set, passing a 5/8" iron pin found at a distance of 144.96 feet, and being the point of Beginning of the tract of land to be described;

thence continuing South 88 degrees 58 minutes 00 seconds East a distance of 18.30 feet to a 5/8" iron pin set;

thence South 87 degrees 28 minutes 50 seconds East a distance of 306.93 feet to a 5/8" iron pin set;

thence South 11 degrees 25 minutes 50 seconds West a distance of 862.71 feet to a PK nail set in the center of County Road 306, Blackjack Road, and passing a 5/8" iron pin set at a distance of 832.71 feet;

thence with the center of said County Road 306 the following four bearings and distances:

1) North 65 degrees 48 minutes 30 seconds West a distance of 19.77 feet to a PK nail set;

2) North 65 degrees 03 minutes 50 seconds West a distance of 134.31 feet to a PK nail set;

3) North 68 degrees 26 minutes 10 seconds West a distance of 67.10 feet to a PK nail set;

4) North 72 degrees 47 minutes 20 seconds West a distance of 66.67 feet to a PK nail set;

thence leaving the center of said County Road 306 North 8 degrees 29 minutes 20 seconds East a distance of 758.60 feet to the point of beginning, passing a 5/8" iron pin set at a distance of 30.00 feet, and containing 5.587 acres more or less, subject to the public easement of said County Road 306 and any private easements of record.

The above 5.587 acre survey is intended to describe part of the 85 acre tract as deeded to Charles Kline, deed reference Volume 208, Page 291, Hocking County Recorder's Office. This survey was based upon information obtained from tax maps, deed descriptions, previous surveys, existing monumentation, and an existing public road. The reference bearing for this survey is the West line of Section 6 as North 0 degrees 00 minutes 00 seconds East. All iron pins set by this survey are capped by a 1-1/4" plastic identification cap stamped LPG-6344. The above described property was surveyed by Larry P. Gerstner, Ohio Registered Surveyor No. 6344, on November 6, 1995.

0 0 0; LARRY P. GERSINER ₹: S-6344 CAVEN Ô DUEN

Approved Mathemathically Hocking County i office By M. Otto 11-3-95

Vany P. Venter

SURVEY DESCRIPTION OF A 5.588 ACRE TRACT 'C' FOR CHARLES KLINE

Situated in Washington Township, Hocking County, Ohio; being part of the West half of the Southwest quarter of Section 6, Township 13, Range 17; and being more particularly described as follows:

Commencing for reference at a 5/8" iron pin found at the Northwest corner of the Southwest quarter of Section 6; thence leaving the West line of Section 6 South 88 degrees 58 minutes 00 seconds East a distance of 409.96 feet to a 5/8" iron pin set, passing a 5/8" iron pin found at a distance of 144.96 feet and a 5/8" iron pin set at a distance of 391.66 feet; thence South 87 degrees 28 minutes 50 seconds East a distance of 306.93 feet to a 5/8" iron pin set; and being the point of Beginning of the tract of land to be described;

thence continuing South 87 degrees 28 minutes 50 seconds East a distance of 254.99 feet to a 5/8" iron pin set;

thence South 9 degrees 35 minutes 10 seconds West a distance of 956.58 feet to a PK nail set in the center of County Road 306, Blackjack Road, and passing a 5/8" iron pin set at a distance of 926.58 feet;

thence with the center of said County Road 306 the following three bearings and distances:

1) North 68 degrees 55 minutes 20 seconds West a distance of 109.30 feet to a PK nail set;

2) North 67 degrees 45 minutes 50 seconds West a distance of 116.40 feet to a PK nail set;

3) North 65 degrees 48 minutes 30 seconds West a distance of 62.15 feet to a PK nail set;

thence leaving the center of said County Road 306 North 11 degrees 25 minutes 50 seconds East a distance of 862.71 feet to the point of beginning, passing a 5/8" iron pin set at a distance of 30.00 feet, and containing 5.588 acres more or less, subject to the public easement of said County Road 306 and any private easements of record.

said County Road 306 and any private easements of record. The above 5.588 acre survey is intended to describe part of the 85 acre tract as deeded to Charles Kline, deed reference Volume 208, Page 291, Hocking County Recorder's Office. This survey was based upon information obtained from tax maps, deed descriptions, previous surveys, existing monumentation, and an existing public road. The reference bearing for this survey is the West line of Section 6 as North 0 degrees 00 minutes 00 seconds East. All iron pins set by this survey are capped by a 1-1/4" plastic identification cap stamped LPG-6344. The above described property was surveyed by Larry P. Gerstner, Ohio Registered Surveyor No. 6344, on November 6, 1995.



Approved - Mathematically Hocking County Engineer's office By Fy J # Date 11-8-45

SURVEY DESCRIPTION OF A 5.589 ACRE TRACT 'D' FOR CHARLES KLINE

Situated in Washington Township, Hocking County, Ohio; being part of the West half of the Southwest quarter of Section 6, Township 13, Range 17; and being more particularly described as follows:

Commencing for reference at a 5/8" iron pin found at the Northwest Commencing for reference at a 5/8" from pin found at the Northwest corner of the Southwest quarter of Section 6; thence leaving the West line of Section 6 South 88 degrees 58 minutes 00 seconds East a distance of 409.96 feet to a 5/8" iron pin set, passing a 5/8" iron pin found at a distance of 144.96 feet and a 5/8" iron pin set at a distance of 391.66 feet; thence South 87 degrees 28 minutes 50 seconds East a distance of 561.92 feet to a 5/8" iron pin set, passing a 5/8" iron pin set at a distance of 306.93 feet and being the point of Beginning of the tract of land to be described;

thence continuing South 87 degrees 28 minutes 50 seconds East a distance of 68.19 feet to a 5/8" iron pin with 1-1/4" plastic ID cap stamped 4027 found;

thence South 87 degrees 26 minutes 20 seconds East a distance of

140.51 feet to a 5/8" iron pin set; thence South 5 degrees 28 minutes 40 seconds West a distance of 1043.17 feet to a PK nail set in the center of County Road 306, Blackjack Road, and passing a 5/8" iron pin set at a distance of 1013.17 feet; thence with the center of said County Road 306 the following two

bearings and distances:

1) North 68 degrees 30 minutes 50 seconds West a distance of 141.48 feet to a PK nail set;

2) North 68 degrees 55 minutes 20 seconds West a distance of 146.37 feet to a PK nail set;

thence leaving the center of said County Road 306 North 9 degrees 35 minutes 10 seconds East a distance of 956.58 feet to the point of beginning, passing a 5/8" iron pin set at a distance of 30.00 feet, and containing 5.589 acres more or less, subject to the public easement of said County Road 306 and any private easements of record.

The above 5.589 acre survey is intended to describe part of the 85 acre tract as deeded to Charles Kline, deed reference Volume 208, Page 291, Hocking County Recorder's Office. This survey was based upon information obtained from tax maps, deed descriptions, previous surveys, existing monumentation, and an existing public road. The reference bearing for this survey is the West line of Section 6 as North 0 degrees 00 minutes 00 seconds East. All iron pins set by this survey are capped by a 1-1/4" plastic identification cap stamped LPG-6344. The above described property was surveyed by Larry P. Gerstner, Ohio Registered Surveyor No. 6344, on November 6, 1995.



Approved Mathematically Hocking County Engineer's office 1 # Date 11-8-95

am P. Vente

Situated in Washington Township, Hocking County, Ohio; being part of the West half of the Southwest quarter of Section 6, Township 13, Range 17; and being more particularly described as follows:

Commencing for reference at a 5/8" iron pin found at the Northwest corner of the Southwest quarter of Section 6; thence leaving the West line of Section 6 South 88 degrees 58 minutes 00 seconds East a distance of 409.96 feet to a 5/8" iron pin set, passing a 5/8" iron pin found at a distance of 144.96 feet and a 5/8" iron pin set at a distance of 391.66 feet; thence South 87 degrees 28 minutes 50 seconds East a distance of 630.10 feet to a 5/8" iron pin with 1-1/4" plastic ID cap no. 4027 found and passing 5/8" iron pins set at distances of 306.93 feet and 561.92 feet; thence South 87 degrees 26 minutes 20 seconds East a distance of 140.51 feet to a 5/8" iron pin set and being the point of Beginning of the tract of land to be described;

thence continuing South 87 degrees 26 minutes 20 seconds East a distance of 174.39 feet to a 5/8" iron pin found at the Northeast corner of the West half of the Southwest quarter of Section 6; thence South 0 degrees 13 minutes 50 seconds West a distance of 1132.41 feet to a PK nail set in the center of County Road 306, Blackjack

Road, passing a 5/8" iron pin with plastic ID cap stamped Seymour-6044 found at a distance of 604.06 feet and passing a 5/8" iron pin set at a distance of 1102.41 feet;

thence with the center of said County Road 306 the following two bearings and distances:

1) North 69 degrees 26 minutes 50 seconds West a distance of 238.40

feet to a PK nail set; 2) North 68 degrees 30 minutes 50 seconds West a distance of 49.43 feet to a PK nail set;

thence leaving the center of said County Road 306 North 5 degrees 28 minutes 40 seconds East a distance of 1043.17 feet to the point of beginning, passing a 5/8" iron pin set at a distance of 30.00 feet, and containing 5.592 acres more or less, subject to the public easement of said County Road 306 and any private easements of record.

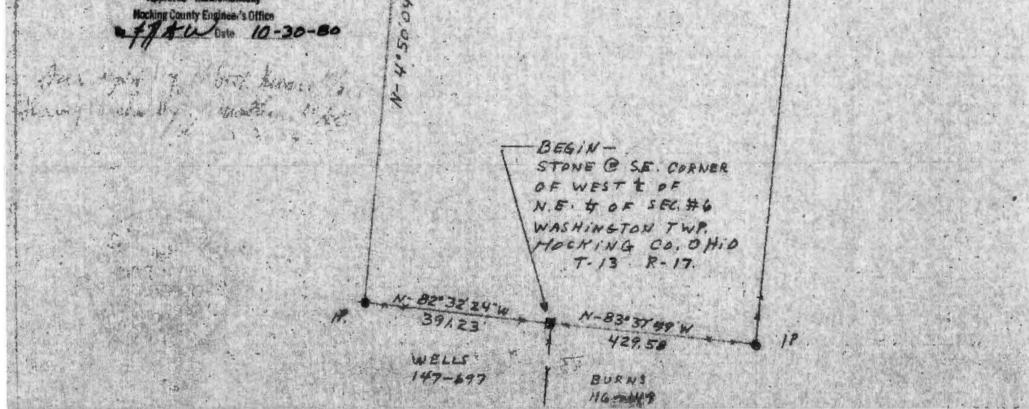
The above 5.592 acre survey is intended to describe part of the 85 acre tract as deeded to Charles Kline, deed reference Volume 208, Page Hocking County Recorder's Office. 291, This survey was based upon information obtained from tax maps, deed descriptions, previous surveys, existing monumentation, and an existing public road. The reference bearing for this survey is the West line of Section 6 as North 0 degrees 00 minutes 00 seconds East. All iron pins set by this survey are capped by a 1-1/4" plastic identification cap stamped LPG-6344. The above described property was surveyed by Larry P. Gerstner, Ohio Registered Surveyor No. 6344, on November 6, 1995.

LARRY P. GED.

Approved - Mathematically Hocking County Engineers office By. 71 # H Date 11-8-45

aun

ZEIGLER 1 1. + 15.95 Adu 3.22 AS TRACT. YATES S- 81º 14 36'E TWR. 102-421 TIP. H. S. S. LE ZEIGLER TWP 594.47. 5-84"57' 30'E 1.P. 306.02 130-838 (FOTAL) 455.97' -# 78#60-N-8500 W 295.40 · IP 5 124 12 58.909 ASt ZEIGLER 58.004 AL TRACT. PLAT FOR DON ZEIGLER. HARBLE BEING PT. OF N.E. F OF 116-556 SEC#6- T-13 R-17 WASHINGTON TWR HOCKING CO, OHIO SCALE - 1"= 200' . OCT- 1980 4. 5036 04 W- 2977 THE REPORT 1P +1208,91 5 -2702. 44 (TOTAL) 4 Approved - Mathematically 50



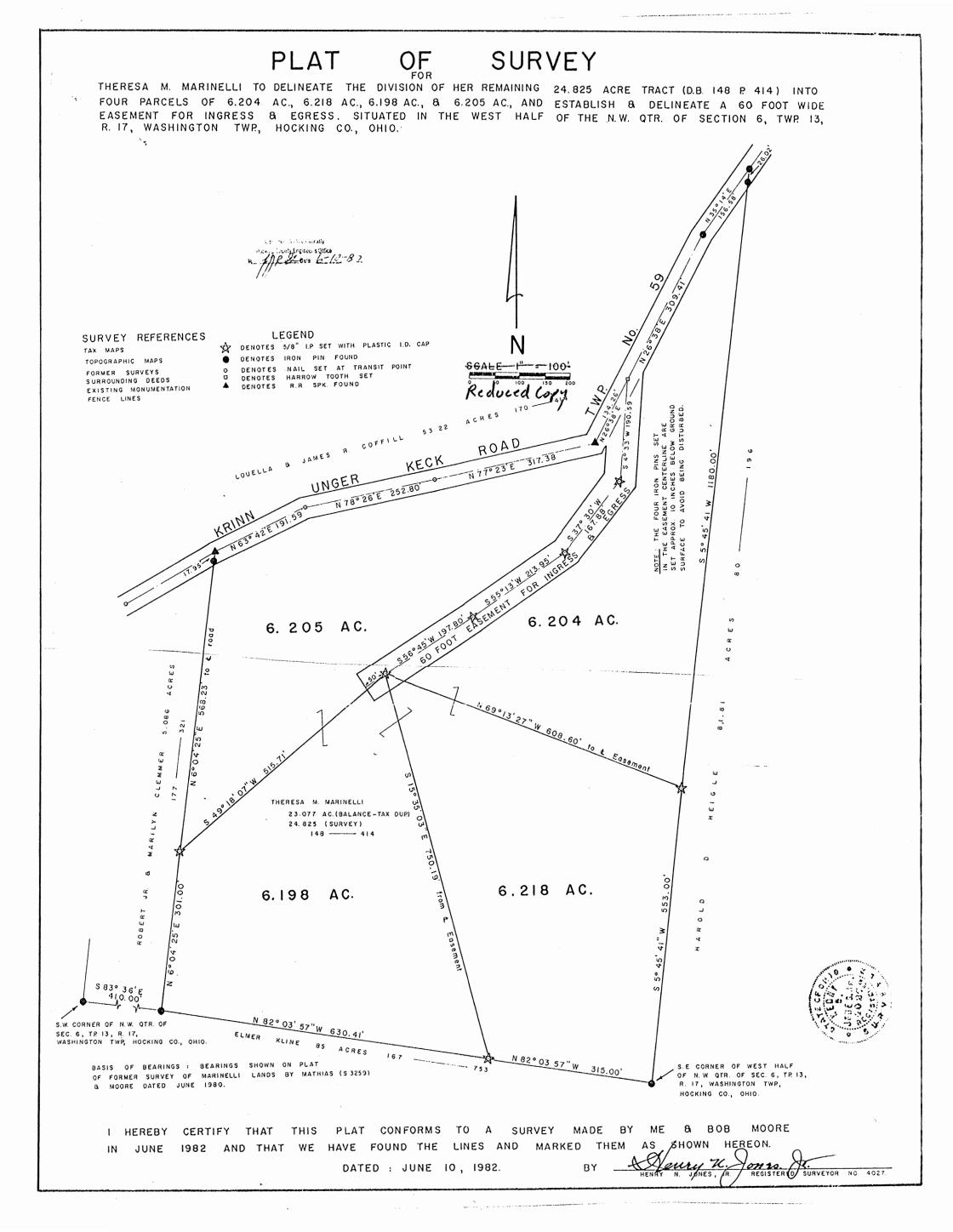
DESCRIPTION OF 58.909 ACRES FOR DON ZEIGIER.

Being a part of the Northeast 1 of Section 6, Township 13, Range 4, Washington Township, Hocking County, Ohio and described as follow From a Stone at the Southeast Corner of the West 1 of the Northea 1 of Section 6, Township 13, Range 17, Washington Township, Hocking ounty, Ohio North 88 82 degrees 32 minutes 24 seconds West, 391.23 feet tan iron pin; thence North 4 degrees 50 minutes 04 seconds East 2702.4 feet, to an iron pin; thence worth 4 degrees 50 minutes 04 seconds East 2702.4 feet, to an iron pin; thence with the Center of said Road #60, North 25 degrees 11 minutes East 306.07 feet to a nail; thence leaving said Road #60 South 81 degrees 14 minutes 36 seconds E at 594.47 feet to an iron in; passing an iron pin at 15.95 feet; thence South 84 degrees 57 minute 30 seconds East 455.97 feet to an iron pin; South 5 degrees 36 minutes 04 seconds West 2977.67 feet to an iron pin; thence North 83 degrees 37 minutes 49 seconds West 429.58 feet to the place of beginning, containing 58.909 Acres more or less and being subject to legal road Right-of-Wey.

WASHINGTON

Surveyed by Robert Moore . 10/80 Survey Checked by J.A. Mathias 5-3259 10?80

Approved - Mathematically Hocking County Engineer's Office 11+12-20-00



Being a part of a certain 24.825 acre tract of land situated in the west half of the northwest quarter of Section 6, Twp. 13, R. 17, Washington Twp., Hocking County, Ohio transferred to Theresa M. Marinelli as shown of record in Deed Book 148 page 414 and more particularly described as follows:

. .

Beginning for a point of reference at an iron pin found at the southwest corner of the northwest quarter of the above said Section 6;

Thence South 83 degrees 36' East for a distance of 410.00 feet to an iron pin found;

Thence North 6 degrees 04' 25" East for a distance of 301.00 feet to a 5/8 inch iron pin set with a plastic identification cap;

Thence North 49 degrees 18' 07" East for a distance of 515.71 feet to a 5/8 inch iron pin set approximately 10 inches below ground surface with a plastic I.D. cap at the true place of beginning of this description in the center of a 60 foot wide easement for the purpose of ingress and egress, to which easement the herein conveyed lands shall be subject. This said easement centerline description begins South 56 degrees 45' West a distance of 50 feet of this iron pin;

Thence northeasterly with and along the centerline of the 60 foot wide easement, to which this tract is subject, the following four courses;

North 56 degrees 45' East a distance of 197.80 feet to a 5/8 inch iron pin set approximately 10 inches below ground surface with a plastic I.D. cap;

North 55 degrees 13' East a distance of 213.95 feet to a 5/8 inch iron pin set approximately 10 inches below ground surface with a plastic I.D. cap;

North 37 degrees 30' East a distance of 167.88 feet to a 5/8 inch iron pin set approximately 10 inches below ground surface with a plastic I.D. cap;

North 4 degrees 33' East a distance of 190.59 feet to a harrow tooth set in the centerline of Krinn Unger Keck Road (Twp. No. 59), said harrow tooth is also the north end of the 60 foot easement;

Thence Northeasterly with and along the centerline of Krinn Unger Keck Road the following two courses;

North 26 degrees 38' East a distance of 309.41 feet to an iron pin found;

North 35 degrees 14' East a distance of 156.58 feet to an iron pin found;

Thence South 5 degrees 45' 41" West for a distance of 1180.00 feet to a 5/8 inch iron pin set with a plastic I.D. cap, passing an iron pin found on line at 26.02 feet;

passing an iron pin found on line at 26.02 feet; Thence North 69 degrees 13' 27" West for a distance of 608.60 feet to the iron pin in the center of the easement at the true place of beginning of this description containing 6.204 acres, more or less, of land subject to the herein mentioned ingress and egress easement and the highway easement and any other easements of record.

This description prepared by Henry N. Jones, Jr., Reg. Surveyor No. 4027 from a survey of the premises made in June 1982.

The bearings used in this description are based on bearings shown on plat of former survey of Marinelli lands dated June 1980.

Also conveyed is the right to use the above described (and see OR Vol. 45, page 472) easement for ingress and egress.

Subject to leases, easements, and conditions of record, if any.

APPROVED FOR TRANSFER BY HOCKING COUNTY ENGINEER'S OFFICE BY FM DATE 11-8-94

Deed Heren for Theresa Marinelli, 6. 204 Ac., Sec. 6, Washington Jump Being a part of a certain 24.825 acre tract of land situated in the west half of the north west Quarter of Section 6, Twp. 13, R. 17, Washington Twp., Hocking County Ohio transforred to Theresa M. Marinelli as shown of record in Deed Book 148 page 414 and more particularly chescribed as follows; Beginning for a point of reference at an iron pin found at the Southwest corner of the northwest Quarter of the abovesaid Section 6; Thence South 83. 36' East for a distance of 410.00 feet to an iron pin tound; Thence North 6° 04' 25" East for a distance of 301.00 feet to ants iron pin set with a plashic identification cap; Thence North 49° 18' 07" East for a distance of 515.71 feet to a sty inch iron pin set approx 10 inches below ground surface with a plastic I.D. cap at the true place of beginning of this description in the center of a 60 foot wide easement for the purpose of ingress & egress, to which easement the herein conveyed lands shall be subject. This said easement centerline description begins South 56 45 West a distance of 50 feet of this iron pin; Thenee northeasterly with and along the centerline of the 60 foot wide easement, to which this tract is subject, the following tour courses; North 56" 45' East a distance" 197.80 feet to a fy inch iron pin set approx 10 inches below ground surface with a plashic 1. D. Cap; North 55° 13' East a distance of 213.95 feet to a Ty inch iron Din set approx 10 inches below ground Surface with a plastic 1. D. Cap; North 37° 30' East a distance of 167.88 feet to a Ty inch iron sin set approx 10 inches below ground surface with a plashe I.D. Cap; North 4° 33' East a distance of 190. 59 Fect to a harrow Tooth set in the centerline of Krinn Unger Keck Road (Twp. No 59), said harrow tooth is also the north end of the 60 foot easement;

Thence Northeasterly with and along the center line of Krimn Unger Keck Road the following two courses; North 26° 38' East a distance of 309.41 feet to an Iron pin founds founds North 35° 14' East a distance of 156.58 feet to an Iron pin tound; Thence South 5° 45' 41" West for a distance of 1180.00 feet to a 50 inch iron pin set with a plashie 1. D. Cap; Passing on rop pin found on line at 26.02 feet; A distance of Thence North 69 13' 27" West for a distance of 608. 60 feet to the Iron pin in the center of the easement at the true place of beginning of this description containing 6.204 acres, more or less, of land subject to the herein mentioned ingress & egross easement and the highway casement and any other easements of record. Req. Surveyor No 4027 from a survey of the premises made In June 1982. The bearings used in this description are based on bearings shown on plat of former Survey of Marinelli lands dated Sune 1980

Keing M. Jours, J. Rog Surveyor 4027

HENRY N. JC. TS, JR. PHONE 614-332-4053 14964 CLAPPER HOLLOW ROAD LAURELVILLE, OH 43135

Approved - Mathematically Nocking County Engineer's Office Date 21057

lad Weren for Theresa Marinelli, 6.205 Ac; See. 6 Washington Jup Being a part of a certain 24.825 acre tract of land situated in the west half of the north west Quarter of Section 6, Two 13, R. 17, Washington Twp, Hocking County, Ohio transferred to Theresa M. Marinelli as shown of record in Deed Book 148 page 414 and more particularly described as follows; Beginning for a point of reference at an iron pin found at the South west corner of the northwest Quarter of the above said Section 6; Thence South 83° 36' East for a distance of 410.00 teet to an iron pin found; Thence North 6° 04' 25" East for a distance of 301.00 feet to a Sy inch iron pin set with a plastic identificant cap at the true place of beginning of this description; Thence North 6° 04' 25" East for a distance of 568.23 Feet to a R.R. spike found in the centerline of Krinn Unger Keck Road (Twp No 59), passing an iron pin found on line at 550.28 feet Thence northeasterly with the center of Krinn Unger Keck Road the following four courses; North 63° 42' East a distance of 191.59 feet to a nail set; North 78° 26' East a distance of 252.80 feet to a nail set; North 77° 23' East a distance of 317.38 feet to a R.R. spx found; North 26° 38' East a distance of 134.26 Feet to a Harrow Tooth set; this said harrow tooth is also the beginning point of "a 60 foot wide easement for the purpose of ingress and egress, to which easement the land hereby conveyed shall be subject; Thenee Southwesterly with the center line of the 60 foot wide easement the following four courses; South 4° 33' West a distance of 190.59 feet to a Sy inch iron Din set approx 10 inches below ground surface with a plastic 1. D. cap; South 37° 30' West a distance of 167.88 feet to a 5/4 inch iron pin set approx 10 inches below ground Surface with a plashe 1. D. cap;

South 55' 13' West a distance of 213.95 tect to a 5/8 inch from pin set approx. 10 inches below ground surface with a plastic dentification caps South 56° 45' west a distance of 197.80 feet to a Is inch iron pin set approx 10 inches below ground surface with a plastic identification cap of an angle point in the herein boundary line of the conveyed tract of land; (the ingress & egress easement description, to which this tract is subject, to extend South 56° 45' West fifty feet to the end there of) Thence South 49' 18' 07" in from the Iron pin at the angle point for a distance of 515.71 feet to the Iron pin at the true place of beginning of this description Containing 6. 205 acres, more or less, of land subject to to the atore mentioned ingress & egress easement and cm. highway easement and any other easements of record. This description prepared by Henry N. Jones, Jr., Keq. Surveyor No 4027 from a survey of the premises made in June 1982. The bearings used in this description are based on bearings shown on plat of former survey of Marinelli lands dated June 1980 HENRY N. JONES, JR.

PHONE 614-332-4353 14964 CLAPPER HOLLOW ROAD LAURELVILLE, OH 43135

Kerry M. Jowes. Jo Reg. Surveyor 4027

Approved - Mathematically Hocking County Engineer's Office

hfeed Heron for Theresa Marinelli, 6.218 Ac; Sec. 6 Washington Jup land situated in the west half of the northwest Quarter of Section 6, Twp. 13, R. 17, Washington Twp., Hocking County, Ohio transferred to Theresa M. Marinelli as shown of record in Deed Book 148 page 414 and more particularly described as tollows; Beginning at an iron pin found at the Southeast Corner of the west half of the northwest Quarter of section 6, Twp. 13, R. 17, Washington Twp; Thence North 82° 03' 57" West for a distance of 315.00 feet to a of inch iron pin set with a plastic I.D. Cap; Thence North 15° 35' 03" West for a distance of 750. 19 feet to a off inch iron pin set approx 10 inches below ground surface in the center of a 60 foot wide easement for Ingress and egress; Thence South 69° 13' 27" East for a distance of 608.60 feet to a sty inch iron pin set with a plashie I.D. cap; Thence South 5° 45' 41" West for a distance of 553.00 feet to the won pin at the place of beginning of this description containing 6.218 acres, more or less, of land subject to traphico foot wide easement for the purpose of ingress & egress the center line of said 60 toot Wide easement described as follows; Beginning for a point of reference at the southwest Corner of the northwest Quarter of Section 6; Thence South 83°36' East for a distance of 410.00 teet to an iron pin tound; Feet to a R.R. spx. tound in the center of Krimn Unger Keck road (Twp. No 59); passing a 5/y inch iron pin on line at 301.00 teet and a second won pin at 851.28 feet; Thence northeasterly with the center of Krinn Unger Keck Road the following Four Courses; North 63° 42' East a distance of 191.59 feet to a nail set;

North 78° 26 East a distance of 252.80 feet to a nail set; North 77° 23' East a distance of 317. 38 feet to a R.R. spk. found; North 26 38' East a distance of 134.26 feet to a harrow tooth set at the true place of beginning of the centerline of a sixty foot wide ingress & egress easement; Thence Southwesterly with and along the centerline of the 60 foot wide easement the following tour courses; South 4° 33' West a distance of 190.59 Feet to a Sy inch Iron pin set approx 10 inches below ground surface with a plasho 1. D. Cap; South 37° 30' West a distance of 167.88 feet to a 5/4 inch Iron pin set approx 10 inches below ground surface with a plastic I.D. Cap; South 55° 13' West a distance of 213.95 Feet to a fy inch Iron pin set approx 10 inches below ground surface with a plastic 1. D. Cap; South 56° 45' West a distance of 247.80 feet to the end of the 60 toot wide easement passing the iron pin set at the north west corner of the herein conveyed 6. 218 acre tract at a easement centerline distance of 197.80 feet. This description prepared by Henry N. Jones, Jr., Req. Surveyor No 4027 from a survey of the premises made in June 1982 The bearings used in this description are based on bearings Shown on plat of former survey of Marinelli lands dated June 1980.

Heuryn. Jours Jo Reg. Surveyor 4027

ي در کې شوره و د

HENRY N. JONES, JR. PHONE 614-332-4353 14964 CLAFPER HOLLOW ROAD LAURELVILLE, OH 43135

Approved - Mathematically Hocking County Engineer's Office Ref III Date 610-622

Wead Neser. for Theresa Marinelli, 6.198 Ac.; Dec. 6 Washington Jup Being a part of a certain 24.825 acre track of land situated in the west halt of the north West Quarter of Section 6, Twp. 13, R. 17, Washington Twp., Hocking County, Ohio, transferred to Theresa M. Marinelli as shown of record in Deed Book 148 page 414 and more particularly described as follows; found of the south west corner of the northwest Quarter of the abovesaid Section 6; Thence South 83° 36' East for a distance of 410.00 feet to an iron pin found at the true place of beginning of this description; Thence North 6° 04' 25' East for a distance of 301.00 feet to a 5/8 inch iron pin set with a plastic Identification cap; Thence North 49° 18' 07" East for a distance of 515.71 feet to a Fy inch iron pin set with a plastic identification cap in the center of a 60 foot ingress & egross casement; Thence South 15° 35' 03" East for a distance of 750, 19 feet to a of inch won pin set with a plastic Identification cap; Thence North 82° 03' 57" West for a distance of 630.41 tect to the iron pin at the true place of beginning of this description containing 6. 198 acres, more or less, of land subject to a 60 toot wide easement for ingress & egress; the centerline of said easement described as follows; Beginning for a point of reference at the southwest Corner of the northwest Quarter of Section 6; Thence South 83° 36' East for a distance of 410.00 tect to an Iron pin tound: Thence North 6° 04' 25' East for a distance of 869.23 feet to a R.R. spike found in the center of

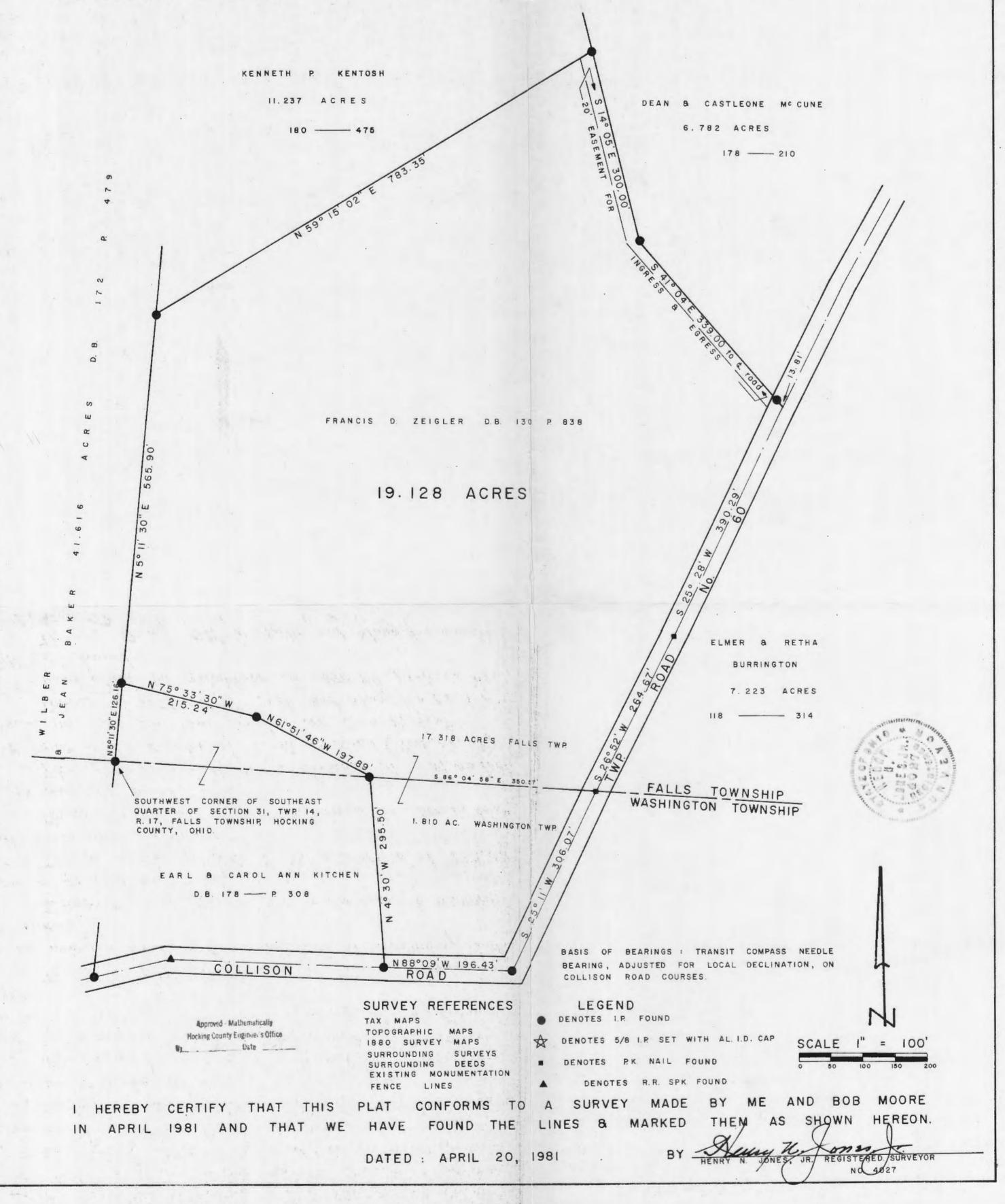
Krinn Unger Keck Road (Twp. No 59); passing a \$1, inch iron pin on line at 301.00 feet and a second iron pin of 851.28 Feet; Thence Northeasterly with the center of Krinn Unger Keck Road the following Four courses; North 63° 42' East a distance of 191.59 feet to a nail set; North 78° 26' East a distance of 252.80 Feet to a nail set; North 77" 23' East a distance of 317.38 tect to a R.R. spr. found; North 26° 38' East a distance of 134.26 Feet to a Harrow tooth set at the true place of beginning of the centerline of a Sixty pot wide ingress & egress easement; Thence Southwesterly with and along the achterline aif these top foot wide easement the following four courses; South 4° 33' West a distance of 190. 59 feet to a 5/3 inch iron pin set approx. 10 inches below ground surface with a plastic 1. D.Cap South 37° 30' West a distance of 167.88 feet to a Sty inch iron. pin set approx 10 inches below ground Surface with a plastic I.D. cap; South 55° 13' West a distance of 213.95 Feet to a 3/8 inch iron pin set approx 10 inches below ground surface with a plastic 1. D. Cap; South 56° 45' west a distance of 247.80 feet to the end of the 60 foot wide casement passing a 5% inch iron pin set ine approx 10 inches below ground surface with a plastic I.D. cap + 197.80 feet and subject to any other easements of record. The day of the set of the second of the second. This description prepared by Henry N. Jones, Jr., Keq. Surveyor No 4027 from a survey of the premises made in June 1982. hourn on plat of pourn on plat of Marinelli lands dated June 1980 Reg. Surveyor 4027 HENRY N. JOMES, JR. PHONE 614-332-4353 14964 CLAPPER HOLLOW ROAD LAURELVILLE, OH 43135

Approved - Mathematically Hocking County Engineer's Office Mathematically Date 6-10-1672

PLAT OF SURVEY

A PARTICIPACION CONCERNES

FRANCIS D. ZEIGLER TO DELINEATE A 19.128 ACRE PARCEL OF LAND; 17.318 AC. IN S.W. QTR. OF S.E. QTR. OF SEC. 31, TWP 14, R. 17, FALLS TWP AND 1.810 AC. IN N.W. QTR. OF N.E. QTR. SEC. 6, TWP 13, R. 17, WASHINGTON TWP, HOCKING COUNTY, OHIO. TITLE TRANSFERRED TO ZEIGLER AS SHOWN OF RECORD IN D.B. 130 P. 838.



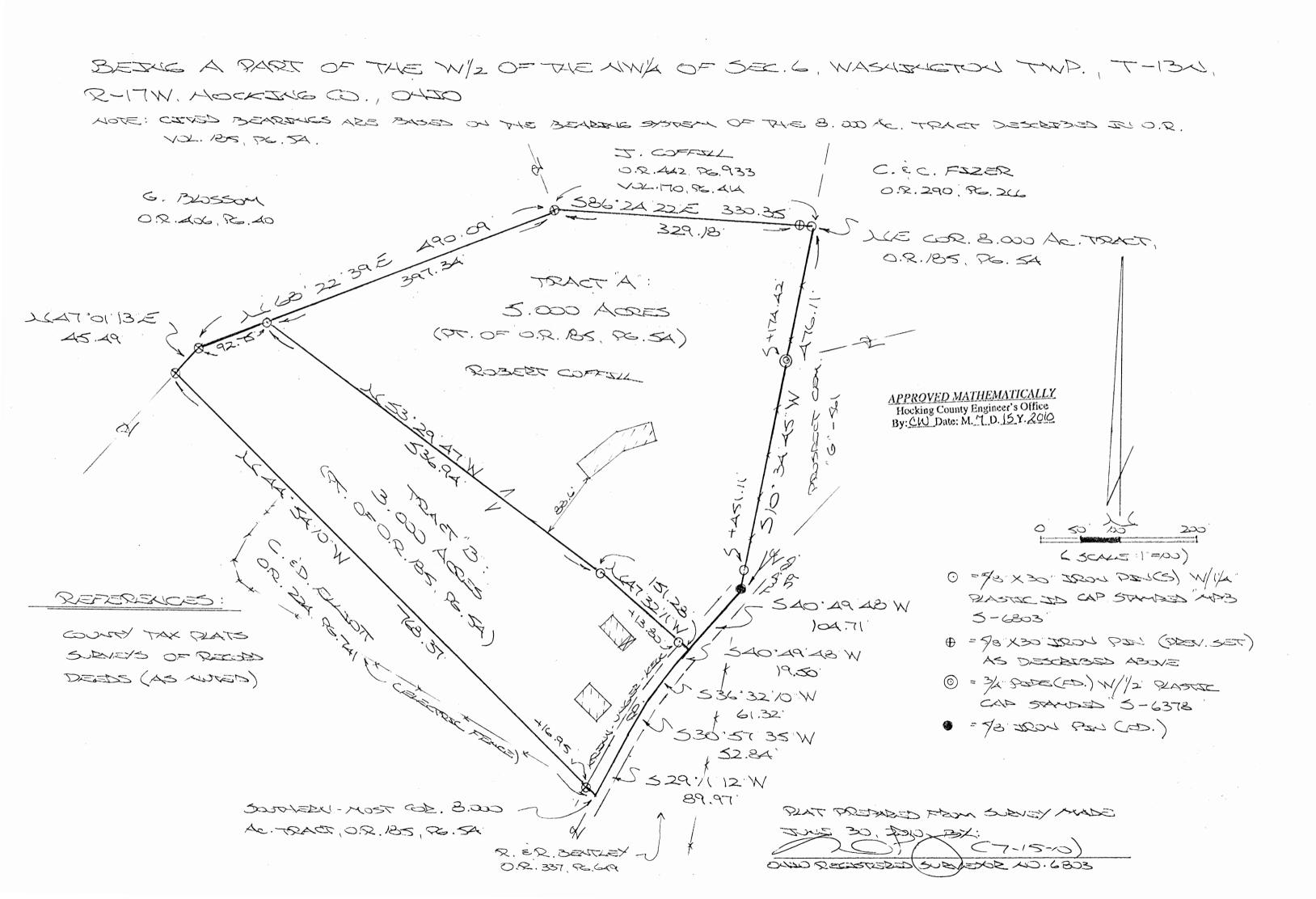
19. 128 alere Dureription for Leigher Falls & Washington, Jup Being a part of the lands transferred to Francis D. Reigler as shown of record in D.B. 130 p. 838 situated In the Southwest Quarter of the Southeast Quarter of Section 31, TWP 14, R. 17, Falls Township and in the Northwest Quarter of the Northeast Quarter of Section 6, Twp. 13, R. 17, Washington Township, Hocking County Ohio and more parheularly described as follows; Beginning, for a point of reference at an iron pin found at the southwest corner of the southeast Quarter of Section 31, Tap 14, R. 17, Falls Township, Hocking County, Obio Ohio; Thence N 5" 11' 30"E for a distance of 126.16 Feet to an iron pin found at the true place of beginning of this description; Thence N 5° 11' 30" E for a distance of 565.90 teet to an iron pin tound; Thence N 59° 15' 02" E for a distance of 783.35 feet to an iron pin found; Thence S 14° C5'E for a distance of 300.00 feet to an iron pin tound; Thence 541° 04'E for a distance of 339.00 feet to a point in the center of Collison Road (Twp. No. 60) passing an iron pin tound on line at 325.19 feet; Thence 525° 28' W with and along the center of Collison Road for adistance of 390.29 feet to a P.K. nail tound; Thence 5-26 52 W with and along the center

S Filling to

Thence 5 26° 52 W with and along the center of Collison Road for a distance of 264. 67 teet to a R.K. nail found of the intersection of the centerline of Collison Road with the Township line between Falls and Washington Township; Thence 5 25° II'W with and along the center of Collison Road for a distance of 306.07 feet to an Iron pin tound; of Collison Road for a distance of 196.43 feet to an Iron pin tound; Thence N 4° 30' W for a distance of 295.50 feet to on iron pin found on the Township line between Falls & Washington Township; Thence N 61° 51' 46" W for a distance of 197.89 teet to an iron pin tound; Thence N 75° 33' 30" W for a distance of 215. 24 feet to the Iron pin at the true place of beginning of this description containing in total 19.128 acres, more or less, of land; 17.318 acres of Which lies in Falls Township and 1.810 acres lies In Washington Township; subject to Highway and any other easements of record and further subject to a certain 20 toot ingress and egress easement previously granted and described as tollows; Beginning for a point of reference of the above describes reference point at the southwest corner of the southeast Qtr. of Section 31; Falls Township. Thence with and along the tollowing three courses;

N 5° 11' 30' E 126.16 feet to an IP.

N 5° 11' 30" E 565.90 teet to an I.P. N 59° 15' 02" E 783. 35 test to an I.R. at the true place of beginning of this easement description. The twenty foot wide ingress & egress easement to be a strip of land twenty foot in width lying southwest of and bounded on the northeast side by the following described line; S 14° 05'E for a distance of 300.00 feet to an Iron pin found; Thence 541° 04'E for a distance of 339.00 heat to a point in the center of Collison Road, passing an Iron pin found on line at 325. 19 feet; It is understood and made part of this instrument of transfer that this twenty toot easement is to be used for ingress and egress and for no other purpose. This description prepared by Henry N. Jones Jr Registered Surveyor No 4027 from a survey of the premises made in April 1981. The basis for bearings used in this description is the observed in transit Compass needle bearings, adjusted for local Declination, along the Collison Road Courses. Hocking County Engineer's Offic BLOCH (119 Uste 410-81



DESCRIPTION OF SURVEY FOR MR. & MRS. ROBERT COFFILL

TRACT "A":

Being a part of the 8.000 Ac. tract described in Vol. 185, Pg. 54, Hocking Co. Official Records, situated in the W ½ of the NW ¼ of Sec. 6, Washington Twp., T-13N, R-17W, Hocking Co., Ohio, and being more particularly described as follows:

Beginning at an iron pin set on the NE corner of said 8.000 Ac. tract;

Thence, with the east line of said W ¹/₂ of the NW ¹/₄, S 10 degrees 34' 45" W, passing an iron pipe found at 174.42 ft. and an iron pin set at 451.11 ft., going a total distance of 476.11 ft. to a 5/8" iron pin found in the center of Twp. Rd. 59 (Krinn-Unger-Keck Rd.);

Thence, leaving said east line of the W $\frac{1}{2}$ of the NW $\frac{1}{4}$ and with the centerline of Twp. Rd. 59, S 40 degrees 49' 48" W a distance of 104.71 ft. to a point;

Thence leaving Twp. Rd. 59 and with new lines the following two (2) courses:

- 1) N 47 degrees 32' 11" W, passing an iron pin set at 13.80 ft., going a total distance of 151.28 ft. to an iron pin set;
- 2) N 53 degrees 29' 47" W a distance of 536.94 ft. to an iron pin set on the northerly boundary of the present 8.000 Ac. Parent tract;

Thence with said northerly boundary the following two (2) courses:

- 1) N 68 degrees 22' 39" E a distance of 397.34 ft. to an iron pin previously set;
- 2) S 86 degrees 24' 22" E, passing an iron pin previously set at 329.18 ft., going a total distance of 330.35 ft. to the place of beginning, containing 5.000 acres, more or less, and being subject to the right-of-way of Twp. Rd. 59 and all valid easements.

Cited bearings are based on the bearing system of the 8.000 Ac. tract described in O.R. Vol. 185, Pg. 54.

All iron pins described as being set or previously set are 5/8" X 30" with a 1 ¹/₄" plastic I.D. cap stamped "M.P.B. S-6803".

All iron pipes described as being found are ³/₄" with a ¹/₂" plastic I.D. cap stamped "S-6378". The above description is the result of an actual survey made by Michael P. Berry, Ohio Registered Surveyor No. 6803, on June 30, 2010.

APPROVED MATHEMATICALLY Hocking County Engineer's Office By: CW Date: M. J. D. 16Y. 2010

Michael P. Berry #6803

DESCRIPTION OF SURVEY FOR MR. & MRS. ROBERT COFFILL

TRACT "B":

Being a part of the 8.000 Ac. tract described in Vol. 185, Pg. 54, Hocking Co. Official Records, situated in the W ½ of the NW ¼ of Sec. 6, Washington Twp., T-13N, R-17W, Hocking Co., Ohio, and being more particularly described as follows:

Beginning at a point in the center of Twp. Rd. 59 (Krinn-Unger-Keck Rd.), said point being the southern-most corner of the 8.000 Ac. tract of which this survey is a part;

Thence leaving Twp. Rd. 59 and with the westerly and northerly lines of said 8.000 Ac. tract the following three (3) courses:

- 1) N 44 degrees 54' 10" W, passing an iron pin previously set at 16.95 ft., going a total distance of 768.37 ft. to an iron pin previously set;
- 2) N 47 degrees 01' 13" E a distance of 45.49 ft. to an iron pin previously set;
- 3) N 68 degrees 22' 39" E a distance of 92.75 ft. to an iron pin set;

Thence with new lines the following two (2) courses:

- 1) S 53 degrees 29' 47" E a distance of 536.94 ft. to an iron pin set;
- 2) S 47 degrees 32' 11" E, passing an iron pin set at 137.48 ft., going a total distance of 151.28 ft. to a point in the center of Twp. Rd. 59;

Thence with the centerline of said Twp. road the following four (4) courses:

- 1) S 40 degrees 49' 48" W a distance of 19.50 ft. to a point;
- 2) S 36 degrees 32' 10" W a distance of 61.32 ft. to a point;
- 3) S 30 degrees 57' 35" W a distance of 52.84 ft. to a point;
- 4) S 29 degrees 11' 12" W a distance of 89.97 ft. to the place of beginning, containing 3.000 acres, more or less, and being subject to the right-of-way of Twp. Rd. 59 and all valid easements.

Cited bearings are based on the bearing system of the 8.000 Ac. tract described in O.R. Vol. 185, Pg. 54.

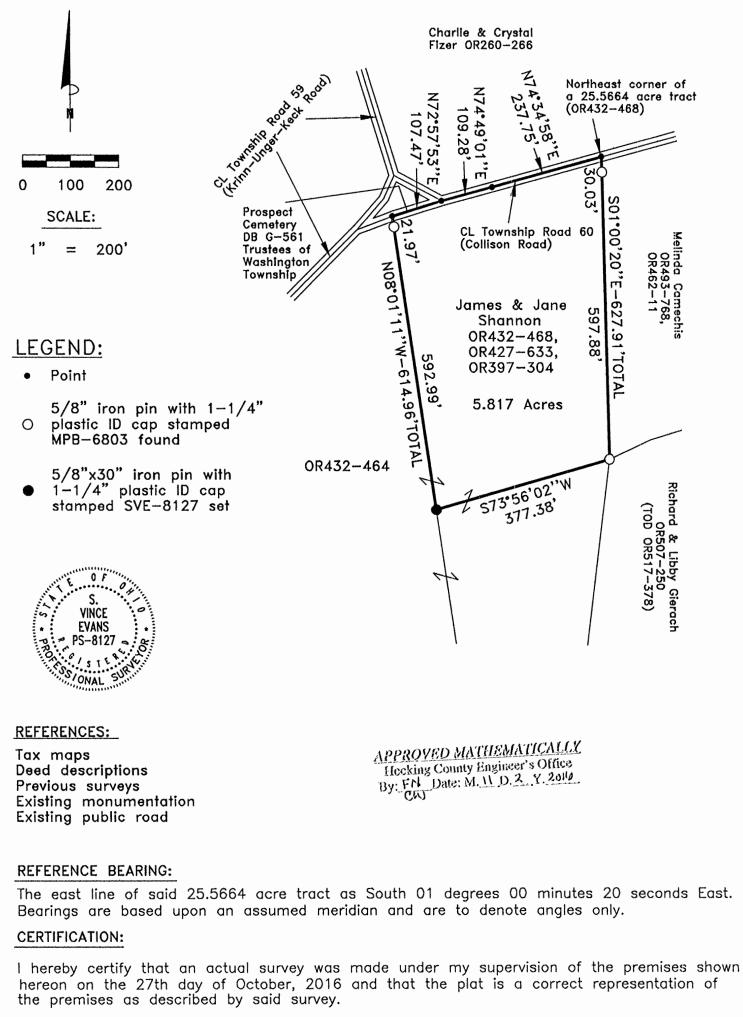
All iron pins described as being set or previously set are 5/8" X 30" with a 1 ¹/₄" plastic I.D. cap stamped "M.P.B. S-6803".

The above description is the result of an actual survey made by Michael P. Berry, Ohio Registered Surveyor No. 6803, on June 30, 2010.

APPROVED MATHEMATICALLY Hocking County Engineer's Office By: CW Date: M. M. D. 15, Y. 2010

Michael P. Berry #680

Situated in Washington Township, Hocking County, Ohio; being part the east half of the Northwest quarter of Section 6, Township 13, Range 17.



5. Vis inno Registered Surveyor No. 8127

Survey by:

S. Vince Evans Surveying — S. Vince Evans P.S. 8127 64103 Woodgeard Road, Creola, Ohio 45622 Phone (740) 380—3884 FAX (740) 596—5831

SURVEY DESCRIPTION OF A 5.817 ACRE TRACT

Situated in Washington Township, Hocking County, Ohio; being part of the east half of the Northwest quarter of Section 6, Township 13, Range 17, and being more particularly described as follows:

Being part of a 25.5664 acre tract as described in Volume OR432, Page 468 to James and Jane Shannon.

Beginning at a Point in the centerline of Township Road 60 (Collison Road) at the Northeast corner of said 25.5664 acre tract (OR432-468);

Thence leaving the centerline of Township Road 60 (Collison Road) and with the east line of said 25.5664 acre tract, South 01 degrees 00 minutes 20 seconds East a distance of 627.91 feet to a 5/8" iron pin with 1-1/4" plastic ID cap stamped MPB-6803 found, passing a 5/8" iron pin with 1-1/4" plastic ID cap stamped MPB-6803 found at a distance of 30.03 feet; Thence leaving the east line of said 25.5664 acre tract, South 73 degrees 56 minutes 02 seconds West a distance of 377.38 feet to a 5/8" iron pin set;

Thence North 08 degrees 01 minutes 11 seconds West a distance of 614.96 feet to a Point in the centerline of Township Road 60 (Collison Road), passing a 5/8" iron pin with 1-1/4" plastic ID cap stamped MPB-6803 found at a distance of 592.99 feet;

Thence with the centerline of Township Road 60 (Collison Road), the following 3 bearings and distances:

1) North 72 degrees 57 minutes 53 seconds East a distance of 107.47 feet to a Point;

2) North 74 degrees 49 minutes 01 seconds East a distance of 109.28 feet to a Point;

3) North 74 degrees 34 minutes 58 seconds East a distance of 237.75 feet to the point of beginning and containing 5.817 acres, more or less, and subject to any public or private easements of record.

The above 5.817 acre survey was based upon information obtained from tax maps, deed descriptions, previous surveys, existing monumentation, an existing public road. The reference bearing for this survey is the east line of said 25.5664 acre tract as South 01 degrees 00 minutes 20 seconds East. Bearings are based upon an assumed meridian and are to denote angles only.

All iron pins set by this survey are $5/8" \times 30"$ and are capped by a 1-1/4" plastic identification cap stamped "SVE - 8127".

The above described property was surveyed by S. Vince Evans, Ohio Registered Surveyor No. 8127, on October 27, 2016.

5. 45 homes

S. Vince Evans, P. S. 8127

Survey by: S. Vince Evans Surveying S. Vince Evans, P. S. 8127 64103 Woodgeard Road Creola, Ohio 45622 Phone (740) 380-3884 FAX (740) 596-5831



APPROVED MATHEMATICALLY Hocking County Engineer's Office By: FN_Date: M. IL D. 2. Y. 2010 CW