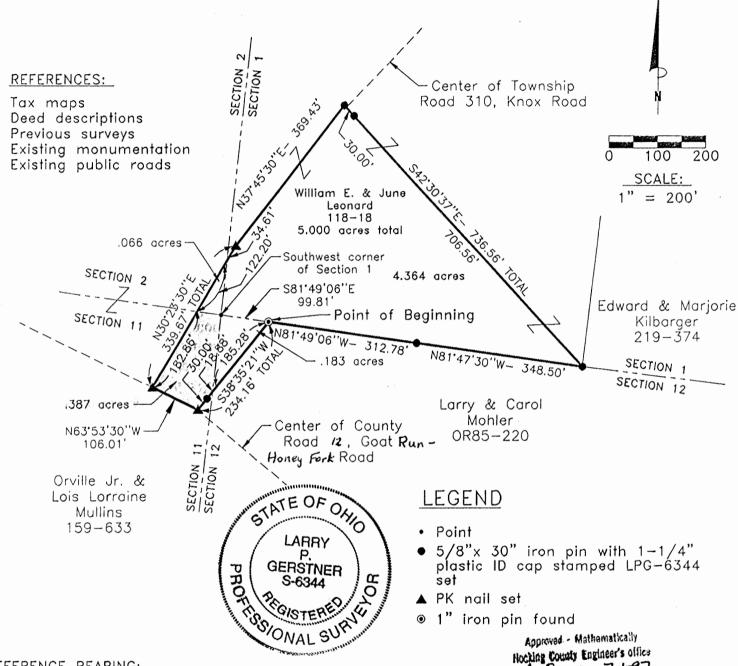
WASHINGTON

PLAT OF A 5.000 ACRE TRACT FOR SANDY LEONARD

TOTAL 5.00 Au Situated in Washington Township, Hocking County, Ohio; being part of Lot-1 -of Section 1, par of Lot 7 of Section 2, part of Lot 1 of Section 11, and part of the Northwest quarter of the Northwest quarter of Section 12, all of Township 13, Range 17.



REFERENCE BEARING:

by R. FN Date 7-1-97 The South line of Section 1 as South 81 degrees 49 minutes 06 seconds East. Bearings are based upon an assumed meridian and are to denote angles only.

CERTIFICATION:

I hereby certify that an actual survey was made under my supervision of the premises shown hereon on the 27th day of June, 1997 and that the plat is a correct representation of the premises as described by said survey.

Registered Surveyor No. 6344

Survey by:

Larry P. Gerstner - Engineering and Surveying 9 East Second Street, Suite A, Logan, Ohio 43138 (614) 385-4260

SURVEY DESCRIPTION OF A 5.000 ACRE TRACT FOR SANDY LEONARD

Situated in Washington Township, Hocking County, Ohio; being part of Lot 1 of Section 1, part of Lot 7 of Section 2, part of Lot 1 of Section 11, and part of the Northwest guarter of the Northwest quarter of Section 12, all of Township 13, Range 17; and being more particularly described as follows:

Commencing for reference at a point at the Southwest corner of Section 1; thence with the South line of section 1 South 81 degrees 49 minutes 06 seconds East a distance of 99.81 feet to a 1" iron pin found and being the point of **Beginning** of the tract of land to be described;

thence leaving the South line of Section 1 and going into Section 12 South 38 degrees 35 minutes 21 seconds West a distance of 234.16 feet to a PK nail set in County Road 12, Goat Run-Horey Fork Read passing into Section 1 at a distance of 185.28 feet and passing a 5/8" iron pin set at a distance of 204.16 feet;

thence with said County Road 12 North 63 degrees 53 minutes 30 seconds West a distance of 106.01 feet to a PK nail set at the intersection with Township Road 310, Knox Road;

thence leaving said County Road 12 and with said Township Road 310 the following two bearings and distances:

- 1) North 30 degrees 23 minutes 30 seconds East a distance of 339.67 feet to a PK nail set, passing into Section 2 at a distance of 182.86 feet and passing back into Section 1 at a distance of 305.06 feet;
- 2) North 37 degrees 45 minutes 30 seconds East a distance of 369.43 feet to a 5/8" iron pin set off of the roadway:

thence leaving said Township Road 310 South 42 degrees 30 minutes 37 seconds East a distance of 736.56 feet to a 5/8" iron pin set on the South line of Section 1 and passing a 5/8" iron pin set at a distance of 30.00 feet;

thence with the South line of Section 1 the following two bearings and distances:

- 1) North 81 degrees 47 minutes 30 seconds West a distance of 348.50 feet to a 5/8" iron pin set;
- 2) North 81 degrees 49 minutes 06 seconds West a distance of 312.78 feet to the point of beginning, containing 5.000 acres more or less with 4.364 acres being in Section 1, .066 acres being in Section 2, .387 acres being in Section 11, and .183 acres being in Section 12, and subject to the public easements of said County Road 12 and said Township Road 310 and any other public or private easements of record.

The above 5.000 acre survey is intended to describe part of the 13.9652 acre surveyed tract as deeded to William E. And June Leonard, deed reference Volume 118, Page 18, Hocking County Recorder's Office. This survey was based upon information obtained from tax maps, deed descriptions, previous surveys, existing monumentation, and existing public roads. The reference bearing for this survey is the South line of Section 1 as South 81 degrees 49 minutes 06 seconds East. Bearings are based upon an assumed meridian and are to denote angles only. All iron pins set by this survey are 5/8" by 30" and are capped by a 1-1/4" plastic identification cap stamped LPG-6344. The above described property was surveyed by Larry P. Gerstner, Ohio Registered Surveyor No. 6344, on June 27, 1997.

> Ropreved - Mathematically Hoching County Engineer's office Date 7-1-97

STATE OF OHIO

LARRY

PHOTE REPORTERED IN THE STATE OF THE STATE O

Survey by:

Larry P. Gerstner - Engineering and Surveying 9 East Second Street, Suite A, Logan, Ohio 43138

BETWO A PART OF THE SELA OF SEC. 11, WASHINGTON TWP, T-134, R-17W, MOCKEYES CO., OHTO. べつったいがた。 LUCOE OF THE SE'X OF SEC. 11, WASHERGTON Test. REFRENCES: COURTY THE DIATS assess of reads () () DEEDS (AS NORED) SAND M. RABIE 0.2. 205, 85. 803 (SCALE: 1"=100") (S)A) 0=76:X30: 200 Per (5)WADCAD 4° 22 da E 588° 36 APE 116.79. . O A59.44 x 56°3545E 121.72 SECULO MY 08.205, 85.85 9.2991 ACDES (31. 0= 02. VOL. 205, 76. 803) 08 vol 80, 88.46 56°54 02 E つついませ、日 423.49 Approved - Mathematically Hocking County Engineer's Office J62° 24 O BY M WB DATE 6-14-02 CO. S.D. 296 278.60 586°11 321 M. DAUBSE MICHAEL P. 0.2.205, 76.803 515° 27 33°W BERRY 3-6603 7. Q. LS W.70.25.625 24.27.85 N 194.19 SLAT COMPANY LOSA COMPANY VINE JULE 11, 2002, 134: ECES

DESCRIPTION OF SURVEY FOR MR. & MRS. DAVE ROACH

Being a part of the tract of land last transferred in Vol. 205, Pg. 803, Hocking Co. Official Records, situated in the SE 1/4 of Sec. 11, Washington Twp., T-13N, R-17W, Hocking Co., Ohio, and being more particularly described as follows:

Beginning at a point on the west line of the SE 1/4 of Sec. 11, said point being referenced by a wooden corner post found on the NW corner of said SE 1/4 which bears N 0 degrees 14' 24" E a distance of 924.85 ft., and further referenced by an iron pin set which bears N 88 degrees 36' 49" W a distance of 23.54 ft.;

Thence with new lines the following four (4) courses:

- 1) S 88 degrees 36' 49" E a distance of 459.44 ft. to an iron pin set;
- 2) S 64 degrees 22' 44" E a distance of 116.79 ft. to an iron pin set;
- 3) S 16 degrees 35' 45" E a distance of 141.72 ft. to an iron pin set;
- 4) S 6 degrees 54' 02" E, passing an iron pin set at 397.44 ft., going a total distance of 423.49 ft. to a point in the center of Co. Rd. No. 296;

Thence with the center of said county road the following four (4) courses:

- 1) S 86 degrees 11' 32" W a distance of 278.66 ft. to a point;
- 2) S 83 degrees 37' 10" W a distance of 69.92 ft. to a point;
- 3) S 75 degrees 27' 33" W a distance of 43.12 ft. to a point;
- 4) S 62 degrees 24' 01" W a distance of 27.08 ft. to a spike nail set;

Thence with the center of Twp. Rd. No. 297 the following three (3) courses:

- 1) S 68 degrees 36' 07" W a distance of 92.08 ft. to a point;
- 2) S 64 degrees 27' 35" W a distance of 104.19 ft. to a point;
- 3) S 74 degrees 05' 06" W a distance of 69.23 ft. to an iron pin set on the west line of said SE 1/4;

Thence, with said west line, N 0 degrees 16' 14" E a distance of 765.01 ft. to the place of beginning, containing 9.2991 acres, more or less, and being subject to the rights-of-way of Twp. Rd. 297, Co. Rd. 296, and all valid easements.

Cited bearings are based on the west line of the SE 1/4 as running N 0 degrees 16' 14" E.

All iron pins described as being set are 5/8" X 30" with an attached plastic identification cap.

The above description is the result of an actual survey made by Michael P. Berry, Ohio Registered Surveyor No. 6803, on June 11, 2002.

Approved Middle (1920) Approved Middle (1920) Middle (1920) Approved the Approved Approved the

DY JUB DATE 6-14-02

Michael P. Berry

#6803

WASHINGTON 1,2. PLAT OF A 5.000 ACRE TRACT FOR JAMES AND CLARICE LEONARD TOT 5.00 ASS Situated in Washington Township, Hocking County, Ohio; being part of Lot 1 of Section 1, part of Lot 7 of Section 2, and part of Lot 1 of Section 11, all of Township 13, Range 17. STATE OF ON LEGEND LARRY · Point GERSINEN S-6344 O GERSTNER 5/8"x 30" iron pin with 1-1/4" plastic ID cap stamped LPG-6344 ○ 5/8" iron pin with aluminum cap found △ PK nail set Approved - Mathematically Hocking County Engineer's office REFERENCES: 79 AW USIS 3-6 Tax maps Deed descriptions Previous surveys Existing monumentation Existing public road 845.92 526°26'21'11'2'5' William E. and June Leonard 118 - 185.000 acres total 4.616 acres 100 SCALE: = 100'SECTION 2 SECTION 11 Hanvey and Debna Miller 7 N81°49′43′′W- 283,23′ acres -Southeast Corner of Section 2 Point of BEGINNING Center of County Road 12 Goat Run - Honey Fork Road

The South line of Section 2 as North 81 degrees 49 minutes 41 seconds West. Bearings are based upon an assumed meridian and are to denote angles only.

CERTIFICATION:

REFERENCE BEARING:

I hereby certify that an actual survey was made under my supervision of the premises shown hereon on the 4th day of March, 1998 and that the plat is a correct representation of the premises as described by said survey.

> Registered Surveyor No. 6344

Survey by:

SURVEY DESCRIPTION OF A 5.000 ACRE TRACT FOR JAMES AND CLARICE LEONARD

Situated in Washington Township, Hocking County, Ohio; being part of Lot 1 of Section 1, part of Lot 7 of Section 2, and part of Lot 1 of Section 11, all of Township 13, Range 17; and being more particularly described as follows:

Commencing for reference at a point at the Southeast corner of Section 2; thence with the South line of Section 2 North 81 degrees 49 minutes 41 seconds West a distance of 283.23 feet to a point and being the point of **Beginning** of the tract of land to be described;

thence leaving the South line of Section 2 and going into Section 11 South 27 degrees 19 minutes 46 seconds West a distance of 105.73 feet to a PK nail set in the center of County Road 12, Goat Run - Honey Fork Road, and passing a 5/8" iron pin set at a distance of 86.71 feet;

thence with the center of said County Road 12 North 56 degrees 26 minutes 00 seconds West a distance of 283.74 feet to a PK nail set and passing back into Section 2 at a distance of 232.89 feet;

thence leaving the center of said County Road 12 North 23 degrees 54 minutes 00 seconds East a distance of 113.60 feet to a 5/8" iron pin set and passing a 5/8" iron pin set at a distance of 30.00 feet;

thence North 17 degrees 52 minutes 30 seconds East a distance of 124.55 feet to a 5/8" iron pin set; thence North 42 degrees 13 minutes 36 seconds East a distance of 280.87 feet to a 5/8" iron pin set; thence North 56 degrees 56 minutes 00 seconds East a distance of 185.99 feet to a 5/8" iron pin set; thence North 35 degrees 36 minutes 15 seconds East a distance of 124.33 feet to a 14" diameter oak tree;

thence North 29 degrees 08 minutes 47 seconds East a distance of 101.57 feet to a 5/8" iron pin set; thence North 39 degrees 25 minutes 32 seconds East a distance of 115.92 feet to a 5/8" iron pin set; thence North 53 degrees 21 minutes 30 seconds East a distance of 51.91 feet to a 5/8" iron pin set, passing into Section 1 at a distance of 50.51 feet, and from which a 5/8" iron pin with aluminum cap found bears North 34 degrees 47 minutes 32 seconds West at a distance of 2.80 feet;

thence South 34 degrees 47 minutes 32 seconds East a distance of 72.29 feet to a 5/8" iron pin set; thence South 26 degrees 26 minutes 21 seconds West a distance of 845.92 feet to a 5/8" iron pin set and passing back into Section 2 at a distance of 138.51 feet;

thence South 27 degrees 19 minutes 46 seconds West a distance of 99.41 feet to the point of beginning, containing 5.000 acres more or less with .103 acres more or less being in Section 1, 4.616 acres more or less being in Section 2, and .281 acres more or less being in Section 11, and subject to the public easement of said County Road 12 and any other public or private easements of record.

The above 5.000 acre survey is intended to describe part of the 15.8543 acre surveyed tract as deeded to William E. And June Leonard, deed reference Volume 118, Page 18, Hocking County Recorder's Office. This survey was based upon information obtained from tax maps, deed descriptions, previous surveys, existing monumentation, and an existing public road. The reference bearing for this survey is the South line of Section 2 as North 81 degrees 49 minutes 41 seconds West. Bearings are based upon an assumed meridian and are to denote angles only. All iron pins set by this survey are 5/8" by 30" and are capped by a 1-1/4" plastic identification cap stamped LPG-6344. The above described property was surveyed by Larry P. Gerstner, Ohio Registered Surveyor No. 6344, on March 4, 1998.

0410

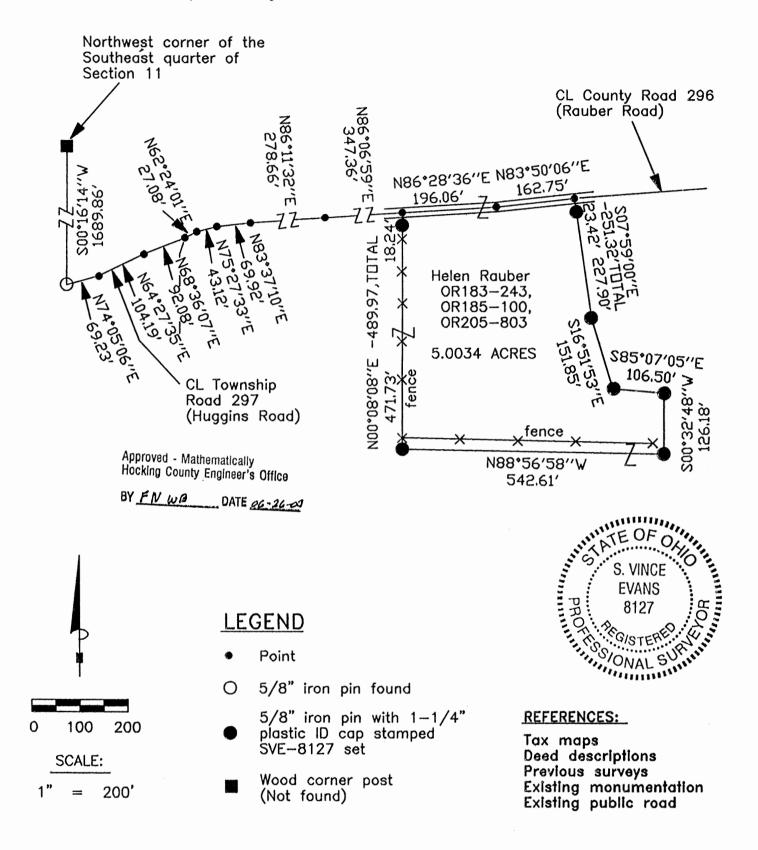
Approved - Mathematically Hocking County Engineer's office July Date 3-6-98

Survey by:

Larry P. Gerstner - Engineering and Surveying 9 East Second Street, Suite A, Logan, Ohio 43138 3

PLAT OF A 5.0034 ACRE TRACT FOR DAVID RAUBER

Situated in Washington Township, Hocking County, Ohio; being part of the Southeast quarter of Section 11, Township 13, Range 17.



REFERENCE BEARING:

The West line of the Southeast quarter of Section 11 as South 00 degrees 16 minutes 14 seconds West.

Bearings are based upon an assumed meridian and are to denote angles only.

CERTIFICATION:

I hereby certify that an actual survey was made under my supervision of the premises shown hereon on the 20th day of June , 2003 and that the plat is a correct representation of the premises as described by said survey.

Registered Surveyor No. 8127

Survey by:

SVE Surveying — S. Vince Evans P.S. 8127 37381 Davis Chapel Road, Logan, Ohio 43138 Phone (740) 380—3884 FAX (740) 380—0134

SURVEY DESCRIPTION OF A 5.0034 ACRE TRACT FOR DAVID RAUBER

Situated in Washington Township, Hocking County, Ohio; being part of the Southeast quarter of Section 11, Township 13, Range 17; and being more particularly described as follows:

Being part of a 170.7009 acre tract as described in deed book Volume OR205, Page 803, to Helen Rauber.

Commencing for reference at a Wood corner post (Not found) at the Northwest corner of the Southeast quarter of Section 11 of Washington Township; thence South 00 degrees 16 minutes 14 seconds West a distance of 1689.86 feet to a 5/8" iron pin found in the centerline of Township Road 297 (Huggins Road);

Thence with the centerline of said Township Road 297 (Huggins Road), the following bearings and distances:

- 1) North 74 degrees 05 minutes 06 seconds East a distance of 69.23 feet to a Point;
- 2) North 64 degrees 27 minutes 35 seconds East a distance of 104.19 feet to a Point;
- 3) North 68 degrees 36 minutes 07 seconds East a distance of 92.08 feet to a Point in the centerline intersection of said Township Road 297 (Huggins Road) and County Road 296 (Rauber Road);

Thence with the centerline of said County Road 297 (Rauber Road), the following bearings and distances:

- 1) North 62 degrees 24 minutes 01 seconds East a distance of 27.08 feet to a Point;
- 2) North 75 degrees 27 minutes 33 seconds East a distance of 43.12 feet to a Point;
- 3) North 83 degrees 37 minutes 10 seconds East a distance of 69.92 feet to a Point;
- 4) North 86 degrees 11 minutes 32 seconds East a distance of 278.66 feet to a Point;
- 5) North 86 degrees 06 minutes 59 seconds East a distance of 347.36 feet to a Point, and being the point of **Beginning** of the tract of land to be described;

Thence continuing with the centerline of said County Road 296 (Rauber Road), North 86 degrees 28 minutes 36 seconds East a distance of 196.06 feet to a Point;

Thence with the centerline of said County Road 296, North 83 degrees 50 minutes 06 seconds East a distance of 162.75 feet to a Point;

Thence leaving the centerline of said County Road 296, South 07 degrees 59 minutes 00 seconds East a distance of 251.32 feet to a 5/8" iron pin set, passing a 5/8" iron pin set at a distance of 23.42 feet;

Thence South 16 degrees 51 minutes 53 seconds East a distance of 151.85 feet to a 5/8" iron pin set; Thence South 85 degrees 07 minutes 05 seconds East a distance of 106.50 feet to a 5/8" iron pin set; Thence South 00 degrees 32 minutes 48 seconds West a distance of 126.18 feet to a 5/8" iron pin set; Thence North 88 degrees 56 minutes 58 seconds West a distance of 542.61 feet to a 5/8" iron pin set;

Thence North 00 degrees 08 minutes 08 seconds East a distance of 489.97 feet to a Point, passing a 5/8" iron pin set at a distance of 471.73 feet to the point of beginning and containing 5.0034 acres, more or less, subject to the public easement of said County Road 296 (Rauber Road), and any other public or private easements of record.

The above 5.0034 acre survey was based upon information obtained from tax maps, deed descriptions, previous surveys, existing monumentation, and an existing public road. The reference bearing for this survey is the West line of the Southeast quarter of Section 11 as South 00 degrees 16 minutes 14 seconds West. Bearings are based upon an assumed meridian and are to denote angles only.

All iron pins set by this survey are 5/8" by 30" and are capped by a 1-1/4" plastic identification cap stamped "SVE-8127".

The above described property was surveyed by S. Vince Evans, Ohio Registered Surveyor No. 8127, on June 20, 2003.

S. Vince Evans, P. S. 8127

Survey by: SVE Surveying

S. Vince Evans, P. S. 8127 37381 Davis Chapel Road Logan, Ohio 43138 Phone (740) 380-3884 FAX (740) 380-0134 S. VINCE

S. VINCE

EVANS

8127

ONAL SURVINIO

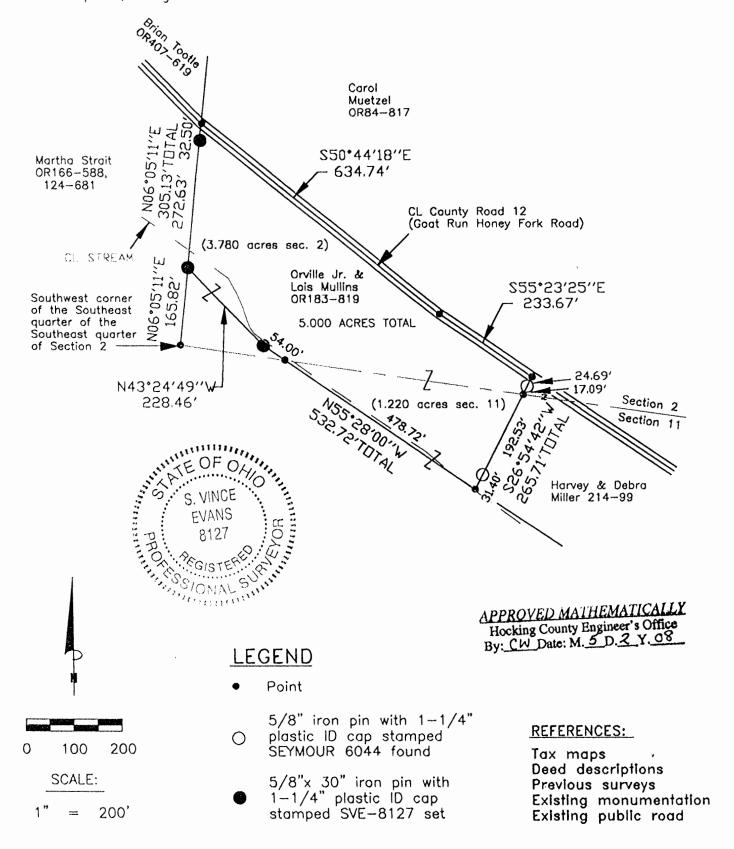
Approved - Mathematically Hocking County Engineer's Office

BY FN WB DATE DG-26-00

Washington Twp

PLAT OF A 5.000 ACRE TRACT FOR ORVILLE MULLINS 3.780 Ac. Sec. 2. 1.220 Ac. Sec. 11

Situated in Washington Township, Hocking County, Ohio; being part of the Southeast quarter of the Southeast quarter of Section 2, and part of Fractional Lot 1 of Section 11, both of Township 13. Range 17 of Township 13, Range 17.



REFERENCE BEARING:

The east line of the Southwest quarter of the Southeast quarter of Section 2 as South 06 degrees 05 minutes 11 seconds West. Bearings are based upon an assumed meridian and are to denote angles only.

CERTIFICATION:

I hereby certify that an actual survey was made under my supervision of the premises shown hereon on the 28th day of April , 2008 and that the plat is a correct representation of the premises as described by said survey.

Registered Surveyor No. 8127

Survey by:

S. Vince Evans Surveying — S. Vince Evans P.S. 8127 64103 Woodgeard Road, Creola, Ohio 45622 Phone (740) 380—3884 FAX (740) 596—5831

SURVEY DESCRIPTION OF A 5.000 ACRE TRACT FOR ORVILLE MULLINS

Situated in Washington Township, Hocking County, Ohio; being part of the Southeast quarter of the Southeast quarter of Section 2, and part of Fractional Lot 1 of Section 11, both of Township 13, Range 17; and being more particularly described as follows:

Being part of a 7.9572 acre tract and part of a 16.5228 acre tract as described in deed book Volume OR183, Page 819 to Orville Jr. and Lois Mullins.

Commencing at a Point at the Southwest corner of the Southeast quarter of the Southeast quarter of Section 2:

Thence with the west line of the Southeast quarter of the Southeast quarter, North 06 degrees 05 minutes 11 seconds East a distance of 165.82 feet to a 5/8" iron pin set and being the point of **Beginning** of the tract of land to be described;

Thence with the west line of the Southeast quarter of the Southeast quarter, North 06 degrees 05 minutes 11 seconds East a distance of 305.13 feet to a Point in the centerline of County Road 12 (Goat Run Honey Fork Road), passing a 5/8" iron pin set at a distance of 272.63 feet;

Thence with the centerline of said County Road 12 (Goat Run Honey Fork Road), South 50 degrees 44 minutes 18 seconds East a distance of 634.74 feet to a Point;

Thence with the centerline of said County Road 12 (Goat Run Honey Fork Road), South 55 degrees 23 minutes 25 seconds East a distance of 233.67 feet to a Point;

Thence leaving the centerline of said County Road 12 (Goat Run Honey Fork Road), South 26 degrees 54 minutes 42 seconds West a distance of 265.71 feet to a Point in a stream, passing a 5/8" iron pin with 1-1/4" plastic ID cap stamped SEYMOUR 6044 found at a distance of 24.69 feet, passing a Point on the south line of Section 2 at a distance of 41.78 feet, and passing a 5/8" iron pin with 1-1/4" plastic ID cap stamped SEYMOUR 6044 found at a distance of 234.31 feet;

Thence along said stream, North 55 degrees 28 minutes 00 seconds West a distance of 532.72 feet to a 5/8" iron pin set on the south bank of said stream, passing a Point on the south line of Section 2 at a distance of 478.72 feet;

Thence North 43 degrees 24 minutes 49 seconds West a distance of 228.46 feet to the point of beginning and containing 5.000 acres (3.780 acres in Section 2 and 1.220 acres in Section 11), more or less, subject to the public easement of said County Road 12 (Goat Run Honey Fork Road) and any other public or private easements of record.

The above 5.000 acre survey was based upon information obtained from tax maps, deed descriptions, previous surveys, existing monumentation, and an existing public road. The reference bearing for this survey is the east line of the Southwest quarter of the Southeast quarter of Section 2 as South 06 degrees 05 minutes 11 seconds West. Bearings are based upon an assumed meridian and are to denote angles only.

All iron pins set by this survey are 5/8" by 30" and are capped by a 1-1/4" plastic identification cap stamped "SVE-8127".

The above described property was surveyed by S. Vince Evans, Ohio Registered Surveyor No. 8127, on April 28, 2008.

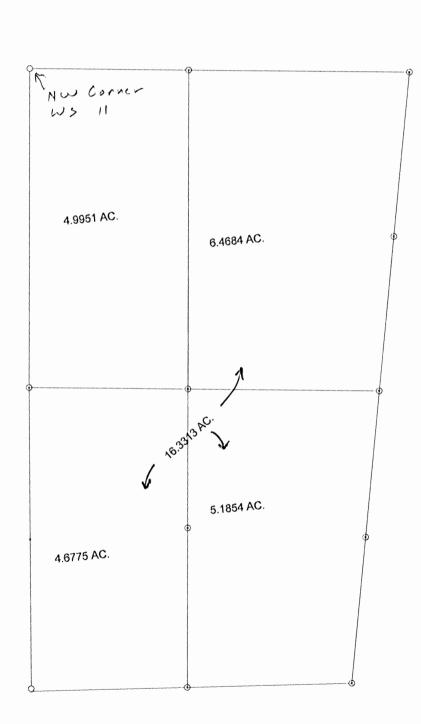
ZSONAL Z

S. Vince Evans, P. S. 8127

Survey by: S. Vince Evans Surveying S. Vince Evans, P. S. 8127 64103 Woodgeard Road

Creola, Ohio 45622 Phone (740) 380-3884 FAX (740) 596-5831 APPROVED MATHEMATICALLY
Hocking County Engineer's Office
By: CW Date: M. 5 D. 2 Y. 08

WASHINGTON 1. 4.9951 Ac. 6.4694 Ac. 4.6775 Ac. 5.1854 Ac. 16.3313 Ac.



1'=200'

ALBERT W. SEABRIGHT
MINING ENGINEER

i	ENGINEER N, OHIO
NW Cor Secil Washington Twp Hocking County, Ohio	1P *72 0//-1/3/4"
ELLIS CORDLE PROPERTY.	*28 010'-11'2' *21 06-9"
DIAGRAMMATIC SKETCH Shows distance from Certain Survey stakes to Property Lines-Note-Measure distance shown to East-West or North- south horizontally.	N.E. Parcel 6.4684AC+ *57.026-6"
Not to Scale A.W. Seabright Sept /9 /973, Donated, June 1982, by ALBERT W. SEABRIGHT, P.E., P.C. COUNTY ENGINEER 1949 - 196.	*11 036-7" EE
" 0'-3" •*10 5.W. Parce	*33 · 79-5" *10 · 75'3\\\ 5.E Parcel *115 · 74'.3\\\\\ 1P 5.1854-act 1P *158 · 58'-10\\\\\\\\\\\\\\\\\\\\\\\\\\\\\\\\\\\\
30" W. Oak	19 6 6

3" Crowled Sycamore. 12 "Maple 523°E 13.6, 8" 5hssafras 51230'W10'S 34,10' Ol! Nur Cor N 83° 58: 34"W 457.40" To in wild Chang N 15.30 E 23.11' 5" Red Oak 554:10'8 14" 56611 Residue Ellis Cortle 200 VO1 117/554 as of Sopt 5 1973 16. 3313a ± 0"Leaning Pine 5470 W 23.67' Sollout 4.995111 N83° 58:02"W 2"Pine 562:30W 15.9 14'60M N20°45W23.1' 10"Black Oak N54°W23' 327.50 0 5" Shingle Oak nou Log Road 1 P 34" 585° 57.34" B 585° 57' 07" White 323.51 Kor N 279 95 1 19,27 341.48 Oak 1166 Ellis Cordle Tract as of Sapt 51973 10/117 pg 554 Part Wis NWA Seell Mashington Trop. Hocking County Ohio survey by A.W. Seabight Skotch Plat May 15-50/5 1973

eLLIS CORDLE RESIDUE TRACT
as of Sept. 5, 1973
Pt. W/2 NW/4, Sec. 11, Washington Twp.
Hocking County, Ohio

Being a part of the West half of the Northwest Quarter, Section 11, Washington Township, Tl3N, R17W, Hocking County and State of Ohio, and further described as follows:

Commencing at the iron pin set at the northwest corner of said Section 11. a crooked 5-inch Sycamore in a cluster of four Sycamores bears North 61 degrees - 20 minutes East 34.2 feet; thence on the west line of said Section 11, South 5 degrees - 32 minutes West 659.99 feet to an iron pin and the place of beginning for the tract of land herein conveyed; thence on said west line of Section 11 South 4 degrees - 59 minutes - 02 seconds West 314.90 feet to an iron pin, a 5-inch Shingle Oak bears South 35 degrees West 3.71 feet; thence South 4 degrees - 59 minutes - 10 seconds West 314.87 feet to a 34-inch White Oak corner tree and passing an iron pin at 309.44 feet; thence leaving said section line South 85 degrees - 57 minutes - 34 seconds East 323.57 feet to an iron pin, a 12-inch Cottonwood bears North 25 degrees East 18 feet and an 18-inch Cottonwood bears North 15 degrees West 28.2 feet; thence South 85 degrees - 57 minutes - 47 seconds East 341.48 feet to an iron pin, an 8-inch Pine bears North 27 degrees - 45 minutes West 19.27 feet; thence North 10 degrees - 46 minutes East 304.32 feet to an Iron pin set in an old log road; thence North 10 degrees - 42 minutes - 36 seconds East 304.25 feet to an iron pin, a 14-inch Gum bears North 20 degrees - 45 minutes West 23.1 feet and a 10-inch Black Oak bears North 54 degrees West 23 feet; thence North 10 degrees - 49 minutes - 48 seconds East 320.77 feet to an iron pin,

a 10-inch leaning Pine bears South 77 degrees West 23.67 feet; thence North 10 degrees - 50 minutes - 38 seconds East 341.52 feet to an iron pin, a twin Wild Cherry bears North 15 degrees - 30 minutes East 23.11 feet and a 5-inch Red Oak bears South 54 degrees - 10 minutes East 14 feet; thence North 83 degrees - 58 minutes - 34 seconds West 457.40 feet to an iron pin, a 12-inch Maple bears South 23 degrees East 13.6 feet and an 8-inch Sassafras bears South 7 degrees - 30 minutes West 10.5 feet; thence South 5 degrees - 34 minutes - 12 seconds West 659.91 feet to the place of beginning, containing 16.3312 acres, more or less, but subject to the rights of the public road.

This description was prepared by Albert Seabright from surveys made May 15 - September 5, 1973.

5" Crooke 1 Syc. NWCor Cluster 4 syes. 3ec11 NG1-20'8 Vol 117 19 554 Ellis Cordle W'2 NW' SEC 11 Washington Twp Hocking County Chio Sellout 46775 act survey by A.W. seabright Stately Pla May 15- sept 5 1993 Prior Survey Oct 1968. skatch Plat N83°. 58'-02"W 562°-30'W 35.91 8" Tuin Maple. 11.378 W 30.3 30! Keed Oak N 5° E 41.45' 4.617506 3" shingle Oak " | 335" W 3.71P 0 585° 57'-34'E 34" White ree 3 23.57 12" Cottonwood N25°E 18' 18" Cottonwood ...

Q. W. Sylvania

#ILIS CORDLE 4.6775 Acres SW Pt. of W1/2 NW1/4, Sec. 11, Washington Twp. Hocking County, Ohio

Being a part of the West half of the Morthwest Quarter of Section 11, Washington Township, Tl3N, R17W, Hocking County and State of Ohio, and further Commencing at an iron pin set at the northwest corner of said described as: Section 11, from which a 5-inch crooked Sycamore tree, in a cluster of four Sycamores, bears North 61 degrees - 20 minutes East 38.4 feet; thence on the west line of Section 11, South 5 degrees - 32 minutes West 659.99 feet to an iron pin for the place of beginning for the parcel of land herein conveyed; thence continuing on said west line of Section 11, South 4 degrees - 59 minutes 02 seconds West 314.90 feet to an iron pin, a 5-inch Shingle Oak bears South 35 degrees West 3.7 feet; thence South 4 degrees - 59 minutes - 10 seconds West 314.87 feet to a 30-inch White Oak for a corner and passing an iron pin at 309.44 feet; thence leaving said Section line, South 85 degrees - 57 minutes 34 seconds East 323.57 feet to an iron pin, a 12-inch Cottonwood bears North 25 degrees East 18 feet and an 18-inch Cottonwood bears North 15 degrees West 28.2 feet; thence North 5 degrees - 31 minutes - 44 seconds East 330.68 feet to an iron pin, an 8-inch Twin Maple bears South 78 degrees West 30.30 feet and a 30-inch Red Oak bears North 5 degrees East 41.45 feet; thence North 5 degrees -32 minutes - 23 seconds East 287.76 feet to an iron pin, a 7-inch Pine bears South 62 degrees - 30 minutes West 35.9 feet; thence North 83 degrees - 58 minutes - 02 seconds West 329.50 feet to the place of beginning, containing 4.6775 acres, more or less, subject to rights of any public road and oil and gas leases.

Also the right of ingress and egress over lanes and old log roads, retaining to the Grantors, their heirs and assigns, the rights of ingress and egress on lanes and on log roads within the said parcel herein conveyed.

This description was prepared by Albert Seabright from surveys made by him October 16, 1968 - September 4, 1973.

Sire oak shelly his 30 E 23.11 523E 13L' 583° 58-34'E Sycamorein Cluster 4 5,65. NG1° 20'E 38.4' 457.40 6. 4184 act 14" 60 Plack Dak N 54. V 23' Ellis Cordle W1/2 NW 4 Sec 11 Washington Tup Hocking County Ohio Sellout 6.4184 cast Survey by A.W. Seabught

FLLIS CORDLE 6.4634 acres NE Pt. of W1/2 NW1/4, Section 11, Washington Twp. Hocking County, Ohio

Being a part of the West half of the Northwest Quarter of Section 11, Washington Township, Tl3N, R17W, Hocking County and State of Ohio, and further described as: Commencing at an iron pin set at the northwest corner of said Section 11, a 5-inch Crooked Sycamore tree in a cluster of four Sycamores bears North 61 degrees - 20 minutes East 38.4 feet; thence on the north line of said Section 11, South 83 degrees - 57 minutes - 15 seconds East 329.96 feet to an iron pin for the place of beginning for the parcel of land herein conveyed, a 12-inch Maple bears South 23 degrees East 13.6 feet and an 8-inch Sassafras bears South 7 degrees - 30 minutes West 10.5 feet; thence continuing on the said north line of Section 11, South 83 degrees -58 minutes - 34 seconds East 457.40 feet to an iron pin, a Twin Wild Cherry with old blaze bears North 15 degrees - 30 minutes East 23.1 feet and a 5inch Red Oak bears South 54 degrees - 10 minutes East 14 feet; thence leaving said north line of said Section 11, South 10 degrees - 50 minutes - 38 seconds West 341.52 feet to an iron pin, a 10-inch leaning Pine bears South 77 degrees -30 minutes West 23.7 feet; thence South 10 degrees - 49 minutes - 48 seconds West 320.77 feet to an iron pin, a 14-inch Gum bears North 20 degrees - 45 minutes West 23.10 feet and a 10-inch Black Oak bears North 54 degrees West 23 feet; thence North 83 degrees - 57 minutes - 57 seconds West 396.58 feet to an iron pin, a 7-inch Pine bears South 62 degrees - 30 minutes West 35.9 feet; thence North 5 degrees - 34 minutes - 12 seconds East 659.91 feet to the place of beginning, containing 6.4684 acres, more or less, subject to rights

of any public road and oil and gas leases.

Also, the right of ingress and egress over lanes and old log roads from the public road to the parcel herein conveyed, retaining to the Grantors, their heirs and assigns, the right of ingress or egress on lanes and on log roads within the said parcel herein conveyed.

This description was prepared by Albert Seabright from surveys made by him October 16, 1968 - September 4, 1973.

(3) 503°.57'.15"E 5'Crockel 327.96 12" Maple 523°E 13.6" Sycamore 50611 N61º. 20'E 8" Slasso fras 57:30W10.5" 38.4' Inclusterof 4 Sycamores 7. Pipa 562° 30W 35.9 14 Gum N 200 45 W 23.10 N83237:37W 396.38 0 1P 10" Black Oak NS4°W 23' 5185191 E PLOG ROAL 18" Cottonwood N250 # 181 585-57-47E 341.48 8' Ane ... N 27º 45'W 19.27' 18' Cottonwood N150W 28.2 Ellis Cordle WE NW' Secl Washington Twp. Hocking County Ohio Sellout 5.1854ac Junay by M.W. Seabright Skolch Plat 151973 Prior Survey Oct 1968

ELLIS CORDLE 5.1854 acres SE part of W12 NW4 Section 11, Washington Twp. Hocking County, Ohio

Being a part of the West half of the Northwest Quarter of Section 11, Washington Township, T13N, R17W, Hocking County and State of Ohio, and further described as: Commencing at an iron pin set at the northwest corner of said Section 11, a 5-inch Crooked Sycamore tree in a cluster of four Sycamores bears North 61 degrees - 20 minutes East 38.4 feet; thence on the north line of said Section 11, South 83 degrees - 57 minutes - 15 seconds East 329.96 feet to an iron pin, a 12-inch Maple bears South 23 degrees East 13.6 feet and an 8-inch Sassafras bears South 7 degrees - 30 minutes West 10.5 feet; thence leaving said north line of Section 11, South 5 degrees - 34 minutes - 12 seconds West 659.91 feet to the place of beginning for the parcel of land herein conveyed, a 7-inch Pine bears South 62 degrees - 30 minutes West 35.9 feet; thence South 5 degrees - 32 minutes - 23 seconds West 287.76 feet to an iron pin, an 8-inch twin Maple bears South 78 degrees West 30.3 feet and a 30inch Red Oak bears North 5 degrees East 41.45 feet; thence South 5 degrees -31 minutes - 44 seconds West 330.6 feet to an iron pin, a 12-inch Cottonwood bears North 25 degrees East 13 feet and an 18-inch Cottonwood bears North 15 degrees West 28.2 feet; thence South 85 degrees - 57 minutes - 47 seconds East 341.48 feet to an iron pin, an 8-inch Pine bears North 27 degrees - 45 minutes West 19.27 feet; thence North 10 degrees - 46 minutes East 304.32 feet to an iron pin set in an old log road; thence North 10 degrees - 42 minutes - 36 seconds East 304.25 feet to an iron pin, a 14-inch Gum bears North 70 degrees - 45 minutes West 23.10 feet and a 10-inch Black Oak bears North 54 degrees West 23 feet; thence North 83 degrees - 57 minutes - 57 seconds West 396.58 feet to the place of beginning, containing 5.1854 acres, more or less, subject to the rights of any public road and oil and gas leases.

Also, the rights of ingress and egress from the public road or lanes and/ or log roads to the parcel of land herein conveyed, retaining to the Grantors, their heirs and assigns, the rights of ingress or egress on lands and on log roads within the said parcel herein conveyed.

This description was prepared by Albert Seabright from surveys made October 16, 1968 - September 4, 1973.

111 1189.137 108018 2213. 1885 (118) 119 11871.68 1088 21 2213 2885 (118) 119 11871.09 1088 21 218 218 218 218 218 218 218 218 21		111				II			•			
(1) 10 10 10 10 10 10 10 10 10 10 10 10 10		182	11921,29	10401.83	24.32 = 00	909						
18 2 70 11 11 11 11 11 11 11 11 11 11 11 11 11	A	11 1/1 / 1	11677,68	Managara and a state of the sta	3/3/11 53	4-3,8 200						
18 2 70 11 11 11 11 11 11 11 11 11 11 11 11 11	(R)	te (who	3/3,7/	2/,32	. 92623	552 9						
111 1	182		1199130	. 1 5.4 5.4			- A00 @00 AV			10,00		
111 1	2011	174.87 09063	5 174.14	15,82m	- 50°-1	131-445 114.81	003 29481	5/14.87.	w .20			
35-11. NW 2160 935096 321.49 1 2.19 50-49 56 W 21 60 979 222 5 21.60 W 24 10 1071.58 11071.57 100.00 189 189 189 189 180 180 180 1	/1/		11811,24	11485,28							8.7	111
35-11. NW 2160 935096 321.49 1 2.19 50-49 56 W 21 60 979 222 5 21.60 W 24 10 1071.58 11071.57 100.00 189 189 189 189 180 180 180 1	54.3/W	118, 49 018 15	31118.07	9,23	50-2	7-16 5- 118.4	0 99996855	\$ 112.40	F 94	Herri general oraș al arabina		
35 41 12 2160 11474 214 214 50 - 41 56 W 24 60 21 2148 5 2160 W 24 10 11474 11474 114744 11474 11474 11474 11474 11474 11474 11474 11474 11474 11474 1	10	111	16 6 7 7 81	1/4 4/.1.						10,211	_w.2/	115
119 119 1100,00 119 110 2160 1120,100	5541.	12W 2160 059 188	19 521.49	1 2.19	- 13-16	26 W 21	50 99992202	521/0	12/ 24		**************************************	
119 119 1100.00 119 1100.00 1185-111-15 2166 11 2149 2148 11 0-31- 156 2160 009 23571 11 21.60 5.20 100.00 11.20 10 5 2-07 11 120.73 03633 510.65 4166 5 3-02-218 (120.73 053 07184) 5 120.56 56.40 186.60 2160 127 13 11.08 153.16 93100 5 150.36 29.66 8 516-19-218 153.18 28 0050 5 149.65 5 149.65 13 11.56-30 82.93 1651 16669 1 185.73 5 26-47-03 11 82.93 589.03 124 11 849.65 13 11.6-30 11 11.6-30 11 11.93 11.93 11.93 11.93 11.65 11.93 11.65 11.93 11.65 11.93 11.65 11.93 11.65 11.65 11.93 11.65 11.65 11.93 11.65 11.93 11.65 11.65 11.95 11.65 11.95 11.65 11.65 11.95 11.65 11.65 11.95 11.65 11.95 11.65 11.95 11.65 11.95 11.65 11.95 11.65 11.95 11.65 11.95 11.65 11.65 11.95 11.65 11.95 11.65 11.95 11.65 11.95 11.95 11.65 11.95 11.65 11.95 11.95 11.65 11.95 11.65 11.95 11.65 11.95 11	10 57		11,677.68	11474.5			0112,488,48	21190	Wap	10		
$\begin{array}{c} NS - 1/1-25 = 2,160 \\ NS - 1/1-25 = 2$						ang salahan na Adama na salahan na salah sal Salah salah sa		<i>J</i> , <i>y</i> , <i>z</i> ,				
$\begin{array}{cccccccccccccccccccccccccccccccccccc$				B. Branes, (\$40,000), W. Jank C. College (100,001), R. Lee	The second section of the second section of the second section of the second section s							-
$\begin{array}{cccccccccccccccccccccccccccccccccccc$											100.10	and the second second second
(S 5 2-07 W 120.73 59838 5170.65 446W) \$ 3-62-275 (120.73 053 04764 5 120.56 56.40 186.60 460 177 517 5170.73 053 04764 5 120.56 56.40 186.60 460 177 517 5170.73 053 04764 5 120.56 56.40 186.60 460 177 517 517 517 517 518 697 6832 5149.65 543.05 149.65 149.65 543.05 149.65 543.05 149.65 1	management of the transfer of the second	11/15/15/21/4			- 11/5		1 9999	735			offer 1 Mills and 1 to 100 Mills and 100 Mil	
30" WILL 31.11	, , , , , , , , , , , , , , , , , , ,	777-120 2760		N 21.49	2,146	N 0-31- W	21,60 009 2	35571	N21.60	B, 20	100,20	20
30" WILL 31.11	510		59152				99)	37/98				W660
30" WILL 31.11	1 (G S	2-07 W 120.73	036931	5120,65	4,46W	5 3-02-27	15 (120.13 05	3047841	5 120,56	56,40	18 6, 60	A Comment of
30" WM. 28.09 = .09026 N F-09-27E 31.11 31616 19 212,37	. 177										entent of the second	
30"WM) 28.08 = .09026 Not-09-218 28.08 = .09026 Not-09-218 311.11 311.11 311.11 311.11	× 5	11-108 153,16	19366	3 150,261	29.66 8	516-19-	ME 153,16 28	102152	3146.99	€ 43,05	149.6	5
30" W. W. 21.49 W. 49.68 312,37 28.08 = .09026 Nor-09-275 311.11 311.11 311.11 311.11	459		438211					er (~ wવયુપ્
30" W. W. 21.49 W. 49.68 312,37 28.08 = .09026 Nor-09-275 311.11 311.11 311.11 311.11	15	11-56-30W 82	193 660 -	166691	we a second contract of the co	5'36-47-	03W 82,93	00 896 88 512 03 V 24.	366,42	W 49.6	·	
311.11 311.11 311.11 311.11 312.37	A 5			5002,60	W 31.80	2			1 21, 60	8 49,65 W 49,65		
28.08 = .09026 Not-09-275 311.11 311.11 99595131 212,37	X	11-16-201 13 %	66272 K	21,119	11 Selimon	•			312,37	rementation and all colors are an effective areas for the fight of the end of colors are	The second secon	Andrewski (n.) 1985/W M v miryayo u wyydy sac ya
31/11/29/31 212.37	30 % WW			೨ ≦ 64	V-26 2. 9		The second secon		77 T	The second secon	The state of the s	The second state of the second state of the
31/11/29/31 212.37		28.08	09026	N 5-09-27	B C						- moderate transfer and companied to be	A SAMESTANIA STATE OF THE ACCORDANCE AND ACCORDANCE
		377.77	31/11/	,			THE PROPERTY OF THE PROPERTY O	:			The second secon	
Rtd Clin 5-09-27			295951	31							***************************************	
	RID	()- 5 M	1-27				-					
		week 5						COMP. LES SER . DE L'ANNE DE L'ANNE MARGINE PROPERTIE				THE RESERVE THE PARTY AND THE PARTY AND THE
	**		- Control of Charles - Novel Control of Charles - December 19	The second secon		TO COMMISSION AND ADMINISTRAÇÃO AND						
											and the state of t	e di Salam Lawar S. (Int.). (Int.) (I
								THE RESIDENCE OF THE PROPERTY				
											T MARKET WAR THE TOTAL T	

ני יונ	11915,07 12223,75	56.55 982.5747/
1012	11616, 11 12 167, 48	218,76 510- 17 Rule 10-42-42 Couler
	298,961 56,55	**

SV 16

	10,12 11616, 11 1216	1, 45 218,96	510-17 R.J.	42 N - 42 - 42 Coules						
10/107			. 225,95	* *	104 50720			180,00		
To the second	39.35W 64.05 99997	30.47	w bkov	218-17-18 M (1/01	28/1973811	12,3651	62,8501			
								37.15	B-> 62	.85
5.18	-53 W 116,64 32364	3/10,36	37,75W 1	58-10-18 W-116,64 X	142139466	5115,46	16,58W1			one medical distribution and a medical statement of the con-
33.								20,57	3- 79,	42 (33)
5'	-1910 98.95- 14464	\$ 97,97	14,31 W	52-23-1215 98,95	041 78846-	598,861	4,135/			
110	200	,			600 82368-		· / ***	24.70	ピッル	30 (119)
~	7-10M 12.47 16237	5 54.63.	9.0111	31-02-1215/55.42	101821768 -	211'an	1.01 81			20 (3
ه سر				•				25.71	E - 74	, 2) (1)
\$	1-25W 33.87 59959	5 33,86 -	0.8%	5 9-17 -425 33.89	16/517701	3 33,93	5.47 81			
901								3418	E - 68	, 82 (901)
15D 5	28-35R 69.23 "	51.13	69,718	N 80.42-18 69.73	98686982	N 11,26	68.82	100	Z (<u> </u>
17/2	11616,12 1216.	7,41 11616,11 1	2167.40			WIII	· · · · · · · · · · · · · · · · · · ·		E-S	
						304,26				
1912			ing and the contract of the co		162 4	3/93/		10 u /		الله الشيب
751	N 88.35W 62.23		69.71 W	5-80-38-46W	69.73 986 7	034/	5 /1,33	w 68.80	31,70	1880
	51-25W 60,99 02472	1617.84 560,98	12097.69	5 9-21-148	60,99 1625	0329	\$ 60.181	89.911	31170	200100
t18 128	1-25W 60,9902472	11556,86	1.514	3		The state of the s			41.11	-> 58,89
4. 148	3-00W 148,34 59 163	5148.14	7.76m	57-46-1451	18,38 128	81748	5146,981	€ 20.06	1.7	30.0
20	0,5	11408.12	12088,47	· · · · · · · · · · · · · · · · · · ·	7.004	20077			61.17	
	513-10 5 66.32 51371	364.58		523-56-145-	66,32 405	225451	360,621	€ 26,9	1/2/1/2	1. 94
51		11344.14	12103,53						88.08	≥18,92
1510	5 14-325 27.81 20099	526,99-	100 8	525-18-143	27.88 427	41923-	21,4	2 11,92	1.	-90
116		5300K3 N 1113	W 78,98				5304,32	568.8	0 ~ 160	
17317.16	7 h ?	298.96	.56.87							
month action before the property and actions as the property of	∐	56,77	19023							
	Plets Coult 298,96	298.96	10°-46-14 N			· ·				
•	982 18	342 304.32				i <u></u>		Y ý		, in the second second

Shin For B 16 N. 116 6 1P10 341.03 = 14.1760 / 23.08 NB .08-18W 19/12/10/12/10/19 (5977) 241.03 = 341.81 St.	1321.38 = 13.629. Who ISWa 4-11-45	100 mm m	980 = 222, 24
1 N14.32 27.88 250941 N 26.99 · W. SOI N 18-23-12N 27.88	948 90355 26.46N 31546623	0	26,46 \ \ \ \ \ \ \ \ \ \ \ \ \ \ \ \ \ \ \
N 10-10W 66,02 22,081 NS4,58 - WIS,111 N 17-01-42W-66,02	956 16006 292 84457 63,41 N	19.12 W	59.87 (3 89.87 3 870
N84-21 N 180,43 98612 - N 15.88 - W 179,13 - N 88-48-42N 185,43	777787737	180,39 W 9	3.61 \$ 5/93.61
(5 N82-40 W 130.49 89182- N 16.66/ W 129.42-1186-31-42W 130.49	060 53494 998 16489 7.90 N	130.25W 10	1.51 \$ 5101.57
157 50 56-47 W 105.66 1181 21 5 104.92 W 12,48 (5 2-55-18W 125.66		5:39 W -	4.01 A 4.01
19) Noy- 55 4.74 51228/ N 3.89 & 2,71 N31-3-185 4.74 180 lexet 1 24.20 N 3.89 & W 343.76 180 lexet 1 24.20 N 312800 W 343.76 180 lexet 1 262.21	816 (7250- 575 86066 4.06 N 105.57 N 105.52 S	2,45 F 344.25 W	,05
23,08 25,00	85966658	341.80	160 or 11111
15) 534 55W 4.74 57238/ 53,89 / 2.31W 5 30-43-1	JW 4,14 510855 4		95.73 (N)
1 N 6-475 105,66 11812/	5 5 105.66 BYS 14505 - 5W 89.70 27879546		1,7788 201.48 JS 101.48 201.48 JS 101.48
119	- WW 81,40 27877346 - WW 81,42 296,50948		198,85 1 398,85
138 11456.8 11676.61	40614511		205,55 1 5 100.100 59 22 W
11430.82 11575.)2 156.302W 7149 06071/ 54.35 W 71.36 582-	18-45W71.49 7910124/		113,13 4 313,10
15 112/26.47 11000,00	44 - 41 N 82,93 6/2 1597		
WO 07 CALE 00 119.119 541.08		· · · · · · · · · · · · · · · · · · ·	

111	230,13 1228622	335,82510-50-38W			Sung Etale.
	335,42 64,25 Portete Conta 10250-38	335.42 = 341,52		1PIA 100.	too fue.
1P,A	12165,55 12348,47		N83 B8W	,,	
N 47-188 10,51 734,91		36-27-225 10.51 59420685/	N 8.45/ 6,258/		, of
61	12572.67 1235618			10625	6.25 8
4 5 22-27 W 90,56 92.42/		1-36-22W-90,86 201 18240	3 88.71 18.22 W/		1/4
1 72.	12488.97 12 3/21,61	56 12. 10.13 201 16.240.	78.22	88,03	11.97 W
984.09		79994322	3 95.90 E 1.02	,120	
	,	0-36-385 95,91 010,654,00	5 15.90 8 1.00	89.05	10,95W Cx 3
28. 989, F3 58-18W 94,42 14436	12394.55 12 304.57	939 01452	10/10/	, , ,	
		2-32-38 8 94,42 0440 84651	394.33' = 4.191	93,24	6.76 W
4510 21 21730	12301,16 12290,94	.991 085 54		75,21	21/41
118-30W 69,49 31730	365,90 22,05W S	-1-39:22W 69,49 133 2210 C	568.81 9.26 VI		16.02 W
150,21	12235,24 12268,85	./33 227 05	garan da	83,98	70, 0 L W
571-3015 16.17 94832	5.13 75.338	582-20-380 16,17 27/08554	3 2.15 16.03 E		
108	12230,13 12 2,8 1/22		5 349,96 , 27.48	100.01	
/ 111					
<i>/</i>			~		
104	12230.13 12281,22	Contro Phold		188 100,00	
10 N 11 - 30 W 16, 17 94832	12230.13 122811 TT	Controlled 14833. N 81-28-10 W 16,17 988 936	83/	188 100,00	/5.97 E
10 N11-301 16,17 94832	12230.13 122811 12 N 5.13 15,33W1 12235.26 12268189	148 336	83/ 90/ N 2139 15.99W		1599 E
10.21 67.4912/ 70.78 57.490W 70.78 317301	12230.13 122811 12 N 5.13 15,33W1 12235.26 12268189	N 81-28-10 W 16,17 988 936 58-31-10 W 70,78 988 936	83/ 90 / N 2,39 /5,99 W 6 90 / 5 83 S 70.00 10.50 W	84.01	. 64
190.21 67.49121 1078 5/8-00W 20.78 317301	12230.13 12281, 12 N 5.13 15,33W1 12235.26 12268,89 567.12 22.46W	N 81-28-10 W 16,17 988 936 58-31-10 W 70,78 988 936	83/ 20/ N 2139 15,99 W 6 90 6 83	84.01	. 64
140.21 57.4912/ 70.78 70.78 18.40 70.78 1730' 1 57 1 57 1 519-10 x 61.92 32832	12230.13 12281, 12 N 5.13 15,33 W1 12235.26 12268,89 367.12 22,46 W 12168,14 12246,43 358.49 20.33 12109.65 12226.10	N81-28-10 W 16,17 988 936 58-31-10 W 70,78 988 93 59-11-00 W 61,92 987	83 / 20 / 2,39 /5,99 W 6 90 6 83 S 70.00 10.50 W 17432 / 83333 / 5 61.12 9.90 W	13.51	26.119 15 19 18
10 N 11 -30 N 16, 17 94832 140.21 67.4912/ 7078 948133 - 57 57 10.78 317301 8, 57 94457 61.92 32832	12230.13 12281, 12 N 5.13 15,33 W1 12235.26 12268,89 567.12 22,46 W 12168,14 12246,43 558.49 20.33 12109.65 12226.10	N81-28-10 W 16,17 988 936 58-31-10 W 70,78 988 93 59-11-00 W 61,92 987 987	83 / 20 / 2139 15.99 W 6 90 6 83 / 5 70.00 10.50 W 17422 / 83333 / 5 61.12 9.90 W	13.51	26.119 15 19 18
190.21 57.4912/ 7078 \$18-90W 20.78 317301 \$157 \$57 \$57 \$57 \$61.92 02832 \$17-27 W 189.83 29997	12230.13 12281, 12 N 5.13 15,33 W1 12235.26 12268,89 367.12 22,46 W 12168,14 12246,43 358.49 20.33 12109.65 12226.10 585.70 26,54 W1	N81-28-10 W 16,17 988 936 58-31-10 W 70,78 988 93 59-11-00 W 61,92 987	83/ 20/ N 2,39 15,99 W 6 90, 883	13.51	36,59 B
100.21 67.4912/ 70.28 57.490W 70.78 317301 8,57 61.92 32832 211. 517-27 W 189.83 29987	12230.13 12281, 12 N 5.13 15,33 W/ 12235.26 12268,89 367.12 22.46 W 12168,14 12246,43 358.49 20.33 12109.65 12226,10 585.70 26,94 W/ 12023,55 12199,16	N81-28-10 W 16,17 988 936 58-31-10 W 70,78 988 93 59-11-00 W 61,92 987 987	83/ 20/ N 2,39 15,99 W 6 20 6 83 5 70.00 10.50 W 17402/ 8 3 3 3 3 4 5 61.12 9.90 W 1,48910/ 18772/ 589.07 11,69 W	13.51 63.61 51.92	36,59 B
10.21 170.21 170.21 10.28	12230.13 12281, 12 N 5.13 15,33 W/ 12235.26 12268,89 367.12 22.46 W 12168,14 12246,43 358.49 20.33 12109.65 12226,10 585.70 26,94 W/ 12023,55 12199,16	N81-28-10 W 16,17 988 936 58-31-10 W 20,78 988 93 59-11-00 W 61,92 987 57-28-50 W /89,83 130	83/ 20 / N 2,39 /5,99 W 6 20 6 83	13.51 63.61 51.92	26.19 B 36.59 B V
140.21 140.21 170.28 10.28 10.28 17-20 W 61.92 32.832 211. 17-27 W 189.83 29997 211. 21	12230.13 12281, 12 N 5.13 15,33 W/ 12235.26 12268,89 367.12 22.46 W 12168,14 12246,43 358.49 20.33 12109.65 12226,10 585.70 26,54 W/ 12023,55 12199,16 W/	N81-28-10 W 16,17 988 936 58-31-10 W 20,78 988 93 59-11-00 W 61,92 987 57-28-50 W /89,83 130	83/ 20/ N 2,39 15,99 W 6 20 8 83	13.51 63.61 51.92	26.19 B 36.59 B V
100.21 57.4912/ 20.28 1130/ 20.28 1130/ 20.28 1130/ 20.28 1130/ 20.20 1 61.92 12832 21. 189.43 29947 20. 110.91 2132/ 20. 110.91 2132/ 20. 110.91 2132/ 20. 110.91 2132/ 20. 110.91 2132/	12230.13 12281, 12 15.13 15,33 W/ 12235.26 12268,89 367.12 22.46 W 12168,14 12246,43 358.49 20.33 12109.65 12226,10 \$85.70 26,34 W/ 12023,55 12199,16 W/ 11912,33 12164,39 11912,33 12164,39 11912,80 12228148	N81-28-10 W 16,17 988 936 58-31-10 W 20,28 988 93 59-11-00 W 61,92 987 57-28-50 W /89,83 120 87-19-00W 5116,91 N29-36-50 W 6405	83 / 20 / N 2,39 15,99 W 6 20 , S 70.00 10.50 W 17402 / 83333 / 5 61.12 9.90 W 1,489100 / 18772 / 589.07 11,69 W 99182654 / 127 14356 / 5 115.95 14.91 983 61820 / 128072 / N 11.55 6	13.51 63.61 51.92 37,01	26.19 B 36.59 B V
100.21 67.4912/ 70.78	12230.13 12281, 12 15.13 15,33 W/ 12235.26 12268,89 367.12 22.46 W 12168,14 12246,43 358.49 20.33 12109.65 12226,10 \$85.70 26,34 W/ 12023,55 12199,16 W/ 11912,33 12164,39 11912,33 12164,39 11912,80 12228148	N81-28-10 W 16,17 988 936 58-31-10 W 20,28 988 93 59-11-00 W 61,92 987 57-28-50 W /89,83 120 87-19-00W 5116,91 N29-36-50 W 6405	83/ 90/ N 2139 15.99 W 6 90, 8 83	13.51 63.61 51.92	26.19 B 36.59 B V
140.27 57.4912/ 70.78 17.40 W 61.92 317301 2 57 2 17-47 W 189.43 29947 20. 189.43 29947 20. 189.43 29947 20. 189.43 29947 20. 189.43 29947 20. 189.43 29947	12230.13 12281, 12 N 5.13 / 15,33W/ 12235.26 12268,89 367.12 22.46W 12168,14 12246,43 358.49 20.33 12109.65 12226,10 S85.70 26,94W/ 12023,55 / 12199,16/ J111,62 24.37W/ 11912,33 12164,39 N.47 64.05 E/	N81-28-10 W 16,17 988 936 58-31-10 W 20,28 988 93 59-11-00 W 61,92 987 57-28-50 W /89,83 120 87-19-00W 5116,91 N29-36-50 W 6405	83/ 90/ N 2139 15.99W 630 630 633 5 70.00 10.50W 17402/ 83333 5 61.12 9.90W 18772/ 589.07 11.69W 92182654/ 127 19356/ 5 115.95 14.91 983 61820/ 18028072/ N11.55 6 N 13.94 55 336.14 W 322120	13.51 63.61 51.92 37,01	26.19 B 36.59 B V

Crooked Styc in Cluster of Asycamores NUISOE 38.4 NB3-57-15W 329.96" 12" Maple 523°E Donated, June 1982, by W. SEABRIGHT, P.E., P.S. DUNTY ENGINEER 1949 - 1964 Ellis Cordle Se11-Out PT NW WINW SEL 11 Mashington Trop Hocking County Opio 40' Fory Truss Scale 1'=100' SURVEY by 7"Pile Trace of old road

Pt. NW¹4 NW¹4 Section 11 Washington Twp.

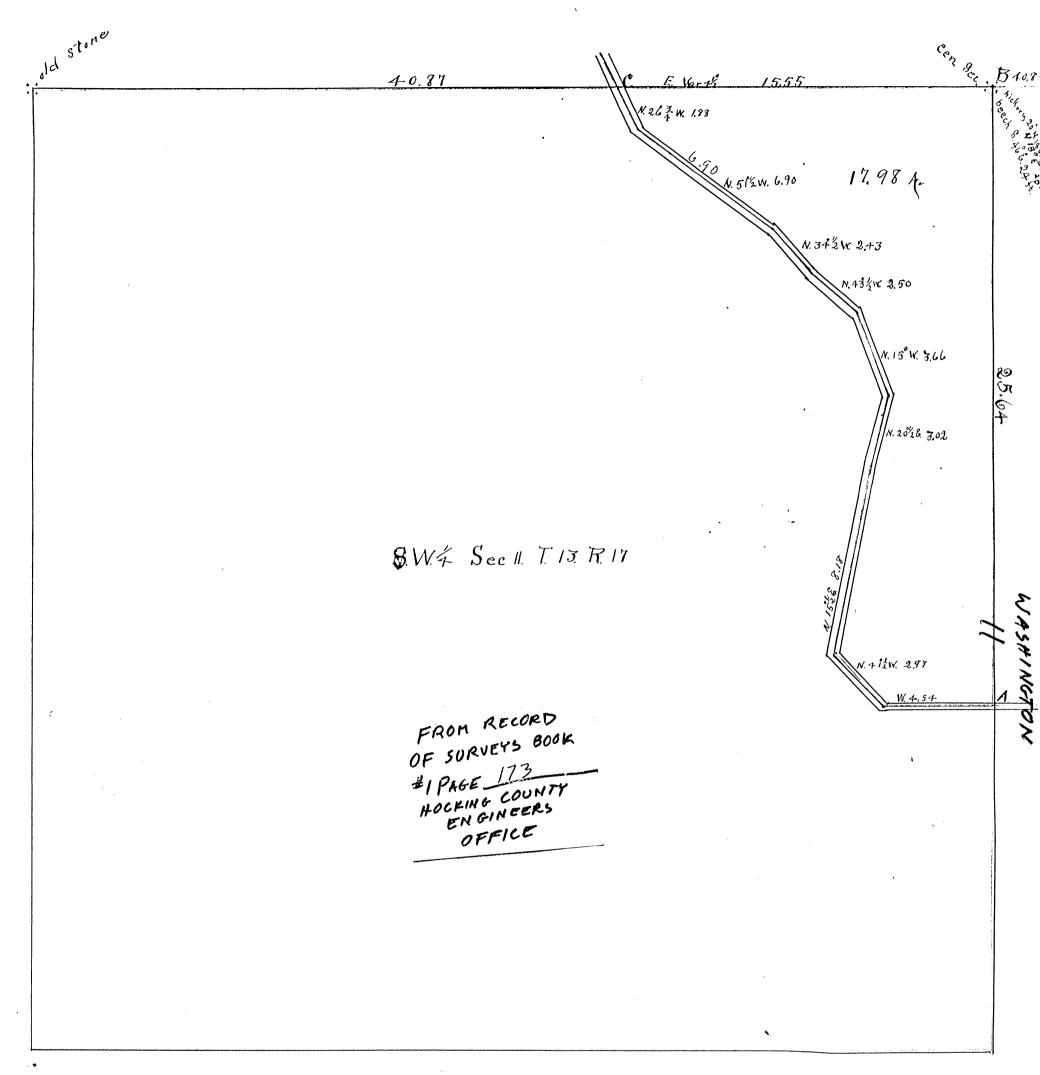
Being a part of the Northwest Quarter of the Northwest Quarter of Section 11, Washington Township, T13N, R17W, Hocking County and State of Ohio, and further described as commencing at the iron pin set at the northwest corner of said Section 11, from which a 5-inch crooked Sycamore tree, in a cluster of four sycamores, bears North 61 degrees - 20 minutes East 38.4 feet; thence on the west line of said Section 11, South 5 degrees - 32 minutes West 659.99 feet to an iron pin; thence leaving said west line, South 83 degrees - 58 minutes East 329.51 feet to an iron pin, a 7-inch Pine bears South 62 degrees - 30 minutes West 35.9 feet; thence North 5 degrees - 34 minutes East 659.79 feet to an iron pin, a 7-inch Sassafras bears South 7 degrees - 30 minutes West 10.5 feet and a 12-inch Maple bears South 23 degrees East 13.6 feet; thence on the north line of said Section 11, North 83 degrees - 57 minutes - 15 seconds West 329.96 feet to the place of beginning, containing 4.9951 acres, more or less, but subject to the rights of the public road which passes into the above described tract, and reserving unto the Grantor the right of ingress and egress over that part of the said public road which presently is in disuse or abandoned.

4

WASHINGTON M

	•
	. 1
	, γ, γ
	kion
	, ceci
	03
	Let .
	ent.
	C stone
The state of the s	
	and and
	La Port
	918
•	North Side
	o n
	Lorie
	1 6 5 to 1
	5 ^{e1}
Q Q	14 510
F. J. ochave J.	1 5 out to Fost
Ed Lochard	1 sove or near to
	(set & Room Andy Robber
Section 11 - 7 13, 12 44	HINDY HODDEN
Section 19 - TIB. R 14	
- AND	Andy RIPBBSE? 95 This Book
FROM RECORD	Andy Riphhysis q5
OF SURVEYS BOOK	1198
#1PAGE 324-325	
W. WING COUNTY	5 ^e
ENGINEERS	se otion
OFFICE	e^{0}
	() 4
	0
	cerite!
	e vi
	6 de la
	spt stong.

5.	urvey of c	enter Line	of Eection	sec TWP R	
	veyed by			•	
	Fludy Robber			,	
		See Fie	d Book of	Washington	Township
		Page	48		
		•	· · · · · · · · · · · · · · · · · · ·		
					•
		_			
	1394				
		· · · · · · · · · · · · · · · · · · ·			
				According to the second	4
	i de la companya della companya della companya de la companya della companya dell				



Survey made at request of L. E. Wurthman to determine actes in irregular piece ABC. Lines from A to C. are in center of public read. Found old stones at half sec corners both on East and West side of sec. Measured across. Sec. and placed stone at Center Corner in half sec. line. makin it equal distance from either half sec. post. Witness as on plat. Surveyed March 4th 1907

Elijah. Harden chainmen

A. Rauber Chainmen

TRACT NAME: DESCRIPTION:

DISTANCE UNITS: Chains & Links

POINT OF BEGINNING: N=6C, 55.30303L, E=2C, 76.51515L

LINE S 00°00'00" E 25C-64.00L -19C, -8.69697L 2C, 76.51515L LINE S 90°00'00" W 4C-54.00L -19C, -8.69697L -1C, -77.48485L LINE N 41°30'00" W 2C-97.00L -16C, -86.25712L -3C, -74.28300L LINE N 15°30'00" E 8C-18.00L -8C, -98.00741L -1C, -55.68201L	TYPE	E DIRECTION	DISTANCE	NORTHING	EASTING	DESCRIPTION
LINE N 20°30'00" E 3C-2.00L -6C, -15.13241L -49.91938L LINE N 15°00'00" W 3C-66.00L -2C, -61.60356L -1C, -44.64715L LINE N 43°30'00" W 2C-50.00L -80.25996L -3C, -16.73580L LINE N 34°30'00" W 2C-43.00L 1C, 20.00270L -4C, -54.37251L LINE N 51°30'00" W 6C-90.00L 5C, 49.53780L -9C, -94.37214L LINE N 26°45'00" W 1C-98.00L 7C, 26.34763L -10C, -83.49163L	LINE LINE LINE LINE LINE LINE LINE LINE	E S 00°00'00" E E S 90°00'00" W E N 41°30'00" W E N 15°30'00" E E N 20°30'00" E E N 15°00'00" W E N 43°30'00" W E N 34°30'00" W E N 51°30'00" W	25C-64.00L 4C-54.00L 2C-97.00L 8C-18.00L 3C-2.00L 3C-66.00L 2C-50.00L 2C-43.00L 6C-90.00L	-19C, -8.69697L -19C, -8.69697L -16C, -86.25712 -8C, -98.00741L -6C, -15.13241L -2C, -61.60356L -80.25996L 1C, 20.00270L 5C, 49.53780L	2C, 76.5151 -1C, -77.484 L -3C, -74.28 -1C, -55.682 -49.9193 -1C, -44.647 -3C, -16.7358 -4C, -54.3725 -9C, -94.3721	.5L .85L .3300L .01L .88L .15L .00L .11L

Area: 733,181 Sq. Feet, 16.832 Acres (Un-balanced)
Perimeter: 77 Chains, 37.00 Links
Closing line: S 69°58'52" W, 2 Chains, 7.53 Links
Error in closure: 1:37

Pour Closure

1.9572 Ac SCALL 0428 Ac Sec 2 BEING A PART OF FRACTIONAL LOT 1 IN SECTION 11, AND A PART OF THE SOUTHEAST QUARTER OF SECTION 2, and more particularly described as follows: T-13-N, R-17-W, WASHINGTON TOWNSHIP, HOCKING COUNTY, minutes 41 seconds West a distance of 279.86 feet to a point; STATE OF OHIO in the creek; a distance of 297.84 feet to a point; LEGEND $\Delta = 5/8$ " iron pin with plastic identification cap set Road No. 12; O = 5/8" iron pin found · = point a distance of 40.01 feet to a 5/8" iron pin found; ALWYNE CARL ARENP 199-688 Deeds as noted County tax maps Previous surveys Existing monuments of record. 5/55° 26' 50"E 40.01 NOTE: Bearings derived from a previous survey and are for the determination of angles only. survey and are for the determination of angles only. Surveyor No. 6044, March 15, 1990. 17.093 WILLIAM & JUNE LEONARD 118-18 SECTION LINE SEC. 2 N 81° 49' 41" W 279, 86' N.E. CORNER SEC. H, TIBN, RITH 1.9572 ACRES SEC. 11 0.0428 ACRE SEC. 2 2.0000 ACRES TOTAL GEORGE SEYMOUR I hereby certify that an actual survey was made under my direct supervision of the premises shown hereon on the 15th day of March 1990; and that the plat is a correct representation of the premises as determined by said survey. I further certify that there are no encroachments either way across any boundary except as shown bereon.

Being a part of the tract of land in the name of Orville, Jr. and Lois L. Mullins as recorded in Deed Book 159 at page 633, Hocking County Recorder's Office, said tract being situated in the southeast quarter of Section 2 and in Fractional Lot 1 in Section 11, T13N, R17W, Washington Township, Hocking County, State of Ohio,

Beginning, for reference, at the northeast corner of Section 11, T13N, R17W;

Thence along the section line between Sections, 2 and 11, North 81 degrees 49

Thence leaving said section line, South 8 degrees 10 minutes 19 seconds West a distance of 117.94 feet to a point in the center of County Road No. 12 said point being the principal place of beginning of the tract herein described;

Thence leaving the center of said road, South 41 degrees 36 minutes 15 seconds West, passing through 5/8" iron pins with plastic identification caps set at 30.00 feet and at 234.44 feet, going a total distance of 264.44 feet to a point

Thence with the center of the creek, North 56 degrees 41 minutes 42 seconds West

Thence leaving said creek, North 26 degrees 51 minutes 17 seconds East, passing through a 5/8" iron pin with a plastic identification cap set at 31.40 feet, crossing the section line between Sections 2 and 11 at 223.93 feet, and passing through another 5/8" iron pin with a plastic identification cap set at 241.023 feet, going a total distance of 265.713 feet to a point in the center of County

Thence with the center of said road, South 55 degrees 26 minutes 50 seconds East

Thence continuing with the center of said road, South 56 degrees 26 minutes East, crossing the section line between Sections 2 and 11 at 50.85 feet, going a total distance of 325.865 feet to the principal place of beginning, containing 0.0428 acre in Section 2 and 1.9572 acres in Section 11, making a total of 2.00 acres, more or less, subject to the right of way of County Road No. 12 and all easements

The bearings used in the above described tract were derived from a previous

The above described tract was surveyed by George F. Seymour, Ohio Professional

Approved - Mathematically Hocking County Engineer's office By By FN Date 3-15-10

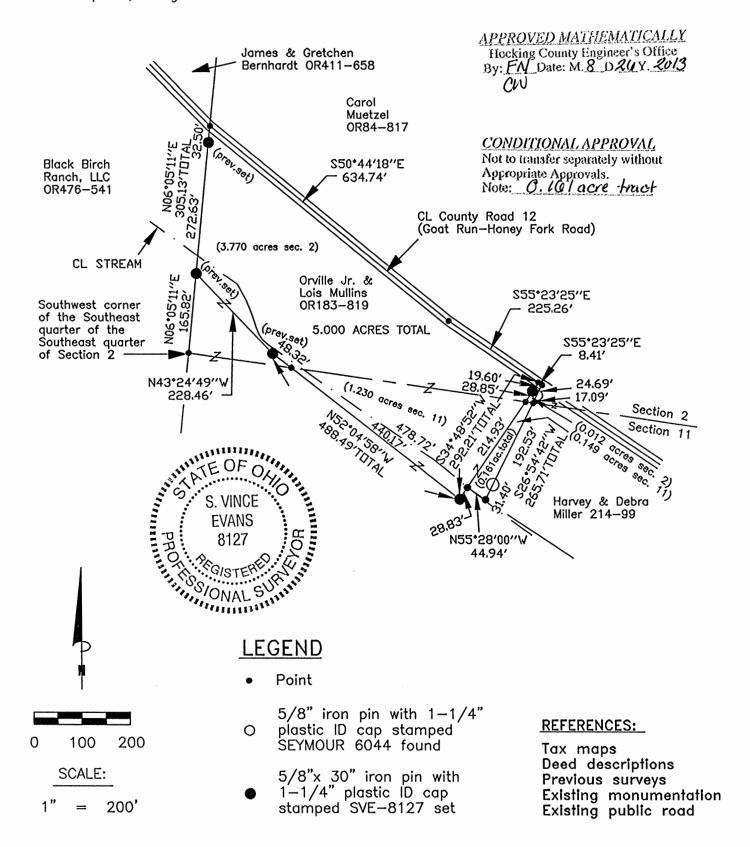
SUBDIVISION REQUIATIONS WAIVED PENDING HEALTH DEPT. APPROVAL

DATE 3-15-16

PROFESSIONAL LAND SURVEYORS .OIL WELL PERMITTING · LOTS & FARM SURVEYS · SUB-DIVISIONS · LAND PLANNING CONSTRUCTIO

PLAT OF A 5.000 ACRE TRACT AND A 0.161 ACRE TRACT

Situated in Washington Township, Hocking County, Ohio; being part of the Southeast quarter of the Southeast quarter of Section 2, and part of Fractional Lot 1 of Section 11, both of Township 13, Range 17.



REFERENCE BEARING:

The east line of the Southwest quarter of the Southeast quarter of Section 2 as South 06 degrees 05 minutes 11 seconds West. Bearings are based upon an assumed meridian and are to denote angles only. CERTIFICATION:

I hereby certify that an actual survey was made under my supervision of the premises shown hereon on the 22nd day of August, 2013 and that the plat is a correct representation of the premises as described by said survey.

Registered Surveyor No. 8127

Survey by:

S. Vince Evans Surveying — S. Vince Evans P.S. 8127 64103 Woodgeard Road, Creola, Ohio 45622 Phone (740) 380—3884 FAX (740) 596—5831

SURVEY DESCRIPTION OF A 5.000 ACRE TRACT

Situated in Washington Township, Hocking County, Ohio; being part of the Southeast quarter of the Southeast quarter of Section 2, and part of Fractional Lot 1 of Section 11, both of Township 13, Range 17; and being more particularly described as follows:

Being part of a 7.9572 acre tract and part of a 16.5228 acre tract as described in deed book Volume OR183, Page 819 to Orville Jr. and Lois Mullins.

Commencing at a Point at the Southwest corner of the Southeast quarter of the Southeast quarter of Section 2;

Thence with the west line of the Southeast quarter of the Southeast quarter, North 06 degrees 05 minutes 11 seconds East a distance of 165.82 feet to a 5/8" iron pin previously set and being the point of **Beginning** of the tract of land to be described;

Thence with the west line of the Southeast quarter of the Southeast quarter, North 06 degrees 05 minutes 11 seconds East a distance of 305.13 feet to a Point in the centerline of County Road 12 (Goat Run-Honey Fork Road), passing a 5/8" iron pin previously set at a distance of 272.63 feet; Thence with the centerline of said County Road 12 (Goat Run-Honey Fork Road), South 50 degrees 44 minutes 18 seconds East a distance of 634.74 feet to a Point;

Thence with the centerline of said County Road 12 (Goat Run-Honey Fork Road), South 55 degrees 23 minutes 25 seconds East a distance of 225.26 feet to a Point;

Thence leaving the centerline of said County Road 12 (Goat Run-Honey Fork Road), South 34 degrees 48 minutes 52 seconds West a distance of 292.21 feet to a 5/8" iron pin set, passing a 5/8" iron pin set at a distance of 19.60 feet and passing a Point on the south line of Section 2 at a distance of 48.45 feet;

Thence North 52 degrees 04 minutes 58 seconds West a distance of 488.49 feet to a 5/8" iron pin previously set, passing a Point on the south line of Section 2 at a distance of 440.17 feet;

Thence North 43 degrees 24 minutes 49 seconds West a distance of 228.46 feet to the point of beginning and containing 5.000 acres (3.770 acres out of said 7.9572 acre tract in Section 2 and 1.230 acres out of said 16.5228 acre tract in Section 11), more or less, subject to the public easement of said County Road 12 (Goat Run-Honey Fork Road) and any other public or private easements of record.

The above 5.000 acre survey was based upon information obtained from tax maps, deed descriptions, previous surveys, existing monumentation, and an existing public road. The reference bearing for this survey is the east line of the Southwest quarter of the Southeast quarter of Section 2 as South 06 degrees 05 minutes 11 seconds West. Bearings are based upon an assumed meridian and are to denote angles only.

All iron pins set and previously set by this survey are 5/8" by 30" and are capped by a 1-1/4" plastic identification cap stamped "SVE-8127".

The above described property was surveyed by S. Vince Evans, Ohio Registered Surveyor No. 8127, on August 22, 2013.

S. Vince Evans, P. S. 8127

Survey by: S. Vince Evans Surveying

S. Vince Evans, P. S. 8127 64103 Woodgeard Road Creola, Ohio 45622 Phone (740) 380-3884

FAX (740) 596-5831

APPROVED MATHEMATICALLY
Hocking County Engineer's Office
By: FN Date: M. 8 D. 26Y. 2013
CW

CONDITIONAL APPROVAL
Not to transfer separately without
Appropriate Approvals.
Note:

SURVEY DESCRIPTION OF A 0.161 ACRE TRACT

Situated in Washington Township, Hocking County, Ohio; being part of the Southeast quarter of the Southeast quarter of Section 2, and part of Fractional Lot 1 of Section 11, both of Township 13, Range 17; and being more particularly described as follows:

Being part of a 7.9572 acre tract and part of a 16.5228 acre tract as described in deed book Volume OR183, Page 819 to Orville Jr. and Lois Mullins.

Commencing at a Point at the Southwest corner of the Southeast quarter of the Southeast quarter of Section 2;

Thence with the west line of the Southeast quarter of the Southeast quarter, North 06 degrees 05 minutes 11 seconds East a distance of 165.82 feet to a 5/8" iron pin previously set;

Thence with the west line of the Southeast quarter of the Southeast quarter, North 06 degrees 05 minutes 11 seconds East a distance of 305.13 feet to a Point in the centerline of County Road 12 (Goat Run-Honey Fork Road), passing a 5/8" iron pin previously set at a distance of 272.63 feet; Thence with the centerline of said County Road 12 (Goat Run-Honey Fork Road), South 50 degrees 44 minutes 18 seconds East a distance of 634.74 feet to a Point;

Thence with the centerline of said County Road 12 (Goat Run-Honey Fork Road), South 55 degrees 23 minutes 25 seconds East a distance of 225.26 feet to a Point and being the point of **Beginning** of the tract of land to be described;

Thence with the centerline of said County Road 12 (Goat Run-Honey Fork Road), South 55 degrees 23 minutes 25 seconds East a distance of 8.41 feet to a Point;

Thence leaving the centerline of said County Road 12 (Goat Run-Honey Fork Road), South 26 degrees 54 minutes 42 seconds West a distance of 265.71 feet to a Point in the centerline of a stream, passing a 5/8" iron pin with 1-1/4" plastic ID cap stamped SEYMOUR 6044 found at a distance of 24.69 feet, passing a Point on the south line of Section 2 at a distance of 41.78 feet, and passing a 5/8" iron pin with 1-1/4" plastic ID cap stamped SEYMOUR 6044 found at a distance of 234.31 feet; Thence with the centerline of said stream, North 55 degrees 28 minutes 00 seconds West a distance of 44.94 feet to a Point;

Thence North 34 degrees 48 minutes 52 seconds East a distance of 263.38 feet, passing a Point on the south line of Section 2 at a distance of 214.93 feet and passing a 5/8" iron pin set at a distance of 243,78 feet, to the point of beginning and containing 0.161 acres (0.012 acres out of said 7.9572 acre tract in Section 2 and 0.149 acres out of said 16.5228 acre tract in Section 11), more or less, subject to the public easement of said County Road 12 (Goat Run-Honey Fork Road) and any other public or private easements of record.

The above 0.161 acre survey was based upon information obtained from tax maps, deed descriptions, previous surveys, existing monumentation, and an existing public road. The reference bearing for this survey is the east line of the Southwest quarter of the Southeast quarter of Section 2 as South 06 degrees 05 minutes 11 seconds West. Bearings are based upon an assumed meridian and are to denote angles only.

All iron pins set and previously set by this survey are 5/8" by 30" and are capped by a 1-1/4" plastic identification cap stamped "SVE-8127".

The above described property was surveyed by S. Vince Evans, Ohio Registered Surveyor No. 8127, on August 22, 2013.

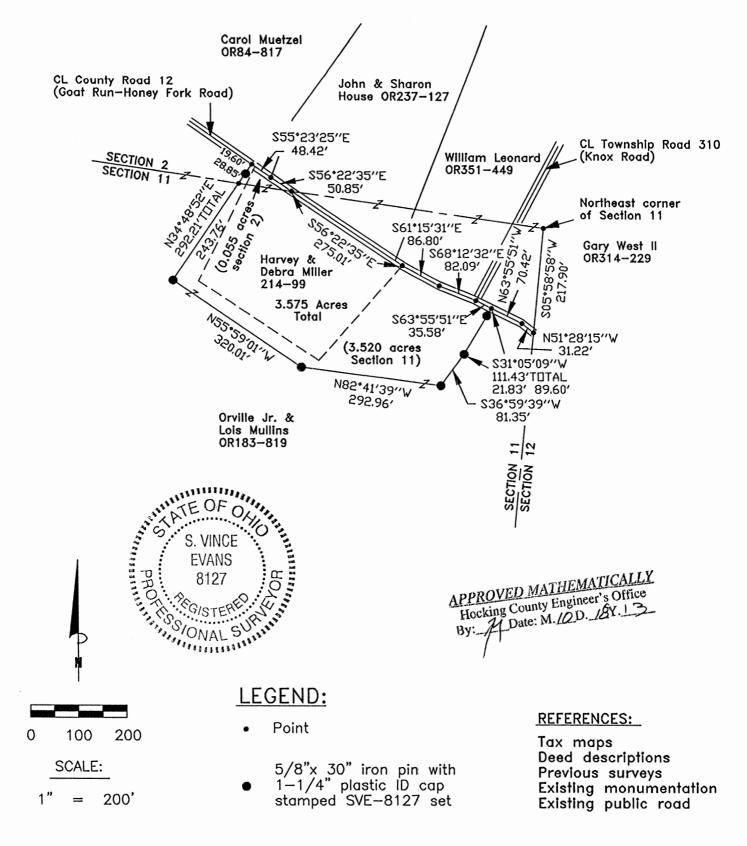
5. W. hws S. Vince Evans, P. S. 8127

Survey by: S. Vince Evans Surveying S. Vince Evans, P. S. 8127 64103 Woodgeard Road Creola, Ohio 45622 Phone (740) 380-3884 FAX (740) 596-5831



PLAT OF A 3.575 ACRE TRACT FOR HARVEY MILLER

Situated in Washington Township, Hocking County, Ohio; being part of the Southeast quarter of the Southeast quarter of Section 2, and part of Fractional Lot 1 of Section 11, both of Township 13, Range 17.



REFERENCE BEARING:

The east line of the Southwest quarter of the Southeast quarter of Section 2 as South 06 degrees 05 minutes 11 seconds West. Bearings are based upon an assumed meridian and are to denote angles only. CERTIFICATION:

I hereby certify that an actual survey was made under my supervision of the premises shown hereon on the 1st day of October, 2013 and that the plat is a correct representation of the premises as described by said survey.

Registered Surveyor No. 8127

Survey by:

S. Vince Evans Surveying — S. Vince Evans P.S. 8127 64103 Woodgeard Road, Creola, Ohio 45622 Phone (740) 380—3884 FAX (740) 596—5831

SURVEY DESCRIPTION OF A 3.575 ACRE TRACT

Situated in Washington Township, Hocking County, Ohio; being part of the Southeast quarter of the Southeast quarter of Section 2, and part of Fractional Lot 1 of Section 11, both of Township 13, Range 17; and being more particularly described as follows:

Being all of a 2.000 acre tract as described in deed book Volume 214, Page 99 to Harvey and Debra Miller; being part of a 7.9572 acre tract and part of a 16.5228 acre tract as described in deed book Volume OR183, Page 819 to Orville Jr. and Lois Mullins.

Commencing at a Point at the Northeast corner of Section 11;

Thence with the east line of Section 12, South 05 degrees 58 minutes 58 seconds West a distance of 217.90 feet to a Point in the centerline of County Road 12 (Goat Run-Honey Fork Road);

Thence with the centerline of County Road 12 (Goat Run-Honey Fork Road), North 51 degrees 28 minutes 15 seconds West a distance of 31.22 feet to a Point;

Thence with the centerline of County Road 12 (Goat Run-Honey Fork Road), North 63 degrees 55 minutes 51 seconds West a distance of 70.42 feet to a Point, and being the point of Beginning of the tract of land to be described;

Thence leaving the centerline of County Road 12 (Goat Run-Honey Fork Road), South 31 degrees 05 minutes 09 seconds West a distance of 111.43 feet to a 5/8" iron pin set, passing a 5/8" iron pin set at a distance of 21.83 feet;

Thence South 36 degrees 59 minutes 39 seconds West a distance of 81.35 feet to a 5/8" iron pin set; Thence North 82 degrees 41 minutes 39 seconds West a distance of 292.96 feet to a 5/8" iron pin set;

Thence North 55 degrees 59 minutes 01 seconds West a distance of 320.01 feet to a 5/8" iron pin set:

Thence North 34 degrees 48 minutes 52 seconds East a distance of 292.21 feet to a Point in the centerline of County Road 12 (Goat Run-Honey Fork Road), passing a Point on the north line of Section 11 at a distance of 243.76 feet, and passing a 5/8" iron pin set at a distance of 272.61 feet; Thence with the centerline of said County Road 12 (Goat Run-Honey Fork Road), the following bearings and distances:

- 1) South 55 degrees 23 minutes 25 seconds East a distance of 48.42 feet to a Point;
- 2) South 56 degrees 22 minutes 35 seconds East a distance of 50.85 feet to a Point on the north line of Section 11;
- 3) South 56 degrees 22 minutes 35 seconds East a distance of 275.01 feet to a Point;
- 4) South 61 degrees 15 minutes 31 seconds East a distance of 86.80 feet to a Point;
- 5) South 68 degrees 12 minutes 32 seconds East a distance of 82.09 feet to a Point;
- 6) South 63 degrees 55 minutes 51 seconds East a distance of 35.58 feet to the point of beginning and containing 3.575 acres (0.055 acres in Section 2 and 3.520 acres in Section 11), more or less, subject to the public easement of said County Road 12 (Goat Run-Honey Fork Road) and any other public or private easements of record.

The above 3.575 acre survey was based upon information obtained from tax maps, deed descriptions, previous surveys, existing monumentation, and an existing public road. The reference bearing for this survey is the east line of the Southwest quarter of the Southeast quarter of Section 2 as South 06 degrees 05 minutes 11 seconds West. Bearings are based upon an assumed meridian and are to denote angles only.

All iron pins set and previously set by this survey are 5/8" by 30" and are capped by a 1-1/4" plastic identification cap stamped "SVE-8127".

The above described property was surveyed by S. Vince Evans, Ohio Registered Surveyor No. 8127, on October 1, 2013.

S. Vince Evans, P. S. 8127

Survey by: S. Vince Evans Surveying S. Vince Evans, P. S. 8127

S. Vince Evans, P. S. 812 64103 Woodgeard Road Creola, Ohio 45622 Phone (740) 380-3884 FAX (740) 596-5831 EVANS 8127 8127 ONAL SURING

APPROVED MATHEMATICALLY
Hocking County Engineer's Office
By: MDate: M. D. 1847. 3

BEING THE TRACT OF LAND LAST TRANSFERRED IN OR572-737 HOCKING COUNTY OFFICIAL RECORDS

SITUATED IN THE SOUTHWEST QUARTER OF SECTION 11, WASHINGTON TOWNSHIP, T-13N, R-17W, HOCKING COUNTY, OHIO CITED BEARINGS ARE BASED ON THE EAST LINE OF THE SOUTHWEST QUARTER OF SECTION 11 AS RUNNING SO0°16'14"W



DESCRIPTION OF 20.2658 ACRES FOR BLACK BIRCH RANCH, LLC

Being the tract of land last transferred in OR572-737 of Hocking County Official Records, situated in the southwest quarter of Section 11, Washington Township, T-13N, R-17W, Hocking County, Ohio, and more particularly described as follows.

Beginning at a 12" diameter Locust post found on the northeast corner of said southwest quarter of Section 11;

Thence with the east line of said quarter section, South 00°16'14" West, and passing through iron pins set at 1.50 feet and 1674.86 feet, going a total distance of of 1689.86' to an iron pin previously set on the centerline of Township Road 297(Huggins Road), at the westerly termination and at the beginning of a private roadway;

Thence with the centerline of a private roadway, the following twenty-two(22), courses:

- 1) South 83°39'28" West, a distance of 168.80 feet to a point;
- 2) South 89°19'18" West, a distance of 86.07 feet to a point;
- 3) North 83°46'38" West, a distance of 74.25 feet to a point;
- 4) North 69°12'15" West, a distance of 50.94 feet to a point;
- 5) North 42°25'27" West, a distance of 50.21 feet to a point;
- 6) North 32°31'32" West, a distance of 69.14 feet to a point;
- 7) North 15°04'46" West, a distance of 58.67 feet to a point; 8) North 02°15'10" East, a distance of 71.13 feet to a point;
- 9) North 09°29'45" East, a distance of 411.80 feet to a point;
- 10) North 17°50'03" East, a distance of 64.02 feet to a point;
- 11) North 06°09'43" East, a distance of 93.78 feet to a point;
- 12) North 01°29'26" East, a distance of 55.50 feet to a point;
- 13) North 15°39'17" West, a distance of 185.32 feet to a point;
- 14) North 24°02'38" West, a distance of 30.19 feet to a point; 15) North 45°54'47" West, a distance of 137.92 feet to a point;
- 16) North 40°12'00" West, a distance of 40.65 feet to a point;
- 17) North 33°41'00" West, a distance of 119.38 feet to a point;
- 18) North 41°49'03" West, a distance of 39.08 feet to a point;
- 19) North 52°52'36" West, a distance of 32.55 feet to a point;
- 20) North 56°42'52" West, a distance of 327.80 feet to a point;
- 21) North 42°40'52" West, a distance of 49.88 feet to a point;
- 22) North 22°07'12" West, a distance of 83.63 feet to a point on the north line of said southwest quarter of Section 11;

Thence leaving said roadway and with said north line, North 86°05'10" East, passing iron pins set at 26.81 feet and 1013.73 feet, going a total distance of 1015.23 feet to the place of beginning, containing 20.2658 acres, more or less and subject to all valid easements.

Cited bearings are based on the east line of the southwest quarter of Section 11 as running South 00°16'14" West.

All iron pins described as being set or previously set are 5/8 inch by 30 inches, with a plastic 1-1/4 inch ID cap stamped "MPB S-6803"

The above description is the result of an actual survey made by Michael P. Berry, Ohio Registered Surveyor P.S. 6803 on May 19, 2016

> OF CHAEL F **BERRY** S-6803 GISTERE

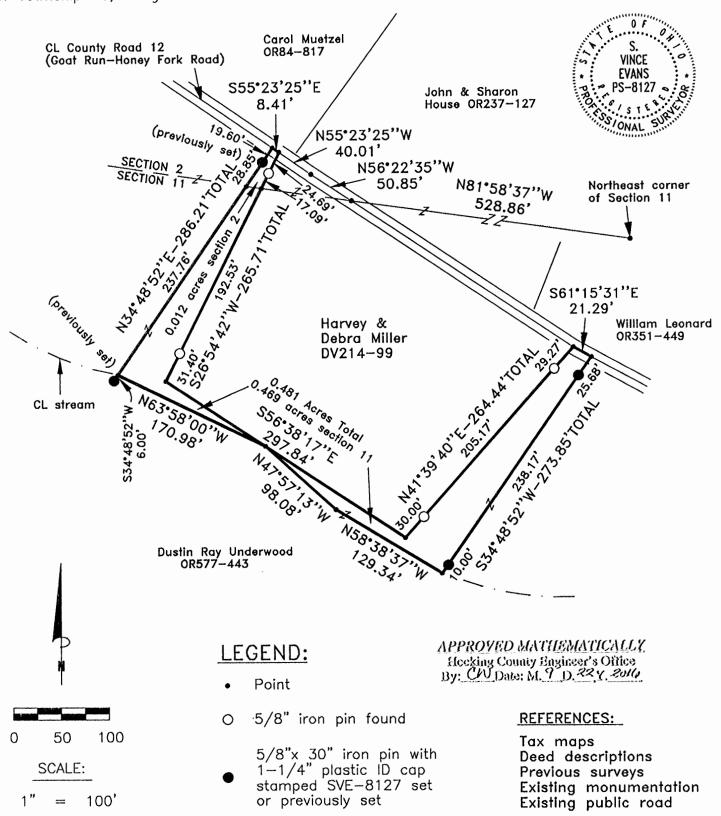
<u>APPROVED MATHEMATICALLY</u> Hocking County Engineer's Office By: 11 Date: M O TO. 24. 16

Michael P. Berry

Ohio Registered Survey P.S. 6803

PLAT OF A 0.481 ACRE TRACT FOR HARVEY MILLER

Situated in Washington Township, Hocking County, Ohio; being part of the Southeast quarter of the Southeast quarter of Section 2, and part of Fractional Lot 1 of Section 11, both of Township 13, Range 17.



REFERENCE BEARING:

The north line of Section 11 as North 81 degrees 58 minutes 37 seconds West. Bearings are based upon an assumed meridian and are to denote angles only. CERTIFICATION:

I hereby certify that an actual survey was made under my supervision of the premises shown hereon on the 14th day of September, 2016 and that the plat is a correct representation of the premises as described by said survey.

SUS Comp Registered Surveyor No. 8127

Survey by:

S. Vince Evans Surveying — S. Vince Evans P.S. 8127 64103 Woodgeard Road, Creola, Ohio 45622 Phone (740) 380—3884 FAX (740) 596—5831

SURVEY DESCRIPTION OF A 0.481ACRE TRACT

Situated in Washington Township, Hocking County, Ohio; being part of the Southeast quarter of the Southeast quarter of Section 2, and part of Fractional Lot 1 of Section 11, both of Township 13, Range 17; and being more particularly described as follows:

Being part of a 7.9572 acre tract and part of a 16.5228 acre tract as described in deed book Volume OR577, Page 443 to Dustin Ray Underwood.

Commencing at a Point at the Northeast corner of Section 11;

Thence with the north line of Section 11, North 81 degrees 58 minutes 37 seconds West a distance of 528.86 feet to a Point in the centerline of County Road 12 (Goat Run-Honey Fork Road);

Thence with the centerline of County Road 12 (Goat Run-Honey Fork Road), North 56 degrees 22 minutes 35 seconds West a distance of 50.85 feet to a Point;

Thence with the centerline of County Road 12 (Goat Run-Honey Fork Road), North 55 degrees 23 minutes 25 seconds West a distance of 40.01 feet to a Point, and being the point of **Beginning** of the tract of land to be described;

Thence leaving the centerline of County Road 12 (Goat Run-Honey Fork Road), South 26 degrees 54 minutes 42 seconds West a distance of 265.71 feet to a Point on the north bank of a stream, passing a 5/8" iron pin found at a distance of 24.69 feet, passing a Point on the north line of Section 11 at a distance of 41.78 feet and passing a 5/8" iron pin found at a distance of 234.31 feet;

Thence South 56 degrees 38 minutes 17 seconds East a distance of 297.84 feet to a Point on the north bank of said stream;

Thence North 41 degrees 39 minutes 40 seconds East a distance of 264.44 feet to a Point in the centerline of County Road 12 (Goat Run-Honey Fork Road), passing a 5/8" iron pins found at a distance of 30.00 feet and 235.17 feet;

Thence with the centerline of said County Road 12 (Goat Run-Honey Fork Road), South 61 degrees 15 minutes 31 seconds East a distance of 21.29 feet to a Point;

Thence leaving centerline of said County Road 12 (Goat Run-Honey Fork Road), South 34 degrees 48 minutes 52 seconds West a distance of 273.85 feet to a Point in the centerline of said stream, passing 5/8" iron pins set at a distance of 25.68 feet and 263.85 feet;

Thence with the centerline of said stream, the following 3 bearings and distances:

- 1) North 58 degrees 38 minutes 37 seconds West a distance of 129.34 feet to a Point;
- 2) North 47 degrees 57 minutes 13 seconds West a distance of 98.08 feet to a Point;
- 3) North 63 degrees 58 minutes 00 seconds West a distance of 170.98 feet to a Point, from which a 5/8" iron pin previously set bears South 34 degrees 48 minutes 52 seconds West a distance of 6.00 feet;

Thence leaving the centerline of said stream, North 34 degrees 48 minutes 52 seconds East a distance of 286.21 feet to a Point in the centerline of County Road 12 (Goat Run-Honey Fork Road), passing a Point on the north line of Section 11 at a distance of 237.76 feet and passing a 5/8" iron pin previously set at a distance of 266.61 feet;

Thence with the centerline of said County Road 12 (Goat Run-Honey Fork Road), South 55 degrees 23 minutes 25 seconds East a distance of 8.41 feet to the point of beginning and containing 0.481 acres (0.012 acres in Section 2 and 0.469 acres in Section 11), more or less, subject to the public easement of said County Road 12 (Goat Run-Honey Fork Road) and any other public or private easements of record.

The above 0.481 acre survey was based upon information obtained from tax maps, deed descriptions, previous surveys, existing monumentation, and an existing public road. The reference bearing for this survey is the north line of Section 11 as North 81 degrees 58 minutes 37 seconds West. Bearings are based upon an assumed meridian and are to denote angles only.

All iron pins set and previously set by this survey are 5/8" by 30" and are capped by a 1-1/4" plastic identification cap stamped "SVE-8127".

The above described property was surveyed by S. Vince Evans, Ohio Registered Surveyor No. 8127, on September 14, 2016.

S. Vince Evans, P. S. 8127

5. Vir luns

Survey by: S. Vince Evans Surveying S. Vince Evans, P. S. 8127 64103 Woodgeard Road

Creola, Ohio 45622 Phone (740) 380-3884 FAX (740) 596-5831

APPROYED MATHEMATICALLY
Hocking County Engineer's Office
By: CW Date: M. 7, D. 22, Y. 2014

VINCE

ONAL

DESTORAN CENTERING OF THE UN-MATCHES SUTINGAL TAIG PART OF THP. RD, 297 (AUXILIES RD.) SITUATED IN THE HELK OF SEE. 10 AND THE NOW/2 OF SEC. 11, T-13U, R-17W, WASHERLETON TWD. HOCK-JUG (0), 0410 LHE COD, SEC. D. (SEC. 3) T-134, 2-17W -(SEC. 2) 390 00 00 W (55cm) 56.48 (SEC. 10) REFERENCES: K. GEOGAN OR. 374, 56,216 COUNTY TAX PLATS SURVEYS OF DECOM DEEDS (AS MORES) LOWER ESPINATED TOURNE VOL. Q', PE.LL からころしん しんしん 463,94 クレング (4) (12) BLACK BIREH RANCH (17) LLC. SE CR. 15.0 Ac. O.R. 554, PE. 496 PRE, 57, 0P1, V. 190, PZ, 3994 (A) (20) BEARTING ARE BASED ON FOUND MON-UMENTATION ON THE MURDY LIVE OF SEC. 10 AS QUALLE 590 00 00 W. BLACK BIRCH RAKEN. APPROYED MATHEMATICALLY 210. (23) Mocking County Engineer's Chica O.R. A76, PG. 541 Dy: WB Das: M.02 D.12, Y. 2019 TWP. RD. 297 & COURSES: B NG AGALE KELL 536° 15 56 E 152.99 53° 44 05 W 69,43' 563°51'ALE 107.81 572'22'53E 1 5 A 36 03 W AT A8 24.81 (d) 1185'A5 10'E 53819 22E 56.43 49.99 1 52 09 35 E 72,05 3 NT1: 37 43 E 134.43 0 = \$8" IRON PEN (FD.) 35.21 (B) 51200 KE DIAI 586°05 217E MAC OF ONLY 565° 17' 25 E 1 52.38 A3 E 168.81 196.54 557°5948E 510°58'02'E 38,77' 107.01 HAEL P.
BERRY
S-6803
SGISTERED.
17, 20 569.07.27E 519°45 24 E 162.38 46.55 574.38 BE 5 14°53 34 E 76.88 34.85' 3 54°58 36"W 215.14" N84'58 33'E 210.00' @ 51°23'58"W 122.00 儿& BL 23E 71.03 PLAT MERICAD FROM SIEVEY MADE DE 17, 2018, BY: -12-19

DESCRIPTION OF HUGGINS RD. CENTERLINE

Being the centerline of the northerly, un-maintained portion of Twp. Rd. 297 (Huggins Rd.) situated in the NE ¼ of Sec. 10, T-13N, R-17W, and in the NW ¼ of Sec. 11, Washington Twp., T-13N, R-17W, Hocking County, Ohio. The centerline of said road is described as follows:

Beginning for reference, at a point on the north line of Sec. 10 from which a 5/8" iron pin found on the NE corner of said section bears N 90 degrees 00' 00" E a distance of 27.75 ft. and being further referenced by an iron pin found which bears S 90 degrees 00' 00" W a distance of 566.48 ft.;

Thence S 0 degrees 00' 00" E a distance of 673.13 ft. to a point in the center of the maintained portion of Twp. Rd. 297, said point being the place of beginning for the road centerline described herein;

Thence with the centerline of an existing roadbed the following twenty four (24) courses:

- 1) S 36 degrees 15' 56" E, passing a point on the west line of Sec. 11 at 63.94 ft. going a total distance of 152.99 ft. to a point;
- 2) S 63 degrees 51' 46" E a distance of 107.81 ft. to a point;
- 3) S 72 degrees 22' 53" E a distance of 24.81 ft. to a point;
- 4) N 85 degrees 45' 10" E a distance of 49.99 ft. to a point;
- 5) N 71 degrees 37' 43" E a distance of 134.43 ft. to a point;
- 6) S 86 degrees 05' 21" E a distance of 35.21 ft. to a point;
- 7) S 65 degrees 17' 25" E a distance of 196.54 ft. to a point;
- 8) S 57 degrees 59' 48" E a distance of 107.01 ft. to a point;
- 9) S 69 degrees 07' 27" E a distance of 46.55 ft. to a 5/8" iron pin found on the east line of the 15.00 Ac. tract described in Deed Vol. 190, Pg. 399 from which a 5/8" iron pin found on the SE corner of said tract bears S 4 degrees 53' 09" W a distance of 304.40 ft.;
- 10) S 74 degrees 38' 18" E a distance of 36.85 ft. to a point;
- 11) N 84 degrees 58' 33" E a distance of 210.00 ft. to a point;
- 12) N 86 degrees 14' 23" E a distance of 71.03 ft. to a point;
- 13) N 63 degrees 49' 46" E a distance of 168.46 ft. to a point;
- 14) S 3 degrees 44' 05" W a distance of 69.43 ft. to a point;
- 15) S 4 degrees 36' 03" W a distance of 47.48 ft. to a point;
- 16) S 38 degrees 19' 28" E a distance of 56.43 ft. to a point;
- 17) S 2 degrees 09' 35" E a distance of 72.05 ft. to a point;
- 18) S 12 degrees 00' 15" E a distance of 101.41 ft. to a point;
- 19) S 2 degrees 38' 43" E a distance of 168.81 ft. to a point;
- 20) S 10 degrees 58' 02" E a distance of 38.77 ft. to a point;
- 21) S 19 degrees 45' 24" E a distance of 162.38 ft. to a point;
- 22) S 14 degrees 53'34" E a distance of 76.88 ft. to a point;
- 23) S 4 degrees 58' 36" W a distance of 215.14 ft. to a point;
- 24) S 1 degrees 23' 58" W a distance of 122.00 ft. to a point 200 ft. southerly of the approximate location of the former residence of James C. Huggins, said point being the point of termination of Huggins Rd. (Twp. Rd. 297) as described in Commissioner's Journal "Q" Pg. 66.

Cited bearings are based on monumentation found on the north line of Sec. 10 as running S 90 degrees 00' 00" W.

The above description is the result of an actual survey made by Michael P. Berry, Ohio Registered Surveyor No. 6803, on Dec. 17, 2018.

APPROVED IMATTEMATICALLY
Social County Engineer's Office
By: WB Onto: M. C2 D. 12 Y. 2019

MICHAEL P.

BERRY
S.6803

S.6803

S.6803