

Being a part of the tract of land that is now or formerly in the name of Carl and Geraldine Horn as recorded in Deed Book 106 at page 638, Hocking County Recorder's Office, said tract being part of the north half of the northeast quarter of Section 21, T13N, R17W, Washington Township, Hocking County, State of Ohio and being more particularly described as follows:

Beginning at a 3/4" iron pipe found on the northeast corner of Section 21;

Thence along the east line of Section 21, South 05 degrees 26 minutes 20 seconds West, passing through a 5/8" iron pin found at 381.40 feet and passing through a 5/8" X 30" iron pin with a plastic identification cap set at 619.38 feet, going a total distance of 669.38 feet to a point in the center of Township Road 291;

Thence leaving the east line of said section and along the center of said road the following three courses:

- 1. South 85 degrees 59 minutes 34 seconds West a distance of 77.57 feet to a point;
- 2. North 87 degrees 09 minutes 12 seconds West a distance of 88.90 feet to a point, and;
- 3. North 81 degrees 17 minutes 50 seconds West a distance of 185.92 feet to a point;

Thence leaving the center of said road, North 05 degrees 26 minutes 20 seconds East, passing through a 5/8" X 30" iron pin with a plastic identification cap set at 50.00 feet, going a total distance of 682.16 feet to a 5/8" X 30" iron pin with a plastic identification cap set on the north line of Section 21;

Thence along the north line of said section, South 83 degrees 28 minutes 52 seconds East a distance of 351.01 feet to the place of beginning, containing 5.510 acres, more or less, and subject to the right of way of Township Road 291 and all easements of record.

All 5/8" X 30" iron pins with plastic identification caps set are stamped "Seymour & Associates".

The bearings used in the above described tract were based on the east line of Section 21 as bearing North 05 degrees 26 minutes 20 seconds East and are for the determination of angles only.

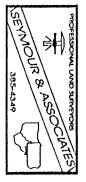
The above described tract was surveyed by George F. Seymour, Ohio Professional Surveyor No. 6044, February 2, 1996.

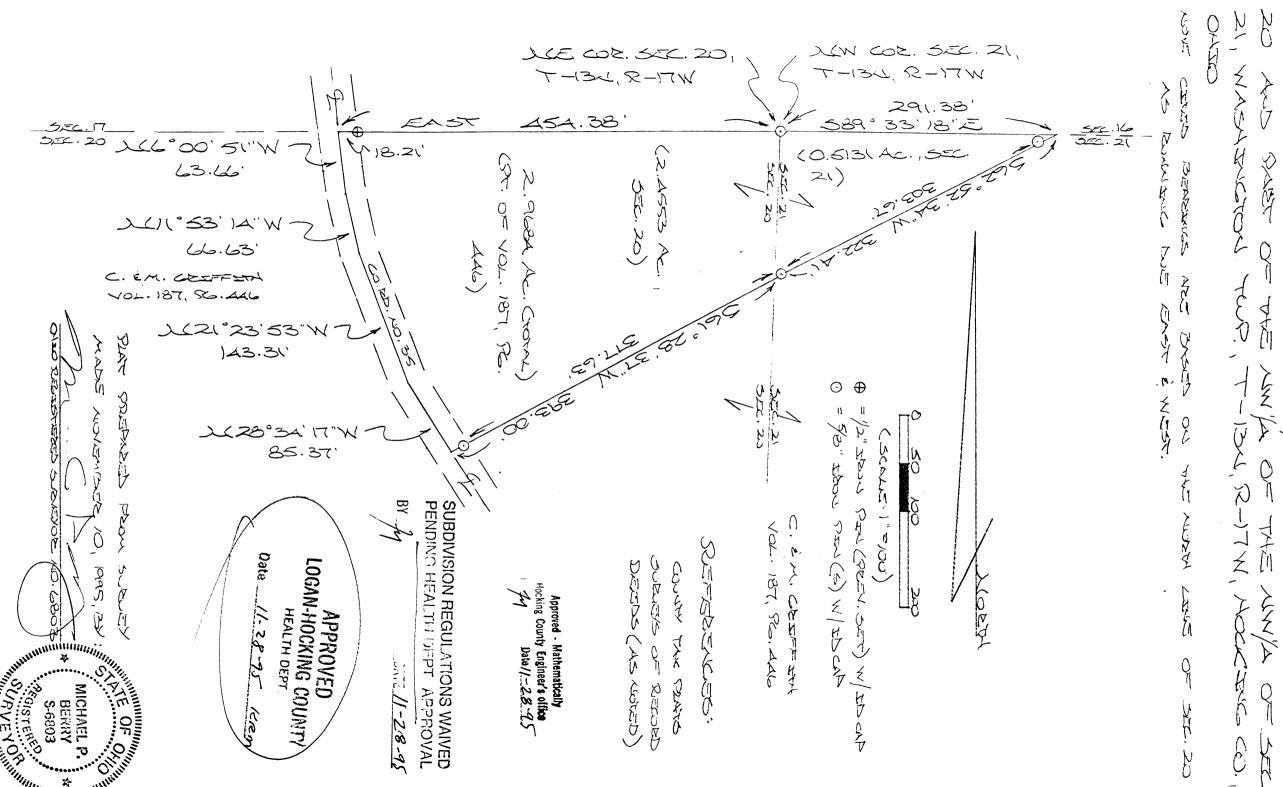
George F. Seymour P.S. #604

Approver Mathematically

and County Engineer's office

FA Date 4-23-95





WELL MASHINGTON ZO #2

DESCRIPTION OF SURVEY FOR MR. & MRS. DAVE STRAWSER

Being a part of a tract of land last transferred in Vol. 187, Pg. 446, Hocking Co. Deed Records, situated in the NE 1/4 of the NE 1/4 of Sec. 20, and in the NW 1/4 of the NW 1/4 of Sec. 21, Washington Twp., T-13N, R-17W, Hocking Co., Ohio, and being more particularly described as follows:

Beginning at an iron pin set on the NW corner of Sec. 21;

Thence, with the north line of said section, S 89 degrees 33' 18" E a distance of 291.38 ft. to a point;

Thence, with a new line, S 62 degrees 52' 34" W, passing an iron pin set at 18.74 ft., going a total distance of 322.41 ft. to an iron pin set;

Thence S 61 degrees 28' 37" W, passing an iron pin set at 377.63 ft., going a total distance of 393.00 ft. to a point in the center of Co. Rd. No. 35;

Thence with the center of said county road the following four (4) courses:

- 1) N 28 degrees 34' 17" W a distance of 85.37 ft. to a point;
- 2) N 21 degrees 23' 53" W a distance of 143.31 ft. to a point;
- 3) N 11 degrees 53' 14" W a distance of 66.63 ft. to a point;
- 4) N 6 degrees 00' 51" W a distance of 63.66 ft. to a point on the north line of Sec. 20;

Thence, with said north line, East, passing an iron pin set at 18.21 ft., going a total distance of 454.38 ft. to the place of beginning, containing 2.4553 acres in Sec. 20, and 0.5131 acres in Sec. 21, making a total of 2.9684 acres, more or less, and being subject to the right-of-way of Co. Rd. No. 35 and all valid easements.

Cited bearings are based on the north line of Sec. 20 as running due East & West.

All iron pins described as being previously set are 1/2" X 30" with an attached plastic identification cap.

All iron pins described as being set are 5/8" X 30" with an attached plastic identification cap.

The above description is the result of an actual survey made by Michael P. Berry, Ohio Registered Surveyor No. 6803, on November 10, 1995.

Approved - Mathematically
Hocking County Engineer's office
By M. Data 11-28-95

SUBDIVISION REGULATIONS WAIVED PENDING HEALTH DEPT. APPROVAL

BY A

DATE 11-28-95

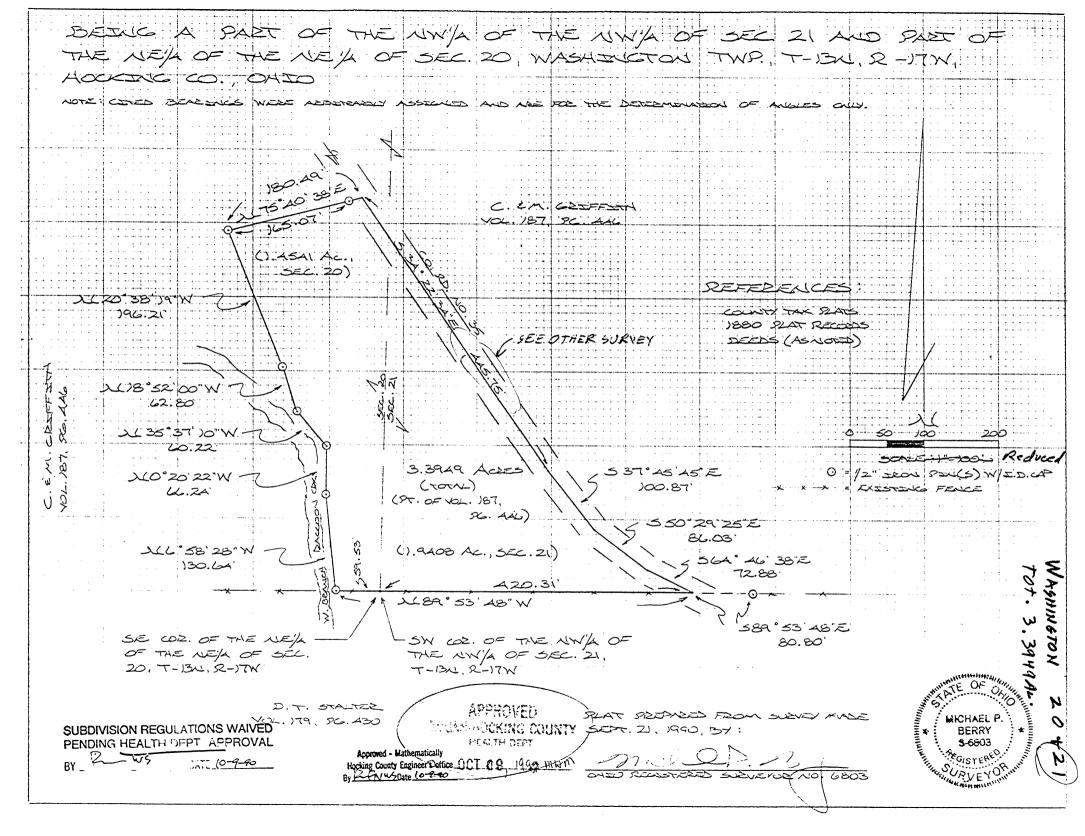
Michael P. Berry

¥6803

APPROVED LOGAN-HOCKING COUNTY

HEALTH DEPT

Date 11-28-95 KRM



(HOUSE TRACT)

Being a part of a tract of land last transferred in Vol. 187, Pg. 446, Hocking Co. Deed Records, situated in the NW4 of the NW4 of Sec. 21, T-13N, R-17W, and in the NE4 of the NE4 of Sec. 20, Washington Twp., T-13N, R-17W, Hocking Co., Ohio, and being more particularly described as follows:

Beginning at the SE corner of said NE% of the NE% of Sec. 20;

Thence, with the south line of said quarter-quarter section, N 89° 53' 48" W a distance of 59.53 ft. to an iron pin set on the easterly bank of the west branch of Raccoon Creek:

Thence with said easterly creek bank the following three (3) courses:

- 1) N 6° 58' 28" W a distance of 130.64 ft. to an iron pin set;
- 2) N 0° 20' 22" W a distance of 66.24 ft. to an iron pin set;
- 3) N 35° 37' 10" W a distance of 60.22 ft. to an iron pin set;

 Thence, with a new line, N 18° 52' 00" W a distance of 62.80 ft. to an iron pin set;

 Thence N 20° 38' 19" W a distance of 196.21 ft. to an iron pin set;

Thence, N 75° 40° 38" E, passing an iron pin set at 165.07 ft., going a total distance of 180.49 ft. to a point in the center of Co. Rd. No. 35;

Thence with the center of said county road the following four (4) courses:

- 1) S 34° 22' 34" E a distance of 445.75 ft. to a point;
- 2) S 37° 45' 45" E a distance of 100.87 ft. to a point;
- 3) S 50° 29' 25" E a distance of 86.03 ft. to a point;
- 4) S 64° 46' 38" E a distance of 72.88 ft. to a point on the south line of said NW4 of the NW4 of Sec. 21, said point being referenced by an iron pin set which bears S 89° 53' 48" E a distance of 80.80 ft.;

Thence, with said south line, N 89° 53' 48" W a distance of 420.31 ft. to the place of beginning, containing 1.4541 acres in Sec. 20 and 1.9408 acres in Sec. 21, making a total of 3.3949 acres, more or less, and being subject to the right-of-way of Co. Rd. No. 35 and all valid easements.

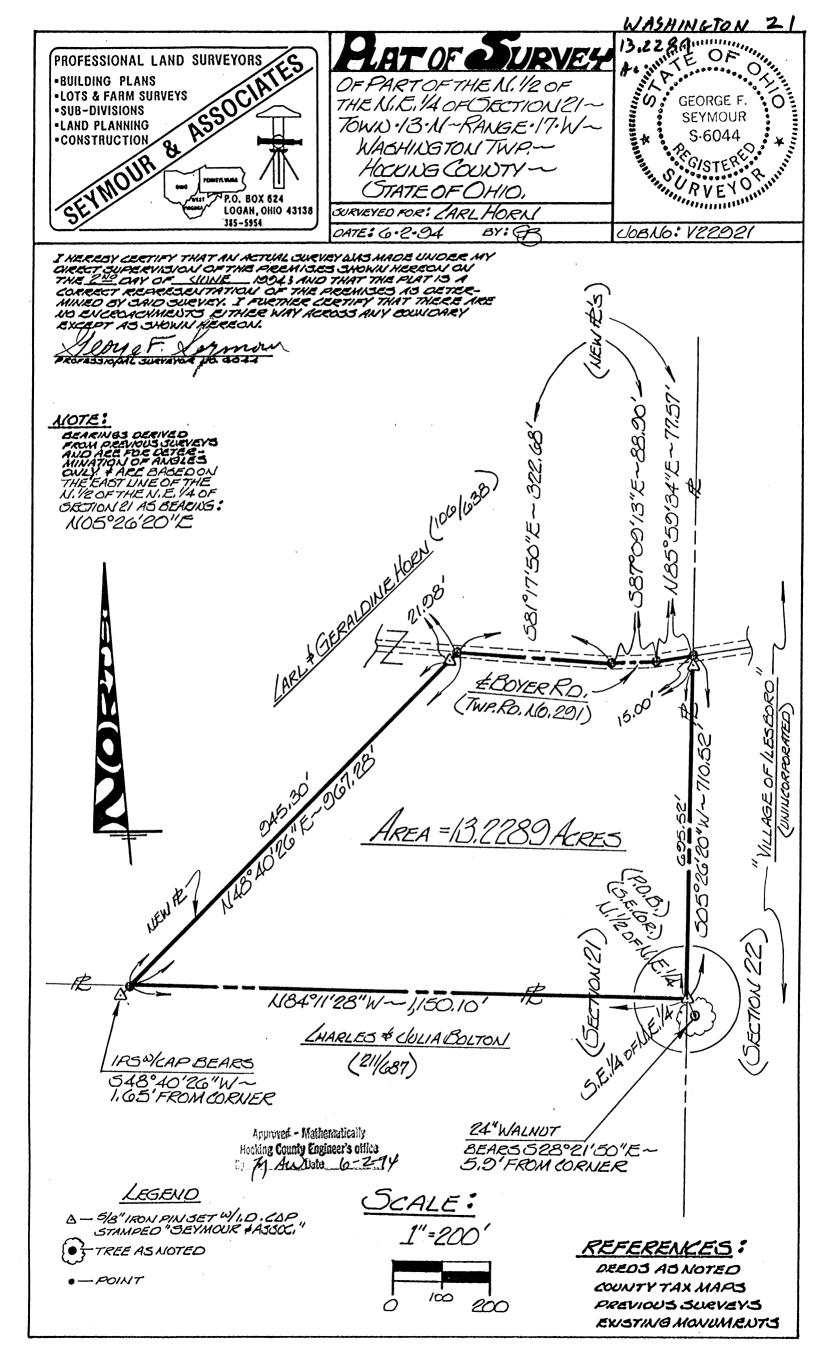
Cited bearings were arbitrarily assigned and are for the determination of angles only. All iron pins described as being set are 1/2" X 30" with an attached plastic identification cap.

The above description is the result of an actual survey made by Michael P. Berry, Ohio Registered Surveyor No. 6803, on Sept. 21, 1990.

Approved - Mathematically
Hocking County Engineer's office
By R FW W Date 6-9-90

fichael P. Berry

SUBDIVISION REGULATIONS WAIVED PENDING HEALTH DEPT APPROVAL
BY YOUNG STEELS TO THE STATE S



Being a part of the tract of land that is now or formerly in the name of Carl and Geraldine Horn as recorded in Deed Book 106 at page 638, Hocking County Recorder's Office, said tract being part of the north half of the northeast quarter of Section 21, T13N, R17W, Washington Township, Hocking County, State of Ohio and being more particularly described as follows:

Beginning at a 5/8" iron pin with a plastic identification cap set on the southeast corner of the northeast quarter of Section 21 and the grantor's southeast corner, said iron pin being referenced by a 24" Walnut Tree which bears South 28 degrees 21 minutes 50 seconds East a distance of 5.9 feet;

Thence leaving the east line of Section 21 and along the grantor's south line, North 84 degrees 11 minutes 28 seconds West a distance of 1150.10 feet to a point from which a 5/8" iron pin with a plastic identification cap set for reference bears, South 48 degrees 40 minutes 26 seconds West a distance of 1.65 feet;

Thence leaving the grantor's south line and with a new line through the grantor's land, North 48 degrees 40 minutes 26 seconds East, passing through a 5/8" iron pin with a plastic identification cap set at 945.30 feet, going a total distance of 967.28 feet to a point in the center of Township Road No. 291;

Thence continuing with a new line along the center of Township Road No. 291 the following three courses:


- South 81 degrees 17 minutes 50 seconds East a distance of
- 322.68 feet to a point; South 87 degrees 09 minutes 13 seconds East a distance of 88.90 feet to a point, and;
- North 85 degrees 59 minutes 34 seconds East a distance of [3] 77.57 feet to a point on the grantor's east line and the east line of Section 21;

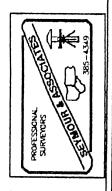
Thence leaving the center of said road and along the east line of Section 21 and the grantor's east line, South 05 degrees 26 minutes 20 seconds West, passing through a 5/8" iron pin with a plastic identification cap set at 15.00 feet, going a total distance of 710.52 feet to the place of beginning, containing 13.2289 acres, more or less, and subject to the right of way of Township Road No. 291 and all easements of record.

All 5/8" iron pins with plastic identification caps set are stamped "Seymour & Associates".

The bearings used in the above described tract were based on the east line of the north half of the northeast quarter of Section 21 as bearing North 05 degrees 26 minutes 20 seconds East and are for the determination of angles only.

The above described tract was surveyed by George F. Seymour, Ohio Professional Surveyor No. 6044, June 2, 1994.





Notes to Surveys in Sec 21. TP 13 R 17.

Regiming of A Stone original time to B. Stone voin 3.45 there to C. Stone NG: ft B. Nalmet 12.8 n. 2. pt.

Stone to D. a Stone of N. C. Con Sec N 63. ft from D E. Stone affle tree 12 8 49. 8 10.9 ft

Scorting the fragging is a true copy of the Survey made by me chang 12:18.95 for a f. Emerines

Efth Short duft Fell Mekey 8 It. Co 6

Surveys in Sec 21 TP 13 R 17

65

FROM RECORD

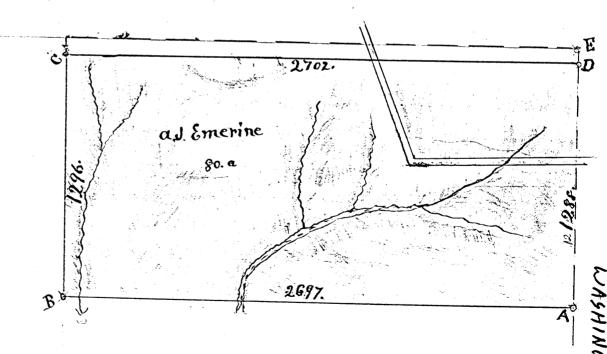
OF SURVEYS BOOK

#1 PAGE 64+65

HOCKING COUNTY

ENGINEERS

OFFICE



North Line Primmer Track Corner Post @ NE corner ¿stoke 5 Section 21 N 84°22'W 390.07' 1.469 Acres 307.151 5 86°08'E Stake -500.

DATE 20UNTY ENGINEER'S OFFICE

Ronald M. Sharrett, RE. 27005, Roy Surv. #5167

PRIMMER TRACT
Section 21, T-13-N, R-17-W

Washington Twp, Hocking County, O
Surveyed by: Ronald M. Sharrett #516.
July 3, 1978 Scale: 1" = 50"

WASh. 21

OWNED BY JAMES PRIMMER

Situated in the Township of Washington, County of Hocking, and State of Ohio, further being a part of the Southwest Quarter of the Southwest Quarter a part of an 80 Acre Tract of land owned by James Primmer and Pauline Primmer as recorded in Mortgage Deed Volume 104, Page 94, as follows:

Beginning at an old corner post at the Northeast corner of the Southwest Quarter of the Southwest Quarter of said Section 21; Thence with the North line of said Quarter-Quarter Section line, also 390.07 feet to a post; Thence with a new line S 16059' E a distance of 0 203.505 feet to a stake; Thence with another new line S 8608' E a distance of 307.15 feet to a stake; Thence with the East line of said Quarter-Quarter Section N 7010'30" E a dsitance of 178.45 feet to the place of beginning, containing 1.469 Acres, more or less, and subject to all legal highways, rights-of-way and easements of record,

APPROVED
HOSKING COUNTY ENGINEER'S OFFICE

Ronald M. Sharrett, Reg. Surv. #5167

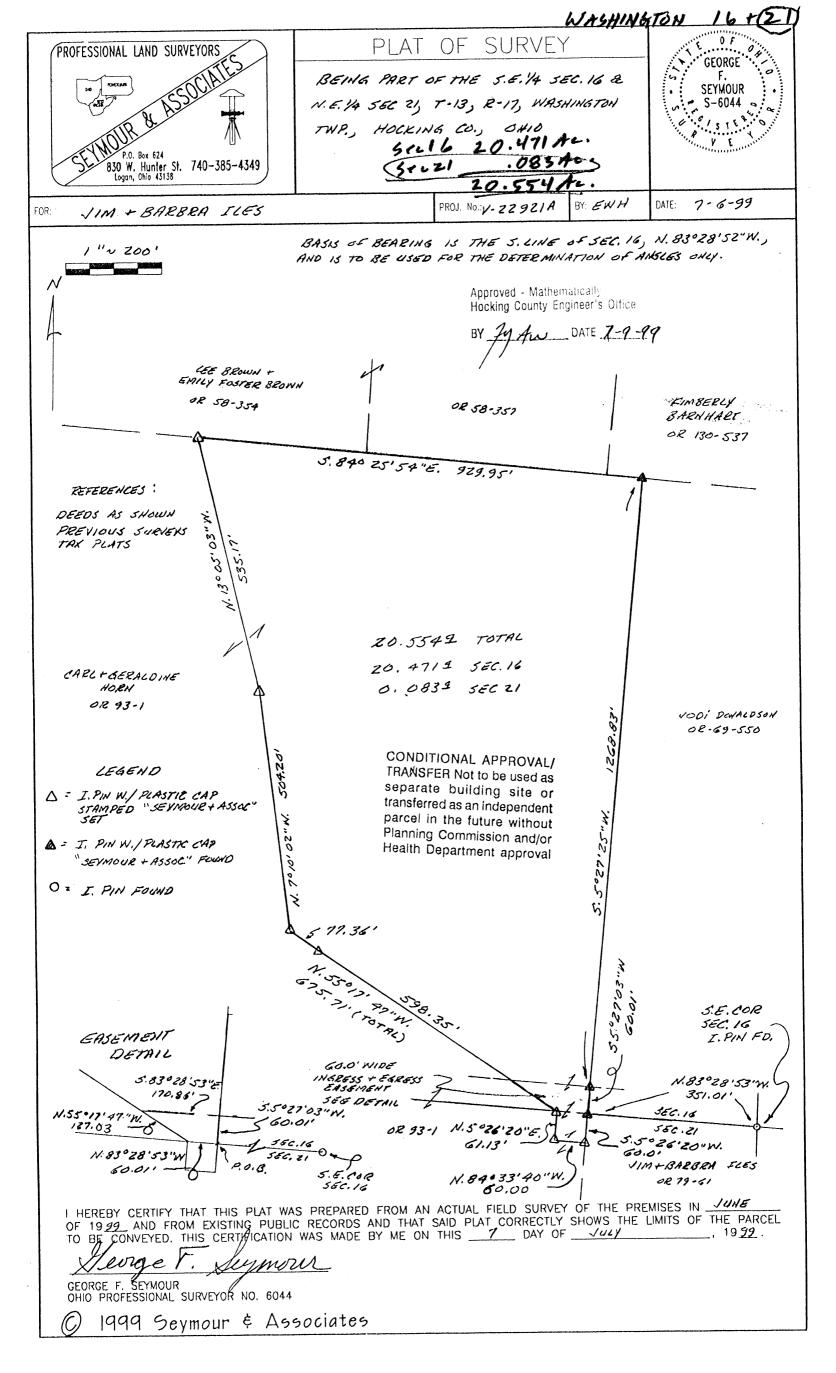


EXHIBIT "A"

Being a part of the tract of land that is now or formerly in the name of Carl and Geraldine Horn as recorded in Official Record 93 at page 1, Hocking County Recorder's Office, said tract being part of the southeast quarter of Section 16, and the northeast quarter of Section 21, T13N, R17W, Washington Township, Hocking County, State of Ohio, and being more particularly described as follows:

Beginning at a 5/8" X 30" iron pin with a plastic identification cap found on the south line of Section 16 on the grantor's east line from which an iron pin found on the southeast corner of Section 16, T13N, R17W, bears South 83 degrees 28 minutes 53 seconds East a distance of 351.01 feet;

Thence along the grantor's east line, South 05 degrees 26 minutes 20 seconds West a distance of 60.00 feet to a 5/8" X 30" iron pin with a plastic identification cap set;

Thence leaving the grantor's line and with a new line through the grantor's land, the following five courses:

- 1. North 84 degrees 33 minutes 40 seconds West a distance of 60.00 feet to a 5/8" X 30" iron pin with a plastic identification cap set;
- 2. North 05 degrees 26 minutes 20 seconds East a distance of 61.13 feet to a 5/8" X 30" iron pin with a plastic identification cap set on the section line between Sections 16 and 21;
- 3. Thence North 55 degrees 17 minutes 47 seconds West passing through a 5/8" X 30" iron pin with a plastic identification cap set at 598.35 feet going a total distance of 675.71 feet to a 5/8" X 30" iron pin with a plastic identification cap set;
- 4. North 07 degrees 10 minutes 02 seconds West a distance of 504.20 feet to a 5/8" X 30" iron pin with a plastic identification cap set, and;
- 5. North 13 degrees 05 minutes 03 seconds West a distance of 535.17 feet to a 5/8" X 30" iron pin with a plastic identification cap set on the grantor's north line;

Thence along the grantor's north line, South 84 degrees 25 minutes 54 seconds East a distance of 929.95 feet to a 5/8" X 30" iron pin with a plastic identification cap found;

Thence South 05 degrees 27 minutes 25 seconds West a distance of 1,268.83 feet to a 5/8" X 30" iron pin with a plastic identification cap found;

Thence South 05 degrees 27 minutes 03 seconds West a distance of 60.01 feet to the principal point of beginning containing 0.083 acres, more or less, in Section 21 and 20.471 acres, more or less, in Section 16, making a total of 20.554 acres, more or less, and subject to all easements of record.

Approved - Mathematically Hocking County Engineer's Office

BY MEN DATE 7-1299

CONDITIONAL APPROVAL/ TRANSFER Not to be used as separate building site or transferred as an independent parcel in the future without Planning Commission and/or Health Department approval

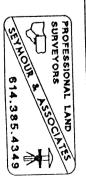


EXHIBIT "A"

The above described tract is subject to a 60.00 foot wide ingress-egress easement being retained by the grantor herein, and being more particularly described as follows:

Beginning at an iron pin found on the east line of the above described tract, from which a 5/8" X 30" iron pin with a plastic identification cap found on the southeast corner of Section 16, bears South 83 degrees 28 minutes 53 seconds East a distance of 351.01 feet;

Thence along the south line of Section 16, North 83 degrees 28 minutes 53 seconds West a distance of 60.01 feet to a 5/8" X 30" iron pin with a plastic identification cap set;

Thence leaving the south line of Section 16 and along the southerly line of the above described tract, North 55 degrees 17 minutes 47 seconds West a distance of 127.03 feet to a point;

Thence leaving said southerly line, South 83 degrees 28 minutes 53 seconds East a distance of 170.86 feet to a 5/8" X 30" iron pin with a plastic identification cap found on the east line of the above described tract;

Thence along the east line of the above described tract, South 05 degrees 27 minutes 03 seconds West a distance of 60.01 feet to the point of beginning;

All 5/8" X 30" iron pins with plastic identification caps set and found are stamped "Seymour & Associates".

The bearings used in the above described tract were based on the south line of Section 16 as bearing, North 83 degrees 28 minutes 52 seconds West and are for the determination of angles only.

The above described tract was surveyed by George F. Seymour, Ohio Professional Surveyor No. 6044, in July, 1999.

Approved -- Mathematically Hocking County Engineer's Office
BY MFN DATE 7-12-99



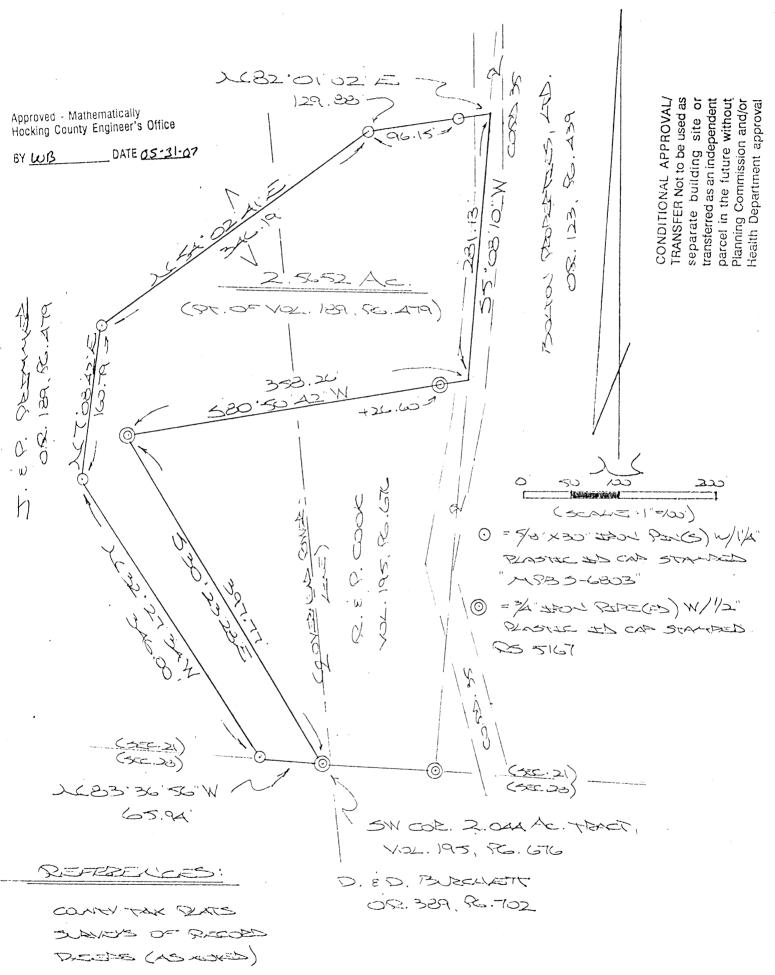
Sec. 21

BETHS A PART OF THE SW/4 OF THE SW/4

OF SEC. 21 WASHERSTON TUP., T-13M, Q-17W, 2.5652 Ac.

HOCKENG CO., ONTO

MORE CURED PERSONELLE SE PRODE OU A PROPERS SUND AND ARE FOR



TRAT PROMOBER FED WORLD TANT.

23, 2007, 13%: (C5-3, 00) OUND PEREZEA DENDO (803)

DESCRIPTION OF SURVEY FOR MR. & MRS. RICK COOK

Being a part of a tract of land described in Vol. 189, Pg. 479, Hocking Co. Deed Records, situated in the SW ¼ of the SW ¼ of Sec. 21, Washington Twp., T-13N, R-17W, Hocking Co., Ohio, and being more particularly described as follows:

Beginning at an iron pipe found on the SW corner of the 2.044 Ac. tract described in Vol. 195, Pg. 676;

Thence, with the south line of Sec. 21, N 83 degrees 36' 56" W a distance of 65.94 ft. to an iron pin set;

Thence with new lines the following four (4) courses:

- 1) N 32 degrees 27' 34" W a distance of 346.00 ft. to an iron pin set;
- 2) N 7 degrees 08' 42" E a distance of 160.79 ft. to an iron pin set;
- 3) N 54 degrees 02' 41" E a distance of 346.19 ft. to an iron pin set;
- 4) N 82 degrees 01' 02" E, passing an iron pin set at 96.15 ft., going a total distance of 129.88 ft. to a point on the east line of the SW 1/4 of the SW 1/4:

Thence, with said east line and within the right-of-way of Co. Rd. 35, S 5 degrees 08' 10" W a distance of 281.13 ft. to a point;

Thence with the north and west lines of the previously cited 2.044 Ac. tract the following two (2) courses:

- 1) S 80 degrees 50' 42" W, passing an iron pipe found at 26.60 ft., going a total distance of 358.26 ft. to an iron pipe found;
- 2) S 30 degrees 23' 28" E a distance of 397.77 ft. to the place of beginning, containing 2.5652 acres, more or less, and being subject to the right-of-way of Co. Rd. 35 and all valid easements.

Cited bearings are based on a previous survey and are for the determination of angles only.

All iron pins described as being set are 5/8" X 30" with a 1 $\frac{1}{4}$ " plastic I.D. cap stamped "M.P.B. S-6803".

All iron pipes described as being found are 3/4" with a 1/2" I.D. cap stamped "R.S. 5167".

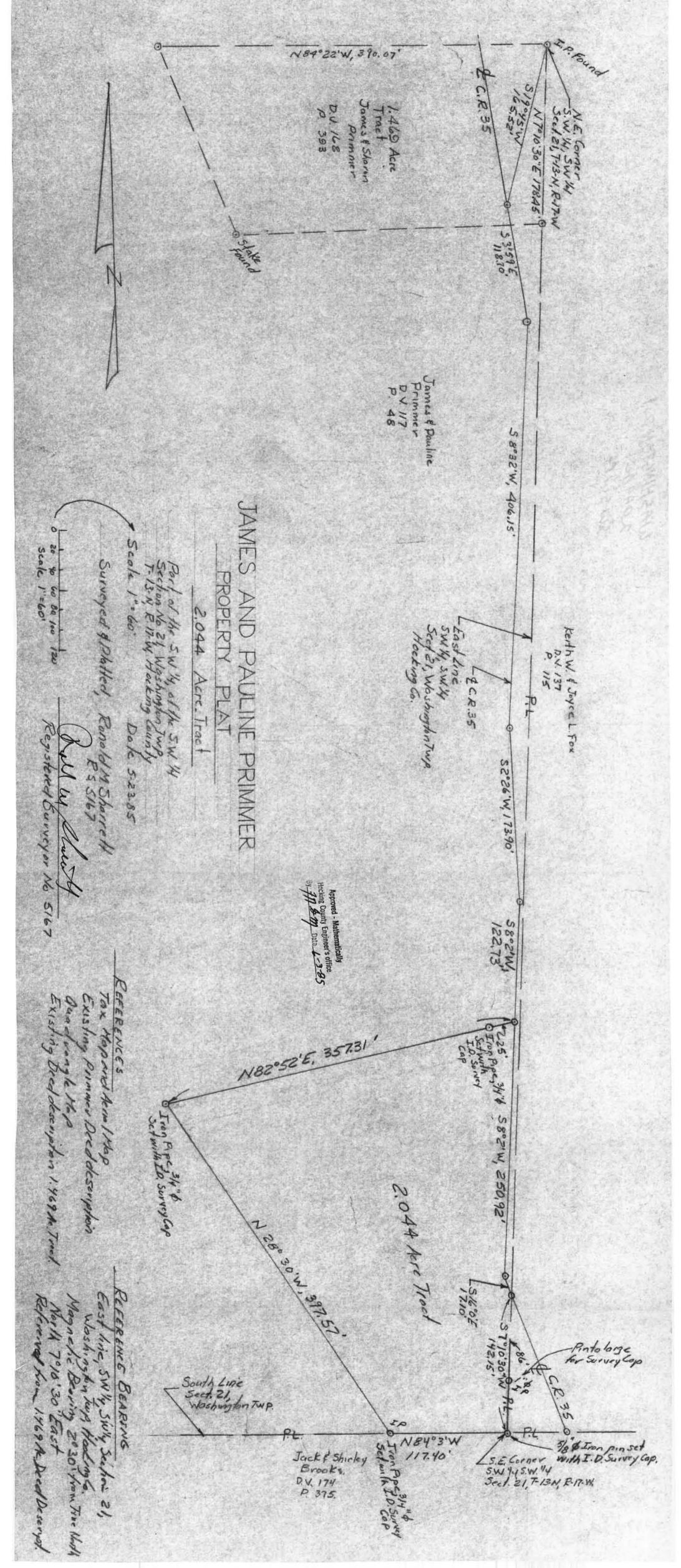
The above description is the result of an actual survey made by Michael P. Berry, Ohio Registered Surveyor No. 6803, on May 23, 2007.

Approved Mathematically Hocking County Engineer's Office

BY <u>WB</u> DATE <u>OS-31-</u>07

CONDITIONAL APPROVAL/ TRANSFER Not to be used as separate building site or transferred as an independent parcel in the future without Planning Commission and/or Health Department approval Michael P. Berry #6803

JOHN PAUL MC GARVEY 3.66 AA 863 W G. NO. 30 SCALE |"=50" 3.61.10.05 M ET AL V129 10382 "LESBORO_CEOMS PAULS POND 490.01' \$ 1° 57'01" E PART LOT I 3.12 ac. 540.42' W"88°40'56'W SECTION 21 SECTION 28 has bun corrected



Approved - Mathematically
Hocking County Engineer's offic
By 11211 0-6-3-85

**BHCalth Dept.
Approval On Back

2.044 Acre Tract of Land To Be Conveyed By James & Pauline Primmer

Situated in the Township of Washington, County of Hocking, State of Ohio and being a part of the Southwest Quarter of the Southwest Quarter of Section No. 21, T-13-N, R-17-W, and further being a part of a 38.531 acre tract of land as recorded in Deed Volume 117, Page 48, Hocking County Deeds Records and being more particularly described as follows:

Commencing at a found iron pin, being the Northeast corner of the Southwest Quarter of the Southwest Quarter of said Section; thence S 19° 45' W, a distance of 165.52 feet to a point in the center of County Road No. 35; thence with the center of said County Road the following four lines having bearings and distances of

- S 3° 59' E, 118.70 feet to a point,
- S 8° 32' W, 406.15 feet to a point,
- S 2° 26' W, 173.90 feet to a point, and
- S 8° 2' W, 122.73 feet to a point being the place of beginning for this conveyance; thence continuing with the center of said County Road the following two lines having bearings and distances of
 - S 8° 2' W, 250.92 feet to a point and

S 16° 0' E, 17.10 feet to a point in the East line of the Southwest Quarter of the Southwest Quarter; thence with said East line S 7° 10' 30" W, 142.15 feet to a 5/8" diameter iron pin set in the South line of Section No. 21; thence with said South line N 84° 3' W, 117.40 feet to a 3/4" diameter iron pipe set; thence with a new line through the tract of which this is a part, N 28° 30' W, 397.57 feet to a 3/4" diameter iron pipe set; thence with another new line through the tract of which this is a part, N 82° 52' E, 357.31 feet to the place of beginning, passing a 3/4" diameter iron pipe set at 332.31 feet containing 2.044 acres more or less and subject to all legal rights of ways and easements.

This survey was based upon information obtained from tax maps, existing deed descriptions, existing monumentation and topographic and aerial maps. The reference bearing for this survey is the East line of the Southwest Quarter of the Southwest Quarter, Section 21, Washington Township, Hocking County as North 7° 10' 30" East, magnetic bearing. Survey corner iron pin and iron pipes including reference iron pipe are capped with plastic antification cap. The above described property was surveyed by Ronald M. Sharrett, Ohio Registered Surveyor No. 5167, on May 23, 1985.

(SEA 1)

office

Situated in the Township of Washington, County of Hocking, State of Ohio and being a part of the Southwest Quarter of the Southwest Quarter of Section No. 21, T-13-N, R-17-W, and further being a part of a 38.531 acre tract of land as recorded in Deed Volume 117, Page 48, Hocking County Deeds Records and being more particularly described as follows:

Commencing at an iron pin, being the Northeast corner of the Southwest Quarter of the Southwest Quarter of said Section; thence \$ 19° 45' W, a distance of 165/52 feet to a point in the center of County Road No. 35; thence with the center of said County Road the following four lines having bearings and distances of

S 3°/59' E, 118.70 feet to a point,

S.8° 32' W, 406.15 feet to a point,

8 2° 26' W, 173.90 feet to a point, and

S 8° 2' W, 122.73 feet to a point being the place of beginning for this conveyance; thence continuing with the center of said County Road the following two lines having bearings and distances of

S 8° 2' W, 250.92 feet to a point and

of the Southwest Quarter; thence with said East line S 7° 10′ 30″ W, 142.15 feet to an iron pin in the South line of Section No. 21; thence with said South line N 84° 3′ W, 117.40 feet to an iron pin; thence with a new line through the tract of which this is a part, N 28° 30′ W, 397.57 feet to an iron pin; thence with another new line through the tract of which this is a part, N 82° 52′ E, 357.31 feet to the place of beginning, passing an iron pin at 332.31 feet containing 2.044 acres more or less and subject to all legal rights of ways and easements.

Basis of Bearings Refs

IP? Found or set

IF set -ID. caps But Show Show S. 5167

LOGAN-HOCKING COUNTY Before Changes

HEALTH DEPT.

Before Changes

HEALTH DEPT.

HEALTH DEPT.

Date 10 ay 29 1985

Approval

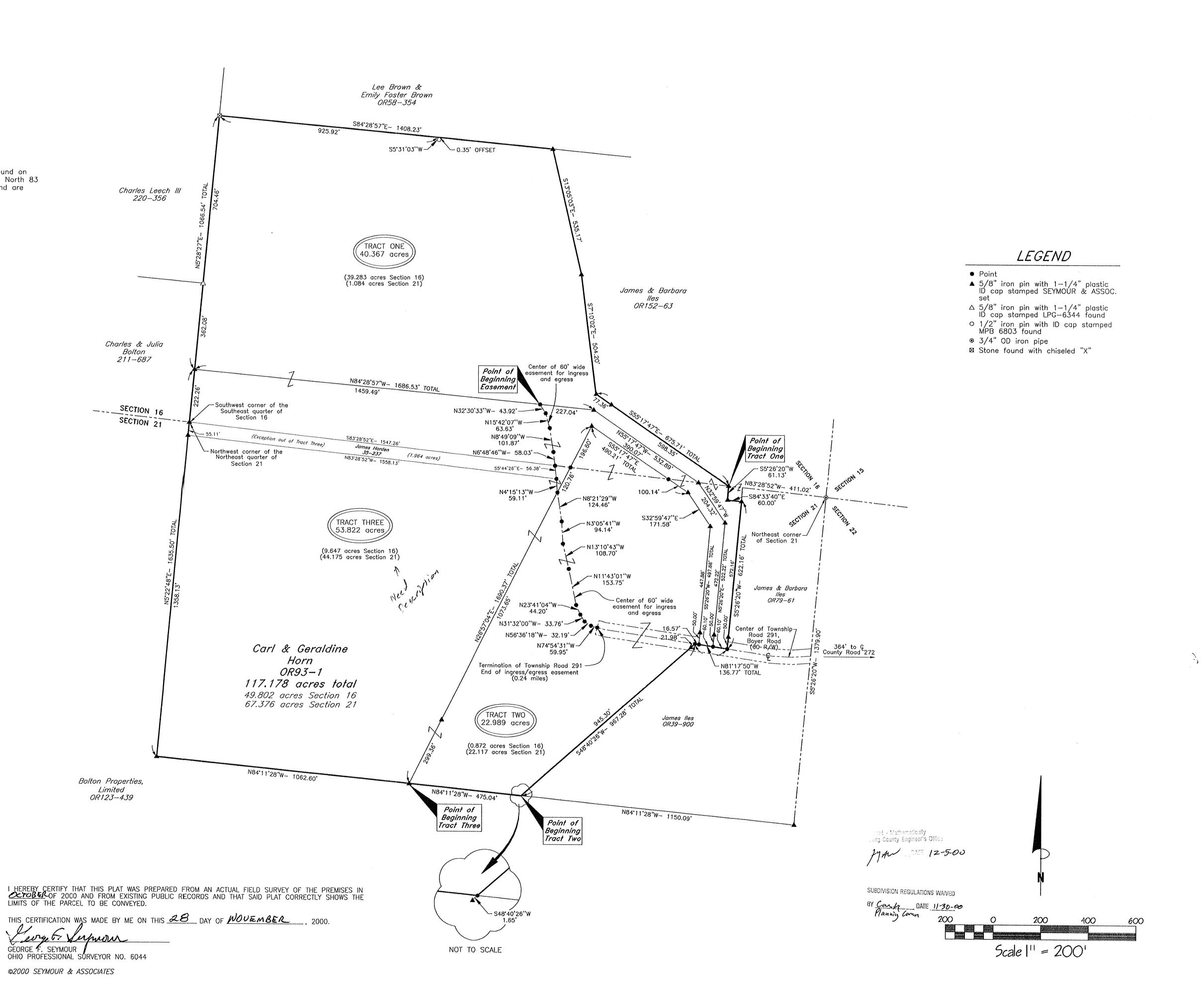
BASIS OF BEARINGS:

Bearings derived from monumentation found on the South line of Section 16 as bearing North 83 degrees 28 minutes 52 seconds West and are for the determination of angles only.

REFERENCES:

County tax maps

Deeds as noted Previous surveys



C: \PROJECTS\SEYMOUR\SURVEY\V16001 Fri Dec 01 14; 23; 57 2000 RAC

SHEET 1

Washir Sectio

Situated quarter

Northeast T-13-N,

the 16,

art of ection

EXHIBIT "A" 40.367 ACRE TRACT

Being a part of the tract of land that is now or formerly in the name of Carl and Geraldine Horn as recorded in Official Record 93 at page 1, Hocking County Recorder's Office, said tract being situated in the Southeast quarter of Section 16, and the Northeast quarter of Section 21, T13N, R17W, Washington Township, Hocking County, State of Ohio, and being more particularly described as follows:

Beginning at a 5/8" X 30" iron pin with a plastic identification cap set on the North line of Section 21 from which a 3/4" iron pipe found on the Northeast corner of Section 21 bears, South 83 degrees 28 minutes 52 seconds East a distance of 411.02 feet;

Thence South 05 degrees 26 minutes 20 seconds West a distance of 61.13 feet to a 5/8" X 30" iron pin with a plastic identification cap set;

Thence South 84 degrees 33 minutes 40 seconds East a distance of 60.00 feet to a 5/8" X 30" iron pin with a plastic identification cap set;

Thence South 05 degrees 26 minutes 20 seconds West, passing through a 5/8" X 30" iron pin with a plastic identification cap set at 572.16 feet, going a total distance of 622.16 feet to a point in the center of Boyer Road, Township Road 291;

Thence along the center of Township Road 291, North 81 degrees 17 minutes 50 seconds West a distance of 60.10 feet to a point;

Thence leaving the center of Township Road 291, North 05 degrees 26 minutes 20 seconds East, passing through a 5/8" X 30" iron pin with a plastic identification cap set at 50.00 feet, going a total distance of 522.22 feet to a 5/8" X 30" iron pin with a plastic identification cap set;

Thence North 32 degrees 59 minutes 47 seconds West a distance of 204.32 feet to a 5/8" X 30" iron pin with a plastic identification cap set on the South line of Section 16;

Thence North 55 degrees 17 minutes 47 seconds West a distance of 532.89 feet to a 5/8" X 30" iron pin with a plastic identification cap set;

Thence North 84 degrees 28 minutes 57 seconds West a distance of 1,686.53 feet to a 5/8" X 30" iron pin with a plastic identification cap set on the grantor's West line;

Thence along the grantor's West line, North 05 degrees 28 minutes 27 seconds East, passing through a 5/8" iron pin with a 1 1/4" plastic identification cap stamped "Gerstner-6344" found at 362.08 feet, going a total distance of 1,066.54 feet to a stone with a chiseled "X" found on the grantor's Northwest corner;

Thence along the grantor's North line, South 84 degrees 28 minutes 57 seconds East, passing through a point at 925.92 feet, from which an iron pin with a plastic identification cap stamped "MPB-6803" found bears, South 05 degrees 31 minutes 03 seconds West a distance of 0.35 feet, going a total distance of 1,408.23 feet to a 5/8" X 30" iron pin with a plastic identification cap set on the Northwest corner of a tract as recorded in Official Record 152 at page 63;



EXHIBIT "A" 40.367 ACRE TRACT

Thence along the West line of the tract as recorded in Official Record 152 at page 63, the following three courses:

- 1. South 13 degrees 05 minutes 03 seconds East a distance of 535.17 feet to a 5/8" X 30" iron pin with a plastic identification cap set;
- 2. South 07 degrees 10 minutes 02 seconds East a distance of 504.20 feet to a 5/8" X 30" iron pin with a plastic identification cap set, and;
- 3. South 55 degrees 17 minutes 47 seconds East, passing through a 5/8" X 30" iron pin with a plastic identification cap set at 77.36 feet, going a total distance of 675.71 feet to the point of beginning containing 1.084 acres in Section 21 and 39.283 acres in Section 16, making a total of 40.367 acres, more or less, and subject to the right-of-way of Township Road 291 and all easements of record.

Included with the above described tract is a 60.00 foot wide easement for ingress and egress being more particularly described as follows:

Beginning at a point on the South line of the above described 40.367 acre tract, from which the Southwest corner of the above described 40.367 acre tract bears, North 84 degrees 28 minutes 57 seconds West a distance of 1,459.49 feet;

Thence along the center of the 60.00 foot wide, ingress-egress easement, the following fourteen courses:

- 1. South 32 degrees 30 minutes 33 seconds East a distance of 43.92 feet to a point;
- 2. South 15 degrees 42 minutes 07 seconds East a distance of 63.63 feet to a point;
- 3. South 08 degrees 49 minutes 09 seconds East a distance of 101.87 feet to a point;
- 4. South 06 degrees 48 minutes 46 seconds East a distance of 58.03 feet to a point;
- 5. South 05 degrees 44 minutes 26 seconds East a distance of 56.38 feet to a point;
- 6. South 04 degrees 15 minutes 13 seconds East a distance of 59.11 feet to a point;
- 7. South 08 degrees 21 minutes 29 seconds East a distance of 124.46 feet to a point;
- 8. South 03 degrees 05 minutes 41 seconds East a distance of 94.14 feet to a point;
- 9. South 13 degrees 10 minutes 43 seconds East a distance of 108.70 feet to a point;
- 10. South 11 degrees 43 minutes 01 second East a distance of 153.75 feet to a point;
- 11. South 23 degrees 41 minutes 04 seconds East a distance of 44.20 feet to a point;
- 12. South 31 degrees 32 minutes 00 seconds East a distance of 33.76 feet to a point;
- 13. South 56 degrees 36 minutes 18 seconds East a distance of 32.19 feet to a point, and;
- 14. South 74 degrees 54 minutes 31 seconds East a distance of 59.95 feet to a point in the termination of Township Road 291, said point being 0.24 mile West of the centerline of County Road 272;

All 5/8" X 30" iron pins with plastic identification caps set are stamped "Seymour & Associates".

The bearings used in the above described tract were based on the South line of Section 16 as bearing, North 83 degrees 28 minutes 52 seconds West and are for the determination of angles only.

The above described tract was surveyed by George F. Seymour, Ohio Professional Surveyor No. 6044, in October of 2000.

oved - Mathematically outling County Engineer's Office

SUBDIVISION REGULATIONS WAIVED

BY Councy DATE 11-30-00

DATE 12-5-00



EXHIBIT "A" 22.989 ACRE TRACT

Being a part of the tract of land that is now or formerly in the name of Carl and Geraldine Horn as recorded in Official Record 93 at page 1, Hocking County Recorder's Office, said tract being situated in the Southeast quarter of Section 16, and the Northeast quarter of Section 21, T13N, R17W, Washington Township, Hocking County, State of Ohio, and being more particularly described as follows:

Beginning, for reference, at a 3/4" iron pipe found on the Northeast corner of Section 21;

Thence along the East line of Section 21, South 05 degrees 26 minutes 20 seconds West a distance of 1,379.90 feet to a 5/8" X 30" iron pin with a plastic identification cap set;

Thence North 84 degrees 11 minutes 28 seconds West a distance of 1,150.09 feet to a point being the principle place of beginning of the tract herein described, from which a 5/8" X 30" iron pin with a plastic identification cap set bears, South 48 degrees 40 minutes 26 seconds West a distance of 1.65 feet;

Thence along the grantor's South line, North 84 degrees 11 minutes 28 seconds West a distance of 475.04 feet to a 5/8" X 30" iron pin with a plastic identification cap set;

Thence leaving the grantor's South line, North 26 degrees 57 minutes 04 seconds East, passing through a 5/8" X 30" iron pin with a plastic identification cap set at 299.36 feet, crossing the section line into Section 16 at 1,493.77 feet, going a total distance of 1,690.37 feet to a 5/8" X 30" iron pin with a plastic identification cap set;

Thence South 55 degrees 17 minutes 47 seconds East, crossing the section line into Section 21 at 390.07 feet, going a total distance of 490.21 feet to a 5/8" X 30" iron pin with a plastic identification cap set;

Thence South 32 degrees 59 minutes 47 seconds East a distance of 171.58 feet to a 5/8" X 30" iron pin with a plastic identification cap set;

Thence South 05 degrees 26 minutes 20 seconds West, passing through a 5/8" X 30" iron pin with a plastic identification cap set at 447.88 feet, going a total distance of 497.88 feet to a point in the centerline of Boyer Road, Township Road 291;

Thence along the center of Township Road 291, North 81 degrees 17 minutes 50 seconds West a distance of 16.57 feet to a point;

Thence leaving the center of Township Road 291, South 48 degrees 40 minutes 26 seconds West, passing through a 5/8" X 30" iron pin with a plastic identification cap set at 21.98 feet, going a total distance of 967.28 feet to the principle place of beginning containing 0.872 acres in Section 16 and 22.117 acres in Section 21, making a total of 22.989 acres, more or less, and subject to the right-of-way of Township Road 291 and all easements of record.

The above described tract is subject to a 60.00 foot wide easement being more particularly described as follows:

Beginning at a point on the West line of the above described 22.989 acres, from which the Northwest corner of said 22.989 acres bears, North 26 degrees 57 minutes 04 seconds East a distance of 317.36 feet;



EXHIBIT "A" 22.989 ACRE TRACT

Thence along the center of the 60.00 foot wide, ingress-egress easement, the following eight courses:

- 1. South 08 degrees 21 minutes 29 seconds East a distance of 124.46 feet to a point;
- 2. South 03 degrees 05 minutes 41 seconds East a distance of 94.14 feet to a point;
- 3. South 13 degrees 10 minutes 43 seconds East a distance of 108.70 feet to a point;
- 4. South 11 degrees 43 minutes 01 second East a distance of 153.75 feet to a point;
- 5. South 23 degrees 41 minutes 04 seconds East a distance of 44.20 feet to a point;
- 6. South 31 degrees 32 minutes 00 seconds East a distance of 33.76 feet to a point;
- 7. South 56 degrees 36 minutes 18 seconds East a distance of 32.19 feet to a point, and;
- 8. South 74 degrees 54 minutes 31 seconds East a distance of 59.95 feet to a point at the termination of Boyer Road, Township Road 291, said point being 0.24 miles West of the centerline of County Road 272;

All 5/8" X 30" iron pins with plastic identification caps set and found are stamped "Seymour & Associates".

The bearings used in the above described tract were based on the south line of Section 16 as bearing, North 83 degrees 28 minutes 52 seconds West and are for the determination of angles only.

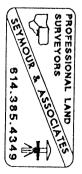
The above described tract was surveyed by George F. Seymour, Ohio Professional Surveyor No. 6044, in October of 2000.

nocking County Engineer's Office

S DATE 11-30-00

SUBDIVISION REGULATIONS WAIVED

Plausky Comm.



BETHE A PART OF THE NINA OF THE NINA OF SEC. 21, WASHINGTON TWP., AND PART OF THE NEXA OF THE NEXA OF SEC. 20, WASHINGTON TWP., T-13H, R-17W, HOCKING CO., OHTO

NOTE CITED BEARINGS WERE ARBETRARDY ASSESSED AND ARE FOR THE DEFENDING OF ANGLES ONLY.

THE COR. SEC. 20, NOW COR. SEC. 21. THE COR. OF THE NING J-13N, 52-17W T-13N, 52-17W 9 OF THE NINA OF SEC. 1 LEAST 454.38 SEC. 20 \$ 18.21 1347.91 XL6 00 51"W. ALIC 53 JAW 7 63.66 66.63 . (5.2539 Ac., JL21" 23' 53' W" SEC. 20) TRACT A 143.31 26.6695 ACRES NNT (St. OF VOL. 187, FC. ALL) XL28"34 MW 7 254.44 (21.4156 Ac., SEC. 21) 1630:52 14 W Z 396. 8A TRACT B SCALE 1"= 200" 0 = 1/2" SEON PSU(S) W/50 CAP C. EM. CRIFFERM 18.6281 ACRES 0 = 39 SME MASK(5) VOL. 187, 96. 4AL CPT. OF VOL. 187, 96, 446) MA F EXISTING FENCE A = WOODEN COPUER DOST (FD.) 0.0294 AC. SEC. 20 X 34 22 34 W 18. 5987 Ac. SEC. 21 / AA3.35 SEE OTHER SURVEY X 37" A5 A5" W 100.87 2664° 46 38 W JL50° 29 25 W 72.68 2689°53 48 W SE COR. OF THE NW /4 OF THE NW'LL OF SEC. D. STALTER VOL. 179, PG. 430 REFERENCES. COUNTY THE SLATS 1880 PLAT RECUEDS DEEDS (AS NOTES)

> Hocking County Engineer's office By Frust Date 10-4-90

SLAT SPEDARED FROM DURIES MADE SEPT. AS 1990, BY:

ONSO RECESTED SURVEYOR KO 6803



DESCRIPTION OF SURVEY FOR MR. & MRS. CLIFFORD GRIFFITH

TRACT "A"

Being a part of a tract of land last transferred in Vol. 187, Pg. 446, Hocking Co. Deed Records, situated in the NW% of the NW% of Sec. 21, T-13N, R-17W, and in the NE% of the NE% of Sec. 20, Washington Twp., T-13N, R-17W, Hocking Co., Ohio, and being more particularly described as follows:

Beginning at a spike nail set on the NW corner of said Sec. 21;

Thence, with the north line of said section, S 89° 33' 18" E a distance of 1347.91 ft. to an iron pin set on the NE corner of said NW4 of the NW4 of Sec. 21:

Thence, with the east line of said quarter-quarter section, S 1° 06' 59" W a distance of 674.49 ft. to an iron pin set;

Thence, with a new line, East a distance of 1096.56 ft. to an iron pin set;

Thence S 64° 23' 00" W, passing an iron pin set at 307.76 ft., going a total distance of 326.65 ft. to a point in the center of Co. Rd. No. 35;

Thence with the center of said county road the following five (5) courses:

- 1) N 30° 52' 14" W a distance of 396.89 ft. to a point;
- 2) N 28° 34' 17" W a distance of 254.44 ft. to a point;
- 3) N 21° 23' 53" W a distance of 143.31 ft. to a point;
- 4) N 11° 53' 14" W a distance of 66.63 ft. to a point;
- 5) N $6^{\rm o}$ 00° 51" W a distance of 63.66 ft. to a point on the north line of said Sec. 20;

Thence, with said north line, East, passing an iron pin set at 18.21 ft., going a total distance of 454.38 ft. to the place of beginning, containing 5.2539 acres in Sec. 20 and 21.4156 acres in Sec. 21, making a total of 26.6695 acres, more or less, and being subject to the right-of-way of Co. Rd. No. 35 and all valid easements.

Cited bearings were arbitrarily assigned and are for the determination of angles only.

All iron pins described as being set are $1/2" \times 30"$ with an attached plastic identification cap.

The above description is the result of an actual survey made by Michael P. Berry, Ohio Registered Surveyor No. 6803, on Sept. 4, 1990.

Approved - Mathematically
Hocking County Engineer's office
By HW W Date 10 9 90

Michael P. Berry

DESCRIPTION OF SURVEY FOR MR, & MRS, CLIFFORD GRIFFITH

TRACT "B"

Being a part of a tract of land last transferred in Vol. 187, Pg. 446, Hocking Co. Deed Records, situated in the NW¼ of the NW¼ of Sec. 21, T-13N, R-17W, and in the NE¼ of the NE¼ of Sec. 20, Washington Twp., T-13N, R-17W, Hocking Co., Ohio, and being more particularly described as follows:

Beginning at the SE corner of said NW4 of the NW4 of Sec. 21;

Thence, with the south line of said quarter-quarter section, N 89° 53' 48" W, passing an iron pin set at 852.76 ft., going a total distance of 933.56 ft. to a point in the center of Co. Rd. No. 35;

Thence with the center of said county road the following four (4) courses:

- 1) N 64° 46' 38" W a distance of 72.88 ft. to a point;
- 2) N 50° 29' 25" W a distance of 86.03 ft. to a point;
- 3) N 37⁰ 45' 45" W a distance of 100.87 ft. to a point;
- 4) N 34° 22' 34'' W a distance of 443.35 ft. to a point;

Thence, leaving said road and with a new line, N 64° 23' 00" E, passing an iron pin set at 18.89 ft., going a total distance of 326.65 ft. to an iron pin set;

Thence East a distance of 1096.56 ft. to an iron pin set on the east line of said NW $\frac{1}{2}$ of the NW $\frac{1}{2}$ of Sec. 21;

Thence, with said east line, S 1° 06' 59" W, passing a wooden corner post found at 663.06 ft., going a total distance of 674.49 ft. to the place of beginning, containing 0.0294 acres in Sec. 20 and 18.5987 acres in Sec. 21, making a total of 18.6281 acres, more or less, and being subject to the right-of-way of Co. Rd. No. 35.

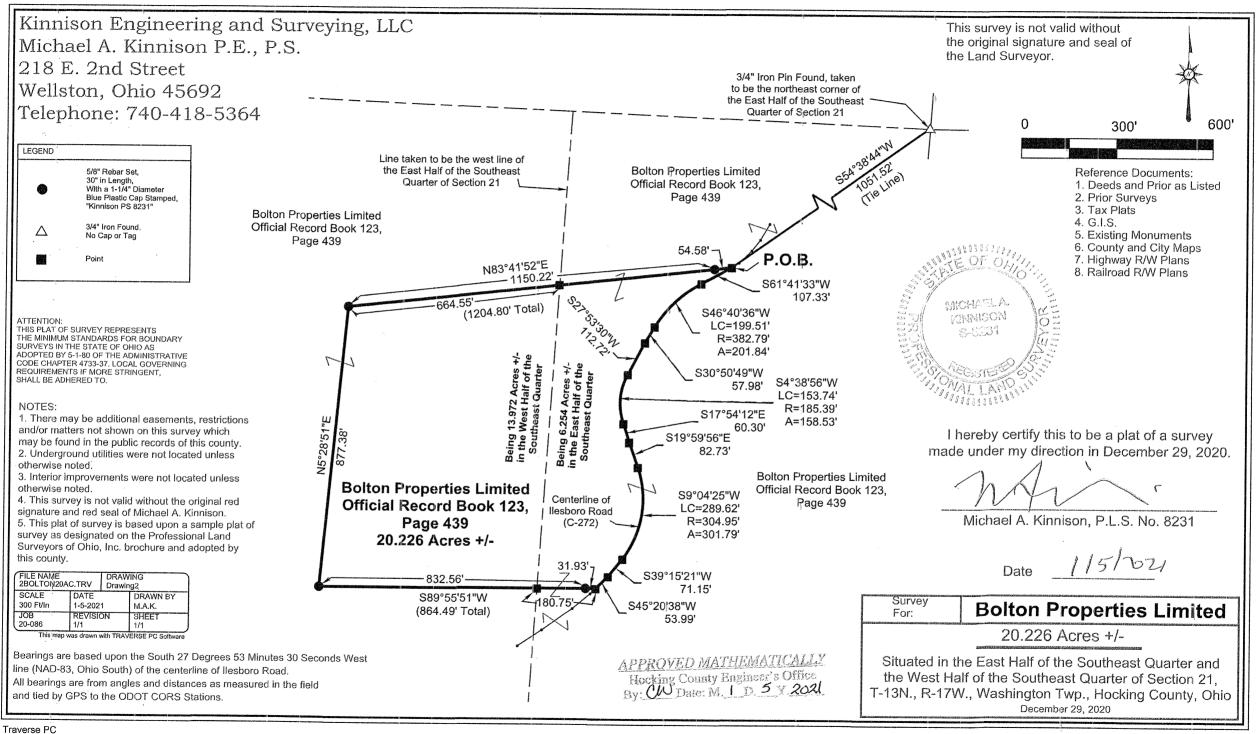
Cited bearings were arbitrarilyassigned and are for the determination of angles only.

All iron pins described as being set are 1/2" X 30" with an attached plastic identification cap.

The above description is the result of an actual survey made by Michael P. Berry, Ohio Registered Surveyor No. 6803, on Sept 4, 1990.

Approved - Mathematically
Hocking County Engineer's office
By April 99 Date 10-9-90

Michael P. Berry



Survey for Bolton Properties Limited 20.226 Acres more or less

Situated in the State of Ohio, County of Hocking, Township of Washington, being in the East Half of the Southeast Quarter and the West Half of the Southeast Quarter of Section 21, Township 13N., Range 17W. and being a part of the original tracts as transferred to Bolton Properties Limited and recorded in Official Record Book 123, Page 439 and being bounded and described as follows:

Beginning at a 3/4" iron pin found (no cap or tag), taken to be the northeast corner of said East Half of the Southeast Quarter of Section 21;

thence, South 54 degrees 38 minutes 44 seconds West a distance of 1051.52 feet to a point in the centerline of Ilesboro Road (C-272) and being the principle **Point of Beginning** of this survey;

thence with the centerline of said Ilesboro Road, being a division line through said tracts that this survey is a part for the next 10 calls:

- 1. South 61 degrees 41 minutes 33 seconds West a distance of 107.33 feet to a point; thence
- 2. With a curve to the left, having a radius of 382.79 feet, an arc length of 201.84 feet, a long chord bearing of South 46 degrees 40 minutes 36 seconds West and a long chord distance of 199.51 feet to a point; thence
- 3. South 30 degrees 50 minutes 49 seconds West a distance of 57.98 feet to a point; thence
- 4. South 27 degrees 53 minutes 30 seconds West a distance of 112.72 feet to a point; thence
- 5. With a curve to the left, having a radius of 185.39 feet, an arc length of 158.53 feet, a long chord bearing of South 4 degrees 38 minutes 56 seconds West and a long chord distance of 153.74 feet to a point; thence
- 6. South 17 degrees 54 minutes 12 seconds East a distance of 60.30 feet to a point; thence
- 7. South 19 degrees 59 minutes 56 seconds East a distance of 82.73 feet to a point; thence
- 8. With a curve to the right, having a radius of 304.95 feet, an arc length of 301.79 feet, a long chord bearing of South 9 degrees 4 minutes 25 seconds West and a long chord distance of 289.62 feet to a point; thence
- 9. South 39 degrees 15 minutes 21 seconds West a distance of 71.15 feet to a point; thence
- 10. South 45 degrees 20 minutes 38 seconds West a distance of 53.99 feet to a point;

thence leaving the centerline of said Ilesboro Road and continuing with a division line through said tracts that this survey is a part for the next 3 calls:

- 1. South 89 degrees 55 minutes 51 seconds West a distance of 864.49 feet to an iron pin set, passing an iron pin set at a distance of 31.93 feet and passing a point taken to be in the west line of said East Half of the Southeast Quarter at a distance of 180.75 feet; thence
- 2. North 5 degrees 28 minutes 51 seconds East a distance of 877.38 feet to an iron pin set; thence

3. North 83 degrees 41 minutes 52 seconds East a distance of 1204.80 feet to the **Point of Beginning** and containing 20.226 acres more or less, being 6.254 acres more or less in the East Half of the Southeast Quarter of Section 21 and being 13.972 acres more or less in the West Half of the Southeast Quarter of Section 21, passing an iron pin set at a distance of 1150.22 feet and passing a point taken to be in the west line of said East Half of the Southeast Quarter at a distance of 664.55 feet and being and subject to all legal rights-of way, restrictions, reservations, zoning and easements of record.

All iron pins set are 5/8" steel rebar, 30 inches in length with a 1-1/4" diameter blue plastic cap stamped "Kinnison PS 8231".

All Deed Volumes and Official Record Books are referenced to the Hocking County Recorder's Office.

Bearings are based upon the South 27 degrees 53 minutes 30 seconds West line (NAD-83, Ohio South) of the centerline of Ilesboro Road. All other bearings are from angles and distances as measured in the field and tied by GPS to the ODOT CORS stations.

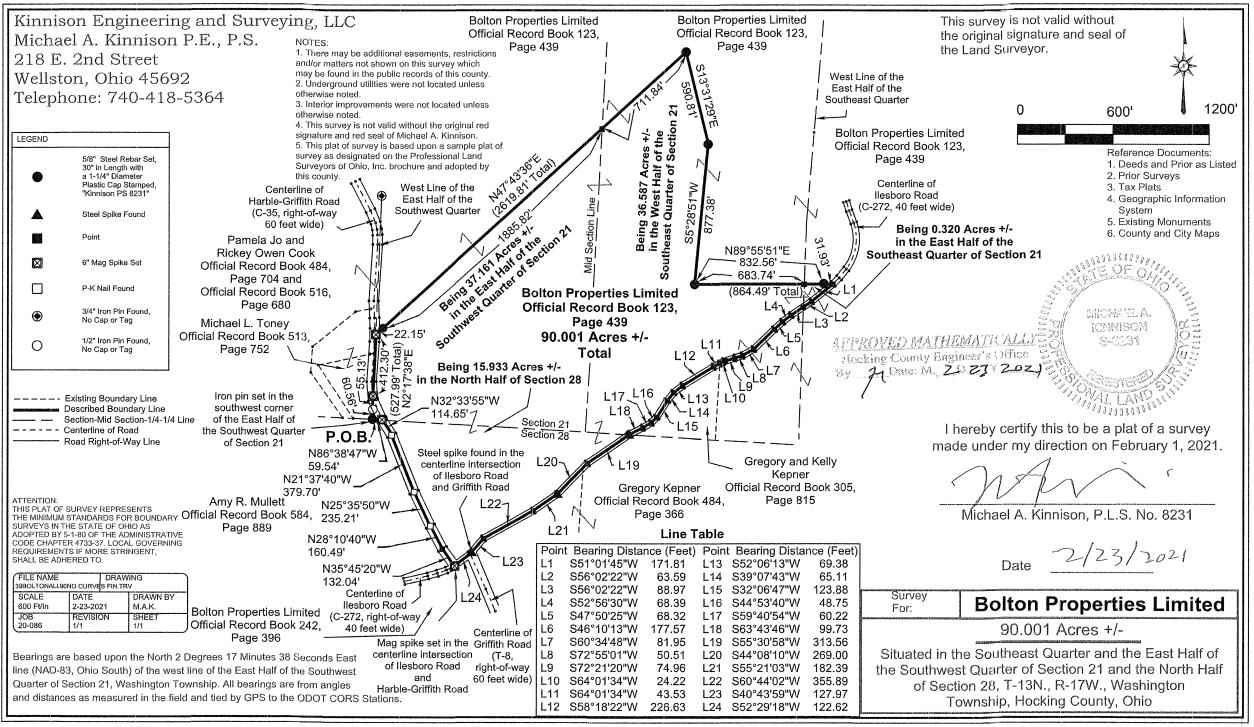
A survey of this property was completed on December 29, 2020 under the supervision of Michael A. Kinnison, Engineer and Surveyor, 218 E. 2nd Street, Wellston, Ohio. Registered Surveyor Number 8231.

APPROVED MATHEMATICALLY
Hocking County Engineer's Office
By: CW Date: M. 1 D. 5 Y. 2021

SIND OF OHIO

Michael A. Kinnison, P.L.S. No. 8231

Date



Survey for Bolton Properties Limited 90.001 Acres more or less

Situated in the State of Ohio, County of Hocking, Township of Washington, being in the Southeast Quarter and the East Half of the Southwest Quarter of Section 21 and the North Half of Section 28, Township 13N., Range 17W. and being a part of the original tracts as transferred to Bolton Properties Limited and recorded in Official Record Book 123, Page 439 and being bounded and described as follows:

Beginning at an iron pin set at the southwest corner of said East Half of the Southwest Quarter of Section 21, being the southeasterly corner of a tract as conveyed to Michael L. Toney and recorded in Official Record Book 513, Page 752, being in the northerly line of a tract as conveyed to Amy R. Mullett and recorded in Official Record Book 584, Page 889 and being the principle **Point of Beginning** of this survey;

thence with the west line of said East Half of the Southwest Quarter of Section 21, being the easterly line of said tract as conveyed to Michael L. Toney and continuing with a line being the easterly line of a tract as conveyed to Pamela Jo and Rickey Owen Cook and recorded in Official Record Book 484, Page 704 and Official Record Book 516, Page 680, North 2 degrees 17 minutes 38 seconds East a distance of 527.99 feet to a 6" mag spike set in Harble-Griffith Road (C-35, right-of-way 60 feet wide), being in the west line of said East Half of the Southwest Quarter of Section 21, being in the easterly line of said tract as conveyed to Pamela Jo and Rickey Owen Cook, passing a ½" iron pin found (no cap or tag) at a distance of 60.56 feet and passing a 6" mag spike set in the centerline of said Harble-Griffith Road at a distance of 115.69 feet;

thence leaving the west line of said East Half of the Southwest Quarter of Section 21 and said Harble-Griffith Road and with a division line through said tracts that this survey is a part for the next 4 calls:

- 1. North 47 degrees 43 minutes 36 seconds East a distance of 2619.81 feet to an iron pin set, passing an iron pin set at a distance of 22.15 feet and passing a point in the north-south mid section line at a distance of 1907.97 feet; thence
- 2. South 13 degrees 31 minutes 29 seconds East a distance of 590.81 feet to an iron pin set; thence
- 3. South 5 degrees 28 minutes 51 seconds West a distance of 877.38 feet to an iron pin set; thence
- 4. North 89 degrees 55 minutes 51 seconds East a distance of 864.49 feet to point in the centerline of Ilesboro Road (C-272, right-of-way 40 feet wide), passing an iron pin set at a distance of 832.56 feet, passing a point in the west line of the East Half of the Southeast Quarter of Section 21, being the east line of the West Half of the Southeast Quarter of Section 21 at a distance of 683.74 feet;

thence with the centerline of said Ilesboro Road and continuing with a division line through said tracts that this survey is a part for the next 10 calls:

1. South 51 degrees 1 minutes 45 seconds West a distance of 171.81 feet to a point; thence

- 2. South 56 degrees 2 minutes 22 seconds West a distance of 63.59 feet to a point, being in the west line of said East Half of the Southeast Quarter of Section 21, being in the east line of said West Half of the Southeast Quarter of Section 21; thence
- 3. South 56 degrees 2 minutes 22 seconds West a distance of 88.97 feet to a point; thence
- 4. South 52 degrees 56 minutes 30 seconds West a distance of 68.39 feet to a point; thence
- 5. South 47 degrees 50 minutes 25 seconds West a distance of 68.32 feet to a point; thence
- 6. South 46 degrees 10 minutes 13 seconds West a distance of 177.57 feet to a point; thence
- 7. South 60 degrees 34 minutes 48 seconds West a distance of 81.95 feet to a point; thence
- 8. South 72 degrees 55 minutes 1 seconds West a distance of 50.51 feet to a point; thence
- 9. South 72 degrees 21 minutes 20 seconds West a distance of 74.96 feet to a point; thence
- 10. South 64 degrees 1 minutes 34 seconds West a distance of 24.22 feet to a point, being the northeasterly corner of a tract as conveyed to Gregory and Kelly Kepner and recorded in Official Record Book 305, Page 815;

thence continuing with the centerline of said Ilesboro Road, being the westerly line of said tract as conveyed to Gregory and Kelly Kepner for the next 8 calls:

- 1. South 64 degrees 1 minutes 34 seconds West a distance of 43.53 feet to a point; thence
- 2. South 58 degrees 18 minutes 22 seconds West a distance of 226.63 feet to a point; thence
- 3. South 52 degrees 6 minutes 13 seconds West a distance of 69.38 feet to a point; thence
- 4. South 39 degrees 7 minutes 43 seconds West a distance of 65.11 feet to a point; thence
- 5. South 32 degrees 6 minutes 47 seconds West a distance of 123.88 feet to a point; thence
- 6. South 44 degrees 53 minutes 44 seconds West a distance of 48.75 feet to a point; thence
- 7. South 59 degrees 40 minutes 54 seconds West a distance of 60.22 feet to a point; thence
- 8. South 63 degrees 43 minutes 46 seconds West a distance of 99.73 feet to a steel spike found in the south line of said West Half of the Southeast Quarter of Section 21, being in the north line of said North Half of Section 28, being the southwesterly corner of said tract as conveyed to Gregory and Kelly Kepner, being the northwesterly corner of a tract as conveyed to Gregory Kepner and recorded in Official Record Book 484, Page 366;

thence leaving the south line of said West Half of the Southeast Quarter of Section 21, being the north line of said North Half of Section 28 and continuing with the centerline of said Ilesboro Road, being the westerly line of said tract as conveyed to Gregory Kepner for the next 5 calls:

- 1. South 55 degrees 30 minutes 58 seconds West a distance of 313.56 feet to a point; thence
- 2. South 44 degrees 8 minutes 10 seconds West a distance of 269.00 feet to a steel spike found; thence

- 3. South 55 degrees 21 minutes 3 seconds West a distance of 182.39 feet to a point; thence
- 4. South 60 degrees 44 minutes 2 seconds West a distance of 355.89 feet to a point; thence
- 5. South 40 degrees 43 minutes 59 seconds West a distance of 127.97 feet to a steel spike found in the centerline intersection of said Ilesboro Road and Griffith Road (T-8, right-of-way 60 feet wide), being the southwesterly corner of said tract as conveyed to Gregory Kepner, being the northeasterly corner of a tract as conveyed to Bolton Properties Limited and recorded in Official Record Book 242, Page 396;

thence continuing with the centerline of said Ilesboro Road, being the northerly line of said tract as conveyed to Bolton Properties Limited, South 52 degrees 29 minutes 18 seconds West a distance of 122.62 feet to a 6" mag spike set in the centerline intersection of said Ilesboro Road and Harble-Griffith Road, being in the northerly line of said tract as conveyed to Bolton Properties Limited, being the southeasterly corner of said tract as conveyed to Amy R. Mullett;

thence with the centerline of said Harble-Griffith Road (C-35, right-of-way 60 feet wide), being the easterly line of said tract as conveyed to Amy R. Mullett for the next 5 calls:

- 1. North 35 degrees 45 minutes 20 seconds West a distance of 132.04 feet to a point; thence
- 2. North 28 degrees 10 minutes 40 seconds West a distance of 160.49 feet to a P-K nail found; thence
- 3. North 25 degrees 35 minutes 50 seconds West a distance of 235.21 feet to a P-K nail found; thence
- 4. North 21 degrees 37 minutes 40 seconds West a distance of 379.70 feet to a P-K nail found; thence
- 5. North 32 degrees 33 minutes 55 seconds West a distance of 114.65 feet to a 6" mag spike set in the south line of said East Half of the Southwest Quarter of Section 21, being the north line of said North Half of Section 28, being the northeasterly corner of said tract as conveyed to Amy R. Mullett:

thence leaving the centerline of said Harble-Griffith Road, being the south line of said East Half of the Southwest Quarter of Section 21, being the north line of said North Half of Section 28, being the northerly line of said tract as conveyed to Amy R. Mullett, North 86 degrees 38 minutes 47 seconds West a distance of 59.54 feet to the **Point of Beginning** and containing 90.001 acres more or less, being 37.161 acres more or less in the East Half of the Southwest Quarter of Section 21 and being 36.587 acres more or less in the West Half of the Southeast Quarter of Section 21, being 0.320 acres more or less in the East Half of the Southeast Quarter of Section 21, being 15.933 acres more or less in the North Half of Section 28 and being and subject to the right-of-way of Ilesboro Road (C-272, right-of-way 40 feet wide), subject to the right-of-way of Harble-Griffith Road (C-35,right-of-way 60 feet wide) restrictions, reservations, zoning and easements of record.

All iron pins set are 5/8" steel rebar, 30 inches in length with a 1-1/4" diameter blue plastic cap stamped "Kinnison PS 8231".

All Deed Volumes and Official Record Books are referenced to the Hocking County Recorder's Office.

Bearings are based upon the North 2 degrees 17 minutes 38 seconds East line (NAD-83, Ohio South) of the west line of the East Half of the Southwest Quarter of Section 21, Washington Township. All other bearings are from angles and distances as measured in the field and tied by GPS to the ODOT CORS stations.

A survey of this property was completed on February 1, 2021 under the supervision of Michael A. Kinnison, Engineer and Surveyor, 218 E. 2nd Street, Wellston, Ohio. Registered Surveyor Number 8231.

APPROVED MATHEMATICALLY

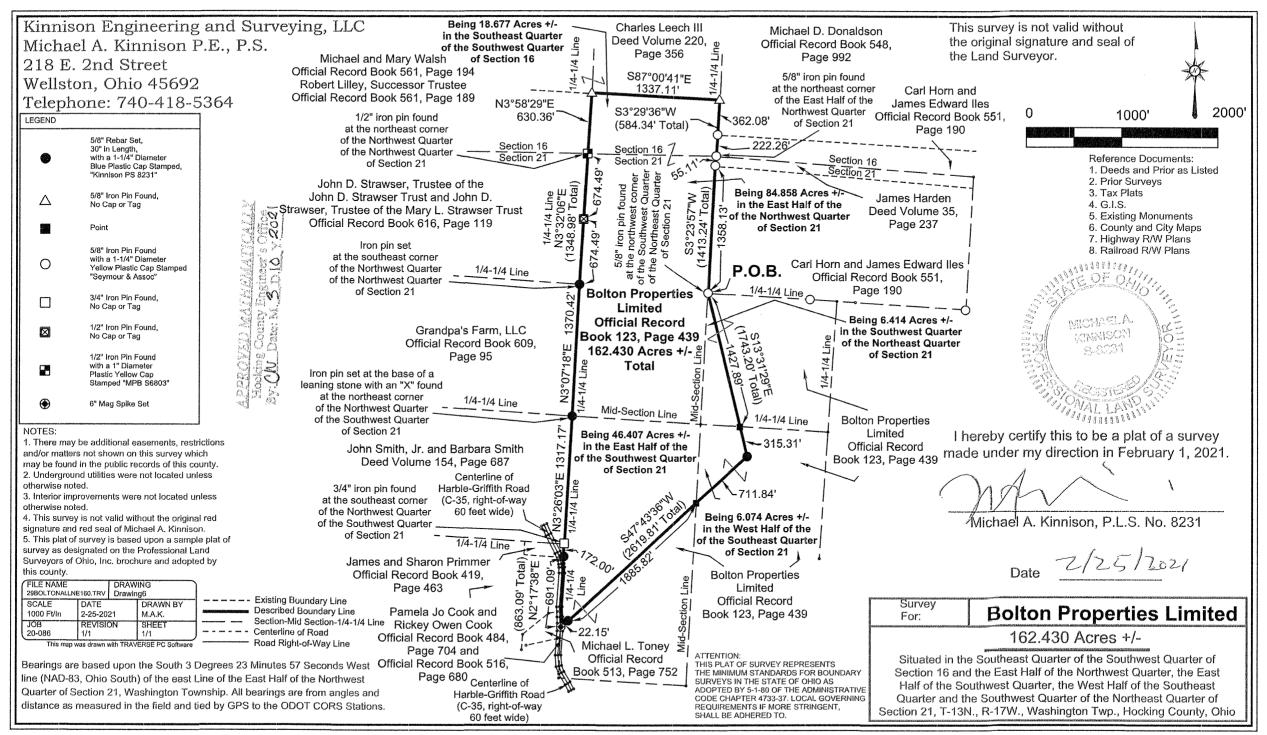
Hocking County Engineer's Office

By: 4 Date: M. 2 D. 231. 202 (



Michael A. Kinnison, P.L.S. No. 8231

Date



Survey for Bolton Properties Limited 162.430 Acres more or less

Situated in the State of Ohio, County of Hocking, Township of Washington, being in the Southeast Quarter of the Southwest Quarter of Section 16 and being in the East Half of the Northwest Quarter, the East Half of the Southwest Quarter, the West Half of the Southeast Quarter and the Southwest Quarter of the Northeast Quarter of Section 21, Township 13N., Range 17W. and being a part of the original tracts as transferred to Bolton Properties Limited and recorded in Official Record Book 123, Page 439 and being bounded and described as follows:

Beginning at a 5/8" iron pin found with a 1-1/4" yellow plastic cap stamped "Seymour & Assoc" at the northwest corner of said Southwest Quarter of the Northeast Quarter of Section 21, being the southwesterly corner of a tract as conveyed to Carl Horn and James Edward Iles and recorded in Official Record Book 551, Page 190 and being the principle **Point of Beginning** of this survey;

thence leaving the northwest corner of said Southwest Quarter of the Northeast Quarter of Section 21 and with a division line through said tracts that this survey is a part for the next 2 calls:

- 1. South 13 degrees 31 minutes 29 seconds East a distance of 1743.20 feet to an iron pin set, passing a point in the south line of said Southwest Quarter of the Northeast Quarter of Section 21 at a distance of 1427.89 feet; thence
- 2. South 47 degrees 43 minutes 36 seconds West a distance of 2619.81 feet to a 6" mag spike set in Harble-Griffith Road (C-35, right-of-way 60 feet wide), being in the west line of said East Half of the Southwest Quarter of Section 21, being in the easterly line of a tract as conveyed to Michael L. Toney and recorded in Official Record Book 513, Page 752, passing an iron pin set at a distance of 2597.66 feet, passing a point in the east line of said East Half of the Southwest Quarter of Section 21 at a distance of 711.84 feet;

thence with the west line of said East Half of the Southwest Quarter of Section 21, being in said Harble-Griffith Road, being the easterly line of said tract as conveyed to Michael L. Toney and continuing with a line being the easterly lines of a tract as conveyed to Pamela Jo Cook and Rickey Owen Cook and recorded in Official Record Book 484, Page 704 and Official Record Book 516, Page 680 and a tract as conveyed to James and Sharon Primmer and recorded in Official Record Book 419, Page 463, North 2 degrees 17 minutes 38 seconds East a distance of 863.09 feet to a 3/4" iron pin found (no cap or tag), being the southeast corner of the Northwest Quarter of the Southwest Quarter of Section 21, being the northeasterly corner of said tract as conveyed to James and Sharon Primmer, being the southeasterly corner of a tract as conveyed to John Smith, Jr. and Barbara Smith and recorded in Deed Volume 154, Page 687, passing an iron pin set at a distance of 691.09 feet;

thence with the east line of said Northwest Quarter of the Southwest Quarter of Section 21, being the easterly line of said tract as conveyed to John Smith, Jr. and Barbara Smith, North 3 degrees 26 minutes 3 seconds East a distance of 1317.17 feet to an iron pin set at the base of a leaning stone found with an "X", being the northeast corner of said Northwest Quarter of the Southwest Quarter of Section 21, being the northeasterly corner of said tract as conveyed to John Smith, Jr. and Barbara Smith, being the southeasterly corner of a tract as conveyed to Grandpa's Farm, LLC and recorded in Official Record Book 609, Page 95;

thence with the east line of the Southwest Quarter of the Northwest Quarter of Section 21, being the easterly line of said tract as conveyed to Grandpa's Farm, LLC, North 3 degrees 7 minutes

18 seconds East a distance of 1370.42 feet to an iron pin set, being the southeast corner of the Northwest Quarter of the Northwest Quarter of Section 21, being the northeasterly corner of said tract as conveyed to Grandpa's Farm, LLC, being the southeasterly corner of a tract as conveyed to John D. Strawser, Trustee of the John D. Strawser, Trustee of the Mary L. Strawser Trust and recorded in Official Record Book 616, Page 119;

thence with the east line of the Northwest Quarter of the Northwest Quarter of Section 21, being the easterly line of said tract as conveyed to John D. Strawser, Trustee of the John D. Strawser Trust and John D. Strawser, Trustee of the Mary L. Strawser Trust, North 3 degrees 32 minutes 6 seconds East a distance of 1348.98 feet to a 1/2" iron pin found with a 1" yellow plastic cap stamped "MPB S6803", being the northeast corner of said Northwest Quarter of the Northwest Quarter of Section 21, being the northeasterly corner of said tract as conveyed to John D. Strawser, Trustee of the John D. Strawser Trust and John D. Strawser, Trustee of the Mary L. Strawser Trust, being the southeasterly corner of a tract as conveyed to Michael and Mary Walsh and recorded in Official Record Book 561, Page 194 and Robert Lilley, Successor Trustee and recorded in Official Record Book 561, Page 189, passing a 1/2" iron pin found (no cap or tag) at a distance of 674.49 feet;

thence with the west line of the Southeast Quarter of the Southwest Quarter of Section 16, being the easterly line of said tract as conveyed to Michael and Mary Walsh and Robert Lilley, Successor Trustees, North 3 degrees 58 minutes 29 seconds East a distance of 630.36 feet to a 5/8" iron pin found (no cap or tag), being in the west line of said Southeast Quarter of the Southwest Quarter of Section 16, being the northeasterly corner of said tract as conveyed to Michael and Mary Walsh and Robert Lilley, Successor Trustees, being the in the southerly line of a tract as conveyed to Charles Leech III and recorded in Deed Volume 220, Page 356;

thence leaving the west line of the Southeast Quarter of the Southwest Quarter of Section 16 and with the southerly line of said tract as conveyed to Charles Leech III, South 87 degrees 0 minutes 41 seconds East a distance of 1337.11 feet to a 5/8" iron pin found (no cap or tag), being in the east line of said Southeast Quarter of the Southwest Quarter of Section 16, being the southeasterly corner of said tract as conveyed to Charles Leech III, being in the westerly line of a tract as conveyed to Michael D. Donaldson and recorded in Official Record Book 548, Page 992;

thence with the east line of said Southeast Quarter of the Southwest Quarter of Section 16, being the westerly line of said tract as conveyed to Michael D. Donaldson and continuing with a line being the westerly line of said tract as conveyed to Carl Horn and James Edward Iles and recorded in Official Record Book 551, Page 190, South 3 degrees 29 minutes 36 seconds West a distance of 584.34 feet to a 5/8" iron pin found with a 1-1/4" yellow plastic cap stamped "Seymour & Assoc", being the northeast corner of said East Half of the Northwest Quarter of Section 21, being the southwesterly corner of said tract as conveyed to Carl Horn and James Edward Iles, being the northwesterly corner of a tract as conveyed to James Harden and recorded in Deed Volume 35, Page 237, passing a 5/8" iron pin found with a 1-1/4" yellow plastic cap stamped "Seymour & Assoc" at a distance of 362.08 feet;

thence with the east line of East Half of said Northwest Quarter of Section 21, being the westerly line of said tract as conveyed to James Harden and continuing with a line being the westerly line of said tract as conveyed to Carl Horn and James Edward Iles and recorded in Official Record Book 551, Page 190, South 3 degrees 23 minutes 57 seconds West a distance of 1413.24 feet to the **Point of Beginning** and containing 162.430 acres more or less, passing a 5/8" iron pin found with a 1-1/4" yellow plastic cap stamped "Seymour & Assoc" at a distance of 55.11 feet and being 46.407 acres more or less in the East Half of the Southwest Quarter of Section 21, being 6.074 acres more or less in the West Half of the Southeast Quarter of Section 21, being 84.858 acres more or less in the East Half of the Northwest Quarter of Section 21 and being 18.677 acres more or less in the Southeast Quarter of the Southwest Quarter of Section 16 and being and subject to the right-of-way (60 feet wide) of Harble-Griffith Road (C-35), restrictions,

reservations, zoning and easements of record.


All iron pins set are 5/8" steel rebar, 30 inches in length with a 1-1/4" diameter blue plastic cap stamped "Kinnison PS 8231".

All Deed Volumes and Official Record Books are referenced to the Hocking County Recorder's Office.

Bearings are based upon the South 3 degrees 23 minutes 57 seconds West line (NAD-83, Ohio South) of the east line of the East Half of the Northwest Quarter of Section 21, Washington Township. All other bearings are from angles and distances as measured in the field and tied by GPS to the ODOT CORS stations.

A survey of this property was completed on February 1, 2021 under the supervision of Michael A. Kinnison, Engineer and Surveyor, 218 E. 2nd Street, Wellston, Ohio. Registered Surveyor Number 8231.

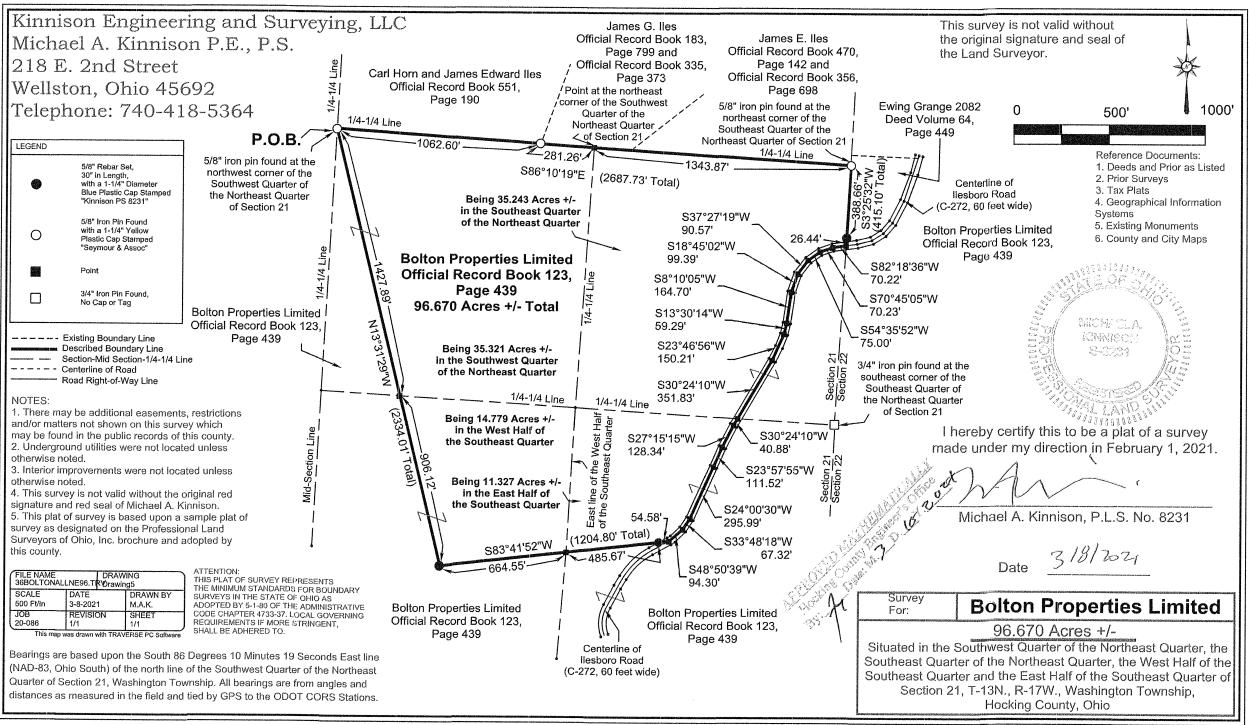
APPROYED MATHEMATICALLY
Mocking County Engineer's Office
By: CW Date: M. 3 D. 10 Y. 2021



Michael A. Kinnison, P.L.S. No. 8231

25/2021

***************** End of Description ***************



Survey for Bolton Properties Limited 96.670 Acres more or less

Situated in the State of Ohio, County of Hocking, Township of Washington, being in the Southwest Quarter of the Northeast Quarter, the Southeast Quarter of the Northeast Quarter, the West Half of the Southeast Quarter and the East Half of the Southeast Quarter of Section 21, Township 13N., Range 17W. and being a part of the original tracts as transferred to Bolton Properties Limited and recorded in Official Record Book 123, Page 439 and being bounded and described as follows:

Beginning at a 5/8" iron pin found with a 1-1/4" yellow cap stamped "Seymour & Assoc" at the northwest corner of said Southwest Quarter of the Northeast Quarter, being the southwesterly corner of a tract as conveyed to Carl Horn and James Edward Iles and recorded in Official Record Book 551, Page 190 and being the principle **Point of Beginning** of this survey;

thence with the north line of said Southwest Quarter of the Northeast Quarter and continuing with the north line of said Southeast Quarter of the Northeast Quarter, being the southerly line of said tract as conveyed to Carl Horn and James Edward Iles and continuing with the southerly lines of a tract as conveyed to James G. Iles and recorded in Official Record Book 183, Page 799 and Official Record Book 335, Page 373 and a tract as conveyed to James E. Iles and recorded in Official Record Book 470, Page 142 and Official Record Book 356, Page 368, South 86 degrees 10 minutes 19 seconds East a distance of 2687.73 feet to a 5/8" iron pin found with a 1-1/4" yellow cap stamped "Seymour & Assoc" at the northeast corner of said Southeast Quarter of the Northeast Quarter, being in the east line of said Section 21, being the southeasterly corner of said tract as conveyed to James E. Iles, being in the westerly line of a tract as conveyed to the Ewing Grange 2082 and recorded in Deed Volume 64, Page 449, passing a 5/8" iron pin found with a 1-1/4" yellow cap stamped "Seymour & Assoc" at a distance of 1062.60 feet and passing a point at the northeast corner of said Southwest Quarter of the Northeast Quarter at a distance of 1343.86 feet;

thence with the east line of said Southeast Quarter of the Northeast Quarter, being the east line of said Section 21, being the westerly line of said tract as conveyed to the Ewing Grange 2082, South 3 degrees 25 minutes 32 seconds West a distance of 415.10 feet to a point in the centerline of Ilesboro Road (C-272, right-of-way 60 feet wide), being the southwesterly corner of said tract as conveyed to the Ewing Grange, passing an iron pin set at a distance of 388.66 feet;

thence leaving the east line of said Southeast Quarter of the Northeast Quarter and with the centerline of said Ilesboro Road, being a division line through said tracts that this survey is a part for the next 15 calls:

- 1. South 82 degrees 18 minutes 36 seconds West a distance of 70.22 feet to a point; thence
- 2. South 70 degrees 45 minutes 5 seconds West a distance of 70.23 feet to a point; thence
- 3. South 54 degrees 35 minutes 52 seconds West a distance of 75.00 feet to a point; thence
- 4. South 37 degrees 27 minutes 19 seconds West a distance of 90.57 feet to a point; thence
- 5. South 18 degrees 45 minutes 2 seconds West a distance of 99.39 feet to a point; thence
- 6. South 8 degrees 10 minutes 5 seconds West a distance of 164.70 feet to a point; thence
- 7. South 13 degrees 30 minutes 14 seconds West a distance of 59.29 feet to a point; thence

- 8. South 23 degrees 46 minutes 56 seconds West a distance of 150.21 feet to a point; thence
- 9. South 30 degrees 24 minutes 10 seconds West a distance of 351.83 feet to a point in the south line of said Southeast Quarter of the Northeast Quarter; thence leaving the south line of said Southeast Quarter of the Northeast Quarter
- 10. South 30 degrees 24 minutes 10 seconds West a distance of 40.88 feet to a point; thence
- 11. South 27 degrees 15 minutes 15 seconds West a distance of 128.34 feet to a point; thence
- 12. South 23 degrees 57 minutes 55 seconds West a distance of 111.52 feet to a point; thence
- 13. South 24 degrees 0 minutes 30 seconds West a distance of 295.99 feet to a point; thence
- 14. South 33 degrees 48 minutes 18 seconds West a distance of 67.32 feet to a point; thence
- 15. South 48 degrees 50 minutes 39 seconds West a distance of 94.30 feet to a point; thence

thence leaving the centerline of said Ilesboro Road and continuing with a division line through said tracts that this survey is a part for the next 2 calls:

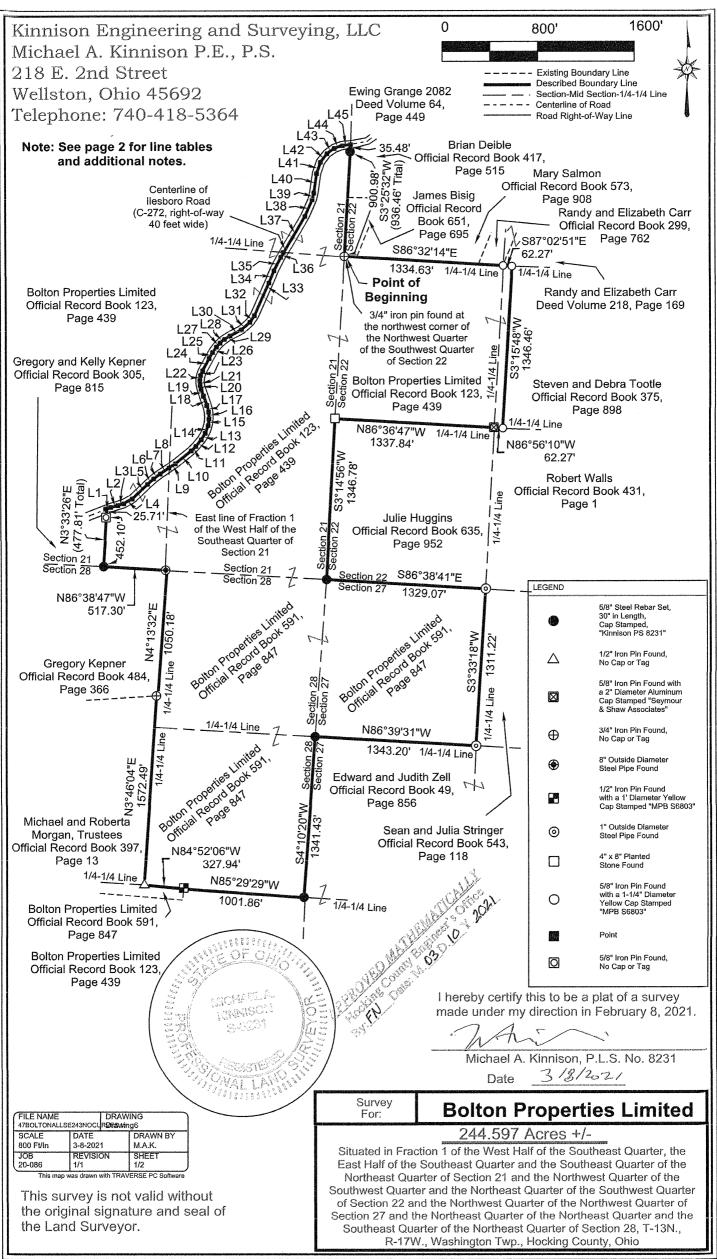
- 1. South 83 degrees 41 minutes 52 seconds West a distance of 1204.80 feet to an iron pin, passing an iron pin set at a distance of 54.58 feet and passing a point in the east line of said West Half of the Southeast Quarter at a distance of 540.25 feet; thence
- 2. North 13 degrees 31 minutes 29 seconds West a distance of 2334.01 feet to the Point of **Beginning** and containing 96.670 acres more or less, passing a point in the south line of said Southwest Quarter of the Northeast Quarter at a distance of 906.12 feet and being 11.327 acres more or less in the East Half of the Southeast Quarter, being 14.779 acres more or less in the West Half of the Southeast Quarter, being 35.321 acres more or less in the Southwest Quarter of the Northeast Quarter and being 35.243 acres more or less in the Southeast Quarter of the Northeast Quarter and being and subject to the right-of way (60 feet wide) of Ilesboro Road (C-272), restrictions, reservations, zoning and easements of record.

All iron pins set are 5/8" steel rebar, 30 inches in length with a 1-1/4" diameter blue plastic cap stamped "Kinnison PS 8231". All Deed Volumes and Official Record Books are referenced to the Hocking County Recorder's Office. Bearings are based upon the South 86 degrees 10 minutes 19 seconds East line (NAD-83, Ohio South) of the north line of the Southwest Quarter of the Northeast Quarter of Section 21, Washington Township. All other bearings are from angles and distances as measured in the field and tied by GPS to the ODOT CORS stations.

A survey of this property was completed on February 1, 2021 under the supervision of Michael A. Kinnison, Engineer and Surveyor, 218 E. 2nd Street, Wellston, Ohio. Registered Surveyor Number 8231.

<u>APPROVED MATHEMATICALLY</u> Hocking County Engineer's Office

3y: A Date: M. 3 D. 104.2021 INNISC: Michael A. Kinnison, P.L.S. No. 8231



Kinnison Engineering and Surveying, LLC Michael A. Kinnison P.E., P.S.

218 E. 2nd Street Wellston, Ohio 45692

Telephone: 740-418-5364

Reference Documents:

- 1. Deeds and Prior as Listed
- 2. Prior Surveys
- 3. Tax Plats
- 4. Geographical Information Systems
- 5. Existing Monuments
- 6. County and City Maps

NOTES:

- 1. There may be additional easements, restrictions and/or matters not shown on this survey which may be found in the public records of this county.
- 2. Underground utilities were not located unless otherwise noted.
- 3. Interior improvements were not located unless otherwise noted.
- 4. This survey is not valid without the original red signature and red seal of Michael A. Kinnison.
- 5. This plat of survey is based upon a sample plat of survey as designated on the Professional Land Surveyors of Ohio, Inc. brochure and adopted by this county.

Area Summary

Location	Area (Acres +/-)
Southeast Quarter of the Northeast Quarter of Section 21	6.711
Fraction 1 of the West Half of the Southeast Quarter of Section 2	1 7.536
East Half of the Southeast Quarter of Section 21	65.850
Northwest Quarter of the Southwest Quarter of Section 22	41.326
Northeast Quarter of the Southwest Quarter of Section 22	1.925
Northwest Quarter of the Northwest Quarter of Section 27	40.224
Northeast Quarter of the Northeast Quarter of Section 28	40.353
Southeast Quarter of the Northeast Quarter of Section 28	40.672
Total	244.597



I hereby certify this to be a plat of a survey made under my direction in February 8, 2021.

Michael A. Kinnison, P.L.S. No. 8231

Date 3/8/2021

Bearings are based upon the South 86 Degrees 32 Minutes 14 Seconds E line (NAD-83, Ohio South) of the north line of the Northwest Quarter of the Southwest Quarter of Section 22, Washington Township. All bearings are from angles and distances as measured in the field and tied by GPS to the ODOT CORS Stations.

Survey For:	Bolton	Properties	
	244.59	7 Acres +/-	
	THE HOLD SELECTION OF THE PROPERTY OF THE PROP	CONTROL CONTRO	

Line Table

	Line	labi	е
Line	Bearin	ng I	Distance
L1	N64°01'	34"E	24.22'
L2	N72°21'	20"E	74.96'
L3	N72°55'	01"E	50.51'
L4	N60°34'		81.95'
L5	N46°10'		177.57'
L6	N47°50'	25"E	68.32'
L7	N52°56'	30"E	68.39'
L8	N56°02'	22"E	88.97'
L9	N56°02'		63.59'
L10	N51°01'		171.81'
L11	N45°20'		53.99'
L12	N39°15'		71.15'
L13	N30°40'	38"E	63.24'
L14	N20°22'	58"E	67.18'
L15	N07°31'	56"E	55.96'
L16	N03°31'	23"W	59.40'
L17	N14°14'	56"W	55.56'
L18	N19°59'		82.73'
L19	N17°54'	12"W	60.30'
L20	N14°19'		32.72'
L21	N04°35'		39.271
L22	N09°27'		43.34'
L23	N22°31'		42.94'
L24	N27°53'		112.72'
L25	N30°50'	49"E	57.98'
L26	N36°00'	07"E	54.62'
L27	N42°23'	28"E	44.26'
L28	N50°01'		48.20'
L29	N57°52'		54.63'
L30	N61°41'	33"E	107.33'
L31	N48°50'		94.30'
L32	N33°48'		67.32'
L33	N24°00'		295.99'
L34	N23°57'		111.52'
L35	N27°15'		128.34'
L36	N30°24'		40.88'
L37	N30°24'		351.83'
L38	N23°46'		150.21'
L39	N13°30'		
			59.29'
L40	N08°10'		164.70'
L41	N18°45'		99.39'
L42	N37°27'		90.57'
L43	N54°35′		75.00'
L44	N70°45'		70.23'
L45	N82°18'	36"E	70.22'

ATTENTION:
THIS PLAT OF SURVEY REPRESENTS
THE MINIMUM STANDARDS FOR BOUNDARY
SURVEYS IN THE STATE OF OHIO AS
ADOPTED BY 5-1-80 OF THE ADMINISTRATIVE
CODE CHAPTER 4733-37. LOCAL GOVERNING
REQUIREMENTS IF MORE STRINGENT,
SHALL BE ADHERED TO.

FILE NAME DRAWING 46BOLTONALLSE243P2NOCURVES.TRV			
SCALE 80 Ft/In	DATE 3-8-202	4	DRAWN BY
JOB	REVISION		M.A.K. SHEET
20-086	1/1		2/2

This map was drawn with TRAVERSE PC Software

Survey for Bolton Properties Limited 244.597 Acres more or less

Situated in the State of Ohio, County of Hocking, Township of Washington, being in Fraction 1 of the West Half of the Southeast Quarter, the East Half of the Southeast Quarter and the Southeast Quarter of the Northeast Quarter of Section 21 and the Northwest Quarter of the Southwest Quarter of Section 22 and the Northwest Quarter of the Northwest Quarter of Section 27 and the Northeast Quarter of the Northeast Quarter of the Northeast Quarter of Section 28, Township 13N., Range 17W. and being a part of the original tracts as transferred to Bolton Properties Limited and recorded in Official Record Book 123, Page 439 and being a part of the original tracts as transferred to Bolton Properties Limited and recorded in Official Record Book 591, Page 847 and being bounded and described as follows:

Beginning at a 3/4" iron pin found (no cap or tag) at the northwest corner of said Northwest Quarter of the Southwest Quarter of Section 22, being in the east line of said Section 21, being in the west line of said Section 22, being the southwesterly corner of a tract as conveyed to James Bisig and recorded in Official Record Book 651, Page 695 and being the principle **Point of Beginning** of this survey;

thence leaving the east line of said Section 21 and the west line of said Section 22 and with the north line of said Northwest Quarter of the Southwest Quarter of Section 22, being the southerly line of said tract as conveyed to James Bisig and continuing with a line being the southerly lines of a tract as conveyed to Mary Salmon and recorded in Official Record Book 573, Page 908 and a tract as conveyed to Randy and Elizabeth Carr and recorded in Official Record Book 299, Page 762, South 86 degrees 32 minutes 14 seconds East a distance of 1334.63 feet to a 5/8" iron pin found with a 1-1/4" diameter yellow plastic cap stamped "MPB S6803", being the northeast corner of said Northwest Quarter of the Southwest Quarter of Section 22, being the northwest corner of said Northeast Quarter of the Southwest Quarter of Section 22, being the southeasterly corner of said tract as conveyed to Randy and Elizabeth Carr and recorded in Official Record Book 299, Page 762, being the southwesterly corner of tracts as conveyed to Randy and Elizabeth Carr and recorded in Deed Volume 218, Page 169;

thence with the north line of said Northeast Quarter of the Southwest Quarter of Section 22, being the southerly line of said tracts as conveyed to Randy and Elizabeth Carr and recorded in Deed Volume 218, Page 169, South 87 degrees 2 minutes 51 seconds East a distance of 62.27 feet to a 5/8" iron pin found with a 1-1/4" diameter yellow plastic cap stamped "MPB S6803", being in the north line of said Northeast Quarter of the Southwest Quarter of Section 22, being in the southerly line of said tracts as conveyed to Randy and Elizabeth Carr and recorded in Deed Volume 218, Page 169, being the northwesterly corner of a tract as conveyed to Steven and Debra Tootle and recorded in Official Record Book 375, Page 898;

thence leaving the north line of said Northeast Quarter of the Southwest Quarter of Section 22 and with the westerly line of said tract as conveyed to Steven and Debra Tootle, South 3 degrees 15 minutes 48 seconds West a distance of 1346.46 feet to a 5/8" iron pin found with a 1-1/4" diameter yellow plastic cap stamped "MPB S6803", being in the south line of said Northeast Quarter of the Southwest Quarter of Section 22, being the southwesterly corner of said tract as conveyed to Steven and Debra Tootle, being in the northerly line of a tract as conveyed to Robert Walls and recorded in Official Record Book 431, Page 1;

thence with the south line of said Northeast Quarter of the Southwest Quarter of Section 22, being the northerly line of said tract as conveyed to Robert Walls, North 86 degrees 56 minutes 10 seconds West a distance of 62.27 feet to a 5/8" iron pin found with a 2" diameter aluminum

cap stamped "Seymour & Shaw Associates", being the southwest corner of said Northeast Quarter of the Southwest Quarter of Section 22, being the southeast corner of said Northwest Quarter of the Southwest Quarter of Section 22, being the northwesterly corner of said tracts as conveyed to Robert Walls, being the northeasterly corner of a tract as conveyed to Julie Huggins and recorded in Official Record Book 635, Page 952;

thence with the south line of said Northwest Quarter of the Southwest Quarter of Section 22, being the northerly line of said tract as conveyed to Julie Huggins, North 86 degrees 36 minutes 47 seconds West a distance of 1337.84 feet to a 4" x 8" planted stone found, being the southwest corner of said Northwest Quarter of the Southwest Quarter of Section 22, being in the east line of said East Half of the Southeast Quarter of Section 21, being in the east line of said Section 21, being in the west line of said Section 22, being the northwesterly corner of said tract as conveyed to Julie Huggins;

thence with the east line of said East Half of the Southeast Quarter of Section 21, being the east line of said Section 21, being the west line of said Section 22, being the westerly line of said tract as conveyed to Julie Huggins, South 3 degrees 14 minutes 56 seconds West a distance of 1346.78 feet to an iron pin set, being the southeast corner of said East Half of the Southeast Quarter of Section 21, being the northeast corner of said Northeast Quarter of the Northeast Quarter of Section 28, being the northwest corner of said Northwest Quarter of the Northwest Quarter of Section 27, being the southeast corner of said Section 21, being the northwest corner of said Section 28, being the northwest corner of said Section 27, being the southwesterly corner of said tract as conveyed to Julie Huggins;

thence leaving the southeast corner of said Section 21, the northeast corner of said Section 28 and the northwest corner of said Section 27 and with the north line of said Northwest Quarter of the Northwest Quarter of Section 27, being the north line of said Section 27, being the southerly line of said tract as conveyed to Julie Huggins, South 86 degrees 38 minutes 41 seconds East a distance of 1329.07 feet to a 1" outside diameter steel pipe found, being the northeast corner of said Northwest Quarter of the Northwest Quarter of Section 27, being in the north line of said Section 27, being the southeasterly corner of said tract as conveyed to Julie Huggins, being the southwesterly corner of said tract as conveyed to Robert Walls and recorded in Official Record Book 431, Page 1, being the northwesterly corner of a tract as conveyed to Sean and Julia Stringer and recorded in Official Record Book 543, Page 118;

thence leaving the north line of said Section 27 and with the east line of said Northwest Quarter of the Northwest Quarter of Section 27, being the westerly line of said tract as conveyed to Sean and Julia Stringer, South 3 degrees 33 minutes 18 seconds West a distance of 1311.22 feet to a 1" outside diameter steel pipe found, being the southeast corner of said Northwest Quarter of the Northwest Quarter of Section 27, being the southwesterly corner of said tract as conveyed to Sean and Julia Stringer, being in the northerly line of tracts as conveyed to Edward and Judith Zell and recorded in Official Record Book 49, Page 856;

thence with the south line of said Northwest Quarter of the Northwest Quarter of Section 27, being the northerly line of said tracts as conveyed to Edward and Judith Zell, North 86 degrees 39 minutes 31 seconds West a distance of 1343.20 feet to an iron pin set, being the southwest corner of said Northwest Quarter of the Northwest Quarter of Section 27, being the southeast corner of said Northeast Quarter of the Northeast Quarter of Section 28, being the northeast corner of said Southeast Quarter of the Northeast Quarter of Section 28, being in the east line of said Section 28, being in the west line of said Section 27, being the northwesterly corner of said tracts as conveyed to Edward and Judith Zell;

thence with the east line of said Southeast Quarter of the Northeast Quarter of Section 28, being the east line of said Section 28, being the west line of said Section 27, being the westerly line of said tracts as conveyed to Edward and Judith Zell, South 4 degrees 10 minutes 20 seconds West a distance of 1341.43 feet to an iron pin set, being the southeast corner of said Southeast Quarter of

the Northeast Quarter of Section 28, being in the east line of said Section 28, being in the west line of said Section 27, being in the westerly line of said tracts as conveyed to Edward and Judith Zell, being the northeasterly corner of a tract as conveyed to Bolton Properties Limited and recorded in Official Record Book 123, Page 439;

thence leaving the southeast corner of said Southeast Quarter of the Northeast Quarter of Section 28, being the east line of said Section 28, being the west line of said Section 27 and with the northerly line of said tract as conveyed to Bolton Properties Limited and recorded in Official Record Book 123, Page 439, North 85 degrees 29 minutes 29 seconds West a distance of 1001.86 feet to a 1/2" iron pin found with a 1" diameter yellow plastic cap stamped "MPB S6803", being in the northerly line of said tract as conveyed to Bolton Properties Limited and recorded in Official Record Book 123, Page 439, being the northeasterly corner of a tract as conveyed to Bolton Properties Limited and recorded in Official Record Book 591, Page 847;

thence with the northerly line of said tract as conveyed to Bolton Properties Limited and recorded in Official Record Book 591, Page 847, North 84 degrees 52 minutes 6 seconds West a distance of 327.94 feet to a 1/2" iron pin found (no cap or tag), being in the northerly line of said tract as conveyed to Bolton Properties Limited and recorded in Official Record Book 591, Page 847, being the southwest corner of said Southeast Quarter of the Northeast Quarter of Section 28, being the southeasterly corner of a tract as conveyed to Michael and Roberta Morgan, Trustees and recorded in Official Record Book 397, Page 13;

thence with the west line of said Southeast Quarter of the Northeast Quarter of Section 28 and continuing with the west line of said Northeast Quarter of the Northeast Quarter of Section 28, being the easterly line of said tract as conveyed to Michael and Roberta Morgan, Trustees, North 3 degrees 46 minutes 4 seconds East a distance of 1572.49 feet to a 3/4" iron pin found (no cap or tag), being in the west line of said Northeast Quarter of the Northeast Quarter of Section 28, being the northeasterly corner of said tract as conveyed to Michael and Roberta Morgan, Trustees, being the southeasterly corner of a tract as conveyed to Gregory Kepner and recorded in Official Record Book 484, Page 366;

thence with the west line of said Northeast Quarter of the Northeast Quarter of Section 28, being the easterly line of said tract as conveyed to Gregory Kepner, North 4 degrees 13 minutes 32 seconds East a distance of 1050.18 feet to an 8" outside diameter steel pipe found, being the northwest corner of said Northeast Quarter of the Northeast Quarter of Section 28, being the southwest corner of said East Half of the Southeast Quarter of Section 21, being the southeast corner of said Fraction 1 of the West Half of the Southeast Quarter of Section 21, being in the north line of said Section 28, being in the south line of said Section 21, being the northeasterly corner of said tract as conveyed to Gregory Kepner;

thence with the south the south line of said Fraction 1 of the West Half of the Southeast Quarter of Section 21, being the north line of said Section 28, being the south line of said Section 21, being the northerly line of said tract as conveyed to Gregory Kepner, North 86 degrees 38 minutes 47 seconds West a distance of 517.30 feet to an iron pin set, being in the south line of said Fraction 1 of the West Half of the Southeast Quarter of Section 21, being in the north line of said Section 28, being in the south line of said Section 21, being in the northerly line of said tract as conveyed to Gregory Kepner, being the southeasterly corner of a tract as conveyed to Gregory and Kelly Kepner and recorded in Official Record Book 305, Page 815;

thence leaving the south line of said Fraction 1 of the West Half of the Southeast Quarter of Section 21, being the north line of said Section 28, being the south line of said Section 21 and with the easterly line of said tract as conveyed to Gregory and Kelly Kepner, North 3 degrees 33 minutes 26 seconds East a distance of 477.81 feet to a point in Ilesboro Road (C-272, right-of-way 40 feet wide), being the northeasterly corner of said tract as conveyed to Gregory and Kelly Kepner and recorded in Official Record Book 305, Page 815, passing a 5/8" iron pin found (no cap or tag) at a distance of 452.10 feet;

thence with the centerline of said Ilesboro Road and with a division line through said tracts that this survey is a part for the next 45 calls:

- 1. North 64 degrees 1 minutes 34 seconds East a distance of 24.22 feet to a point; thence
- 2. North 72 degrees 21 minutes 20 seconds East a distance of 74.96 feet to a point; thence
- 3. North 72 degrees 55 minutes 1 seconds East a distance of 50.51 feet to a point; thence
- 4. North 60 degrees 34 minutes 48 seconds East a distance of 81.95 feet to a point; thence
- 5. North 46 degrees 10 minutes 13 seconds East a distance of 177.57 feet to a point; thence
- 6. North 47 degrees 50 minutes 25 seconds East a distance of 68.32 feet to a point; thence
- 7. North 52 degrees 56 minutes 30 seconds East a distance of 68.39 feet to a point; thence
- 8. North 56 degrees 2 minutes 22 seconds East a distance of 88.97 feet to a point, being the northeast corner of said Fraction 1 of the West Half of the Southeast Quarter of Section 21, being in the west line of said East Half of the Southeast Quarter of Section 21; thence leaving the northeast corner of said Fraction 1 of the West Half of the Southeast Quarter of Section 21 and the west line of said East Half of the Southeast Quarter of Section 21
- 9. North 56 degrees 2 minutes 22 seconds East a distance of 63.59 feet to a point; thence
- 10. North 51 degrees 1 minutes 45 seconds East a distance of 171.81 feet to a point; thence
- 11. North 45 degrees 20 minutes 38 seconds East a distance of 53.99 feet to a point; thence
- 12. North 39 degrees 15 minutes 21 seconds East a distance of 71.15 feet to a point; thence
- 13. North 30 degrees 40 minutes 38 seconds East a distance of 63.24 feet to a point; thence
- 14. North 20 degrees 22 minutes 58 seconds East a distance of 67.18 feet to a point; thence
- 15. North 7 degrees 31 minutes 56 seconds East a distance of 55.96 feet to a point; thence
- 16. North 3 degrees 31 minutes 23 seconds West a distance of 59.40 feet to a point; thence
- 17. North 14 degrees 14 minutes 56 seconds West a distance of 55.56 feet to a point; thence
- 18. North 19 degrees 59 minutes 56 seconds West a distance of 82.73 feet to a point; thence
- 19. North 17 degrees 54 minutes 12 seconds West a distance of 60.30 feet to a point; thence
- 20. North 14 degrees 19 minutes 23 seconds West a distance of 32.72 feet to a point; thence
- 21. North 4 degrees 35 minutes 27 seconds West a distance of 39.27 feet to a point; thence
- 22. North 9 degrees 27 minutes 34 seconds East a distance of 43.34 feet to a point; thence
- 23. North 22 degrees 31 minutes 30 seconds East a distance of 42.94 feet to a point; thence
- 24. North 27 degrees 53 minutes 30 seconds East a distance of 112.72 feet to a point; thence
- 25. North 30 degrees 50 minutes 49 seconds East a distance of 57.98 feet to a point; thence

- 26. North 36 degrees 0 minutes 7 seconds East a distance of 54.62 feet to a point; thence
- 27. North 42 degrees 23 minutes 28 seconds East a distance of 44.26 feet to a point; thence
- 28. North 50 degrees 1 minutes 14 seconds East a distance of 48.20 feet to a point; thence
- 29. North 57 degrees 52 minutes 44 seconds East a distance of 54.63 feet to a point; thence
- 30. North 61 degrees 41 minutes 33 seconds East a distance of 107.33 feet to a point; thence
- 31. North 48 degrees 50 minutes 39 seconds East a distance of 94.30 feet to a point; thence
- 32. North 33 degrees 48 minutes 18 seconds East a distance of 67.32 feet to a point; thence
- 33. North 24 degrees 0 minutes 30 seconds East a distance of 295.99 feet to a point; thence
- 34. North 23 degrees 57 minutes 55 seconds East a distance of 111.52 feet to a point; thence
- 35. North 27 degrees 15 minutes 15 seconds East a distance of 128.34 feet to a point; thence
- 36. North 30 degrees 24 minutes 10 seconds East a distance of 40.88 feet to a point, being in the north line of said East Half of the Southeast Quarter of Section 21, being in the south line of said Southeast Quarter of the Northeast Quarter of Section 21; thence leaving the north line of said East Half of the Southeast Quarter of Section 21 and the south line of said Southeast Quarter of the Northeast Quarter of Section 21
- 37. North 30 degrees 24 minutes 10 seconds East a distance of 351.83 feet to a point; thence
- 38. North 23 degrees 46 minutes 56 seconds East a distance of 150.21 feet to a point; thence
- 39. North 13 degrees 30 minutes 14 seconds East a distance of 59.29 feet to a point; thence
- 40. North 8 degrees 10 minutes 5 seconds East a distance of 164.70 feet to a point; thence
- 41. North 18 degrees 45 minutes 2 seconds East a distance of 99.39 feet to a point; thence
- 42. North 37 degrees 27 minutes 19 seconds East a distance of 90.57 feet to a point; thence
- 43. North 54 degrees 35 minutes 52 seconds East a distance of 75.00 feet to a point; thence
- 44. North 70 degrees 45 minutes 5 seconds East a distance of 70.23 feet to a point; thence
- 45. North 82 degrees 18 minutes 36 seconds East a distance of 70.22 feet to a point, being in the east line of said Southeast Quarter of the Northeast Quarter of Section 21, being in the east line of said Section 21, being in the west line of said Section 22, being the northwesterly corner of a tract as conveyed to Brian Dieble and recorded in Official Record Book 417, Page 515;

thence leaving the centerline of said Ilesboro Road and with the east line of said Southeast Quarter of the Northeast Quarter of Section 21, being the east line of said Section 21, being the west line of said Section 22, being the westerly line of said tract as conveyed to Brian Dieble and continuing with the west line of said tract as conveyed to James Bisig and recorded in Official Record Book 651, Page 695, South 3 degrees 25 minutes 32 seconds West a distance of 936.46 feet to the **Point of Beginning** and containing 244.597 acres more or less, passing an iron pin set at a distance of 35.48 feet and being 6.711 acres more or less in the Southeast Quarter of the Northeast Quarter of Section 21, being 7.536 acres more or less in Fraction 1 of the West Half of the Southeast Quarter of Section 21, being 65.850 acres more or less in East Half of the

Southeast Quarter of Section 21, being 41.326 acres more or less in the Northwest Quarter of the Southwest Quarter of Section 22, being 1.925 acres more or less in the Northeast Quarter of the Southwest Quarter of Section 22, being 40.224 acres more or less in the Northwest Quarter of the Northwest Quarter of Section 27, being 40.353 acres more or less in the Northeast Quarter of the Northeast Quarter of Section 28 and being 40.672 acres more or less in the Southeast Quarter of the Northeast Quarter of Section 28 and being and subject to the right-of way (40 feet wide) of Ilesboro Road (C-272), restrictions, reservations, zoning and easements of record.

All iron pins set are 5/8" steel rebar, 30 inches in length with a 1-1/4" diameter blue plastic cap stamped "Kinnison PS 8231".

All Deed Volumes and Official Record Books are referenced to the Hocking County Recorder's Office.

Bearings are based upon the South 86 degrees 32 minutes 14 seconds East line (NAD-83, Ohio South) of the north line of the Northwest Quarter of the Southwest Quarter of Section 22, Washington Township. All other bearings are from angles and distances as measured in the field and tied by GPS to the ODOT CORS stations.

A survey of this property was completed on February 8, 2021 under the supervision of Michael A. Kinnison, Engineer and Surveyor, 218 E. 2nd Street, Wellston, Ohio. Registered Surveyor Number 8231.

APPROVED MATHEMATICALLY

Mocking County Engineer's Office

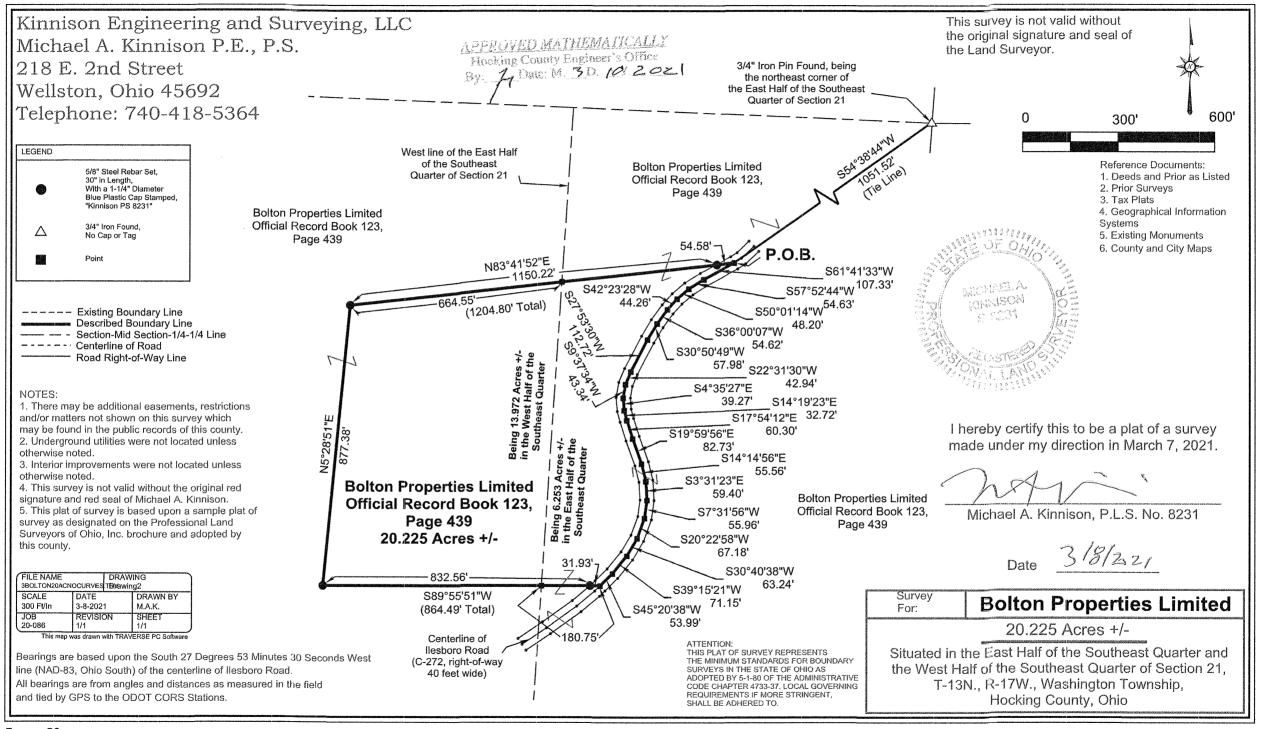
By: FN Date: MOSD 10 Y 2021

CHICHASIA CANANISCHI C

Michael A. Kinnison, P.L.S. No. 8231

Data

************************* End of Description ******************



Survey for Bolton Properties Limited 20.225 Acres more or less

Situated in the State of Ohio, County of Hocking, Township of Washington, being in the East Half of the Southeast Quarter and the West Half of the Southeast Quarter of Section 21, Township 13N., Range 17W. and being a part of the original tracts as transferred to Bolton Properties Limited and recorded in Official Record Book 123, Page 439 and being bounded and described as follows:

Beginning at a 3/4" iron pin found (no cap or tag) at the northeast corner of said East Half of the Southeast Quarter of Section 21;

thence, South 54 degrees 38 minutes 44 seconds West a distance of 1051.52 feet to a point in the centerline of Ilesboro Road (C-272, right-of-way 40 feet wide) and being the principle **Point of Beginning** of this survey;

thence with the centerline of said Ilesboro Road, being a division line through said tracts that this survey is a part for the next 20 calls:

- 1. South 61 degrees 41 minutes 33 seconds West a distance of 107.33 feet to a point; thence
- 2. South 57 degrees 52 minutes 44 seconds West a distance of 54.63 feet to a point; thence
- 3. South 50 degrees 1 minutes 14 seconds West a distance of 48.20 feet to a point; thence
- 4. South 42 degrees 23 minutes 28 seconds West a distance of 44.26 feet to a point; thence
- 5. South 36 degrees 0 minutes 7 seconds West a distance of 54.62 feet to a point; thence
- 6. South 30 degrees 50 minutes 49 seconds West a distance of 57.98 feet to a point; thence
- 7. South 27 degrees 53 minutes 30 seconds West a distance of 112.72 feet to a point; thence
- 8. South 22 degrees 31 minutes 30 seconds West a distance of 42.94 feet to a point; thence
- 9. South 9 degrees 37 minutes 34 seconds West a distance of 43.34 feet to a point; thence
- 10. South 4 degrees 35 minutes 27 seconds East a distance of 39.27 feet to a point; thence
- 11. South 14 degrees 19 minutes 23 seconds East a distance of 32.72 feet to a point; thence
- 12. South 17 degrees 54 minutes 12 seconds East a distance of 60.30 feet to a point; thence
- 13. South 19 degrees 59 minutes 56 seconds East a distance of 82.73 feet to a point; thence
- 14. South 14 degrees 14 minutes 56 seconds East a distance of 55.56 feet to a point; thence
- 15. South 3 degrees 31 minutes 23 seconds East a distance of 59.40 feet to a point; thence
- 16. South 7 degrees 31 minutes 56 seconds West a distance of 55.96 feet to a point; thence
- 17. South 20 degrees 22 minutes 58 seconds West a distance of 67.18 feet to a point; thence

- 18. South 30 degrees 40 minutes 38 seconds West a distance of 63.24 feet to a point; thence
- 19. South 39 degrees 15 minutes 21 seconds West a distance of 71.15 feet to a point; thence
- 20. South 45 degrees 20 minutes 38 seconds West a distance of 53.99 feet to a point;

thence leaving the centerline of said Ilesboro Road and continuing with a division line through said tracts that this survey is a part for the next 3 calls:

- 1. South 89 degrees 55 minutes 51 seconds West a distance of 864.49 feet to an iron pin set, passing an iron pin set at a distance of 31.93 feet and passing a point in the west line of said East Half of the Southeast Quarter at a distance of 180.75 feet; thence
- 2. North 5 degrees 28 minutes 51 seconds East a distance of 877.38 feet to an iron pin set; thence
- 3. North 83 degrees 41 minutes 52 seconds East a distance of 1204.80 feet to the **Point of Beginning** and containing 20.225 acres more or less, being 6.253 acres more or less in the East Half of the Southeast Quarter of Section 21 and being 13.972 acres more or less in the West Half of the Southeast Quarter of Section 21, passing an iron pin set at a distance of 1150.22 feet and passing a point in the west line of said East Half of the Southeast Quarter at a distance of 664.55 feet and being and subject to the right-of way (40 feet wide) of Ilesboro Road (C-272), restrictions, reservations, zoning and easements of record.

All iron pins set are 5/8" steel rebar, 30 inches in length with a 1-1/4" diameter blue plastic cap stamped "Kinnison PS 8231".

All Deed Volumes and Official Record Books are referenced to the Hocking County Recorder's Office.

Bearings are based upon the South 27 degrees 53 minutes 30 seconds West line (NAD-83, Ohio South) of the centerline of Ilesboro Road. All other bearings are from angles and distances as measured in the field and tied by GPS to the ODOT CORS stations.

A survey of this property was completed on March 7, 2021 under the supervision of Michael A. Kinnison, Engineer and Surveyor, 218 E. 2nd Street, Wellston, Ohio. Registered Surveyor Number 8231.

KINWISON

APPROVED MATHEMATICALLI

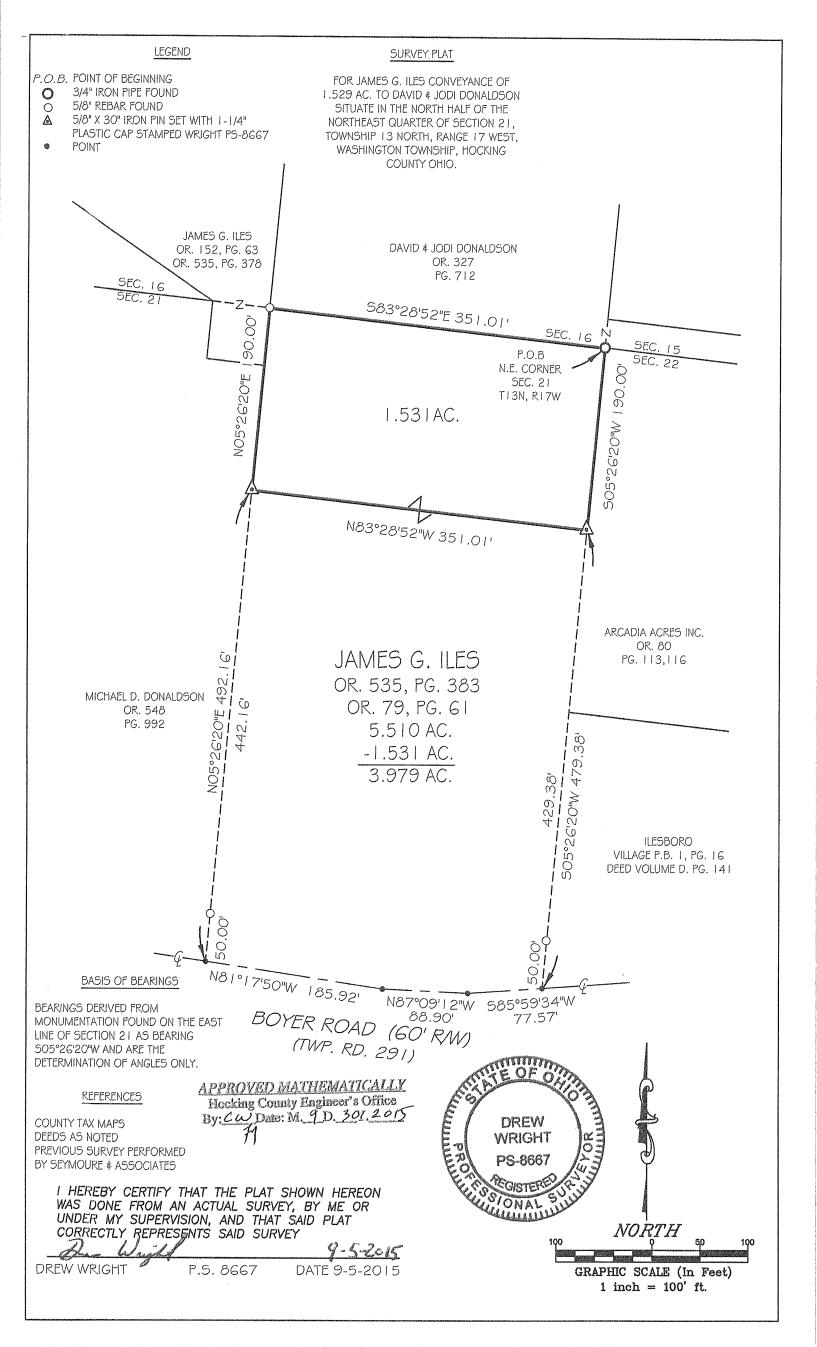
Hocking County Engineer's Office

By: Date: M. Z.D. 6 Y2041

Michael A. Kinnison, P.L.S. No. 8231

3/8/22

Date



DESCRIPTION OF 1.531AC.

Being a part of the tract of land that is now or formerly in the name of James G. Iles as recorded in the Official Record 535 at Page 338 and Official Record 79 at Page 61, Hocking County Recorder's Office, said tract being part of the north half of the northeast quarter of Section 21, T13N, R17W, Washington Township, Hocking County, State of Ohio and being more particularly described as follows:

Beginning at a 3/4" iron pipe found on the northeast corner of Section 21;

Thence along the east line of Section 21, South 05 degrees 26 minutes 20 seconds West, 190.00 feet to a 5/8" X 30" iron pin with a plastic identification cap set;

Thence along the new division line North 83 degrees 28 minutes 52 seconds West, 351.01 feet to a 5/8"X30" iron pin with a plastic identification cap set;

Thence North 05 degrees 26 minutes 20 seconds East, 190.00 feet to a 5/8" rebar found;

Thence along the north line of said section, South 83 degrees 28 minutes 52 seconds East a distance of 351.01 feet to the place of beginning, containing 1.531 acres, more or less, and subject to all easements of record.

The bearings used in the above described tract were based on the east line of Section 21 as bearing South 05 degrees 26 minutes 20 seconds West and are for the determination of angles only. All 5/8" X 30" iron pins with a plastic identification cap set are stamped "Wright PS-8667". For additional information see plat of survey made in conjunction with and considered an integral part of this description.

DREW WRIGHT

The above described tract was surveyed by Drew Wright, P.S. 8667, September 5, 2015.

Drew Wright

Ohio Professional Surveyor No. 8667

APPROVED MATHEMATICALLY
Hocking County Engineer's Office
By: 44 Date: M. 7 D. 304.2015

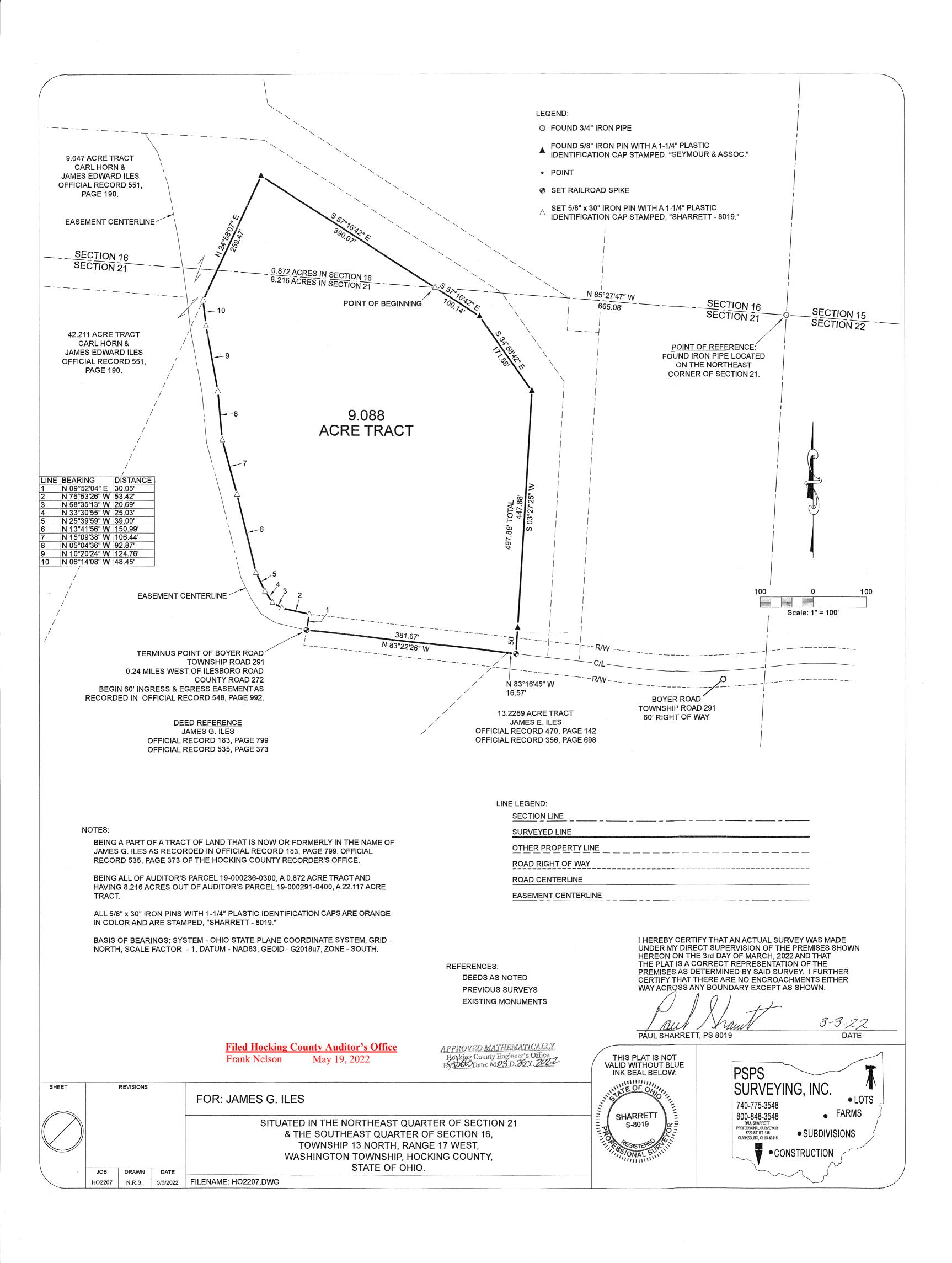


EXHIBIT "A" (9.088 ACRE TRACT)

Being a part of a tract of land that is now or formerly in the name of James G. Iles as recorded in Official Record 183, Page 799 and Official Record 535, Page 373 of the Hocking County Recorder's Office, said tract being situated in the northeast quarter of Section 21 and the southeast quarter of Section 16, Township 13 North, Range 17 West, Washington Township, Hocking County, State of Ohio and being more particularly described as follows:

Beginning for reference on a 3/4" iron pipe located on the northeast corner of Section 21;

Thence along the north line of Section 21, North 85° 27' 47" West a distance of 665.08 feet to a 5/8" iron pin with a 1-1/4" plastic identification cap set on the property line of a 42.211 acre tract (Official Record 551, Page 190), said iron pin being the principal place of beginning of the tract herein described;

Thence along the property line of the 42.211 acre tract the following three (3) courses:

- 1. South 57° 16' 42" East a distance of 100.14 feet to a 5/8" iron pin with a 1-1/4" plastic identification cap found stamped "SEYMOUR & ASSOCIATES",
- 2. South 34° 58' 42" East a distance of 171.58 feet to a 5/8" iron pin with a 1-1/4" plastic identification cap found stamped "SEYMOUR & ASSOCIATES", and;
- 3. South 03° 27' 25" West, passing a 5/8" iron pin with a 1-1/4" plastic identification cap found stamped "SEYMOUR & ASSOCIATES" at 447.88 feet, going a total distance of 497.88 feet to a railroad spike set in the center of Boyer Road (Township Road 291);

Thence along the center of Boyer Road the following two (2) courses:

- 1. North 83° 16' 45" West a distance of 16.57 feet to a point, and;
- 2. North 83° 22' 26" West a distance of 381.67 feet to a railroad spike set on the terminus point of Boyer Road;

Thence leaving the center of Boyer Road and with a line through the grantor's property, North 09° 52' 04" East a distance of 30.05 feet to a 5/8" iron pin with a 1-1/4" plastic identification cap set on the easterly line of a 60.00 foot wide ingress and egress easement as recorded in Official Record 548, Page 992);

Thence continuing with a line through the grantor's property being along the easterly line of the 60.00 foot wide ingress and egress easement the following nine (9) courses:

- 1. North 76° 53' 26" West a distance of 53.42 feet to a 5/8" iron pin with a 1-1/4" plastic identification cap set,
- 2. North 58° 35' 13" West a distance of 20.69 feet to a 5/8" iron pin with a 1-1/4" plastic identification cap set,
- 3. North 33° 30' 55" West a distance of 25.03 feet to a 5/8" iron pin with a 1-1/4" plastic identification cap set,
- 4. North 25° 39' 59" West a distance of 39.00 feet to a 5/8" iron pin with a 1-1/4" plastic identification cap set,
- 5. North 13° 41' 56" West a distance of 150.99 feet to a 5/8" iron pin with a 1-1/4" plastic identification cap set,
- 6. North 15° 09' 38" West a distance of 106.44 feet to a 5/8" iron pin with a 1-1/4" plastic identification cap set,
- 7. North 05° 04' 36" West a distance of 92.87 feet to a 5/8" iron pin with a 1-1/4" plastic identification cap set,

[continued on page 2]

EXHIBIT "A"

8. North 10° 20' 24" West a distance of 124.76 feet to a 5/8" iron pin with a 1-1/4" plastic identification cap set, and;

9. North 06° 14' 08" West a distance of 48.45 feet to a 5/8" iron pin with a 1-1/4" plastic identification cap set on the property line of a 42.211 acre tract (Official Record 551, Page 190);

Thence leaving the easterly line of the 60.00 foot wide ingress and egress easement and along the property line of the 42.211 acre tract the following two (2) courses:

1. North 24° 58' 07" East a distance of 259.47 feet to a 5/8" iron pin with a 1-1/4" plastic identification cap found stamped "SEYMOUR & ASSOCIATES", and:

2. South 57° 16' 42" East a distance of 390.07 feet to the 5/8" iron pin with a 1-1/4" plastic identification cap set **principal place of beginning**, containing **9.088** acres more or less and being subject to the right of way of Boyer Road (Township Road 291 / 60' Right of Way) and all other legal easements of record.

All 5/8" x 30" iron pins with 1-1/4" plastic identification caps set are stamped, "SHARRETT - 8019".

Basis of bearings: SYSTEM - OHIO STATE PLANE COORDINATE SYSTEM, GRID - NORTH, SCALE FACTOR - 1, DATUM - NAD83, GEOID - g2018u7, ZONE - SOUTH.

The above described tract was surveyed by Paul R. Sharrett, Ohio Professional Surveyor No. 8019, March 3, 2022 [HO2207].

Paul Sharrett, PS 8019

Date

SHARRET

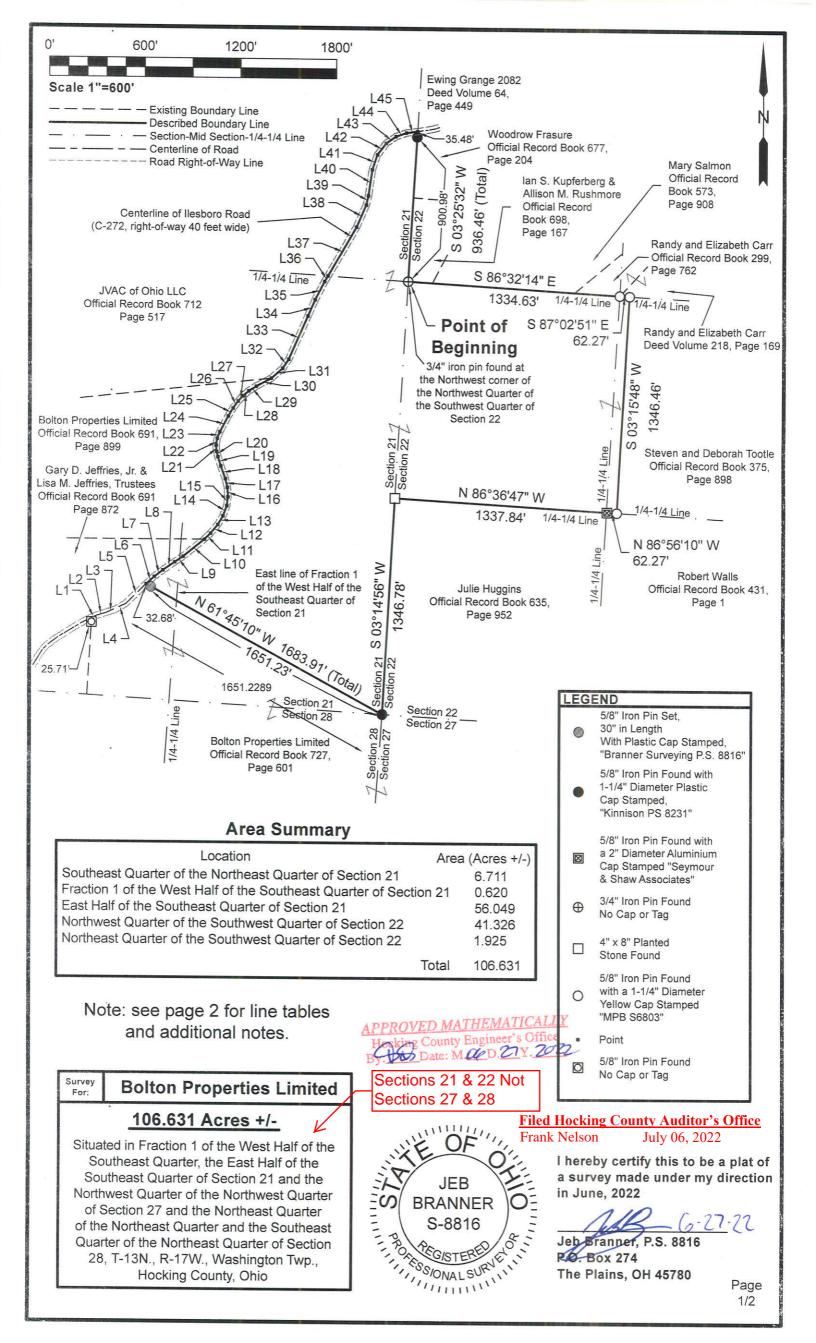
APPROVED MATHEMATICALLY
Hecking County Engineer's Office

By: 120 Date: MO3 D 25 Y 2022

Filed Hocking County Auditor's Office

Frank Nelson

May 19, 2022



	Line Table	
LINE	BEARING	DISTANCE
L1	N 64°01'34" E	24.22'
L2	N 72°21'20" E	74.96'
L3	N 72°55'01" E	50.51'
L4	N 60°34'48" E	81.95'
L5	N 46°10'13" E	177.57'
L6	N 47°50'25" E	68.32'
L7	N 52°56'30" E	68.39'
L8	N 56°02'22" E	88.97'
L9	N 56°02'22" E	63.59'
L10	N 51°01'45" E	171.81'
L11	N 45°20'38" E	53.99'
L12	N 39°15'21" E	71.15'
L13	N 30°40'38" E	63.24'
L14	N 20°22'58" E	67.18'
L15	N 07°31'56" E	55.96'
L16	N 03°31'23" W	59.40'
L17	N 14°14'56" W	55.56'
L18	N 19°59'56" W	82.73'
L19	N 17°54'12" W	60.30'
L20	N 14°19'23" W	32.72'
L21	N 04°35'27" W	39.27'
L22	N 09°27'34" E	43.34'
L23	N 22°31'30" E	42.94'
L24	N 27°53'30" E	112.72'
L25	N 30°50'49" E	57.98'
L26	N 36°00'07" E	54.62'
L27	N 42°23'28" E	44.26'
L28	N 50°01'14" E	48.20'
L29	N 57°52'44" E	54.63'
L30	N 61°41'33" E	107.33'
L31	N 48°50'39" E	94.30'
L32	N 33°48'18" E	67.32'
L33	N 24°00'30" E	295.99'
L34	N 23°57'55" E	111.52'
L35	N 27°15'15" E	128.34'
L36	N 30°24'10" E	40.88'
L37	N 30°24'10" E	351.83'
L38	N 23°46'56" E	150.21'
L39	N 13°30'14" E	59.29'
L40	N 08°10'05" E	164.70'
L41	N 18°45'02" E	99.39'
L42	N 37°27'19" E	90.57'
L'43	N 54°35'52" E	75.00'
L44	N 70°45'05" E	70.23'
L45	N 82°18'36" E	70.22'

Notes:

- 1. There may be additional easements, restrictions and/or matters not shown on this survey which may be found in the public records of this county.
- 2. Underground utilities were not located unless otherwise noted.
- 3. Interior improvements were not located unless otherwise noted.
- 4. This plat of survey is based upon a sample plat of survey as designated on the Professional Land Surveyors of Ohio, Inc. brochure and adopted by this county.

Reference Documents

- 1. Deeds and Prior as listed
- 2. Prior Surveys
- 3. Tax Plats
- 4. Geographical Information Systems
- 5. Existing Monuments
- 6. County and City Maps
- 7. Survey and Plat of

244.497 +/- Acres by

Michael A. Kinnison P.S. 8231 dated 3-8-2021

RECEIVED

JUN 27 2022

HOCKING COUNTY ENGINEERS OFFICE

Bearings are based upon the South 86 Degrees 32 Minutes 14 Seconds East line (Nad-83, Ohio South) of the North line of the Northwest Quarter of the Southwest Quarter of Section 22, Washington Township as per prior survey by Michael A. Kinnison P.S. 8231, dated 3-8-2021

Filed Hocking County Auditor's Office

Frank Nelson

July 06, 2022

APPROVED MATHEMATICALLY
Hocking County Engineer's Office
By: Date: MOD 274, 2022

ATTENTION:

THIS PLAT OF SURVEY REPRESENTS
THE MINIMUM STANDARDS FOR BOUNDARY
SURVEYS IN THE STATE OF OHIO AS
ADOPTED BY 5-1-80 OF THE ADMINISTRATIVE
CODE CHAPTER 4733-37. LOCAL GOVERNING
REQUIREMENTS IF MORE STRINGENT,
SHALL BE ADHERED TO.



I hereby certify this to be a plat of a survey made under my direction in June, 2022

Jeb Branner, P.S. 8816

P.O. Box 274

The Plains, OH 45780

Page 2/2

Survey for Bolton Properties Limited 106.631 Acres more or less

Situated in the State of Ohio, County of Hocking, Township of Washington, being in Fraction 1 of the West Half of the Southeast Quarter, the East Half of the Southeast Quarter and the Southeast Quarter of the Northeast Quarter of Section 21 and the Northwest Quarter of the Southwest Quarter and the Northeast Quarter of the Southwest Quarter of Section 22, Township 13N., Range 17W. and being a part of the original tract as transferred to Bolton Properties Limited and recorded in Official Record Book 727, Page 601 and being bounded and described as follows:

Beginning at a 3/4" iron pin found (no cap or tag) at the northwest corner of said Northwest Quarter of the Southwest Quarter of Section 22, being in the east line of said Section 21, being in the west line of said Section 22, being the southwesterly corner of a tract as conveyed to Ian S. Kupferberg and Allison M. Rushmore and recorded in Official Record Book 698, Page 167 and being the principle **Point of Beginning** of this survey;

thence leaving the east line of said Section 21 and the west line of said Section 22 and with the north line of said Northwest Quarter of the Southwest Quarter of Section 22, being the southerly line of said tract as conveyed to Ian S. Kupferberg and Allison M. Rushmore and continuing with a line being the southerly lines of a tract as conveyed to Mary Salmon and recorded in Official Record Book 573, Page 908 and a tract as conveyed to Randy and Elizabeth Carr and recorded in Official Record Book 299, Page 762, **South 86 degrees 32 minutes 14 seconds East a distance of 1334.63 feet** to a 5/8" iron pin found with a 1-1/4" diameter yellow plastic cap stamped "MPB S6803", being the northeast corner of said Northwest Quarter of the Southwest Quarter of Section 22, being the northwest corner of said Northeast Quarter of the Southwest Quarter of Section 22, being the southeasterly corner of said tract as conveyed to Randy and Elizabeth Carr and recorded in Official Record Book 299, Page 762, being the southwesterly corner of tracts as conveyed to Randy and Elizabeth Carr and recorded in Deed Volume 218, Page 169;

thence with the north line of said Northeast Quarter of the Southwest Quarter of Section 22, being the southerly line of said tracts as conveyed to Randy and Elizabeth Carr and recorded in Deed Volume 218, Page 169, South 87 degrees 2 minutes 51 seconds East a distance of 62.27 feet to a 5/8" iron pin found with a 1-1/4" diameter yellow plastic cap stamped "MPB S6803", being in the north line of said Northeast Quarter of the Southwest Quarter of Section 22, being in the southerly line of said tracts as conveyed to Randy and Elizabeth Carr and recorded in Deed Volume 218, Page 169, being the northwesterly corner of a tract as conveyed to Steven and Debra Tootle and recorded in Official Record Book 375, Page 898;

thence leaving the north line of said Northeast Quarter of the Southwest Quarter of Section 22 and with the westerly line of said tract as conveyed to Steven and Debra Tootle, **South 3 degrees 15 minutes 48 seconds West a distance of 1346.46 feet** to a 5/8" iron pin found with a 1-1/4" diameter yellow plastic cap stamped "MPB S6803", being in the south line of said Northeast Quarter of the Southwest Quarter of Section 22, being the southwesterly corner of said tract as

conveyed to Steven and Debra Tootle, being in the northerly line of a tract as conveyed to Robert Walls and recorded in Official Record Book 431, Page 1;

thence with the south line of said Northeast Quarter of the Southwest Quarter of Section 22, being the northerly line of said tract as conveyed to Robert Walls, North 86 degrees 56 minutes 10 seconds West a distance of 62.27 feet to a 5/8" iron pin found with a 2" diameter aluminum cap stamped "Seymour & Shaw Associates", being the southwest corner of said Northeast Quarter of the Southwest Quarter of Section 22, being the southeast corner of said Northwest Quarter of the Southwest Quarter of Section 22, being the northwesterly corner of said tracts as conveyed to Robert Walls, being the northeasterly corner of a tract as conveyed to Julie Huggins and recorded in Official Record Book 635, Page 952;

thence with the south line of said Northwest Quarter of the Southwest Quarter of Section 22, being the northerly line of said tract as conveyed to Julie Huggins, North 86 degrees 36 minutes 47 seconds West a distance of 1337.84 feet to a 4" x 8" planted stone found, being the southwest corner of said Northwest Quarter of the Southwest Quarter of Section 22, being in the east line of said East Half of the Southeast Quarter of Section 21, being in the east line of said Section 21, being in the west line of said Section 22, being the northwesterly corner of said tract as conveyed to Julie Huggins;

thence with the east line of said East Half of the Southeast Quarter of Section 21, being the east line of said Section 21, being the west line of said Section 22, being the westerly line of said tract as conveyed to Julie Huggins, South 3 degrees 14 minutes 56 seconds West a distance of 1346.78 feet to a 5/8" iron pin found with a 1 1/4" diameter blue plastic cap stamped "Kinnison PS 8231", being the southeast corner of said East Half of the Southeast Quarter of Section 21, being the northeast corner of said Northeast Quarter of the Northeast Quarter of Section 28, being the northwest corner of said Northwest Quarter of the Northwest Quarter of Section 27, being the southeast corner of said Section 21, being the northwest corner of said Section 28, being the northwest corner of said Section 27, being the southwesterly corner of said tract as conveyed to Julie Huggins;

thence leaving the southeast corner of said Section 21, the northeast corner of said Section 28 and the northwest corner of said Section 27 and along a new line created by this survey through the lands of Bolton Properties Limited and recorded in Official Record Book 727, Page 601, North 61 degrees 45 minutes 10 seconds West a distance of 1683.91 feet to a point in Ilesboro Road (C-272, right-of- way 40 feet wide), passing an iron pin set at a distance of 1651.23 feet;

thence with the centerline of said Ilesboro Road and being the west lines of Gary D. Jeffries Jr. and Lisa M. Jeffries and recorded in Official Record Book 691, Page 872, Bolton Properties Limited and recorded in Official Record Book 691, Page 899, and of JVAC of Ohio LLC and recorded in Official Record Book 712, Page 517 for the next 40 calls:

- 1. North 47 degrees 50 minutes 25 seconds East a distance of 68.32 feet to a point; thence
- 2. North 52 degrees 56 minutes 30 seconds East a distance of 68.39 feet to a point; thence
- 3. North 56 degrees 2 minutes 22 seconds East a distance of 88.97 feet to a point, being the northeast corner of said Fraction 1 of the West Half of the Southeast Quarter of Section 21, being in the west line of said East Half of the Southeast Quarter of Section 21; thence leaving the northeast corner of said Fraction 1 of the West Half of the Southeast Quarter of Section 21 and

the west line of said East Half of the Southeast Quarter of Section 21

- 4. North 56 degrees 2 minutes 22 seconds East a distance of 63.59 feet to a point; thence
- 5. North 51 degrees 1 minutes 45 seconds East a distance of 171.81 feet to a point, being the northeasterly corner of said tract as conveyed to Gary D. Jeffries Jr. and Lisa M. Jeffries and recorded in Official Record Book 691, Page 872, being the southeasterly corner of said tract as conveyed to Bolton Properties Limited and recorded in Official Record Book 691, Page 899; thence
- 6. North 45 degrees 20 minutes 38 seconds East a distance of 53.99 feet to a point; thence
- 7. North 39 degrees 15 minutes 21 seconds East a distance of 71.15 feet to a point; thence
- 8. North 30 degrees 40 minutes 38 seconds East a distance of 63.24 feet to a point; thence
- 9. North 20 degrees 22 minutes 58 seconds East a distance of 67.18 feet to a point; thence
- 10. North 7 degrees 31 minutes 56 seconds East a distance of 55.96 feet to a point; thence
- 11. North 3 degrees 31 minutes 23 seconds West a distance of 59.40 feet to a point; thence
- 12. North14 degrees 14 minutes 56 seconds West a distance of 55.56 feet to a point; thence
- 13. North 19 degrees 59 minutes 56 seconds West a distance of 82.73 feet to a point; thence
- 14. North 17 degrees 54 minutes 12 seconds West a distance of 60.30 feet to a point; thence
- 15. North 14 degrees 19 minutes 23 seconds West a distance of 32.72 feet to a point; thence
- 16. North 4 degrees 35 minutes 27 seconds West a distance of 39.27 feet to a point; thence
- 17. North 9 degrees 27 minutes 34 seconds East a distance of 43.34 feet to a point; thence
- 18. North 22 degrees 31 minutes 30 seconds East a distance of 42.94 feet to a point; thence
- 19. North 27 degrees 53 minutes 30 seconds East a distance of 112.72 feet to a point; thence
- 20. North 30 degrees 50 minutes 49 seconds East a distance of 57.98 feet to a point; thence
- 21. North 36 degrees 0 minutes 7 seconds East a distance of 54.62 feet to a point; thence
- 22. North 42 degrees 23 minutes 28 seconds East a distance of 44.26 feet to a point; thence
- 23. North 50 degrees 1 minutes 14 seconds East a distance of 48.20 feet to a point; thence
- 24. North 57 degrees 52 minutes 44 seconds East a distance of 54.63 feet to a point; thence
- 25. North 61 degrees 41 minutes 33 seconds East a distance of 107.33 feet to a point, being

the northeasterly corner of said tract as conveyed to Bolton Properties Limited and the southeasterly corner of said tract as conveyed to JVAC of Ohio LLC and recorded in Official Record Book 712, Page 517; thence

- 26. North 48 degrees 50 minutes 39 seconds East a distance of 94.30 feet to a point; thence
- 27. North 33 degrees 48 minutes 18 seconds East a distance of 67.32 feet to a point; thence
- 28. North 24 degrees 0 minutes 30 seconds East a distance of 295.99 feet to a point; thence
- 29. North 23 degrees 57 minutes 55 seconds East a distance of 111.52 feet to a point; thence
- 30. North 27 degrees 15 minutes 15 seconds East a distance of 128.34 feet to a point; thence
- 31. North 30 degrees 24 minutes 10 seconds East a distance of 40.88 feet to a point, being in the north line of said East Half of the Southeast Quarter of Section 21, being in the south line of said Southeast Quarter of the Northeast Quarter of Section 21; thence leaving the north line of said East Half of the Southeast Quarter of Section 21 and the south line of said Southeast Quarter of the Northeast Quarter of Section 21
- 32. North 30 degrees 24 minutes 10 seconds East a distance of 351.83 feet to a point; thence
- 33. North 23 degrees 46 minutes 56 seconds East a distance of 150.21 feet to a point; thence
- 34. North 13 degrees 30 minutes 14 seconds East a distance of 59.29 feet to a point; thence
- 35. North 8 degrees 10 minutes 5 seconds East a distance of 164.70 feet to a point; thence
- 36. North 18 degrees 45 minutes 2 seconds East a distance of 99.39 feet to a point; thence
- 37. North 37 degrees 27 minutes 19 seconds East a distance of 90.57 feet to a point; thence
- 38. North 54 degrees 35 minutes 52 seconds East a distance of 75.00 feet to a point; thence
- 39. North 70 degrees 45 minutes 5 seconds East a distance of 70.23 feet to a point; thence
- 40. North 82 degrees 18 minutes 36 seconds East a distance of 70.22 feet to a point, being in the east line of said Southeast Quarter of the Northeast Quarter of Section 21, being in the east line of said Section 21, being in the west line of said Section 22, being the northwesterly corner of a tract as conveyed to Woodrow Frasure and recorded in Official Record Book 677, Page 204;

thence leaving the centerline of said Ilesboro Road and with the east line of said Southeast Quarter of the Northeast Quarter of Section 21, being the east line of said Section 21, being the west line of said Section 22, being the westerly line of said tract as conveyed to Woodrow Frasure and continuing with the west line of said tract as conveyed to Ian S. Kupferberg and Allison M. Rushmore and recorded in Official Record Book 698, Page 167, South 3 degrees 25 minutes 32 seconds West a distance of 936.46 feet to the Point of Beginning and containing 106.631 acres more or less, passing a 5/8" iron pin found with a 1 1/4" diameter blue plastic cap stamped "Kinnison PS 8231", at a distance of 35.48 feet and being 6.711 acres more or less in

the Southeast Quarter of the Northeast Quarter of Section 21, being 0.620 acres more or less in Fraction 1 of the West Half of the Southeast Quarter of Section 21, being 56.049 acres more or less in East Half of the Southeast Quarter of Section 21, being 41.326 acres more or less in the Northwest Quarter of the Southwest Quarter of Section 22, and being 1.925 acres more or less in the Northeast Quarter of the Southwest Quarter of Section 22, and being and subject to the right-of way (40 feet wide) of Ilesboro Road (C-272), restrictions, reservations, zoning and easements of record.

All iron pins set are 5/8" rebar, 30 inches in length with a 1-1/4" diameter red plastic cap stamped "Branner Surveying P.S. 8816".

All Deed Volumes and Official Record Books are referenced to the Hocking County Recorder's Office.

Bearings are based upon the South 86 degrees 32 minutes 14 seconds East line (NAD-83, Ohio South) of the north line of the Northwest Quarter of the Southwest Quarter of Section 22, Washington Township as per prior survey by Michael A. Kinnison P.S. 8231, dated 3/8/2021.

The above description is based on a survey by and a field survey completed June, 2022 by Jeb Branner, P.S. 8816

JEB
BRANNER
S-8816

PEGISTERED

SSIONAL SURVEY

SSIONAL SURVEY

STATE OF OHIO

JEB
BRANNER
S-8816

APPROVED MATHEMATICALLY
Holling County Engineer's Office
By: Date: M.C. D. 214, 2022

RECEIVED

JUN 2/2022

HOCKING COUNTY ENGINEERS OFFICE

Filed Hocking County Auditor's Office
Frank Nelson July 06, 2022