

EXHIBIT "A"

Being a part of the tract of land that is now or formerly in the name of Mary Elkins as recorded in Deed Book 220 at page 382, Hocking County Recorder's Office, said tract being part of the southeast quarter of Section 23, T13N, R17W, Washington Township, Hocking County, State of Ohio, and being more particularly described as follows:

Beginning at a 5/8" X 30" iron pin with a plastic identification cap found on the southwest corner of Lot 2 of the Meadows Subdivision as recorded in Plat Cabinet 1 at page 178 B and the grantor's northwest corner;

Thence along the grantor's north line and the south line of Lot 2, South 89 degrees 13 minutes 25 seconds East, passing through a 5/8" X 30" iron pin with a plastic identification cap found at 559.85 feet, going a total distance of 609.85 feet to a point in the center of County Road 296, the grantor's northeast corner and the southeast corner of Lot 2;

Thence along the center of said road and the grantor's east line, South 05 degrees 44 minutes 13 seconds East a distance of 349.25 feet to a point;

Thence leaving the center of said road and with a new line through the grantor's land, North 89 degrees 13 minutes 25 seconds West, passing through a 5/8" X 30" iron pin with a plastic identification cap set at 50.00 feet, going a total distance of 648.01 feet to a 5/8" X 30" iron pin with a plastic identification cap set on the grantor's west line;

Thence along the grantor's west line, North 00 degrees 32 minutes 05 seconds East a distance of 347.00 feet to the place of beginning, containing 5.010 acre, more or less, and subject to the right-of-way of County Road 296 and all easements of record.

All 5/8" X 30" iron pins with plastic identification caps set and found are stamped "Seymour & Associates".

The bearings used in the above described tract were based on the west line of the southeast quarter of Section 23 as bearing North 00 degrees 32 minutes 05 seconds East and are for the determination of angles only.

The above described tract was surveyed by George F. Seymour, Ohio Professional Surveyor No. 6044, in December of 1997.

Approved - Mathematically Hocking County Engineer's office

Hocking County Engineer's office to July Date 1-5-98

114. 8. 141

SULL VIOLENTIANO

BY Co Planning Common ATE 9-22-97



I hereby certify that an actual survey was made under my direct supervision of the TIBN, RITHER TIBN, RITHER TO BE CONSTRUCTION TWO TO BE CONSTRUCTION TWO TO BE CONSTRUCTION TWO TO BE CONSTRUCTION TWO TO BE CONSTRUCTION TO BE CONSTRUCTION TO BE CONSTRUCTION TWO TO BE CONSTRUCTION TO BE CONSTRUCTIO	es as determined by said survey.
GEORGE SON DE DE PROPESSIONAL SURVETOR NO. 1941 SERVICIAN SON DE	2"E & &
S.6044 S.89°13'25" E 579.854' JERRY FISHER 113.444 ROKEITH ENTERPRISES INC. 219-25	2"E & &
ROKEITH ENTERPRISES INC. 219-25	1 1 1 1 1 1 1 1 1 1 1 1 1 1 1 1 1 1 1
219-25	1 1 1 1 1 1 1 1 1 1 1 1 1 1 1 1 1 1 1
	\$ 5°44'1 \$ 1468
	1 1 1 2
80 .3 3 .3 .3 .3 .3 .3 .3 .3 .3 .3 .3 .3 .	1
oved - Mathematically County Engineer's office Fur Date 10-16-91	ROKEITH
PNCES	
ENCES reds as noted bunty tax maps revious surveys kisting monuments	
NOTE: Bearings based on a previous survey and are for the determination of angles only.	0,09" E 602.487
LEGEND	5 50
O = 5/8" iron pin with a plastic identification cap set stamped "Seymour-6044" = stone found \[\sum_{=} = 2 \frac{1}{2} \] iron pipe found	11
CALE Point	30,5
100' 200' = 100' 583° 52 13" W 707.498' 195-241	
SING A PART OF THE WEST 1/2 SE SOUTHEAST 1/4 OF SECTION 23, SN, R17W, WASHINGTON TOWNSHIP,	consultants [614]-385-4349

EXHIBIT "A"

Being a part of the tract of land that is now or formerly in the name of Rokeith Enterprises Inc., as recorded in Deed Book 219 at page 25, Hocking County Recorder's Office, said tract being situated in the west half of the southeast quarter of Section 23, T13N, R17W, Washington Township, Hocking County, State of Ohio and more particularly described as follows:

Beginning at a 5/8" iron pin with a plastic identification cap set on the west line of the southeast quarter of Section 23 from which the northwest corner of the southeast quarter of said section bears North 0 degrees 32 minutes 05 seconds East a distance of 511.3 feet;

Thence leaving said west line, South 89 degrees 13 minutes 25 seconds East, passing through a 5/8" iron pin with a plastic identification cap set at 579.854 feet, going a total distance of 609.854 feet to a point in the center of County Rd. No. 296;

Thence along the center of said county road the following two courses:

- [1] South 5 degrees 44 minutes 12 seconds East a distance of 540.487 feet to a point; and,
- [2] South 5 degrees 10 minutes 09 seconds East a distance of 602.487 feet to a point;

Thence leaving the center of said county road, South 83 degrees 52 minutes 13 seconds West, passing through a 5/8" iron pin with a plastic identification cap set at 30.0 feet, going a total distance of 737.498 feet to a 5/8" iron pin with a plastic identification cap set on the west line of the southeast quarter of Section 23;

Thence along said west line the following two courses:

- [1] North 1 degree 07 minutes 10 seconds East a distance of 366.607 feet to a stone found; and,
- [2] North O degrees 32 minutes 05 seconds East a distance of 858.331 feet to the place of beginning, containing 18.2496 acres, more or less, and subject to the right of way of County Road No. 296 and all easements of record.

The bearings used in the above described tract were derived from a previous survey and are for the determination of angles only.

The above described tract was surveyed by George F. Seymour, Ohio Professional Surveyor No. 6044, August 7, 1991.

Approved - Mathematically
Hocking County Engineer's office
Ev ## 4121 Date 10-16-91

Seymour-Shaw & Associates, Inc.

Consulting Engineers & Surveyors 615 WALHONDING AVE. 614 - 385-4349 GEORGE F. SEYMOUR, P.S. NOTE: BEARINGS BEING A PART OF THE NORTH EAST DERIVED FROM QUARTER OF THE NORTHWEST QUARTER PREVIOUS SURVEY. SECTION 23 , TOWNSHIP-13-NORTH RANGE-17- WEST, WASHINGTON TOWNSHIP HOCKING COUNTY, STATE OF OHIO IRF) NECOR OF NEIL OF NWILL, SEC 23, 7-13, N R-17, W, WASHINGTON TUP. LEGEND 0-46" IRON PIN WPLASTIC ID CAP SET €-98" IRON PIN FOUND EXISTING FENCE 1.0422 Ac. ± REFERENCES 1880 TAX PLAT 3 CURRENT TAX PLATS DEEDS: AS NOTED Approved - Mathematically Hocking County Engineer's office _Date_5-12-53 SUBDIVISION REGULATIONS WAIVED PENDING HEALTH DEPT. APPROVAL DATE 5-12-83 PLAT PREPARED FROM AN ACTUAL SURVEY MADE MAY 4th, 1983 by OHIO RECASTERED SURVEYOR No.6044

Seymour-Shaw & Associates, Inc.

Consulting Engineers & Surveyors

WILLIAM R. SHAW, P.E., P.S. GEORGE F. BEYMOUR, P.B. PHONE OAK ASA

615 WALHONDING AVE

Description of Survey for Clyde Tolliver

Being a part of the tract of land transferred to Clyde Tolliver recorded in Deed Book 127 at page 273, Hocking County Recorder's Office, said tract being situated in northeast quarter of the north-west quarter of Section 23, T13N, R17W, Washington Township, Hocking County, State of Ohio, and more particularly described as follows:

Beginning at a 5/8" iron pin found on the northeast corner of the northeast quarter of the northwest quarter of Section 23, T13N, R17W;

Thence with the east line of the northwest guarter, South 0° 24' 17" West a distance of 246.08 feet to a point;

Thence leaving the east line of said northwest quarterand with an existing fence the following three courses:

- (1)North 71° 05° 06" West, passing through a 5/8" iron pin with a plastic identification cap set at 4.06 feet, going a total distance of 195.39 feet to a 5/8" iron pin with a plastic identification cap set; (2)North 41° 47° 22" West a distance of 75.13 feet to a 5/8" iron pin
- (2)North 41° 47° 22" West a distance of 75.13 feet to a 5/8" iron pin with a plastic identification cap set;
- (3)North 13° 16' 23" East a distance of 127.25 feet to a 5/8" iron pin with a plastic identification cap set in the fence on the north line of Section 23;

Thence with the north line of said section, North 89° 12' 32" East a distance of 207.44 feet to the place of beginning, containing 1.0422 acres, more or less, subject to the right of way of County Road 296.

The bearings used in the above described tract were taken from a previous survey and are for the determination of angles only.

The above described tract was surveyed by George F. Seymour, Ohio Registered Surveyor No. 6044, May 4, 1983.

Approved - Mathematically
Hocking County Engineer's office
By 17 Pul Data 5-12-83

SUBDIVISION REGULATIONS WAIVED PENDING HEALTH DEPT. APPROVAL

a hard a sure from the first that the same of the state of the

M DAIE 5-12-83

APPROVED LOGAN-HOCKING COUNTY HEALTH DEPT.

Date 8-9-83

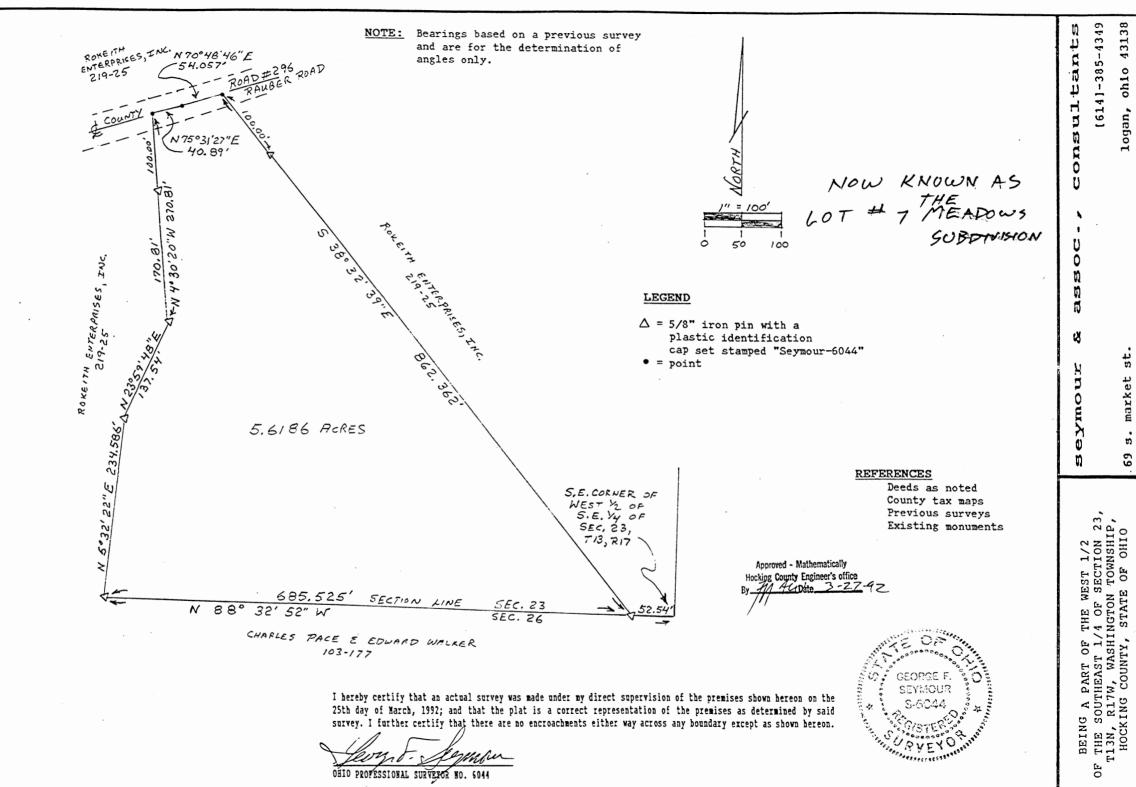


EXHIBIT "A"

Being a part of the tract of land that is now or formerly in the name of Rokeith Enterprises, Inc. as recorded in Deed Book 219 at page 25, Hocking County Recorder's Office, said tract being situated in the west half of the southeast quarter of Section 23, T13N, R17W, Washington Township, Hocking County, State of Ohio and more particularly described as follows:

Beginning at a 5/8" iron pin with a plastic identification cap set on the south line of the west half of the southeast quarter of Section 23 from which the southeast corner of the west half of the southeast quarter bears, South 88 degrees 32 minutes 52 seconds East a distance of 52.54 feet;

Thence along the south line of Section 23, North 88 degrees 32 minutes 52 seconds West a distance of 685.525 feet to a 5/8" iron pin with a plastic identification cap set:

Thence leaving said south line, North 5 degrees 32 minutes 22 seconds East a distance of 234.586 feet to a 5/8" iron pin with a plastic identification cap set:

Thence North 23 degrees 59 minutes 48 seconds East a distance of 137.54 feet to a 5/8" iron pin with a plastic identification cap set;

Thence North 4 degrees 30 minutes 20 seconds West, passing through a 5/8" iron pin with a plastic identification cap set at 170.81 feet, going a total distance of 270.81 feet a point in the center of County Road No. 296;

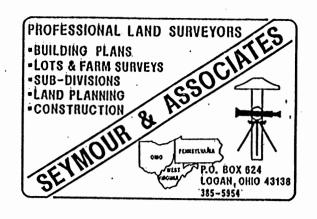
Thence along the center of said road the following two courses:

- [1] North 75 degrees 31 minutes 27 seconds East a distance of 40.89 feet to a point, and
- [2] North 70 degrees 48 minutes 46 seconds East a distance of 54.057 feet to a point;

Thence leaving the center of said road, South 38 degrees 32 minutes 39 seconds East, passing through a 5/8" iron pin with a plastic identification cap set at 100.00 feet, going a total distance of 862.362 feet to the place of beginning, containing 5.6186 acres, more or less, subject to the right of way of County Road No. 296 and all easements of record.

The bearings used in the above described tract were derived from a previous survey and are for the determination of angles only.

The above described tract was surveyed by George F. Seymour, Ohio Professional Surveyor No. 6044, March 25, 1992.



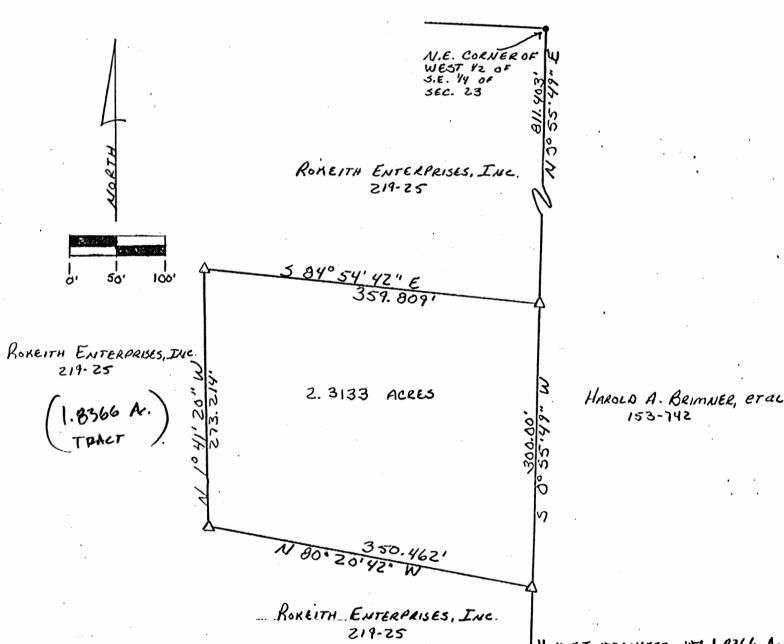
BEING A PART OF THE WEST 1/2 OF THE SOUTHEAST 1/4 OF SECTION 23, T13N, R17W, WASHINGTON TOWNSHIP, HOCKING COUNTY, STATE OF OHIO

LEGEND

 $\triangle = 5/8$ " iron pin with a plastic identification cap set stamped "Seymour-6044" point

REFERENCES

Deeds as noted County tax maps Previous surveys Existing monuments



NOTE: Bearings based on a previous survey and are for the determination of angles only.

Approved - Mathematically Hocking County Engineer's office By R-FN Date 1-21-92 H MUST TEANSFER WY 1.8366 Ac. TRACT (abulling) As poor

CONDITIONAL APPROVAL/TRANSFER-NOT to be used as separate building site or transferred as an independent parcel in the future without Planning Commission and/or health Dept. approval.

PLAN. Comm. Meothy 2-24-92

I hereby certify that an actual survey was made under my direct supervision of the premises shown hereon on the 28th day of January, 1992; and that the plat is a correct representation of the premises as determined by said servey. I further certify that there are no encroachments either way across any boundary except as shown hereon.

OHIO PROPESSIONAL SURVEYOR NO. 6844

EXHIBIT "A"

Being a part of the tract of land that is now or formerly in the name of Rokeith Enterprises, Inc. as recorded in Deed Book 219 at page 25, Hocking County Recorder's Office, said tract being situated in the west half of the southeast quarter of Section 23, T13N, R17W, Washington Township, Hocking County, State of Ohio and more particularly described as follows:

Beginning at a 5/8" iron pin with a plastic identification cap set on the east line of the west half of the southeast quarter of Section 23 from which the northeast corner of the west half of the southeast quarter bears, North 0 degrees 55 minutes 49 seconds East a distance of 811.403 feet;

Thence along the east line of the west half of the southeast quarter, South 0 degrees 55 minutes 49 seconds West a distance of 300.00 feet to a 5/8" iron pin with a plastic identification cap set;

Thence leaving said east line, North 80 degrees 20 minutes 42 seconds West a distance of 350.462 feet to a 5/8" iron pin with a plastic identification cap set;

Thence North 1 degree 41 minutes 20 seconds West a distance of 273.214 feet to a 5/8" iron pin with a plastic identification cap set;

Thence South 84 degrees 54 minutes 42 seconds East a distance of 359.809 feet to the place of beginning, containing 2.3133 acres, more or less and subject to all easements of record.

The above described can not be used as a separate building site but must be transferred to an adjoining land owner.

The bearings used in the above described tract were derived from a previous survey and are for the determination of angles only.

The above described tract was surveyed by George F. Seymour, Ohio Professional Surveyor No. 6044, January 28, 1992.

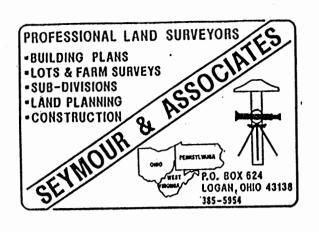
Approved - Mathematically
Hocking County Engineer's office
By FN Date 1-29-92

House Transferred as an independent parcel in the future without Planning Commission and/or health Dept. approval.

Approved - Mathematically

CONDITIONAL APPROVAL/TRANSFER.Not to be used as separate building site or transferred as an independent parcel in the future without Planning Commission and/or health Dept. approval.

Transferre # 1.8366



BEING A PART OF THE WEST 1/2 OF THE SOUTHEAST 1/4 OF SECTION 23, T13N, R17W, WASHINGTON TOWNSHIP, HOCKING COUNTY, STATE OF OHIO

LEGEND

 $\triangle = 5/8$ " iron pin with a plastic identification cap set stamped "Seymour-6044"

> 84°54' 42" E 268.00


> > 1.8366

point

58

251.

01



Bearings based on a previous survey and are for the determination of angles only.

N.E. CORNER WEST YE OF YE OF 5EC. 23 811.403 ő CONDITIONAL APPROVAL/TRANSFER-Not to be used as separate building site or transferred as an independent parcel in the future without Planning Commission and/cr health Dept. approval. Wy 2.3/33 Ac. TRANSFER TRACT AS PER PLAN. COMM. REFERENCES Deeds as noted County tax maps Previous surveys Existing monuments Approved - Mathematically Hocking County Engineer's office

DATE 1-28-92

ROKEITH ENTERPRISES, INC. MUST 303.956 ROKEITH ENTERPRISES INC. 11/4W Date 1-28-92 GEORGE F. **SEYMOUR** ¥ SUBDIVISION REGULATIONS WAIVED ★ PENDING HEALTH DEPT. APPROVAL

273.214

I hereby certify that an actual survey was made under my direct supervision of the premises shown hereon on the 28th day of January, 1992; and that the plat is a correct representation of the premises as determined by said survey. I further certify that there are no encroachments either way across any boundary except as shown hereon.

OHIO PROFESSIONAL SURVEYOR NO. 6044

EXHIBIT "A"

Being a part of the tract of land that is now or formerly in the name of Rokeith Enterprises, Inc. as recorded in Deed Book 219 at page 25, Hocking County Recorder's Office, said tract being situated in the west half of the southeast quarter of Section 23, T13N, R17W, Washington Township, Hocking County, State of Ohio and more particularly described as follows:

Beginning, for reference, at the northeast corner of the west half of the southeast quarter of Section 23;

Thence along the east line of the west half of the southeast quarter of Section 23, South 0 degrees 55 minutes 49 seconds West a distance of 811.403 feet to a point;

Thence leaving said east line, North 84 degrees 54 minutes 42 seconds West a distance of 359.809 feet to a 5/8" iron pin with a plastic identification cap set for the principal place of beginning of the tract herein described;

Thence South 1 degree 41 minutes 20 seconds East a distance of 273.214 feet to a 5/8" iron pin with a plastic identification cap set;

Thence North 80 degrees 20 minutes 42 seconds West, passing through a 5/8" iron pin with a plastic identification cap set at 253.956 feet and going a total distance of 303.956 feet to a point in the center of County Road No. 296;

Thence along the center of said road, North 5 degrees 44 minutes 12 seconds West a distance of 251.58 feet to a point;

Thence leaving the center of said road, South 84 degrees 54 minutes 42 seconds East, passing through a 5/8" iron pin with a plastic identification cap set at 50.00 feet and going a total distance of 318.00 feet to the principal place of beginning, containing 1.8366 acres, more or less, and subject to the right of way of County Road No. 296 and all easements of record.

The bearings used in the above described tract were derived from a previous survey and are for the determination of angles only.

The above described tract was surveyed by George F. Seymour, Ohio Professional Surveyor No. 6044, January 28, 1992.

Approved - Mathematically
Hocking County Engineer's office
By Machanian 1-28-92

SUBDIVISION REGULATIONS WAIVED & PENDING HEALTH DEPT. APPROVAL

BY *- Jy*/_____

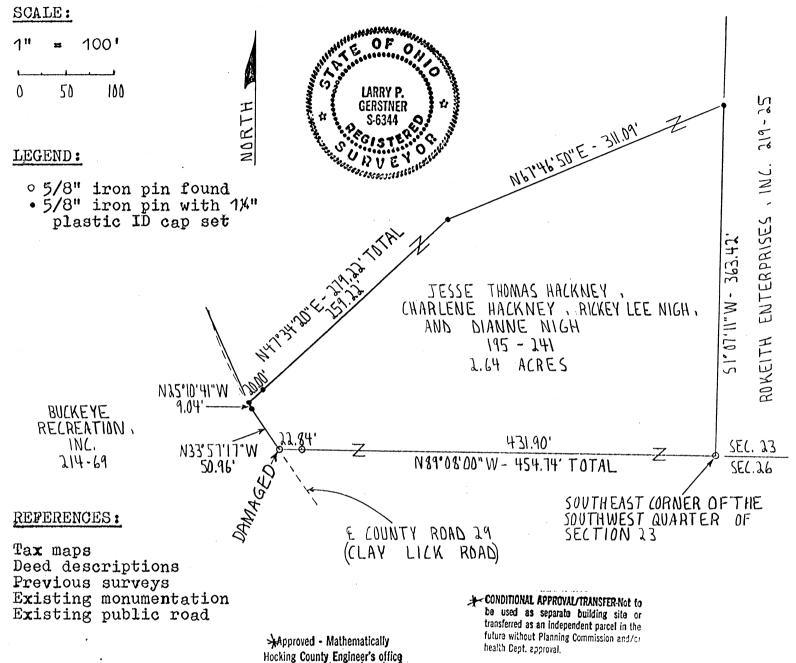
DATE<u>/-28-9</u>z

CONDITIONAL APPROVAL/TRANSFER-Not to be used as separate building site or transferred as an independent parcel in the future without Planning Commission and/or health Cent. approval.

MUST transfor with 2.3133 Ac. TRACT (abulling)
As por planning Comm. Meoring 2-24-92

PLAT OF 2.64 ACRE TRACT FOR HACKNEY AND NIGH 2.64AL

Situated in Washington Township, Hocking County, Ohio; being part of the Southeast quarter of the Southwest quarter of Section 23, Township 13, Range 17.



REFERENCE BEARING:

Set by a December 14, 1978 survey by registered survey no. 6044 making the East line of the Southeast quarter of the Southwest quarter of Section 23 as South 1 degree 07 minutes 11 seconds West.

By 74 Au Date 6-1-92

I hereby certify that an actual survey was made under my supervision of the premises shown hereon on the 28th day of May, 1992 and that the plat is a correct representation of the premises as described by said survey.

Registered Surveyor No. 6344

Survey by:

Larry P. Gerstner - Engineering and Surveying 119 West Main St., Logan, Ohio 43138 385-4260

Situated in Washington Township, Hocking County, Ohio; being part of the Southeast quarter of the Southwest quarter of Section 23, Township 13, Range 17; and being more particularly described as follows:

Beginning at a 5/8" iron pin found at the Southeast corner

of the Southwest quarter of Section 23;

thence North 89 degrees 08 minutes 00 seconds West a distance of 454.74 feet to a damaged 5/8" iron pin found in the center of County Road 29, Clay Lick Road, and passing a 5/8" iron pin found at a distance of 431.90 feet;

thence with the center of said County Road 29 the

following two bearings and distances:

1) North 33 degrees 57 minutes 17 seconds West a distance of 50.96 feet to a 5/8" iron pin set;

2) North 25 degrees 10 minutes 41 seconds West a distance

of 9.04 feet to a 5/8" iron pin set;

thence leaving the center of said County Road 29 North 47 degrees 34 minutes 20 seconds East a distance of 279.22 feet to a 5/8" iron pin set and passing a 5/8" iron pin set at a distance of 20.00 feet:

thence North 67 degrees 46 minutes 50 seconds East a distance of 311.09 feet to a 5/8" iron pin set;

thence South 1 degree 07 minutes 11 seconds West a distance of 363.42 feet to the point of beginning containing 2.64 acres more or less, subject to the public easement of said County Road 29 and any private easements of record.

The above 2.64 acre survey is intended to describe part of a 23.9621 acre Tract II as deeded to Jesse Thomas Hackney, Charlene Hackney, Rickey Lee Nigh, and Dianne Nigh, reference Volume 195, Page 241, Hocking County Recorder's Office. This survey was based upon information obtained from tax maps, deed descriptions, previous surveys, existing monumentation, and an existing public road. The reference bearing for this survey is that set by a December 14, 1978 survey by registered Survey no. 6044 making the East line of the Southeast quarter of the Southwest quarter of Section 23 as South 1 degree 07 minutes 11 seconds West. All iron pins set by this survey are capped by a 1-1/4" plastic identification cap. The above described property was surveyed by Larry P. Gerstner, Ohio Registered Surveyor No. 6344, on May 28, 1992.

Approved
Hocking Cou

VE

Hocking County Engineer's office
By MACOate 6-1-92

CONDITIONAL APPROVAL/TRANSFER-Not to be used as separate building site or transferred as an independent parcel in the future without Planning Commission and/or health Dept. approval.

Survey by:

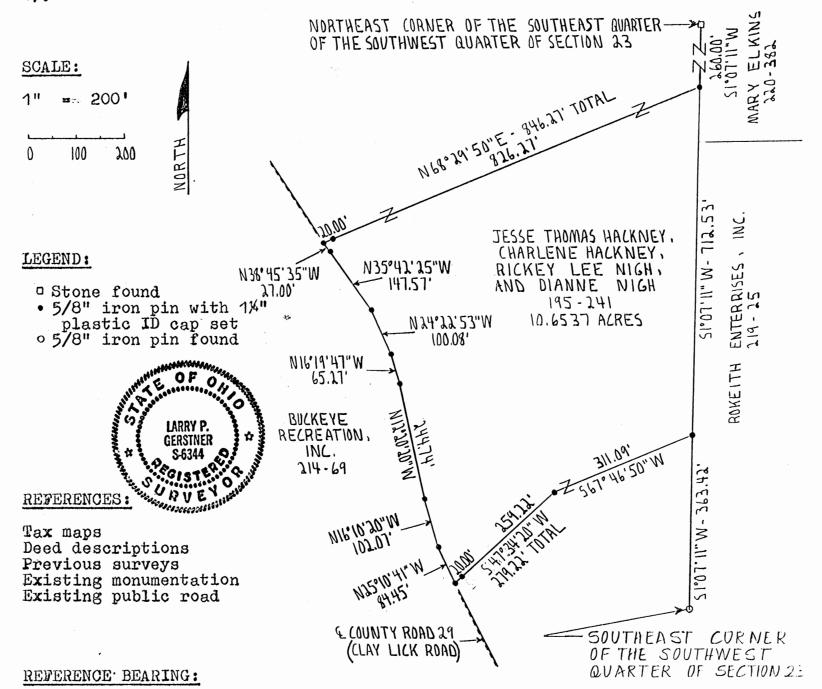
Larry P. Gerstner - Engineering and Surveying 119 West Main Street, Logan, Ohio 43138 385-4260

Jany V. D

PLAT OF 10.6537 ACRE TRACT FOR RICKEY AND DIANNE NIGH

10.6537Ac.

Situated in Washington Township, Hocking County, Ohio; being part of the Southeast quarter of the Southwest quarter of Section 23, Township 13, Range 17.



Set by a December 14, 1978 survey by registered survey no. 6044 making the East line of the Southeast quarter of the Southwest quarter of Section 23 as South 1 degree 07 minutes 11 seconds West.

I hereby certify that an actual survey was made under my supervision of the premises shown hereon on the 28th day of May, 1992 and that the plat is a correct representation of the premises as described by said survey.

Approved - Mathematically
Hocking County Engineer's office
By Lag Date 6-1-92

Registered Surveyor No. 6344

Survey by:

Larry P. Gerstner - Engineering and Surveying 119 West Main St., Logan, Ohio 43138 385-4260

Situated in Washington Township, Hocking County, Ohio; being part of the Southeast quarter of the Southwest quarter of Section 23, Township 13, Range 17; and being more particularly described as follows:

Commencing for reference at a stone found at the Northeast corner of the Southeast quarter of the Southwest quarter of Section 23; thence South 1 degree 07 minutes 11 seconds West a distance of 260.00 feet to a 5/8" iron pin set and being the point of Beginning of the tract of land to be described:

thence continuing South 1 degree 07 minutes 11 seconds West a distance of 712.53 feet to a 5/8" iron pin set, from which a 5/8" iron pin found at the Southeast corner of the Southwest quarter of Section 23 bears South 1 degree 07 minutes 11 seconds West at a distance of 363.42 feet;

thence South 67 degrees 46 minutes 50 seconds West a distance of 311.09 feet to a 5/8" iron pin set;

thence South 47 degrees 34 minutes 20 seconds West a distance of 279.22 feet to a 5/8" iron pin set in the center of County Road 29, Clay Lick Road, and passing a 5/8" iron pin set at a distance of 259.22 feet;

thence with the center of said County Road 29 the following seven bearings and distances:

- 1) North 25 degrees 10 minutes 41 seconds West a distance of 84.45 feet to a 5/8" iron pin set;
- 2) North 16 degrees 10 minutes 20 seconds West a distance of 102.07 feet to a 5/8" iron pin set;
- 3) North 12 degrees 20 minutes 20 seconds West a distance of 244.74 feet to a 5/8" iron pin set;
- 4) North 16 degrees 19 minutes 47 seconds West a distance of 65.27 feet to a 5/8" iron pin set;
- 5) North 24 degrees 22 minutes 53 seconds West a distance of 100.08 feet to a 5/8" iron pin set;
- 6) North 35 degrees 42 minutes 25 seconds West a distance of 147.57 feet to a 5/8" iron pin set;
- 7) North 38 degrees 45 minutes 35 seconds West a distance of 27.00 feet to a 5/8" iron pin set;

thence leaving the center of said County Road 29 North 68 degrees 29 minutes 50 seconds East a distance of 846.27 feet to the point of beginning, passing a 5/8" iron pin set at a distance of 20.00 feet, and containing 10.6537 acres more or less, subject to the public easement of said County Road 29 and any private easements of record.

The above 10.6537 acre survey is intended to describe part of a 23.9621 acre Tract II as deeded to Jesse Thomas Hackney, Charlene Hackney, Rickey Lee Nigh, and Dianne Nigh, deed reference Volume 195, Page 241, Hocking County Recorder's Office. This survey was based upon information obtained from tax maps, deed descriptions, previous surveys, existing monumentation, and an existing public road. The reference bearing for this survey is that set by a December 14, 1978 survey by registered Survey no. 6044 making the East line of the Southeast quarter of the Southwest quarter of Section 23 as South 1 degree 07 minutes 11 seconds West. All iron pins set by this survey are capped by a 1-1/4" plastic identification cap. The above described property was surveyed by Larry P. Gerstner Ohio Registered Surveyor No. 6344, on May 28, 1992.

Approved - Mathematically
Hocking County Engineer's office
By Pry Date 6-1-92

Survey by:

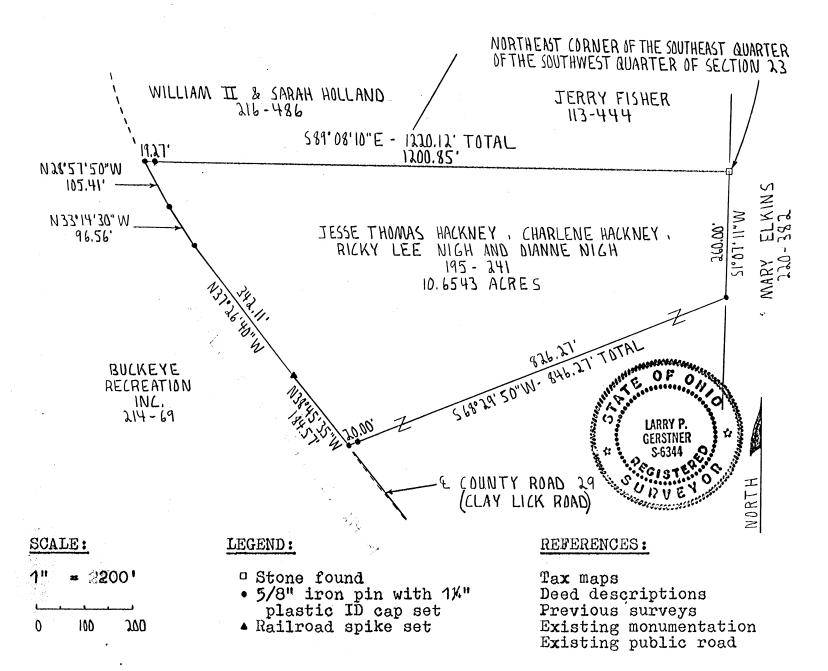
tarry-p.

GERSTNER

Larry P. Gerstner - Engineering and Surveying 119 West Main Street, Logan, Ohio 43138 385-4260

PLAT OF 10.6543 ACRE TRACT FOR JESSE AND CHARLENE HACKNEY
10.6543 ACRE

Situated in Washington Township, Hocking County, Ohio; being part of the Southeast quarter of the Southwest quarter of Section 23, Township 13, Range 17.



REFERENCE BEARING:

Set by a December 14, 1978 survey by registered survey no. 6044 making the East line of the Southeast quarter of the Southwest quarter of Section 23 as South 1 degree 07 minutes 11 seconds West.

I hereby certify that an actual survey was made under my supervision of the premises shown hereon on the 28th day of May, 1992 and that the plat is a correct representation of the premises as described by said survey.

Approved - Mathematically
Hecking County Engineer's office
By Date (0-1-92

Registered Surveyor No. 6344

Survey by:

Larry P. Gerstner - Engineering and Surveying 119 West Main St., Logan, Ohio 43138 385-4260

SURVEY DESCRIPTION OF 10.6543 ACRE TRACT

FOR JESSE AND CHARLENE HACKNEY

Situated in Washington Township, Hocking County, Ohio; being part of the Southeast quarter of the Southwest quarter of Section 23, Township 13, Range 17; and being more particularly described as follows:

Beginning at a stone found at the Northeast corner of the Southeast guarter of the Southwest guarter of Section 23;

thence South 1 degree 07 minutes 11 seconds West a distance of 260.00 feet to a 5/8" iron pin set;

thence South 68 degrees 29 minutes 50 seconds West a distance of 846.27 feet to a 5/8" iron pin set in the center of County Road 29, Clay Lick Road, and passing a 5/8" iron pin set at a distance of 826.27 feet;

thence with the center of said County Road 29 the following four bearings and distances:

- 1) North 38 degrees 45 minutes 35 seconds West a distance of 184.57 feet to a railroad spike set;
- 2) North 37 degrees 26 minutes 40 seconds West a distance of 342.11 feet to a 5/8" iron pin set;
- 3) North 33 degrees 14 minutes 30 seconds West a distance of 96.56 feet to a 5/8" iron pin set;
- 4) North 28 degrees 57 minutes 50 seconds West a distance of 105.41 feet to a 5/8" iron pin set;

thence leaving the center of said County Road 29 South 89 degrees 08 minutes 10 seconds East a distance of 1220.12 feet to the point of beginning, passing a 5/8" iron pin set at a distance of 19.27 feet, and containing 10.6543 acres more or less, subject to the public easement of said County Road 29 and any private easements of record.

The above 10.6543 acre survey is intended to describe part of a 23.9621 acre Tract II as deeded to Jesse Thomas Hackney, Charlene Hackney, Rickey Lee Nigh, and Dianne Nigh, reference Volume 195, Page 241, Hocking County Recorder's This survey was based upon information obtained from Office. tax maps, deed descriptions, previous surveys. monumentation, and an existing public road. The reference bearing for this survey is that set by a December 14, survey by registered Survey no. 6044 making the East line the Southeast quarter of the Southwest quarter of Section 23 South 1 degree 07 minutes 11 seconds West. All iron pins set by this survey are capped by a 1-1/4" plastic identification cap. The above described property was surveyed by Larry P. Gerstner, "Ohio Registered Surveyor No. 6344, on May 28, 1992.

Approved - Mathematically
Hocking County Engineer's office
By Date 6-1-92

LARRY P. GERSTNER

PARTITION OF THE PARTIT

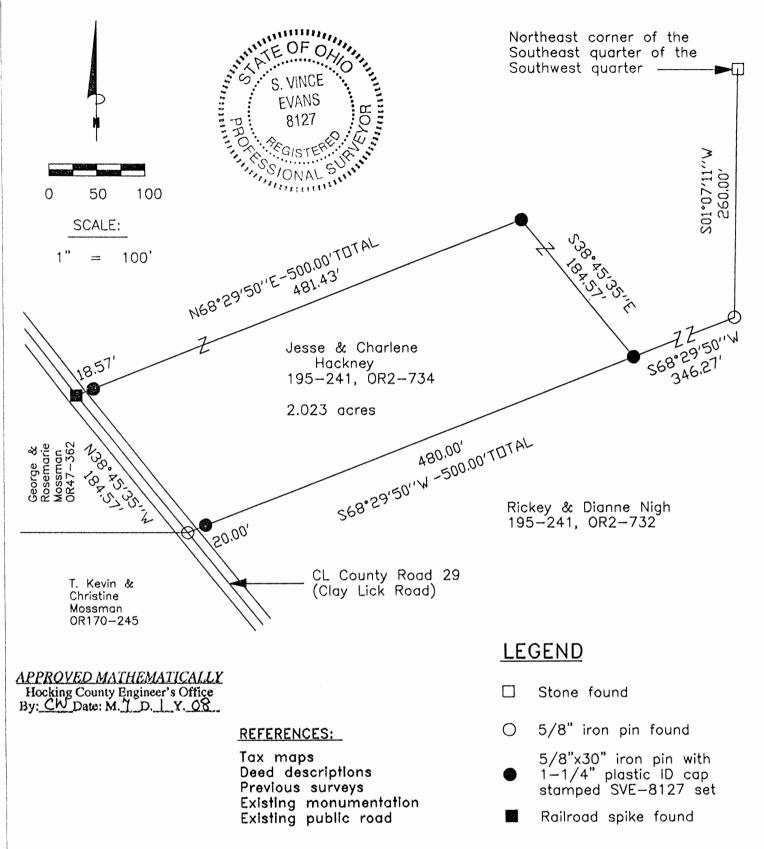
Survey by:

Larry P. Gerstner - Engineering and Surveying 119 West Main Street, Logan, Ohio 43138 385-4260

Lany P. Vente

Washington Twp. Sec. 23" 2.023 Ac.

Situated in Washington Township, Hocking County, Ohio; being part of the Southeast quarter of the Southwest quarter of Section 23, Township 13, Range 17.



REFERENCE BEARING:

The east line of the Southeast quarter of the Southwest quarter as South 01 degrees 07 minutes 11 seconds West. Bearings are based upon an assumed meridian and are to denote angles only.

CERTIFICATION:

I hereby certify that an actual survey was made under my supervision of the premises shown hereon on the 18th day of June, 2008 and that the plat is a correct representation of the premises as described by said survey.

Registered Surveyor No. 8127

Survey by:

S. Vince Evans Surveying — S. Vince Evans P.S. 8127 64103 Woodgeard Road, Creola, Ohio 45622 Phone (740) 380—3884 FAX (740) 596—5831

SURVEY DESCRIPTION OF A 2.023 ACRE TRACT FOR JOSH HACKNEY

Situated in Washington Township, Hocking County, Ohio; being part of the Southeast quarter of the Southwest quarter of Section 23, Township 13, Range 17; and being more particularly described as follows:

Being part of a 10.6543 acre tract as described in deed book Volume OR2, Page 734 to Jesse and Charlene Hackney.

Commencing at a Stone found at the Northeast corner of the Southeast quarter of the Southwest quarter; Thence with the east line of the Southeast quarter of the Southwest quarter, South 01 degrees 07 minutes 11 seconds West a distance of 260.00 feet to a 5/8" iron pin found;

Thence leaving the east line of the Southeast quarter of the Southwest quarter, South 68 degrees 29 minutes 50 seconds West a distance of 346.27 feet to a 5/8" iron pin set and being the point of **Beginning** of the tract of land to be described;

Thence South 68 degrees 29 minutes 50 seconds West a distance of 500.00 feet to a 5/8" iron pin found in the centerline of County Road 29 (Clay Lick Road), passing a 5/8" iron pin set at a distance of 480.00 feet;

Thence with the centerline of said County Road 29 (Clay Lick Road), North 38 degrees 45 minutes 35 seconds West a distance of 184.57 feet to a Railroad spike found;

Thence leaving the centerline of said County Road 29 (Clay Lick Road), North 68 degrees 29 minutes 50 seconds East a distance of 500.00 feet to a 5/8" iron pin set, passing a 5/8" iron pin set at a distance of 18.57 feet;

Thence South 38 degrees 45 minutes 35 seconds East a distance of 184.57 feet to the point of beginning and containing 2.023 acres, more or less, subject to the public easement of said County Road 29 (Clay Lick Road) and any other public or private easements of record.

The above 2.023 acre survey was based upon information obtained from tax maps, deed descriptions, previous surveys, existing monumentation, and an existing public road. The reference bearing for this survey is the east line of the Southeast quarter of the Southwest quarter as South 01 degrees 07 minutes 11 seconds West. Bearings are based upon an assumed meridian and are to denote angles only.

All iron pins set by this survey are 5/8" by 30" and are capped by a 1-1/4" plastic identification cap stamped "SVE-8127".

The above described property was surveyed by S. Vince Evans, Ohio Registered Surveyor No. 8127, on June 18, 2008.

S. Vince Evans, P. S. 8127

Survey by: S. Vince Evans Surveying


S. Vince Evans, P. S. 8127 64103 Woodgeard Road Creola, Ohio 45622 Phone (740) 380-3884

FAX (740) 596-5831

S. VINCE
EVANS
8127

RG/STERED

APPROYED MAINEMATICALLY
Hocking County Engineer's Office
By: CW Date: M. 7 D. 1 Y. 08



MAY

GEORGE F. SEYMOUR & ASSOCIATES Engineering, Surveying & Mapping Service Logan, Ohio 43138

Phone: 614/385-4349

Description of Survey for George Mossman

Being a part of the Southwest Quarter of Section 23, T13N, P17W, Washington Township, Hocking County, State of Ohio, and more particularly described as follows:

Beginning at a stone marking the northeast corner of the southeast quarter of the southwest quarter of Section 23, T13N, R17W;

Thence with the east line of said southeast quarter of the southwest quarter, South 1° 07' 11" West a distance of 1336.18 feet to a 5/8" iron pin set on the southeast corner of said southwest quarter;

Thence with the south line of Section 23, North 89° 09' 23" West, passing through a 5/8" iron pin set at 432.14 feet, going a total distance of 454.98 feet to a 5/8" iron pin set in the center of County Road No. 29:

Thence leaving the south line of Section 23 and with the center of County Road No. 29 the following eleven courses:


- (1) North 33° 57' 17" West a distance of 50.96 feet to a point;
- (2) North 25° 10' 41" West a distance of 93.49 feet to a nail,
- (3) North 16° 10' 20" West a distance of 102.07 feet to a railroad spike,
- (4) North 12° 20' 20" West a distance of 244.74 feet to a railroad spike,
- (5) North 16° 19' 47" West a distance of 65.27 feet to a point,
- (6) North 24° 22' 53" West a distance of 100.08 feet to a railroad spike,
- (7) North 35° 42' 25" West a distance of 147.57 feet to a nail,
- (8) North 38° 45' 35" West a distance of 211.57 feet to a nail,
- (9) North 37° 26' 40" West a distance of 342.11 feet to a nail,
- (10) North 33° 14' 30" West a distance of 96.56 feet to a nail, and
- (11) North 28° 57' 50" West a distance of 105.41 feet to a point on the north line of the southeast quarter of the southwest quarter of Section 23;

Thence leaving the center of said road and with the north line of said quarter quarter section, South 89° 09' 23" East, passing through a 5/8" iron pin set at 19.27 feet, going a total distance of 1220.37 feet to the place of beginning, containing 23.9621 acres, more or less, subject to the right of way of County Road 29 and all easements of record.

The above described tract was surveyed by George F. Seymour, Ohio Registered Surveyor No. 6044, December 14, 1,978.

WASHINGTON 23 1.8457Ac.

BEING A PART OF THE NE/A OF THE NW/A OF SEC. 23, WASHINGTON TWP., T-13N, R-17W, MOCKING CO., OHTO MOTE: CITED BEARING ARE BUSED ON THE NORTH LDIR OF SEC. 23 AS EMMENC NB9° ATISTIE.



REFERENCES:

COUNTY TAX PLATS
SURVEYS OF RECORD
)880 PLAT RECURDS
DEEDS (AS MOTED)

APPROVED
LOGAN-HOCKING COUNTY
HEALTH DEPT.

HEALTH DEPT.

OCT 07 1988

Date

SUNT DEKRASTO FROM SURVICY MADE SELT. 24,

1988,84:

CEASEMENT REVESED 12-1-88)

DESCRIPTION OF SURVEY FOR MARJORIE TOLLIVER

Being a part of a tract of land last transferred in Vol. 127, Pg. 273, Hocking Co. Deed Records, situated in the NE% of the NW% of Sec. 23, Washington Twp., T-13N, R-17W, Hocking Co., Ohio, and being more particularly described as follows:

Beginning at a point on the north line of Section 23, said point being within the right-of-way of Co. Rd. No. 296 and being referenced by the NE corner of said NE% of the NW\(\frac{1}{2}\) which bears N 89\(^0\) 47' 51" E a distance of 403.03 ft.:

Thence, with a new line, S 59° 28' 21" W, passing an iron pin set at 23.00 ft., going a total distance of 495.71 ft. to an iron pin set;

Thence, N 68° 30' 23" W a distance of 151.12 ft. to an iron pin set;

Thence, N 12° 49' 04" E a distance of 199.55 ft. to an iron pin set on the north line of Section 23;

Thence, with said north line, N 89° 47' 51" E a distance of 523.34 ft. to the place of beginning, containing 1.8457 acres, more or less, and being subject to the right-of-way of Co. Rd. No. 296 and all valid easements.

Cited bearings are based on the north line of Sec. 23 as running N 89° 47' 51" E.

All iron pins described as being set are 5/8" X 30" with an attached plastic identification cap.

The above description is the result of an actual survey made by Michael P. Berry, Ohio Registered Surveyor No. 6803, on September 24, 1988.

Michael P. Berry #6803

Approved - Mathematically Pocking County Engineer's office

SUBDIVISION REGULATIONS WAIVED PENDING HEALTH DEPT. APPROVAL

DATE **10-7-88**

APPROVED LOGAN-HOCKING COUNTY Date ._

DESCRIPTION OF 20,0 FT. WIDE EASEMENT

Being a 20.0 ft. wide easement for the purpose of ingress & egress across a portion of the previously described 1.8457 acre tract, said tract being situated in the NE¼ of the NW¼ of Sec. 23, Washington Twp., T-13N, R-17W, Hocking Co., Ohio. The centerline of said easement is described as follows:

Beginning at the intersection of the centerline of an existing roadway with the southwesterly line of said 1.8457 acre tract, said point being referenced by an iron pin set on the southwesterly corner of said tract which bears N 68° 30' 23" W a distance of 127.66 ft.;

Thence, N 60° 52' 00" E a distance of 48.35 ft. to a point;

Thence, N 46° 28' 14" E a distance of 173.55 ft. to a point;

Thence, N 51° 58' 47" E a distance of 145.38 ft. to a point;

Thence, N 89° 47' 51" E a distance of 116.71 ft. to a point;

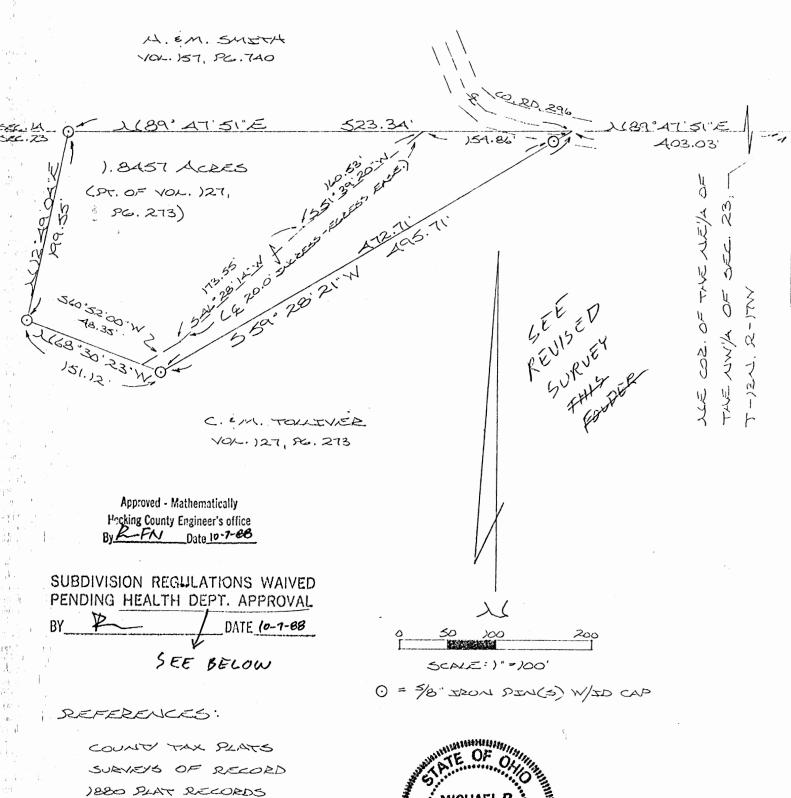
Thence, North a distance of 18.40 ft. to a point of termination in the center of Co. Rd. No. 296.

The above description is the result of an actual survey made by Michael P. Berry, Ohio Registered Surveyor No. 6803, on September 24, 1988.

Michael P. Berry

#6803

BEING A PART OF THE NELL OF THE NW/A OF SEC. 23, WASHINGTON TWP, T-13U, R-17W, MOCKING CO., OHIO MOTE: CETED BEARING ARE BYGED ON THE NORTH LINE OF SEC. 23 AS RULLIEVE 1189° AT'SI'E.



APPROVED LOGAN-HOCKING COUNTY 0CT 07 1988

DEEDS (AS MORED)

Date

BERRY

SLAT DEEDRAFD FROM SURVEY MADE SEPT. 21

1988, BY:

202 SURVEYOR NO 6803

DESCRIPTION OF SURVEY FOR MARJORIE TOLLIVER

Being a part of a tract of land last transferred in Vol. 127, Pg. 273, Hocking Co. Deed Records, situated in the NE¹/₄ of the NW¹/₄ of Sec. 23, Washington Twp., T-13N, R-17W, Hocking Co., Ohio, and being more particularly described as follows:

Beginning at a point on the north line of Section 23, said point being within the right-of-way of Co. Rd. No. 296 and being referenced by the NE corner of said NE¼ of the NW¼ which bears N 89° 47' 51" E a distance of 403.03 ft.;

Thence, with a new line, S 59° 28' 21" W, passing an iron pin set at 23.00 ft., going a total distance of 495.71 ft. to an iron pin set;

Thence, N 68° 30' 23" W a distance of 151.12 ft. to an iron pin set;

Thence, N 12° 49' 04" E a distance of 199.55 ft. to an iron pin set on the north line of Section 23;

Thence, with said north line, N 89° 47' 51" E a distance of 523.34 ft. to the place of beginning, containing 1.8457 acres, more or less, and being subject to the right-of-way of Co. Rd. No. 296 and all valid easements.

Cited bearings are based on the north line of Sec. 23 as running N $89^{\rm O}$ 47' 51" E.

All iron pins described as being set are 5/8" X 30" with an attached plastic identification cap.

The above description is the result of an actual survey made by Michael P. Berry, Ohio Registered Surveyor No. 6803, on September 24, 1988.

fichael P. Berry

Approved - Mathematically
Pocking County Engineer's office
By FFK Date 10-7-88

SUBDIVISION REGULATIONS WAIVED PENDING HEALTH DEPT. APPROVAL

av 3

DATE 10-7-88

APPROVED LOGAN-HOCKING COUNTY

Date.

DESCRIPTION OF 20.0 FT. WIDE EASEMENT

Being a 20.0 ft. wide easement for the purpose of ingress & egress across a portion of the previously described 1.8457 acre tract, said tract being situated in the NE¼ of the NW¼ of Sec. 23, Washington Twp., T-13N, R-17W, Hocking Co., Ohio. The centerline of said easement is described as follows:

Beginning at the intersection of the centerline of an existing roadway with the north line of said Sec. 23, said point being referenced by the NE corner of said NE $\frac{1}{2}$ of the NW $\frac{1}{2}$ which bears N=89 $^{\circ}$ 47' 51" E a distance of 557.89 ft.;

Thence, with the center of said roadway the following three (3) courses:

- 1) S 51° 39' 20" W a distance of 160.53 ft. to a point;
- 2) S 46° 28' 14" W a distance of 173.55 ft. to a point;
- 3) S 60° 52' 00" W a distance of 48.35 ft. to a point of termination on the south line of said previously described 1. 8457 acre tract.

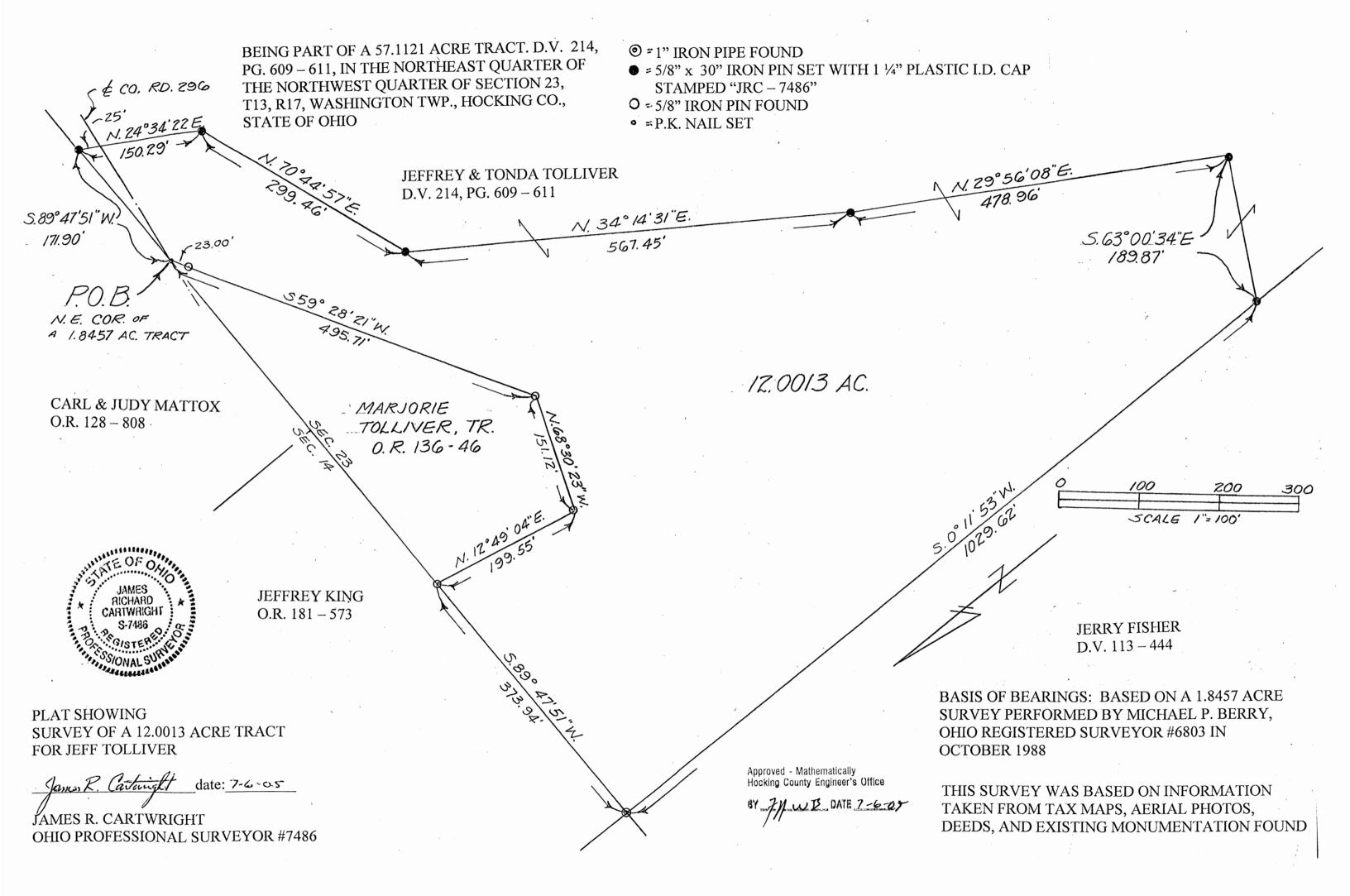
The above description is the result of an actual survey made by Michael P. Berry, Ohio Registered Surveyor No. 6803, on September 24, 1988.

Michael P. Berry #6803

Approved - Mothermitiestry
Hocking County Engineer's offic
By PA Date 10-7-68

APPROVED
LOGAN-HOCKING COUNTY
HEALTH DEPT.

Date ___OCT_07_1988____



REAL ESTATE DESCRIPTION

TO: Jeffrey Tolliver

FROM: Jeffrey Tolliver

The following REAL ESTATE situated in the County of Hocking in the State of Ohio and in the Township of Washington and being bounded and described as follows;

Being part of a 57.1121 acre tract, D.V. 214, pages 609 – 611, in the Northeast quarter of the Northwest quarter of Section 23, T13, R17, and being more particularly described as follows;

Beginning at P.K. nail set in the centerline of County Road #296 and on the North line of Section 23 which is the most Northeasterly corner of a 1.8457 acre tract, O.R. 136, page 46, said P.K. nail also marking the principal place of beginning of the tract herein to be described;

Thence South 59 degrees 28 minutes 21 seconds West 495.71 feet leaving the centerline of said County Road #296 to a 5/8" iron pin found, passing a 5/8" iron pin found at 23.00 feet;

Thence North 68 degrees 30 minutes 23 seconds West 151.12 feet to a 5/8" iron pin found;

Thence North 12 degrees 49 minutes 04 seconds East 199.55 feet to a 5/8" iron pin found on the North line of said Section 23;

Thence South 89 degrees 47 minutes 51 seconds West 373.94 feet in the North line of said Section 23 to a 1" iron pipe found;

Thence South 0 degrees 11 minutes 53 seconds West 1029.62 feet to a 5/8" x 30" iron pin set with 1 ¼ " plastic I.D. cap stamped "JRC – 7486";

Thence South 63 degrees 00 minutes 34 seconds East 189.87 feet to a 5/8" x 30" iron pin set with 1 1/4" plastic I.D. cap stamped "JRC – 7486";

Thence North 29 degrees 56 minutes 08 seconds East 478.96 feet to a 5/8" x 30" iron pin set with 1 1/4" plastic I.D. cap stamped "JRC – 7486";

Thence North 34 degrees 14 minutes 31 seconds East 567.45 feet to a 5/8" x 30" iron pin set with 1 1/4" plastic I.D. cap stamped "JRC – 7486";

Thence North 70 degrees 44 minutes 57 seconds East 299.46 feet to a 5/8" x 30" iron pin set with 1 1/4" plastic I.D. cap stamped "JRC – 7486";

Thence North 24 degrees 34 minutes 22 seconds East 150.29 feet to a 5/8" x 30" iron pin set with 1 1/4" plastic I.D. cap stamped "JRC – 7486" on the North line of said Section 23;

Thence South 89 degrees 47 minutes 51 seconds West 171.90 feet in the North line of said Section 23 to the principal place of beginning, containing 12.0013 acres.

Basis of bearings: Based on a 1.8457 acre survey performed by Michael P. Berry Ohio Registered Surveyor #6803 in October 1988.

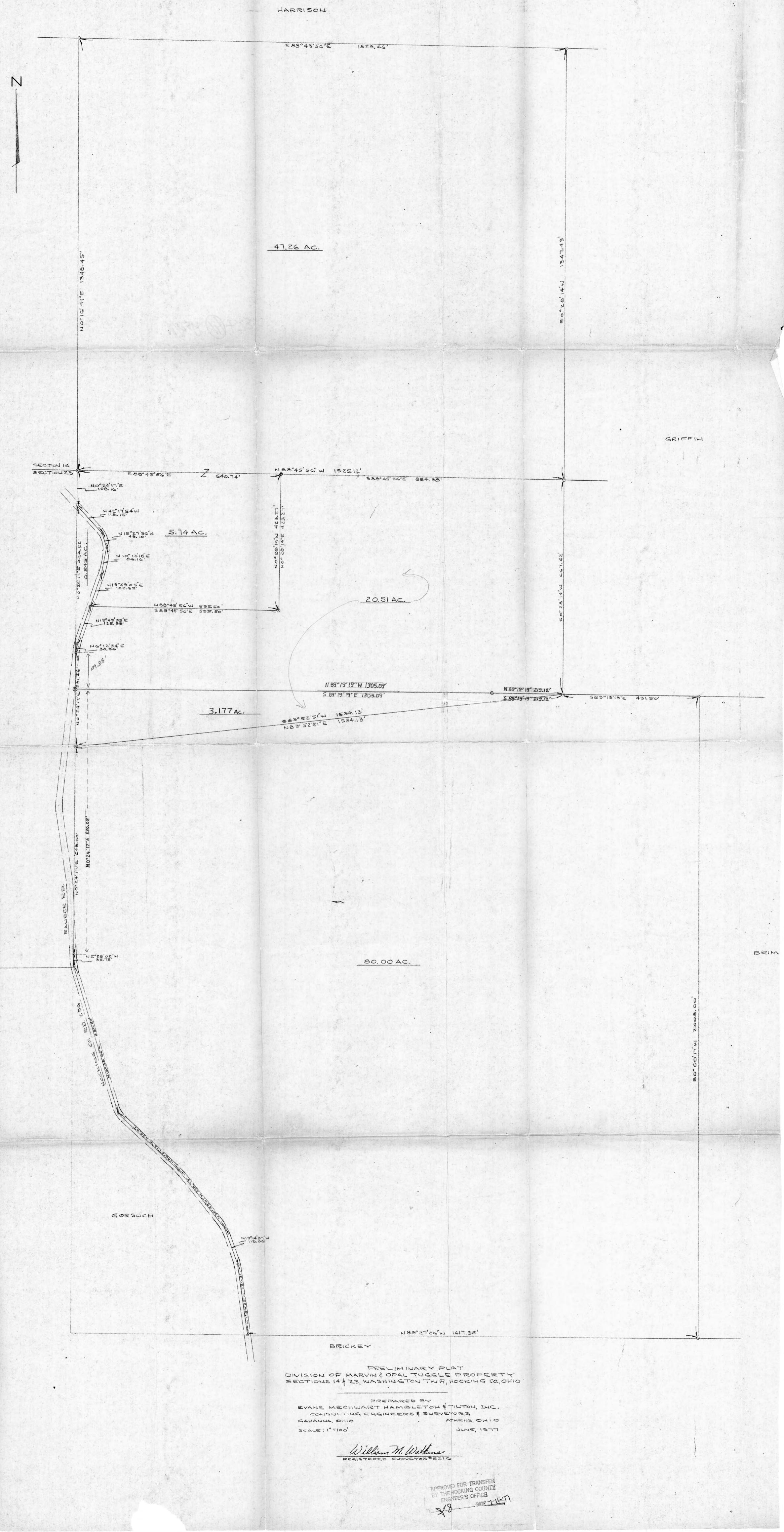
This description was prepared from the results of an actual survey performed by James R. Cartwright, Ohio Professional Surveyor #7486.

James R. Cartwright date: 7-6-05

Ohio Professional Surveyor #7486

Approved - Mathematically Hocking County Engineer's Office

BY W/3 DATE 07-07-05



Whah 23

Situated in the Township of Washington, County of Hocking, State of Ohio and being a part of Section 23, Town 13, Range 17 more particularly described as follows:

Beginning at an iron post marking the northeast corner of Lot 9; thence south 0 00' 17" west along the east line of said Lot 2008.00 feet to an iron pin at the southeast corner of Lot 9; thence north 89 27' 26" west 650.60 feet to the southwest corner of said Lot; thence north 89° 27' 26" west 766.72 feet to a point in Hocking County Road 296 (Rauber Road), passing an iron pin at 746.72 feet; thence with the center of the County Road the following courses: north 7 46' 25" west 220.31 feet to a point; thence north 190 14' 37" west 118.06 feet to a point; thence north 38 49' 07" west 234.75 feet to a point; thence north 46° 27' 13" west 258.47 feet to a point; thence north 16 48' 06" west 481.80 feet to a point; thence north 2 28' 00"2 west 35.75 feet to a point in the west line of the northeast quarter of Section 23; thence north 0 24' 17" east along said west line 830.08 feet to a point; thence south 89 19' 19" east 1305.09 feet to the northwest corner of Lot 9, passing an iron pin at 20.00 feet; thence south 89 19' 19" east 219.12 feet to a stone at the southeast corner of Lot 2; thence south 89 19' 19" east 431.50 feet to the place of beginning and containing 83.177 acres, more or less, 30 acres being in Lot 9 and 53.177 acres being in the west half of the northeast quarter of Section 23.

The above described tract is subject to the right of way of Hocking County Road 296.

Prepared by: Evans, Mechwart, Hambleton & Tilton, Inc.

William M. W. Akins Registered Surveyor #5216

APPROVED FOR TRANSFER DA HOCKING PRICE DA

Chedderd - waiting force

dauwing

8-4-79

A.L.W.

W9941. 23

Situated in the Township of Washington, County of Hocking,
State of Ohio and being a part of Section 23, Town 13, Range 17
more particularly described as follows:

Beginning at an iron pin in the north line of Section 23, said iron pin being the northeast corner of Lot 2; thence south 0° 28' 14" west along the east line of said Lot 667.45 feet to a stone at the southeast corner of Lot 2; thence north 89 19' 19" west 219.12 feet to the southwest corner of Lot 2; thence north 89 19' 19" west 1305.09 feet to an iron pin in the west line of the northeast quarter of Section 23; thence north 0° 24' 17" east along said west line 109.88 feet to a point in Hocking County Road 296 (Rauber Road); thence north 6° 12' 34" east along the center of said road 30.36 feet to a point; thence continuing with the center of the County Road, north 19 49' 05" east 125.38 feet to a point; thence leaving the County Road, south 88 45' 56" east 595.50 feet to an iron pin, passing an iron pin at 30.00 feet; thence north 0° 28' 14" east 423.27 feet to an iron pin in the north line of Section 23; thence south 88° 45' 56" east along said north line 665.24 feet to the northwest corner of Lot 2; thence continuing south 88 0 45' 56" east along the Section line and the north line of Lot 2, 219.14 feet to the place of beginning, containing 17.33 Acres, 3.363 acres being in Lot 2 and 13.967 acres being in the west half of the northeast quarter of Section 23. The above described land is subject to the right of way of Hocking County Road 296.

Prepared by: Evans, Mechwart, Hambleton & Tilton, Inc.

APPROVED FOR TRANSFER BY HOCKING TRANSFER FINGINEER'S OFFICE

Registered Surveyor #5216

Situated in the Township of Washington, County of Hocking, State of Ohio and being part of Section's 14 and 23, Town 13, Range 17 more particularly described as follows: PLAT IN TRACT I: Lot No. 7 in Section 14 more particularly described as follows: Beginning at an iron pin at the southwest corner of Lot No. 7: thence north 0° 16' 41" east 1348.45 feet to an iron pin; thence south 88 43' 56" east 1529.66 feet to an iron pin; thence south 0° 28' 14" west 1347.49 feet to an iron pin; thence north 88° 45' 56" west 1525.12 feet to the place of beginning; containing 47.26 acres, more or less.

TRACT II: Part of the west half of the northeast quarter of Section 23 more particularly described as follows:

Beginning at an iron oin at the northwest corner of the west half of the northeast quarter of Section 23; thence south 88 6 east along the Section line, 640, 74 feet to an iron win; thence south 0 284 14% west 423.27 feet to an iron pin; thence north 88 5 56 West 1595.50 feet to a coint in Hocking County Road 296 (Sauber Road), passing angiron win at 565:50 feet; thence with the genter of the County Road the following courses: north 190 49 05" east 102.65 feet to a point, north 10 13' 18" east 86.16 feet to a point; north 15 17 56" west 49.10 feet to a point; north 17' 54" west 118.15 feet to a point in the west line of the west half of the northeast quarter of Section 23; thence leaving the County Road north 00 24: 17 east along said west quarter Section

> APPROVED FOR TRANSFER BY THE HOCKING COUNTY ENGINEER'S OFFICE

DESCRIPTION OF 47.26 ACRES and 5.74 ACRES (CONTINUED)

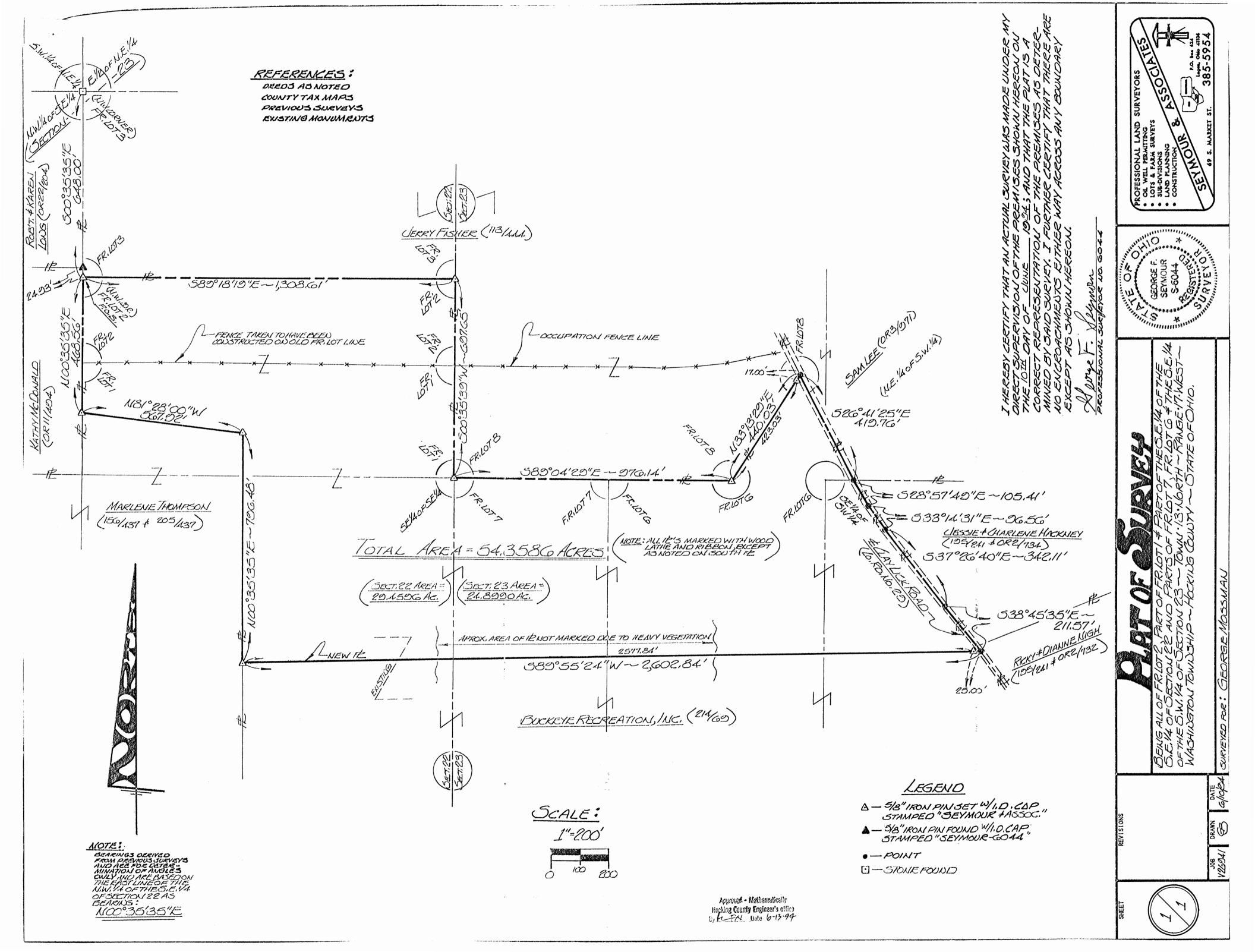
line 108.16 feet to the place of beginning, passing an iron pinat 20.00 feet, and containing **5.74** acres, more or less, subject to the right of way of Hocking County Road 296.

Prepared by: Evans, Mechwart, Hambleton & Tilton, Inc.

Registered Surveyor #5216

APPLICATION FOR THAN FIRE BY THE HOCKING COUNTY ENGINEER'S OFFICE

THE PERSON NAMED AND PARTY.



Being a part of the tract of land that is now or formerly in the name of Buckeye Recreation, Inc., as recorded in Deed Book 214 at page 69, Hocking County Recorder's Office, said tract being all of Fractional Lot 2, part of Fractional Lot 1 and part of the southeast quarter of the southeast quarter of Section 22 and part of Fractional Lots 7 and 6 and part of the southeast quarter of the southeast quarter of Section 23, T13N, R17W, Washington Township, Hocking County, State of Ohio and being more particularly described as follows:

Beginning at a 5/8" iron pin with a plastic identification cap set on the grantor's northwest corner, the northwest corner of Fractional Lot 2 and the west line of the east half of the southeast quarter of Section 22 from which a stone found on the northwest corner of the east half of the southeast quarter of said section and on the northwest corner of Fractional Lot 3 bears, North 00 degrees 35 minutes 35 seconds West a distance of 648.00 feet;

Thence leaving the west line of the east half of the southeast quarter and along a northerly line to the grantor and the north line of Fractional Lot 2, South 89 degrees 18 minutes 19 seconds East a distance of 1308.61 feet to a 5/8" iron pin with a plastic identification cap set on the east line of Section 22 and the northeast corner of Fractional Lot 2;

Thence along the east line of Section 22, South 00 degrees 35 minutes 39 seconds West a distance of 697.65 feet to a 5/8" iron pin with a plastic identification cap set on a corner to the grantor;

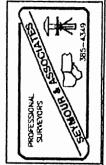
Thence leaving the east line of Section 22 and along a northerly line to the grantor the following two courses:

- [1] South 89 degrees 04 minutes 29 seconds East a distance of 976.14 feet to a 5/8" iron pin with a plastic identification cap set, and;
- identification cap set, and;
 [2] North 33 degrees 13 minutes 29 seconds East, passing through a 5/8" iron pin with a plastic identification cap set at 423.03 feet, going a total distance of 440.03 feet to a point in the center of County Road No. 29 and on a corner to the grantor;

Thence along a line to the grantor and the center of said road the following five courses:

- [1] South 26 degrees 41 minutes 25 seconds East a distance of 419.76 feet to a point;
- [2] South 28 degrees 57 minutes 49 seconds East a distance of 105.41 feet to a point;
- [3] South 33 degrees 14 minutes 31 seconds East a distance of 96.56 feet to a point;
- [4] South 37 degrees 26 minutes 40 seconds East a distance of 342.11 feet to a point, and;
- [5] South 38 degrees 45 minutes 35 seconds East a distance of 211.57 feet to a point;

Thence leaving the center of said road and with a new line through the grantor's land, South 89 degrees 55 minutes 24 seconds West, passing through a 5/8" iron pin with a plastic identification cap set at 25.00 feet, going a total distance of 2602.84 feet to a 5/8" iron pin with a plastic identification cap set on a westerly line to the grantor;



[continued on page 2]

Thence along a westerly line to the grantor the following two courses:

[1] North 00 degrees 35 minutes 35 seconds East a distance of 796.48 feet to a 5/8" iron pin with a plastic identification cap set, and;

[2] North 81 degrees 28 minutes 00 seconds West a distance of 567.92 feet to a 5/8" iron pin with a plastic identification cap set on the west line of the east half of the southeast quarter of Section 22;


Thence continuing along a westerly line to the grantor and along the west line of the east half of the southeast quarter, North 00 degrees 35 minutes 35 seconds East a distance of 468.56 feet to the place of beginning, containing 29.4596 acres in Section 22 and 24.8990 acres in Section 23, for a total of 54.3586 acres, more or less, and subject to the right of way of County Road No. 29 and all easements of record.

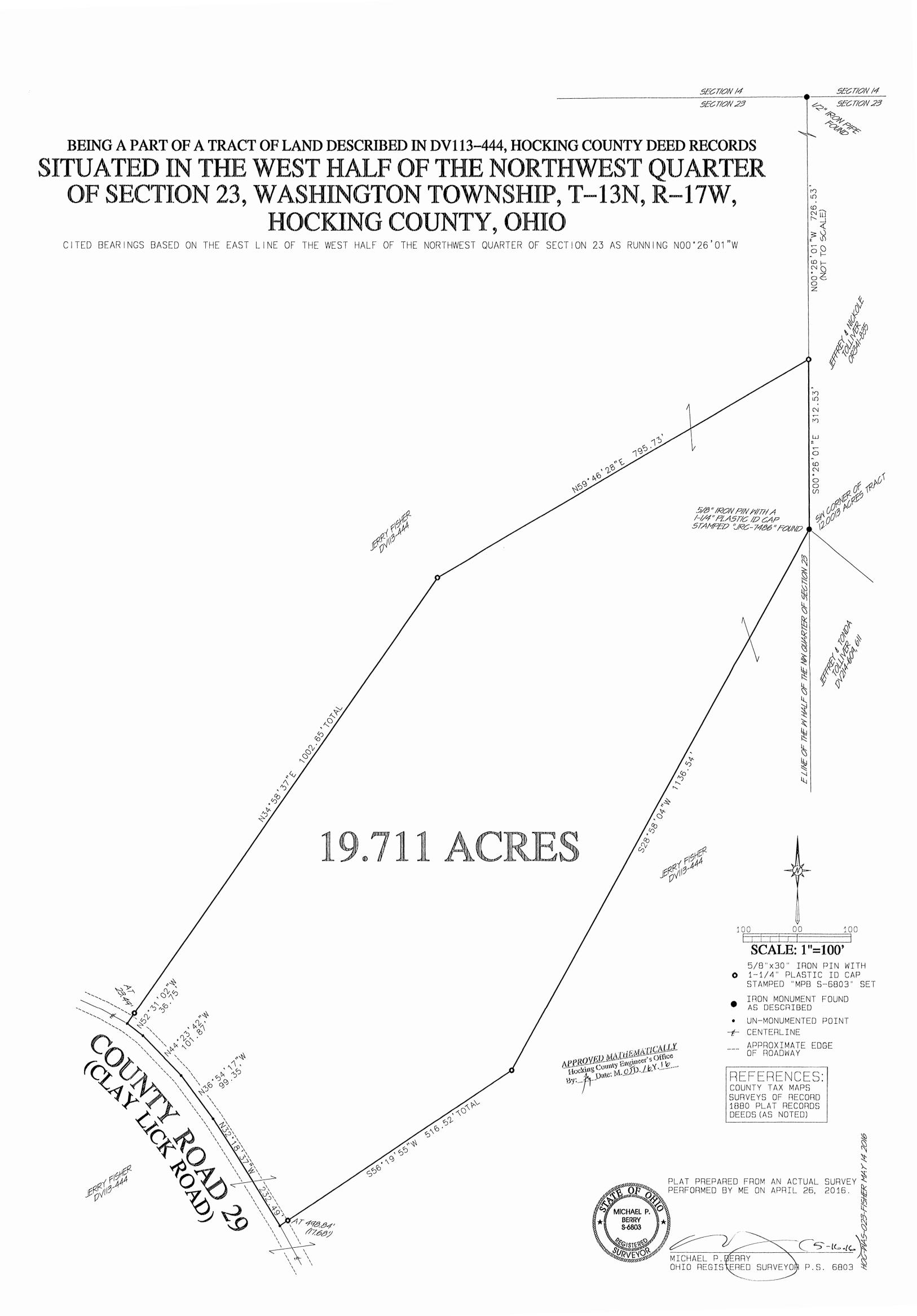
All 5/8" iron pins with plastic identification caps set are stamped "Seymour & Associates".

The bearings used in the above described tract were based on east line of the northwest quarter of the southeast quarter of Section 22 as bearing North 00 degrees 35 minutes 35 seconds East and are for the determination of angles only.

The above described tract was surveyed by George F. Seymour, Ohio Professional Surveyor No. 6044, June 10, 1994.

Approved - Mathematically
Hocking County Engineer's office
By J. Ala. Date 6=1.3.794





DESCRIPTION OF SURVEY FOR MR. JERRY FISHER

Being a part of the tract of land described in DV113-444, Hocking County Deed Records, situated in the west half of the northwest quarter of Section 23, Washington Township, T-13N, R-17W, Hocking County, Ohio and being more particularly described as follows:

Beginning at an iron pin set on the east line of said west half of the northwest quarter, from which a 1/2 inch iron pipe found on the northeast corner of said west half bears North 00°26'01" West, a distance of 726.53 feet:

Thence with said east line South 00°26'01" East, a distance of 312.53 feet to 5/8 inch iron pin with a 1-1/4 inch plastic ID cap stamped "JRC-7486" found, said pin being the southwesterly corner of the 12.0013 acres tract described in OR341-835;

Thence with new lines, the following two(2) courses:

- 1) South 28°58'04" West, a distance of 1136.54 feet to an iron pin set;
- 2) South 56°19'55" West, passing an iron pin set at 498.84 feet, going a total distance of 516.52 feet to a point in the center of County Road 29 (Clay Lick Road);

Thence with the centerline of County Road 29, the following four(4) courses:

- 1) North 32°18'37" West, a distance of 232.49 feet to a point;
- 2) North 36°54'17" West, a distance of 99.35 feet to a point;
- 3) North 44°23'42" West, a distance of 101.87 feet to a point;
- 3) North 52°31'02" West, a distance of 36.75 feet to a point;

Thence leaving County Road 29 and with new lines, the following two(2) courses:

- 1) North 34°58'37" East and passing an iron pin set at 23.49 feet, going a total distance of 1002.65 to an iron pin set;
- 2) North 59°46'28" East, a distance of 795.73feet to the place of beginning, containing 19.711 acres, more or less, subject to the right-of-way of County Road 29 and all valid easements.

Cited bearings are based on the east line of the west half of the northwest quarter of Section 23 as running North 00°26'01" West.

All iron pins described as being set are 5/8 inch by 30 inches, with a 1-1/4 inch plastic ID cap stamped "MPB S-6803".

The above description is the result of an actual survey performed by Michael P. Berry, Ohio Registered Surveyor, P.S. 6803, on April 26, 2016.

MICHAEL BERRY S-6803

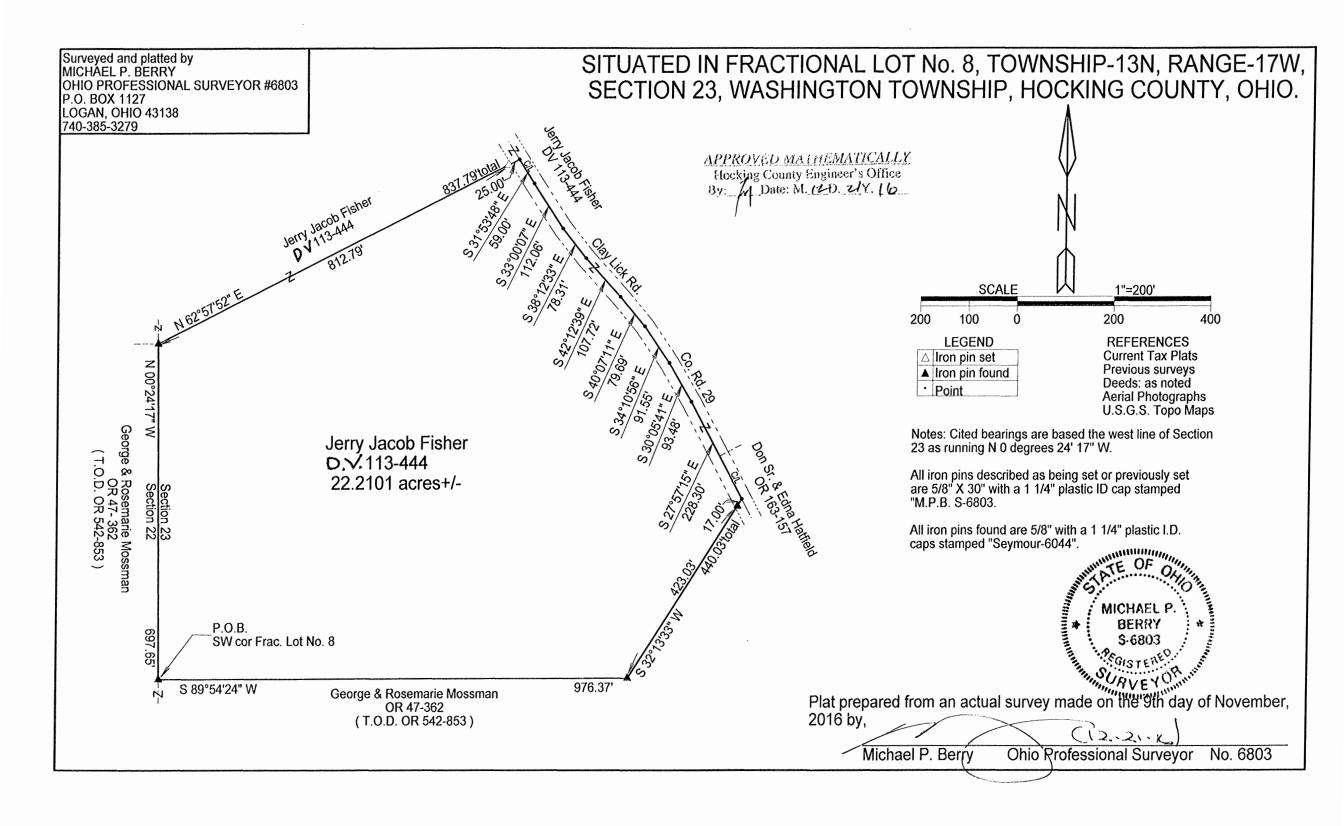
EGISTERES

SURVEYOR

Michael P.(Berry

Ohio Registered Surveyor\P.S. 6803

RPPROVED MATHEMATICALLY
Hocking County Engineer's Office
By: 4 Onte: MQ2D. 167.46



DESCRIPTION OF SURVEY FOR MR. JASON FISHER

Being a part of a tract of land described in Vol. 113, Pg. 444, Hocking County Deed Records, situated in Fractional Lot No. 8 of Sec. 23, Washington Twp., T-13N,R-17W, Hocking County, Ohio, and being more particularly described as follows:

Beginning at a Seymour pin found on the SW corner of said Frac. Lot No. 8;

Thence, with the west line of Sec. 23, N 0 degrees 24' 17" W a distance of 697.65 ft. to a Seymour pin found on the NE corner of the 29.4596 Ac. portion of the 54.3586 Ac. tract described in O.R. Vol. 47, Pg. 362;

Thence, with a new line, N 62 degrees 57' 52" E, passing an iron pin set at 812.79 ft., going a total distance of 837.79 ft. to a point in the center of Co. Rd. 29 (Clay Lick Rd.);

Thence with the centerline of said county road the following eight (8) courses:

- 1) S 31 degrees 53' 48" E a distance of 59.00 ft. to a point;
- 2) S 33 degrees 00' 07" E a distance of 112.06 ft. to a point;
- 3) S 38 degrees 12' 33" E a distance of 78.31 ft. to a point;
- 4) S 42 degrees 12' 39" E a distance of 107.72 ft. to a point;
- 5) S 40 degrees 07' 11" E a distance of 79.69 ft. to a point;
- 6) S 34 degrees 10' 56" E a distance of 91.55 ft. to a point;
- 7) S 30 degrees 05' 41" E a distance of 93.48 ft. to a point;
- 8) S 27 degrees 57' 15" E a distance of 228.30 ft. to a point;

Thence leaving Co. Rd. 29 and with the southerly boundary of said Frac. Lot No. 8 the following two (2) courses:

- 1) S 32 degrees 13' 33" W, passing a Seymour pin found at 17.00 ft., going a total distance of 440.03 ft. to a Seymour pin found;
- 2) S 89 degrees 54' 24" W a distance of 976.37 ft. to the place of beginning, containing 22.2101 acres, more or less, and being subject to the right-of-way of Co. Rd. 29 and all valid easements.

Cited bearings are based on the west line of Sec. 23 as running N 0 degrees 24' 17" W. All iron pins described as being set are 5/8" X 30" with a 1 ¼" plastic I.D. cap stamped "M.P.B. S-6803".

All Seymour pins described as being found are 5/8" with a 1 $\frac{1}{4}$ " plastic I.D. cap stamped "Seymour -6044".

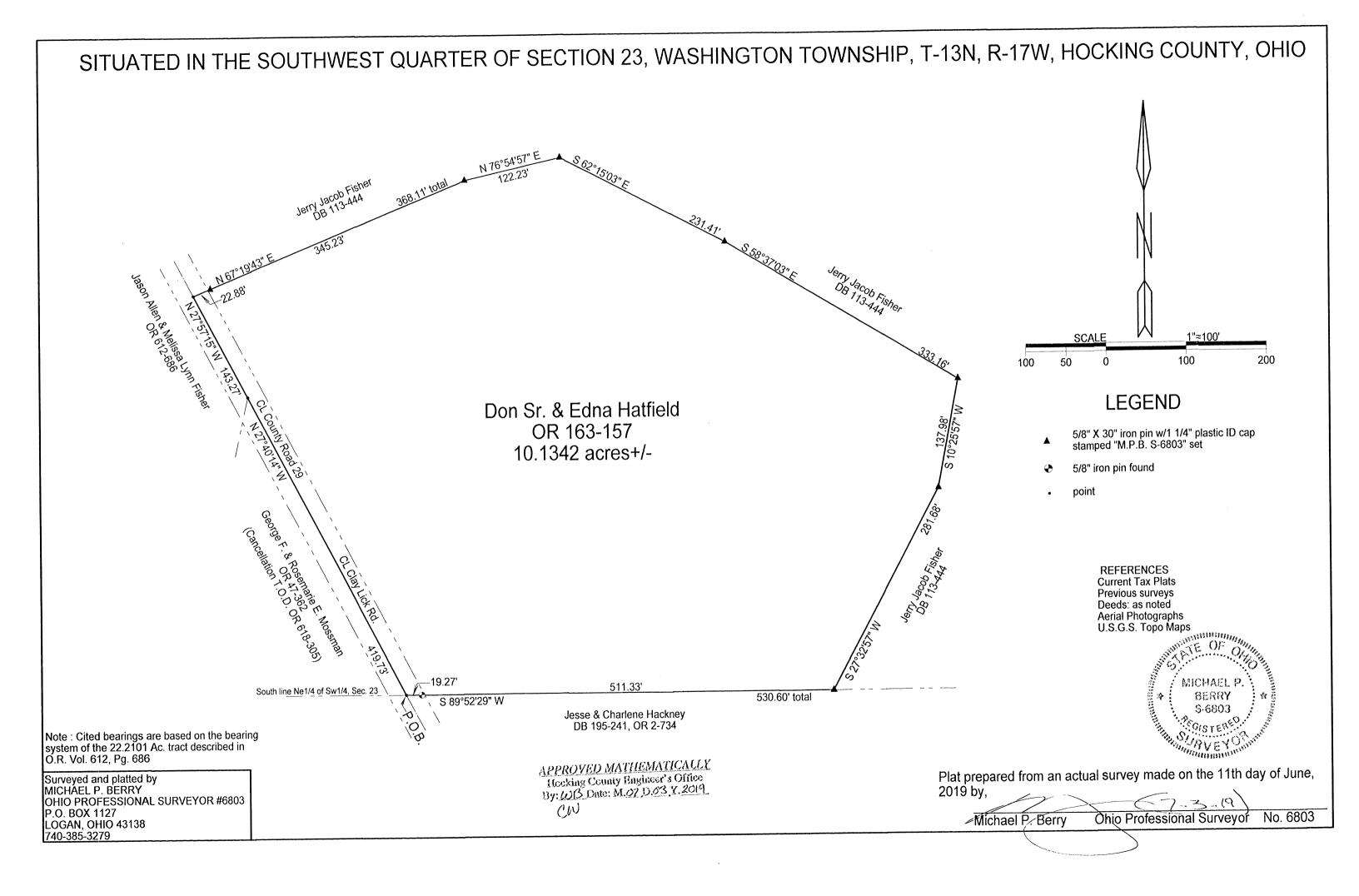
The above description is the result of an actual survey made by Michael P. Berry, Ohio Registered Surveyor No. 6803, on November 9, 2016.

BERRY S-6803

APPROYED MATTIEMATICALLY
Hocking County Engineer's Office
By: JA-Date: M.12 D. 214. Lb.

Michael P. Berry

#6803



DESCRIPTION OF 10.1342 ACRE TRACT

Being the tract of land described in Vol. 163, Pg. 157, Hocking County Official Records, situated in the SW ¼ of Sec. 23, Washington Twp., T-13N, R-17W, Hocking County, Ohio, and being more particularly described as follows:

Beginning at the intersection of the south line of the NE ¼ of said SW ¼ of Sec. 23 with the centerline of Co. Rd. 29 (Clay Lick Rd.), said point being the northwesterly corner of the 10.6543 Ac. tract described in O.R. Vol. 2, Pg. 734;

Thence, with the centerline of said Co. Rd. 29 the following two (2) courses:

- 1) N 27 degrees 40' 14" W a distance of 419.73 ft. to a point;
- 2) N 27 degrees 57' 15" W a distance of 143.27 ft. to a point;

Thence leaving Co. Rd. 29 and with pro-rated lines along the northerly and easterly boundaries of the present subject tract the following six (6) courses:

- 1) N 67 degrees 19' 43" E, passing an iron pin set at 22.88 ft., going a total distance of 368.11 ft. to an iron pin set;
- 2) N 76 degrees 54' 57" E a distance of 122.23 ft. to an iron pin set;
- 3) S 62 degrees 15' 03" E a distance of 231.41 ft. to an iron pin set;
- 4) S 58 degrees 37' 03" E a distance of 333.16 ft. to an iron pin set;
- 5) S 10 degrees 25' 57" W a distance of 137.98 ft. to an iron pin set;
- 6) S 27 degrees 32' 57" W a distance of 281.68 ft. to an iron pin set on the south line of the NE ¼ of the SW ¼ of Sec. 23;

Thence, with said south line, S 89 degrees 52' 29" W, passing a 5/8" iron pin found at 511.33 ft., going a total distance of 530.60 ft. to the place of beginning, containing 10.1342 acres, more or less, and being subject to the right-of-way of Co. Rd. 29 and all valid easements.

Cited bearings are based on the bearing system of the 22.2101 Ac. tract described in O.R. Vol. 612, Pg. 686.

All iron pins described as being set are 5/8" X 30" with a 1 1/4" plastic I.D. cap stamped "M.P.B. S-6803".

The above description is the result of an actual survey made by Michael P. Berry, Ohio Registered Surveyor No. 6803, on June 11, 2019.

APPROVED MATHEMATICALLY
Hocking County Engineer's Office
By: WB Date: M.OT D.O3, Y.2017.
CW

MICHAEL P.

BERRY
S-6803

SOISTERED

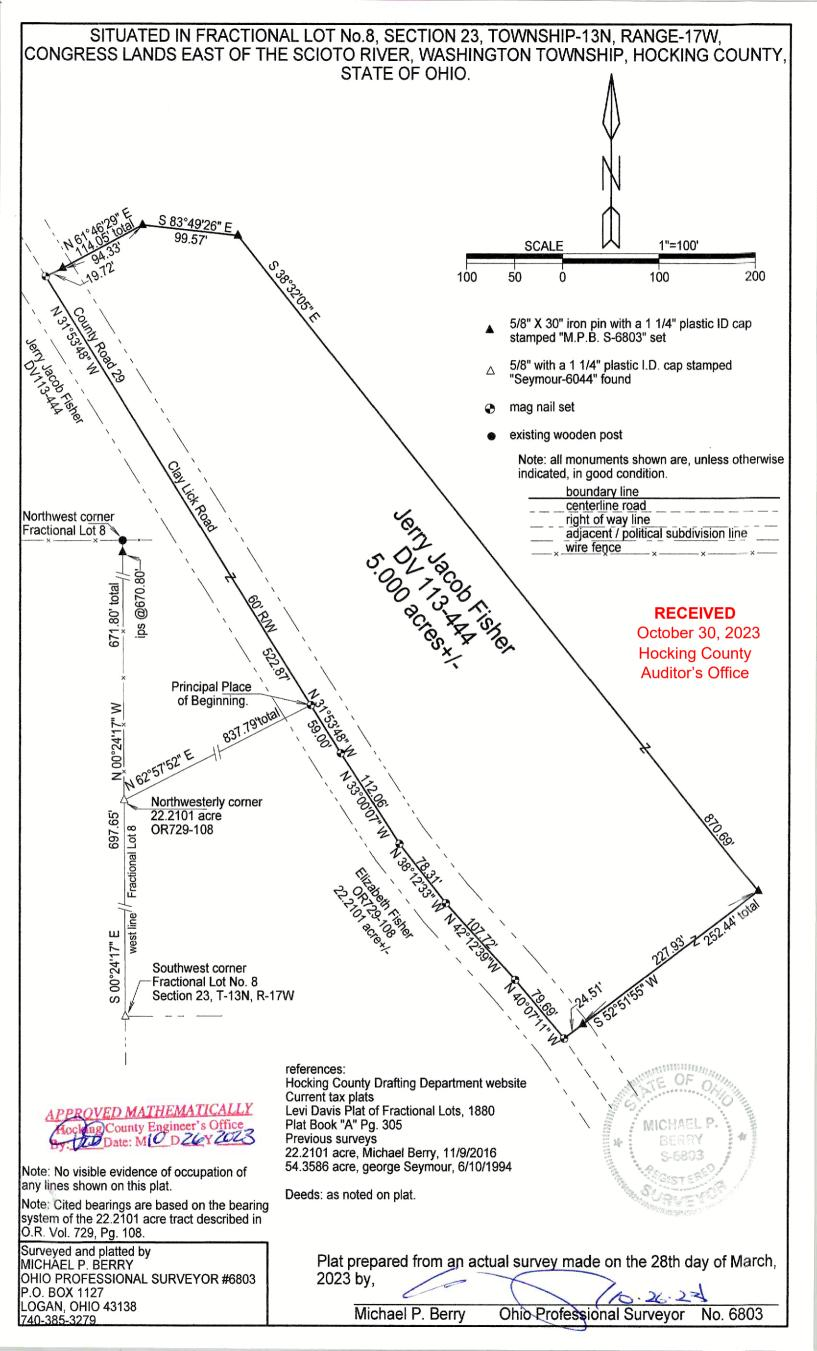
MICHAEL P.

MICHAEL P.

S-6803

Michael P. Berry

#6803



DESCRIPTION OF SURVEY FOR ELIZABETH FISHER

Being a part of the 168.92 acre tracts of land transferred to Jerry Jacob Fisher in Vol. 113, Pg. 444, Hocking County Deed Records, situated in the W 1/2 of the NW 1/4 and Fractional Lot No. 8 of Section 23, Washington Twp., T-13N, R-17W as shown on the 1880 Levi Davis plat of the Fractional Lots of Section 23 (Plat Bk. "A" Pg. 305), Congress Lands East of Scioto River, Hocking County, Ohio, and being more particularly described as follows:

Beginning, for reference, at a Seymour pin found on the northwesterly corner of the 22.2101 acre tract transferred to Elizabeth Fisher in O.R. Vol. 729, Pg. 108, said corner being referenced by a Seymour pin found on the SW corner of Fractional Lot No. 8 of said Section 23 which bears S 0 degrees 24' 17" E a distance of 697.65 ft., and further referenced by a wooden corner post found on the NW corner of said Fractional Lot 8 which bears N 0 degrees 24' 17" W a distance of 671.80 ft., said post being referenced by an iron pin set which bears S 0" 24' 17" E a distance of 1.00 ft.:

Thence, with the north line of said 22.201 acre tract, N 62 degrees 57' 52" E, passing an iron pin previously set at 812.79 ft., going a total distance of 837.79 ft. to a Mag nail set in the centerline of Co. Rd. 29 (Clay Lick Rd., 60 ft. right-of-way), said Mag nail being the Principal Place of Beginning for the tract herein described;

Thence with the Physical centerline of said Co. Rd. 29, N 31 degrees 53' 48" W a distance of 522.87 ft. to a point a Mag nail set;

Thence leaving Co. Rd. 29 and with new lines the following four (4) courses:

- 1) N 61 degrees 46' 29" E, passing an iron pin set at 19.72 ft., going a total distance of 114.05 ft. to an iron pin set;
- 2) S 83 degrees 49' 26" E a distance of 99.57 ft. to an iron pin set;
- 3) S 38 degrees 32' 05" E a distance of 870.69 ft. to an iron pin set;
- 4) S 52 degrees 51' 55" W, passing an iron pin set at 227.93 ft., going a total distance of 252.44 ft. to a point in the center of said Co. Rd. 29;

Thence with the Physical centerline of said Co. Rd. No. 29 and along the northeasterly boundary of the previously cited 22.2101 acre tract the following five (5) courses:

- 1) N 40 degrees 07' 11" W a distance of 79.69 ft. to a Mag nail set;
- 2) N 42 degrees 12' 39" W a distance of 107.72 ft. to a Mag nail set;
- 3) N 38 degrees 12' 33" W a distance of 78.31 ft. to a Mag nail set;
- 4) N 33 degrees 00' 07" W a distance of 112.06 ft. to a Mag nail set;
 - 5) N 31 degrees 53' 48" W a distance of 59.00 ft. to the Principal Place of Beginning, containing 5.000 acres, more or less, and being subject to the 60 ft. right-of-way of County Rd. 29 and all valid easements.

Cited bearings are based on the bearing system of the 22.2101 acre tract described in O.R. Vol. 729, Pg. 108.

All iron pins described as being set or previously set are 5/8" X 30" with a 1 1/4" plastic I.D. cap stamped "M.P.B. S-6803".

All Seymour pins described as being found are 5/8" with a 1 1/4" plastic I.D. cap stamped "Seymour-6044".

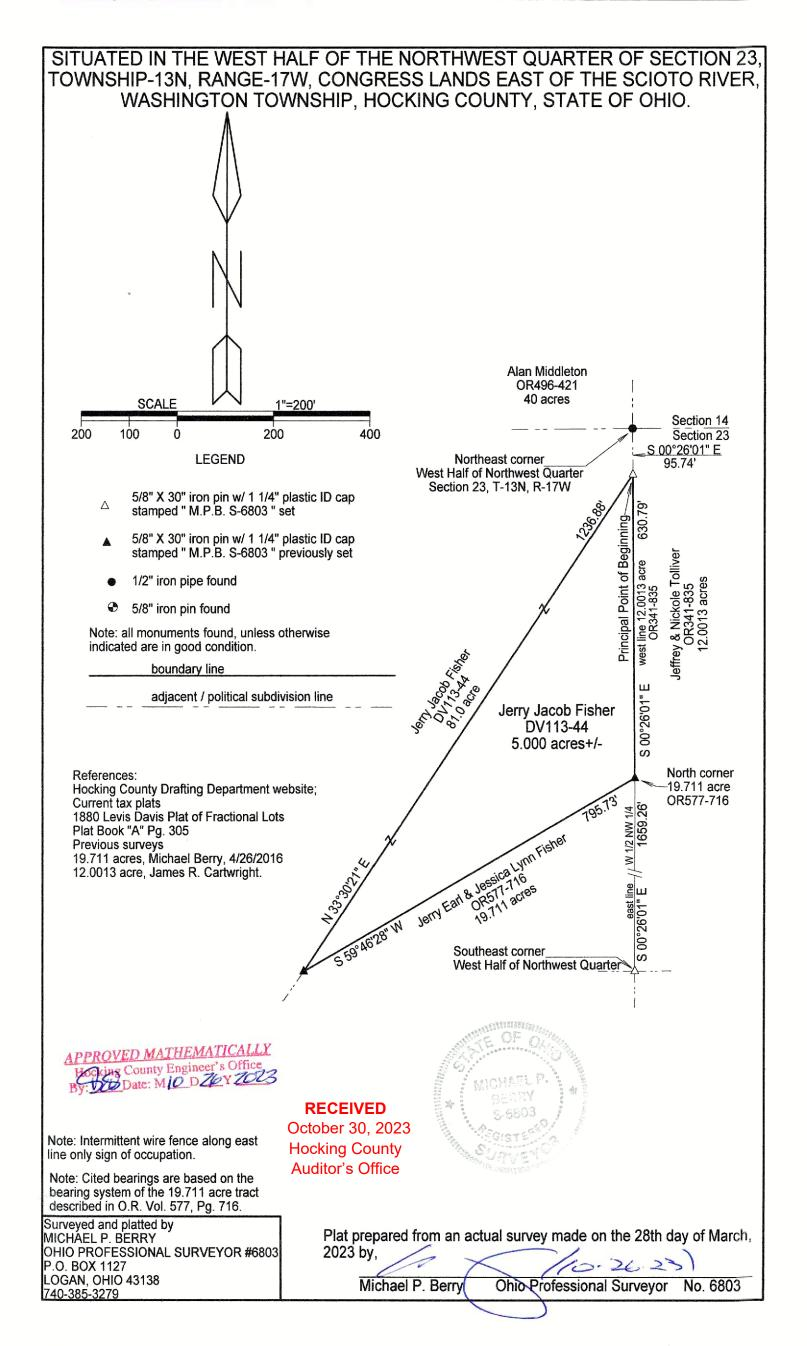
The above description is the result of an actual survey made by Michael P. Berry, Ohio Registered Surveyor No. 6803, on March 28, 2023.

RECEIVED

October 30, 2023 Hocking County Auditor's Office OF OF O

Michael P. Berry

Hocking County Engineer's Office
By: Date: M. OD Zoy. 2023



DESCRIPTION OF SURVEY FOR JERRY FISHER

Being a part of the 81.0 acre tract of land transferred to Jerry Jacob Fisher in Vol. 113, Pg. 44, Hocking County Deed Records, situated in the W 1/2 of the NW 1/4 of Section 23, Washington Twp., T-13N, R-17W as shown on the 1880 Levi Davis plat of the Fractional Lots in Section 23 (Plat Bk. "A" Pg. 305), Congress Lands East of the Scioto River, Hocking County, Ohio, and being more particularly described as follows:

Beginning, for reference, at a 1/2" iron pipe found on the NE corner of said W 1/2 of the NW 1/4:

Thence, with the west line of the 12.0013 acre tract transferred to Jeffery & Nickole Tolliver in O.R. Vol. 341, Pg. 835, S 0 degrees 26' 01" E a distance of 95.74 ft. to an iron pin set, said pin being the Principal Place of Beginning for the tract herein described;

Thence, with said west line of the Tolliver tract, S 0 degrees 26' 01" E a distance of 630.79 ft. to an iron pin previously set on the northernmost corner of the 19.711 acre tract transferred to Jerry E & Jessica L Fisher described in O.R. Vol. 577, Pg. 716 from which an iron pin set on the SE corner of said W 1/2 of the NW 1/4 bears S 0 degrees 26' 02" E a distance of 1659.26 ft.;

Thence, with the northwesterly boundary of said 19.711 acre tract, S 59 degrees 46' 28" W a distance of 795.73 ft. to an iron pin previously set;

Thence, with a new line, N 33 degrees 30' 21" E a distance of 1236.88 ft. to the Principal Place of Beginning, containing 5.000 acres, more or less, and being subject to all valid easement;

Cited bearings are based on the bearing system of the 19.711 acre tract described in O.R. Vol. 577, Pg. 716.

All iron pins described as being set or previously set are 5/8" X 30" with a 1 1/4" plastic I.D. cap stamped "M.P.B. S-6803".

The above description is the result of an actual survey made by Michael P. Berry, Ohio Registered Surveyor No. 6803, on March 28, 2023.

RECEIVED

October 30, 2023 Hocking County Auditor's Office MICHAEL P.
BEITHY
SEESE

Michael R. Berry

)#6803

20.23

APPROVED MATHEMATICALLY
Pocking County Engineer's Office
By: Date: M. O D. 26Y. 2023