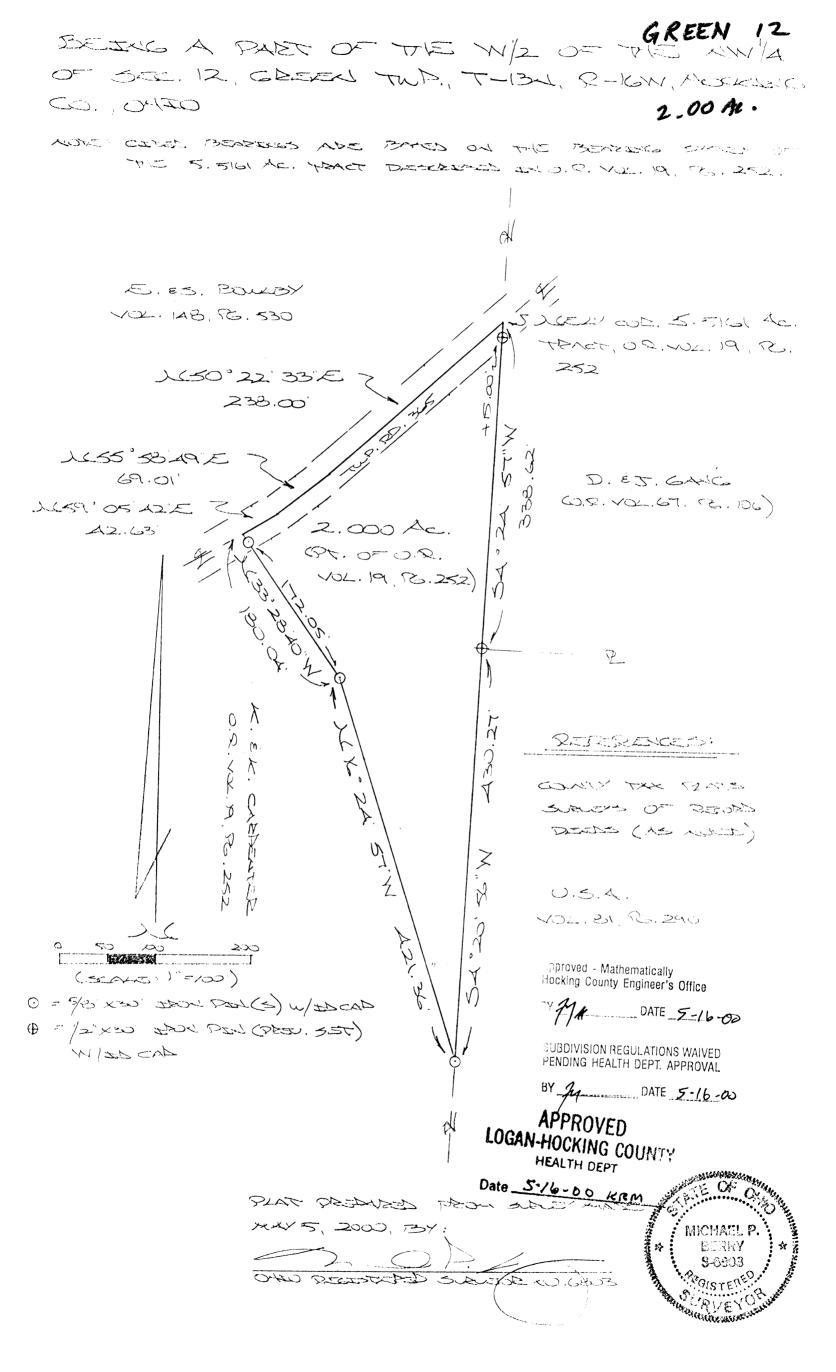
GREEN 12
FROM FIELD BOOK
45 AWS,

PAGES 123 \$ 124

HW COY Sec 21 71 . 1123 Survey of Land for Lehmon heirs creen Sec 12 TP 13R16 W2 NW4 may 17-29 20,200 begining at the SE, Cor a Stone beares E 454 Chs Sec 12 1 Raak 24 Assw 351 thence NSE 2045chs to Sside co worner Lennon EZ NWA Road a Post N.SL Post S. SI thence AL 131 SSYN AL 15.30 539 W Partir along to Road 1236 Ch 3783.71 6,43 " AL 15.30 539 W along creek 3.61 ... AR 22100 561.W 2.40 " AR5 5682W 1.92 " to Sectine AR 130 S67.W beach 12 511.W 184 3.18 "to cor S 5.W on Sec 1me 20,25" begining Content 23.71 acers

S,85 E



## DESCRIPTION OF SURVEY FOR MR. & MRS. KEVIN CARPENTER

Being a part of the 5.5161 Ac. tract last transferred in Vol. 19, Pg. 252, Hocking Co. Official Records. situated in the W 1/2 of the NW 1/4 of Sec. 12, Green Twp., T-13N, R-16W, Hocking Co., Ohio, and being more particularly described as follows:

Beginning at the intersection of the east line of said W 1/2 of the NW 1/4 with the centerline of Twp. Rd. No. 365, said point being the northeasterly corner of said 5.5161 Ac. tract;

Thence with said east line of the W 1/2 of the NW 1/4 the following two (2) courses:

- 1) S 4 degrees 24' 57" W, passing an iron pin previously set at 15.00 ft., going a total distance of 338.62 ft. to an iron pin previously set;
  - 2) S 4 degrees 20' 56" W a distance of 430.27 ft. to an iron pin set;

Thence, leaving said east line and with new lines the following two (2) courses:

- 1) N 16 degrees 24' 57" W a distance of 421.36 ft. to an iron pin set;
- 2) N 33 degrees 28' 40" W, passing an iron pin set at 172.05 ft., going a total distance of 180.04 ft. to a point in the center of Twp. Rd. 365;

Thence with the center of said Twp. road the following three (3) courses:

- 1) N 59 degrees 05' 42" E a distance of 42.63 ft. to a point;
- 2) N 55 degrees 58' 49" E a distance of 69.01 ft. to a point;
- 3) N 50 degrees 22' 33" E a distance of 238.00 ft. to the place of beginning, containing 2.000 acres, more or less, and being subject to the right-of-way of Twp. Rd. No. 365 and all valid easements.

Cited bearing are based on the bearing system of the 5.5161 Ac. tract described in O.R. Vol. 19, Pg. 252.

All iron pins described as being set are 5/8" X 30" with an attached plastic identification cap.

All iron pins described as being previously set are 1/2" X 30" with an attached plastic identification cap.

The above description is the result of an actual survey made by Michael P. Berry, Ohio Registered Surveyor No. 6803, on May 5, 2000.

approved - Mathematically Hocking County Engineer's Office

SUBDIVISION REGULATIONS WAIVED PENDING HEALTH DEPT. APPROVAL

4 tw DATE 5-16-00

BY JU DATE 5-16-00

Michael P Berry



# now all Men by these presents

Uhat

A SECOND

d. V

Mr. Poplar

100

CLARENCE I. BERRY, unmarried R.F.D. 1 New Straitsville, Ohio 43766, GREEN

xxestatexxx

to him

XXXX

Grantor , in consideration of the sum of the One Dollar (\$1.00) and other valuable considerations

paid by MERIDA E. FOWLER and HELEN FOWLER,

R.F.D. 1,

Gore, Ohio 43122,

XXXXXX

XXXX

XXXXXXXXXXXXXXXXX

*XXXXXXXXXXXXX*XX the Grantee s , the receipt whereof is hereby acknowledged, dies hereby grant, bargain, sell and runtry to the said Grantees,

MERIDA E. FOWLER and HELEN FOWLER.

in the State of

following Real Estate situated in the County of Hocking.

her heirs and assigns forever, the Hocking. ,and in the

Township

and bounded and described as follows:

Being in Sections Nos. 6 and 12, Range 16, Green Township, Hocking County, Ohio.

Beginning at a point on the East Section line of Section (12, said point being South 3° 00' West 1053 feet from the Northeast corner of Section 12; thence South 80° 15' West 24.3 feet to a point; thence South 50° 30' West 240.9 feet to a point; thence North 62° 00' West 220.4 feet to a point; thence South 61° 30' West 148.0 feet to a point; thence South 36° 15' East 294.3 feet to a point; thence South 36° 15' East 294.3 feet to a point; thence South 19° 30' West 233.6 feet to a point in the center of the road; thence with the center line of the road North 87° 00' the road; thence with the center line of the road North 87° 00' East 183.0 feet to a point in the center line of the road; thence South 80° 00' East 241.0 feet to a point in the center line of the road; (crossing the East Section line of Section 12 at 155 feet); thence North 3° 00' East 660.9 feet parallel with the East line of Section 12; thence South 80° 15' West 86.0 feet to the place of beginning, containing 6.37 acres; 1.02 acres being in Section 6 and 5.35 acres in Section 12.

Said description is that from a survey made by J. E. Lee, Registered Surveyor No. 1302, on October 22, 1959.

Being a portion of the premises which Grantor acquired by Deed of record in Deed Book 101, Page 49, Records of Deeds, in the Office of the Recorder, Hocking County, Ohio.

LOBECK KNOWN FRIENCH NO DE REIL RECONSTRUCTION OF STREET

XXXXXXXXX

Ou have and to hold said premises, with all the privileges and appurtenances thereunto belonging, to the said Grantee s,
MERIDA E. FOWLER and HELEN FOWLER,

their heirs and assigns forever.

And the said Grantor, CLARENCE I. BERRY,

himself

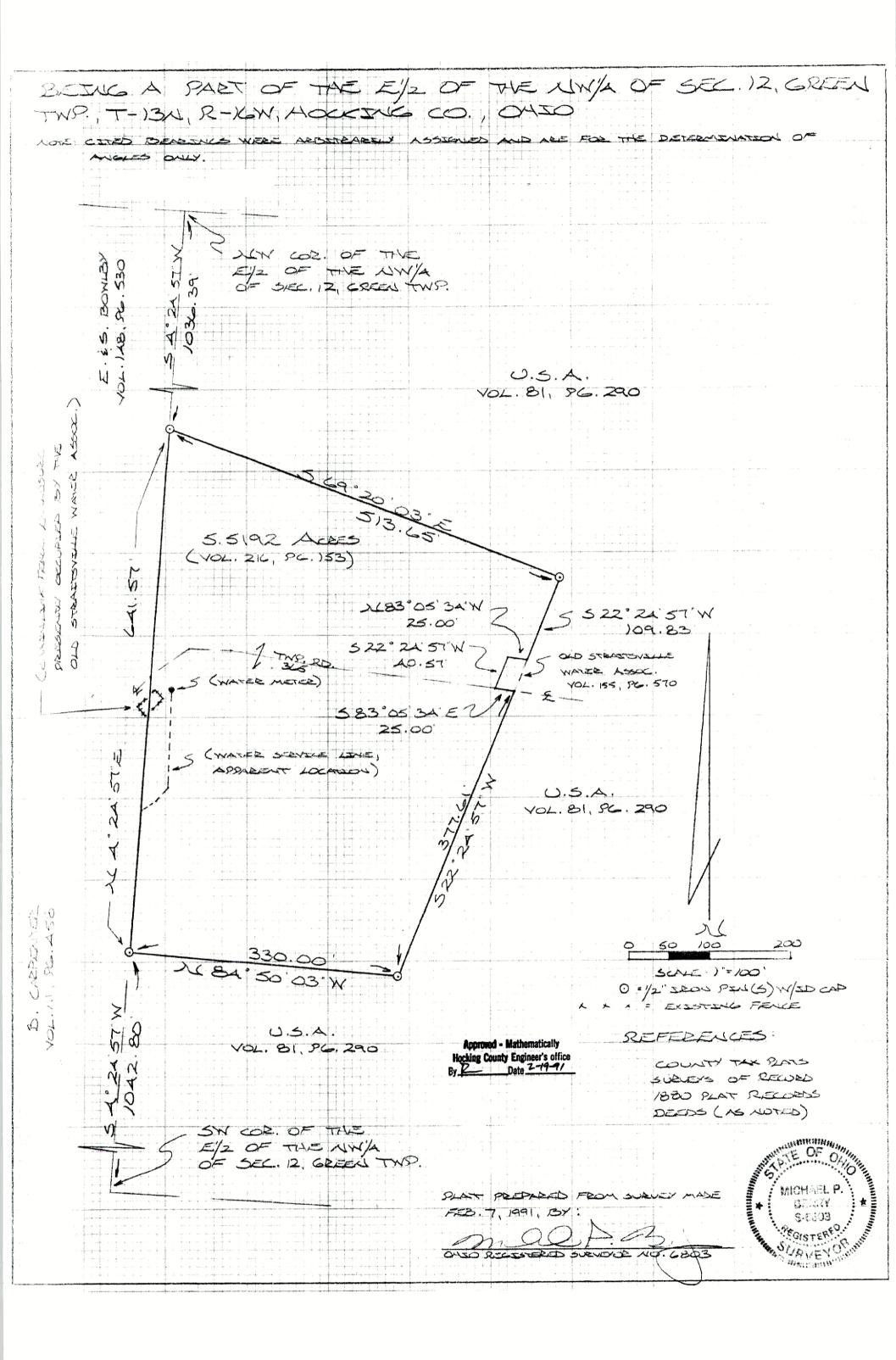
and

his heirs,

does hereby covenant with the said Grantees,

MERIDA E. FOWLER and HELEN FOWLER.

lawfully seized of the premises heirs and assigns, that he is aforesaid; that the said premises are Bree and Clear from all Innumbrances whatsoever, excepting taxes for the year of 1971 and thereafter, which Grantees assume and agree to pay,



## DESCRIPTION OF 5.5192 AC. TRACT

Being the premises last transferred in Vol. 67, Pg. 106, Hocking Co. Official Records, situated in the E 1/2 of the NW 1/4 of Sec. 12, Green Twp., T-13N, R-16W, Hocking Co., Ohio, and being more particularly described as follows:

Beginning at an iron pin set on the west line of said E 1/2 of the NW 1/4, said pin being referenced by the NW corner of said E 1/2 which bears N 4 degrees 24' 57" E a distance of 1036.39 ft.;

Thence, leaving said west line, S 69 degrees 20' 03" E a distance of 513.65 ft. to an iron pin set;

Thence S 22 degrees 24' 57" W a distance of 109.83 ft. to a point on the NE corner of the 0.057 Ac. tract described in Vol. 155, Pg. 570;

Thence with the boundaries of said tract the following three (3) courses:

- 1) N 83 degrees 05' 34" W a distance of 25.00 ft. to a point;
- 2) S 22 degrees 24' 57" W a distance of 40.57 ft. to a point in the center of Twp. Rd. No. 365;
- 3) With the center of said Twp. road, S 83 degrees 05' 34" E a distance of 25.00 ft. to a point;

Thence, leaving said road, S 22 degrees 24' 57" W a distance of 377.61 ft. to an iron pin set;

Thence N 84 degrees 50' 03" W a distance of 330.00 ft. to an iron pin set on the west line of said E 1/2 of the NW 1/4;

Thence, with said west line, N 4 degrees 24' 57" E a distance of 641.57 ft. to the place of beginning, containing 5.5192 acres, more or less, and being subject to the right-of-way of Twp. Rd. No. 365 and all valid easements.

Cited bearings were arbitrarily assigned and are for the determination of angles only.

All iron pins described as being set are 1/2" X 30" with an attached plastic identification cap.

The above description is the result of an actual survey made by Michael P. Berry, Ohio Registered Surveyor No. 6803, on February 7, 1991.

Michael P. Berry

BRIDGE A PART OF THE RIZ OF THE SWIA OF SIE. 12, GREEN TUP, THEN RHOW, MOCKEY, CO.

MOTE CHIES BEAUTY ARE ALSO ON THE BEAUTY SYSTEM OF THE ALLMON ACTURED DE OR VOL. BT. PG. TAS.

ACCORDAGE TO MATERIAL FROM THE PARKAN COMM. SALEL NO. 3900012 010000 THES YOUR IS IN FROM DONE "X".

S.L. CONETER VOL. 186, 86,202 157°20'22E > 70.85 NGSS 300 ONE Z 144.09 1661 OA 537E 3 116.75 入(52°AZ 38)E. 61.59 JEAT ON 18/27 とうとなってい 101.30 142°2750EZ 65.90 1629°5619E-4.90 V) 322.0 XL/8° AZO(E -58.37 5373CD. A TOSE 人()8°24 23元7 10,000 Acres 72.50 CST. OF VX. 186, FE. 202) N(28'05'02'E 7/ 3 84.49 5 SE COR. 11. 2578 AC. + PROCT, 08. va. 87, 86, 795 3 8 (20 RED UNE) De resident CSCALE 1"=100") W(20 CA (20) L( 85° AA 59 W 523.92 - + 90" x 30" x 300 > > 1 (5x51, 557) W/ ID CAF REFIERENCES! C. BILLES JOHNSON (CERUSA) ZEAR - (B) comy Tax Plats 02 -104. 37, 56-195 SURVEYS OF PARKED DEEDS (US NOTED) Approved - Mathematically Hocking County Engineer's Office Jy Aw DATE 12-16-98 YELSU MOST ABSARDER TALE 1998, BY: MASS DIE. 151

# DESCRIPTION OF 10.000 AC. TRACT

Being a part of the tract of land last transferred in Vol. 186, Pg. 202, Hocking Co. Deed Records, situated in the E 1/2 of the SW 1/4 of Sec. 12, Green Twp., T=13N, R-16W, Hocking Co., Ohio, and being more particularly described as follows:

Beginning at a point in the center of Twp. Rd. No. 360, said for being the SE corner of the 11.2578 Ac. tract described in O.R. Vol. 87, Pg. 795;

Thence with the center of said Twp. road the following ten (10) courses:

- 1) N 28 degrees 05' 02" E a distance of 84.49 ft. to a point;
- 2) N 18 degrees 24' 23" E a distance of 72.58 ft. to a point;
- 3) N 18 degrees 42' 01" E a distance of 58.37 ft. to a point;
- 4) N 29 degrees 58' 49" E a distance of 64.90 ft. to a point;
- 5) N 42 degrees 27' 50" E a distance of 65.90 ft. to a point;
- 6) N 47 degrees 01' 18" E a distance of 101.30 ft. to a point;
- 7) N 52 degrees 42' 38" E a distance of 61.59 ft. to a point;
- 8) N 61 degrees 04' 53" E a distance of 116.75 ft. to a point;
- 9) N 55 degrees 38' 04" E a distance of 144.09 ft. to a point;
- 10) N 57 degrees 20' 42" E a distance of 70.85 ft. to a point;

Thence leaving Twp. Rd. 360 and with new lines the following two (2) courses:

- 1) S 41 degrees 50' 23" E, passing an iron pin set at 22.50 ft., going a total distance of 273.57 ft. to an iron pin set;
- 2) S 19 degrees 25' 53" W a distance of 728.64 ft. to an iron pin set on the north line of the 44.6404 Ac. tract described in O.R. Vol. 87, Pg. 795; Thence with the northerly boundary of said 44.6404 Ac. tract the following
  - 1) N 85 degrees 44' 59" W a distance of 523.92 ft. to a point;
- 2) N 4 degrees 19' 58" E, passing a zo" red oak tree at 5.41 ft. and an iron pin previously set at 246.96 ft., going a total distance of 266.96 ft. to the place of beginning, containing 10.000 acres, more or less, and being subject to the right-of-way of Twp. Rd. No. 360 and all valid easements.

Cited bearings are based on the bearing system of the 44.6404 Ac. tract described in O.R. Vol. 87, Pg. 795.

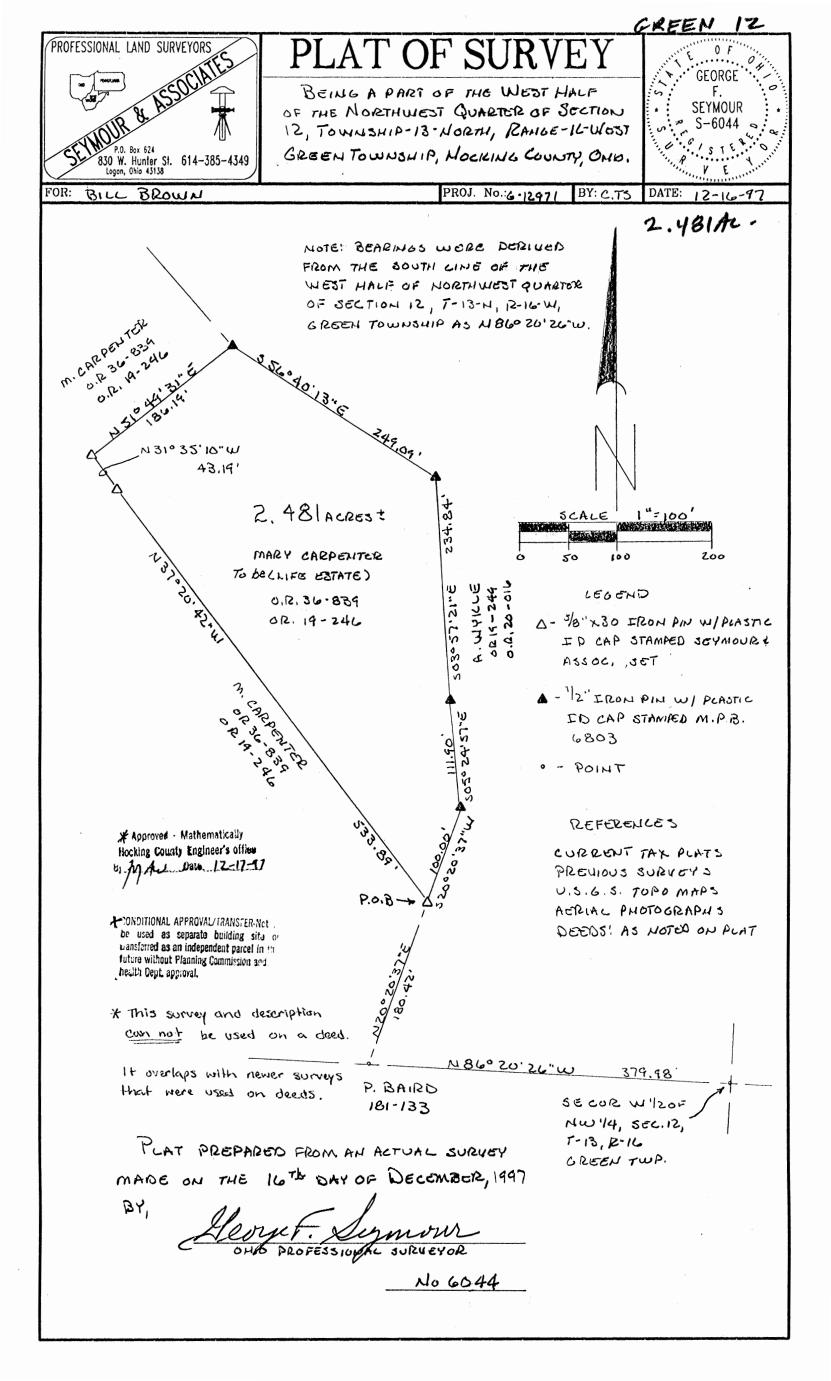
All iron pins described as being set or previously set are 5/8" X 30" with an attached plastic identification cap.

The above description is the result of an actual survey made by Michael P. Berry, Ohio Registered Surveyor NO. 6803, on December 15, 1998.

Approved Mathematically Macking Tourist Engineer's Office

TATE 12-16-98

Michael P. Berry



# EXHIBIT "A"

Being a part of the tract of land that is now or formerly in the name of Mary Carpenter as recorded in Official Record 36 at page 839 and Official Record 19 at page 246, Hocking County Recorder's Office, said tract being part of the west half of the northwest quarter of Section 12, T13N, R16W, Green Township, Hocking County, State of Ohio, and being more particularly described as follows:

Beginning, for reference, at the southeast corner of the west half of the northwest quarter of Section 12;

Thence along the south line of the west half of the northwest quarter, North 86 degrees 20 minutes 26 seconds West a distance of 379.98 feet to a point;

Thence leaving the south line of the west half of the northwest quarter North 20 degrees 20 minutes 37 seconds East a distance of 180.42 feet to a 5/8" X 30" iron pin with a plastic identification cap set on the grantor's easterly line and the principal place of beginning for the tract herein described;

Thence with a new line through the grantor's land the following three courses:

- North 37 degrees 20 minutes 42 seconds West a distance of 533.89 feet to a 5/8" X 30" iron pin with a plastic identification cap set;
- 2. North 31 degrees 35 minutes 10 seconds West a distance of 43.19 feet to a 5/8" X 30" iron pin with a plastic identification cap set, and;
- 3. North 51 degrees 49 minutes 31 seconds East a distance of 186.19 feet to a 1/2" iron pin with a plastic identification cap stamped "MPB 6803" found on the grantor's easterly line;

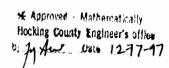
Thence along the grantor's easterly line the following four courses:

- 1. South 56 degrees 40 minutes 13 seconds East a distance of 249.09 feet to a 1/2" iron pin with a plastic identification cap stamped "MPB 6803" found;
- 2. South 03 degrees 57 minutes 21 seconds East a distance of 234.84 feet to a 1/2" iron pin with a plastic identification cap stamped "MPB 6803" found;
- 3. South 05 degrees 24 minutes 57 seconds East a distance of 111.90 feet to a 1/2" iron pin with a plastic identification cap stamped "MPB 6803" found, and;
- 4. South 20 degrees 20 minutes 37 seconds West a distance of 100.00 feet to the principal place of beginning, containing 2.481 acres, more or less, and subject to all easements of record.

All 5/8" X 30" iron pins with plastic identification caps set are stamped "Seymour & Associates".

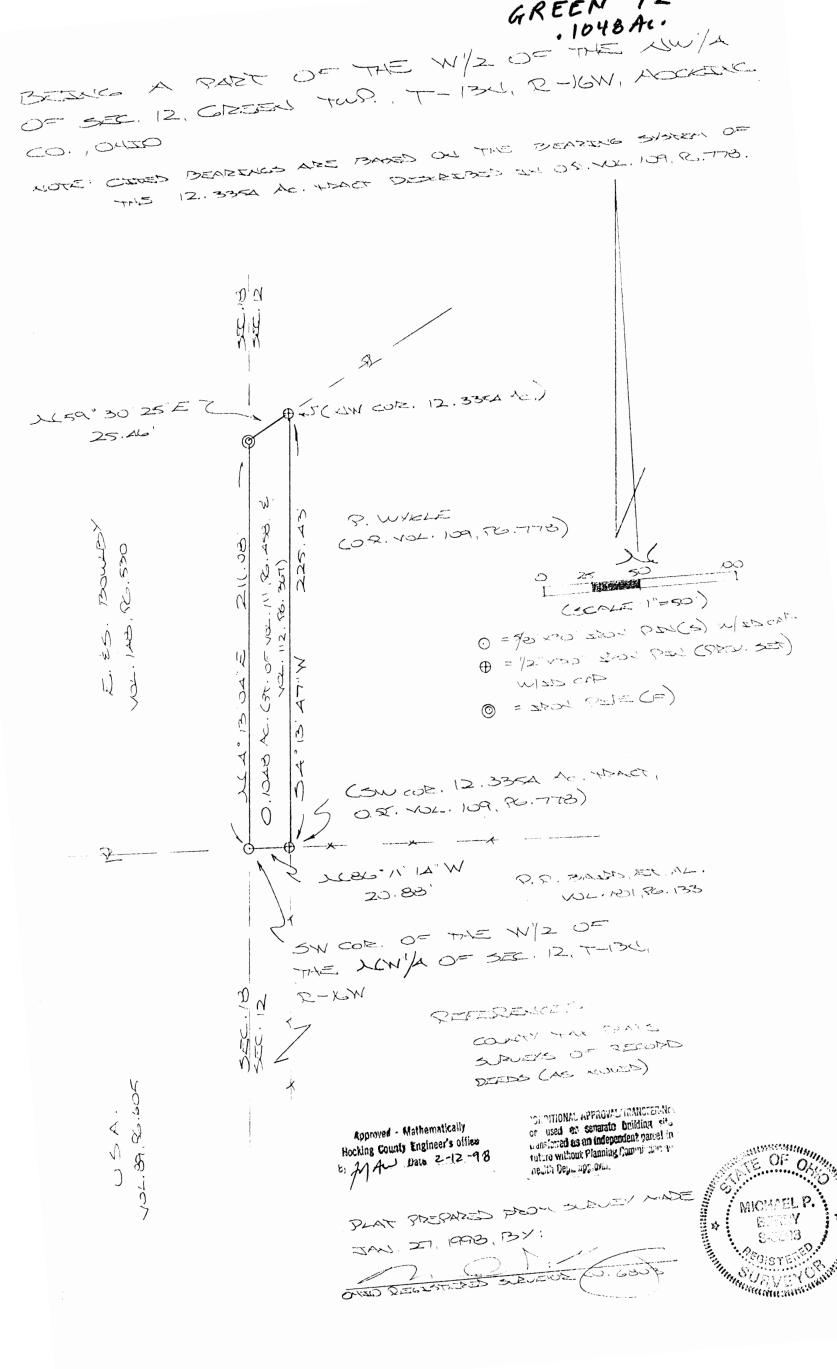
The bearings used in the above described tract were based on the south line of the west half of the northwest quarter of Section 12 as bearing North 86 degrees 20 minutes 26 seconds West and are for the determination of angles only.

The above described tract was surveyed by George F. Seymour, Ohio Professional Surveyor No. 6044, December 16 1997.



SONDITIONAL APPROVAL/ MANSTER-Not on used as separate building site transferred as an independent parcel in future without Planning Communicion are health Dept. approval.





#### DESCRIPTION OF 0.1048 AC. TRACT

Being a part of a tract of land last transferred in Vol. 111, Pg. 458 & Vol. 112, Pg. 367, Hocking Co. Deed Records, situated in the W 1/2 of the NW 1/4 of Sec. 12, Green Twp., T-13N, R-16W, Hocking Co., Ohio, and being more particularly described as follows:

Beginning at an iron pin set on the SW corner of said W 1/2 of the NW 1/4;

Thence, with the west line of said section, N 4 degrees 13' 04" E a distance of 211.08 ft. to an iron pipe found on the northwesterly corner of the tract described in Vol. 111, Pg. 458;

Thence, with the north line of said tract, N 59 degrees 30' 25" E a distance of 25.46 ft. to an iron pin previously set on the northwesterly corner of the 12.3354 Ac. tract described in O.R. Vol. 109, Pg. 778;

Thence S 4 degrees 13' 47" W a distance of 225.43 ft. to the SW corner of said tract; Thence, with the south line of said W 1/2 of the NW 1/4, N 86 degrees 11' 14" W a distance of 20.88 ft. to the place of beginning, containing 0.1048 acre, more or less, and being subject to all valid easements.

Cited bearings are based on the bearing system of the 12.3354 Ac. tract described in O.R. Vol. 109. Pg. 778;

All iron pins described as being set are 5/8" X 30" with an attached plastic identification cap.

All iron pins described as being previously set are 1/2" X 30" with an attached plastic identification cap.

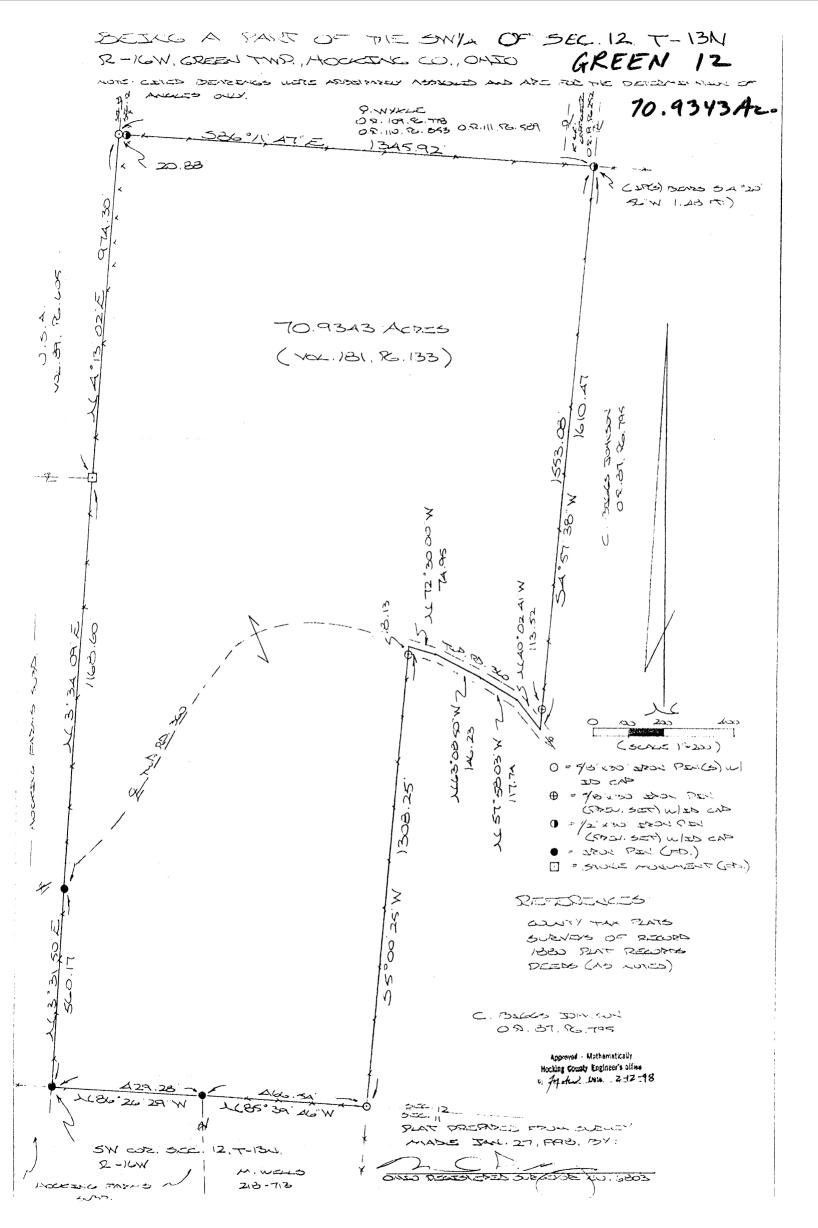
The above description is the result of an actual survey made by Michael P. Berry, Ohio Registered Surveyor No. 6803, on January 27, 1998.

Approved - Mathematically
Hocking County Engineer's office

E. Jytu Data 2-12-18

OF USED AS SETEMBER DESIGNATION OF USED AS SETEMBER DESIGNATION OF USED AS SETEMBER DESIGNATION OF THE WITHOUT Planning Committies as really Dept. opp., over.

Michael P. Berry



# DESCRIPTION OF 70.9343 AC. TRACT

Being the premises described in Vol. 181, Pg. 133, Hocking Co. Deed Records, situated in the SW 1/4 of Sec. 12, Green Twp., T-13N, R-16W, Hocking Co., Ohio, and being more particularly described as follows:

Beginning at an iron pin found on the SW corner of Sec. 12;

Thence, with the west line of said section the following three (3) courses:

- 1) N 3 degrees 31' 50" E a distance of 560.17 ft. to an iron pin found;
- 2) N 3 degrees 34' 09" E a distance of 1168.60 ft. to a stone monument found;
- 3) N 4 degrees 13' 02" E a distance of 974.30 ft. to an iron pin set;

Thence, with the north line of said SW 1/4, S 86 degrees 11' 47" E, passing a 1/2" iron pin previously set at 20.88 ft., going a total distance of 1345.92 ft. to a point on the NW corner of the 11.2578 Ac. tract described in O.R. Vol. 87, Pg. 795, said point being referenced by a 1/2" iron pin previously set which bears S 4 degrees 20' 56" W a distance of 1.48 ft.;

Thence, with the west line of said 11.2578 Ac. tract, S 4 degrees 57' 38" W, passing a 5/8" iron pin previously set at 1553.08 ft., going a total distance of 1610.47 ft. to a point in the center of Twp. Rd. No. 360;

Thence with the center of said Twp. road the following four (4) courses:

- 1) N 40 degrees 02' 41" W a distance of 113.52 ft. to a point;
- 2) N 57 degrees 58' 03" W a distance of 117.74 ft. to a point;
- 3) N 63 degrees 08' 50" W a distance of 146.23 ft. to a point;
- 4) N 72 degrees 30' 00" W a distance of 74.95 ft. to a point;

Thence, leaving Twp. Rd. 360 and with the west line of the 15.2322 Ac. tract described in O.R. Vol. 87, Pg. 795, S 5 degrees 00' 25" W, passing a 5/8" iron pin previously set at 18.13 ft., going a total distance of 1308.25 ft. to an iron pin set on the south line of Sec. 12; Thence with said south line the following two (2) courses:

- 1) N 85 degrees 39' 46" W a distance of 466.54 ft. to an iron pin found;
- 2) N 86 degrees 26' 29" W a distance of 429.28 ft. to the place of beginning, containing 70.9343 acres, more or less, and being subject to the right-of-way of Twp. Rd. No. 360 and all valid easements.

Cited bearings were arbitrarily assigned and are for the determination of angles only.

- All iron pins described as being set are 5/8" X 30" with an attached plastic identification cap.
- All iron pins described as being previously set are either 1/2" X 30" or 5/8" X 30" with an attached plastic identification cap.

The above description is the result of an actual survey made by Michael P. Berry, Ohio Registered Surveyor No. 6803, on January 27, 1998.

Approved Mathematically
Hocking County Engineer's office
Last 2-12-18

Michael P. Berry

GREEN 12 BESIC A PART OF THE WIZ OF THE X 12, GD= TUP, T-134, R-16W, ACKENG CO., OHTO MUTE: COND PRINCE ARE BAND ON THE BEARDUS SYSTEM OF THE 12.3354 10.4302 Ac. Ac. teact DEXCEPTED IN 0.8. VOL. 109, R. 778. E.ES. BOWLBY VOL. 140, PG. 530 人(外°18'23"后 543° 04'42"E 58.16 123.60 NE 2 100 AT ATE Z 101.40 556° 40' 13'E 94.52 X(30°00°W ( SCALE: 1" -100) 66.14 0=48'x31" xxx (3) w 25 cAD = 5/8" x30" xxx Pxs (9x5, 55t) 900 CE W 1/10 CVD SET (68EN 28EL) = ARON PEN (ED.) P. WYELE 0.2.109, 12.778 @ - Stood Part (FD.) 巨. ES. BOWLBY VOL. 128, 56, 530 WI 'n 9 10.4302 Acres (O.R. VOL. 113, 76.507, & Pt. 0= 0.R. VX. 109, R6.778) 入(86°20'26"W NESC'IL IN W 944.31 20.68 SW COR. OF THE W/2 P.R. BARD, ET.AL. OF THE NINK OF SEC. VOL. 181, 96, 133 12, 6820 TWP. REFERENCES: COURTY TAX PLATS everes of record SLAT SOCIALISM TROM SIRVEY 1820 PLAT RECORDS MADE MOVEMBED 23, 1998, BY: DEEDS (AS MOTES) BERRY Approved - Mathematically Hocking County Engineer's Office BY R JH DATE (2-398

## DESCRIPTION OF 10.4302 AC. TRACT

Being all of the tract of land described in Vol. 113, Pg. 587, and part of the tracts described in Vol. 109, Pg. 778, Hocking Co. Official Records, situated in the W 1/2 of the NW 1/4 of Sec. 12, Green Twp., T-13N, R-16W, Hocking Co., Ohio, and being more particularly described as follows:

Beginning at a 5/8" iron pin previously set on the SW corner of said W 1/2 of the NW 1/4;

Thence, with the west line of Sec. 12, N 4 degrees 13' 04" E a distance of 211.08 ft. to an iron pipe found;

Thence with the southerly boundary of the 60.0 Ac. tract described in Vol. 148, Pg. 530 the following three (3) courses:

- 1) N 59 degrees 30' 25" E a distance of 25.46 ft. to a 1/2" iron pin previously set;
- 2) N 60 degrees 11' 22" E a distance of 553.44 ft. to a 1/2" iron pin previously set;
- 3) N 41 degrees 17' 51" E a distance of 181.70 ft. to a 1/2" iron pin previously set;

Thence, with the westerly line of the 0.1512 Ac. tract described in 0.R. Vol. 109, Pg. 778, N 30 degrees 00' 00" W, passing a 1/2" iron pin previously set at 57.89 ft., going a total distance of 66.14 ft. to a point in the center of Twp. Rd. No. 356;

Thence with the center of said Twp. road the following two (2) courses:

- 1) N 60 degrees 47' 19" E a distance of 101.40 ft. to a point;
- 2) N 56 degrees 18' 23" E a distance of 58.16 ft. to a point;

Thence leaving Twp. Rd. 356 and with part of the easterly boundary of the 12.3354 Ac. tract described in O.R. Vol. 109, Pg. 778, the following two (2) courses:

- 1) S 43 degrees 04' 42" E, passing a 1/2" iron pin previously set at 12.33 ft., going a total distance of 123.60 ft. to a 1/2" iron pin previously set;
  - 2) S 56 degrees 40' 13" E a distance of 94.52 ft. to an iron pin set; Thence with new lines the following two (2) courses:
    - 1) S 60 degrees 31' 26" W a distance of 225.27 ft. to an iron pin set;
- 2) S 37 degrees 29' 43" E a distance of 521.21 ft. to an iron pin found; Thence S 20 degrees 20' 37" W, passing a 1/2" iron pin previously set at 172.74 ft., going a total distance of 180.42 ft. to a point on the south line of said W 1/2 of the NW 1/4;

Thence with said south line the following two (2) courses:

- 1) N 86 degrees 20' 26" W a distance of 944.31 ft. to a 1/2" iron pin previously set;
- 2) N 86 degrees 11' 14" W a distance of 20.88 ft. to the place of beginning, containing 10.4302 acres, more or less, and being subject to the right-of-way of Twp. Rd. No. 356 and all valid easements.

Cited bearings are based on the bearing system of the 12.3354 Ac. tract described in O.R. Vol. 109, Pg. 778.

All iron pins described as being set are  $5/8"\ X\ 30"$  with an attached plastic identification cap.

All iron pins described as being previously set are /2"x30" with an attached plastic identification cap.

The above description is the result of an actual survey made by Michael P. Berry, Ohio Registered Surveyor No. 6803, on November 23, 1998.

Approved - Mathematically Hocking County Engineer's Office

BY M SH DATE 12.348

Michael P. Berry

.7285 Ac. .2525 Ac. Green Twp. Sec. 12 OF THE W/2 OF THE NWW 345Z T-130, R-16W, MOCKER GEZZI YELP. 12 CD., 0420 COURT COTO STANK BUCKS ON J. BOX Ac. That Derestand #4 O.R. VOL. M, 86.589. E. E.S. BOWLBY VOL. 128, 86, 530 NORAGES COM JESUNS AC. 75ACO, OD. 111, 52, 529/ シンラン・イス・ラッド でた、これでいるできる 78.91 08.19.55.25 (80°40 14 195.76 LIBA MIBE 98,52 CQ"35" 17"W 54.07 6-427W 85.8KI C TOART 0.2525 Ac. (Pt. 0=0.8.19, Pc. 252) Description of the company was a company to the com Ф = /2"x2" 200 PSU (PRED. 557) W 26 CAD REFEDENCES: Approved - Mathematically VTVVOD TXX PLATS Hocking County Engineer's Office EXEUSIC OF RICOSS DATE 12-10-03 DEFON CAS NOVED 以底流量具形。 CONDITIONAL APPROVAL/ 17.08.1° マタイクトのかんり ログリイ とかい (144, E.O.) TRANSFER Not to be used as separate building site or DEC. 3, 2003, 37 transferred as an independent (12-15-03) parcel in the future without Planning Commission and/or ECCO. Health Department approval \* Tracts A and B

# **DESCRIPTION OF 0.7285 AC. TRACT**

# TRACT "A":

Being a part of the 5.8926 Ac. tract described in Vol. 111, Pg. 589, Hocking Co. Official Records, situated in the W 1/2 of the NW 1/4 of Sec. 12, Green Twp., T-13N, R-16W, Hocking Co., Ohio, and being more particularly described as follows:

Beginning at a point in the center of Twp. Rd. No. 365, said point being the northern-most corner of said 5.8926 Ac. tract described in O. R. Vol. 111, Pg. 589;

Thence, with part of the east boundary of said tract, S 44 degrees 55' 53" E, passing an iron pin previously set at 12.30 ft., going a total distance of 365.81 ft. to an iron pin previously set;

Thence with new lines the following two (2) courses:

CONDITIONAL APPROVAL/ TRANSFER Not to be used as

separate building site or

transferred as an independent parcel in the future without

Planning Commission and/or Health Department approval

- 1) N 80 degrees 40' 14" W a distance of 195.76 ft. to an iron pin set;
- 2) N 40 degrees 42' 56" W, passing an iron pin set at 206.05 ft., going a total distance of 218.96 ft. to a point in the center of Twp. Rd. 365;

Thence, with the centerline of said Twp. road, N 51 degrees 42' 57" E a distance of 98.91 ft. to the place of beginning, containing 0.7285 acre, more or less, and being subject to the right-of-way of Twp. Rd. No. 365 and all valid easements.

Cited bearings are based on the bearing system of the 5.8926 Ac. tract described in O. R. Vol. 111, Pg. 589.

All iron pins described as being set are 5/8" X 30" with an attached plastic identification cap.

All iron pins described as being previously set are 1/2" X 30" with an attached plastic identification cap.

The above description is the result of an actual survey made by Michael P. Berry, Ohio Registered Surveyor No. 6803, on December 3, 2003

Michael P. Berry

#6803

Approved - Mathematically
Hocking County Engineer's Office

BY CW DATE 12-10-03

#### **DESCRIPTION OF 0.2525 AC. TRACT**

## TRACT "B":

Being a part of the tract of land described in Vol. 19, Pg. 252, Hocking Co. Official Records, situated in the W 1/2 of the NW 1/4 of Sec. 12, Green Twp., T-13N, R-16W, Hocking Co., Ohio, and being more particularly described as follows:

Beginning at an iron pin previously set on the westerly boundary of the 5.5161 Ac. tract described in O. R. Vol. 19, Pg. 252, said pin being referenced by the northern-most corner of the 5.8926 Ac. tract described in O. R. Vol. 111, Pg. 589, which bears N 44 degrees 55' 53" W a distance of 365.81 ft.;

Thence, with a new line, S 20 degrees 48' 16" E a distance of 199.14 ft. to an iron pin previously set;

Thence with part of the westerly boundary of the previously cited 5.5161 Ac. tract the following three (3) courses:

- 1) N 66 degrees 14' 27" W a distance of 128.78 ft. to an iron pin previously set;
  - 2) N 9 degrees 35' 17" W a distance of 54.07 ft. to an iron pin previously set;
- 3) N 34 degrees 44' 18" E a distance of 98.52 ft. to the place of beginning, containing 0.2525 acre, more or less.

Cited bearings are based on the bearing system of the 5.8926 Ac. tract described in O. R. Vol. 111, Pg. 589.

All iron pins described as being previously set are 1/2" X 30" with an attached plastic identification cap.

The above description is the result of an actual survey made by Michael P. Berry, Ohio Registered Surveyor No. 6803, on December 3, 2003.

Michael P. Berry

#6803

(t2-1-502)

CONDITIONAL APPROVAL/ TRANSFER Not to be used as separate building site or transferred as an independent parcel in the future without Planning Commission and/or Health Department approval

Approved - Mathematically Hocking County Engineer's Office

BY (1) DATE 12-10-03

THIS SURVEY WAS BASED ON INFORMATION TAKEN FROM TAX MAPS, AERIAL PHOTOS, DEEDS. AND EXISTING MONUMENTATION FOUND.

BEING PART OF A 70.9343 ACRE TRACT, O.R. 295, PG. 365, IN THE SOUTHWEST QUARTER OF SECTION

ROAD CABINS, LLC 12, T13, R16, GREEN TP., HOCKING CO., STATE OF O.R. 295 - 365 OHIO C 17.83 PLAT SHOWING N. 70°31'14"W. SURVEY OF A 5.0587 ACRE TRACT 128.02' -FOR JEFF BOWLING BASIS OF BEARINGS: JULY 12, 2005 MAGNETIC N. 61°00'53"W. O = 5/8" REBAR FOUND 146.36' •= 5/8" x 30" REBAR SET w 1 1/4" PLASTIC I.D. CAP STAMPED "JRC - 7486" 5.0587 AC. o = P.K. NAIL SET ▲ = RAILROAD SPIKE SET N.55°42'21"W 117.76 DONAVON OLIVER O.R. 243 - 229 N37°40'52"W. 113.68 57.39 5.6°54'38"W 646.00 SCOTT COURTER Approved Mathematically Hocking County Engineer's Office O.R. 240 – 854

date: 7-15-65

JAMES R. CARTWRIGHT OHIO PROFESSIONAL SURVEYOR #7486

A BEND IN THE

N.E. COR. OF A 70.9343 AC. TRACT. SCALE /"=100

REBAR BEARS 5 6°18'56'W 1. 48'

REAL ESTATE DESCRIPTION

FROM: Jeff Bowling

TO:

The following REAL ESTATE situated in the County of Hocking in the State of Ohio and in Township of Green and being bounded and described as follows; Being part of a 70.9343 acre tract, O.R. 295, page 365, in the Southwest quarter of Section 12, T13, R16, and being more particularly described as follows;

Beginning at a point marking the Northeast corner of a 70.9343 acre tract, said point being North 6 degrees 18 minutes 56 seconds East 1.48 feet of a 5/8" rebar found;

Thence South 6 degrees 54 minutes 38 seconds West 964.47 feet to a 5/8" x 30" rebar set with 1 1/4" plastic I. D. cap stamped "JRC – 7486", said rebar marking the principal place of beginning of the tract herein to be described;

Thence continuing South 6 degrees 54 minutes 38 seconds West 646.00 feet to a P.K. nail set in the centerline of Township Road #360, passing a 5/8" rebar found at 588.61 feet;

Thence North 37 degrees 40 minutes 52 seconds West 113.68 feet in the centerline of said Township Road #360 to a P.K. nail set;

Thence North 55 degrees 42 minutes 21 seconds West 117.76 feet in the centerline of said Township Road #360 to a P.K. nail set;

Thence North 61 degrees 00 minutes 53 seconds West 146.36 feet in the centerline of said Township Road #360 to a P.K. nail set;

Thence North 70 degrees 31 minutes 14 seconds West 128.02 feet in the centerline of said Township Road #360 to a railroad road set;

Thence North 8 degrees 00 minutes 35 seconds East 413.22 feet leaving the centerline of said Township Road #360 to a 5/8" x 30 "rebar set with 1 ¼ " plastic I.D. cap stamped "JRC – 7486", passing a 5/8" x 30" rebar set with 1 ¼" plastic I.D. cap stamped "JRC – 7486" at 17.83 feet;

Thence South 85 degrees 02 minutes 22 seconds East 437.28 feet to the principal place of beginning, containing 5.0587 acres.

Basis of Bearings: July 12, 2005 magnetic

This description was prepared from the results of an actual survey performed by James R. Cartwright, Ohio Professional Surveyor #7486.

James R. Cartwright

Ohio Professional Surveyor #7486

Approved - Mathematically Hocking County Engineer's Office

DATE 7-21-05

The 6 did 15 W Unit of the station of the Surgey mode by one allowed the Surgey mode by one allowed 12 the Show duft surgey mode allowed 12 the Show duft surgey	4 Bayin	ig at A Buckey tru 14 in his o	N 4.W 152 ft B. Elem 8" dia S65, E 6 ft 7 in H Elm 30" dia the corner retify that the foregoing is a true disscription of the Sungey made by one March 7".
OF SURVEYS BOOK  # I PAGE #6 #47  HOLKING COUNTY  ENGINEERS  OFFICE	Eff Show o	luft Impogen Helle MolE	ey S. H.Co. O.
HOCENIC COUNTY ENGINERS OFFICE  :		OF SURVEYS BOOK	
		HOLKING COUNTY ENGINEERS	

, ,

P.O. Box 26

# GEORGE F. SEYMOUR & ASSOCIATES Engineering, Surveying & Mapping Service 1013 West Hunter Street Logan, Ohio 43138

Phone: 614/385-6150

PART of the WEST HALF OR the NORTHWEST QUARTER OF SECTION 12, GREEN TOWNSHIP HOCKING COUNTY, OHIO 1" = 200 O - IRON PIN 7WP XOND # 365 23.6286 HERES 100 A 6" OAK TREE AT THE S.E. CORNER of the : take on the EAST-WEST HAIF 0 Near to of the SECTION LINE 1054.08 FROM N. W. 4 of SECTION 12, The CENTER OF 713N, RIGN SECTION 12. A 40" REFER REE ATTBE T13N, R16W 5. W. CONNER Of the WEST to of the N.W. 4, 05 SECTION 12, T/3N, R/6W 586°20'03"6 5 86° 06' 56" F 1336.52' SURVEYED DY HOCKING COUNTY RESISTERED SURVEYER #6044 ENGINEERS OFFICE LOGAN, OHIO 43138

APR 2 6 1974

P.O. Box 26

# GEORGE F. SEYMOUR & ASSOCIATES Engineering, Surveying & Mapping Service 1013 West Hunter Street Logan, Ohio 43138

Freen #2

Leonet Seymon

1

2 3.6286 Az.

Phone: 614/385-6150 W 1/2 NW Pt .

Being a part of the West Half of the Northwest Quarter of Section 12, T13N, R16W, Green Township, Hocking County, Ohio, and more particularly described as follows:

Beginning at a 6" oak at the southeast corner of the west half of the Northwest Quarter of Section 12, T13N, R16W, from which a stone on the east-west half section line bears South 86° 20' 03" East 306.91 feet; thence with the east line of said west half North 4° 24' 29" East 1375.33 feet to an iron pin in the center of Township Road # 365; thence with the center of said road the following three courses: South 50° 11' 30" West 225.57 feet to an iron pin, South 59° 57' 30" West 194.63 feet to an iron pin, and South 52° 40' 20" West 390.19 feet to an iron pin; thence leaving said road and with an existing fence South 41° 17' 51" West 405.98 feet to a post; thence South 60° 12' 52" West 579.74 feet to an iron pin on the west line of Section 12; thence with said line South 4° 24' 29" West 209.88 feet to a 40" beech tree at the southwest corner of said west half; thence with the south line of said west half South 86° 06' 56" East 1336.52 feet to the place of beginning, containing 23.6286 acres, more or less, subject to all legal highways.

The above described tract was surveyed by George F. Seymour, Registered Surveyor No. 6044, April 24, 1974.

HOCKING COUNTY
ENGINEERS OFFICE
LOGAN, OHIO 49138

APR 2 6 1974

BEING A PART OF THE SWIL AND PART OF FRACTIONAL LIST NO. 9 OF SEC. 12, T-13M, R-16W, AND PART OF FRAC. LOT MO. 11 OF SEC. 11, GREEN TWP. , T-13M, R-16W, MOCKETUG CO., OMIO MONE: COMED BETARENOS ARE CASED ON THE SOUTH LINE OF SITE. 12 AS RUNDING NEW "OG" SL"W. U.S.A. VOL. 81, PG. 290 586 20 26 E 299.05 ( DOW PAU ( PREV. SET) BEARS 54 20 9 W LE COR. FEAC. LOT NO.9 1.48 A. FED ( COE) OF SEC. 12, T-134, R-16W P. R. BAZZD, ET. AL. S. WURTER YOL. 181, PE. 133 VOL. 126, 86, 202 CREEK CENTERLINE COURSES: 1) 516° 52' 36'W 60.41' @ 525°40 03" W 137.99" 3 57°56 A9 W 193.37 @ 519°51 13'W 379.45' B 512°26 17 E 67.60' 53°14 26 E 168.39 511°03 30"W 81.04 (B) 5/1° 03' 30'W 161.39 514° 36 06"W 224.20" 00 5 24° 04 04 W 168.691 52°17 22 W 60.54 517°54 10'E 91.95 (3 5 43°01 36 E 28.50' 1992. 34° 19 58 W 266.96 1044.37 0 TRACT "C" SA. GADA ACRES (TOTAL) 02.02. (ST. OF YOL. 82, PG. 333, VOL. BA, PG. 519 E O.R. VOL.9, 96. 492) 233 888 (ITES) BEASE EAST 5.00 FT.) (31.8819 Ac., SEC. 12) (SEE 12) \* 72 586°06 56 E (SEC.11) 738.64 3 SEC.IL LCE COR. FRAC. LOT 10.11 OF SE. 11, T-131 52-16W (12.7585 Ac., SEE. 11) S U.S.A. N. C. VOL. 81, 76.290 (49(4) BEAS N 30" N 10" E A.98 FT. FEON COE.) X(85° 40' 37' W 776.38 1065.96 M. WELLS YOL. 218,96.713 REFERENCES: (SCALE 1"= 200) COUNTY TAX PLATS Approved - Mathematically 0 = \$6"X 20 2002 PE-(5) W 2D CAP Hocking County Engineer's office SUBJECTS OF RECORD By 14 1 Date 11-25-16 = 1/2" x 30" 2001 PD-1 (PREV. 5=7) W 30 CAP 1880 PLAT RECUES 0 = SPIRE WAIL (5) DEEDS (AS MOTED) [] = STONE MONUMENT (FD.) ( DETON EN) SERT = (3 MICHAEL P PLAT PREPARED FROM SURUEY MADE BERRY NOVEMBER 16, 1996, BY: \$-6803 PEGISTERED OND RECISIONS CARRESTORNO, 6803

## TRACT "A"

Being a part of a tract of land last transferred in Vol. 82, Pg. 333, & O.R. Vol. 9, Pg. 492, Hocking Co. Deed Records, situated in part of the SW 1/4 and in Frac. Lot No. 9 of Sec. 12, T-13N, R-16W, and in Frac. Lot No. 11 of Sec. 11, Green Twp., T-13N, R-16W, Hocking Co., Ohio, and being more particularly described as follows:

Beginning at the intersection of the center of a small creek with the

north line of Sec. 11, said point being referenced by the NE corner of Frac. Lot No. 11 of said section which bears S 86 degrees 06' 56" E a distance of 738.64 ft.;

Thence with the center of said creek the following six (6) courses:

- 1) S 11 degrees 03' 30" W a distance of 161.39 ft. to an iron pin set;
- 2) S 14 degrees 36' 06" W a distance of 224.20 ft. to a point; 3) S 24 degrees 04' 04" W a distance of 168.69 ft. to a point;
- 4) S 2 degrees 17' 22" W a distance of 60.54 ft. to a point;
- 5) S 17 degrees 54' 10" E a distance of 91.95 ft. to a point;
  6) S 43 degrees 01' 36" E a distance of 28.50 ft. to a point from which an iron pin set bears N 30 degrees 11' 10" E a distance of 4.98 ft.;
  Thence with the south line of the 17.00 Ac. tract described in Vol. 82,

Pg. 333, N 85 degrees 40' 37" W a distance of 289.58 ft. to an iron pin set;

Thence, with the west line of said 17.000 Ac. tract and an extension thereof, N 5 degrees 00' 25" E, passing a point on the south line of Sec. 12at 702.03 ft. and an iron pin set at 1992.14 ft., going a total distance of 2010.28 ft. to a point in the center of Twp. Rd. No. 360;

Thence with the center of said Twp. Rd. the following five (5) courses:
1) S 72 degrees 30' 00" E a distance of 74.95 ft. to a point;
2) S 63 degrees 08' 50" E a distance of 146.23 ft. to a point;

- 3) S 57 degrees 58' 03" E a distance of 117.74 ft. to a point;
- 4) S 40 degrees 02' 41" E a distance of 138.69 ft. to a point;
  5) S 66 degrees 45' 17" E a distance of 62.77 ft. to a spike nail set;
  Thence, leaving Twp. Rd. No. 360, S 16 degrees 52' 36" W a distance of 60.41 ft. to an iron pin set;

Thence with the center of a small creek the following six (6) courses:

- 1) S 25 degrees 40' 03" W a distance of 137.99 ft. to an iron pin set; 2) S 7 degrees 56' 49" W a distance of 193.37 ft. to a point;
- 3) S 19 degrees 51' 13" W a distance of 379.45 ft. to a point from which an iron pin set bears East a distance of 5.00 ft.;
  - 4) S 12 degrees 26' 17" E a distance of 67.60 ft. to a point; 5) S 3 degrees 14' 26" E a distance of 168.39 ft. to a point;
- 6) S 11 degrees 03' 30" W a distance of 81.04 ft. to the place of beginning, containing 4.6156 acres in Sec. 11 and 10.6166 acres in Sec. 12, making a total of 15.2322 acres, more or less, and being subject to the right-of-way of Twp. Rd. 360 and all valid easements.

Cited bearings are based on the south line of Sec. 12 as running N 86 degrees 06' 56" W.

All iron pins described as being set are 5/8" X 30" with an attached plastic identification cap.

The above description is the result of an actual survey made by Michael P. Berry, Ohio Registered Surveyor No. 6803, on November 16, 1996.

> Approved - Mathematically Hocking County Engineer's office By 34 Date 11-26-96

# DESCRIPTION OF 11.2578 AC. TRACT

## TRACT UBU

Being a part of a tract of land last transferred in Vol. 84, Pg. 519, and O.R. Vol. 9, Pg. 492, Hocking Co. Deed Records, situated in Frac. Lot No. 9 of Sec. 12, Green Twp., T-13N, R-16W, Hocking Co., Ohio, and being more particularly described as follows:

Beginning at a stone monument found on the NE corner of said Frac. Lot No. 9;

Thence, with the east line of said Frac. Lot, S 4 degrees 19' 58" W, passing an iron pin set at 1454.02 ft., going a total distance of 1474.02 ft. to a point in the center of Twp. Rd. No. 360;

Thence with the center of said Twp. Rd. the following seven (7) courses:

1) S 29 degrees 53' 19" W a distance of 24.63 ft. to a point;

- 2) S 43 degrees 17' 30" W a distance of 51.67 ft. to a point;
  3) S 55 degrees 29' 13" W a distance of 69.16 ft. to a point;
  4) S 63 degrees 10' 10" W a distance of 119.52 ft. to a point;

- 5) S 79 degrees 28' 46" W a distance of 40.25 ft. to a spike nail set;
- 6) N 66 degrees 45' 17" W a distance of 62.77 ft. to a point; 7) N 40 degrees 02' 41" W a distance of 25.37 ft. to a point;

Thence, with part of the west boundary of Frac. Lot No. 9, N 4 degrees 54' 40" E, passing an iron pin set at 57.39 ft., going a total distance of 1610.07 ft. to a point on the north line of Frac. Lot No. 9, said point being referenced by an iron pin previously set which bears S 4 degrees 20' 56" W a distance of 1.48 ft.;

Thence, with said north line, S 86 degrees 20' 26" E a distance of 299.05 ft. to the palce of beginning, containing 11.2578 acres, more or less, and being subject to the right-of-way of Twp. Rd. No. 360 and all valid easements. Cited bearings are based on the south line of Sec. 12 as running N 86

degrees 06' 56" W.

All iron pins described as being set are 5/8" X 30" with an attached palstic identification cap.

All iron pins described as being previously set are 1/2" X 30" with an attached plastic identification cap.

The above description is the result of an actual survey made by Michael P. Berry, Ohio Registered Surveyor No. 6803, on November 16, 1996.

> Approved - Mathematically Hocking County Engineer's office Date 11-26-96

## DESCRIPTION OF 44.6404 AC. TRACT

#### TRACT UCH:

Being a part of a tract last transferred in Vol. 82, Pg. 333, Vol. 84, Pg. 519, & O.R. Vol. 9, Pg. 492, Hocking Co. Deed Records, situated in the SW 1/4 and Frac. Lot No. 9 of Sec. 12, T-13N, R-16W, and in Frac. Lot No. 11 of Sec. 11, Green Twp., T-13N, R-16W, Hocking Co., Ohio, and being more particularly described as follows:

Beginning at a stone monument found on the SE corner of Frac. Lot No. 9; Thence, with the south line of Sec. 12, N 86 degrees 06' 56" W a distance of 698.44 ft. to a point on the NE corner of Frac. Lot No. 11 of Sec. 11;

Thence, with the east line of Frac. Lot No. 11, S 5 degrees 57' 29" W,

passing an iron pin set at 41.45 ft., going a total distance of 710.51 ft. to an iron pin set;

Thence, with part of the south line of the 17.000 Ac. tract described in Vol. 82, Pg. 333, N 85 degrees 40' 37" W a distance of 776.38 ft. to a point in the center of a small creek, said point being referenced by an iron pin set which bears N 30 degrees 11' 10" E a distance of 4.98 ft.;

Thence with the center of said creek the following twelve (12) courses:

- 1) N 43 degrees 01' 36" W a distnace of 28.50 ft. to a point;
- 2) N 17 degrees 54' 10" W a distance of 91.95 ft. to a point;
- 3) N 2 degrees 17' 22" E a distnace of 60.54 ft. to a point;
- 4) N 24 degrees 04' 04" E a distance of 168.69 ft. to a point; 5) N 14 degrees 36' 06" E a distance of 224.20 ft. to an iron pin set;
- 6) N 11 degrees 03' 30" E a distance of 242.43 ft. to a point;
- 7) N 3 degrees 14' 26" W a distance of 168.39 ft. to a point; 8) N 12 degrees 26' 17" W a distance of 67.60 ft. to a point from which an iron pin set bears East a distance of 5.00 ft.;
  - 9) N 19 degrees 51' 13" E a distance of 379.45 ft. to a point;
  - 10) N 7 degrees 56' 49" E a distance of 193.37 ft. to an iron pin set;
- 11) N 25 degrees 40' 03" E a distance of 137.99 ft. to an iron pin set; 12) N 16 degrees 52' 36" E a distance of 60.41 ft. to a spike nail set in the center of Twp. Rd. No. 360;

Thence with the center of said Twp. Rd. the following five (5) courses:

- 1) N 79 degrees 28' 46" E a distance of 40.25 ft. to a point;
  2) N 63 degrees 10' 10" E a distance of 119.52 ft. to a point;
- 3) N 55 degrees 29' 13" E a distance of 69.16 ft. to a point;
- 4) N 43 degrees 17' 30" E a distance of 51.67 ft. to a point;
- 5) N 29 degrees 53' 19" E a distance of 24.63 ft. to a point on the east line of Frac. Lot No. 9;

Thence, with said east line and an extension thereof, S 4 degrees 19' 58" W, passing an iron pin set at 20.00 ft. and a 20" Red Oak tree at 261.55 ft., going a total distance of 266.96 ft. TO A POWY;

Thence, with the south line of the 41.32 Ac. tract described in Vol. 186, Pg. 202, S 85 degrees 44' 59" E a distance of 1044.37 ft. to an iron pin set on the east line of Frac. Lot No. 9;

Thence, with said east line, S 3 degrees 45' 19" W a distance of 959.53 ft. to the place of beginning, containing 12.7585 acres in Sec. 11 and 31.8819 acres in Sec. 12, making a total of 44.6404 acres, more or less, and being subject to the right-of-way of Twp. Rd. No. 360 and all valid easements.

Cited bearings are based on the south line of Sec. 12 as running N 86 degrees 06' 56" W.

All iron pins described as being set are 5/8" X 30" with an attached plastic identification cap.

The above description is the result of an actual survey made by Michael P. Berry, Ohio Registered Surveyor No. 6803, on Novembber 16, 1996.

> Approved - Mathematically Hocking County Engineer's office Date 11-26-96

Michael P.

BEING A PART OF THE WIZ OF THE NW/A OF SEC. 12, GREEN TWP., T-134, R-16W, HOCKENG CO., OHEO MONE: CARED BEADING ARE BLOED ON A PREVIOUS SLEVEY AND ARE FOR THE DETERMINATION OF AMELIES ORY. 160 22 33 E 238,00 E. ES. BOWLEY VOL. 148, 56.530 155°58'49'E 69.01 1139'05 AZE 1154°52 29 E TRACT C' 735.17 5.5161 AC: (ST. OF VOL. 111 Sta. 456) EASEMENT & COURSES! NS1 42 57 E 173.K 8 537 AB 15E 35.82 JL5618 23E-B 516"17 34"W 57.08 111,28 SUSATAKE (ING) BEARS XLAS ON AZ W/ 40.16 1.49 m. Fem cos.) -SCALE 1"=100" JULAI'TI SIE 0 = 12" 2000 DON(6) WIND CAP @igwoff was 52.46 @ = 1/2" seon Pan (PREVENSE) MLLO AT 20 E SET) W/ SE CAD TRACT D 101.40 EASE.) TRACT B A B EXECTION PENCE 0.1512 Ac. 1 = STONE MONUMENT (FD.) 5.8926 Ac. (97: OF VOL. 148, 96. 530) · d sen pou (co.) LPT. OF VOL. 111. X 30'00 00'W 534 44 BW SOLASB, ENOUILL 6.14 96,52 96.367) 5 59° 35' 17 E 54.07 SUL WATER 128.78 22 E 53572E7 234.84 TRACT A': 55° 21 57 E7 12.3351 Ac. (97. 0= VOL, 111, 56. 458 i VOL. 112, 92, 367) 1686° 20' 26" W 293, 22 1324.29 DW COE. OF THE W/2 299.05 OF THE LINK OF SEL P. R. BADED, ET. AL. (37(5) BEARS SA '05' 32" VOL. 181, 96, 138 0.30 FT. FEOM COE.) E. LA . PSIGGS YOL. BA, 92.519 0,9,4029, 72,542 SE COE. OF THE WIZ REFERENCE \* Approved - Mathematically # SUBDIVISION REGULATIONS WAIVED OF THE LLW/A OF cking County Engineer's office BY RANNING CONH. DATE 15C.12 COUNTY TAX PLATS SUBJECTS OF RECORD 1800 PLAT RECORDS ACONDITIONAL APPROVAL/TRANSFER CL DEEDS (AS NOTED) be used as separate building site SLAT PREPARED FROM SALLY MADE transferred as an independent percel in the februe without Planning Commission and/or beauth Dept. approval. TRACT "D" MARCH 10; 1993, 134: ONLO RILLIANCED SUNDOL AG. 6803

# DESCRIPTION OF SURVEY FOR MR, DALE CARPENTER

TRACT "A"

Being a part of a tract of land last transferred in Vol. 111, Pg. 458 & Vol. 112, Pg. 367, Hocking Co. Deed Records, situated in the W½ of the NW¼ of Sec. 12, Green Twp., T-13N, R-16W, Hocking Co., Ohio, and being more particularly described as follows:

Beginning at an iron pin set on the SW corner of said W½ of the NW¼ of Sec. 12;

Thence, with west line of said Sec. 12, N  $4^{\circ}$  13' 47" E a distance of 225.43 ft. to an iron pin set;

Thence with the south line of a tract described in Vol. 148, Pg. 530 the following two (2) courses:

- 1) N  $60^{\circ}$  11' 22" E a distance of 553.44 ft. to an iron pin set;
- 2) N 41° 17' 51" E, passing an iron pin set at 181.70 ft., going a total distance of 353.32 ft. to a point from which an iron pin set bears N 43° 04' 42" W a distance of 1.49 ft.;

Thence with a series of new lines the following five (5) courses:

- 1) S  $43^{\circ}$  04' 42" E a distance of 109.78 ft. to an iron pin set;
- 2) S  $56^{\circ}$  40' 13" E a distance of 249.09 ft. to an iron pin set;
- 3) S  $3^{\circ}$  57' 21" E a distance of 234.84 ft. to an iron pin set;
- 4) S 5° 24' 57" E a distance of 111.90 ft, to an iron pin set;
- 5) S 20° 20' 37" W, passing an iron pin set at 272.74 ft., going a total distance of 280.42 ft. to a point on the south line of said W½ of the NW¼;

Thence, with said south line, N 86° 20° 26" W a distance of 944.31 ft. to the place of beginning, containing 12.3354 acres, more or less, and being subject to all valid easements.

Cited bearings are based on a previous survey and are for the determination of angles only.

All iron pins described as being set are  $1/2" \times 30"$  with an attached plastic identification cap.

The above description is the result of an actual survey made by Michael P. Berry, Ohio Registered Surveyor No. 6803, on March 10, 1993.

Approved - Mathematically
Hocking County Engineer's office
By MAW Date 4-20-93

SUBDIVISION REGULATIONS WAIVED

BY PLANNING GOMM. DATE

ichael P. Berry

TRACT "B"

Being a part of a tract of land last transferred in Vol. 111, Pg. 458 & Vol. 112, Pg. 367, Hocking Co. Deed Records, situated in the W2 of the NW4 of Sec. 12, Green Twp., T-13N, R-16W, Hocking Co., Ohio, and being more particularly described as follows:

Beginning at a point on the south line of said  $W_2$  of the NW4, said point being referenced by a point on the SE corner of said  $W_2$  which bears S  $86^{\circ}$  20' 26" E a distance of 86.76 ft., and further referenced by an iron pin set which bears S  $4^{\circ}$  05' 32" W a distance 0.30 ft.;

Thence, with the south line of said  $W_2$ , N 86° 20' 26" W a distance of 293.22 ft. to a point;

Thence leaving said south line and with a series of new lines the following five

- 1) N  $20^{\circ}$  20' 37" E, passing an iron pin set at 7.68 ft., going a total distance of 280.42 ft. to an iron pin set;
- 2) N  $5^{\circ}$  24' 57" W a distance of 111.90 ft. to an iron pin set;
- 3) N 3° 57' 21" W a distance of 234.84 ft. to an iron pin set;
- 4) N  $56^{\circ}$  40' 13" W a distance of 249.09 ft, to an iron pin set;
- 5) N 43° 04' 42" W a distance of 109.78 ft. to a point on the south line of a tract described in Vol. 148, Pg. 530, said point being referenced by an iron pin set which bears N 43° 04' 42" W a distance of 1.49 ft.;

Thence N  $41^{\circ}$  17' 51" E a distance of 52.66 ft, to an iron pin found in the center of Twp. Rd. No. 365;

Thence with the center of said township road the following two (2) courses:

- 1) N 54° 24' 16" E a distance of 60.16 ft. to a point;
- 2) N 51° 42' 57" E a distance of 173.16 ft. to a point;

  Thence leaving Twp. Rd. 365 and with a series of new lines the following six (6) courses:
- 1) S 44° 55' 53" E, passing an iron pin set at 12.30 ft., going a total distance of 365.81 ft. to an iron pin set;
- 2) S  $34^{\circ}$  44 18" W a distance of 98.52 ft. to an iron pin set;
- 3) S  $9^{\circ}$  35' 17" E a distance of 54.07 ft, to an iron pin set;
- 4) S  $66^{\circ}$  14' 27" E a distance of 128.78 ft. to an iron pin set;
- 5) S 4° 29' 08" W a distance of 306.95 ft. to an iron pin set;
- 6) S 4° 05' 33" W a distance of 275.79 ft. to the place of beginning, containing 5.8926 acres, more or less, and being subject to the right-of-way of Twp. Rd. No. 365 and all valid easements.

Cited bearings are based on a previous survey and are for the determination of angles only.

All iron pins described as being set are  $1/2"\ X\ 30"$  with an attached plastic identification cap.

The above description is the result of an actual survey made by Michael P. Berry, Ohio Registered Surveyor No. 6803, on March 10, 1993.

Approved - Mathematically
Hocking County Engineer's office
By AMDate 4-20-93

1 P. Berry #6

# DESCRIPTION OF SURVEY FOR MR. DALE CARPENTER

TRACT "C"

Being a part of a tract of land last transferred in Vol. 111, Pg. 458, Hocking Co. Deed Records, situated in the  $W_2$  of the  $NW_4$  of Sec. 12, Green Twp., T-13N, R-16W, Hocking Co., Ohio, and being more particularly described as follows:

Beginning at the SE corner of said  $W_2$  of the NW4, said corner being referenced by an iron pin set which bears S  $4^{\circ}$  20° 56" W a distance of 1.48 ft. and further referenced by a stone monument found which bears S  $86^{\circ}$  20° 26" E a distance of 299.05 ft.;

Thence, with the south line of said  $W_2$ , N 86° 20' 26" W a distance of 86.76 ft. to a point, said point being referenced by an iron pin set which bears S 4° 05' 32" W a distance of 0.30 ft.;

Thence leaving said south line and with a series of new lines the following six (6) courses:

- 1) N  $4^{\circ}$  05' 33" E a distance of 275.79 ft. to an iron pin set;
- 2) N 4° 29' 08" E a distance of 306.95 ft. to an iron pin set;
- 3) N  $66^{\circ}$  14' 27" W a distance of 128.78 ft. to an iron pin set;
- 4) N  $9^{\circ}$  35' 17" W a distance of 54.07 ft. to an iron pin set;
- 5) N  $34^{\circ}$  44' 18" E a distance of 98.52 ft. to an iron pin set;
- 6) N 44° 55° 53" W, passing an iron pin set at 353.51 ft., going a total distance of 365.81 ft. to a point in the center of Twp. Rd. No. 365;

  Thence with the center of said township road the following four (4) courses:
- 1) N 54° 52° 29" E a distance of 135.17 ft. to a point;
- 2) N  $59^{\circ}$  05' 42" E a distance of 146.73 ft, to a point;
- 3) N  $55^{\circ}$  58' 49" E a distance of 69.01 ft, to an iron pin found;
- 4) N 50° 22° 33" E a distance of 238.00 ft. to a point on the east line of said  $w_2^1$  of the  $NW_4^1$ ;

Thence, with said east line S  $4^{\circ}$  24' 57" W, passing an iron pin set at 15.00 ft., going a total distance of 338.62 ft. to an iron pin previously set;

Thence, continuing with said east line, S 4° 20° 56" W a distance of 1040.69 ft. to the place of beginning, containing 5.5161 acres, more or less, and being subject to the right-of-way of Twp. Rd. No. 365 and all valid easements.

Cited bearings are based on a previous survey and are for the determination of angles only.

All iron pins described as being set or previously set are 1/2" X 30" with at attached plastic identification cap.

The above description is the result of an actual survey made by Michael P. Berry, Ohio Registered Surveyor No. 6803, on March 10, 1993.

Approved - Mathematically
Hocking County Engineer's office
By MAN Date 4-20-93

Michael P. Berry #6803

# DESCRIPTION OF SURVEY FOR MR, DALE CARPENTER

TRACT "D"

Being a part of a tract of land described in Vol. 148, Pg. 530, Hocking Co. Deed Records, situated in the W½ of the NW¼ of Sec. 12, Green Twp., T-13N, R-16W, Hocking Co., Ohio, and being more particularly described as follows:

Beginning at an iron pin set on the southerly boundary of the 60 acre tract described in Vol. 148, Pg. 530, said pin being referenced by the southern-most corner of said 60 acre tract which bears S  $41^{\circ}$  17' 51" W a distance of 181.70 ft. and S  $60^{\circ}$  11' 22" W a distance of 553.44 ft.;

Thence N 30° 00' 00" W, passing an iron pin set at 57.89 ft., going a total distance of 66.14 ft. to a point in the center of Twp. Rd. No. 365;

Thence with the center of said township road the following two (2) courses:

- 1) N  $60^{\circ}$  47' 20" E a distance of 101.40 ft. to a point;
- 2) N 56° 18' 23" E a distance of 111.28 ft. to an iron pin found;

Thence, leaving said township road and with the south line of said 60 acre tract, S 41° 17° 51" W a distance of 224.28 ft. to the place of beginning, containing 0.1512 acres, more or less, and being subject to the right-of-way of Twp. Rd. No. 365 and all valid easements.

Cited bearings are based on a previous survey and are for the determination of angles only.

All iron pins described as being set are 1/2" X 30" with an attached plastic identification cap.

The above description is the result of an actual survey made by Michael P. Berry, Ohio Registered Surveyor No. 6803, on March 10, 1993.

Approved - Mathematically
Hocking County Engineer's office
By MAN Date 4-20-93

CONDITIONAL APPROVAL/TRANSFER-Not to be used as separate building site or transferred as an independent percel in the luters without Planning Commission and/or health Dept. exprovel. chael P. Berry

## DESCRIPTION OF 60,0 FT. WIDE EASEMENT

Being a non-exclusive 60.0 ft, wide easement for the purpose of ingress & egress across part of a tract described in Vol. 111, Pg. 458 & Vol. 112, Pg. 367, situated in the Wz of the NWz of Sec. 12, Green Twp., T-13N, R-16W, Hocking Co., Ohio. The center-line of said easement is described as follows:

Beginning at an iron pin found in the center of Twp. Rd. No. 365, said pin being referenced by the southern-most corner of a 60 acre tract described in Vol. 148, Pg. 530 which bears S 41° 17' 51" W a distance of 405.98 ft. and S 60 11' 22" W a distance of 553.44 ft.;

Thence with said easement centerline the following two (2) courses:

- 1) S  $37^{\circ}$  48 15 E a distance of 35.82 ft, to a point;
- 2) S  $16^{\circ}$  17  $^{\circ}$  34  $^{\circ}$  W a distance of 57.08 ft, to a point of termination.

The above description is the result of an actual survey made by Michael P. Berry, Ohio Registered Surveyor No. 6803, on March 10, 1993.

Approved - Newsonation |
Hocking County Engineer's office
By May Date 4-20-93

Michael P. Berry

#6803

BEILLS A PART OF THE SWILL AND PART OF FRACTSOUAL LOT NO. 9 OF DEC. 12. T-13M. R-KW, AND PART OF FRAC. LOT MO. 11 OF SEC. 11, GREEN TWP. , T-13M, R-16W, HOCKETUG CO., OHTO NOVE : CONTO DISABELOS ARE DISAB ON THE DOWN LINE OF SEL. 12 AS RUNDUC MESO" OG" SL"W. U.S.A. VOL. 81, PG. 290 (SPON PON (PROV. SET) BEARS 54 20'S. W LLE COR. FRAC. LOT NO. 9 1.48 A. FBOM COE) OF SEC. 12, T-134, R-16W S. WURTER EASH EXAPE LYD. 08. 173, 82 283 YOL. 186, 96, 202 CREEK CENTERLINE COURSES: 1) 516°52'36'W 60.41' @ 525 40 03 W 137.99 3 57°56'A9"W 193.37" Q 519° 51 13"W 379.45" B 512°26 17 E 67.60 6 53" 14 26 E 168.39 @ 311°03'30"W 81.04" 8 511°03'30'W 161.39' @ 314° 36 06 W 224.20 @ 524° OA OA'W 168.69' @ 52 17 22 W 60.54 @ 317°54 10'E 91.95 @ 543°01 36E 28.50 34° 19 58 W 266.96 5 85 AA 59 E 1044.37 TRACT C. 42,4985 ACKS ( ST. OF O.R. VOL. 87, 96:795) (JPG) BEARS EAST 5.00 FT.) (300 2) 586°06 % (sec.11) 1077.88 5=4.11 LLE COR FRAC. LOT MO. 11 OF SEC. 11, T-131. TONET A 2-16W 17.3741 ACATS (9t. or al. val. 87, 8.795) U.S.A. VOL. 81, 76, 290 (19(5) BEAS N. 30" IN 10" E 4.98 TT. FEN (008.) X185 40 37 W 176.38 1065.96 REFERENCES: ( SCALE 11 = 200) COUNTY TAK PLATS 0 = 30 × 20 2000 PE-(2) W 20 CAP SURVEYS OF RECURD 4 = 12" x 30" DOW POOL (POOL 50T) W 30 CAP 1880 PLAT RECUES 0 = SPINE NATL (5) Routsed 8-15-02 WE DEEDS (AS NOTED) 1 FSTONE MOLUMENT (Fb.) ( azion en) sist = (3 MICHAEL P PLAT PREPARED REDM SUBLEY MADE NOVEMBER 16, 1996, BY: \$-5803 OND RECISIONS SLEVENCE US. 6803 Q5/350): 8-12-02

## **DESCRIPTION OF 42.4985 AC. TRACT**

#### TRACT "C":

Being a part of the tract of land last transferred in Vol. 87, Pg. 795, Hocking Co. Official Records, situated in Frac. Lot No. 8 and No. 9 of Sec. 12, Green Twp., T-13N, R-16W, Hocking Co., Ohio, and being more particularly described as follows:

Beginning at a stone monument found on the SE corner of said Frac. Lot No. 9; Thence, with the south line of Sec. 12, N 86 degrees 06' 56" W a distance of 1776.32 ft. to an iron pin set;

Thence, with the east line of the 70.9343 Ac. tract described in O.R. Vol. 173, Pg. 283, N 5 degrees 00' 25" E, passing an iron pin set at 1290.11 ft., going a total distance of 1308.25 ft. to a point in the center of Twp. Rd. No. 360;

Thence, with the center of said Twp. Rd. the following ten (10) courses:

- 1) S 72 degrees 30' 00" E a distance of 74.95 ft. to a point;
- 2) S 63 degrees 08' 50" E a distance of 146.23 ft. to a point;
- 3) S 57 degrees 58' 03" E a distance of 117.74 ft. to a point;
- 4) S 40 degrees 02' 41" E a distance of 138.69 ft. to a point;
- 5) S 66 degrees 45' 17" E a distance of 62.77 ft. to a point;
- 6) N 79 degrees 28' 46" E a distance of 40.25 ft. to a point;
- 7) N 63 degrees 10' 10" E a distance of 119.52 ft. to a point;
- 8) N 55 degrees 29' 13" E a distance of 69.16 ft. to a point;
- 9) N 43 degrees 17' 30" E a distance of 51.67 ft. to a point;
- 10) N 29 degrees 53' 19" E a distance of 24.63 ft. to a point on the west line of the 41.32 Ac. tract described in Vol. 186, Pg. 202;

Thence with the west and south lines of said 41.32 Ac. tract the following two (2) courses:

- 1) S 4 degrees 19' 58" W, passing an iron pin set at 20.00 ft. and a 20" red oak tree at 261.55 ft., going a total distance of 266.96 ft. to a point;
- 2) S 85 degrees 44' 59" E a distance of 1044.37 ft. to an iron pin set on the east line of Frac. Lot No. 9;

Thence, with said east line, S 3 degrees 45' 19" W a distance of 959.53 ft. to the place of beginning, containing 42.4985 acres, more or less, and being subject to the right-of-way of Twp. Rd. No. 360 and all valid easements.

Cited bearings are based on the south line of Sec. 12, Green Twp., as running N 86 degrees 06' 56" W.

All iron pins described as being set are 5/8" X 30" with an attached plastic identification cap.

The above description is the result of an actual survey made by Michael P. Berry, Ohio Registered Surveyor No. 6803, on November 16, 1996.

Approved - Mathematically Hocking County Engineer's Office

BY 24 WB DATE 8-15-02

Michael P. Berry

#6803

## **DESCRIPTION OF 17.3741 AC. TRACT**

Being a part of the tract of land last transferred in Vol. 87, Pg. 795, Hocking Co. Official Records, situated in Frac. Lot No. 11 of Sec. 11, Green Twp., T-13N, R-16W, Hocking Co., Ohio, and being more particularly described as follows:

Beginning at a point on the NE corner of said Frac. Lot No. 11;

Thence, with the east line of said fractional lot, S 5 degrees 57' 29" W, passing an iron pin set at 41.45 ft., going a total distance of 710.51 ft. to an iron pin set;

Thence N 85 degrees 40' 37" W a distance of 1065.96 ft. to an iron pin set;

Thence, N 5 degrees 00' 25" E a distance of 702.03 ft. to an iron pin set on the north line of Sec. 11;

Thence, with said north line, S 86 degrees 06' 56" W a distance of 1077.88 ft. to the place of beginning, containing 17.3741 acres, more or less, and being subject to all valid easements.

Cited bearings are based on the south line of Sec. 12, Green Twp., as running N 86 degrees 06' 56" W.

All iron pins described as being set are 5/8" X 30" with an attached plastic identification cap.

The above description is the result of an actual survey made by Michael P. Berry, Ohio Registered Surveyor No. 6803, on November 16, 1996.

Approved - Matnematically Hocking County Engineer's Office

BY 34 11 B DATE 8 15-02

Michael P. Berry

# SITUATED IN THE SOUTHWEST QUARTER OF SECTION 12, TOWNSHIP-13N, RANGE-16W, GREEN TOWNSHIP, HOCKING COUNTY, STATE OF OHIO. A Bend In The Road Cabins, LLC S 86°22'45" E OR 295-365 712.02' 1138.60' tota P.O.B. 898.43' total Centerline Easement Courses NE cor Lot No. 10 Hocking Farms Subdivision (Plat Cabinet 1, pages 161B & 162A) 1.S 06°58'21" E 60.29' 2.S 08°01'46" W 415.21' total 53.77' 3.S 35°39'58" W 55.51' 4.S 54°51'22" W 130.50 5.S 57°55'03" W 41.73' 6.S 35°30'52" W 50.70 7.S 23°46'42" W A Bend In The Road Cabins, LLC OR 539-991 34.32' 8.S 34°09'15" W 66.95' 9.S 13°00'18" W 58.96 10.S 27°59'10" E 26.05 A Bend in The Road Cabins, LLC OR 295-365 12.6254 acres+/-A Bend In The Road Cabins, LLC 1114.59' Sec. 18, T-13N, R-16W Sec. 12, T-13N, R-16W **SCALE** 1"=100" 50 100 200 100 LEGEND △ Iron pin set ▲ Iron pin found Point Stone found APPROVED MATHEMATICALLY **REFERENCES Current Tax Plats** Hocking County Engineer's By: 14 Date: M. 11 D. 21 Y/6 Previous surveys Deeds: as noted Aerial Photographs N 03°34'09" E U.S.G.S. Topo Maps Notes: Cited bearings are based on the bearing system of the 70.9343 Acre tract recorded in OR 295 at page 365. TE OF ON OHIN All iron pins described as being set are 5/8" X 30" with a 1 1/4" plastic ID cap stamped "M.P.B. S-6803. All iron pins found are 5/8" with 1 1/4" plastic I.D. cap stamped " J.R.C.-7486". Surveyed and platted by MICHAEL P. BERRY Plat prepared from an actual survey made on the 24th day of October, 2016 by, OHIO PROFESSIONAL SURVEYOR #6803 11-21-16 P.O. BOX 1127 LOGAN, OHIO 43138 740-385-3279 Ohjo Professional Surveyor Michael P. Berry No. 6803

#### DESCRIPTION OF SURVEY FOR MR. JEFF BOWLING

Being a part of the 70.9343 Ac. tract described in Vol. 295, Pg. 365, Hocking County Official Records, situated in the SW ¼ of Sec. 12, Green Twp., T-13N, R-16W, Hocking County, Ohio, and being more particularly described as follows:

Beginning at a stone monument found on the NE corner of Lot No. 10 of the "Hocking Farms Subdivison" (Plat Cabinet 1, Pgs. 161B & 162A, and being the west line of Sec. 12;

Thence, with a new line, S 86 degrees 22' 45" E a distance of 898.43 ft. to a Cartwright pin found on the NW corner of the 5.0587 Ac. tract described in O.R. Vol. 539, Pg. 991;

Thence, with the west line of said 5.0587 Ac. tract, S 6 degrees 11' 27" W, passing a Cartwright pin found at 397.38 ft., going a total distance of 415.21 ft. to a point in the center of Twp. Rd. No. 360 (Deible Rd.);

Thence with the centerline of said Twp. road the following sixteen (16) courses:

- 1) N 73 degrees 06' 59" W a distance of 200.31 ft. to a point;
- 2) N 80 degrees 12' 46" W a distance of 56.81 ft. to a point;
- 3) S 85 degrees 11' 46" W a distance of 51.00 ft. to a point;
- 4) S 64 degrees 34' 34" W a distance of 46.75 ft. to a point;
- 5) S 43 degrees 05' 05" W a distance of 48.95 ft. to a point;
- 6) S 26 degrees 38' 37" W a distance of 52.77 ft. to a point;
- 7) S 12 degrees 28' 40" W a distance of 59.26 ft. to a point;
- 8) S 20 degrees 52' 32" W a distance of 42.87 ft. to a point;
- 9) S 38 degrees 39' 53" W a distance of 36.08 ft. to a point;
- 10) S 56 degrees 11' 08" W a distance of 45.82 ft. to a point;
- 11) S 67 degrees 01' 31" W a distance of 45.94 ft. to a point;
- 12) S 63 degrees 12' 29" W a distance of 40.35 ft. to a point;
- 13) S 53 degrees 44' 05" W a distance of 41.44 ft. to a point;
- 14) S 43 degrees 23' 18" W a distance of 60.27 ft. to a point;
- 15) S 36 degrees 40' 05" W a distance of 417.02 ft. to a point;
- 16) S 42 degrees 42' 22" W a distance of 50.24 ft. to a point on the west line of Sec. 12;

Thence, with said west line and along the east line of said Lot No. 10, N 3 degrees 34' 09" E, passing an iron pin set at 24.01 ft., going a total distance of 1138.60 ft. to the place of beginning, containing 12.6254 acres, more or less, and being subject to the right-of-way of Twp. Rd. 360 and all valid easements.

Cited bearings are based on the bearing system of the 70.9343 Ac. tract described in O.R. Vol. 295, Pg. 365.

All iron pins described as being set are 5/8" X 30" with a 1 1/4" plastic I.D. cap stamped "M.P.B. S-6803".

All Cartwright pins described as being found are 5/8" with a 1 ¼" plastic I.D. cap stamped "J.R.C.-7486".

The above description is the result of an actual survey made by Michael P. Berry, Ohio Registered Surveyor No. 6803, on Oct. 24, 2016.

BERRY

APPROVED MATHEMATICALLY
Hocking County Engineer's Office
By: A. Date: M (L. D. 21Y. (L.

Michael P. Berry

11-21-12

### EASEMENT DESCRIPTION

Being a 20.0 ft. wide easement for the purpose of ingress and egress across part of the 70.9343 Ac. tract described in O.R. Vol. 295, Pg. 365, situated in the SW ¼ of Sec. 12, Green Twp., T-13N, R-16W, Hocking County, Ohio. The centerline of said easement is described as follows:

Beginning at a point in the center of a private roadway from which a stone monument found on the NE corner of Lot No. 10 of the "Hocking Farms Subdivision" (Plat Cabinet 1, Pgs. 161B & 162A) bears N 86 degrees 22' 45" W a distance of 712.02 ft.;

Thence with the centerline of said roadway the following ten (10) courses:

- 1) S 6 degrees 58' 21" E a distance of 60.29 ft. to a point;
- 2) S 8 degrees 01' 46" W a distance of 53.77 ft. to a point;
- 3) S 35 degrees 39' 58" W a distance of 55.51 ft. to a point;
- 4) S 54 degrees 51' 22" W a distance of 130.50 ft. to a point;
- 5) S 57 degrees 55' 03" W a distance of 41.73 ft. to a point;
- 6) S 35 degrees 30' 52" W a distance of 50.70 ft. to a point;
- 7) S 23 degrees 46' 42" W a distance of 34.32 ft. to a point;
- 8) S 34 degrees 09' 15" W a distance of 66.95 ft. to a point;
- 9) S 13 degrees 00' 18" W a distance of 58.96 ft. to a point;
- 10) S 27 degrees 59' 10" E a distance of 26.05 ft. to a point of termination in the centerline of Twp. Rd. No. 360 (Deible Rd.);

Cited bearings are based on the bearing system of the 70.9343 Ac. tract described in O.R. Vol. 295, Pg. 365.

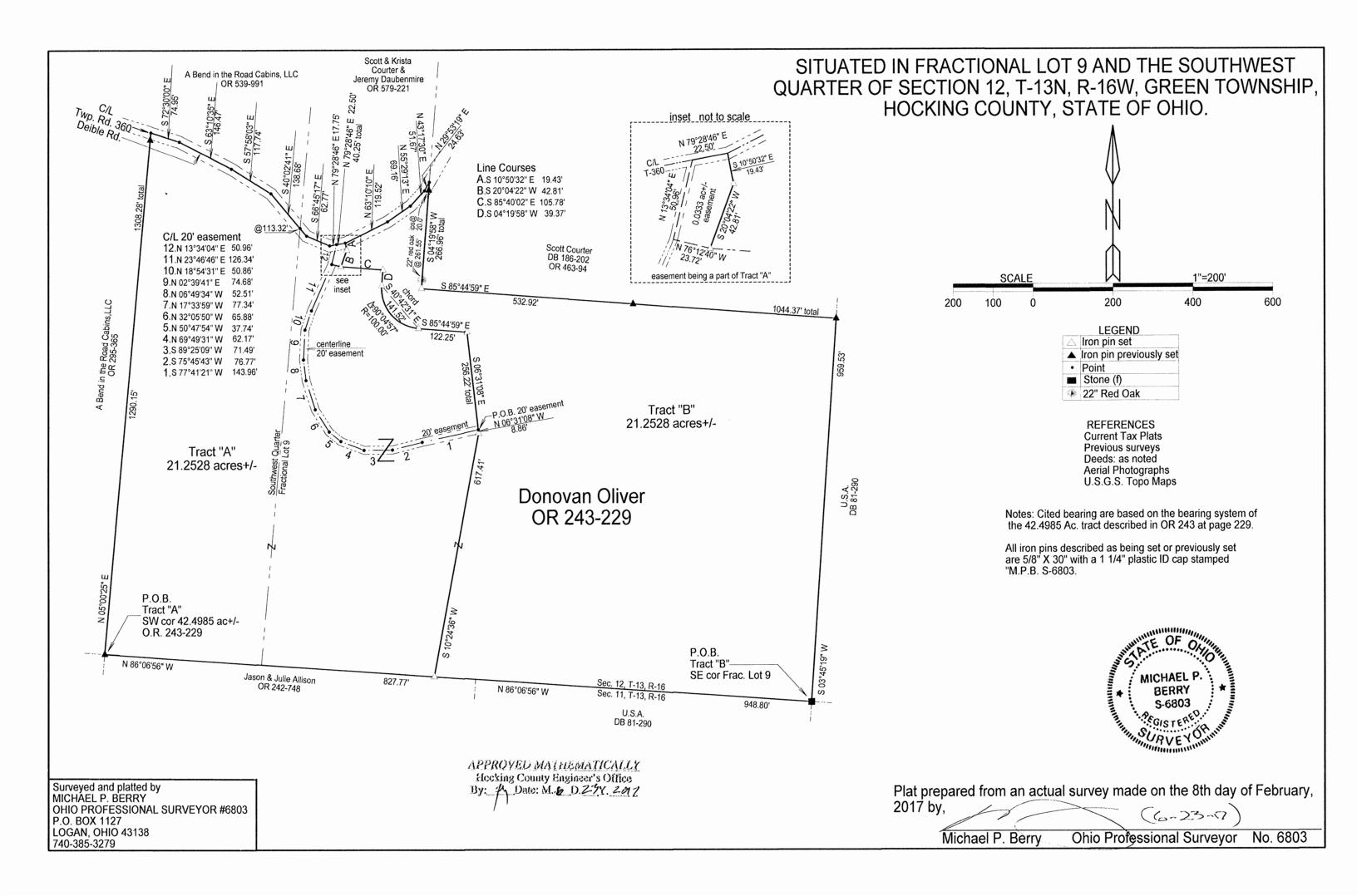
The above description is the result of an actual survey made by Michael P. Berry, Ohio Registered Surveyor No. 6803, on Oct. 24, 2016.

Hocking County Engineer's Office By: 1 Date: M. 11 D. 2LY. 16.

MICHAEL P.
BERRY
S.6803

AGGISTERED

Michael P. Berry #6803



## **DESCRIPTION OF 21.2528 ACRE TRACT**

#### TRACT "A":

Being a part of the 42.4985 Ac. tract described in Vol. 243, Pg. 229, Hocking County Official Records, situated in Frac. Lot No. 9 and in part of the SW ¼ of Sec. 12, Green Twp., T-13N, R-16W, Hocking County, Ohio, and being more particularly described as follows:

Beginning at an iron pin previously set on the south line of Sec. 12, said pin being the SW corner of the present 42.4985 Ac. parent tract;

Thence, with the west line of said 42.4985 Ac. tract, N 5 degrees 00' 25" E, passing an iron pin previously set at 1290.15 ft., going a total distance of 1308.28 ft. to a point in the center of Twp. Rd. No 360 (Deible Rd.);

Thence with the centerline of said Twp. road the following six (6) courses:

- 1) S 72 degrees 30' 00" E a distance of 74.95 ft. to a point;
- 2) S 63 degrees 10' 35" E a distance of 146.47 ft. to a point;
- 3) S 57 degrees 58' 03" E a distance of 117.74 ft. to a point;
- 4) S 40 degrees 02' 41" E, passing a point on the east line of Frac. Lot No. 9 at 113.32 ft., going a total distance of 138.68 ft. to a point;
- 5) S 66 degrees 45' 17" E a distance of 62.77 ft. to a point;
- 6) N 79 degrees 28' 46" E a distance of 40.25 ft. to a point;

Thence leaving Twp. Rd. 360 and with new lines the following eight (8) courses:

- 1) S 10 degrees 50' 32" E a distance of 19.43 ft. to an iron pin set;
- 2) S 20 degrees 04' 22" W a distance of 42.81 ft. to an iron pin set;
- 3) S 85 degrees 40' 02" E a distance of 105.78 ft. to an iron pin set;
- 4) S 4 degrees 19' 58" W a distance of 39.37 ft. to an iron pin set;
- 5) with a curve to the left having a radius of 100.00 ft., a central angle of 90 degrees 04' 57", and a chord bearing S 40 degrees 42' 31" E a distance of 141.52 ft. to an iron pin set;
- 6) S 85 degrees 44' 59" E a distance of 122.25 ft. to an iron pin set;
- 7) S 6 degrees 31' 08" E a distance of 256.22 ft. to an iron pin set;
- 8) S 10 degrees 24' 36" W a distance of 617.41 ft. to an iron pin set on the south line of Sec. 12;

Thence, with said line, N 86 degrees 06' 56" W a distance of 827.77 ft. to the place of beginning, containing 21.2528 acres, more or less, and being subject to the right-of-way of Twp. Rd. No. 360 and all valid easements.

Cited bearings are based on the bearing system of the 42.4985 Ac. tract described in O.R. Vol. 243, Pg. 229.

All iron pins described as being set or previously set are 5/8" X 30" with a 1 1/4" plastic I.D. cap stamped "M.P.B. S-6803".

The above description is the result of an actual survey made by Michael P. Berry, Ohio Registered Surveyor No. 6803, on Feb. 8, 2017.

Hocking County Engineer's Office by: L. Date: M. 6 D.224.17.

MICHAEL P.
BERRY
S.6803

OF

Michael P. Berry

#### **DESCRIPTION OF 21.2528 ACRE TRACT**

#### TRACT "B":

Being a part of the 42.4985 Ac. tract described in Vol. 243, Pg. 229, Hocking County, Official Records, situated in Frac. Lot No. 9 of Sec. 12, Green Twp., T-13N, R-16W, Hocking County, Ohio, and being more particularly described as follows:

Beginning at a stone monument found on the SE corner of said Frac. Lot No. 9;

Thence, with the south line of Sec. 12, N 86 degrees 06' 56" W a distance of 948.80 ft. to an iron pin set;

Thence leaving said south section line and with new lines the following eight (8) courses:

- 1) N 10 degrees 24' 36" E a distance of 617.41 ft. to an iron pin set;
- 2) N 6 degrees 31' 08" W a distance of 256.22 ft. to an iron pin set;
- 3) N 85 degrees 44' 59" W a distance of 122.25 ft. to an iron pin set;
- 4) with a curve to the right having a radius of 100.00 ft., a central angle of 90 degrees 04' 57", and a chord bearing N 40 degrees 42' 31" W a distance of 141.52 ft. to an iron pin set;
- 5) N 4 degrees 19' 58" E a distance of 39.37 ft. to an iron pin set;
- 6) N 85 degrees 40' 02" W a distance of 105.78 ft. to an iron pin set;
- 7) N 20 degrees 04' 22" E a distance of 42.81 ft. to an iron pin set;
- 8) N 10 degrees 50' 32" W a distance of 19.43 ft. to a point in the center of Twp. Rd. No. 360 (Deible Rd.);

Thence with the centerline of said Twp. road the following four (4) courses:

- 1) N 63 degrees 10' 10" E a distance of 119.52 ft. to a point;
- 2) N 55 degrees 29' 13" E a distance of 69.16 ft. to a point;
- 3) N 43 degrees 17' 30" E a distance of 51.67 ft. to a point;
- 4) N 29 degrees 53' 19" E a distance of 24.63 ft. to a point on the west line of the 10.000 Ac. tract described in O.R. Vol. 463, Pg. 94;

Thence with said west line, S 4 degrees 19' 58" W, passing an iron pin previously set at 20.00 ft., and passing a 22" Red Oak tree at 261.55 ft., going a total distance of 266.96 ft. to an iron pin set;

Thence, with the south line of said 10.000 Ac. tract and an extension thereof, S 85 degrees 44' 59" E, passing an iron pin previously set at 532.92 ft., going a total distance of 1044.37 ft. to an iron pin previously set on the east line of said Frac. Lot No. 9;

Thence, with said east line, S 3 degrees 45' 19" W a distance of 959.53 ft. to the place of beginning, containing 21.2528 acres, more or less, and being subject to the right-of-way of Twp. Rd. No. 360 and all valid easements.

Cited bearings are based on the bearing system of the 42.4985 Ac. tract described in O.R. Vol. 243, Pg. 229.

All iron pins described as being set or previously set are 5/8" X 30" with a 1 1/4" plastic I .D. cap stamped "M.P.B. S-6803".

MICHAEL P.

BERRY \$.6803

MINING PVEY

The above description is the result of an actual survey made by Michael P. Berry, Ohio Registered Surveyor No. 6803, on Feb. 8, 2017.

APPROYED MATHEMATICALLY
Hocking County Engineer's Office
By: 4 Date: M. 6 D. 21.Y.17

Michael P. Berry #6803

#### DESCRIPTION OF 0.0333 ACRE EASEMENT

Being a 0.0333 Ac. ingress and egress easement across part of the 42.4985 Ac. tract of land described in Vol. 243, Pg. 229, Hocking County Official Records, situated in Frac. Lot No. 9 of Sec. 12, Green Twp., T-13N, R-16W, Hocking County, Ohio. The boundaries of said easement are described as follows:

Beginning at a point in Twp. Rd. No. 360 (Deible Rd.) from which the intersection of the centerline of said Twp. Rd. 360 and the easterly line of said 42.4985 Ac. tract bears, along said Twp. Rd. centerline, N 63 degrees 10' 10" E a distance of 119.52 ft., N 55 degrees 29' 13" E a distance of 69.16 ft., N 43 degrees 17' 30" E a distance of 51.67 ft., and N 29 degrees 53' 19" E a distance of 24.63 ft.;

Thence, leaving said Twp. road, S 10 degrees 50' 32" E a distance of 19.43 ft. to an iron pin set;

Thence, S 20 degrees 04' 22" W a distance of 42.81 ft. to an iron pin set;

Thence N 76 degrees 12' 40" W a distance of 23.72 ft. to a point in the center of an existing drive;

Thence, with the centerline of said drive, N 13 degrees 34' 04" E a distance of 50.96 ft. to a point in the center of Twp. Rd. 360;

Thence, with the centerline of said Twp. road, N 79 degrees 28' 46" E a distance of 22.50 ft. to the place of beginning, containing 0.0333 Ac. more or less.

Cited bearings are based on the bearing system of the 42.4985 Ac. tract described in O.R. Vol. 243, Pg. 229.

The above description is the result of an actual survey made by Michael P. Berry, Ohio Registered Surveyor No. 6803, on Feb. 8, 2017.

BERRY

APPROYED MATHEMATICALLY
Hocking County Engineer's Office
By: 4 Date: M. GD. 224. L7

Michael P. Berry

#6803

(C-23-17)

#### DESCRIPTION OF EASEMENT CENTERLINE

Being a 20.0 ft. wide ingress and egress easement across part of a tract of land described in Vol. 243, Pg. 229, Hocking County Official Records, situated in Frac. Lot No. 9 of Sec. 12, Green Twp., T-13N, R-16W, Hocking County, Ohio. The centerline of said easement is described as follows:

Beginning at a point in the center of an existing drive from which a stone monument found on the SE corner of said Frac. Lot No. 9 bears the following three (3) courses:

- 1) S 6 degrees 31' 08" E a distance of 8.86 ft;
- 2) S 10 degrees 24' 36" W a distance of 617.41 ft.;
- 3) S 86 degrees 06' 56" E a distance of 948.80 ft.;

Thence with centerline of said drive the following twelve (12) courses:

- 1) S 77 degrees 41' 21" W a distance of 143.96 ft. to a point;
- 2) S 75 degrees 45' 43" W a distance of 76.77 ft. to a point;
- 3) S 89 degrees 25' 09" W a distance of 71.49 ft. to a point;
- 4) N 69 degrees 49' 31" W a distance of 62.17 ft. to a point;
- 5) N 50 degrees 47' 54" W a distance of 37.74 ft. to a point;
- 6) N 32 degrees 05' 50" W a distance of 65.88 ft. to a point;
- 7) N 17 degrees 33' 59" W a distance of 77.34 ft. to a point;
- 8) N 6 degrees 49' 34" W a distance of 52.51 ft. to a point;
- 9) N 2 degrees 39' 41" E a distance of 74.68 ft. to a point;
- 10) N 18 degrees 54' 31" E a distance of 50.86 ft. to a point;
- 11) N 23 degrees 46' 46" E a distance of 126.34 ft. to a point;
- 12) N 13 degrees 34' 04" E a distance of 50.96 ft. to a point of termination in the center of Twp. Rd. No. 360 (Deible Rd.);

Cited bearings are based on the bearing system of the 42.4985 Ac. tract described in O.R. Vol. 243, Pg. 229.

The above description is the result of an actual survey made by Michael P. Berry, Ohio Registered Surveyor No. 6803, on Feb. 8, 2017.

annumun,

BERRY

APPROVED MATHEMATICALLY
Liceking County Engineer's Office
By: 71 Date: M. L. D.22 Y.17....

Michael P. Berry

#6803

(6-23-17)